BORNE OF THE WIND

An introduction to the ecology of Michigan's sand dunes

DEDICATION


To Dr. Warren Wagner, Jr., who inspired many of us to become biologists and inspired many more to love and value the beautiful world of nature...



Susan Crispir

Dr. Warren H. Wagner, Jr.

...and to Wendy O'Neill, who spent her short life inspiring those around her to acquire and protect lands for conservation.



Wendy O'Neill

Borne of the Wind: An Introduction to the Ecology of Michigan's Sand Dunes

GREAT LAKES COASTAL DUNES

The high sand dunes are among the most rugged and beautiful natural features of the Lake Michigan and Lake Superior shorelines. Great Lakes dunes comprise the most extensive freshwater dunes in the world, so vast that they are visible to astronauts from outer space. In terms of the plants and animals, the coastal dunes are also rich. supporting more endemic species than any other Great Lakes ecosystem.

Some of the earliest European explorers and settlers in Michigan commented on the rugged character of the dunes. Bela Hubbard, a member of the 1840 survey of the Grand Sable dunes. described them as "a miniature Sahara." Many of Michigan's most visited state parks and national lakeshores showcase these thrilling natural features. Michigan contains more dunes than any other Great Lakes state, however, significant coastal dunes are

also found along the shorelines of all Great Lakes states, and on the Ontario shoreline as well.

The high coastal dunes familiar to many Michigan residents are not the only kind of dunes. In fact, other types of dunes may be found along the shoreline as well as in the interior of the state. Here we discuss some of the more common dune types and their significance to a wide variety of plants and animals.

TABLE OF CONTENTS

Great Lakes Coastal Dunes	i
Dune Formation and Types	1
Sand Source	
Wind	4
Water Level Fluctuation	
Vegetation	6
Major Dune Types	
Parabolic Dunes	
Perched Dunes	
Linear Dunes	
Transverse Dunes	
Zonation of Parabolic Dunes	
Beach Foredune	
Backdune Forests	
Blowouts	
Interdunal Swales and Wetlands	
Zonation of Perched Dunes	
Eroding Bluff	
Zonation of Dune and Swale Complexes	
Beach and Foredune	
Open Interdunal Swales	
Forested Dune Ridges	
Forested Swales	
Zonation of Transverse Dunes	
Dune Forests	
Peatlands and Open Conifer Swamps	
Dune Threats	
Exotic Plants and Animals	
ORVs and Recreational Overuse	
Residential Development	
Other Types of Sand Dune Development	
Sand Dune Regulations	53
Dune Sites in Public Ownership or Private Nature Preserves	
Lower Peninsula	
Upper Peninsula	
Referenced Species	
Exotic Plants Table	59
Rare Plants and Animals/Natural Communities	60
Recommended Dune Literature	
Selected Scientific References	
Acknowledgements	

Dune Formation and Types

Important factors have been identified as critical for the creation of sand dunes, including:

- a source of abundant sand
- relatively consistent wind
- water level fluctuation
- vegetation to foster sand accumulation



SAND SOURCE

The most basic factor in dune formation is the presence of abundant sand.

ithin the Great Lakes basin, continental glaciers covered the landscape for over one million years, providing the major source for sand and other sediments. Meltwater streams flowing from the glaciers' flanks carried tremendous volumes of sand and gravel that settled along extensive sandy plains or in narrow stream channels. Another source of sand was glacial till, a mixture of sand, silt, and clay that was deposited along the margins of the glaciers or dropped as the glacial ice slowly melted. Not only did the glaciers provide sediments rich in sand, they also scoured out the broad, deep basins that the Great Lakes now occupy.

These glacial sediments are concentrated in two sources that provide sand for coastal dunes: rivers and coastal bluffs. Large volumes of sand are carried into the Great Lakes by river systems,



Coastal bluffs, a major source of sand for dune formation. Grand Sable Dunes.

which is why many of our dune complexes are located at the mouths of large rivers like the Grand, Kalamazoo, Muskegon, and Pere Marquette. High coastal bluffs, which are continually being eroded by winds and waves, are another important sediment source, as seen at Sleeping Bear Dunes National Lakeshore, along northern Lake Michigan, or at Grand Sable Dunes along the south shore of Lake Superior. These sediments are




The Big Sable River carried sand that became the Nordhouse Dunes.

moved along the shoreline by offshore currents and eventually get redeposited along the shoreline to form sand beaches or foredunes. When conditions are right, these sands can be carried inland by strong winds to form interior dunes.

While water deposits particles on the beach that range in size from pebbles to very fine sands, wind-formed dunes consist largely of medium and fine sands. Large volumes of medium and fine sands bounce along within a meter of the ground, in a process called **saltation** (see diagram at right). Saltation is responsible for most sand movement on the dunes. Coarse sand is too large to be readily moved by the wind, and its movement consists of short distance "surface creep" resulting from collisions with moving fine and medium sand particles. Finer silt and clay sized particles are carried in suspension far beyond the coastal dunes.

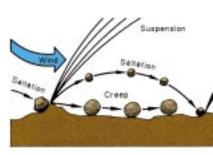
Beach or dune sand consists largely of quartz (87-94%), with lesser amounts of feldspar (10-18%), magnetite (1-3%), and traces of other minerals such as calcite, garnet, and hornblende. Sand particles are rounded and frosted by continuous collisions with other sand grains. Quartz grains range from very coarse to very fine sands. In contrast, magnetite, which is twice as heavy as quartz, consists primarily of fine and very fine sand grains, although larger particles can be found. As a result of this size and density difference, gently moving water or light winds cause the heavier, smaller magnetite to settle out into dark bands overlain by lighter, larger quartz. Gentle summer winds accelerate the separation of magnetite from quartz, but the sorting is quickly undone



Beach sand (enlarged)

by fall and winter storm winds and waves.

Moving sand is very abrasive, as demonstrated by **ventifacts**, stones that have flattened facets polished smooth by the sand. Similarly, the colorful label of a soda can left on the dune is soon sandblasted to a dull gray. An interesting, rare phenomenon in the dunes is the fusion of sand grains by lightning strikes, forming fragile tubes called **fulgerites.**





Wind-formed patterns on the dunes. The dark sand is magnetite.

WIND

Strong winds blowing in a relatively consistent direction are a second factor critical for dune formation.



Wind-blown sand on snow

For the Great Lakes, prevailing winds are typically from the southwest. As a result, the greatest concentration of large dunes is along the eastern and northern shorelines of Lake Michigan, with the largest dunes along the eastern shoreline. Dune formation is a dynamic and cyclic process. On an annual

scale, sand movement and dune formation are greatest from late autumn through early spring, when prevailing winds are strongest and leaves are absent from deciduous shrubs and trees growing on the dunes. Ice accumulation along the shoreline, called an **ice foot**, can reduce the amount of wave erosion of the beach during the winter. During cold years when a large ice foot forms and remains in place throughout much of the winter, there is reduced sand movement and dune formation.



Ice foot along Lake Michigan shoreline

WATER-LEVEL FLUCTUATION


Several recent studies indicate that water-level fluctuations influence dune formation, with dune growth accelerated by high water levels.

ne such period of intense dune growth was the Nipissing period, occurring about 4000 to 6000 years ago, when Great Lake water levels were considerably higher than today. During this period, the Grand Sable dunes on Lake Superior and the Nordhouse Dunes along northern Lake Michigan were formed. It was once thought that all of the dunes along the eastern shore of Lake Michigan were formed during Nipissing time, but recent studies have shown that some of the Lake Michigan dune complexes, such as those near Muskegon and Grand Haven, have formed as recently as 3000 years ago, during later highwater periods. If we look at dune formation over a period of several thousand years, we see that there were periods of intense dune formation, followed by periods of reduced dune activity.




Broad beach exposed during low Great Lakes water levels.

Dune formation appears to be linked to high water levels in the Great Lakes, when waves and storms erode away greater amounts of sandy sediments than when water levels are low. Relatively high water levels result in destabilization of the dunes, with increased sand movement and burial of forests. Thus, when researchers or sand miners dig deep into a dune, they often encounter several buried forests, one on top of another, separated by



Northern white-cedars buried by sand

dune sands. These forests established and grew during low water periods of the Great Lakes, and were then buried and killed during a subsequent period of high water, when the dunes destabilized and began to move. Great Lakes water levels vary cyclically, with minor cycles of five to ten years, and more major cycles of thirty to several hundred years.



Wave erosion of foredune during high water levels.

VEGETATION

A final factor, vegetation, traps and stabilizes sand.

Without periodic entrapment, sands cannot accumulate vertically to create high coastal dunes. Most plants are not adapted to the constant burial and abrasion that characterizes the dune environment.



Donald Peterser

Narrow spikes of marram grass (Ammophila breviligulata) and broad spikes of sand reed grass (Calamovilfa longifolia) colonize open sand.



Buried cottonwood (Populus deltoides) produces abundant root suckers.

Donald Petersen

Marram grass (Ammophila breviligulata), typically the first species to establish on the bare dune sands, is one of the species most adapted to survival on the dunes. Not only can marram grass tolerate being buried by sand, studies have shown that it requires burial for optimal growth. When the wind encounters marram grass or other dune vegetation, its velocity is reduced, causing sand to accumulate. As dune sands bury the marram grass, it continues to form new growth above the sand, while its roots and rhizomes continue to grow and stabilize the sands.

Most of the common herbs, shrubs, and trees of the dunes are tolerant of sand burial. Grasses most tolerant of sand burial include marram grass, sand reed, and little bluestem. Shrubs tolerant of burial include red osier dogwood and sand cherry. In southern Michigan, cottonwood shows considerable tolerance to sand burial, as does balsam poplar further to the north. When buried, both cottonwood and balsam poplar produce root suckers from buried stems, resulting in clumps of small trees on the partially stabilized dune. Roots form just below the sand surface, where moisture is most available.



Marram grasses slows the wind, causing sand to accumulate.

As vegetation of the dunes is stabilized, herb and shrub diversity increases and forests eventually establish. With the establishment of a forest canopy, dune pioneering plants like marram grass and sand cherry rapidly disappear and are replaced by plants more tolerant of the reduced light conditions in the forest understory.



Little bluestem (Schizachyrium scoparius).

7

Dennis Alber

Major Dune Types

Classification and Distribution of Major Dune Types

There are four distinctive types of dunes encountered in Michigan: **parabolic**, **perched**, **linear**, and **transverse**. The first three dune types are commonly associated with the present Great Lakes shoreline, while transverse dunes are more often associated with large bays of Glacial Lake Algonquin, from about 11,000 years ago. Linear dunes have also been called **dune-and-swale complexes**. Several classifications of sand dunes identify several more categories than the four listed here. Some of these studies are listed at the end of this publication for further reference.

While the shape of each dune type differs, the general crosssection of all dune types has similarity. The slope on the windward face of a dune is gentle, usually not over 15 degrees. In contrast, the slope of the back or lee side of the dune is much steeper, sometimes approaching the "angle of repose" of dry sand. The lee slope is steep enough that climbing it can be exhausting and typically results in considerable erosion of the slope.

PARABOLIC DUNES

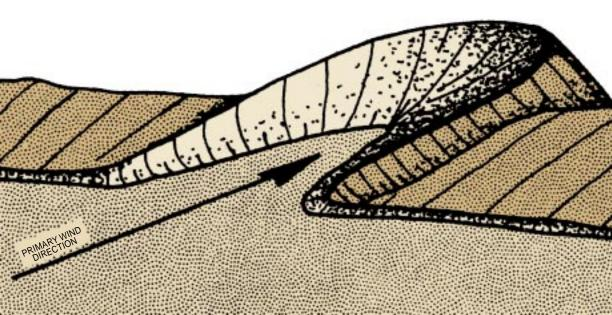
Parabolic dunes, defined by their distinctive U-shape, are found only in moist environments, where extensive vegetation cover often stabilizes the dunes.



Parabolic dune at Hoffmaster State Park extends into the surrounding forest.

Parabolic dunes occur in several large complexes along the eastern Lake Michigan shoreline. In the Lake Michigan basin, the sand source for the parabolic dunes is broad sand terraces that formed along the lake margins 11,000 to 13,000

years ago. Parabolic dunes probably formed when the forested sand terraces were destabilized during high lake levels, resulting in the formation of U-shaped blowouts. Dune destabilization occurred at intervals several hundred or thousand years apart, when lake levels were high. Strong winds result in migration of the dunes inland, while marram grass and other vegetation cause the sand to accumulate vertically. The end result is the formation of parabolic dunes 250 to 300 feet high.



PERCHED DUNES

These dunes are perched atop glacial moraines that have bluffs 90 to 360 feet above the present lake level. Perched dunes are restricted to the northeastern shore of Lake Michigan and to Lake Superior. They are nourished largely by sand blowing off bluff faces, rather than sand from the beach. Perched dunes themselves are often much smaller features than the


bluffs upon which they rest. Foredunes, perched along the upper edge of bluffs, are quite dynamic. Among the most famous perched dunes are Grand Sable on Lake Superior and Sleeping Bear dunes on northeastern Lake Michigan.



Grand Sable Dunes, perched dunes along Lake Superior.



Sleeping Bear Dunes, perched dunes along Lake Michigan.



Gary Reese

The sediments of bluff faces are quite variable. Clay banding can result in moist seepages on the bluffs. Strong winds remove clay, silt, and sand, leaving pebbles and cobbles, called a lag zone, either on the face of the bluffs or along the upper edge. Along the lakeshore, the beach is often quite narrow.

A lag zone of pebbles and cobbles along the bluff-top at Grand Sable Dunes.

Ted Cline (Photair, Inc.)

LINEAR DUNES

Large complexes of linear dunes form the shoreline along numerous Great Lake bays.

L hese complexes consist of a series of roughly parallel dunes that form as the water level of the Great Lakes gradually drops. There have been several names applied to these complexes of low dune ridges, including linear dunes, dune and swale complex, wooded dune and swale complex, shore-parallel dune ridges, and beach-ridge complex. We use the terms linear dune and dune and swale complex in this publication.

Several recent studies have been conducted on Lake Michigan's dune and swale complexes, analyzing the geological form and function, history of lake-level fluctuation, and changes in vegetation over time (succession). The lake-level studies document that most of these broad complexes date from the Nipissing Phase of the Great Lakes, about 4000 to



Aerial photograph of a dune and swale complex along northern Lake Michigan.

5000 years ago. Since this time. Great Lakes water levels have been gradually dropping over the long-term. The water levels also have an irregular short-term cycle of lows and highs. As the water level drops, a new beach ridge (foredune) forms along the lakeshore, usually separated from the previously formed ridge by a swale. The largest beach ridges in a dune and swale complex record periods of high water level. When the water level rises high enough, beach ridges and swales formed at lower water levels will be destroyed, leaving no record of their short existence.

The large dune and swale complex at Indiana Dunes National Lakeshore on Lake Michigan in Indiana, contains upwards of 150 dune ridges, forming a four-mile wide complex that was deposited over roughly 4000 years. Along northern Lake Michigan, at Michigan's Wilderness State Park, a two-mile-wide complex of 108 ridges was created over a similar time period. Unlike the parabolic dune complexes, most dune ridges in the dune and swale complexes are low features, generally less than 15 feet in height. However, within many dune and swale complexes, there are periods when water levels were high

enough to destabilize the small dunes, forming small groups of parabolic dunes within the larger parallel dune and swale complex.

Along the shoreline, plant communities are similar to those found on the beach and foredune of parabolic dunes. Within 2 or 3 low dune ridges from the shore, forests have typically established. Usually only the first or second swales along the Great Lake are flooded and dominated by marsh vegetation. Farther inland, most swales are drier and support shrub swamp or treed swamp. This may be due to water level drops, rebound of the land following melting of the mile-thick glacial ice (called isostatic rebound), or a combination of both factors. Along Lake Superior, where this rebound is greatest, swales are quite dry, often supporting jack pine or red pine forests.



Red pine and white pine grow on the dunes surrounding a shallow, open swale near Gulliver on northern Lake Michigan.

TRANSVERSE DUNES

In the Upper Peninsula of Michigan, large abandoned bays of glacial Great Lake Algonquin from approximately 11,000 years ago contain transverse dunes and an occasional parabolic dune.

Transverse dunes, linear to scalloped in shape, are believed to have formed in shallow bays along the edge of the glaciers. Sand carried by glacial meltwater streams was abundant along the margins of the bays. Strong winds blew off the glaciers, forming this sand into a series of long, linear dunes, all oriented roughly perpendicular to the wind. The dunes have steep south faces, indicating that the winds were from the north. They are 30 or 60 feet high and are surrounded by shallow

peatlands. Many of the Algonquin-aged bays were large, greater than 5 miles across, and contain several dozen dunes. Similar complexes of transverse dunes are also known from portions of northern Europe. Some scientists still debate the origin of these sand ridges, thinking that these dune features are actually sandspits that formed in shallow water. Within the dune complexes there are also localized parabolic dunes.

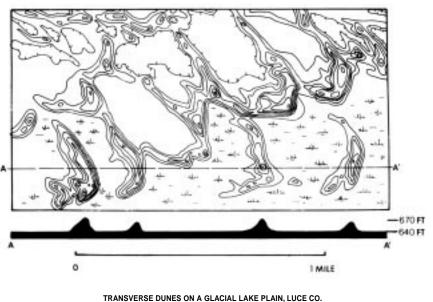
Dennis Albert

For several thousand years after the glaciers retreated, the climatic conditions were dry enough that pine forests grew on the flat sands of the dried-up bays, but about three to four thousand years ago, the climate became cooler and moister, allowing wetland plants to expand across the bays, replacing pines with aquatic sedges and sphagnum mosses and creating peatlands that now have thin peat deposits, 2 to 3 feet thick.



Small transverse dunes within a vast peatland in northern Luce County.





sverse Dunes, htz Bay, Delta County.

Zonation of Parabolic Dunes



Piping plover (Charadrius melodus) nesting on a gravel beach.

All dune features have distinct zones determined largely by the physical processes of dune formation: transport of sand along the shore by waves and currents, followed by wind transport of sand to create dune features. The characteristic zones of parabolic dunes are the **beach**, foredune, interdunal wetland or trough, and the backdune, each with its distinctive physical character and biota. The sharp physical contrasts between these zones, combined with the dynamic nature of the coastal environment, has led the dunes to be a focus of many studies of vegetation change over time (called succession), with the classic ecological studies of Henry Chandler Cowles in the 1890s and J. Olson in the 1950s among the best known. Pioneer herbaceous plant species establish on the bare sand of the beach and foredune, and are gradually replaced by shrubs and trees as soil moisture and nutrient conditions improve on the backdune over time.



Marram grass stabilizes a low foredune behind a sand beach. Hoffmaster State Park

BEACH

The beach is the most dynamic zone, where wind, waves, and coastal currents create an ever changing environment.



Beach pea (Lathyrus japonicus).



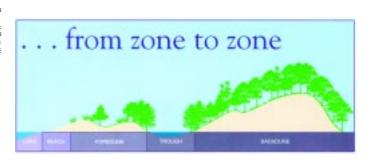
Sea rocket (Cakile edentula).



Tiger beetle (Cicindela scutellaris).

aily and seasonal extremes occur in moisture conditions, substrate, and temperature. Wind velocity is highest at the shoreline, as is the frequency of flooding and the wave energy. Because of these extremes, few plants and animals are adapted to live on the beach. Scattered plants of sea rocket, an annual, are found growing near the water's edge. Any plant that establishes on the beach during the summer is likely to be torn from the shifting sand by powerful winter storm waves, giving annual plants a strong advantage over more longlived perennials.

Many animals visit the beach to feed. Shorebirds, including gulls, sanderlings, sandpipers, and plovers, feed on drowned insects and dead fish along the beach, especially during spring and fall migrations. Caspian terns, nesting in protected areas along the shoreline, can be seen diving for fish near the shore. Storm waves move debris, aquatic-plant remains, dead insects and fish, and driftwood far up the beach, creating a zone called the storm beach, where flies, tiger beetles, and other insects can often be found in great numbers feeding.



Occasionally groups of butterflies, like the white admiral, can be seen puddling (another term for drinking) near the shoreline, where evaporation causes minerals to concentrate in the moist sand. Minerals are lost by butterflies during breeding and the moist beach sands provide the butterflies with a nutrient-rich moisture source.

Many species of tiger beetle are found along sand beaches of the coastal dunes. During migration, thousands of ladybird beetles can be found clustered together on debris along the shoreline. These are but a small sample of the insects that use the beach.

Further up on the beach, where storm waves seldom reach during the summer months, plants tolerant of the strong winds and extreme temperatures can establish. These include sea rocket, beach pea, bugseed, and seaside spurge, most of which are annuals adapted to a harsh, changing environment. Digger wasps are also found in this zone.

Where the back beach has abundant pebbles, piping plover, a federally endangered shorebird, creates a nest of pebbles to raise its young. Piping plover was once common along Great Lakes beaches, with 30 nesting pairs once counted along two miles of southern Lake Michigan beach. Market hunting in the late 1800s greatly reduced its populations, but more recently it has again been threatened by increased human development along the shoreline. Raccoons and unleashed dogs both destroy plover eggs and kill juvenile birds.



White admirals (Limenitis arthemis) and tiger swallowtails (Papilio glaucus) puddling on beach.

FOREDUNE

The foredune is the zone where pioneering grasses cause sand to begin accumulating.



Lt can consist of a distinctive, low dune feature, or merely a low landward continuation of the beach. The most important pioneering grass on the foredune is marram grass, which is among the plants most adapted to sand burial. Each spring, it sends a thick rhizome toward the surface of the windblown sand before its stiff leaves begin to elongate. Its dense fine roots trap sand particles, helping to stabilize the blowing sand. Sand reed, another dune grass that stabilizes dunes, typically establishes after marram grass has arrived. Among the other plants that tolerate sand burial are several shrubs, including sand cherry, red osier dogwood, bearberry, dune willows, and creeping

Marram grass (Ammophila breviligulata).

juniper. Not only must plants of the foredune tolerate periodic burial, they must also survive extreme temperatures, low moisture levels, and low levels of nutrients. Some of the herbaceous plants adapted to these conditions are hairy puccoon, beach pea, wormwood, harebell, and common milkweed.

Plants found growing only on the beach or foredune depend on the extreme conditions for their survival. Two of these are Pitcher's thistle and Lake Huron tansy. Without the open, blowing sands, these Great Lakes endemic plants would be unable to compete with other plants. Probably their greatest threat is the establishment of exotic (non-



Pitcher's thistle (Cirsium pitcheri).



Harebell (Campanula rotundifolia).

Earl Wol



Pitcher's thistle (Cirsium pitcheri)



Antlions (Family Myrmeleontidae) are typically hidden beneath the sand.



Hairy puccoon (Lithospermum caróliniense).

native) plants that effectively stabilize the dune sand.

During the summer, temperatures at the sand surface regularly reach 120° F (50° C), locally reaching 180° F (80° C). Such extremes cause many of this zone's inhabitants, such as Fowler's toad, the eastern hognose snake, spider wasps (also called digger wasps), sand spiders, burrowing spiders, and wolf spiders to burrow during the day to reach cooler temperatures. When temperatures are extreme, they are active at the surface only during cooler morning, evening, and nighttime hours. The antlion is another insect that spends its life under the sand, waiting for ants and other small insects to slip into its unstable funnelshaped sand trap.

The harmless eastern hognose snake is one of the most intriguing residents of the dunes. When surprised, the hognose snake rises up defiantly, flattening its head into a cobra-like hood and hissing loudly. If this threatening posture fails, it will writhe, convulse, and finally turn over on its back and feign death, only to flip over again and continue on its way once danger has passed. Toads are a favorite food of the hognose snake. Another large and extremely fast snake occasionally sighted sunning itself on the dunes or in low shrubs, is the blue racer.

A rare insect of the foredune is the Lake Huron locust. This locust exposes its yellow wings and clicks distinctively during flight,



Wolf spider (Family Lycosidae)



Sand cherry (Prunus pumila).



Eastern hognose snake (Heterodon platirhinos).

providing means of easily recognizing an otherwise indistinctive insect. The locust feeds on wormwood, a common plant on the dunes. Wormwood is also the host for a rare plant of the dunes, clustered broom rape, which is partially parasitic on wormwood. A rare moth found only on the foredune is

dune cutworm, whose larvae feed on dune grasses. Song sparrow, vesper sparrow, field sparrow, and the eastern bluebird forage on insects of the foredune, as do eastern kingbird and chipping sparrows when scattered trees are present. Prairie warbler, a rare breeding bird in Michigan, is known to nest among



Eastern hognose snake (Heterodon platirhinos).




Red anemone (Anemone multifida).



Lake Huron tansy (Tanacetum huronense).





Sterile rosette of Pitcher's thistle (Cirsium pitcheri).

the shrubs on and in the lee of the foredune, as far north as Sleeping Bear Dunes along Lake Michigan and Rogers City on Lake Huron. Colonies of bank sparrows nest in the low, steep cliff face of the foredune, formed by erosion during winter storms, and both bank swallows and tree swallows are often seen feasting on the abundant flying insects of the dunes.

The foredune is continually being buried by sand or eroded by strong winds. It is colonized by the beach grasses, along with other herbs and shrubs tolerant of sand burial, but its environment is typically too extreme for the successful establishment of most tree species. A few eastern cottonwoods,



Bearberry (Arctostaphylos uva-ursi).

22

balsam poplar, and oaks can be found on the most protected portions of the foredune. All of these trees, especially the eastern cottonwood and balsam poplar, tolerate burial by sand, but the strong winds and occasional burial result in short stature and poor growth.



Dune cutworm (Euxoa aurulenta).



Butterfly weed (Asclepias tuberosa).



Fowler's toad (Bufo fowleri).



Spider wasp (Pompilidae).



Ground juniper (Juniperus horizontalis).

David Cuthre

BACKDUNE FORESTS

Eventually dune grasses, herbs, and shrubs stabilize the sand and larger dunes form behind the foredune, protected from some of the force of the wind.



Sand deposited during the winter on the lee side of a parabolic dune

uring high water periods, dunes continue to grow vertically as they move inland. Behind the protective foredune, winds are lighter and sand accumulation is slower, allowing trees to establish and form forests. On the wind-exposed dunes closest to the shoreline, oaks. bigtooth aspen, and sassafras grow on the dry, nutrient poor sand. Dark, irregular crowns of white pine reach through this open forest of deciduous hardwoods. This remains a harsh environment, where storms regularly uproot trees and large amounts of sand can be deposited, especially during the fall and winter.

Large numbers of monarch butterflies can be seen along the coast during spring and fall migrations. While they are most often seen flying on the open foredune, large clusters of monarchs seek thermal protection on the branches of an oak or cottonwood within the open dune forest, where they can sometimes be seen in the evening or early morning. Monarch butterflies are not alone in their use of the shoreline as a migration corridor. Other migrants include songbirds, hawks, nighthawks, and owls. Many species of raptor take advantage of the strong coastal winds during their migration. It is not uncommon to see hundreds



Photo courtesy of Michigan State Parks

of broad-winged hawks gliding from one warm air thermal to another, saving energy during their long migrations to and from South America.

Open stands of jack pine, sometimes referred to as Great Lakes barrens, occur commonly on the exposed, windward slopes of many dunes. Jack pine and common juniper tolerate the droughty conditions, as do bearberry, creeping juniper, and other shrubs. It is not uncommon to see jack pine growing in the shallow water of the interdunal swales, where it likely established during much drier conditions.



Common trillium (Trillium grandiflorum) in the backdune forest.

In contrast to the exposed windward slopes, wind velocity is much reduced on the landward (lee)side of the dunes. Forest trees are protected from severe storm winds and extreme levels of sand deposition. Over hundreds of years, organic material accumulates on the forest floor, increasing the amount of available moisture and nutrients, allowing mesic forest species like sugar maple, American beech, basswood, and red oak to establish. Eastern hemlock forms dense stands in many of the most sheltered, steep coves between dunes, where there is shelter from strong winds and the dense forest



Eastern box turtle (Terrapene carolina carolina).



Hepatica (Hepatica americana).

canopy reduces the summer heat and moisture loss.

But even in this sheltered environment, fine and very fine sand are blown far inland by strong winter winds and deposited as a film on the snow. These fine sand particles, which appear to contain a greater amount of nutrient-rich calcite and feldspar than typical dune sand, may add both nutrients and moisture retaining capacity to the forests behind the high parabolic dunes.

The rich forest floor supports a diversity of spring wild flowers, including common and nodding trilliums, jackin-the-pulpit, squirrel corn, yellow violet, bunchberry, spring beauty, hepatica, Solomon's seal, and bishop's cap. Still many more wild flower species grow in the backdune forest. In the backdune forests along southern Lake Michigan, southern species such as prairie trillium are found growing at the northern edge of their range. Most southern species are not found north of Muskegon, where a more northern flora appears.

Animal diversity is also high in the backdune forest. Forest songbirds are abundant and



Dutchman's-breeches (Dicentra cucullaria).



Star flower (Trientalis borealis).



Wood thrush (Hylocichla mustelina).



Jack-in-the-pulpit (Arisaema triphyllum).



Solomon's seal (Polygonum pubescens).



Bunchberry (Cornus canadensis).



Blue-spotted salamander (Ambystoma laterale).




Prairie phlox (Phlox pilosa).

include black-throated green warbler, black- and-white warbler, scarlet tanager, wood thrush, ovenbird, eastern wood pewee, rosebreasted grosbeak, veery, American redstart, yellowbilled cuckoo, black-billed cuckoo, and red-eyed vireo. This abundance of songbirds attracts many raptors, such as sharp-shinned, red-shouldered, and Cooper's hawks. The eastern box turtle can also be encountered ambling



Canada anemone (Anemone canadensis). 26



Trout-lily (Erythronium americanum).



Squirrel-corn (Dicentra canadensis).

Earl Wol



Red-backed salamander (Plethodon cinereus).

on the forest floor, and careful investigation beneath logs and leaves will sometimes uncover the delicate red-backed salamander. The casual visitor seldom encounters more than a few red-backed salamanders during a visit, but this small salamander may be more important to the forest than many realize. Studies have shown that from 200 to 3600 salamanders can live in an acre of forest.



Bishop's cap (Mitella diphylla)

The salamander feeds on a broad range of insects and soil organisms, as well as being eaten by birds, turtles, and small mammals of the forest. The black rat snake is also a localized inhabitant of the mesic backdune forest along southern Lake Michigan.

While the backdune forest is the most protected habitat on the dunes, it can also undergo dynamic change. Its location





Rue anemone (Anemonella thallictroides).

along the shoreline results in exposure to infrequent, but extreme storm events. Such coastal storms during the spring of 1998 destroyed backdune forests at Hoffmaster State Park and Wilderness State Park in Michigan. Long-term studies have been initiated to learn more about the successional changes to the forest resulting from these storms.



Bloodroot (Sanguinaria canadensis).



May-apple (Podophyllum peltatum).



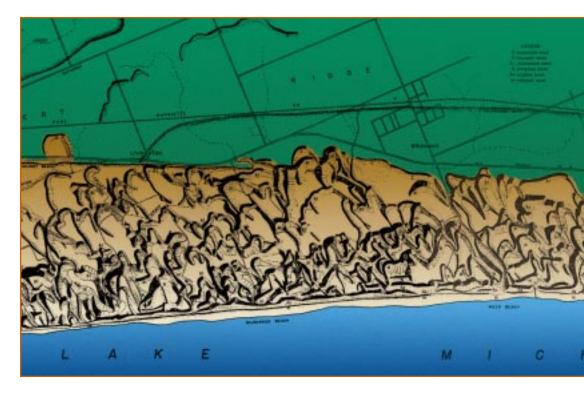
Spring-beauty (Claytonia virginica).

BLOWOUTS

Blowouts are U-shaped areas of open, migrating sand that occur on dunes otherwise stabilized by forest vegetation.

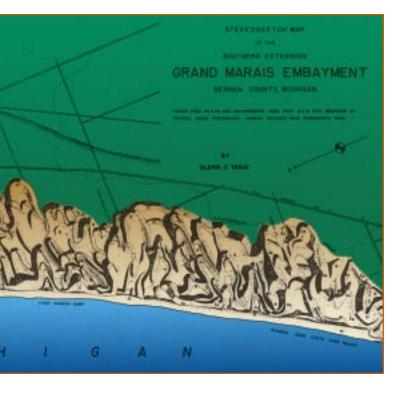


Blowout in parabolic dunes, Hoffmaster State Park.





Learn to recognize the three part leaf of poison-ivy (Toxicodendron radicans).



Studies show that there have been several periods during the last 4,000 years when environmental conditions resulted in extensive blowouts within the dunes. These periods are closely linked with Great Lake high-water levels.

Dune grasses partially stabilize the blowouts resulting in vertical accumulation of sand within the blowout. As the sand migrates inland, it buries and kills the forest. Sand migration is greatest during the fall and winter months, when vegetation cannot effectively reduce the wind velocity. Most of the plants and animals characteristic of foredunes are also found on blowouts.

Pitcher's thistle can be found growing throughout the bowl of a blowout and is often quite abundant near the upper, landward edge, where there is abundant open sand. Lake Huron locust can be abundant here as well. Poison ivy can be especially troublesome along the lee edge of the blowouts, where it sometimes forms a formidable, waist-high wall between the forest and the blowout.

INTERDUNAL SWALES AND

Small ponds are common between the foredune and the backdune in many dune complexes.



Blanchard's cricket frog (Acris crepitans blanchardi).

In these ponds, water levels are controlled by the Great Lakes; during low lake levels the ponds may be completely dry. As a result of these water level fluctuations, both the plant and animal life can change dramatically from year to year. Rushes and bulrushes are often common in the shallow, warm water. Jack pines are also common along the margins of the ponds and occasionally grow within



Interdunal wetland, Muskegon State Park.

sphagnum mosses in these wetlands. In a few southern Michigan coastal wetlands, there are plant species typically found growing along the coastal plain of the Atlantic Ocean. These species growing outside their normal growing range are called **disjuncts**. Many coastal disjuncts respond dramatically to water-level fluctuations, sometimes disappearing when water is deep, and forming a carpet of plants when the ponds are dry. Houghton's goldenrod is another rare plant that grows only along the moist margins of these Great Lakes coastal wetlands in northern Michigan. When water levels drop, the underground stems (rhizomes) of Houghton's goldenrod expand out into the wetland, where they produce many more flowering stems, only to contract again when the pond expands in later years.



Aerial photograph of interdunal wetlands at Ludington State Park.



Spotted turtle (Clemmys guttata).



Northern leopard frog (Rana pipiens).

OTHER DUNE WETLANDS

The shallow ponds are rich in aquatic insects like dragonflies and damselflies. Spring peepers, Fowler's toads, garter snakes, mink, and muskrats are among the other inhabitants of the ponds. Along southern Lake Michigan, the rare Blanchard's cricket frog occurs locally in some shallow interdunal ponds. Spotted sandpipers build nests around the ponds, where there is greater protection than on the nearby exposed Great Lakes beach.

While most of the ponds are found between the foredune and backdunes, there are often large swamps and ponds located at the inland edge of the dune fields. These shallow ponds, with accumulations of organic material on their bottoms, support an even greater diversity of life than the smaller interdunal ponds. Migratory songbirds take advantage of the wetlands' thermal protection and feed heavily on the abundant midges and other aquatic insects during spring migration, when other sources of forage are scarce.



Swamp forest with marsh-marigold (Caltha palustris) along the back-side of the dunes, Hoffmaster State Park.



Jack pine (Pinus banksiana).



Virginia meadow-beauty (Rhexia virginica).

David Wisse

Maureen Houghtor



Interdunal wetlands bordered by jack pine, Ludington State Park.

Zonation of Perched Dunes

Perched dunes share the foredune, blowout, backdune forest, and interdunal wetland found on the parabolic dunes, and most of the discussion of these zones under parabolic dunes is relevant to the perched dunes as well. Many of the rare plants and animals of the parabolic dunes, including Pitcher's thistle, Lake Huron tansy, clustered broom rape, and the Lake Huron locust are also common within the perched dunes. Two rare plants that are especially common on the perched dunes are dunewort and clustered broom rape, both disjunct from the western United States.





Mosses and earth stars (Geastrum sp.) growing on open dunes, Grand Sable Dunes.

Mosses appear to play a role in dune stabilization on some northern dunes. This is most evident on the Grand Sable dunes along Lake Superior, in the Upper Peninsula of Michigan, where cooler, foggy conditions are more favorable to mosses and lichens. Studies in the Grand Sable dunes showed that Polytrichum piliferum, a moss, was able to survive burial by over two inches of sand.

The perched dunes themselves are by no means stable. The largest perched dune at Sleeping Bear Dunes National Lakeshore, the "Bear", was completely forested and rose 234 feet above the plateau in 1906. Erosion began in the 1920s, and by 1961, the majestic giant had been reduced to only 132 feet in height. Studies on Grand Sable

Dunes indicate that both vehicle use and heavy foot traffic have led to increased erosion on grass- and herbdominated portions of the dunes.

Interdunal swales are much less common than within the parabolic dunes. They also differ, as their water table is not determined by fluctuations in Great Lakes water levels, since they are perched far above the Great Lakes.

Dennis Alber

Dennis Alber

Wormwood (Artemisia campestris)

Beaches associated with perched dunes, lying beneath steep, eroding bluffs, are often much narrower than their parabolic dune counterparts. During periods of high Great Lakes water levels, the lake's water can be directly eroding the bluffs. Even though the beaches can be quite narrow, piping plovers are known to nest on the beaches below the perched dunes, as at Sleeping Bear Dunes National Lakeshore.



Dunewort (Botrychium campestre)

Michael Penska



Clustered broom rape (Orobanche fasciculata).

ERODING BLUFF

Steep eroding bluffs of till form the base from which the perched dunes rise.



Demis Albert

White camas (*Zigadenus glaucus*) growing on gravel lag.

Swallow nests in the steep bluffs at Sleeping Bear Dunes National Lakeshore

For both the Grand Sable dunes on Lake Superior and the Sleeping Bear dunes on Lake Michigan, the bluffs are responsible for roughly 300 feet of elevation, while the perched dunes formed on the bluff are only half that height. The bluff faces of perched dunes are quite variable. At both Grand Sable and Sleeping Bear dunes, the bluff faces are very sandy, supporting dune plants, but fine-textured bands of clay or loam are also encountered. On some bluff faces finetextured banding results in numerous seepages. Trees and shrubs establish on the bluff faces, but continual erosion of the bluff base results in widespread

instability. Fallen trees are common on forested portions of the bluffs.

Both clustered broom rape and dunewort commonly grow on the eroding sandy bluffs at Sleeping Bear and Grand Sable dunes, and elsewhere. Pitcher's thistle also grows on both perched dunes and eroding bluffs. Colonies of bank swallows build nests into steep, clifflike sections of bluff.



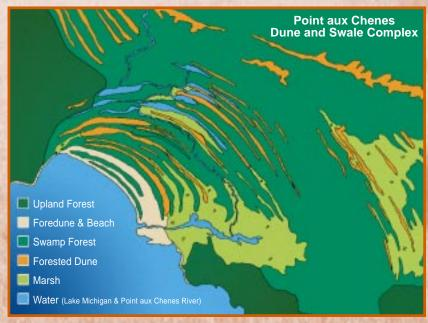
Harebell (Campanula rotundifolia) on gravel lag.

Zonation of Dune & Swale



Dwarf lake iris (Iris lacustris).

Dune and swale complexes have four distinct, alternating zones. These are the **beach and foredune**, the **open interdunal swales**, the **forested dune ridges**, and the **forested swales**. Dune and swale complexes can be quite extensive; one of the largest is the 40 mile long Tolston Beach complex along the southern Lake Michigan shoreline in Indiana and Illinois.



BEACH AND FOREDUNE

The beach zone of dune and swale complexes and parabolic dune complexes share many processes, plants, and animals.

n contrast, there is reduced sand availability on the foredunes of most dune and swale complexes. As a result, the dune and swale complexes never develop high parabolic dune features, although many contain small parabolic dunes. Typical linear beach ridges are only about 10 to 15 feet high, and about 30 to 100 feet wide.

Bare sand and herbaceous vegetation characterize the foredune, and often two or three additional beach ridges farther inland. As on the foredunes of parabolic dune complexes, marram grass is a major pioneering plant on the beach ridge closest to the shoreline. Shrub willows and sand cherry are also found here. But a major difference is seen on the second or third dune ridge farther from the shoreline, where marram grass is typically replaced by little bluestem, sand reed

grass, and low shrubs. The rapid decline of marram grass is due to the lack of annual sand deposition.

A recent study in northern Michigan demonstrated that within 200 years, on the fourth or fifth beach ridge from the shoreline, mixed pine forests had replaced the pioneering herbs and low shrubs of the shoreline. Similar patterns of vegetation succession are seen within most dune and swale complexes throughout northern Michigan. Where the dune features are lower and closer together, forest succession often occurs even more rapidly. The study also documented the gradual increase in organic material, moisture holding capacity, and nutrients on these 200 year-old dune soils.

Plants characteristic of the foredunes include creeping juniper, hoary puccoon, beach pea, wormwood, harebell, and common milkweed. Two Great Lakes endemic plants, Pitcher's thistle and Lake Huron tansy, occur on the open foredune, along with endemic Lake Huron locust.



Foredune of dune and swale complex, Grass Bay on Lake Huron.

Another endemic plant, dwarf lake iris, is sometimes found on the shrubby, inland edge of the foredune, but it grows more vigorously on the sheltered inner ridges, where it forms dense carpets. It also persists, but does not flower, under closed forest canopies.

Lacking both adequate moisture and nutrients, the environment of the foredune is typically too extreme for the successful establishment of most upland tree species. As the shrub cover increases on ridges farther from shore, tree seedling establishment increases. In the north, white spruce, white pine, and red pine are common pioneering tree species, while cottonwood, sassafras, and black oak are common pioneers in the south.

OPEN INTERDUNAL SWALES

The wetness of interdunal swales near the present lakeshore is determined by the Great Lakes water level.



hen water levels are high, several swales near the shoreline may be flooded. Swales farther from the shoreline can also be flooded, but these swales are typically flooded because of groundwater flow or seepage, not due to the lake's water level. Aquatic vegetation in the swales can be quite diverse, including aquatic or emergent grasses, sedges, herbs, and shrubs. In some complexes, there can be several open, sedge- or alder-dominated swales separated by forested ridges before the swales become consistently forested.

Aquatic insects are likewise abundant in these shallow, warm swales, along with leeches. Several populations of Hine's emerald dragonflies, a federally endangered

Shallow marly swale at Pointe aux Chenes dune and swale complex.

species, have recently been discovered within the marly swales near St. Ignace, on northern Lake Huron. Woodcock and common snipe commonly nest in the brushy swales, found where the open swales along the shoreline transition to forested swales. The moist swale margins in the Straits of Mackinac, along the northern Lake Huron and Lake Michigan shoreline, are the primary habitat for a rare Great Lakes endemic plant, Houghton's goldenrod. During high Great Lakes water levels, Houghton's goldenrod



Butterwort (Pinguicula vulgaris).



Houghton's goldenrod (Solidago houghtonii).

3usan Crispin

populations can decrease drastically and sometimes the plant may appear to be absent from a site. When water levels drop, the number of stems around a swale can increase dramatically, sometimes even occupying



Pitcher-plant (Sarracenia purpurea).

the entire bottom of moist swales. Houghton's goldenrod is occasionally found growing on the drier low dunes as well. The marly swales in the Straits area provide habitat for another showy rare plant, butterwort,



Grass pink (Calopogon tuberosus).

which can be locally abundant along the moist margins or within the shallow waters of the swale. The size of butterwort populations can likewise fluctuate greatly in response to water level changes.



Indian paintbrush (Castilleja coccinea).



Aerial photo of dune and swale complex, Grass Bay on Lake Huron.

FORESTED DUNE RIDGES

Succession on the dune and swale complexes is much more rapid than succession on the higher parabolic dunes, probably because of reduced sand accumulation in the dune and swale complex, thus allowing trees to establish without being buried.

Utabilization of the dunes by trees also results in relatively rapid soil development, with increased nutrient and moisture availability. This results in continual forest dominance, but replacement of pine forests by more mesic hardwood forest types appears to be very slow on dune and swale complexes, with conifers maintaining dominance for over 2,000 years. This is in strong contrast to many of the parabolic dune complexes, where hardwoods commonly dominate the more protected inner portions of the dunes. This continued dominance by pines, balsam fir, and early successional hardwoods, such as oaks, balsam poplar, and aspen, may result from regularly occurring wind



Shallow swale with aquatic plants, surrounded by conifer-dominated dunes, Gulliver, northern Lake Michigan.

storms. Both from the original surveyors' notes and from recent records, it is apparent that wind storms occur often near the shoreline, creating the large openings required for establishment of pines and other early successional tree species.

Large white and red pine on the ridges provide nest trees for bald eagles and ospreys, both of which feed either in the nearby lake or within the larger, open swales. During the summer months, groundnesting northern harriers are encountered gliding gracefully above the open swales. Following large wind storms or major insect infestations, woodpeckers forage for insects and nest in standing, dead trees. Dwarf lake iris can form dense colonies growing beneath both open and closed-canopied conifer forests just back from the shoreline, but in this habitat it seldom flowers, except when the forest canopy is opened by a storm. Dwarf lake iris may persist on shady, forested ridges as much as a mile from shore.



Black-backed woodpecker (Picoides arcticus).

Betty Cottrille

/lichael Penska

FORESTED SWALES

The establishment of forests within the swales is much more gradual than the establishment of forests on the ridges.

hile herbaceous vegetation often completely dominates only the 3 or 4 swales closest to shoreline, shrubs can be prevalent well into a complex. The shrubs are gradually replaced by swamp conifers as one proceeds further from the shoreline and as the swales become drier. In southern Michigan, common shrubs are buttonbush, Michigan holly, meadowsweet, and willows, while further north, speckled alder, sweet gale, mountain holly, and shrubsized black spruce, northern white cedar, and tamarack become increasingly dominant. On Lake Superior, where organic materials decompose slowly because of



Lapland buttercup (*Ranunculus lapponicus*) leaf on the right, with look alike goldthread (*Coptis trifolia*) leaf on the left.

the cold climate and where the soils are more acid, bog vegetation dominates these shrub swamps, including bog laurel, cranberries, bog rosemary, leatherleaf, and Labrador-tea.

Further from the shoreline, swamp conifers become the dominant vegetation. Groundwater-fed streams enter most of the dune and swale complexes. In the oxygen-rich waters near these streams, cedar, speckled alder, and hardwoods, such as paper birch and trembling aspen are abundant. In portions of the swales with restricted groundwater influence, black spruce, tamarack, and acid-tolerant shrubs are prevalent. Organic soils accumulate in most forested swales, but are seldom greater than three feet deep.

These dense conifer swamps provide extensive habitat for orchids and other plants requiring sheltered, cool, shady conditions. Among the rare plants known from these complexes is Lapland buttercup, a state threatened plant with a mostly boreal distribution, and roundleaved orchid, which also requires the cool protected habitat.

Faunal surveys of the dune and swale complex have been much less intensive than the plant surveys. Some relatively common users of this protected habitat are snowshoe hare, common snipe, red fox, and whitetail deer. Whitetail deer utilize the thermal protection, as well as the abundant conifers for winter browse. Many dune and swale complexes are managed specifically for whitetail deer, with upland logging used to stimulate aspen growth for browse.

Studies of migratory songbirds along northern Lake Huron have demonstrated that coastal wetlands are an extremely important source of forage in the spring. During April and May, the coastal wetlands produce large numbers of midges at a time when there are few other food sources for migratory songbirds. The midges congregate on the needles of conifers, where warblers and other songbirds come to feast.

Zonation of Transverse Dunes Within Glacial



Common snipe (Gallinago gallinago).

Embayments

There has been less detailed study of the dune fields within the glacial bays of the Upper Peninsula of Michigan than in any other dune type. Yet, even with this paucity of information, it is clear that these dune complexes are extremely important for maintaining Michigan's plant and animal diversity.



Red pine and white pine growing on low transverse dune ridges within extensive peatland, Barfield Lakes.

ennis Albe

DUNE FORESTS

The original surveyors' notes from the mid-1800s described vast peatlands, often flooded by beaver dams, and broken by narrow white pine- and red pine-capped ridges.

While white pine and red pine were common dominant trees, the surveyors also made reference to aspen and jack pine. In a few places, eastern hemlock grew with white pine, creating a majestic forest. A few examples of this forest type still remain, as at Swamp Lakes and portions of Barfield Lakes. Many of the ridges were at least partially burnt, as were the surrounding



Low white-pine dominated transverse dunes within a shallow, sedge-dominated peatland, Barfield Lakes.

peatlands. Following settlement, winter logging was conducted on most of the bays, and fires often followed logging, sometimes resulting in the loss of pines and replacement by aspen. Plant surveys of the ridges have resulted in no rare plant finds. Bracken fern, blueberries, huckleberries, poverty grass, and Pennsylvania sedge are among the most common plants. It is also common to encounter bald-faced hornet nests, either in the loose sand or hanging from bracken fern, and in the twilight, one may be serenaded by bobolinks. The upland conifer forests remain important for birds like the pine siskin, Blackburnian warbler, and other songbirds requiring mature conifers for nesting.



Open, transverse dune ridge following heavy logging and slash fires

Dennis Alber



American kestrel (Falco sparverius)

ennis Albe

PEATLANDS/CONIFER SWAMPS

The peatlands surrounding the transverse dunes form an intriguing, diverse habitat. At the margins of many peatlands, there is typically a zone with groundwater influx, where a narrow band of northern white-cedar grows.

Cedar quickly gives way to black spruce and tamarack, sometimes followed by stunted jack pine in the center of the peatland. Tree growth is slow because of the harsh, frost prone micro-climate and low nutrient availability. As a result of these extreme conditions, a 1-inch diameter tamarack may be 75 to 100 years old.



Labrador-tea (Ledum groenlandicum).

The swamp edges can be relatively diverse, but the center of the peatlands may have a depauperate flora of sphagnum mosses and a few species of sedge. Fire is no stranger to the peatlands, which can be quite dry during periods of drought. The original surveyors mapped large fires in several peatlands and thin bands of charcoal are common in the peat.

One of the most common animals within these large wetlands is the beaver. Small streams flowing across the wetlands will usually be blocked by a string of beaver dams. The habitat is important for other animals as well. During the spring and summer, the visitor can expect to be treated to the



Swamp-laurel (Kalmia polifolia).

raucous, primitive calls of sandhill cranes, which feed on the abundant insects within the dune complex. Scattered small lakes within the peatland will occasionally harbor nesting loons or black terns. In the spring, sharptailed grouse can be seen engaging in their mating rituals on low rises within the wetlands, sometimes sending water spraying in all directions. Yellow rail, a secretive waterbird of bogs, also feeds and mates in these wetlands, using open, sedge- or grassdominated habitat. Yellowrail nests are found in shallow water within extensive stands of *Carex* lasiocarpa, a sedge, and populations of the rail increase following fires. American bittern is another



Moose (Alces alces) within large peatland and dune complex.

bird common to this complex of dunes and wetlands.

Merlins, a small falcon species, may be seen soaring over the wetlands in search of prey. The vast peatlands provide habitat for many of its prey species, including song birds, small mammals, dragonflies, and other large insects. Merlins nest in large trees along the wetland edge, utilizing abandoned nests of American crows or common ravens, or even building nests in witches' broom, a parasitic mistletoe growing on black spruce trees.

Songbirds nesting in the herbaceous and shrubby

portions of these wetlands include LeConte's and Lincoln's sparrow. Dead standing trees, resulting from either insect infestations, beaver flooding, or fires, provide nesting cavities for rare black-backed woodpeckers. Black-backed woodpeckers become locally common following one of these disturbances, only to disappear and move to another disturbed site within just a few years, as nesting and foraging conditions decline.

The dune-peatland complexes also provide habitat for birds with a more northern, boreal distribution, including rusty

blackbirds and palm warblers. Two other northern species, the white-winged and red crossbills, breed in mature stands of red pine on the narrow dune ridges.

These large peatlands are very important for small mammals like the snowshoe hare, and for large mammals like wolf, bear, and moose as well. With some of the lowest road densities in the state, bear and wolf are at home in these vast peatlands. Moose, recently reintroduced to the Upper Peninsula of Michigan, are also occasionally sighted within these peatlands.

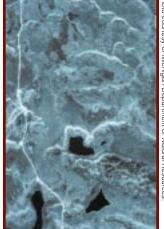


Sandhill crane (Grus canadensis)



Typical peatland within complex of transverse dunes

Harold Malde



Color-infrared aerial photograph of glacial Lake Algonquin bay with transverse dune ridges, Rámsey-Lost Lakes

Dune Threats

Both the ecological importance and recreational value of Michigan's sand dunes are well recognized. Unfortunately, there are also numerous threats to the dunes, ranging from degradation of the dunes by residential and recreational uses to complete elimination by mining. Among the threats identified along Michigan's coastal dunes, the following are among the most wide spread or severe:



These condominiums result in the destruction of forested dune and provide easy shoreline access for ORVs.

- Exotic (introduced non-native) plants and animals.
- Off-road vehicles (ORVs)
- Pedestrian recreational overuse
- Residential development
- Sand mining and other industrial development



A highway and driveways cross this dune and swale complex, altering the hydrology.

EXOTIC PLANTS & ANIMALS

Exotic plants are a widespread threat to dunes.



Bladder campion (Silene vulgaris).



Silver poplar (Populus alba).

ne widespread exotic plant is spotted knapweed, which colonizes open habitat, often spreading along roadway corridors. It forms dense patches, resulting in stabilization of blowing sand, thus reducing habitat for rare species like Pitcher's thistle, which requires open, moving sand for its establishment and survival. Another plant that similarly stabilizes open sand dunes is baby's-breath. Both of these plants can be extremely difficult to eliminate once they have established, since their seed can persist in the sand, gradually germinating over

several years. Baby's-breath forms large taproots, up to several feet long, making manual removal difficult. Other herbaceous plants commonly invading the open dunes include bouncing bet, bladder campion, Canada bluegrass, autumn olive, scots pine, and smooth brome grass.

Still other plants have been purposely planted on the dunes by land owners to stabilize the dunes, especially black pine, Lombardy poplar, and white poplar. Black pine has begun to reproduce by seed on some of the state parks, causing a costly management problem. Both Lombardy and white poplar reproduce vegetatively, producing open clones in the case of Lombardy poplar, and very dense clones for white poplar. Once trees have established on the dunes, the general public is sometimes opposed to their removal, even though these exotics may threaten populations of rare endemic dune plants.

To date, there are many less exotic animals than plants adversely impacting the dune environment. A recent arrival to the sandy shoreline is the zebra mussel. In bays of the Great Lakes, zebra mussel

has been reported to cause chemical changes, resulting in increased levels of bluegreen algae. While the effects on the sand beach have not yet been fully evaluated, the tremendous numbers of shells cannot help but alter some aspects of the dune ecosystem. These colorful shells often form windrows on the beach following storms, and can result in severe lacerations to the bare feet of beach-goers, especially children.

Another potential exotic threat is a beetle that has been introduced to control an exotic species of thistle. There are indications that the beetle may also feed on federally-threatened Pitcher's thistle.




Baby's-breath (Gypsophila paniculata).



Lombardy poplar (Populus nigra var. italica).

ORVS & OVERUSE

Degradation: ORV's and Recreational Overuse



he effect of off-road vehicles and, in some cases, overly heavy pedestrian use have been well documented on the dunes. Probably the most dramatic example of off-road vehicle use is Silver Lake State Park, where extreme levels of use have eliminated almost all vegetation from a large portion of the dunes, creating conditions that we associate with the most barren, extreme desert environments. Studies done using aerial photos taken over a period of fifty vears document the effect of off-road vehicles at both **Sleeping Bear Dunes** National Lakeshore and Grand Sable Dunes (Pictured Rocks National Lakeshore). The Great Sleeping Bear

A visually pleasing boardwalk reduces the erosion at Hoffmaster State Park's Gillette Nature Center.

dune lost over half of its height from heavy vehicle use. Similarly, studies have shown that the amount of unvegetated sand increased dramatically at Grand Sable dunes as a result of vehicle and pedestrian uses.

Extreme pedestrian use has led to the development of boardwalks at some of the most heavily used parks. Boardwalks have been successful in reducing recreational erosion at several Michigan parks, including Hoffmaster and Warren Dunes State Parks.

Human degradation to the dunes takes many forms. Garbage and debris are widespread. Not only does refuse detract from the scenic beauty of the dunes, it can also be dangerous to wildlife. For example, shore birds can become entangled in plastic 6-pack holders or swallow the colorful remains of helium balloons and their attached ribbons. Helium balloons, purposefully or accidentally released along the shorelines from as far away as Wisconsin, are probably the most common debris found on the beach.



Dune buggy, Silver Lake State Park.



The "dune climb" at Sleeping Bear Dunes National Lakeshore. Heavy pedestrian traffic has resulted in almost complete elimination of vegetation.



A sample of balloon ribbons picked up along a short section of beach, Warren Dunes State Park.

Dennis Albert

RESIDENTIAL DEVELOPMENT

There is probably no more attractive place to drink morning coffee than from one's dining room perched atop a coastal dune, yet, in terms of the coastal environment, homes built within the dunes cause numerous problems.

Every home in the dunes requires a driveway, and each driveway or road creates a corridor for exotic plants to enter the dunes. As soon as



Indiscriminate condominium and home development along the shoreline resulted in the passage of Michigan's sand dune regulations.

the home is built, the open sand which was only slightly objectionable when tracked onto the picnic blanket, becomes a major irritation,



Erosion during high water periods can result in major property loss for those who built their homes too close to coastal bluffs.

and a lawn is soon planted. Soon, blue grass, other lawn grasses, and accompanying weeds such as dandelion and smooth brome, become troublesome exotic pests on the open dune. When the sand begins burying the deck, swimming pool, or living room windows, the lawn is followed by a protective barrier of black pine or Lombardy poplar, providing yet another set of dune invaders.

Blowing and eroding sand limits appropriate locations for road and driveway construction. State and local zoning restrict driveway construction to slopes less than 33 percent, but widespread violation of these ordinances is common.



This home along southern Lake Michigan was destroyed during the high-water period of the late 1980s.

Home construction on sand dunes can be a risky and an expensive venture. Sand dunes are by definition unstable. Increased activity, either in the form of human disturbance to dune plants or climatic disturbances, can result in rapid destabilization of the dunes, resulting in rapid sand movement. It is not unusual during a study of coastal residential areas to encounter homes whose foundations have been eroded by bluff erosion or

homes, swimming pools, or driveways buried by sand. Even the forested dunes can be a very risky place to build, as was demonstrated by a windstorm in late spring of 1998. The storm caused extensive property damage within the dunes near Muskegon, when thousands of uprooted trees destroyed roofs, blocked roads and driveways, and damaged cars. There have been recent, severe storms along the northern Lake Michigan shoreline as well, with large white pine and red pine especially prone to wind damage.

Residential development can also seriously degrade linear dune (dune and swale) complexes. To access the shoreline, where most residential development occurs within these complexes, a series of driveways are built crossing the entire series of dunes and swales, resulting in severe degradation of the drainage conditions within the swales. Swales that previously provided abundant wildlife habitat, become a series of cat-tail- or purple loosestrifechoked, stagnant ponds. Homes built close to the shoreline often stabilize foredunes. Habitat for threatened endemic species like the Lake Huron locust, Pitcher's thistle, dwarf lake iris, Houghton's goldenrod, and Lake Huron tansy is destroyed or degraded by alteration of habitat or the introduction of exotic plants like baby's-breath, spotted knapweed, or Kentucky blue grass.



odd Thompsor



A highway and driveways cross this dune and swale complex, altering the hydrology

Creative fantasy becomes coastal debris when Great Lakes waters rise

OTHER DEVELOPMENT

In the recent past, coastal dunes were an extremely important source of sand for industrial uses.



ne of the most significant industrial uses of dune sand was for creating foundry casting molds. Michigan's automobile industry relied extensively on sands from the Lake Michigan shoreline until the 1980s when public pressure forced the industry to find other sources of sand. As our need for sand continues, inland sands have proved to be an economically viable sand source, somewhat reducing the pressure on our coastal dunes. Other industrial uses of sand include road construction and winter road treatment, construction fill, and glass production. In the Muskegon area, glass manufacturing resulted in the complete removal of some coastal dunes. Sand mining continues in many Great Lakes coastal areas.

Agricultural and residential development behind the dunes reduces the value for wildlife species like the eastern box turtle or nesting songbirds. Rosy Mound, southern Lake Michigan.

Presently, one of the first dune restoration projects is underway at a sand mining site adjacent to Grand Mere State Park, near Bridgeman. Other sand mining sites have been stabilized rather than restored, using the ponds or lakes created during mining operations as focal points for golf courses or condominium complexes.

Golf course development linked to luxury homes or condominiums often destroys the ecological integrity of sand dunes. Most golf courses replace dune grasses with turf grasses, both eliminating habitat for native dune species and introducing exotic plants into the dune ecosystem. Forest vegetation is often removed, altering the micro-climate, which can result in dune destabilization. In recent years there was a dramatic example of the disastrous effects of such an alteration of dune habitat, when forest removal, hydrological manipulations, and turf-grass establishment along a dune bluff resulted in tremendous levels of erosion and ultimately also the loss of the scenic green.



Sand mining along southern Lake Michigan.

SAND DUNE REGULATIONS

The Sand Dunes Protection and Management Program, as part of the Natural Resources and Environmental Protection Act, 1994 PA 451, is in place to protect dunes from residential, commercial, and industrial uses.

and dune regulations were enacted by the state of Michigan to protect dunes that were not publicly owned from indiscriminate development. Seventy thousand acres of shoreline along Lake Michigan and Lake Superior were designated and mapped by the Michigan Department of Natural Resources as "critical dune areas". These areas are mapped in the Atlas of Critical Dunes (1989). Critical dune areas include, but are not limited to, all barrier dunes along the shoreline, both open and forested dunes. Parabolic, perched, and linear dunes are included within the "critical dune areas" designation.

Not only do the sand dune regulations identify the dunes

being regulated, they also restrict certain activities within the dunes. Construction of structures, roads, and driveways is now restricted on steep slopes (over 33%) to reduce dune destabilization. Before the regulations were enacted, construction of homes on steep slopes and unstable, open dunes was common.

Home or condominium construction along the shoreline periodically results in the loss of structures, especially during high-water periods, when dune and shoreline bluff erosion can be quite rapid. The loss of structures can be quite costly to the landowner. Attempts to save homes by building jetties or other shoreline structures result in the disruption of a long-shore currents and sediment transport, sometimes negatively affecting nearby properties.

While current regulations have resulted in reduced degradation of Michigan's sand dunes, development pressure remains high. The density of development in many dune areas has been

very high, resulting in loss of many ecological values. While regulations provide some protection for the dunes, development of the adjacent, flatter sand lake plain has been even more intense. In many places, there is no natural vegetation to provide a buffer between the dunes and the adjacent urban, industrial, or agricultural lands. This buffering is critical for the survival of many of the plants and animals utilizing the dunes. Lack of buffer is even seen at some of the state's premier parks, where homes, golf courses, and even sand mining operations are within easy view of the parks. Unfortunately, sand dune regulations have not eliminated this intensive development, as demonstrated at Hoffmaster State Park, where new homes on the foredune extend to within a few hundred feet of the park. Such development visually detracts from the park's beauty and can provide easy access for off-road vehicle trespass into the parks.

DUNES IN MICHIGAN - LOWER PENINSULA



Remember that dune habitats are fragile and easily damaged by human activities. Please use boardwalks or special viewing platforms when available.

0121		Dun Swale C (Linear	omplex		abolic ines		ched nes	Trans Dur	
			North	South	North	South	North	South	North
1.	Grand Beach	Х							
	Warren Dunes State Park			Х					
3	Grand Mere State Park			Х					
4	Van Buren State Park			Х					
-	Saugatuck State Park			Х					
	Holland State Park			Х					
7.	Rosy Mound State Park			Х					
8.	Hoffmaster State Park*			Х					
	Muskegon State Park*			Х					
10.	Duck Lake State Park			Х					
11.	Meinert County Park				Х				
12.	Benona Township Park				Х				
13.	Silver Lake State Park				Х				
14.	Charles Mears State Park				Х				
15.	Ludington State Park*				Х				
16.	Nordhouse Dunes Wilderness Area (USFS)				Х				
17.	Orchard Beach State Park				Х				
18.	Sleeping Bear Dunes National Lakeshore*		X				X		
19.	Manitou Islands; Sleeping Bear Dunes N. L.		X				Х		
20.	South Fox Island						Х		
21.	Leland Municipal Beach		Х		Х				
22.	Leelanau State Park				Х				
23.	Fishermans Island State Park		Х						
24.	Petoskey State Park				Х				
25.	Beaver Island (MI DNR)		Х		Х				
26.	High Island (State Wildlife Research Area)						Х		
27.	Garden Island (MI DNR)		Х						
28.	Hog Island (MI DNR)		Х						
29.	Wilderness State Park		X		Х				
30.	Trail's End Bay (Twp. Park)		Х						
31.	Lakeport State Park	Х							
32.	Vassar and Tuscola State Game Areas							Х	
33.	Gratiot-Saginaw State Game Area							Х	
34.	Au Sable State Forest							Х	
35.	Port Crescent State Park	X							
36.	Albert E. Sleeper State Park	Х							
37.	Fish Point Wildlife Area	Х							
	Tobico State Game Area	Х							
39.	Pointe Au Gres (MI DNR)		Х						
-	Tawas Point State Park		X						
	Negwegon State Park		X						
	Misery Bay (MI DNR)		X						
	Thompsons Harbor State Park		X						
	Hoeft State Park		X						
-	Cheboygan State Park		X						
46.	Point Catosh, Bois Blanc Island (MI DNR)		Х						

SAND DUNES ON PUBLICLY-OWNED LANDS OR PRIVATE NATURE PRESERVES IN LOWER MICHIGAN

Codes:

Bolded sites are excellent examples of dune types with easy access.

DUNES IN MICHIGAN - UPPER PENINSULA

Remember that dune habitats are fragile and easily damaged by human activities. Please use boardwalks or special viewing

platforms when available.

83 82

84

80⁷⁹

78

61

85

		-		
		~		
				5
				5
	Dune &			2
	Swale Complex (Linear Dunes)	Parabolic Dunes	Perched Dunes	Transverse Dunes
	(Enical Dunes)	Duites	Duites	Dulles
47. De Tour State Park	X			1
47. De Tour State Park 48. St. Martin Bay (USFS	X			600
48. St. Martin Bay (USFS 49. Horseshoe Bay (USFS Wilderness Area)	X			
50. Pointe aux Chenes (USFS)	X	X		
51. Brevoort Lake (USFS)	X	Λ		
51. Brevoort Lake (USFS) 52. Big Knob State Forest Campground	X			
53. Seiners Point to Point Patterson (MI DNR)	X			<u> </u>
54. Seul Choix Point West (MI DNR)	X			
55. Thompson State Roadside Park (MI DNR)	X			<u> </u>
56. Portage Bay (MI DNR)	X			
57. Sucker Lake (MI DNR)	X			
58. Fishdam River (USFS)	X			<u>.</u>
59. Ogontz Bay (USFS)	X			
60. Wedens Bay (USFS)	X			
61. Wells State Park	X			<u>.</u>
62. Ramsey-Lost Lakes (USFS)	Λ			X
63. Indian Lake North (MI DNR)				X
64. Seney National Wildlife Refuge				<u> </u>
65. Monocle Lake (USFS)	X		X	Λ
66. Pendills Bay (USFS)	X		Λ	
67. Tahquamenon Bay (USFS)	X			
67. Tanquamenon Bay (USFS) 68. Whitefish Point (MI DNR)	X			
uo. vymiumism romit (IVII DINK)	Λ			

SAND DUNES ON PUBLICLY-OWNED LANDS OR PRIVATE NATURE PRESERVES IN UPPER MICHIGAN



	Dune & Swale Complex (Linear Dunes)	Parabolic Dunes	Perched Dunes	Transverse Dunes
69. Tahquamenon Falls State Park	X			X
70. Swamp Lakes (Preserve: The Nature Conserva	ncy)			Х
71. McMahon Lake(MI DNR and Nature Conserva	ancy Preserve)			Х
72. Two-Hearted River Mouth	Х	Х		
73. Muskallonge Lake to Grand Marais (MI DNR)	Х			Х
74. Grand Sable Dunes (Pictured Rocks Nat'l. I			Х	
75. 12-Mile Beach (Pictured Rocks Nat'l. Lakesho	ore) X			
76. Grand Island (USFS Federal Recreation Are	ea) X			
77. Au Train Bay (USFS and MI State Roadside Pa	ark) X			
78. Little Presque Isle (MI DNR)	Х			
79. Pequaming (MI DNR and TWP. Park)	Х			
80. Baraga State Park	Х			
81. Traverse Bay County Park	Х			
82. Eagle Harbor (Michigan Nature Association Pr	reserve) X	Х		
83. Great Sand Bay (Michigan Nature Association	Preserve)		Х	
84. F. J. McLain State Park	Х			
85. Sleeping Bay and Misery Bay (MI DNR)	Х			

Codes:

Bolded sites are excellent examples of dune types with easy access.

* Interpretative Services Available.

REFERENCED SPECIES: COMMON AND LATIN

PLANTS OF THE DUNES AND ASSOCIATED WETLANDS REFERENCED IN REPORT

Common Name	Latin Name	Common Name	Latin Name	Common Name	Latin Name
American beech	Fagus grandifolia	Eastern hemlock	Tsuga canadensis	Red oak	Quercus rubra
Aspen, big-toothed	Populus grandidentata	Grass-pink	Calopogon tuberosus	Red anemone	Anemone multifida
Aspen, trembling	Populus tremuloides	Ground juniper	Juniperus horizontalis	Red pine	Pinus resinosa
Baby's-breath	Gypsophila paniculata	Hairy puccoon	Lithospermum caroliniense	Round-leaved orchid	Amerorchis rotundifolia
Balsam fir	Abies balsamea	Harebell	Campanula rotundifolia	Rue anemone	Anemonella thallictroide:
Balsam poplar	Populus balsamifera	Hepatica	Hepatica americana,	Rush	Juncus sp.
Basswood	Tilia americana		H. acutiloba	Sand cherry	Prunus pumila
Beach pea	Lathyrus japonicus	Houghton's goldenrod	Solidago houghtonii	Sand reed grass	Calamovilfa longifolia
Bearberry	Arctostaphylos uva-ursi	Huckleberry	Gaylussacia baccata	Sassafras	Sassafras albidum
Bishop's cap	Mitella diphylla	Indian paintbrush	Castilleja coccinea	Sea rocket	Cakile edentula
Black pine	Pinus nigra	Jack pine	Pinus banksiana	Seaside spurge	Euphorbia polygonifolia
Black spruce	Picea mariana	Jack-in-the-pulpit	Arisaema triphyllum	Sedge	Carex sp.
Black oak	Quercus velutina	Labrador tea	Ledum groenlandicum	Silver poplar	Populus alba
Bloodroot	Sanguinaria canadensis	Lake Huron tansy	Tanacetum huronense	Solomon's seal	Polygonum pubescens
Blueberry	Vaccinium spp.	Lapland buttercup	Ranunculus lapponicus	Speckled alder	Alnus rugosa
Bog rosemary	Andromeda glaucophylla	Leatherleaf	Chamaedaphne calyculata	Spotted knapweed	Centauria maculata
Bog laurel	Kalmia polifolia	Little bluestem	Schizachyrium scoparius	Spring-beauty	Claytonia virginica
Bracken fern	Pteridium aquilinum	Marram grass	Ammophila breviligulata	Squirrel-corn	Dicentra canadensis
Bugseed	Corispermum hyssopifolium	Marsh-marigold	Caltha palustris	Star flower	Trientalis borealis
Bulrush	Scirpus sp.	May-apple	Podophyllum peltatum	Sugar maple	Acer saccharum
Bunchberry	Cornus canadensis	Meadowsweet	Spiraea alba	Swamp-laurel	Kalmia polifolia
Butterfly weed	Asclepias tuberosa	Michigan holly	Îlex verticillata	Sweet gale	Myrica gale
Butterwort	Pinguicula vulgaris	Moonwort	Botrychium mormo,	Tamarack	Larix laricina
Clustered broom rape	Orobanche fasciculata		B. acuminatum,	Trout lily	Erythronium americanum
Common juniper	Juniperus communis		B. hesperium	Virginia meadow-beauty	Rhexia virginia
Common milkweed	Asclepias syriaca	Mountain holly	Nemopanthus mucronata	White camas	Zigadenus glaucus
Common trillium	Trillium grandiflorum	Nodding trillium	Trillium cernuum	White spruce	Picea glauca
Cottonwood (Eastern)	Populus deltoides	Osier dogwood	Cornus stolonifera	White pine	Pinus strobus
Cranberry	Vaccinium oxycoccos,	Pennsylvania sedge	Carex pensylvanica	Willow	Salix sp.
	V. macrocarpon	Pitcher-plant	Sarracenia purpurea	Winged Pigweed	Cycloloma atriplicifolia
Creeping juniper	Juniperus horizontalis	Pitcher's thistle	Cirsium pitcheri	Wormwood	Artemisia campestris
Dunewort	Botrychium campestre	Poison ivy	Toxicodendron radicans	Yellow violet	Viola pubescens
Dutchman's-breeches	Dicentra cucullaria	Poverty grass	Danthonia spicata		
Dwarf lake iris	Iris lacustris	Prairie phlox	Phlox pilosa		
Eastern white-cedar	Thuja occidentalis		· · ·		

ANIMALS OF THE DUNES AND ASSOCIATED WETLANDS REFERENCED IN REPORT

Common Name	Latin Name	Common Name	Latin Name	Common Name	Latin Name
Amphibians		Birds, continued		Insects – Dragonflies	
	Acris crepitans blanchardi	Ovenbird	Seiurus aurocapillus	Hine's emerald	Somatochlora hineana
Blue-spotted salamande	r Ambystoma laterale	Palm warbler	Dendroica palmarum	Insects – Grasshopper	s and Crickets
Fowler's toad	Bufo fowleri	Pine siskin	Carduelis pinus	Lake Huron locust	Trimerotropis huroniana
Northern leopard frog	Rana pipiens	Piping plover	Charadrius melodus	Insects - Wasps and H	ornets
Red-backed salamander		Prairie warbler	Dendroica discolor	Bald-faced hornet	Vespula maculata
Spring peeper	Pseudacris crucifer crucifer	Red crossbill	Loxia curvirostra	Spider (digger) wasps	Pompilidae (Family)
Arthropods - Spiders		Red-eyed vireo	Vireo olivaceus	Insects - Other	1 . 2/
Wolf spider	Lycosidae (Family)	Red-shouldered hawk	Buteo lineatus	Antlion	Myrmeleontidae (Family)
Birds		Rusty blackbird	Euphagus carolinus	Mammals	• • •
American bittern	Botaurus lentiginosus	Sanderling	Calidris alba	Beaver	Castor canadensis
American kestrel	Falco sparverius	Sandhill crane	Grus canadensis	Black bear	Ursus americanus
Bald eagle	Haliaeetus leucocephalus	Scarlet tanager	Piranga olivacea	Mink	Mustela vison
Black tern	Chlidonias niger	Sharp-shinned hawk	Accipiter striatus	Moose	Alces alces
Black-and-white warble	er Mniotilta varia	Sharp-tailed grouse	Tympanuchus phasianellus	Muskrat	Ondatra zibethicus
Black-backed	D: 11	Song sparrow	Melospiza melodia	Snowshoe hare	Lepus americanus
woodpecker	Picoides arcticus	Spotted sandpiper	Actitis macularia	White-tailed deer	Odocoileus virginianus
Black-billed cuckoo	Coccyzus erythropthalmus	White-winged crossbill	Loxia leucoptera	Wolf	Canis lupus
Black-throated green warbler	Dendroica virens	Wood thrush	Hylocichla mustelina	Reptiles	· · ·
Blackburnian warbler	Dendroica fusca	Woodcock, American	Scolopax minor	Black rat snake	Elaphe obsoleta obsoleta
Bluebird, eastern	Sialia sialis	Yellow rail	Coturnicops noveboracensis	Blue racer (snake)	Coluber constrictor
Broad-winged hawk	Buteo platypterus	Yellow-billed cuckoo	Coccyzus americanus	Eastern hognose snake	Heterodon platirhinos
Common loon	Gavia immer	Insects - Beetles		Eastern box turtle	Terrapene carolina
Common snipe	Gallinago gallinago	Ladybirds	Coccinellidae (Family)		carolina
Cooper's hawk	Accipiter cooperii	Tiger beetles	Cicindela scutellaris	Garter snake	Thamnophis spp.
Goshawk	Circus cyaneus	Insects – Butterflies an	d moths	Spotted turtle	Clemmys guttata
LeConte's sparrow	Ammodramus leconteii	Dune cutworm	Euxoa aurulenta		
Lincoln's sparrow	Melospiza lincolnii	Monarch butterfly	Danaus plexippus		
Merlin	Falco columbarius	Tiger Swallowtail	Papilio glaucus		
		White admiral	Limenitis arthemus		

EXOTIC PLANTS TABLE

COMMON EXOTIC PLANTS OF THE SAND DUNES

Common Name	Latin Name
Autumn olive	Elaeagnus umbellata
Baby's-breath	Gypsophila paniculata
Black locust	Robinia pseudoacacia
Bladder campion	Silene vulgaris
Bouncing bet	Saponaria officinalis
Bull thistle	Cirsium vulgare
Canada bluegrass	Poa compressa
Chicory	Cichorium intybus
Clover	Trifolium spp.
Dandelion	Taraxacum officinale
Goat's beard	Tragopogon sp.
Hawkweed	Hieracium caespitosum
Heal-all	Prunella vulgaris
Honeysuckle	Lonicera sp.
Lombardy popular	Populus nigra var. italica
Mossy stonecap	Sedum acre
Mullein	Verbascum thapsus
Ox-eye daisy	Chrysanthemum leucanthemum
Quack grass	Agropyron repens
Redtop	Agrostis gigantea
Scots pine	Pinus sylvestris
Smooth brome	Bromus inermus
Spotted knapweed	Centaurea maculosa
Tall fescue	Festuca arundinacea
Timothy	Phleum pratense
White sweet clover	Melilotus alba
White poplar	Populus alba
Wild carrot	Daucus carota
Yarrow	Achillea millefolium

RARE PLANTS & ANIMALS

	ARE I LANIS OF THE D	Dune & Swale Complex (Linear Dunes)		Parabolic Dunes		Perched Dunes		Transverse Dunes	
Common Name	Latin Name	South	North	South	North	South	North	South	North
Alga pondweed	Potamogeton confervoides								Х
American dune wild-rye	Elymus mollis		S		S		S		
American shore-grass	Littorella uniflora var. americana		S						Х
Auricled twayblade	Listera auriculata		S						
Bald-rush	Psilocarya scirpoides			М					
Beauty sedge	Carex concinna		M,H						
Black-fruited spike-rush	Eleocharis melanocarpa			М					
Blue wild-rye	Elymus glaucus						S		
Butterwort	Pinguicula vulgaris		M,H						
Calypso	Calypso bulbosa		M,H,S		M,S		M,S		
Canada rice-grass	Oryzopsis canadensis								X
Carey's smartweed	Polygonum careyi			М					
Climbing fumitory	Adlumia fungosa	Н		М	М				
Cross-leaved milkwort	Polygala cruciata			М					
Douglas's hawthorn	Crataegus douglasii		S				S		
Downy oat-grass	Trisetum spicatum						S		
Dunewort or prairie moonwort	Botrychium campestre						M,S		
Dwarf lake iris	Iris lacustris		H,M		М				1
Dwarf-bulrush	Hemicarpha micrantha		,		М				+
English sundew	Drosera anglica								X
Fascicled broom-rape	Orobanche fasciculata				М		М		
Frost grape	Vitis vulpina			М					-
Ginseng	Panax quinquefolius			M	М				
Hill's thistle	Cirsium hillii			M					-
Houghton's goldenrod	Solidago houghtonii		M,H		М				
Lake Huron tansy	Tanacetum huronense		M,H,S		M.S		M,S		+
Lapland buttercup	Ranunculus lapponicus		M						+
Meadow-beauty	Rhexia virginica			М					
Moonwort, acute-leaved	Botrychium acuminatum			141			S		
Moonwort, goblin	Botrychium mormo						S		
Moonwort, western	Botrychium hesperium						S		
Northern appressed clubmoss	Lycopodiella subappressa			М			5		X
Orange grass	Hypericum gentianoides			M					Λ
Panicled hawkweed	Hieracium paniculatum			M					-
Panicled screw-stem	Bartonia paniculata			IVI					x
Pinedrops	Pterospora andromedea		H,M,S		S				
Pitcher's thistle	Cirsium pitcheri	H,M	H.M	H,M	H.M	М	M.S		
Pumpelly's brome grass	Bromus pumpellianus	11,111	M,S	11,1v1	M,S	IVI	M,S M,S		
Ram's head lady's-slipper	Cypripedium arietinum		н,5		M		S S		
Rose or swamp mallow	Hibiscus moscheutos		11	М	191		3		+
Rose pink	Sabatia angularis			M					+
Round-fruited loosestrife	Ludwigia sphaerocarpa			M					+
Sand grass	Triplasis purpurea			M					+
Satiny willow	Salix pellita		S	IVI					
Sedge	Carex platyphylla		3	М					
				M					
Sedge Showy orchis	Carex seorsa			M					
	Galearis spectabilis			M					
Spotted pondweed Stitchwort	Potamogeton pulcher Stellaria longipes		M.S	IVI	M.S		M.S		+
	01		M,5	м	м,5		M,5		
Tall beak-rush	Rhynchospora macrostachya	п		М					+
Tall green milkweed	Asclepias hirtella	H	п						+
Tuberous Indian plantain	Cacalia plantaginea	Н	Н						+
Whorled mountain mint	Pycnanthemum verticillatum			М					
Wiegand's sedge	Carex wiegandii								X
Wild bean	Strophostyles helvula			М					+
Wild oatgrass	Danthonia intermedia		М						
Yellow ladies'-tresses	Spiranthes ochroleuca			M					
Zigzag bladderwort	Utricularia subulata			М					1

RARE PLANTS OF THE DUNES AND ASSOCIATED WETLANDS

Codes: H = Lake Huron, M = Lake Michigan, S = Lake Superior,

X = inland dunes (associated with glacial lake beds, often several miles inland from present Great Lake shorelines)

Bold indicates strong association between dune community and the plant or animal species.

AND NATURAL COMMUNITIES

RARE ANIMALS OF THE DUNES AND ASSOCIATED WETLANDS

6 N		Dune & Swale Complex (Linear Dunes) South, North		Parabolic Dunes		Perched Dunes		Transverse Dunes	
Common Name	Latin Name	South	North	South	North	South	North	South	North
AMPHIBIANS									
Blanchard's cricket frog	Acris crepitans blanchardi			М					
BIRDS									
Bald eagle	Haliaeetus leucocephalus	Н	M,H,S		M,S		M,S		X
Black tern	Chlidonias niger		S						
Black-backed woodpecker	Picoides arcticus		M,H,S						Х
Common loon	Gavia immer								X
Merlin	Falco columbarius						S		Х
Osprey	Pandion haliaetus		S,M,H						Х
Peregrine falcon	Falco peregrinus						М		
Piping plover	Charadrius melodus		M,H,S	М	М		M,S		
Tern, caspian	Sterna caspia				М		М		
Tern, common	Sterna hirundo	Н	Н		М		М		
Tern, Forester's	Sterna foresteri	Н							
Warbler, cerulean	Dendroica cerulea				М				
Warbler, prairie	Dendroica discolor			М	М		М		
INSECTS - BUTTERFLIES ANI	O MOTHS								
Aweme borer	Papaipema aweme		М						
Dune cutworm	Euxoa aurulenta			М					
Frigga fritillary	Boloria frigga		S						Х
Grizzled skipper	Pyrgus centaureae wyandot		Н						
INSECTS - CICADAS AND HOI	PPERS								
Spittlebug	Philaenarcys killa		М						
INSECTS - DRAGONFLIES	· · · · · · · · · · · · · · · · · · ·								
Hine's emerald	Somatochlora hineana		H.M						
Incurvate emerald	Somatochlora incurvata		S						X
INSECTS - GRASSHOPPERS A	ND CRICKETS								
Lake Huron locust	Trimerotropis huroniana	Н	M.H.S		M.H.S		M.S		
Pinetree cricket	Oecanthus pini		1 1-	М	, ,-		1-		
MAMMALS	1								
Moose	Alces alces								Х
Vole, prairie	Microtus ochrogaster			М					
Vole, woodland	Microtus pinetorum			M					
REPTILES									
Eastern fox snake	Elaphe vulpina gloydi		Н						
Turtle, eastern box	Terrapene carolina carolina			М	М				
Turtle, spotted	Clemmys guttata			M	191				
Turtle, wood	Clemmys guilaia Clemmys insculpta			141	М				
Turue, wood	Cremmys inscurptu				IVI				

Codes: H = Lake Huron, M = Lake Michigan, S = Lake Superior,

X = inland dunes (associated with glacial lake beds, often several miles inland from present Great Lake shorelines)

Bold indicates strong association between dune community and the plant or animal species.

RARE PLANT COMMUNITIES ASSOCIATED WITH DUNES AND DUNE WETLANDS

	Dune &							
	Swale Complex		Parabolic		Perched		Trans	verse
	(Linear Dunes)		Dunes		Dunes		Du	nes
Plant Community	South	North	South	North	South	North	South	North
Coastal plain marsh	М							
Lakeplain oak opening	Н							
Lakeplain wet prairie	Н							
Lakeplain wet-mesic prairie	Н							

Codes: H = Lake Huron, M = Lake Michigan, S = Lake Superior,

X = inland dunes (associated with glacial lake beds, often several miles inland from present Great Lake shorelines)

Bold indicates strong association between dune community and the plant or animal species.

RECOMMENDED DUNE LITERATURE

Atlas of Critical Dunes. Michigan Department of Natural Resources Land and Water Management Division. 1989. (now in Michigan DEQ)

A Field Guide to Great Lakes Coastal Plants. Walter J. Hoagman. Michigan Sea Grant Extension. 1994.

Discovering Great Lakes Dunes. Elizabeth Brockwell-Tillman and Earl Wolf. Michigan State University Extension, Michigan Sea Grant, and Gillette Natural History Association. 1998.

Dune Country: A Hiker's Guide to the Indiana Dunes. Glenda Daniel. Swallow Press. 1984. Dune Type Inventory and Barrier Dune Classification Study of Michigan's Lake Michigan Shore. William R. Buckler. Report of Investigation 23, Geological Survey Division, Department of Natural Resources. 1979.

Geology of Michigan. John A. Dorr, Jr. and Donald F. Eschman. University of Michigan Press. 1970.

Great Lakes Dune Ecosystems. Michigan State University Extension. 1998.

Grand Mere. Grand Mere Association. Kalamazoo Nature Center. 1973. Michigan's Sand Dunes. Steven E. Wilson. Pamphlet 7, Michigan Department of Natural Resources, Geological Survey Division.

Michigan Coastal Dunes: a heritage worth saving. Natural Heritage Program. Michigan Department of Natural Resources. Poster.

Sand Dunes of the Great Lakes. Edna and C. J. Elfont. Sleeping Bear Press. 1997.

Up and Down the Dunes. Emma Pitcher. Shirley Heinze Environmental Fund. 1987.



Arbogast, A. F., and W. L. Loope. 1999. Maximumlimiting ages of Lake Michigan coastal dunes: their correlation with Holocene lake level history. *Journal of Great Lakes Research* 25: 372-382.

Cowles, H. C. 1899. The ecological relations of the vegetation on the sand dunes of Lake Michigan. *Botanical Gazette* 27: 95-391.

Guire, K. E. and E. G. Voss. 1963. Distribution of distinctive plants in the Great Lakes region. *Michigan Botanist* 2: 99-114.

Hamze, S. I, and C. L. Jolls. 2000. Germination ecology of a federally threatened endemic thistle, *Cirsium pitcheri*, of the Great Lakes. *American Midland Naturalist* 143: 141-153. Lichtner, J. 1998. Primary succession and forest development on coastal Lake Michigan sand dunes. *Ecological Monographs* 68: 487-510.

Olson, J. 1958. Rates of succession and soil changes on southern Lake Michigan sand dunes. *Botanical Gazette* 119: 125-170.

Thompson, T. A. 1992. Beach-ridge development and lake-level variation in southern Lake Michigan. *Sedimentary Geology* 80: 305-318.

ACKNOWLEDGMENTS

Funding

This project was funded in part under the federal Coastal Zone Management Act of 1972, as amended, Office of Ocean and Coastal Resource Management. National Oceanic and Atmospheric Administration, U.S. Department of Commerce through the Michigan Coastal Management Program, Michigan Department of Environmental Quality. Additional funding was provided by the Michigan Chapter of The Nature Conservancy, the Michigan Nongame Program, the Office of the Great Lakes of the MI DEO, and the Coastal Program of the U.S. Fish & Wildlife Service.

Author

Dennis A. Albert

Design and Graphics

Chris VanWyck of Ciesa & Associates

Reference this publication as:

Albert, Dennis A. 2000. Borne of the Wind: An Introduction to the Ecology of Michigan Sand Dunes. Michigan Natural Features Inventory. 63p.

Contributors

Becca Boehm and Kevin Gardiner assisted with photo scanning. Elizabeth Brockwell-Tillman provided inspiration, enthusiasm, intimate knowledge of the dunes, and access to many State Parks photos. Phyllis J. Higman provided exotic plant tables. Maureen Houghton provided guidance, enthusiastic review, and photos. The Nature Conservancy provided access to their photo collection. Michael R. Penskar assisted with publication concept and layout, editing, and provided exotic plant tables. Mary L. Rabe assisted with publication concept and layout. Yvonne Rolandson provided access to graphics from the Nongame Poster and helpful editorial advice. Earl Wolf provided crosssectional diagrams, inspiration, many photos, and access to the State Parks photo files.

Photo Contributors

Dennis A. Albert, Betty Darling Cottrille, Powell Cottrille, Ted Cline (Photair, Inc.), Susan R. Crispin, David L. Cuthrell, Department of Environmental Quality staff, Jeff Dykehouse, David Ewert, James Harding, Janet Haas, Samara Hamze, Maureen Houghton, Ken Jacobsen, Jr., Dave Kenyon, Walter Loope, Harold E. Malde, Douglas Pearsall, Michael R. Penskar, Donald Petersen, Gary Reese, Todd Thompson, R. R. Torresen, David F. Wisse, Earl Wolf.

Editors

David Ewert, Christy Fox, Maureen Houghton, Robert Kavetsky (USFWS), Michael A. Kost, John T. Legge, Tracy Mehan, John J. Paskus, Michael R. Penskar, Laraine Reynolds, Suzanne Ridge, Yvonne Rolandson, Judith D. Soule, Earl Wolf.

Michigan Natural Features Inventory Mason Building Box 30444 • Lansing, MI 48909-7944 Phone: 517-373-1552

Front Cover: Nordhouse Dunes. Photo by David F. Wisse Back Cover: Aerial photo by Ted Cline (Photair, Inc.) Child and box turtle. Photo courtesy of Earl Wolf





Michigan Natural Features Inventory









