Douglas P. Scott, Director



Nonhazardous Solid Waste Management and Landfill Capacity in Illinois: 2004





Nonhazardous Solid Waste Management And Landfill Capacity In Illinois: 2004

Reporting period for waste disposal: Jan. 1 to Dec. 31, 2004 Reporting date for landfill capacity: Jan. 1, 2005

This report has been prepared for the Governor of the State of Illinois and the General Assembly in accordance with Section 4 of the Illinois Solid Waste Management Act.

Illinois Environmental Protection Agency
Bureau of Land
Division of Land Pollution Control
Waste Reduction and Compliance Section

1021 North Grand Avenue East P.O. Box 19276 Springfield, IL 62794-9276

December 2005

IEPA/BOL/05-004

Contents

Additional Information and Acknowledgements	vii
Photo Credits	viii
Preface	ix
How to Use the Illinois EPA Landfill Capacity Report	x
Executive Summary	xi
Introduction	1
Maps	17
Region One: Northwestern Illinois	R1.1
Region Two: Chicago Metropolitan	R2.1
Region Three: Peoria/Quad Cities	R3.1
Region Four: East Central Illinois	R4.1
Region Five: West Central Illinois	R5.1
Region Six: Metropolitan East St. Louis	R6.1
Region Seven: Southern Illinois	R7.1
Appendix A: Solid Waste Landfill Owners and Operators: Alphabetic by Facility	A1
Appendix B: Solid Waste Landfill Owners and Operators: Alphabetic by County	B1
Appendix C: Solid Waste Landfills Ranked by Waste Received: 2004	C1
Appendix D: Solid Waste Landfills Ranked by Remaining Capacities; as of Jan. 1, 2005	D1
Appendix E: Solid Waste Transfer Station Owners and Operators: Alphabetic by Facility	E1
Appendix F: Solid Waste Transfer Station Owners and Operators: Alphabetic by County	F1
Appendix G: Solid Waste Transfer Stations Ranked by Waste Received: 2004	G1
Appendix H: Landscape Waste Compost Facility Owners and Operators: Alphabetic by Facility	H1
Appendix I: Landscape Waste Compost Facility Owners and Operators: Alphabetic by County	I1
Appendix J: Landscape Waste Compost Facilities Ranked by Waste Received: 2004	J1
Appendix K: Contact List for Solid Waste Planning and Recycling: Alphabetic by County	K1
Appendix L: Adoption Dates and Updates of Solid Waste Management Plans: Alphabetic by County	L1
Appendix M: Municipal Waste Generation and Recycling: Alphabetic by County	M1

Maps and Tables

State Solid Waste Surcharge Fees	2
National Figures for 2003 Reported by US EPA	4
State of Origin of Wastes Received at Illinois Landfills in 2004	5
Illinois Landfills: Waste Accepted in 2004 Versus 2003	5
Illinois Landfills: Remaining Capacities Jan. 1, 2005 Versus Jan. 1, 2004	6
Waste Disposed and Landfill Capacity Per Capita; Landfill Life Expectancy	6
Statewide Landfill Capacity is Abundant Despite Same Number of Facilities	7
New Facilities Permitted to Expand or be Upgraded in 2004	8
Municipal Waste Management in Illinois: 2004	8
Municipal Waste Generated & Recycled	9
Compost Facilities: Waste Handled in 2004	10
Transfer Stations: Waste Handled in 2004	11
Local Agencies Delegated to Inspect Pollution Control Facilities for the Illinois EPA (map)	17
Illinois Landfills, 2004 (map)	19
Landfills Receiving Waste from Other States in 2004 (map)	21
Illinois Environmental Protection Agency Administrative Regions (map)	23
Region One: Landfills and Transfer Stations in 2004 (map depicting capacity gains or losses)	R1.1
Region One: Landfills: Waste Accepted 2004; Remaining Capacities Jan. 1, 2005	R1.2
Region One: Transfer Stations: Waste Handled 2004	R1.3
Region One: Compost Facilities: Waste Accepted 2004	R1.4
Region One: Municipal Waste Recycled	R1.4
Region Two: Chicago Metro Area Landfills and Transfer Stations in 2004 (map)	R2.0
Region Two: Landfills: Waste Accepted 2004; Remaining Capacities Jan. 1, 2005	R2.3
Region Two: Solid Waste Statistics	R2.3
Region Two: Transfer Stations: Waste Handled 2004	R2.6
Region Two: Compost Facilities: Waste Accepted 2004	R2.6
Region Two: New Chicago Metro Area Transfer Stations 2002-2004	R2.6
Region Two: Municipal Waste Recycled	R2.7
Region Three: Landfills and Transfer Stations in 2004 (map depicting capacity gains or losses)	R3.1
Region Three: Landfills: Waste Accepted 2004; Remaining Capacities Jan. 1, 2005	R3.2
Region Three: Transfer Stations: Waste Handled 2004	R3.3
Region Three: Compost Facilities: Waste Accepted 2004	R3.4
Region Three: Municipal Waste Recycled	R3.4
Region Four: Landfills and Transfer Stations in 2004 (map depicting capacity gains or losses)	R4.1
Region Four: Landfills: Waste Accepted 2004; Remaining Capacities Jan. 1, 2005	R4.2
Region Four: Transfer Stations: Waste Handled 2004	R4.3
Region Four: Compost Facilities: Waste Accepted 2004	R4.3
Region Four: Municipal Waste Recycled	R4.4

Maps and Tables

Region Five: Landfills and Transfer Stations in 2004 (map depicting capacity gains or losses)	R5.1
Region Five: Landfills: Waste Accepted 2004; Remaining Capacities Jan. 1, 2005	R5.2
Region Five: Transfer Stations: Waste Handled 2004	R5.3
Region Five: Compost Facilities: Waste Accepted 2004	R5.3
Region Five: Municipal Waste Recycled	R5.4
Region Six: Landfills and Transfer Stations in 2004 (map depicting capacity gains or losses)	R6.1
Region Six: Landfills: Waste Accepted 2004; Remaining Capacities Jan. 1, 2005	R6.2
Region Six: Transfer Stations: Waste Handled 2004	R6.3
Region Six: Compost Facilities: Waste Accepted 2004	R6.4
Region Six: Municipal Waste Recycled	R6.4
Region Seven: Landfills and Transfer Stations in 2004 (map depicting capacity gains or losses)	R7.1
Region Seven: Landfills: Waste Accepted 2004; Remaining Capacities Jan. 1, 2005	R7.2
Region Seven: Transfer Stations: Waste Handled 2004	R7.3
Region Seven: Compost Facilities: Waste Accepted 2004	R7.3
Region Seven: Municipal Waste Recycled	R7.4

Additional Information and Acknowledgements

How to Obtain Additional Information

To learn more about municipal solid waste landfills, transfer stations or compost facilities in Illinois, please call 217-785-8604, or write to:

Illinois Environmental Protection Agency Bureau of Land Division of Land Pollution Control Waste Reduction and Compliance Section P.O. Box 19276 Springfield, IL 62794-9276

Our Internet address is http://www.epa.state.il.us

When using courier services (UPS, Airborne, etc.), please use the following street address and zip code:

1021 North Grand Avenue East Springfield, IL 62702

Acknowledgements

This document is produced and published by the Illinois Environmental Protection Agency, Douglas P. Scott, Director. Primary Editor was Ellen Robinson of the Waste Reduction and Compliance Section, Bureau of Land.

The report is printed in the Agency's print shop. Many thanks to Tom Davis who provided publishing advice to the Primary Editor. Dennis McMurray and Nina Dugger provided editing. Excellent typing and design was provided by Judy Brubaker, the Section's administrative support. Photos were chosen by Ellen Robinson and Tom Hubbard. Poems and the poster were from fifth and sixth graders from Illinois schools who won our 2003-2004 contest. Full length, fold-out State of Illinois and Chicago Metropolitan area maps were designed by Ted Prescott using GIS software.

Illinois EPA Bureau of Land personnel contributed their time and expertise to the development of this publication. Computer data calculation was provided by Darrel Watkins. Assistance with technical matters regarding permitting and inspecting was provided by Gary Cima and Gary Steele. Neelu Lowder of the Remedial Project Management Section provided information about our abandoned landfill program. Todd Marvel is our used tire expert.

The Agency also wishes to thank the staff of the 18 delegated counties, plus Ambraw Valley Solid Waste Agency and the City of Chicago who inspect and have first-hand knowledge of approximately 50 percent of the landfills, transfer stations and compost sites covered in this report. Staff from our seven regional offices and delegated partners are responsible for inspecting all Agency-permitted waste management facilities.

Photo Credits

Cover Photo: The footprint of Southern Illinois Regional Landfill, DeSoto, expanded horizontally by

143.5 acres in 2004. Landfill inspectors monitor the process of cell construction, such as the installation of the leachate collection system. After construction quality testing, the landfill operator will ask Illinois EPA for permission to begin accepting waste in the cell. Photo by Don Terry, Inspector, Jackson County Health Department, Murphysboro

Page 1 Windrows at compost sites are aerated regularly using mechanized equipment thereby

avoiding most problems with odor. Photo of BFI Modern Landfill Compost Facility Site #2, Belleville, by Chuck Schaeffer, formerly of St. Clair County Health Department, Belleville

Region 1: Poem: "Put Waste in Its Place" by Kora Bestold, student, Oak Grove East School,

Bartonville

Region 2: Photo of Countryside Landfill, Grayslake, by Ralph Pergams, Environmental Protection

Specialist, Lake County Health Department and Community Health Center, Waukegan

Region 3: Photo of Indian Creek Landfill #2, Hopedale, by Ron Mehalic, Environmental Protection

Specialist, Illinois EPA, Peoria Regional Office

Region 4: Poem: "Trash Could Ruin Us All!" by Kelsey Swindle, student, Lisle Junior High School,

Lisle

Region 5: Photo of Sangamon Valley Landfill, Springfield, by David Farley, manager of Sangamon

Valley Landfill, Inc.

Region 6: Photo of BFI Modern Landfill Compost Facility Site #2, Belleville, by Chuck Schaeffer,

formerly of St. Clair County Health Department, Belleville

Region 7: Essay: "Waste on Earth" by Kim Whitfield, student, Oak Grove East School, Bartonville

Landfills

Appendices A-D: Photo of Prairie View Recycling and Disposal Facility, Joliet, by Joan O'Keefe,

Environmental Enforcement Officer, Will County Land Use Department Waste Services

Division, Joliet

Transfer Stations

Appendices E-G: Photo of Hooker Street Transfer Station, Chicago, by Ellen Robinson, Project Manager,

Illinois EPA, Springfield Headquarters

Compost Sites

Appendices H-J: Photo of BFI Modern Landfill Compost Facility Site #2, Belleville, by Chuck Schaeffer,

formerly of St. Clair County Health Department, Belleville

Solid Waste Planning & Recycling

Appendices K-M: Poster: "Pitch in - Put Waste in its Place" by Adrienne Strohm, student, North

Elementary School, Marshall

Preface

he capacity remaining in Illinois landfills increased 46.2 percent. The available space is more than adequate and should serve our residents for at least another 18 years. In this, the Agency's 18th annual report on landfill disposal and available landfill capacity in Illinois, we report to you not only the remaining capacity, but many other useful facts about landfills and pollution control facilities throughout the state.

Since its inception in 1970, the Illinois EPA has overseen the development and operation of a productive system of modern sanitary landfills. The Agency continues to ensure that these facilities meet the strictest disposal standards in history, and that they are engineered to be fully protective of human health and the environment, especially where it concerns any possibility of groundwater contamination.

In 2004, the number of active landfills in Illinois accepting waste was 52. Years of waste disposal remaining for these landfills, however, varied tremendously from region to region; ranging from 11 years in the Chicago Metropolitan area to 58 years in Southern Illinois.

During 2004, Indian Creek Landfill #2, Hopedale, received a significant modification permit and re-opened. Two new landfills opened in early 2004: these were Prairie View Recycling and Disposal Facility, Wilmington and Perry Ridge Landfill, DuQuoin. Two other landfills are under development in Atkinson and Marion.

Six landfills that expanded during 2004 include Envirofil of Illinois Inc, Macomb; Livingston Landfill, Pontiac; Onyx Orchard Hills Landfill Inc., Davis Junction; Saline County Landfill, Harrisburg; Southern Illinois Regional Landfill, DeSoto; and Winnebago Reclamation Services, Rockford. Additionally, on June 6, 2005 Roxana Landfill Authority, Roxana, was permitted to expand.

In 2004, 98 active transfer stations and 40 active compost facilities are available to help manage waste generated in Illinois.

Inspections of waste management facilities are conducted by personnel from Illinois EPA's seven regional field offices and our delegated partners. Our delegated partners include 18 counties, Ambraw Valley Solid Waste Agency and the City of Chicago have been delegated the authority to inspect landfills, transfer stations and compost sites in their jurisdictions, and investigate citizen complaints about illegal dumping of waste.

The Illinois EPA hopes you will find this information useful and instructive and welcomes your comments and suggestions as to how it may be improved.

Douglas P. Scott Director Illinois EPA



How to Use the Illinois EPA Landfill Capacity Report

Nonhazardous Solid Waste Management and Landfill Capacity in Illinois is Illinois EPA's annual report describing the management of nonhazardous municipal solid waste by the State's solid waste landfills, transfer stations and compost facilities. The report is divided into sections representing Illinois EPA's administrative regions. Region 1 includes Northwestern Illinois counties; Region 2 includes Chicago Metropolitan counties; Region 3 includes Peoria/Quad Cities area counties; Region 4 includes East Central Illinois counties; Region 6 includes Metropolitan East St. Louis area counties; and Region 7 includes Southern Illinois counties.

Each regional section includes newly designed specification pages describing the chief physical characteristics of each landfill. Provided are: its location and hours of operation, tipping fee, quantities of wastes received for the last three years, the landfill's certified remaining capacity (in gate cubic yards) for the last two reporting dates, solid waste management fees paid in 2004, the Agency regional field office or delegated local authority that inspects the facility, and the name, address and phone number of the landfill's owner and operator. Similar, but scaled down specification pages, are included for each transfer station. In all, this report includes details of 57 landfills, 103 transfer stations and 47 compost facilities. Those sites included were permitted to and accepted some waste in 2002, 2003 and/or 2004.

Landfill details are found in Appendices A through D; transfer station details are found in Appendices E through G; landscape waste compost facility information is found in Appendices H through J; the contact list for local (county) solid waste planning and recycling coordinators is found in Appendix K; in Appendix L, information is found about updated local (county) solid waste plans; and information about local municipal waste generation and recycling is found in Appendix M.

Additionally, this 18th edition of the report contains a state map designed with GIS software showing locations of Illinois landfills. A Chicago Metropolitan area map also shows the locations of transfer stations in addition to the location of landfills.



Executive Summary

HIS IS THE ILLINOIS EPA'S 18TH ANNUAL REPORT describing the management of nonhazardous municipal solid waste by the state's solid waste landfills, transfer stations and compost facilities.

The report is divided into sections representing Illinois EPA administrative regions. Each regional section includes specification pages describing the chief physical characteristics of each landfill.

Provided in this report are each facility's location and hours of operation, tipping fee, quantities of wastes received for the last three years (2002, 2003 and 2004), in both gate cubic yards and gate tons; the landfill's certified remaining capacity for the last two reporting dates Jan. 1, 2004, and Jan. 1, 2005, in gate cubic yards; solid waste management fees paid to the State in 2004; the Agency Regional office or delegated local authority that inspects the facility; and the name, address and phone number of the landfill's owner and operator.

Similar, but scaled down, specification pages are included for each transfer station and compost facility. In all, this report includes details of 57 landfills, 103 transfer stations and 47 compost facilities. Any landfill, transfer station or compost site that was permitted to accept waste in 2002, 2003 and/or 2004 is included in the report. The list of active waste management facilities during 2004 includes 52 landfills, 98 transfer stations and 40 compost sites.

Illinois municipal solid waste landfills are required to report to the Illinois EPA the quantities of solid waste they receive each year, and to calculate and report the amount of remaining capacity on the first day of the following year.

During 2004, 52 landfills reported receiving a total of almost 53.8 million gate cubic yards (16.3 million gate tons) of waste. This volume was almost 3.3 million gate cubic yards less than the total received during 2003, a 5.8 percent decrease.

As of January 1, 2005, 51 landfills reported having a combined remaining capacity of almost 986.5 million gate cubic yards (more than 298.9 million gate tons), or 311.8 million gate cubic yards more than on January 1, 2004, an increase of 46.2 percent.

Dividing wastes disposed during 2004 by capacity remaining on January 1, 2005, indicates an overall landfill life expectancy in Illinois of 18 years at 2004 disposal rates and barring capacity adjustments.

New or upgraded landfills in: Region 2: Will County (Wilmington), Region 3: Tazewell County (Hopedale), and Region 7: Perry County (DuQuoin) are open. Two landfills are under development in Atkinson and Marion.

Introduction

Nonhazardous Solid Waste Management And Landfill Capacity

2004

Introduction

UNICIPAL SOLID WASTE IS THE TERM USED TO DESCRIBE the garbage discarded by America's households, stores, offices, factories, restaurants, schools and other institutions. "Discarded" most often, in Illinois, means disposed in Agency-permitted landfills. Waste is also handled through other alternative means of solid waste management, such as recycling and composting, after it is collected.

The US EPA's *Municipal Solid Waste in the United States: 2003 Facts & Figures* says that nationwide 55.4 percent of solid waste was landfilled, 23.5 percent was recycled, 7.1 percent was composted and 14 percent was incinerated.

In 2004, Illinois landfills accepted almost 53.8 million gate cubic yards of solid waste. Most Illinois waste was discarded in landfills within our borders. Wastes entering or leaving Illinois are not believed to noticeably affect this equation. Of all solid waste landfilled in Illinois in 2004, 13 percent, or 7.2 million cubic yards or 2.2 million tons, came from 11 other states. We know this because Illinois landfills have reported these quantities on a quarterly basis to the Illinois EPA since 1992. Waste haulers are not required to report how much Illinois waste they transport to landfills in other states or from which counties in Illinois waste is transported.

More than 8.6 million tons of municipal waste is recycled

Much of Illinois is rural and far from recycling markets. Most local governments provide recycling education and collect recycling data from haulers as a public service.

Local recycling coordinators in Illinois voluntarily reported that almost 8.6 million tons of municipal waste were recycled in 2004. Total municipal waste generated was reported at almost 23.7 million tons.

Most of the heavily populated counties in the Chicago Metropolitan and Metropolitan East St. Louis areas voluntarily report recycling and waste generation figures annually. Recycling markets and public interest in recycling are high there.

There is at present no mechanism in the State of Illinois law that requires reporting from or permitting of recycling centers that are not already considered to be transfer stations.

What's happening in the solid waste industry in Illinois?

- 52 active landfills in 2004, and 51 reported capacity as of Jan. 1, 2005
- Two new landfills are open in Northern and Southern Illinois.
- The agricultural community is managing some landscape waste at "agronomic rates" on their farmland.
- Continued private ownership and operation of landfills in Illinois
- Waste transfer out of metropolitan Chicago area into adjacent states, and to north and central Illinois counties continues into 2004.
- More landscape and municipal waste transfer stations in Chicagoland suburbs obtain local siting and Illinois EPA permits to operate.



2004 Annual Report

- Waste disposed in landfills, 2002-2004 (in gate cubic yards and in gate tons)
- Remaining disposal capacity as of Jan. 1, 2004, and Jan. 1, 2005 (in gate cubic yards)
- Specification pages for 57 landfills, 103 transfer stations and 47 compost sites
- Waste generated and recycled, 2004 (in tons)
- Waste handled by transfer stations, 2002-2004 (in tons)
- Waste composted, 2002-2004 (in tons)

Topics Covered

Burn Barrels Outreach Campaign

Illinois EPA began a Burn Barrel Public Education Campaign in September 2004 with funding from US EPA. The goal of this 10-week initiative was to educate the public about the environmental hazards of burning household waste and help them find alternative disposal options. The campaign consisted of newspaper advertisements and radio spots targeted in various parts of Illinois.

Local governments, including Solid Waste & Recycling Coordinators and delegated agencies, became a great asset for us in promoting this public education campaign. Federal resources combined with State and local partnerships could influence some citizens to make better choices for waste disposal.

Two newspaper ads may include local contact information, and may be placed in local newspapers. Our web site, http://www.lllinoisburnbarrels.org could link to yours. Illinois EPA or US EPA brochures and fliers are also available to distribute. ◆

State Environmental Program Fees altered as of July 1, 2003

In 2003, the Illinois General Assembly approved Governor Rod R. Blagojevich's proposal for new and increased fees for several types of environmental programs operated by Illinois EPA to implement federal and state regulations. The fees impacted a wide range of facilities, including landfills.

Those fees are authorized under Senate Bill 1903 (Public Act 93-32, signed into law on June 20, 2003), and the fees became effective on July 1, 2003, at the beginning of the state fiscal year.

Municipal waste landfill operators currently pay two fees based upon the volume of waste received each year. Both of these fees (Solid Waste Surcharge and Subtitle D Fee) were increased beginning with the waste received on July 1, 2003 and there after.

The amount of the fee depends upon the total waste volume received in a calendar year. Operators receiving more than 150,000 cubic yards of waste annually have the option of measuring waste by volume (cubic yards) or weight (tons) to decide which unit to use in calculating the fee payment. Operators that receive less than 150,000 cubic yards in a year would fall into one of four other fee payment categories (see table below).

Permit-holders are aware that failure to pay fees when they are due could result in a referral to the Attorney General's Office and potential penalties, pursuant to statute.

Additional information or assistance is available by contacting the Bureau of Land, Planning and Reporting Section at 217-785-8604.

Solid waste surcharges paid to units of local governments at this time remain the same as those described in the (Illinois) Environmental Protection Act, Section 22.15(j).

State Solid Waste Surcharge Fees								
now pay a solid and also Landfills Receiving: waste fee of: Subtitle D Fees								
Greater than 150,000 cu. yds./yr.	\$2.00/ton or \$0.95/cy	\$0.22/ton or \$0.101/cy						
Between 100,000 and 150,000 cu. yds./yr.	\$52,630	\$7,020						
Between 50,000 and 100,000 cu. yds./yr.	\$23,790	\$3,120						
Between 10,000 and 50,000 cu. yds./yr.	\$7,260	\$975						
Less than 10,000 cu. yds./yr.	\$1,050	\$210						

Cost to build landfills require investments

Developing a landfill requires enormous investments in land and equipment totaling millions of dollars, plus engineering expenses, fees to state and local governments, taxes, typical operating costs and additional millions set aside for post-closure care. Consideration will need to be made of costs to design, build, permit, operate, and conduct post-closure care at a landfill.

Consideration of costs include those in the pre-development stage, for site development and site operation, closure and post-closure care and financial assurance.

Landfills are developed cell by cell

Landfills are divided into sections called phases or cells, which are developed as needed, filled systematically so that specific loads of waste can be located weeks or months later, and covered with soil or other materials to prevent the spread of odors and problems with vermin.

Trucks arriving at a landfill are inspected for prohibited nonhazardous wastes and for hazardous wastes that Illinois bans from landfilling including: bulk liquids, landscape wastes, lead acid batteries, potentially infectious medical waste, used motor oil, white good components and whole used tires. Loads are weighed and details about them are recorded. They are then taken to the exposed portion of the active cell, which is known as the working face.

Trucks empty their loads at the working face, where specially designed bulldozers spread and compact the waste, crushing it to eliminate air pockets and squeezing it into the smallest space possible.

A ranking of these active facilities (Appendix C) finds the top five landfills received 43 percent of waste landfilled in Illinois. This unequal distribution of waste creates a difference between an *average* landfill, which would have accepted almost 1.0 million gate cubic yards (about 313 thousand gate tons) of waste, and a *median* landfill, which would have received about 460 thousand gate cubic yards (about 139 thousand gate tons).

Two landfill closings affect capacity

Two landfills reached their capacity limit and closed their gates during 2003 and 2004. In Region 1: Freeport Municipal Landfill #4 ceased accepting waste in April, 2003. In Region 6: South Chain of Rocks RDF ceased accepting waste on July 23, 2004, and certified closure on June 22, 2005.

Kankakee RDF, Chebanse closed in November, 2005. Streator Area Landfill #3, Streator had an expansion under review, but chose to temporarily close in April, 2005. This report provides more details about these sites in Sections entitled Region 2 and Region 4.

Delegated Partners Inspection Program

The Illinois EPA has delegated our inspection authority to 18 counties, the Ambraw Valley Solid Waste Agency, and Chicago. This program takes advantage of additional staff resources at the local level.

Delegation agreements authorize these agencies to conduct many of the duties that would otherwise be performed by an Illinois EPA regional field office: investigating suspected violations of land pollution laws and reports of open dumping, and inspecting landfills, transfer stations and compost facilities permitted through the Agency's Bureau of Land. Inspections can also include nonhazardous industrial waste landfills and monofills (private facilities that do not accept municipal solid waste).

Thousands of inspections of pollution control facilities and other sites were completed by delegated partners during 2004. These efforts at the local level stimulate the regulated community to take all necessary steps to comply with environmental regulations. Also, prompt response by local authorities does much to curtail open dumping, unfortunately still a common practice throughout Illinois.

An appropriation of \$1.75 million was allocated to fund these local solid waste enforcement grant programs as of July 1, 2005. ◆

Average Illinois Landfill, 2004

Waste Disposed

1.0 million gate cu. yds. (about 313 thousand gate tons)

Capacity Available

19.3 million gate cu. yds. (5.9 million gate tons)

Gate Cubic Yards and Tons

Illinois landfills are required to report to the Illinois EPA the quantities of waste received during each calendar year. They must also calculate how much capacity remains available for future waste disposal as of Jan. 1st of the following year.

These figures are submitted to the Agency in "gate cubic yards," or the volume of waste entering the landfill's gate. Remaining capacities are expressed as *certified* gate cubic yards, meaning that calculations have been certified as true and accurate by a licensed professional engineer. These numbers are found on landfill specification pages in each of seven regional sections in this report.

The term "in-place cubic yards" is used to indicate wastes that have been compressed to a half or a third or a quarter of their original volume, depending on the degree of compaction achieved by the landfill.

Gate cubic yards can be difficult to visualize. To aid the reader, we have divided gate cubic yards by an industry standard of 3.3 to achieve approximate tons. In other words 3.3 gate cubic yards = one gate ton.

Number of municipal solid waste landfills in the US (2002)

Waste combusted

Acronyms Used in this Report

AKA Also known as

CS or CF Compost site or compost facility

CY or Cu.Yd. Cubic Yard LF Landfill

LSW Landscape waste

MRRF Material Recycling and Recovery Facility
PPD/PCD Pounds per person per day/Pounds per car

Pounds per person per day/Pounds per capita per day

Recycling and Disposal Facility

TPD Tons per day
TPY Tons per year
TS Transfer station

RDF

Six landfills expand, one re-opened and two are new

The table located on page 8 shows details concerning six landfills in the state that were permitted by Illinois EPA to expand in 2004. Additionally, in June 2004, Indian Creek Landfill No. 2, Hopedale, was allowed to modify its permit and re-open, although it had been inactive since the early 1990's.

Prairie View RDF opened in January 2004 in Wilmington. In March 2004, Perry Ridge Landfill opened in DuQuoin.

US EPA's MSW Report, 2003

1.767

National solid waste data is available in the report *Municipal Solid Waste in the United States: 2003 Facts & Figures* that was published in April 2005. The report is found on-line at **http://www.epa.gov/msw/msw99.htm** by searching for report number EPA530-F-05-003. This report contains information about waste generation. It categorizes the municipal solid waste stream by waste type. The report's executive summary is abstracted below.

14.0%

N/A

National Figures for 2003 Reported by US EPA¹

Average number of landfills per state		35	
	Million Tons	Percent	PPD ²
Waste generated	236.2	100%	4.45
Waste recycled and composted	72.3	30.6%	1.36
Waste recycled	55.4	23.5%	1.04
Waste composted	16.9	7.1%	0.32
Waste landfilled and combusted	163.9	69.4%	3.09
Waste landfilled	130.8	55.4%	N/A

33.1

Source: Municipal Solid Waste in the United States: 2003 Facts & Figures, US EPA Office of Solid Waste and Emergency Response, April 2005
PPD = Pounds Per Person Per Day

Waste imported into Illinois in 2004 from 11 other states

Illinois regional waste disposal and landfill capacities are shown on a per capita basis in the table on the bottom of page six. Chicago Metropolitan Region has the lowest remaining capacity per capita. There is a moratorium against landfills within Chicago's city limits and land prices have high values. Waste generated by Chicago Metropolitan region's population then becomes a state-wide problem, and also affects available capacity at the landfills in adjacent states of Indiana and Wisconsin.

Siting of new landfills or expansion of existing landfills in Northwest and Central Illinois might help alleviate this situation.

Indiana Department of Environmental Management (IDEM), Indianapolis reported in its 2003 Summary of Indiana Solid Waste Facility Data that 73 percent of waste imports came from 24 Illinois counties. Almost 831,010 tons of Illinois waste were imported into Indiana in 2003. The amount of Illinois waste disposed of in Indiana in 2003, declined by 545,231 tons or was 29.6 percent less than the amount reported in 2002.

Illinois waste in 2003 was sent to 11 landfills or six transfer stations or one incinerator in these 14 Indiana counties for disposal: Fulton, Greene, Hendricks, Knox, Lake, Marion, Newton, Pike, Porter, Putnam, Vanderburgh, Vermilion, Vigo and White.

Cook County, Illinois in 2003 sent to Indiana's landfills and transfer stations 528,391 tons of waste, that is 63.6 percent of the waste imports to Indiana.

Indiana's 2003 report is available on-line at **www.in.gov/idem/land** or contact Ms. Michelle Weddle, Project Coordinator, IDEM at 317-233-4624 if there are questions.

Any limits to out-of-state waste disposal in other states, or capacity shortages, would put pressure on Chicago Metropolitan area waste management systems and could cause a local shortage in landfill disposal capacity.

State of Origin of Wastes Received at Illinois Landfills in 2004¹

Thirteen percent of all solid waste landfilled in Illinois in 2004 is 7.2 million gate cubic yards (2.2 million tons). This is the amount which was imported from out-of-state. Waste haulers are not required to report how much Illinois waste they transport to landfills in other states or from which counties (in Illinois) waste is transported.

Most states exporting waste to Illinois are neighbors of Illinois and share its borders.

State of Origin	Cu. Yds.	Percent
Missouri	5,577,200	77%
Iowa	1,231,812	17%
Indiana	203,180	2%
Wisconsin	191,494	2%
Kentucky	13,127	1%
Other States ²	23,517	<u>1%</u>
Total	7,240,330	100%

¹ Twenty-seven Illinois landfills accepted waste from 11 other states in 2004.

Illinois Landfills: Waste Accepted in 2004 Versus 2003

	Landfills Accepting Waste	Waste Acces	oted, Gate Cu. Yds	Yearly Ch	ange	2004 Waste Share of	
Region	2004	2004 ²	2		Percent	State Total	
One: Northwestern Illinois	7	12,317,877	12,631,640	- 313,763	- 2.5	22.9	
Two: Chicago Metropolitan	10	11,918,357	12,402,321	- 483,964	- 3.9	22.2	
Three: Peoria/Quad Cities	9	4,521,285	4,357,705	+ 163,580	+ 3.8	8.4	
Four: East Central Illinois	9	11,810,022	14,653,759	- 2,843,737	-19.4	22.0	
Five: West Central Illinois	5	1,925,322	1,849,110	+ 76,212	+ 4.1	3.6	
Six: Metropolitan East St. Louis	6	9,201,085	9,165,066	+ 36,019	+ 0.4	17.1	
Seven: Southern Illinois	6	2,060,922	1,990,192	+ 70,730	+ 3.6	3.8	
Totals	52	53,754,870	57,049,793	- 3,294,923	- 5.8	100	

¹ Includes facilities that accepted municipal waste for less than one complete calendar year.

² Arkansas, Kansas, Michigan, Minnesota, Nebraska and Tennessee

² Includes 7,240,330 cubic yards of out-of-state waste (13% of state total) accepted by 27 Illinois landfills during 2004.

³ Includes 6,206,855 cubic yards of out-of-state waste (11% of state total) accepted by 25 Illinois landfills during 2003.

Illinois Landfills: Remaining Capacities Jan. 1, 2005 Versus Jan. 1, 2004

	Landfills Reporting Capacity	Reported Capac	eity, Gate Cu. Yds.	Yearly Cha	ange	Capacity Share of
Region	1-1-05	1-1-05	1-1-04	Gate Cu. Yds.	Percent	State Total
One: Northwestern Illinois	7	193,613,000	150,019,000	+ 43,594,000	+ 29.1	19.6
Two: Chicago Metropolitan	10	130,133,000	59,755,000	+ 70,378,000	+ 117.8	13.2
Three: Peoria/Quad Cities	9	203,304,000	179,875,000	+ 23,429,000	+ 13.0	20.6
Four: East Central Illinois	9	172,131,000	63,128,000	+ 109,003,000	+ 172.7	17.4
Five: West Central Illinois	5	50,645,000	53,924,000	-3,279,000	- 6.1	5.1
Six: Metropolitan East St. Louis	5	117,050,000	124,149,000	-7,099,000	- 5.7	11.9
Seven: Southern Illinois	6	119,597,000	43,791,000	+ 75,806,000	+ 173.1	12.1
Totals	51	986,473,000	674,641,000	+ 311,832,000	+ 46.2	100

Landfills Opening in 2004

Prairie View Recycling and Disposal Facility, Wilmington and Perry Ridge Landfill, DuQuoin opened in January and March 2004.

Six additional landfills expanded in 2004, and one landfill was upgraded and re-opened.

Capacity gain of 46.2 percent documented on Jan. 1, 2005

In a year that brought a 46.2 percent increase in landfill capacity, five of seven regions reported increases ranging from 13 percent to 173.1 percent.

The table below compares landfill remaining capacities in "snapshots" taken Jan. 1, 2004, and Jan. 1, 2005. Capacity increases of 173.1 percent and 172.7 percent in Southern Illinois and East Central Illinois respectively, were the highest increases.

Capacity was boosted by two new landfills (Prairie View Landfill, Wilmington and Perry Ridge Landfill, DuQuoin), six expansions and one upgraded landfill (Indian Creek Landfill #2, Hopedale).

Waste Disposed and Landfill Capacity Per Capita; Landfill Life Expectancy

	Estimated	Waste Dispos	ed, Cu. Yds. 1	Remaining Car	pacity, Cu. Yds	Landfill Life
Region	Population	2004	Per Capita	Jan. 1, 2005	Per Capita	Years ²
One: Northwestern Illinois	818,578	12,317,877	15.0	193,613,000	236.5	16
Two: Chicago Metropolitan	13,398,453	11,918,357	0.9	130,133,000	9.7	11
Three: Peoria/Quad Cities	760,824	4,521,285	5.9	203,304,000	267.2	45
Four: East Central Illinois	863,227	11,810,022	13.7	172,131,000	199.4	15
Five: West Central Illinois	562,749	1,925,322	3.4	50,645,000	90.0	26
Six: Metropolitan East St. Louis	710,514	9,201,085	12.9	117,050,000	164.7	13
Seven: Southern Illinois	435,482	2,060,922	4.7	119,597,000	274.6	58
Totals	17,549,827	53,754,870	3.1	986,473,000	56.2	18

¹ Amounts reported in gate cu. yds.

² Remaining capacity divided by waste disposed. Tells how long a region may be served by local landfills at current disposal rates, barring capacity adjustments, until capacity is depleted.

Statewide Landfill Capacity is Abundant Despite Same Number of Facilities

At the end of each year, Illinois landfill operators calculate how much waste they will be able to accept in the future. This volume is known as remaining or available capacity, and is expressed in gate cubic yards, meaning waste received at the landfill's gate before it is compacted. One industry rule of thumb says 10 gate cubic yards of waste can be compressed into five compacted cubic yards. Obviously, the greater the compaction, the more waste can be buried.

In 2004, 52 landfills reported accepting 53.8 million gate cu. yds. of waste from Illinois counties and 11 other states besides Illinois. The 986.5 million cubic yards of available capacity allows for 18 years of landfill life.

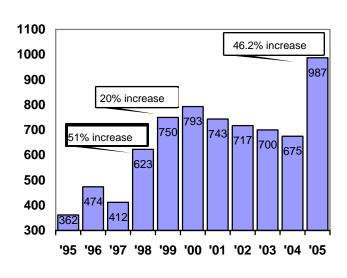
Tight Regulations Force Cutbacks

Active landfills accepting waste each year

140 120 100 80 60 58 56 53 52 51 50 40 20 0 '96 '97 '98 '99 '00 '01 '02 '03

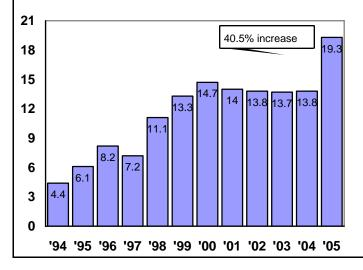
Pushing Survivors to Build Capacity

Available landfill space, millions of gate cubic yards



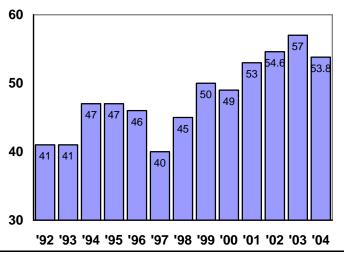
Average Landfill Capacity Increases

Millions of gate cubic yards



While Disposal Rates Remained Constant

Wastes landfilled, millions of gate cubic yards



New Facilities Permitted to Expand or be Upgraded in 2004							
5	Opening						
Region One: Northwestern Illinois	Landfill Onyx Orchard Hills Landfill Inc.	Municipality Davis Junction	Date 7-26-04	Details 40.5 ft. Vertical & 76 ac. Horizontal Expansion	(cu. yds.) ¹ 19,628,655		
One: Northwestern Illinois	Winnebago Rec. Svs.	Rockford	4-27-04	N & S Unit Vertical & Horizontal Expansion	1,798,840		
Three: Peoria/Quad Cities	Envirofil of Illinois Inc.	Macomb	4-20-04	57 ac. Horizontal/ 19 ac. Vertical	9,250,000		
Three: Peoria/Quad Cities	Indian Creek LF No. 2	Hopedale	6-30-04	Significant Modification 36.27 ac.	2,661,136		
Four: East Central Illinois	Livingston Landfill	Pontiac	10-8-04	207 ac. Horizontal & 75 ft. Vertical Expansion	50,500,000		
Seven: Southern Illinois	Saline County Landfill	Harrisburg	8-19-04	Unit 2, Lateral Expansion 28.9 ac.	3,113,575		
Seven: Southern Illinois	Southern IL Regional Landfill	DeSoto	7-2-04	South Unit, Lateral Expansion 143.3 ac.	20,600,000		
Total					107,552,206		
Includes space for waste, intermediate or daily cover and capacity (in-place cubic yards)							

Municipal Waste Management Plans and Plan Updates

The Solid Waste Planning and Recycling Act requires all Illinois counties and the City of Chicago to develop, adopt and implement 20-year municipal waste management plans.

Every five, 10 and 15 years, each plan must identify changes in planning areas, evaluate progress in the plan implementation and, if necessary, revise plan recommendations and goals. A county also has the option of updating its solid waste generation data. The plan is then submitted to Illinois EPA for review and comment.

Questions concerning these plans should be directed to the appropriate local administrators listed in Appendix K of this report. Due dates for submitting plan updates to Illinois EPA are found in Appendix L.


Contact Ellen Robinson for more information about this requirement of state law at 217-785-8604. ◆

Municipal waste management in Illinois: 2004

Landfilling continues to play the largest role in the handling of municipal waste in Illinois. It is estimated that 64.3 percent was landfilled in 2004. Waste data collected from landfills (almost 16.3 million tons), compost sites (387,645 tons), and the amount reported as recycled by local recycling coordinators (about 8.6 million tons) were added together and percentages for each were calculated.

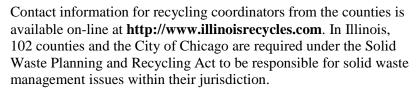
Waste generation, as calculated by recycling coordinators, does not include the composted amounts managed by homeowners, or incineration for volume reduction using burn barrels. The amount reported does not include landscape waste applied on to farm ground at agronomic rates. No waste was burned in commercial municipal waste incinerators in Illinois during 2004.

Municipal waste management then, computes to the following rates: landfilling: 64.3 percent; recycling: 34.1 percent and composting: 1.5 percent. These figures are outlined below in a pie chart.



Recycling information is county-based

Illinois EPA does not have a list of recycling coordinators for each community in Illinois, and we are not informed about the type of recycling programs they have. County solid waste coordinators are asked to voluntarily give Illinois EPA a list of items that are included in their recycling program, however.





	Waste	Recycled_			
Region	Population	Tons	PCD ¹	Tons	Percent
One: Northwestern Illinois	818,578	877,642	5.9	217,593	24.8
Two: Chicago Metropolitan	13,398,453	19,315,779	7.9	7,620,661	39.5
Three: Peoria/Quad Cities	760,824	940,722	6.8	259,092	27.5
Four: East Central Illinois	863,227	1,068,748	6.8	213,244	20.0
Five: West Central Illinois	562,749	470,497	4.6	108,575	23.1
Six: Metropolitan East St. Louis	710,514	622,953	4.8	166,788	26.8
Seven: Southern Illinois	435,482	390,403	4.9	56,976	14.6
Total	17,549,827	23,686,744	7.4	8,642,929	36.5

State Solid Waste and Recycling Grants

The Illinois Department of Commerce and Economic Opportunity (DCEO), Bureau of Energy and Recycling issues a number of state grants to governments, not-for-profit organizations and businesses.

For information about state grant programs promoting recycling, view their program information at **www.illinoisrecycles.com**.

Division and Contact Person	<u>Phone</u>
Division of Recycling & Waste Reduction David Ross, Division Manager	217-782-7887
♦ Illinois Recycling Grants Program David Ross, Acting Section Manager	217-782-7887
♦ Recycling & Expansion Modernization Program Mike Motor, Section Manager	217-524-0933

♦ I-STEP (Energy & Recycling Education) Program Peggy Chamness, Section Manager 217-785-2765

The web site **www.illinoisrecycles.com** also has information about companies within Illinois who recycle computers and other electronics and links to other recycling resources.

Recycling Related Links

Links available for the following at http://www.illinoisrecycles.com

Illinois EPA's Household Hazardous Waste Collection Information

Illinois EPA's Partners for Waste Paint Solutions

Illinois EPA's Waste Tire Collection Information

Industrial Material Exchange Service

Illinois Counties Solid Waste Management Association

http://www.ilcswma.org

Illinois Department of Agriculture's Agrichemical Container Recycling Information

http://www.agr.state.il.us/environment/recycle.html

Illinois Recycling Association http://www.illinoisrecycles.org

On-Farm Composting Facilities

In rural areas, farming provides an outlet to manage landscape waste through the (Illinois) Environmental Protection Act's provisions for on-farm composting and its exemption from permitting, provided the site meets all Section 830.106 a) and b) requirements including:

- The site where composting is done must be located on property farmed by the person operating the composting facility. The farm acreage used for the composting process cannot be more than two percent of the property's acreage.
- The compost site, and the land where the compost is to be used, shall be "principally and diligently devoted to the production of agricultural crops".
- The land used and the farmer shall not be associated with a waste hauling company, or a generator of nonagricultural compost materials (a tree trimming business, nursery, cemetery or utility company). If the farmer is paid to haul the landscape waste to the site, he would not be qualified for the exemption.
- The compost needs to be used on the farm within 18 months after completion of composting.
- The compost site and use area must meet required setbacks from wells (200 feet), nearest residence (onefourth mile) and groundwater (five feet). They cannot be within the 10year flood plain, or have more than 10 occupied non-farm homes within onehalf mile.
- The farmer needs to register the site with the Illinois EPA, and submit an annual report.
- The standards of 35 III. Adm. Code, Section 830.106 and minimum performance standards of 830.202 apply, that includes controlling odors, processing waste within five days, runoff and run-on control and windrow construction.

Composting increased by 5.7 percent

Landscape wastes were banned from Illinois landfills beginning July 1, 1990. Increased amounts of landscape wastes are being handled by permit-exempt farms.

In 2004, the State's 40 compost facilities processed 387,645 tons of landscape waste, a 5.7 percent increase from 2003's total of 366,571 tons handled at 38 sites.

Seventeen compost sites are located in the Chicago Metropolitan area. Six compost sites are located in the Metropolitan East St. Louis area.

More than one-fourth of the landscape waste collected in 2004 was managed at the top two compost sites: BFI Modern Landfill Compost Facility Site #2, Belleville, operated by St. Louis Composting and Thelan Sand & Gravel Site #1, Antioch.

Compost Facilities: Waste Handled in 2004					
Region	Active Facilities	Tons			
One: Northwestern Illinois	5	41,545			
Two: Chicago Metropolitan	17	191,185			
Three: Peoria/Quad Cities	5	25,720			
Four: East Central Illinois	4	26,816			
Five: West Central Illinois	1	13			
Six: Metropolitan East St. Louis	6	100,990			
Seven: Southern Illinois	2	1,376			
Total	40	387,645			

Six facilities in Illinois accept organic materials for composting.

Compost Facilities Accepting Organics: 2004						
Site Name County Municipality						
Eldon Steidinger Farm	Livingston	Strawn				
Excel Corporation	Cass	Beardstown				
ISU Farm Compost	McLean	Lexington				
LHF Compost Inc.	Peoria	Peoria				
Rare Earth Diversified Services	Bureau	Walnut				
Thelen Sand & Gravel #3	McHenry	Antioch				

Land application of landscape waste

Landscape waste may also be managed by land application in Illinois in accordance with Section 21(q)(2) of the (Illinois) Environmental Protection Act. Application must not exceed 20 tons per acre per year. No figures are available for this disposal practice.

Transfer station and recycling center regulations proposed

The Agency has proposed developing regulations for recycling centers and specific regulations for transfer stations. The Illinois Pollution Control Board web site http://www.ipcb.state.il.us has more details about the status of the rule-making process.

Transfer Stations: Waste Handled in 2004

Region ¹	Facilities	Tons
One: Northwestern Illinois	6	156,519
Two: Chicago Metropolitan	68	7,204,061
Three: Peoria/Quad Cities	4	14,367
Four: East Central Illinois	8	99,550
Five: West Central Illinois	3	165,000
Six: Metropolitan East St. Louis	5	126
Seven: Southern Illinois	4	120
Total	98	7,639,743

Each region contains active sites that did not voluntarily report amounts of waste accepted.

In 2004, 52 of the 98 active transfer stations (53 percent) voluntarily reported handling 7.6 million tons of trash, or 14.2 percent of waste landfilled statewide.

The Agency requested data from transfer stations, but 46 of the facilities chose not to voluntarily return the survey; so it is assumed that transferred amounts of waste are under-represented in this report.

We do know which transfer stations were actively accepting waste, because they are inspected on a regular basis by our Field Operations staff and the delegated partners. Over the next decade, the number of transfer stations can be expected to increase, as will the amount of waste they will handle.

Uses for scrap tires explored in Resource Conservation Challenge action plans in several States

- Tire derived aggregate is useful in many civil engineering applications, such as road construction and landfill remediation.
- Ground rubber applications include recycling the rubber into new products, playground, and sports surfacing.
- Rubberized asphalt is a more safe, durable, and quiet alternative for roads, than is conventional asphalt.
- Tire derived fuel can be used as a supplement or replacement to fossil fuels in approved devices with proper controls.

Resource Conservation Challenge (RCC) has Multifaceted Goals

This initiative has three primary objectives:

- to prevent pollution and promote recycling and reuse of materials;
- 2) to reduce the use of toxic chemicals; and
- 3) to conserve energy and materials.

The Scrap Tire Workgroup of the RCC works on issues related to scrap tire management, clean-up and market development. There are several committees that consist of representatives from various State environmental Agencies, industry, US EPA and those academics having expertise in scrap tire management, market development and application technologies. These committees include goals, tire-derived fuel, civil engineering, rubberized asphalt and ground rubber.

Action plans were developed to:

- divert 85 percent of newly generated scrap tires to reuse, recycling or energy recovery by 2008 (vs. 70% in 2003) and
- reduce by 55 percent the number of tires (270 million in 2003) in existing stockpiles by 2008.

Diversion of scrap tires to reuse, recycling or energy recovery

The best solution to divert scrap tires from tire piles and landfills consists of finding strong and diverse markets. About 290 million scrap tires are generated in the United States each year, so any major market disruption will cause a significant increase in tire piles and an increase in the number of tires that are disposed in landfills. More diverse recycling and re-use markets are needed to accommodate for market fluctuations.

Reduction of tire piles/stockpiles

Tire pile cleanup is principally achieved by supporting State tire pile clean-up programs already in place. In addition, the topics of ground rubber, civil engineering applications, rubberized asphalt and Tire Derived Fuel will be thoroughly explored.

Future Projects

Sixteen distinct projects are planned that will collectively achieve the overall goals for diversion of scrap tires to reuse, recycling or energy recovery and stockpile reduction. Some steps will need to be modified in order to react to developing situations before and after 2008.

For more information about used tire management, contact Todd Marvel, Bureau of Land, at 217-785-8604. ◆

Changes in the (Illinois) Environmental Protection Act affect clean construction and demolition debris handling

Amendments to the Act have changed the way clean construction and demolition debris (CCDD) will be handled at some sites. The definition of general construction or demolition debris (Section 3.160) was modified and two new sections, 22.51 & 22.52, were added to the Act.

Part of the definition of general construction and demolition debris regarding concrete without protruding rebar was modified. Concrete with protruding rebar is now considered to be CCDD if it is processed for return into the economic mainstream (recycled), within four years of its generation or used as a fill material outside of a setback zone within 30 days of its generation.

Section 22.51 requires that operations using CCDD in a current or former mine, quarry, or excavation obtain a permit by July 1, 2008. Until then, these operations must apply for interim authorization from the Agency prior to utilizing the material. Until further regulations are adopted, incoming loads must be screened for volatile organic compounds (VOC's) using a photo-ionization detector or similar device. The operators are also required to keep records of the site of origin of the CCDD.

Section 22.52 prohibits certain individuals from being involved in waste disposal operations or CCDD projects. The Governor, Attorney General, Director of the Illinois EPA, the Chairman and members of the Pollution Control Board are prohibited from having a financial interest in a waste disposal operation or CCDD site, or corporate entities involved in these operations. This prohibition extends to members of their staffs involved in regulatory or permitting decisions and their family members. Certification of compliance with this Section is required in the application for interim authorization.

The form used to request interim authorization may be found at http://www.state.il.us/land.◆

Permitting requirements of Illinois EPA

New landfills or landfill expansions cannot be built unless the Bureau of Land issues a permit. Issuance of a Bureau of Air permit to a landfill identifying it as a potential new source of air pollution must also be obtained.

An initial completeness review of a permit application normally takes 30 days. If omissions are found, the application is rejected as incomplete. The applicant then has 35 days to provide additional information to make an application complete. Once an application is found to be complete, technical reviews are conducted.

Approval or denial of permit applications

During the review period, comments are solicited from Bureau of Land's Regional Office, Groundwater Assistance Unit and the Solid Waste Unit. After review of the application, the addenda, and comments from public officials, the general public and the regional office, final action is ready to be taken.

If the reviewers have found the application to completely adhere to applicable environmental regulations, the permit is approved outright or with special conditions. If the application is deficient, the Permit Section denies the permit.

Rather than sending out a formal denial letter, the reviewer prepares a draft denial letter which explains the areas in the application that are deficient. The applicant has a choice of either providing some additional information in the form of an addenda to the original application or asking the reviewer for a formal denial that could be appealed to the Illinois Pollution Control Board. Additional information is usually provided. Approval or denial of a permit application takes 180 days, unless an extension is granted.

If the application is denied, an owner/operator could submit a new application, appeal the Agency's denial of the permit through the Illinois Pollution Control Board or they could abandon the project. Most applicants choose to submit a new application, starting the 180-day process over again.

Permits for landfills contain detailed requirements for the design, construction, capacity and operation of the landfills. They also contain stringent requirements for monitoring the groundwater beneath and around the landfill to detect releases from the landfill that would adversely impact the quality of the groundwater. Finally, the permit contains detailed requirements to properly "close" the landfill once it has been filled to permitted capacity and to provide for proper care of the landfill after it has been closed.

Periodically, the owner/operator of a landfill must modify the facility's permit. These modifications may address many things, including changes in construction and/or operational practices; construction of cells within the permitted landfill boundaries; and groundwater monitoring issues.

This report documents significant permit actions. However, only those permit actions which change the items mentioned in the "Facility Facts" section of the landfill specification pages are acknowledged. Footnotes on each facility specification page show permit actions made during 2002, 2003 and 2004. On page eight of the Introduction there is a chart entitled "New Facilities Permitted to Expand or be Upgraded in 2004," that presents more details on vertical or horizontal (lateral) expansions.

For more information about items discussed in this report, submit a Freedom of Information Act (FOIA) request on-line. Please be very specific in your request for information and include the site's identification number, if possible. Go to http://www.epa.state.il.us to make a FOIA request.

Closure and post-closure care period

Once a landfill has received its permitted volume of waste, it must be "closed" in accordance with an approved plan and with Illinois landfill regulations. Proper closure of a landfill includes establishing a proper grading plan to allow for precipitation to run off the landfill; constructing a final cover over the waste to minimize the amount of precipitation that can infiltrate the landfill; establishing a vegetative cover system over the final cover system to minimize erosion; and finalizing the gas and leachate management systems to ensure that gas and leachate generated in the landfill after the landfill is closed are properly managed.

After a landfill has been properly closed, it must then receive at least 30 years of post-closure care. Proper post-closure care includes maintaining the vegetative cover to ensure it does not erode; monitoring the groundwater to ensure there have been no releases due to the landfill; and removing the gas and leachate generated in the landfill to ensure that they do not have adverse impacts on the area surrounding the landfill.

Closure activities, depending on the site, may include: capping the landfill; installing monitoring devices if they are not already in place; providing topsoil, seeding, and mulching as necessary; and possibly converting the land for follow-up use. Routine post-closure care continues for 30 years after the landfill closure certification is approved and includes maintaining the surface cover; monitoring gas produced; flaring or collecting any gas; monitoring, pumping and transporting any leachate; and monitoring groundwater. Cost estimates for both closure and post-closure care must be based on an engineering estimate of the cost for a third party to perform the necessary work and maintenance. Financial assurance is also required for corrective action measures, such as remediation of groundwater contamination.

Financial Assurance Requirements

Funding for landfill closure, postclosure maintenance and corrective action must be provided by the landfill owners and operators, ensuring costs are not borne by taxpayers. Many different mechanisms are available to help landfill owners prove now that they will be able to pay later.

Financial assurance mechanisms for landfill closure and long-term care fall into three broad categories: cash-inhand, trust funds or escrow accounts: third-party insurance, including letters of credit and surety bonds; and various types of self-insurance. Self-insurance can include a financial test, a guarantee by a parent corporation or government entity, or deferred funding in the form of pledge of revenues. The state can further determine which mechanisms are allowable for publicly and privately owned landfills and how landfill owners and operators must provide accounting.

Closure and long-term cost estimates are revisited annually for active landfills. For those which closed under Part 807 regulations, review takes place every two years. Costs are updated based upon the remaining post-closure care period and adjusted for inflation. The funds available must be adequate to cover the projected costs.

For more information about Illinois regulations regarding financial assurance for landfills, contact Greg Bouillon, Bureau of Land, at 217-785-8604. ◆

Solid Waste Landfill Terms Defined

Closure: procedure that a solid or hazardous waste management facility undergoes to cease operations and ensure protection of human health and the environment for the future.

Final Cover System: the materials or layers (i.e., erosion/vegetative layer, infiltration/barrier layer or drainage layer) installed over the top of a closed landfill to minimize infiltration and erosion.

Leachate: any liquid, including any suspended components in the liquid, which percolates through or is drained from waste.

Operation & Maintenance: activities conducted at a site to ensure that the treatment and containment system is functioning properly. This may include: grading; seeding and mowing the vegetative layer; monitoring and repairing gas and leachate collection systems; treating collected leachate; groundwater monitoring and maintaining; and repairing the physical integrity of drainage control structures.

Response Action: an action taken to reduce or control risks to human health and the environment.

Site Investigation: a study designed to gather data needed to determine the nature and extent of contamination.

Thirty-three abandoned landfills targeted for clean-up

In March 1999, the Illinois General Assembly appropriated \$50 million to clean up 33 abandoned landfills located in 21 counties throughout the state. Although these landfills stopped accepting waste, they were not properly closed. Resulting risks may include contaminated drinking water; surface water pollution from run-off; odors and dead vegetation from methane accumulation; presence of vectors and other rodents; exposure to pathogens; exposure to hazardous materials present in exposed refuse; infectious wastes or hazardous substances present in the exposed refuse; and/or landslides due to differential settling or unstable slopes.

The corrective action at these landfills includes pumping of accumulated leachate; constructing an impermeable cover; grading and slope stabilization; and seeding of vegetation for erosion control. Several years of post-corrective care will also be necessary for maintenance and monitoring.

After corrective action is complete, as many as 12 of these abandoned landfills may be available for use as green space using native vegetation, or serve municipal functions as city garages or parking lots.

Five years later, in 2004, 81 percent of the \$50 million available allotted to clean up the 33 abandoned landfills has been spent. In 2004, construction began at Delta Regional Landfill, Mounds. Site investigations were conducted at Dowty Landfill, Lawrenceville; Ocoya Sanitary Landfill, Ocoya; Bishop Landfill, Litchfield; and Morrison City Dump, Morrison. Operation and maintenance activities continued at Carlinville Landfill, Carlinville; Western Lion and Service Disposal Landfills, Mattoon; Steagall Landfill, Galesburg; Multi-County Landfill, Villa Grove; Waste Hauling Landfill, Decatur; Bath Landfill, Decatur; Paxton II Landfill, Chicago; Lewis Landfill, Beardstown; Chicago Heights Refuse Depot, Chicago Heights; Prior 1,2,3,4, Centralia; Prior-Blackwell, Centralia; Centralia Environmental Services Landfill, Centralia; Bi-State Disposal, Belleville; Anna Municipal, Anna; and H & L Disposal, Danville.

The Illinois EPA will make every effort to recover the State's corrective action costs from responsible parties.

For more information: a report entitled <u>Abandoned Landfill Book</u> (42 pages) is available at **http://www.epa.state.il.us/land**; (click on clean-up programs, state response action program, publications) or contact State Response Action Program Acting Manager, Neelu Lowder at 217-782-6761.

Landfill liner study and engineering education for Illinois EPA staff

Illinois EPA's Bureau of Land, Permit Section, wrote some recommendations in January 2003 for the 92nd General Assembly in fulfillment of House Resolution 715.

"A Study of the Merits and Effectiveness of Alternate Liner Systems at Illinois Landfills" is outlined on our web site. Methodology and conclusions reached, as well as the entire report, can be accessed at www.epa.state.il.us/land/publications/#solidwaste-permits.

In addition, Illinois EPA has provided civil engineering training for its staff. Topics included landfill liquid management, landfill gas emissions, slope stability and slope failures, and geotechnical engineering analysis. These classes were taught by civil engineering professors from Clemson University, Clemson, South Carolina, and University of Illinois, Urbana.

Nonhazardous Solid Waste Management and Landfill Capacity in Illinois: 18th Annual Report (2004)

Section 4 of the Illinois Solid Waste Management Act requires the Agency to "publish a report regarding the projected disposal capacity available for solid waste in sanitary landfills. . . . Such reports shall present the data on an appropriate regional basis. . . [and] shall include an assessment of the life expectancy of each site."

This legislative mandate explains why the main body of this report is organized by seven Illinois EPA administrative regions, and why landfill capacity and life expectancy are emphasized in nearby tables and charts, and in text, tables, map symbology and landfill specification pages in the regional sections.

Other states which write a report similar to this are Florida, Indiana, Washington and Virginia. For more information contact Peter Gorer, Florida Dept. of Environmental Protection at 850-487-9532; Michelle Weddle, Indiana Dept. of Environmental Management at 317-233-4624; Ellen Caywood, Washington Dept. of Ecology at 206-459-6259; and John Ely, Virginia Dept. of Environmental Quality at 804-698-4249.

Conclusion

Our state-wide analysis of solid waste management is now concluded.

For more details about solid waste management throughout the seven Illinois EPA administrative regions of Illinois, see the body of the document on pages R1.1 through R7.16.

The Appendices also contain supporting documentation that will prove to be very useful to those interested in these facilities. ◆◆

How to Check Status of Bureau of Land Permit Applications on the Internet

Once the Agency receives a permit application, the Bureau of Land, Permit Section (Section) proceeds with a technical review. One of the databases available to everyone on the Internet is the Solid Waste Unit's web database search. With this database, one can determine the status of permit applications that have been submitted, and who the permit reviewer is.

A Solid Waste Unit web database search located at http://epadata.epa.state.il.us/land/solidwaste is designed to inform the public about applications submitted, or permits obtained from the Bureau of Land (BOL). The Section issues permits for the management of non-hazardous waste at landfills, transfer stations, compost, and waste storage, treatment, processing, and recovery facilities. On the search results page, the log number is linked to a brief description of the application. The main identifiers for applications are:

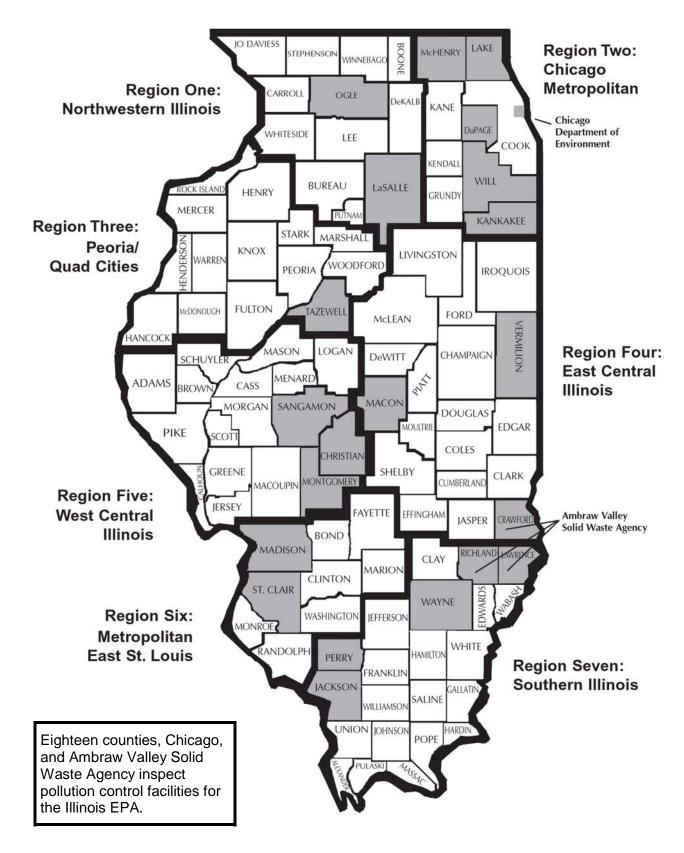
- 1. the official BOL name of the site
- 2. the closest city to the site
- 3. the county where the facility is located
- 4. the application's log number and
- 5. the site number: a 10-digit number that is unique to each specific facility.

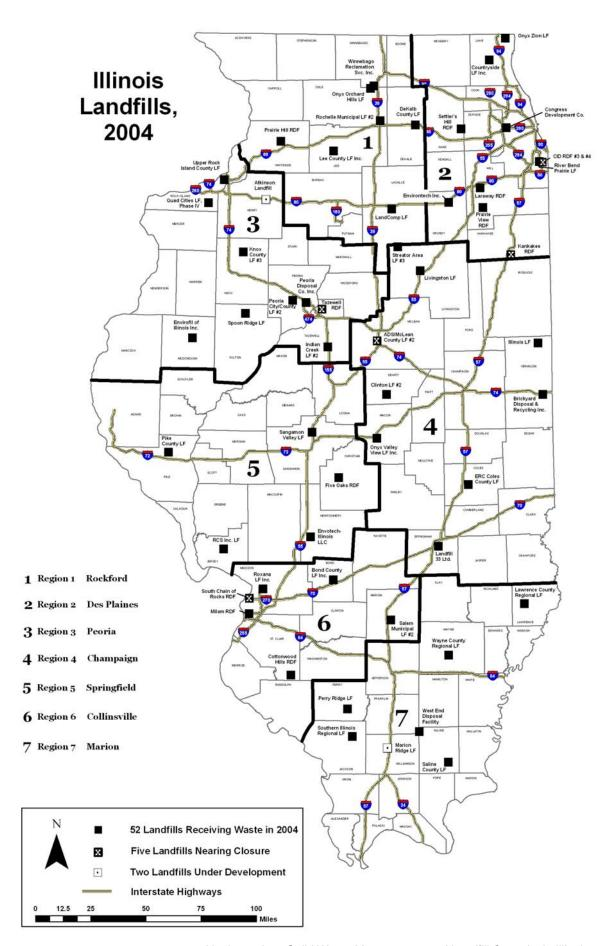
Choose search method from "Active" or "Inactive" applications:

"Active" means an application is pending for the site. "Inactive" means that there are no applications currently pending, but there may be applications for which the Section has taken final action (issued, denied or withdrawn).

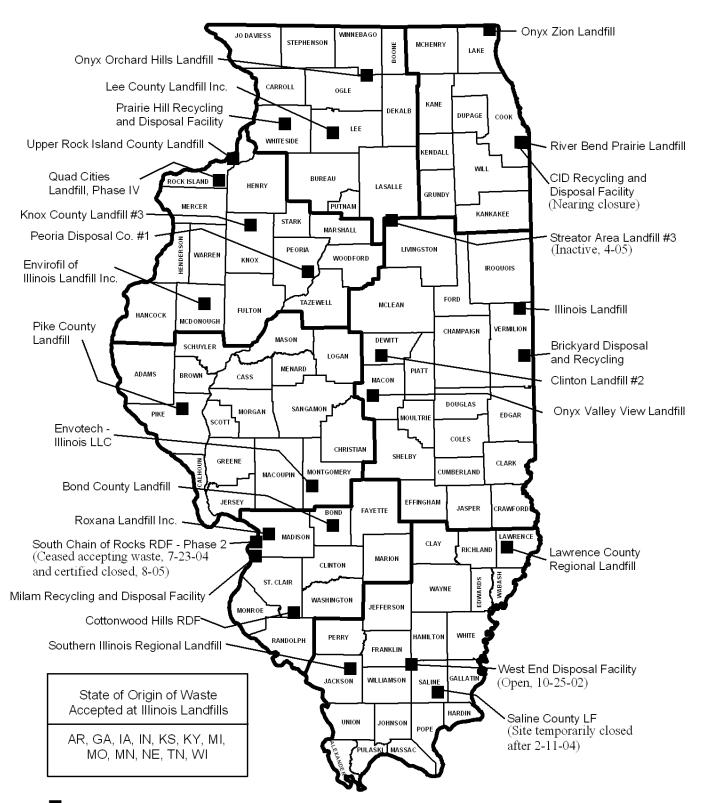
Further searches may be made by City, County, Log number or Site number.

For more help in using this database search, contact the BOL Permit Reviewer on call at 217-524-3300. ◆



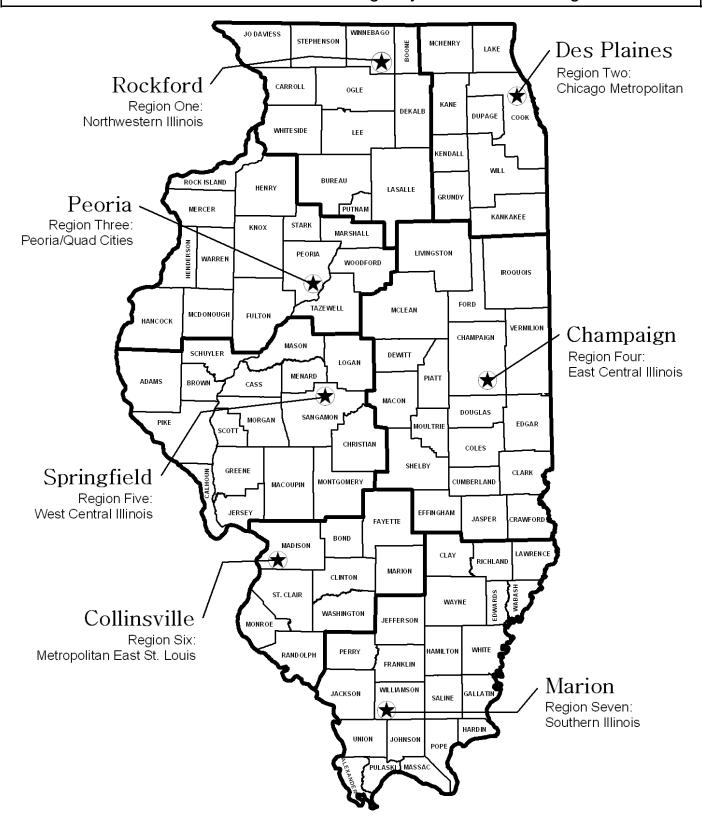


Landfills Receiving Waste from Other States in 2004



Twenty-seven (27) landfills receiving waste from eleven (11) other states, besides Illinois in 2004

Illinois Environmental Protection Agency Administrative Regions



Regional offices are located in Rockford, Des Plaines, Peoria, Champaign, Springfield, Collinsville and Marion

Region One: Northwestern Illinois

Landfills Transfer Stations Compost Facilities

Put Waste in its Place

Put waste in its place, So our world won't be a disgrace If we don't put it where it should be. No one could disagree, That our earth would be the worst place to be, There would be so many landfills, You would have to go to Dr. Phil's When there would be billions of dumps, You would break out in goose bumps, The smell would be so bad, You would absolutely turn mad, We would be living like a rat, But if you want to change all that, Start by reusing, recycling, and do reduce, There is no excuse, Not to try to use the three R's, And be one of the earth's saviors!!!

Kora Bestold - Oak Grove East School, Bartonville

2003-2004 Winner of Illinois EPA's School Poetry, Prose and Poster Contest for 5th and 6th graders

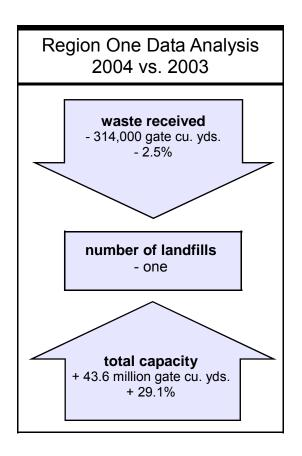
WO LANDFILLS IN REGION ONE SHOW UP IN THE TOP THREE rankings of all the State's landfills in terms of waste receipts for 2004. Onyx Orchard Hills Landfill, Davis Junction, ranks second in the state by accepting 4.7 million gate cubic yards; Lee County Landfill, Dixon, is third with 4.0 million gate cubic yards received.

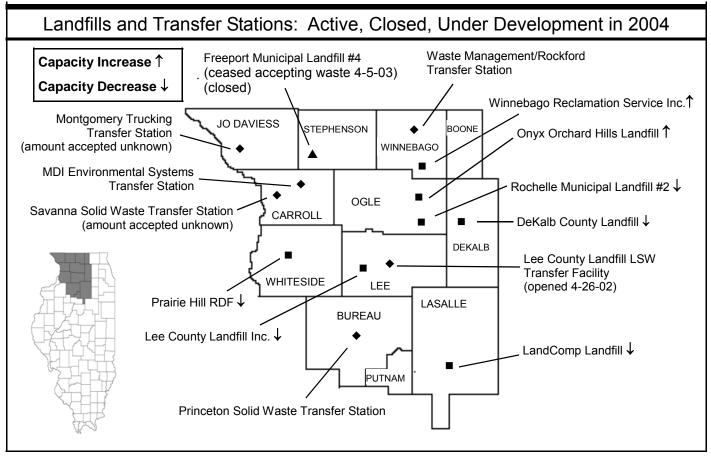
Cook County (County Seat: Chicago) has only two landfills left: CID RDF #3 and #4 and Congress Development Company. Transfer stations in Chicago consolidate wastes and transport them to distant landfills in Northwestern and Central Illinois.

Region One's seven active facilities received more than 12.3 million gate cubic yards of waste in 2004 — or 314,000 gate cubic yards less than in 2003, a 2.5 percent decline. One landfill closed in 2003 in the City of Freeport.

Two landfills expand

Capacity available for waste disposal increased 29.1 percent from 2003 to 2004, by a total of 43.6 million gate cubic yards based upon expansions at two landfills in the region. Onyx Orchard Hills, Davis Junction, received approval for a vertical and horizontal expansion on July 26, 2004. Winnebago Reclamation Service, Rockford added capacity on April 27, 2004 when its permit application for a vertical and horizontal expansion was approved.





Region One Solid Waste Statistics

Counties 12
Area (square miles) 7,371
Population (est.) 818,578

Landfill life expectancy
Years remaining 16 *

Landfills
Active in 2004 7

Transfer Stations
Active in 2004 6
Inactive in 2004 2

Compost facilities
Active in 2004 5
Closed in 2004 1

Future Expansions 1 Airspace

Lee County Landfill Inc. 29.4 million

¹ Proposed in 2005

Capacity increased 29.1 percent as of Jan. 1, 2005

This region is second in the state, behind Peoria/Quad Cities, in remaining capacity, with a 19.6 capacity share. Onyx Orchard Hills Landfill reported almost 102.4 million gate cubic yards of space available as of Jan. 1, 2005, making it third in the state in capacity ranking on that date. Prairie Hill RDF, Morrison, with 44.9 million gate cubic yards ranks seventh in capacity remaining.

Total capacity for the Region's seven landfills, reporting on Jan. 1, 2005, was over 193.6 million gate cubic yards which means 16 years of remaining capacity for the region.

Two landfills help boost the State's capacity

On July 26, 2004, Onyx Orchard Hills obtained approval for an additional 19.6 million cubic yards airspace with its 40.5 foot vertical expansion and its 76 acre horizontal expansion.

Winnebago Reclamation Services, Rockford, received a permit to expand vertically and horizontally in April, 2004. This expansion will add 1.8 million cubic yards of airspace for waste disposal at this landfill.

Lee County Landfill, Dixon, also opened Cells 13 and 14 in September and October 2004. A future expansion at this landfill of 29.4 million airspace cubic yards has received local siting approval, and is under Agency review.

Landfills: Waste Accepted 2004; Remaining Capacities Jan. 1, 2005

			Wastes		Сарас	Capacity		Close
	Municipality	County	Cu. Yds.	Rank 1	Cu. Yds.	Rank ²	Acres	Year
DeKalb County Landfill	DeKalb	DeKalb	320,041	35	3,322,000	37	88	2015
LandComp Landfill	Ottawa	LaSalle	780,344	20	19,938,000	13	101.5	2030
Lee County Landfill Inc. 3 *	Dixon	Lee	4,025,263	3	13,744,000	20	142	2014
Onyx Orchard Hills Landfill 4 *	Davis Junction	Ogle	4,721,672	2	102,387,000	3	251.1	2026
Prairie Hill RDFacility *	Morrison	Whiteside	1,100,359	14	44,930,000	7	226	2035
Rochelle Municipal Landfill No. 2	Rochelle	Ogle	348,000	33	1,013,000	41	80.6	2008
Winnebago Reclamation Service 5	Rockford	Winnebago	1,022,198	17	8,279,000	24	70.2	2012
Totals			12,317,877		193,613,000			

^{*} Three landfills accepted out-of-state waste from Iowa and Wisconsin during 2004 totaling 88,944 gate cu. yds. or < 1% of the region's total.

^{*}Total remaining capacity (from table below) divided by total waste accepted. Tells how long the region may be served by local landfills at current disposal rates, barring capacity adjustments, until capacity is depleted.

¹ Standing among 52 landfills that accepted waste during 2004.

² Standing among 51 landfills that reported capacity as of Jan. 1, 2005.

³ Cells #13 and #14 opened on 9-21-04 and 10-28-04.

⁴ 40.5 foot vertical and 76 ac. horizontal expansion approved on 7-26-04.

⁵ Additional 1.8 million in-place cu. yds. capacity permitted 4-27-04.

Another expansion proposed in Lee County

Seven landfills in the Northwestern Illinois region remained open into 2005. Another landfill, Lee County Landfill, Dixon, proposes to expand by 29.4 million cubic yards in the near future.

Delegated inspections in LaSalle and Ogle counties

The Illinois EPA delegated inspection authority to the LaSalle County Department of Environmental Services and Development and to the Ogle County Solid Waste Management Department. Delegation agreements authorize these agencies to conduct many of the duties that would otherwise have to be performed by the Illinois EPA field office in Rockford: investigating and enforcing suspected violations of land pollution laws and reports of open dumping, also inspecting landfills, transfer stations and compost facilities permitted through the Agency's Bureau of Land. (Inspections also include nonhazardous industrial waste landfills, or monofills, and landfills that closed prior to 2002; these facilities are not included in this report.)

Rockford dominated regional transfer station activity

An Agency survey determined Region One's transfer stations handled more than 156,519 gate tons of municipal waste in 2004, an amount equivalent to 1.2 percent of the waste landfilled in the region. Of those voluntarily reporting, Waste Management/Rockford processed 50 percent of the regional total. Two of the transfer stations did not voluntarily report to the Agency.

There were two inactive transfer stations in 2004. In the City of Mendota, Illinois, Waste Management temporarily closed its transfer station during 2004. Rockford Landscape Waste Transfer Station was not active during 2004.

The City of Freeport proposes to open a transfer station to replace its landfill that closed. More information about it will appear in the 2005 (19th) annual report. They received a permit to develop the site on December 8, 2004.

Transfer Stations: Waste Handled 2004							
Municipality County 1							
Lee Co. LF LSW TF	Dixon	Lee	1,753				
MDI Env. Systems TS	Lanark	Carroll	45,367				
Montgomery Trucking ¹	Elizabeth	JoDaviess	0				
Princeton Solid Waste	Princeton	Bureau	30,879				
Savanna Solid Waste 1	Savanna	Carroll	0				
Waste Mgt./Rockford	Roscoe	Winnebago	78,520				
Total			156,519				

¹ Accepted an unknown amount of waste in 2004

Questions and Complaints

Illinois EPA Region One field office personnel investigate reports of suspected illegal waste disposal, and inspect the region's landfills, transfer stations and compost facilities, except in **LaSalle and Ogle** counties, where some responsibility has been delegated to local authorities.

Questions or complaints concerning pollution control facilities, open dumping or other incidents should be directed to the office having jurisdiction over the site:

Illinois EPA 4302 N. Main St. Rockford, IL 61103 Phone: 815-987-7760 Fax: 815-987-7005

LaSalle County Department of Environmental Services and Development LaSalle County Courthouse 119 W. Madison, Room 400 Ottawa, IL 61350-5015 Phone: 815-434-8666

Ogle County Solid Waste Management Department 909 W. Pines Road Oregon, IL 61061-9067 Phone: 815-732-4020

Fax: 815-433-9303

Fax: 815-732-3709

Municipal Waste Management Plans

The Solid Waste Planning and Recycling Act requires all Illinois counties and the city of Chicago to develop, adopt and implement 20-year municipal waste management plans.

Plans include programs and recommendations to achieve solid waste management goals, which typically include waste reduction, recycling, incineration and landfilling as program options.

The law requires each plan to include a program designed to recycle 15 percent of municipal waste by the end of the third year of the program and 25 percent of municipal waste by the end of the fifth year (1996), depending upon the availability of markets.

Every five years, each plan must identify changes in planning areas, evaluate progress in plan implementation and, if necessary, revise plan recommendations and goals. The county also has the option of updating its solid waste generation rate. The plan is then submitted to the Illinois EPA for review and comment.

Five year plan updates have been adopted by all counties in Region One.

Ten year plan updates have also been adopted by DeKalb, LaSalle, Lee, Ogle, Putnam, Stephenson, Whiteside and Winnebago counties.

Questions concerning these plans and their availability should be directed to the appropriate local administrators listed in Appendix K of this report.

Details concerning Region One landfills, transfer stations and compost facilities follow on pages R1.5 through R1.25.

Rockford Composting/Cherry Valley leads in composting

Region One's five active compost facilities reported processing more than 41,500 gate tons of landscape waste in 2004. The two sites: Rockford Composting, Cherry Valley, (ranked sixth in the state) and DeKalb County Landfill's Compost Site processed 86.5 percent of the region's total. Freeport Municipal Landfill #4 Compost Facility certified closed on Jan. 9, 2004.

Compost Facilitie	es: Waste A	Accepted 2	004
	Municipality	County	Tons
DeKalb County Landfill	DeKalb	DeKalb	10,598
Peru Municipal Landfill #2	Peru	LaSalle	1,114
Rockford Composting ¹	Cherry Valley	Winnebago	25,375
Rockford Composting	Rockford	Winnebago	2,928
States Land Improve. 1	Ottawa	LaSalle	1,530
Total			41,545
¹ Permit renewed in 2004			

Average regional recycling rate remains healthy

The Agency does not regulate recycling, nor is the Agency required to obtain statistics. Nevertheless, as a public service, the Agency sought this information from county recycling coordinators, who reported recycling rates ranging from 3.0 to 51.1 percent.

Region One's overall recycling rate of 24.8 percent is a multi-year average because six counties did not report new data in 2004 (see Appendix M for more details). ◆

Municipal Waste Recycled						
	Estimated	Waste Ge			ecycled	
County	Population	Tons	PCD	Tons	Percent	
Boone	47,467	36,376	4.2	8,802	24.2	
Bureau	35,503	22,030	3.4	2,678	12.2	
Carroll ¹	16,941	10,231	3.3	2,194	21.4	
DeKalb	93,089	114,114	6.7	58,352	51.1	
JoDaviess 1	21,678	12,697	3.2	1,425	11.2	
LaSalle	110,000	175,880	8.8	49,205	28.0	
Lee	36,063	32,906	5.0	8,383	25.5	
Ogle	53,686	41,150	4.2	13,409	32.6	
Putnam ¹	6,086	4,332	3.9	552	12.7	
Stephenson	48,979	49,163	5.5	2,190	4.5	
Whiteside	60,186	42,763	3.9	1,303	3.0	
Winnebago	288,900	336,000	6.4	69,100	20.6	
Totals	818,578	877,642	5.9	217,593	24.8% ²	
¹ Has residential re	cycling ordinar	nce				

Has residential recycling ordinance.

Regional average

DeKal	b County Land	fill				
			County D	eKalb		
Municipality I			eKalb			
		Location 18	3370 Somonauk Road			
				15-758-6906		
		Hours of o	_	IonFri.: 8 a.m 3:30	*	
				Iunicipal, nonhazardou	s special*	
		Ti		13.45 per ton		
				aste Management of I		
				aste Management of I	llinois Inc.**	
*Generate	d within county; does not	accept out-of-c		F		
			Facility 1	Facts		
		Identification		378020001		
		Design capacity		660,000		
		tted landfill ar	,			
		ted disposal ar	,			
	Highest permitt			+5		
		ate monitoring water monitor	,	7		
		water momtor thane collectio		es		
	Years remainin		·· • • · · · ·	0.4		
	Date/year to op	0/		958 - 2015		
	Date/year to op	cii Date/yea	1 to close 1.	750 - 2015		
		Waste	Received: 2	002, 2003, 2004		
	TOTAL WA	ASTE ACCEP			FATE WASTE ACC	FPTFD
	gate cu. yds	tons	tons/day	gate cu/yds.	tons	% of total
2002	265,839	80,557	310	0	0	0
2003	274,838	83,284	320	0	0	0
2004	320,041	96,982	373	0	0	0
	e of Origin: Illinois only		f Origin: Illinois	s only 2004 State of	Origin: Illinois only	
	Ren	naining Cap	acities: Jan.	1, 2004 and Jan.	1, 2005	
	2004 certi	fied gate cu. y	ds. (tons)	3,982,000	(1,207	(,000)
2005 certified gate cu. yds. (tons)		ds. (tons)	3,322,000	(1,007	(,000)	
			, ,			· · · · · · · · · · · · · · · · · · ·
		I	Audits and In	spections		
	Solid Waste	Mgt. Fees pai	id in 2004 \$	175,042		
			·			
	LF Paid Local S	W Fees to Co	unty/City D	eKalb		

Contacts

Owner Operator

Waste Management of Illinois Inc.** 18370 Somonauk Road DeKalb, IL 60115-8738 Contact: Mike Wiersema

2 815-758-6906

Waste Management of Illinois Inc.**
18370 Somonauk Road

DeKalb, IL 60115-8738 Contact: Mike Wiersema

**A subsidiary of Waste Management of IL & Waste Management Inc. Midwest, 1001 Fannin, Suite 4000, Houston, TX 77002, 713-512-6200. Regional Office: Waste Management of Illinois Inc., 1411 Opus Place, Suite 400, Downers Grove, IL 60515, 630-724-8400.

Freeport Municipal Landfill #4 (Closed)

County	Stephenson
Municipality	Freeport
Location	2133 S. Walnut Road
Location 2	N/A
Hours of operation	N/A
Waste accepted	N/A*
Tipping fee	N/A
Owner	City of Freeport
Operator	City of Freeport

*Ceased accepting waste 4-5-03.

Facility Facts

Identification number	1770200015
Design capacity, cu.yds.	1,302,907
Total permitted landfill area, acres	33
Permitted disposal area, acres	17
Highest permitted elevation, feet (msl)	855
Leachate monitoring stations	2
Groundwater monitoring wells	9
Methane collection system	None
Years remaining, estimated by landfill	0
Date/year to open Date/year to close	1987 - 4-5-03
1007 001 FEM #0 1 C 00 00 H 107 000 1111 1	1 6. 1. 1 1 1011 1 17

1995-281-LFM #9 approved 6-28-02 allowed 25,000 additional cu. yds. of trash to be landfilled. Extension to complete closure activities approved 8-5-04, Mod. #11.

Waste Received: 2002, 2003, 2004

	TOTAL V	TOTAL WASTE ACCEPTED			OUT-OF-STATE WASTE ACCEPTED		
	gate cu. yds	tons	tons/day	gate cu/yds.	tons	% of total	
2002	122,232	37,040	142	0	0	0	
2003	17,048	5,166	20	0	0	0	
2004	0	0	0	0	0	0	
2002 State	of Origin: Illinois only	y 2003 State of	f Origin: Illinois only	2004 State of C	Origin: N/A		

Remaining Capacities: Jan. 1, 2004 and Jan. 1, 2005

2004 certified gate cu. yds. (tons)	0	(0)
2005 certified gate cu. yds. (tons)	0	(0)

Audits and Inspections

Solid Waste Mgt. Fees paid in 2004	N/A
LF Paid Local SW Fees to County/City	False
Facility inspected by	Illinois FPA Rockford Regional Office

Contacts

Owner

City of Freeport 230 W. Stephenson St. Freeport, IL 61032 Contact: Shelly R. Griswold

2 815-235-8221

Operator

City of Freeport 230 W. Stephenson St. Freeport, IL 61032

Contact: Shelly R. Griswold

2 815-235-8221

Land	Comp Landfill						
			County	LaSalle			
		Muni	icipality	Ottawa			
			Location	2840 E.	13th Road		
		Loca	ation T	815-434-1808			
Hours of operation			MonFri.: 6 a.m 4 p.m.; Sat.: 6 a.m 11:30 a.m.				
Waste accepted			Municipal, nonhazardous special				
			ping fee	\$33 per ton			
		•		LandCo	omp Corp.**		
		0			omp Corp.		
			Facility	y Facts	S		
		Identification	number	099080	8103		
	I	Design capacity,	, cu.yds.	13,398,	000		
	Total permi	tted landfill are	ea, acres	188			
	Permit	ted disposal are	ea, acres	101.5			
	Highest permit	ted elevation, fe	eet (msl)	680			
	Leach	ate monitoring	stations	13			
Groundwater monitoring wells		ng wells	38				
Methane collection system		ı system	Gas-to-	energy (designed)			
Years remaining, estimated by landfill Date/year to open Date/year to close		landfill	25.5				
		to close	11-6-98	3 - 2030			
				2002,	2003, 2004		
		ASTE ACCEPT tons	TED tons/day	OUT-OF-STATE WASTE ACCEPTED			CEPTED % of total
2002	gate cu. yds 629,947	190,893	734		gate cu/yds.	tons 0	0
2002	740,227	224,311	863		0	0	0
2004	780.344	236,468	909		0	0	0
	e of Origin: Illinois only	2003 State of	, ,,	ois only	· ·	rigin: Illinois onl	· ·
	Ren	naining Capa	acities: Ja	n. 1, 20	004 and Jan. 1,	2005	
	2004 certi	fied gate cu. yd	s. (tons)		20,407,000	(6,1	84,000)
2005 certified gate cu. yds. (tons)		s. (tons)		19,938,000	(6,0	42,000)	
		A	udits and	Inspec	ctions		
	Solid Waste	Mgt. Fees paid		\$296,28			
	LF Paid Local S			False			
		Facility insp			EPA, Rockford Re	~	LaSalle Co. Dept. o

Contacts

OwnerOperatorLandComp Corp.**LandComp Corp.13832 S. Kostner Ave.P.O. Box 520Crestwood, IL 60445Ottawa, IL 61350Contact: Khalid UmerContact: Mark Dykema☎ 708-824-3060☎ 815-434-1808

^{**}A subsidiary of Allied Waste Industries Inc., 15880 N. Greenway-Hayden Loop, Suite 100, Scottsdale, AZ 85260, 480-627-2700.

Lee County Landfill Inc.

County	Lee
Municipality	Dixon
Location	1214 S. Bataan Road
Location 2	815-288-4607
Hours of operation	MonSat.: 6 a.m 6 p.m.
Waste accepted	Municipal, nonhazardous special
Tipping fee	\$36 per ton
Owner	Lee County Landfill Inc.**
Operator	Lee County Landfill Inc.**

Facility Facts

Tacin	ty Facts
Identification number	1030205110
Design capacity, cu.yds.	17,000,000
Total permitted landfill area, acres	223
Permitted disposal area, acres	142
Highest permitted elevation, feet (msl)	869
Leachate monitoring stations	5
Groundwater monitoring wells	57
Methane collection system	Active System
Years remaining, estimated by landfill	3.42
Date/year to open Date/year to close	11-11-98 - 2014*
St. A	71 1 1 2 2 12 12 6 2 2 2 1 2 2014 6 1

^{*}As site capacity decreases, it is anticipated that the "gate" volume will also decrease, extending life of site until June 2014. Cell #11 & #12 opened on 10-29-03 and 11-21-03. Mod. #42 & #50 approves operation of part of the leachate recirculation system. Mod. #43 & #46 approves operation of a 7.584 acre Cell 13 on 9-21-04 and 6.748 acre Cell 14 on 10-28-04. Log #2004-453 application to increase capacity by 29.4 million cu. yds. not yet approved.

Waste Received: 2002, 2003, 2004

	TOTAL WASTE ACCEPTED			OUT-OF-STATE WASTE ACCEPTED		
	gate cu. yds	tons	tons/day	gate cu/yds.	tons	% of total
2002	3,444,057	1,043,654	4,014	91,022	27,582	3
2003	4,337,507	1,314,396	5,055	60,908	18,457	1
2004	4,025,263	1,219,777	4,691	15,813	4,792	0
2002 State	e of Origin: Illinois, I	owa, Wisconsin	2003 State of Origi	n: Illinois, Iowa	2004 State of Orig	in: Illinois, Iowa

Remaining Capacities: Jan. 1, 2004 and Jan. 1, 2005

	-, -, - , - , -, -, -, -, -, -, -, -, -,		
2004 certified gate cu. yds. (tons)	17,133,000	(5,192,000)	
2005 certified gate cu. vds. (tons)	13.744.000	(4,165,000)	

Audits and Inspections

Solid Waste Mgt. Fees paid in 2004	\$2,240,326
LF Paid Local SW Fees to County/City	False
Facility inspected by	Illinois EPA, Rockford Regional Office

Contacts

OwnerOperatorLee County Landfill Inc.**Lee County Landfill Inc.**13832 S. Kostner Ave.1214 S. Bataan RoadCrestwood, IL 60445Dixon, IL 61021Contact: Khalid UmerContact: Dave Geier

2 708-824-3060 **2** 815-288-4607 **2** 815-288-4607

^{**}A subsidiary of Allied Waste Industries Inc., 15880 N. Greenway-Hayden Loop, Suite 100, Scottsdale, AZ 85260, 480-627-2700.

Onyx Orchard Hills Landfill

Ogle
Davis Junction
8290 Highway 251
815-874-9000
MonFri.: 4:30 a.m 7 p.m.; Sat.: 4:30 a.m 1 p.m.
Municipal, nonhazardous special
\$47.50 per ton
Onyx Orchard Hills Landfill Inc.**
Onyx Orchard Hills Landfill Inc.**

Facility Facts

T uch	ity I ucts
Identification number	1410175005
Design capacity, cu.yds.	45,369,400
Total permitted landfill area, acres	446.32
Permitted disposal area, acres	251.1*
Highest permitted elevation, feet (msl)	922
Leachate monitoring stations	9
Groundwater monitoring wells	25
Methane collection system	Active
Years remaining, estimated by landfill	22
Date/year to open Date/year to close	1-13-98 - 2026
*Mod #26 approved on 7.26.04 an additional 10.628.655 au v	yds air space (vertical of 40.5 ft, and horizontal expansion of 76

^{*}Mod. #26 approved on 7-26-04 an additional 19,628,655 cu. yds. air space (vertical of 40.5 ft. and horizontal expansion of 76 acres). Phase IV, Module 1 (18 acres) opened 1-31-03. On 9-21-04 & 4-8-05 parts of the leachate recirculation system were approved. Phase V, Module 1 (13 acres) opened 4-8-05.

Waste Received: 2002, 2003, 2004

	TOTAL WASTE ACCEPTED			OUT-OF-ST	TE WASTE A	CCEPTED
	gate cu. yds	tons	tons/day	gate cu/yds.	tons	% of total
2002	4,413,427	1,337,402	5,144	25,663	7,777	1
2003	4,928,362	1,493,443	5,744	3,294	998	0
2004	4,721,672	1,430,810	5,503	277	84	0

2002 State of Origin: Illinois, Wisconsin 2003 State of Origin: Illinois, Wisconsin (Tons per day and year reported differently by operator) 2004 State of Origin: Illinois, Wisconsin

Remaining Capacities: Jan. 1, 2004 and Jan. 1, 2005

2004 certified gate cu. yds. (tons)	57.054.000	(17,289,000)	
2004 certifica gate ca. yas. (tolis)	37,034,000	(17,267,000)	
2005 certified gate cu. yds. (tons)	102,387,000	(31,026,000)	

Audits and Inspections

Solid Waste Mgt. Fees paid in 2004	\$2,121,844
LF Paid Local SW Fees to County/City	False
Facility inspected by	Illinois EPA, Rockford Regional Office & Ogle County Solid
	Waste Management Department

Contacts

Owner Operator

Onyx Orchard Hills Landfill Inc.**
8290 Highway 251 South
Davis Junction, IL 61020
Contact: Chris Peters
815-874-9000

Onyx Orchard Hills Landfill Inc.**
8290 Highway 251 South
Davis Junction, IL 61020
Contact: Chris Peters
8815-874-9000

^{**}An affiliate of Onyx Waste Services, 125 S. 84th St., Suite 200, Milwaukee, WI 53214, 414-479-7800 and a subsidiary of Onyx North America, 1605 Main St., Ste. 904, Sarasota, FL 34236, 941-953-9111 and Veolia Environnement, France.

Prairie Hill Recycling and Disposal Facility Whiteside County Municipality Morrison Location 18762 Lincoln Road **Location** 815-772-7308 Mon.-Fri.: 6 a.m. - 4 p.m.; Sat.: 6 a.m. - noon Hours of operation Waste accepted Municipal, declassified special streams Tipping fee \$19 per ton Owner Whiteside County Operator Waste Management of Illinois Inc.**

Facility Facts						
Identification number	1950350014					
Design capacity, cu.yds.	28,300,000					
Total permitted landfill area, acres	423					
Permitted disposal area, acres	226					
Highest permitted elevation, feet (msl)	877					
Leachate monitoring stations	12					
Groundwater monitoring wells	41					
Methane collection system	None					
Years remaining, estimated by landfill	30*					
Date/year to open Date/year to close	8-26-96 - 2035					
*Site expected to close in approximately 30 years On 1-13-05	Mod #3/ approved leachate recirculation procedures					

^{*}Site expected to close in approximately 30 years. On 1-13-05 Mod. #34 approved leachate recirculation procedures.

Waste Received: 2002, 2003, 2004

	TOTAL WASTE ACCEPTED			OUT-OF-STATE WASTE ACCEPTED		
	gate cu. yds	tons	tons/day	gate cu/yds.	tons	% of total
2002	648,129	196,403	755	59,014	17,883	9
2003	900,600	272,909	1,050	54,380	16,479	6
2004	1,100,359	333,442	1,282	72,854	22,077	7
2002 State	e of Origin: Illinois, Iowa	2003 State	of Origin: Illinois, Iowa	2004 State of	of Origin: Illinois, Iow	a

Remaining Capacities:	Jan. 1, 2004 and Jan. 1, 2005	
2004 certified gate cu. yds. (tons)	45,581,000	(13,812,000)
2005 certified gate cu. yds. (tons)	44,930,000	(13,615,000)

Audits and Inspections						
Solid Waste Mgt. Fees paid in 2004 \$560,725						
LF Paid Local SW Fees to County/City	False					
Facility inspected by	Illinois FPA Rockford Regional Office					

Contacts

OwnerOperatorWhiteside CountyWaste Management of Illinois Inc.**Whiteside County Courthouse, 200 E. Knox St.18762 Lincoln Road

Morrison, IL 61270Morrison, IL 61270Contact: Peter PetrowskyContact: Ian Johnson☎ 815-772-7651☎ 630-232-7664

^{**}A subsidiary of Waste Management of IL & Waste Management Inc. Midwest, 1001 Fannin, Suite 4000, Houston, TX 77002, 713-512-6200. Regional Office: Waste Management of Illinois Inc., 1411 Opus Place, Suite 400, Downers Grove, IL 60515, 630-724-8400.

Rochelle Municipal Landfill No. 2 County Municipality Location Location	Ogle Rochel			
Municipality Location Location	Rochel			
Location Location		la.		_
Location 2		ulford Road		
	815-38			
Hours of operation		at.: 6 a.m 6 p.m	1	
Waste accepted		pal, nonhazardous		
Tipping fee	\$45 per		<u> Брестиг</u>	
Owner	_	Rochelle		
Operator		le Waste Disposal	LLC	
To a	:1:4 E4			
	ility Facts			
Identification number Design capacity, cu.yds.	141803 1,827,9			
Total permitted landfill area, acres	N/A			
Permitted disposal area, acres	80.6			
Highest permitted elevation, feet (msl)	876			
Leachate monitoring stations	6			
Groundwater monitoring wells	14			
Methane collection system	Flares			
Years remaining, estimated by landfill	2.9			
Date/year to open Date/year to close	6-30-72	2 - 2008		
Permit renewed 2-28-03.	0 30 72	2000		
Waste Receive	ed: 2002,	2003, 2004		
TOTAL WASTE ACCEPTED		OUT-OF-ST	ATE WASTE ACC	EPTED
gate cu. yds tons tons	/day	gate cu/yds.	tons	% of total
2002 328,000 99,394 38	82	0	0	0
2003 327,000 99,091 38	81	0	0	0
	06	0	0	0
2002 State of Origin: Illinois only 2003 State of Origin: 1			Origin: Illinois only	
Remaining Capacities:	Jan. 1, 2			
2004 certified gate cu. yds. (tons)		1,139,000	(345	5,000)
2005 certified gate cu. yds. (tons)		1,013,000	(307	7,000)
Audits a	nd Inspec	rtions		
Solid Waste Mgt. Fees paid in 2004	\$52,63			
LF Paid Local SW Fees to County/City		City of Rochelle)		
Facility inspected by	Illinois	•	egional Office & Og artment	le County Solid
~	Contacts			

Owner

City of Rochelle

420 N. 6th St. (6th St. & 5th Ave.)

Rochelle, IL 61068 Contact: Joe Salitros ☎ 815-561-2000 Operator

Rochelle Waste Disposal LLC 5450 Wansford Way, Ste. 201B

Rockford, IL 61109 Contact: Clyde Gelderloos

2 815-562-6718

Winne	ebago Reclam	ation Servi	ce Inc.			
			County	Winnebago		
		Mu	nicipality	Rockford		
			Location	8403 Lindenwood Road		
		Lo	cation 🖀	815-874-4806		
		Hours of o	operation	MonFri.: 6 a.m 7 p.m		p.m.
		Waste	accepted	Municipal, nonhazardous	special	
		Ti	pping fee	\$60 per ton		
			Owner	Winnebago Reclamation Service Inc.		
			Operator	Winnebago Reclamation	Service Inc.	
			Facilit	y Facts		
		Identification	number	2018080001		
		Design capacit	y, cu.yds.	21,012,300*		
	Total pe	rmitted landfill aı	rea, acres	235		
	Per	mitted disposal ar	rea, acres	42.7 (northern); 27.5 (sou	thern) = 70.2	
	Highest per	mitted elevation,	feet (msl)	865 (northern); 856 (south	hern)	
	Le	achate monitorin	g stations	6		
	Grou	undwater monitor	ring wells	45		
		Methane collection	•	Gas-to-energy		
	Years remain	ining, estimated b	y landfill	8		
		o open Date/yea		4-30-72 - 2012		
*Addition	al capacity of 1,798,84	40 in-place cu. yds	. permitted on	4-27-04 adding five more	years of site life (2	2012).
		Waste	Received:	2002, 2003, 2004		
		WASTE ACCEP		-	ATE WASTE AC	
	gate cu. yds	tons	tons/day	y gate cu/yds.	tons	% of total
2002	1,369,926	415,129	1,597	0	0	0
2003	1,106,058	335,169	1,289	0	0	0
				_	_	_

	TOTAL WASTE ACCEPTED		OUT-OF-STATE WASTE ACCEPTED			
	gate cu. yds	tons	tons/day	gate cu/yds.	tons	% of total
2002	1,369,926	415,129	1,597	0	0	0
2003	1,106,058	335,169	1,289	0	0	0
2004	1,022,198	309,757	1,191	0	0	0
2002 Stat	e of Origin: Illinois only	2003 State of	of Origin: Illinois only	2004 State of C	rigin: Illinois only	

Remaining Capacities: Jan. 1, 2004 and Jan. 1, 2005 4,723,000 2004 certified gate cu. yds. (tons) (1,431,000)2005 certified gate cu. yds. (tons) 8,279,000 (2,509,000)

Audits and Inspections		
Solid Waste Mgt. Fees paid in 2004	\$473,927	
LF Paid Local SW Fees to County/City	False	
Facility inspected by	Illinois EPA, Rockford Regional Office	

Contacts

Winnebago Reclamation Service Inc. Winn	nebago Reclamation Service Inc.
8403 Lindenwood Road 8403	B Lindenwood Road
Rockford, IL 61109 Rock	cford, IL 61109
Contact: John Lichty Cont	act: John Lichty
☎ 815-874-4806 ☎ 8	15-874-4806

Lee Co. Landfill LSW Transfer Facility (Active)

Municipality Dixon Location 1214 S. Bataan Road Location 815-288-4607	County	Lee
	Municipality	Dixon
Location 815-288-4607	Location	1214 S. Bataan Road
	Location 2	815-288-4607
Hours of operation MonSat.: 24 hours per day	Hours of operation	MonSat.: 24 hours per day
Waste accepted Landscape waste only	Waste accepted	Landscape waste only
Tipping fee \$24/ton	Tipping fee	\$24/ton
Owner Lee County Landfill Inc.**	Owner	Lee County Landfill Inc.**
Operator Lee County Landfill Inc.**	Operator	Lee County Landfill Inc.**

Facility Facts

	Identification number	1030205110
	Opened, year	2002
	Facility acreage	N/A
0 1 4 2 6 0 2		

Opened on 4-26-02.

Waste Received: 2002, 2003, 2004

	Tons per year	Tons per day (average)
2002	0	0
2003	1,073	4
2004	1,753	6

Inspections

Facility inspected by Illinois EPA, Rockford Regional Office

Contacts

Owner	Operator
Lee County Landfill Inc.**	Lee County Landfill Inc.*

 Steve Smith
 Dave Geier

 13832 S. Kostner Ave.
 1214 S. Bataan Road

 Crestwood, IL 60445
 Dixon, IL 61021

 ☎ 708-824-3060
 ☎ 815-288-4607

^{**}A subsidiary of Allied Waste Industries Inc., 15880 N. Greenway-Hayden Loop, Suite 100, Scottsdale, AZ 85260, 480-627-2700.

MDI Environmental Systems Transfer Station #1 (Active)		
County	Carroll	
Municipality	Lanark	
Location 30687 Rte. 52 & 64		
Location 2 815-938-3602		
Hours of operation	MonFri.: 6 a.m 6 p.m.; Sat.: 6 a.m 4 p.m.	
Waste accepted	Municipal, recyclables	
Tipping fee	\$50/ton	
Owner	Moring Disposal Inc.	

Facility Facts		
Identification number	0150100001	
Opened, year	1994	
Facility acreage	5	

Operator

Waste Received: 2002, 2003, 2004 Tons per day (average) Tons per year

2002	41,280	160	
2003	49,000	190	
2004	45,367	176	

Inspections

Facility inspected by Illinois EPA, Rockford Regional Office

MDI Environmental Systems

Contacts	
Owner	Operator
Moring Disposal Inc.	MDI Environmental Systems
Dennis R. Pate	Dennis R. Pate
306 E. Main	P.O. Box 158
Forreston, IL 61030	Forreston, IL 61030
8 15-938-3602	2 815-493-6331

Iontgomery Trucking (Active)		
County	JoDaviess	
Municipality	Elizabeth	
Location	Route 20 West	
Location 2	815-777-0672	
Hours of operation MonFri.: 8 a.m 3 p.m.; Sat.: 8 a.m11 a.m.		
Waste accepted Municipal, recyclables		
Tipping fee	N/A	
Owner	Montgomery Trucking	
Operator	Montgomery Trucking	
Facili	ity Facts	
Identification number	0850155009	
Opened, year	1997	
Facility acreage	1.32	

Waste Received:	2002.	2003.	2004
-----------------	-------	-------	------

	Tons per year	Tons per day (average)
2002	0	0
2003	0	0
2004	0	0

Tons per year and average tons per day are unknown.

Owner

Inspections

Facility inspected by Illinois EPA, Rockford Regional Office

Contacts Operator

Montgomery Trucking	Montgomery Trucking
Gordy Montgomery	Gordy Montgomery
929 Fulton St., P.O. Box 6081	929 Fulton St., P.O. Box 6081
Galena, IL 61036	Galena, IL 61036
2 815-777-0672	8 15-777-0672

Princeton Solid Waste Transfer	r St	ation	(Active)	
	~	,	Ъ	

Municipality	Princeton
Location	101 Peggy Lane
Location 2	815-875-1682
Hours of operation	MonSat.: 5 a.m 5 p.m.
Waste accepted	Municipal, recyclables
Tipping fee	\$40/ton
Owner	City of Princeton
Operator	Dean's Transfer Services Inc.

New operator for 2004.

Facility Facts

Identification number	0110850012
Opened, year	1993
Facility acreage	5

Waste Received: 2002, 2003, 2004

	Tons per year	Tons per day (average)
2002	16,072	59
2003	19,781	72
2004	30,879	113

Inspections

Facility inspected by Illinois EPA, Rockford Regional Office

Contacts

Owner	Operator

City of PrincetonDean's Transfer Services Inc.Steve WrightSteve Schmitt2 S. Main St.1922 Park Ave. WestPrinceton, IL 61356Princeton, IL 61356☎ 815-875-2631☎ 815-875-2293

	County	Winnebago
	Municipality	Cherry Valley
	Location	6200 Baxter Rd
	Location 🖀	815-381-5641
	Hours of operation	N/A
	Waste accepted	Landscape waste
	Tipping fee Owner	N/A City of Rockford
	Operator	Winnebago Reclamation Service Inc.
	Орегию	Winnesdays Reclamation Service Inc.
	Facili	ity Facts
	Identification number	2010301128
	Opened, year	1999 -
	Facility acreage	38.4
	Waste Received	: 2002, 2003, 2004
T	ons per year	Tons per day (average)
2002	0	0
2003	0	0
2004	0	0
Inactive in 2004		
	Insp	ections
	Facility inspected by	Illinois EPA, Rockford Regional Office
	Con	ntacts
		Operator
Owner		Winnelson Desleading Coming Inc
		winnebago Reciamation Service Inc.
Owner City of Rockford John Gessner		Winnebago Reclamation Service Inc. John Lichty
City of Rockford		
City of Rockford John Gessner		John Lichty

County Carroll	.; Sat.: 8 a.m noon
Location	.; Sat.: 8 a.m noon
Hours of operation TueWed.: 8 a.m 11:30 a.m Waste accepted Municipal, landscape waste, recompleted Tipping fee N/A Owner City of Savanna Operator City of Savanna	
Waste accepted Municipal, landscape waste, recompleted N/A	
Tipping fee N/A Owner City of Savanna Operator City of Savanna Operator City of Savanna	/clables
Owner City of Savanna Operator City of Savanna	
City of Savanna	
Facility Facts Identification number 0150250005 Opened, year 1990 Facility acreage 1	
Identification number 0150250005 Opened, year 1990	
Opened, year 1990 Facility acreage 1	
Opened, year 1990	
Facility acreage 1	
Tons per year Tons per day (av.) 2002 0 2003 0 0 0	
2002 0 0 2003 0 0	
2003 0 0	rerage)
2003 0 0	
2004 0	
Tons per year and average tons per day are unknown.	
Inspections	
Facility inspected by Illinois EPA, Rockford Regiona	l Office
Contacts	
Owner Operator	
City of Savanna City of Savanna	
Γimothy Schoenig Timothy Schoenig	
101 Main St. 101 Main St.	
Savanna, IL 61074 Savanna, IL 61074	
☎ 815-273-2251 ☎ 815-273-2251	

Waste Management/Rockford Transfer Station (Active)

County	Winnebago
Municipality	Roscoe
Location	13125 N. Second St.
Location 2	815-389-6180
Hours of operation	MonSat.: 4 a.m 10 p.m.
Waste accepted	Municipal, landscape waste
Tipping fee	N/A
Owner	Waste Management of Wisconsin Inc.**
Operator	Waste Management of Rockford**

Facility Facts

Identification number	2010400008
Opened, year	1984
Facility acreage	N/A
1 / 1	

Waste Received: 2002, 2003, 2004

	Tons per year	Tons per day (average)
2002	70,887	272
2003	76,362	294
2004	78,520	302

Inspections

Facility inspected by Illinois EPA, Rockford Regional Office

Contacts

) perator
)

Waste Management of Wisconsin Inc.**
Richard L. Ancelet
West 124 North, 8925 Boundary Road

Menomonee Falls, WI 53051 **☎** 262-251-4000

Waste Management of Rockford** Gregory Kaminski

13125 N. 2nd St., P.O. Box 359

Roscoe, IL 61073 **2** 815-389-6180

^{**}A subsidiary of Waste Management Inc. Midwest, 1001 Fannin, Suite 4000, Houston, TX 77002, 713-512-6200.

	County	DeKalb	
	Municipality	DeKalb	
	Location	18370 Somonauk Road	d
	Location 🖀	815-758-6906	
	Hours of operation	MonFri.: 8 a.m 3:3	
	Waste Accepted	Grass, leaves, brush, v	E
	Owner Operator	Waste Management of Waste Management of	
*Maximum am	ounts accepted 80,000 cu. yds. per year.	waste Management of	minois nic.
Facility Facts	same assepted co, coo car y do. per y car.		
	Identification number	0378020001	
	Date/Year Open - Date/Year Closed	2-8-90 -	
	Permit Expires	1-15-06*	
	Facility Inspected By	Illinois EPA, Rockford	l Regional Office
Permit renewal	pending		
Landscape Wa	ste Received (cu. yds): 2002, 2003 & 2004		
	Grass	Leaves	Brush
	cu. yds.	cu. yds.	cu. yds.
2002	0	0	0
2003	0	0	0
2004	0	0	0
	ot itemize landscape waste components.	 	
Total Landsca	pe Waste Received (tons): 2002, 2003 & 2004		
	2002 tons per year		5,681
	2003 tons per year		8,410
	2004 tons per year	1	0,598
2004 A	Usad/Cald (askis sanda)		
2004 Amounts	Used/Sold (cubic yards)		
		Composted	Chipped/Shredded
	Land Reclamation	0	0
	Daily Landfill Cover	0	
	•		Λ
	Final Landfill Cover	0	0
Land Anni:	Final Landfill Cover Landscaping	8,843	0
Land Appli	Final Landfill Cover Landscaping cation at Agronomic Rates	8,843 0	0
Land Applic	Final Landfill Cover Landscaping	8,843	0

Contacts

Owner Operator

Waste Management of Illinois Inc.** Mike Wiersema 18370 Somonauk Road DeKalb, IL 60115-8738

2 815-758-6906

Waste Management of Illinois Inc.** Mike Wiersema 18370 Somonauk Road

DeKalb, IL 60115-8738 **☎** 815-758-6906

**A subsidiary of Waste Management Inc. Midwest, 1001 Fannin, Suite 4000, Houston, TX 77002, 713-512-6200. Regional Office: Waste Management of Illinois Inc., 1411 Opus Place, Suite 400, Downers Grove, IL 60515, 630-724-8400.

County	Stephenson	
Municipality	Freeport	
Location	2133 S. Walnut Road	
Location 🖀	815-232-3821	
Hours of operation		
Waste Accepted		
Owner	<u> </u>	
Operator	City of Freeport	
acility Facts		
Identification number	1770200015	
Date/Year Open - Date/Year Closed	3-23-90 - 12-31-02*	
Permit Expires		
Facility Inspected By	Illinois EPA, Rockford Reg	gional Office
Certificate of Closure issued 1-9-04.		
Landscape Waste Received (cu. yds): 2002, 2003 & 2004		
Grass	Leaves	Brush
cu. yds.	cu. yds.	cu. yds.
002 2,014	3,530	2,372
0003 0	0	0
004 0	0	0
-		8
Cotal Landscape Waste Received (tons): 2002, 2003 & 20 2002 tons per year 2003 tons per year	1,86	8
2002 tons per year	1,86	
2002 tons per year 2003 tons per year	1,86	0
2002 tons per year 2003 tons per year 2004 tons per year	1,86	0
2002 tons per year 2003 tons per year 2004 tons per year	1,86	0
2002 tons per year 2003 tons per year 2004 tons per year 004 Amounts Used/Sold (cubic yards)	1,86 Composted	0 0 Chipped/Shredded
2002 tons per year 2003 tons per year 2004 tons per year 2004 Amounts Used/Sold (cubic yards) Land Reclamation Daily Landfill Cover	Composted 0	O Chipped/Shredded
2002 tons per year 2003 tons per year 2004 tons per year 2004 Amounts Used/Sold (cubic yards) Land Reclamation Daily Landfill Cover Final Landfill Cover	Composted 0 0 0	Chipped/Shredded
2002 tons per year 2003 tons per year 2004 tons per year 2004 Amounts Used/Sold (cubic yards) Land Reclamation Daily Landfill Cover Final Landfill Cover Landscaping	Composted 0 0 0 0	Chipped/Shredded 0 0 0 0 0 0
2002 tons per year 2003 tons per year 2004 tons per year 2004 Amounts Used/Sold (cubic yards) Land Reclamation Daily Landfill Cover Final Landfill Cover Landscaping Land Application at Agronomic Rates	1,86 Composted 0 0 0 0 0	Chipped/Shredded 0 0 0 0 0 0 0 0
2002 tons per year 2003 tons per year 2004 tons per year 2004 tons per year 2004 Amounts Used/Sold (cubic yards) Land Reclamation Daily Landfill Cover Final Landfill Cover Landscaping Land Application at Agronomic Rates Other	1,86 Composted 0 0 0 0 0 0 0	Chipped/Shredded 0 0 0 0 0 0 0 0 0 0 0
2002 tons per year 2003 tons per year 2004 tons per year 2004 Amounts Used/Sold (cubic yards) Land Reclamation Daily Landfill Cover Final Landfill Cover Landscaping Land Application at Agronomic Rates	1,86 Composted 0 0 0 0 0	Chipped/Shredded 0 0 0 0 0 0 0 0
2002 tons per year 2003 tons per year 2004 tons per year 2004 Amounts Used/Sold (cubic yards) Land Reclamation Daily Landfill Cover Final Landfill Cover Landscaping Land Application at Agronomic Rates Other TOTAL	1,86 Composted 0 0 0 0 0 0 0	Chipped/Shredded 0 0 0 0 0 0 0 0 0 0
2002 tons per year 2003 tons per year 2004 tons per year 2004 Amounts Used/Sold (cubic yards) Land Reclamation Daily Landfill Cover Final Landfill Cover Landscaping Land Application at Agronomic Rates Other TOTAL	1,86 Composted 0 0 0 0 0 0 0 0	Chipped/Shredded 0 0 0 0 0 0 0 0 0 0
2002 tons per year 2003 tons per year 2004 tons per year 2004 tons per year 2004 Amounts Used/Sold (cubic yards) Land Reclamation Daily Landfill Cover Final Landfill Cover Landscaping Land Application at Agronomic Rates Other TOTAL Contacts Owner	Composted	Chipped/Shredded 0 0 0 0 0 0 0 0 0 0
2002 tons per year 2003 tons per year 2004 tons per year 2004 tons per year 2004 Amounts Used/Sold (cubic yards) Land Reclamation Daily Landfill Cover Final Landfill Cover Landscaping Land Application at Agronomic Rates Other TOTAL Contacts Owner Eity of Freeport	Composted 0 0 0 0 0 0 0 O O O O O O O O O O O O	Chipped/Shredded 0 0 0 0 0 0 0 0 0 0
2002 tons per year 2003 tons per year 2004 tons per year 2004 tons per year 2004 Amounts Used/Sold (cubic yards) Land Reclamation Daily Landfill Cover Final Landfill Cover Landscaping Land Application at Agronomic Rates Other TOTAL Contacts Owner City of Freeport thelly R. Griswold	Composted 0 0 0 0 0 0 0 O O O O O Street or City of Freeport Shelly R. Griswold	Chipped/Shredded 0 0 0 0 0 0 0 0 0 0 0
2002 tons per year 2003 tons per year 2004 tons per year 2004 tons per year 2004 Amounts Used/Sold (cubic yards) Land Reclamation Daily Landfill Cover Final Landfill Cover Landscaping Land Application at Agronomic Rates Other TOTAL Contacts Owner Eity of Freeport	Composted 0 0 0 0 0 0 0 O O O O O O O O O O O O	Chipped/Shredded 0 0 0 0 0 0 0 0 0 0 0

Peru Munic	-p-0: = 0::: p-0:: p-0:: p	• ,	
	County	LaSalle	
	Municipality	Peru	
	Location	Route 251 & Ben Samek Roa	nd
	Location 2	N/A	
	Hours of operation	MonFri.: 7 a.m 4 p.m.	
	Waste Accepted Owner	Grass, leaves, brush City of Peru	
	Operator	City of Peru	
	Орегани	City of Feru	
Facility Facts			
	Identification number	0990850002	
	Date/Year Open - Date/Year Closed	6-1-90 -	
	Permit Expires	4-1-08	
	Facility Inspected By	Illinois EPA, Rockford Region	onal Office & LaSalle County
		Department of Environmenta	
Permit renewed for	or additional five years on 5-12-03.		
Landscape Waste	Received (cu. yds): 2002, 2003 & 2004		
	Grass	Leaves	Brush
	cu. yds.	cu. yds.	cu. yds.
2002	1,894	2,068 37	
		2,000	3/9
2003	2,015	1,880	388
2004	2,015 1,549	1,880 1,952	
2004 *416 cu. yds. of wo	2,015	1,880 1,952 cu. yd.	388
2004 *416 cu. yds. of wo	2,015 1,549 ood chips were converted at 500 pounds per	1,880 1,952 cu. yd.	388
2004 ⁶ 416 cu. yds. of wo	2,015 1,549 ood chips were converted at 500 pounds per Waste Received (tons): 2002, 2003 & 2004	1,880 1,952 cu. yd.	388
2004 *416 cu. yds. of wo	2,015 1,549 ood chips were converted at 500 pounds per Waste Received (tons): 2002, 2003 & 2004 2002 tons per year	1,880 1,952 cu. yd. 4	388
2004 416 cu. yds. of wo Fotal Landscape V	2,015 1,549 ood chips were converted at 500 pounds per Waste Received (tons): 2002, 2003 & 2004 2002 tons per year 2003 tons per year	1,880 1,952 cu. yd. 4 1,266 1,279	388
2004 *416 cu. yds. of wo Fotal Landscape V	2,015 1,549 od chips were converted at 500 pounds per Waste Received (tons): 2002, 2003 & 2004 2002 tons per year 2003 tons per year 2004 tons per year	1,880 1,952 cu. yd. 4 1,266 1,279	388
2004 *416 cu. yds. of wo Fotal Landscape V	2,015 1,549 od chips were converted at 500 pounds per Waste Received (tons): 2002, 2003 & 2004 2002 tons per year 2003 tons per year 2004 tons per year	1,880 1,952 cu. yd. 4 1,266 1,279 1,114	388 416
2004 *416 cu. yds. of wo Fotal Landscape V	2,015 1,549 ood chips were converted at 500 pounds per Waste Received (tons): 2002, 2003 & 2004 2002 tons per year 2003 tons per year 2004 tons per year ed/Sold (cubic yards) Land Reclamation	1,880 1,952 cu. yd. 4 1,266 1,279 1,114 Composted	388 416 Chipped/Shredded
2004 *416 cu. yds. of wo Fotal Landscape V	2,015 1,549 ood chips were converted at 500 pounds per Waste Received (tons): 2002, 2003 & 2004 2002 tons per year 2003 tons per year 2004 tons per year ed/Sold (cubic yards) Land Reclamation Daily Landfill Cover	1,880 1,952 cu. yd. 4 1,266 1,279 1,114 Composted 0 0	388 416 Chipped/Shredded 0 0
2004 *416 cu. yds. of wo Fotal Landscape V	2,015 1,549 ood chips were converted at 500 pounds per Waste Received (tons): 2002, 2003 & 2004 2002 tons per year 2003 tons per year 2004 tons per year ed/Sold (cubic yards) Land Reclamation Daily Landfill Cover Final Landfill Cover	1,880 1,952 cu. yd. 4 1,266 1,279 1,114 Composted 0 0 150	388 416 Chipped/Shredded 0 0 0
2004 *416 cu. yds. of wo Fotal Landscape V 2004 Amounts Use	2,015 1,549 ood chips were converted at 500 pounds per Waste Received (tons): 2002, 2003 & 2004 2002 tons per year 2003 tons per year 2004 tons per year ed/Sold (cubic yards) Land Reclamation Daily Landfill Cover Final Landfill Cover Landscaping	1,880 1,952 cu. yd. 4 1,266 1,279 1,114 Composted 0 0 150 1,250	388 416 Chipped/Shredded 0 0 0 0 250
2004 *416 cu. yds. of wo Fotal Landscape V 2004 Amounts Use	2,015 1,549 od chips were converted at 500 pounds per Waste Received (tons): 2002, 2003 & 2004 2002 tons per year 2003 tons per year 2004 tons per year ed/Sold (cubic yards) Land Reclamation Daily Landfill Cover Final Landfill Cover Landscaping on at Agronomic Rates	1,880 1,952 cu. yd. 4 1,266 1,279 1,114 Composted 0 0 150 1,250 0	388 416 Chipped/Shredded 0 0 0 250 0
2004 F416 cu. yds. of wo	2,015 1,549 ood chips were converted at 500 pounds per Waste Received (tons): 2002, 2003 & 2004 2002 tons per year 2003 tons per year 2004 tons per year 2004 tons per year 2014 tons per year 2015 Land Reclamation Daily Landfill Cover Final Landfill Cover Landscaping on at Agronomic Rates Other	1,880 1,952 cu. yd. 4 1,266 1,279 1,114 Composted 0 0 150 1,250 0 0	388 416 Chipped/Shredded 0 0 0 250 0
2004 *416 cu. yds. of wo Total Landscape V 2004 Amounts Use	2,015 1,549 od chips were converted at 500 pounds per Waste Received (tons): 2002, 2003 & 2004 2002 tons per year 2003 tons per year 2004 tons per year ed/Sold (cubic yards) Land Reclamation Daily Landfill Cover Final Landfill Cover Landscaping on at Agronomic Rates	1,880 1,952 cu. yd. 4 1,266 1,279 1,114 Composted 0 0 150 1,250 0	388 416 Chipped/Shredded 0 0 0 250 0
2004 *416 cu. yds. of wo Total Landscape V 2004 Amounts Use Land Application	2,015 1,549 ood chips were converted at 500 pounds per Waste Received (tons): 2002, 2003 & 2004 2002 tons per year 2003 tons per year 2004 tons per year 2004 tons per year 2014 tons per year 2015 Land Reclamation Daily Landfill Cover Final Landfill Cover Landscaping on at Agronomic Rates Other	1,880 1,952 cu. yd. 4 1,266 1,279 1,114 Composted 0 0 150 1,250 0 0	388 416 Chipped/Shredded 0 0 0 250 0
Total Landscape V	2,015 1,549 ood chips were converted at 500 pounds per Waste Received (tons): 2002, 2003 & 2004 2002 tons per year 2003 tons per year 2004 tons per year 2004 tons per year 2014 tons per year 2015 Land Reclamation Daily Landfill Cover Final Landfill Cover Landscaping on at Agronomic Rates Other	1,880 1,952 cu. yd. 4 1,266 1,279 1,114 Composted 0 0 150 1,250 0 0	388 416 Chipped/Shredded 0 0 0 250 0
2004 *416 cu. yds. of wo Total Landscape V 2004 Amounts Use Land Application Contacts Owner	2,015 1,549 ood chips were converted at 500 pounds per Waste Received (tons): 2002, 2003 & 2004 2002 tons per year 2003 tons per year 2004 tons per year 2004 tons per year 2014 tons per year 2015 Land Reclamation Daily Landfill Cover Final Landfill Cover Landscaping on at Agronomic Rates Other	1,880 1,952 cu. yd. 4 1,266 1,279 1,114 Composted 0 0 150 1,250 0 0 1,400 Operator	388 416 Chipped/Shredded 0 0 0 250 0
2004 *416 cu. yds. of wo Total Landscape V 2004 Amounts Use Land Application Contacts Owner City of Peru	2,015 1,549 ood chips were converted at 500 pounds per Waste Received (tons): 2002, 2003 & 2004 2002 tons per year 2003 tons per year 2004 tons per year 2004 tons per year ed/Sold (cubic yards) Land Reclamation Daily Landfill Cover Final Landfill Cover Landscaping on at Agronomic Rates Other TOTAL	1,880 1,952 cu. yd. 4 1,266 1,279 1,114 Composted 0 0 150 1,250 0 0 1,400 Operator City of Peru	388 416 Chipped/Shredded 0 0 0 250 0
2004 *416 cu. yds. of wo Total Landscape V 2004 Amounts Use Land Application Contacts Owner City of Peru Stephen L. Kowalc	2,015 1,549 ood chips were converted at 500 pounds per Waste Received (tons): 2002, 2003 & 2004 2002 tons per year 2003 tons per year 2004 tons per year 2004 tons per year ed/Sold (cubic yards) Land Reclamation Daily Landfill Cover Final Landfill Cover Landscaping on at Agronomic Rates Other TOTAL	1,880 1,952 cu. yd. 4 1,266 1,279 1,114 Composted 0 0 150 1,250 0 0 1,400 Operator City of Peru Stephen L. Kowalczyk	388 416 Chipped/Shredded 0 0 0 250 0
2004 *416 cu. yds. of wo Total Landscape V 2004 Amounts Use Land Application Contacts Owner City of Peru	2,015 1,549 ood chips were converted at 500 pounds per Waste Received (tons): 2002, 2003 & 2004 2002 tons per year 2003 tons per year 2004 tons per year 2004 tons per year ed/Sold (cubic yards) Land Reclamation Daily Landfill Cover Final Landfill Cover Landscaping on at Agronomic Rates Other TOTAL	1,880 1,952 cu. yd. 4 1,266 1,279 1,114 Composted 0 0 150 1,250 0 0 1,400 Operator City of Peru	388 416 Chipped/Shredded 0 0 0 250 0

County	Winnebago	
Municipality		
Location		
Location 2		
Hours of operation		
Waste Accepted		
Owner	-	
Operator	Rock River Disposal Services I	nc.
Cacility Facts		
Identification number	2010301128	
Date/Year Open - Date/Year Closed	10-26-89 -	
Permit Expires	s 7-1-09	
Facility Inspected By	Illinois EPA, Rockford Regiona	al Office
Permit renewed on 7-27-04 for another five years.		
Landscape Waste Received (cu. yds): 2002, 2003 & 2004 Grass	Leaves	Brush
cu. yds.	cu. yds.	cu. yds.
28,832	32,305	8,280
003 33,540	34,470	15,467
004 39,442	37,235	14,340
otal Landscape Waste Received (tons): 2002, 2003 & 20 2002 tons per year		
Cotal Landscape Waste Received (tons): 2002, 2003 & 20 2002 tons per year 2003 tons per year 2004 tons per year	19,266 22,630	
2002 tons per year 2003 tons per year	19,266 22,630	
2002 tons per year 2003 tons per year 2004 tons per year 2004 Amounts Used/Sold (cubic yards)	19,266 22,630	Chipped/Shredded
2002 tons per year 2003 tons per year 2004 tons per year	19,266 22,630 25,375	Chipped/Shredded
2002 tons per year 2003 tons per year 2004 tons per year 2004 Amounts Used/Sold (cubic yards)	19,266 22,630 25,375 Composted	
2002 tons per year 2003 tons per year 2004 tons per year 2004 Amounts Used/Sold (cubic yards) Land Reclamation	19,266 22,630 25,375 Composted 0	0
2002 tons per year 2003 tons per year 2004 tons per year 2004 Amounts Used/Sold (cubic yards) Land Reclamation Daily Landfill Cover	19,266 22,630 25,375 Composted 0 0	0
2002 tons per year 2003 tons per year 2004 tons per year 2004 Amounts Used/Sold (cubic yards) Land Reclamation Daily Landfill Cover Final Landfill Cover Landscaping	19,266 22,630 25,375 Composted 0 0 0	0 0 0
2002 tons per year 2003 tons per year 2004 tons per year 2004 Amounts Used/Sold (cubic yards) Land Reclamation Daily Landfill Cover Final Landfill Cover Landscaping Land Application at Agronomic Rates	19,266 22,630 25,375 Composted 0 0 0 0 0	0 0 0 0 0
2002 tons per year 2003 tons per year 2004 tons per year 2004 Amounts Used/Sold (cubic yards) Land Reclamation Daily Landfill Cover Final Landfill Cover Landscaping Land Application at Agronomic Rates Other	19,266 22,630 25,375 Composted 0 0 0 0 0 0 0	0 0 0 0 0
2002 tons per year 2003 tons per year 2004 tons per year 2004 Amounts Used/Sold (cubic yards) Land Reclamation Daily Landfill Cover Final Landfill Cover Landscaping Land Application at Agronomic Rates	19,266 22,630 25,375 Composted 0 0 0 0 0 0 0 0 0	0 0 0 0
2002 tons per year 2003 tons per year 2004 tons per year 2004 Amounts Used/Sold (cubic yards) Land Reclamation Daily Landfill Cover Final Landfill Cover Landscaping Land Application at Agronomic Rates Other TOTAL	19,266 22,630 25,375 Composted 0 0 0 0 0 0 0 0 0	0 0 0 0 0
2002 tons per year 2003 tons per year 2004 tons per year 2004 Amounts Used/Sold (cubic yards) Land Reclamation Daily Landfill Cover Final Landfill Cover Landscaping Land Application at Agronomic Rates Other TOTAL Amount used/sold for landscaping purposes was given in tor	19,266 22,630 25,375 Composted 0 0 0 0 0 0 0 0 0	0 0 0 0 0
2002 tons per year 2003 tons per year 2004 tons per year 2004 Amounts Used/Sold (cubic yards) Land Reclamation Daily Landfill Cover Final Landfill Cover Landscaping Land Application at Agronomic Rates Other TOTAL Amount used/sold for landscaping purposes was given in tor Contacts	19,266 22,630 25,375 Composted 0 0 0 0 0 0 0 0 0 0 ns, not cu. yds. (1,870 tons)	0 0 0 0 0 0
2002 tons per year 2003 tons per year 2004 tons per year 2004 tons per year 2004 Amounts Used/Sold (cubic yards) Land Reclamation Daily Landfill Cover Final Landfill Cover Landscaping Land Application at Agronomic Rates Other TOTAL Amount used/sold for landscaping purposes was given in tor Contacts Owner City of Rockford ohn Gessner	19,266 22,630 25,375	0 0 0 0 0 0 0
2002 tons per year 2003 tons per year 2004 tons per year 2004 tons per year 2004 Amounts Used/Sold (cubic yards) Land Reclamation Daily Landfill Cover Final Landfill Cover Landscaping Land Application at Agronomic Rates Other TOTAL Amount used/sold for landscaping purposes was given in tor Contacts Owner City of Rockford	19,266	0 0 0 0 0 0 0

	County Winnebago	
Mun	icipality Rockford	
	Location 1800 S. Meridian Road	1
Loc	ation 2 563-322-1783	
Hours of o	peration MonFri.: 6 a.m 5 p	o.m.; Sat.: 6 a.m 2 p.m.
Waste A	Accepted Grass, leaves, brush	
		Rockford Composting Inc.
	Operator Rockford Composting	Inc.
New owner and operator in 2003; new name in 200	03.	
Facility Facts		
Identification	number 2010300109	
Date/Year Open - Date/Year	r Closed 10-28-92 -	
Permit	Expires 1-1-08*	
Facility Inspe		Regional Office
Permit renewed on Jan. 23, 2003 for five more year		
Landscape Waste Received (cu. yds): 2002, 2003		
Grass	Leaves	Brush
cu. yds.	cu. yds.	cu. yds.
2002 4,194	7,786	6,827
2003 2,683	4,975	4,402
2,435	4,514	3,995
Total Landscape Waste Received (tons): 2002, 20 2002 tons 3 2003 tons 3 2004 tons 3	per year per year	5,037 3,226 2,928
2004 Amounts Used/Sold (cubic yards)	~	
T 1D 1 4	Composted	Chipped/Shredded
Land Reclamation	0	0
Daily Landfill Cover	0	0
Final Landfill Cover	0	0
Landscaping	3,085	0
Land Application at Agronomic Rates	0	0
Other	0	0
TOTAL	3,085	0
· · · · · · · · · · · · · · · · · · ·	, ·	
Contacts		
Owner	Operator	
Woodcycle Inc. IL dba Rockford Composting Inc. Robert Markam	Rockford Composting I Hank Neblock 1800 S. Meridian Road	nc.

Rockford, IL 61102

2 815-703-1165

Davenport, IA 52801

2 563-322-1783

States Land Improvement LSW Processing and Composting Facility (Active) County LaSalle Municipality Ottawa Location North of Koenig Road Location **2** 815-434-1808 Mon.-Fri.: 7 a.m. - 4 p.m. Hours of operation Grass, leaves, brush Waste Accepted States Land Improvement Corp. Owner Operator States Land Improvement Corp.** *Maximum amounts accepted 10,000 cu. yds. per year. **Facility Facts Identification number** 0990800040 Date/Year Open - Date/Year Closed 6-8-90 -**Permit Expires** 1-1-09 Illinois EPA, Rockford Regional Office & LaSalle County **Facility Inspected By** Department of Environmental Services & Development *Permit renewed on 1-23-04 for five more years. Landscape Waste Received (cu. yds): 2002, 2003 & 2004 Grass **Brush** Leaves cu. yds. cu. yds. cu. yds. 2002 2,729 2,183 546 2003 2,140 523 2,685 2004 2,477 2,396 400 Total Landscape Waste Received (tons): 2002, 2003 & 2004 2002 tons per year 1,610 2003 tons per year 1,580 2004 tons per year 1,530 2004 Amounts Used/Sold (cubic yards) Composted Chipped/Shredded **Land Reclamation Daily Landfill Cover** 950 200 0 **Final Landfill Cover** 1,420 0 Landscaping 0 **Land Application at Agronomic Rates** 0 0 0 0 Other **TOTAL** 2,370 200

Contacts

Owner Operator

States Land Improvement Corp.

Paul DeGroot
P.O. Box 520

States Land Improvement Corp.**

Mark Dykema
P.O. Box 520

Ottawa, IL 61350 Ottawa, IL 61350 **2** 815-434-1808 **2** 815-434-1808

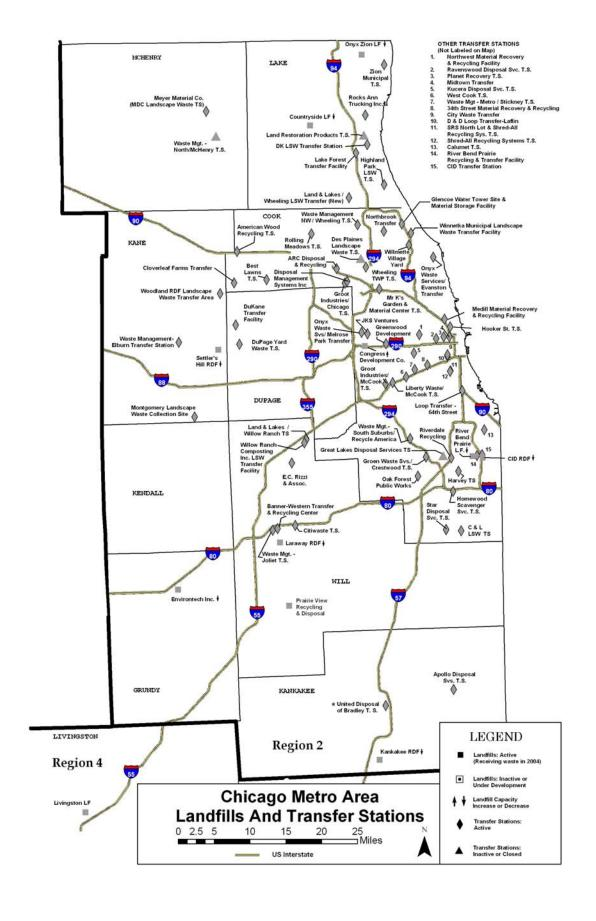
^{**}A subsidiary of Allied Waste Industries Inc., 15880 N. Greenway-Hayden Loop, Suite 100, Scottsdale, AZ 85260, 480-627-2700. Regional Office: 13832 S. Kostner, Crestwood, IL 60445, 708-824-3060.

Region Two: Chicago Metropolitan

Landfills Transfer Stations Compost Facilities



Cell 5B (foreground) at Countryside Landfill, Grayslake, underwent excavation which allowed the landfill operator to stock pile soil to be used as daily cover in the active fill operation (Cell 5A) (background).



HE VOLUME OF SOLID WASTE BURIED IN REGION TWO IN 2004 decreased by 3.9 percent from the previous year. The region's landfills received over 11.9 million gate cubic yards of waste (about 3.6 million gate tons) — which amounted to 22.2 percent of all waste landfilled in Illinois that year.

Significantly, 74 percent (almost 8.8 million cubic yards) of waste accepted locally was deposited in four landfills: Onyx Zion Landfill, Zion, ranked sixth of all landfills in the State; Settler's Hill Recycling and Disposal Facility (RDF), Batavia, ranked seventh; Prairie View RDF, Wilmington, ranked eighth and Countryside Landfill, Grayslake, ranked ninth. These landfills each accepted between 1.8 and 2.6 million gate cubic yards of waste for disposal in 2004.

Local siting for a new landfill, Prairie View RDF, Wilmington, was approved on Mar. 4, 1999, and the site was under development in 2003. It has been approved to operate on Jan. 16, 2004, and Phase 1A South (8.06 ac.) opened three days later. On Mar. 3, 2004, Phase 1 B South (5.76 ac.) opened.

Accurate reflections of available capacity occur only once a year, when landfills take their Illinois EPA required "capacity snapshot" each New Year's Day. In the region, eleven years of capacity remain.

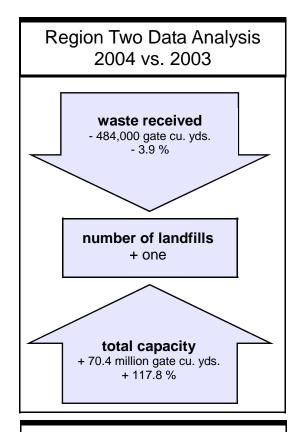
On Jan. 1, 2004, the Chicago Metropolitan Region had 60 million gate cubic yards of available landfill space. By Jan. 1, 2005, that capacity had increased 117.8 percent to 130.1 million gate cubic yards. Sixty (60) percent of the capacity available is located at the new landfill Prairie View RDF, Wilmington, ranked fifth in the State.

The region will operate with fewer landfills in the years ahead. It appears that ten landfills will remain open into 2005. Two more landfills prepare to close before 2006 ends.

CID RDF (Calumet City/Chicago) remains open into 2005 and is one of two landfills in the region which is near to closing. Kankakee County RDF, Chebanse, actually closed in November, 2005.

Local solid waste coordinators have been instrumental in providing quality recycling programs for their citizens. They also continually kept their citizens informed during a garbage hauling strike that lasted nine days in October, 2003 affecting Chicago's commercial and residential sectors.

More transfer stations opened in 2003 and 2004 as noted in the table on p. R2.5 that continues onto p. R2.6. The City of Chicago, Cook and DuPage Counties additionally have construction and demolition debris recycling centers/transfer stations that do not require state permits under State law.



Garbage Hauler's Strike: 2003

In October, 2003, national newspapers and on-line internet news services reported daily on a nine day strike by personnel employed by private waste companies regarding wages and benefits. The strike affected approximately eight million people in the Chicago metropolitan area.

Commercial businesses reported overflowing trash bins. Transfer station operators reported over-flowing staging areas; and some of the landfills as far away as Pontiac, Illinois, reportedly closed for a short period of time.

Local solid waste coordinators answered many calls from citizens about garbage pick-up schedules. Inspectors at Chicago Department of Environment and Illinois EPA's Des Plaines Regional Office were available to provide guidance to ensure that problems were minimized.

Most transfer stations within Chicago's city limits are open 24 hours per day, and resumed multi-shift operations at 6 p.m. on the ninth day after an agreement was reached.

Illinois EPA issues operating permit for Will County Landfill

Facility is located within the former Joliet Army Ammunition Plant property

Former Illinois EPA Director Renee Cipriano announced that the Agency had issued a landfill operating permit on Jan. 16, 2004 to Prairie View Recycling and Disposal Facility, which is owned by Will County and will be operated by Waste Management of Illinois Inc.

The landfill is situated on an approximately 455-acre parcel within the former Joliet Army Ammunition Plant property, near Wilmington. The approved plans will allow the landfill to accept municipal waste and nonhazardous special waste for disposal and will have a waste "footprint" of approximately 223 acres, with a total waste volume of over 30 million cubic yards.

"The economic benefit of constructing and operating this facility will be important to the community," said Cipriano. "In addition to the over 100 construction jobs it will provide, and ultimately up to a dozen employees, the county and communities will reap the benefits from their share of the tipping fees paid to the facility for disposal."

Specifically, this permit will allow waste disposal in an eight-acre cell. Additional cells are expected to be added, as disposal needs mandate. The design of this facility should allow it to operate for 23 years. Proper closure and long-term monitoring requirements are also incorporated into the permit conditions. The Illinois EPA DesPlaines Regional Office inspected construction activities to ensure compliance with the development permit issued by the Illinois EPA in Nov. 24, 2003.

The Joliet Arsenal produced explosives and munitions for the Army, and was a major employer in the area during World War II and the Korean and Vietnam conflicts.

The landfill is mandated by the federal government to accept nonhazardous waste from the former Arsenal at no charge from the properties owned by the Army, Veteran's Cemetery and the Midewin National Tallgrass Prairie.

Chicago's Solid Waste Management Plan and Updates

The City of Chicago adopted a solid waste management plan in 1992 that established a four point waste management strategy including: source reduction; recycling, reuse and composting; combustion with energy recovery; and disposal in landfill facilities. They recognize that not all waste can be eliminated; recycling and composting have environmental impacts; combustion has attractive features but its resultant ash may require special disposal. In its five year plan update, the City had eliminated combustion as a preferred method of waste disposal.

In 1995, the city implemented a bold program for recycling by co-collection of recyclables with waste and processing at three Material Recovery and Recycling Facilities (MRRF's) (pp. R2.21, R2.58, R2.64).

The city conducts two household hazardous waste and tire collection days along with an electronic collection day. The Mayor's Office for Green Technologies investigates additional energy saving and recycling initiatives. Other departments involved in waste management are the Department of Environment; Department of Purchases and Contracts that oversees vendor use of recycled products; Department of Transportation uses re-ground asphalt in road beds; and General Services installs energy-saving light fixtures in city buildings.

The City Council committee on Energy, Environmental Protection and Public Utilities monitors programs and produces legislative initiatives to accomplish the goals of the City's plan.

The city is examining new initiatives including brightly colored stickers on garbage bags containing recyclables, blue shopping bags provided by Dominicks and Walgreens, neighborhood recycling grants, and equipment and procedures that could improve both the blue bag recycling program and assist the city in the event of another strike by commercial waste haulers, such as the one that occurred in October, 2003 (see side bar on p. R2.1).

Citizens are encouraged to phone the city of Chicago's recycling hot line with questions or comments about all areas of waste disposal and recycling. In 2003, the city received and responded to over 2,300 public inquiries.

The City's ten year plan update is in process and will have more initiatives that reduce, reuse and recycle waste. These initiatives will be aimed at improving and expanding current programs, such as, establishing a permanent household hazardous waste collection site, electronics recycling drop-off program, that help create skilled jobs promoting the City's local economy.

For more information contact Christopher Sauve, Recycling Coordinator, at 312-744-4616.◆

Landfills: Waste Accepted 2004; Remaining Capacities Jan. 1, 2005								
	Municipality	County	Wast Cu. Yds.	te Rank ¹	<u>Capa</u> Cu. Yds.	city Rank ²	Disp. Area	Close Year
	Municipanty	County	Cu. Tas.	Kank	Cu. rus.	Rank	Acres	rear
CID RDF 3 *	Calumet City	Cook	437,089	28	176,000	49	202	2005
Congress Development Company	Hillside	Cook	359,255	31	790,000	43	55	2007
Countryside Landfill Inc.	Grayslake	Lake	1,881,489	9	21,735,000	11	153	2016
Environtech Inc.	Morris	Grundy	1,147,644	13	3,236,000	39	80	2014
Kankakee RDF ⁴	Chebanse	Kankakee	433,135	29	296,000	47	57	2005
Laraway RDF	Elwood	Will	2,629	52	22,000	51	43	2011
Onyx Zion Landfill *	Zion	Lake	2,593,587	6	15,688,000	19	131.2	2011
New Prairie View RDF 5	Wilmington	Will	1,885,665	8	78,022,000	5	223	2027
River Bend Prairie Landfill *	Dolton	Cook	716,530	22	5,517,000	29	55	2013
Settler's Hill RDF	Batavia	Kane	2,461,334	7	4,651,000	33	197	2006
Totals			11,918,357		130,133,000			

Three landfills accepted out-of-state waste from Indiana and Wisconsin during 2004 totaling 95,637 gate cubic yards, or only one percent of the region's total.

Region Two: Solid Waste Statistics

Counties

5.109 Area (square miles)

Population (est.) 13,398,453

Population (projected 2005)

Percent of Total Illinois Population 62.4* 8,294,338*

Landfill life expectancy

Years remaining 11 **

Landfills

Active in 2004 10

Closed in 2002, cert. closed in 2003 1

Expect to close before 2006 ends 2

Transfer Stations

Active in 2004 62

New in 2002 5

New in 2003 6

New in 2004 3

Compost facilities

Active in 2004 17

New in 2003 2

Inactive in 2004 2

Standing among 52 landfills that accepted waste during 2004.

² Standing among 51 landfills that reported capacity as of Jan. 1, 2005.

³ Area 4 remains open to accept special and hazardous wastes until at least 12-31-05.

Ceased accepting waste in November 2005.

⁵ New landfill opened for business 1-19-04.

^{*} Sources: Chicago Convention and Tourism Bureau, Municipal Reference Library found on www. chicago.il.org and Northeastern Illinois Regional Planning Commission, Chicago.

^{**} Total remaining capacity (from table on this page) divided by total waste accepted. Tells how long the region may be served by local landfills at current disposal rates, barring capacity adjustments, until capacity is depleted.

Questions and Complaints

Illinois EPA DesPlaines field office personnel investigate reports of suspected illegal waste disposal, and inspect the region's landfills, transfer stations and compost facilities, except in DuPage, Kankakee, Lake, McHenry and Will counties and the City of Chicago, where joint responsibility has been delegated to local authorities.

Questions or complaints concerning pollution control facilities, open dumping or other incidents should be directed to the office having jurisdiction over the site:

Illinois EPA 9511 W. Harrison DesPlaines, IL 60016 Phone: 847-294-4000 Fax: 847-294-4058

Chicago Department of Environment Permitting & Enforcement Division 30 N. LaSalle Blvd., 25th Floor Chicago, IL 60602-2575 Phone: 312-744-7235

Fax: 312-744-5272 or 312-744-1534

DuPage County Dept. of Economic Development and Planning 421 N. County Farm Road Wheaton, IL 60187 Phone: 630-407-6753

Fax: 630-407-6702

Kankakee County Planning Dept. 189 E. Court St., Rm. 201 Kankakee, IL 60901-3841 Phone: 815-937-2940 ext. 230

Fax: 815-937-2974

Lake County Health Department and Community Health Center Engineering Section/SW Unit 3010 Grand Ave.

Waukegan, IL 60085-2399

Phone: 847-377-8016/847-377-8030 Fax: 847-249-4972 or 847-782-6280

Continued on page R2.6

Solid waste transfer stations vital to Region Two

Region Two is home to 68 of the state's 98 active transfer stations (see Table on p. R2.6). Of this total, Cook County has 48 (that includes 15 in the City of Chicago); Will and Lake Counties each have six; Kane County has three, Kankakee and DuPage counties have two each and McHenry County has one.

Transfer stations consolidate locally collected waste for efficient shipment to distant landfills. Some transfer stations separate and remove recyclables from the municipal waste stream. Transfer stations handling only landscape waste, with transfer in less than 24 hours, are included.

The region's transfer stations are noted in the map on page R2.0, and in the table on pages R2.5 and R2.6. Some of Region Two's transfer stations handled more waste than the state's busiest landfills. Therefore 7.2 million tons transferred is an estimate, because not all of them voluntarily reported. We know they are active because inspectors inspect their operations regularly.

New transfer stations open in Chicago Metropolitan area

Mostly landscape waste only transfer stations opened during 2002-2004 (see table on p. R2-6). Harvey Transfer Station and Disposal Management Systems Inc. are allowed to handle other parts of the municipal waste stream, besides landscape waste.

Harvey Transfer Station, Harvey, opened in March, 2002. DK (LSW) Transfer Station, Lake Bluff, opened on Oct. 1, 2002. A LSW transfer station was also opened by the Village of Glencoe in September, 2002.

Disposal Management Systems Inc., DesPlaines; Greenwood Development, Maywood; and Oak Forest Public Works Department (LSW only) all opened transfer stations in May, 2003. Will County also had two new landscape waste transfer stations in Romeoville (Land & Lakes/Willow Ranch and Willow Ranch Composting Inc.) which both opened in May, 2003. Rocks Ann Trucking, Waukegan, opened a transfer station in Lake County in June, 2003.

Land & Lakes/Wheeling LSW Transfer Station opened in Deerfield in May, 2004. Marengo Disposal Company (MDC) opened a landscape waste (LSW) transfer facility at the Meyer Material Company property in McHenry in July, 2004. Star Disposal LSW Transfer Station, Park Ridge, opened in December, 2004.

Transfer stations permits are issued for site life

Permits to develop and operate transfer stations are issued for the life of the facility and, until a transfer station notifies Illinois EPA that it has ceased accepting waste, it is difficult to tell whether sites are still active or not. The ones placed on the map are believed to be active and accurately located.

Illinois EPA depends upon its regional inspectors and the delegated partners who inspect the sites periodically, to be our best source of information related to the activity at these sites. (See pgs. R2.4, R2.5 and R2.6)

Transfer Stations: Waste Handled 2004 a Municipality County Tons 167,975 34th Street Mat'l. Recov. & Recyc. Chicago Cook American Wood Recycling TS Hoffman Estates Cook 29,112 Apollo Disposal Service TS Momence Kankakee ARC Disposal & Recycling Mt. Prospect Cook 352,456 Banner-Western Trans. & Recyc. Rockdale Will 81,505 Best Lawns Trans. Stn. Streamwood Cook C & L LSW Trans. Stn. Chicago Heights Cook 0 Calumet Transfer Station Chicago Cook 279,960 CID Transfer Station Chicago Cook 3,149 Citiwaste Transfer Station Joliet Will 46,225 Cook City Waste Transfer Chicago 179,900 Cloverleaf Farms Transfer Elain Cook 305,547 D & D Loop Transfer-Laflin Cook Chicago Disposal Management Systems Inc. ² **DesPlaines** Cook 0 DK Transfer Station ¹ Lake Bluff Lake 9,459 **DuKane Transfer Facility** West Chicago DuPage 0 DuPage Yard Waste Trans. Stn. West Chicago DuPage n E.C. Rizzi & Assoc. Bolingbrook Will 0 Glencoe Water Tower Site Glencoe 1,912 Cook Great Lakes Disposal Svs. TS Blue Island Cook 0 Greenwood Development 2 Maywood Cook 0 Groen Waste Services/Crestwood TS 334.452 Crestwood Cook Groot Industries/Chicago TS Chicago Cook 563,985 Groot Industries/McCook TS McCook Cook Harvey Transfer Station 1 14,000 Harvey Cook Highland Park LSW Trans. Stn. ¹ Highland Park Lake 50 Homewood Scavenger Service TS East Hazel Crest Cook 0 Hooker Street TS Chicago Cook 356,930 JKS Ventures Inc. Melrose Park Cook n Kucera Disposal Company Cicero Cook O Lake Forest Transfer Facility Lake Forest Lake 0 Land & Lakes/Wheeling LSW Deerfield 0 Lake Land & Lakes/Willow Ranch TS 2 Romeoville Will O Liberty Waste/McCook Trans. Stn. Cook 158,118 McCook Chicago Loop Transfer - 64th Street Cook 163,374 Medill Mat'l. Recov. & Recyc. Chicago Cook 204,339 Meyer Material/MDC LSW TS McHenry McHenry 1,200 Midtown Transfer Chicago Cook 223,413 Montgomery Landscape Wst. Coll. Montgomery Kane Mr. K's Garden & Mat'l. Center TS Park Ridge Cook 0 Northbrook Northbrook Transfer Station Cook 140,000 334,250 Northwest Mat'l. Recov. & Recyc. Chicago Cook Oak Forest Public Works Oak Forest Cook Onvx Wst. Svs./Evanston Trans. Evanston Cook 150.000 Onyx Wst. Svs./Melrose Park Trans. Melrose Park Cook Planet Recovery Transfer Station 510.702 Chicago Cook Ravenswood Disposal Service TS Chicago Cook 369,600 River Bend Prairie Recyc. & Trans. Chicago Cook O Riverdale Recycling Riverdale Cook 0 Rocks-Ann Trucking Inc. Waukegan Lake 0 Rolling Meadows Trans. Stn. Rolling Meadows Cook 206,254 Shred-All Recycling Systems TS Chicago Cook SRS North Lot Chicago Cook 133,817 Star Disposal LSW Transfer Station Park Forest Cook 0 Star Disposal Service TS Park Forest Cook 0 United Disposal of Bradley TS Bradley Kankakee Waste Management-Elburn **Flburn** 154,580 Kane Waste Management-Joliet TS Joliet Will 294,743 Waste Mgt.-Metro/Stickney TS Stickney Cook 356,599 ^a Arranged alphabetically by 68 transfer station's names

³ New in 2004 (3)

New in 2002 (4)

² New in 2003 (6)

see also pg. R2.6

Six agencies hold delegation agreements

The Illinois EPA has delegated inspection authority to the following agencies in Region Two:

- Chicago Department of Environment
- DuPage County Dept. of Economic Development and Planning
- Kankakee County Planning Dept.
- Lake County Health Department and Community Health Center
- McHenry County Health Department
- Will County Land Use Dept., Waste Services Division

Delegation agreements authorize these agencies to conduct many of the duties that would otherwise have to be performed by the Illinois EPA DesPlaines field office: investigating and enforcing suspected violations of land pollution laws and regulations and reports of open dumping, and inspecting landfills, transfer stations and compost facilities permitted through the Agency's Bureau of Land. (Inspections also include nonhazardous industrial waste landfills, or monofills, and landfills that closed prior to 2002; these facilities are not included in this report.)

DuPage County inspects two transfer stations. Kankakee County inspects one active landfill, two transfer stations and three compost facilities.

Lake County inspects two active landfills, six transfer stations, and five compost facilities. McHenry County inspects one transfer station and two active compost facilities. Will County inspects two active landfills, six active transfer stations, and three compost facilities. Chicago Department of Environment is responsible for inspecting 13 transfer stations. The Agency's DesPlaines office inspects the hazardous waste landfill CID RDF, Calumet City, and landfills, transfer stations and compost sites in Cook, Grundy, Kane and Kendall counties and sites owned/operated by the city of Chicago and Will County.

Nonhazardous Solid Waste anagement and Landfill Capacity in Illinois: 2004 . R2.5

Questions and Complaints

Continued from page R2.4

McHenry County Department of Health 2200 N. Seminary Ave., Route 47 N. Woodstock, IL 60098-2637

Phone: 815-334-4585 Fax: 815-338-7661

Will County Land Use Dept. Waste Services Division 58 E. Clinton St., Suite 500 Joliet. IL 60432

Phone: 815-727-8834 Fax: 815-722-3410

New Chicago Metro Area Transfer Stations Open 2002-2004^a

Disposal Management Systems Inc. ² DK Transfer Station ¹ Glencoe Water Tower Site ¹ Greenwood Development ² Harvey Transfer Station ¹ Highland Park LSW Trans. Stn. ¹ Land & Lakes/Wheeling LSW ³ Land & Lakes/Willow Ranch TS ² Meyer Material/MDC LSW TS ³ Oak Forest Public Works ² Rocks-Ann Trucking Inc. ² Star Disposal LSW Transfer Station ³ Willow Ranch Composting Inc. ²

- ¹ New in 2002 (4)
- ² New in 2003 (6)
- ³ New in 2004 (3)
- ^a See also text on p. R2.4 and list on p. R2.5

Continued from R2.5

Waste MgtNorthwest/Wheeling TS Waste MgtSo. Suburbs/Rec. Am. West Cook Transfer Station Wheeling Township Transfer Stn.	Wheeling Alsip Forest View Glenview	Cook Cook Cook Cook	325,690 152,704 275,000 311,986
Willow Ranch Composting Inc. 2	Romeoville	Will	0
Wilmette Village Yard	Wilmette	Cook	8,550
Winnetka Municipal LSW Trans.	Winnetka	Cook	1,330
Woodland RDF LSW Trans.	South Elgin	Kane	0
Zion Municipal Trans. Stn.	Zion	Lake	1,195
Total			7,204,061

Transfer Stations showing zero were active and accepted some amount of waste in 2004

More than 191,000 tons of landscape waste composted

Seventeen composting facilities handled more than 191,000 gate tons of landscape waste in 2004 (see Table below). This tonnage is equivalent to 49.2 percent of total landscape waste composted in the State at all permitted facilities.

Three of the Region's compost sites show up in the top five of all of the State's compost facilities. Thelen Sand and Gravel #1, Antioch, was number two with 53,521 tons accepted; Joyce Farms Recycling Inc., Essex, was fourth with 30,950 tons accepted. Land and Lakes/Wheeling, Deerfield, was fifth, having accepted 27,499 tons.

Compost Facilities: Waste Accepted 2004

	Municipality	County	Tons
CDT Landfill Corp.	Joliet	Will	20,282
Crystal Lake Composting	Crystal Lake	McHenry	3,008
DK-Lake Bluff ^a	Lake Bluff	Lake	1,107
Green Organics Inc. 1	Bristol	Kendall	19,602
Hazel Crest Composting ³	Hazel Crest	Cook	2,236
James Park Leaf Compost 2	Evanston	Cook	1,927
Joyce Farms Recycling Inc.	Essex	Kankakee	30,950
Lake Bluff Municipal #2 1	Lake Bluff	Lake	401
Lake Forest Recycling Center 1	Lake Forest	Lake	3,519
Land & Lakes #1 & #2 2	Chicago	Cook	148
Land & Lakes/Wheeling 1	Deerfield	Lake	27,499
Land & Lakes/Willow Ranch 1	Romeoville	Will	13,597
Starlight Drive-in Compost 2	Kankakee	Kankakee	2,345
Thelen Sand & Gravel #1	Antioch	McHenry	53,521
Van Drunen Farms 4	Momence	Kankakee	2,200
Waukegan LSW Compost 4	Waukegan	Lake	1,993
Willow Ranch Composting ¹	Romeoville	Will	6,850
Total			191,185

Harborview Compost Facility and Winnetka Municipal Landfill Compost Facility were inactive in 2004

- ¹ Permit renewed in 2002
- ³ Permit renewed in 2004
- ² Permit renewed in 2003
- ⁴ New in 2003

^a New operator 5-1-03

Recycling rates ranged from 11.2 to 50.9 percent

The Agency does not regulate recycling; however, it does survey recycling coordinators statewide. Coordinators in Region Two reported recycling rates ranging from 11.2 to 50.9 percent, giving the region an average recycling rate of 39.5 percent. All except for Kane County and West Cook County Solid Waste Agency voluntarily reported 2004 data.

Four counties (Grundy, Kane, Kendall, and McHenry) have passed ordinances in support of recycling in residential and/or commercial sectors. In Cook County, Chicago and West Cook County Solid Waste Agency have passed similar ordinances in support of recycling.

Recycling rates are high here, in part, because of accessibility of markets for recyclables in Chicago, an international business center.

Municipal Waste Recycled					
County	Estimated Population	Waste Ge Tons	enerated PCD	Waste Tons	Recycled Percent
Cook	5,376,741	4,301,393	4.4	1,230,000	28.6
(City of Chicago) 1 & 2	2,896,016	8,684,612	16.4	4,417,204	50.9
(SSMMA)	637,628	520,001	4.5	109,113	21.0
(SWANCC)	770,281	1,120,392	8.0	403,341	36.0
(WCCSWA) 1 & 3	566,948	548,123	5.3	170,193	31.1
Cook (subtotal)	10,247,614	15,174,521		6,329,851	
DuPage	904,161	1,138,564	6.9	127,516	11.2
Grundy ¹	41,000	45,643	6.1	10,495	23.0
Kane ^{1 & 2}	450,000	630,193	7.7	268,129	42.5
Kankakee 4	107,188	156,751	8.0	44,223	28.2
Kendall ¹	72,500	80,100	6.1	18,010	22.5
Lake ¹	692,895	949,665	7.5	454,294	47.8
McHenry ¹	296,389	335,444	6.2	129,112	38.5
Will ^{1 & 2}	586,706	804,898	7.5	239,031	29.7
All other counties	3,150,839	4,141,258		1,290,810	
Totals	13,398,453	19,315,779	7.9	7,620,661	39.5% ⁵
¹ Has residential recycling ordinance.					

Municipal Waste Management Plans

The Solid Waste Planning and Recycling Act requires all Illinois counties and the City of Chicago to develop, adopt and implement 20-vear municipal waste management plans.

Plans include programs and recommendations to achieve solid waste management goals, which typically include waste reduction, recycling, incineration and landfilling as program options.

The law requires each plan to include a program designed to recycle 15 percent of municipal waste by the end of the third year of the program and 25 percent of municipal waste by the end of the fifth year, depending upon the availability of markets.

Every five years each plan must identify changes in planning areas, evaluate progress in plan implementation and, if necessary, revise plan recommendations and goals. The county also has the option of updating its solid waste generation rate. The plan is then submitted to the Illinois EPA for review and comment.

Five year plan updates have been adopted by all. DuPage, Grundy, Kane, Lake, McHenry and Will Counties have completed ten vear plan updates. Lake County has also completed its 15 year plan update.

Questions concerning these plans and their availability should be directed to the appropriate local administrators listed in Appendix K of this report.

Details concerning Region Two landfills, transfer stations, and compost facilities follow on pages R2.9 through R2.112.

² Has commercial recycling ordinance.

³ Doesn't include multi-family data.

Developing residential & commercial hauler reporting ordinance.

⁵ Regional average.

CID Recycling and Disposal Facility

County	Cook
Municipality	Calumet City
Location	138th St. and I-94
Location T	773-646-3099
Hours of operation	MonFri.: 8:30 a.m 3 p.m.
Waste accepted	Nonhazardous special, inert (#3) and nonhazardous special (non-putrecible), hazardous, inert (#4*)
Tipping fee	Varies based on waste type & disposal location on-site*
Owner	Waste Management of Illinois Inc.**
Operator	Waste Management of Illinois Inc.**

^{*}Area #4 holds permit to accept hazardous waste and remains open into 2006. Area #3 will also close in 2006.

Facility Facts

1 001100			
Identification number	0310390001		
Design capacity, cu.yds.	N/A		
Total permitted landfill area, acres	#3: 175 and #4: 115		
Permitted disposal area, acres	#3: 173 and #4: 29		
Highest permitted elevation, feet (msl)	#3: 746 and #4: 629		
Leachate monitoring stations	#3: 13 and #4: 11		
Groundwater monitoring wells	#3: 38 and #4: 23		
Methane collection system	Gas-to-energy #3 and None #4		
Years remaining, estimated by landfill	#3: 1 and #4: 1		
Date/year to open Date/year to close	#3: 12-31-67 - 2006 and #4: 1974 – 2006*		

^{*}Material received in #3 (nonhazardous special waste soils) occurs in settled areas and most of that waste was exempt from state

Waste Received: 2002, 2003, 2004

	TOTAL WASTE ACCEPTED			OUT-OF-ST	ATE WASTE A	CCEPTED
	gate cu. yds	tons	tons/day	gate cu/yds.	tons	% of total
2002	1,038,830	314,797	1,211	5,653	1,713	1
2003	380,256	115,229	443	3,683	1,116	1
2004	437,089	132,451	509	8,479	2,569	2

2002 State of Origin: Illinois, Indiana 2003 State of Origin: Illinois, Indiana (Tons per day and tons per year different than 2004 State of Origin: Illinois, Indiana reported by operator)

Remaining Capacities: Jan. 1, 2004 and Jan. 1, 2005

2004 certified gate cu. yds. (tons)	102,000	(31,000)
2005 certified gate cu. yds. (tons)	176,000	(53,000)

Audits and Inspections

Solid Waste Mgt. Fees paid in 2004	# 3: \$13,611; #4: \$0
LF Paid Local SW Fees to County/City	Cook (City of Chicago)
Facility inspected by	Illinois EPA, Des Plaines Regional Office & Chicago Dept. of Environment (#3) & Illinois EPA, Des Plaines Regional Office (#4)

Contacts

Owner

Waste Management of Illinois Inc.** 138th and Interstate 94, P.O. Box 1309 Calumet City, IL 60409-1309 Contact: Scott Combis

2 773-646-3099 Ext. 109

Operator

Waste Management of Illinois Inc.** 138th and Interstate 94, P.O. Box 1309 Calumet City, IL 60409-1309 Contact: Scott Combis

2 773-646-3099 Ext. 109

^{**}A subsidiary of Waste Management Inc. Midwest, 1001 Fannin, Suite 4000, Houston, TX 77002, 713-512-6200. Regional Office: Waste Management of Illinois Inc., 1411 Opus Place, Suite 400, Downers Grove, IL 60515, 630-724-8400.

Community Landfill (Inactive)

Grundy
Morris
1501 Ashley Road
815-942-3941
N/A
N/A
N/A
City of Morris
Community Landfill Co.

Facility Facts		
Identification number	0630600001	
Design capacity, cu.yds.	2,000,000	

Total permitted landfill area, acres 119

Permitted disposal area, acres 95

Highest permitted elevation, feet (msl) 584

Leachate monitoring stations N/A

Groundwater monitoring wells 9

Methane collection systemGas-to-energyYears remaining, estimated by landfill7Date/year to open -- Date/year to close1976 - 2010*

*Landfill operator's last report for 2002 showed a closure date of 2010.

Waste Received: 2002, 2003, 2004

	TOTAL WASTE ACCEPTED			OUT-OF-ST	ATE WASTE AC	CCEPTED
	gate cu. yds	tons	tons/day	gate cu/yds.	tons	% of total
2002	87,426	26,493	102	0	0	0
2003	0	0	0	0	0	0
2004	0	0	0	0	0	0
2002 State	e of Origin: Illinois only	2003 State of	f Origin: Illinois only	2004 State of C	Origin: N/A	

Remaining Capacities: Jan. 1, 2004 and Jan. 1, 2005

2004 certified gate cu. yds. (tons)0(0)2005 certified gate cu. yds. (tons)0(0)

The landfill operator did not report any waste receipts or capacity remaining after Jan. 1, 2003. Inspector reported site inactive in 2003 and 2004.

Audits and Inspections

Solid Waste Mgt. Fees paid in 2004 \$0

LF Paid Local SW Fees to County/City Grundy (City of Morris)

Facility inspected by Illinois EPA, Des Plaines Regional Office

Contacts

Owner

City of Morris 320 Wauponsee St. Morris, IL 60450

Contact: Mayor Richard Kopczick

2 815-942-0103

Operator

Community Landfill Co. 13901 S. Ashland Ave. Riverdale, IL 60827 Contact: Robert J. Pruim

2 708-489-1900

Congi	ress Developm	ent Compa	any*			
			County	Cook		
		Mu	nicipality	Hillside		
			Location	4100 W. Frontage Road		
			cation 2	708-544-5195		
		Hours of		MonFri.: 6 a.m 6 p.m.	; Sat.: 6 a.m 3:3	30 p.m.
			accepted ipping fee	Municipal, C & D debris \$45.50 per ton		
		11	Owner	Congress Development Co		
			Operator	John Sexton Sand & Grav		
Also kno	own as Sexton #2		Орегиног	voim sexton sand & Grav	er corp.	
			Facilit	y Facts		
		Identification	n number	0318170002		
		Design capacit	ty, cu.yds.	1,595,412		
		mitted landfill a		72		
		nitted disposal a		55		
	<u> </u>	nitted elevation,		700		
		chate monitorin		25		
		ndwater monitor		9		
		Methane collection		Gas-to-energy (under cons	struction)	
		open Date/yea		12-31-80 - 2007		
	Date/year to	open Buteryea	ir to close	12 31 00 2007		
		Waste	e Received:	2002, 2003, 2004		
	TOTAL	Waste Waste accep			ATE WASTE AC	CEPTED
	TOTAL `			OUT-OF-ST	ATE WASTE AC	CEPTED % of total
0002		WASTE ACCEP	PTED	OUT-OF-ST		
	gate cu. yds	WASTE ACCEP tons	PTED tons/day	OUT-OF-STA	tons	% of total
003	gate cu. yds 452,925	WASTE ACCEP tons 137,250	tons/day	OUT-OF-STA gate cu/yds.	tons 0	% of total
003	gate cu. yds 452,925 387,266	WASTE ACCEP tons 137,250 117,353 108,865	tons/day 528 451	OUT-OF-STA gate cu/yds. 0 0	0 0	% of total 0 0 0
003	gate cu. yds 452,925 387,266 359,255 e of Origin: Illinois onl	tons 137,250 117,353 108,865 ly 2003 State of	tons/day 528 451 419 of Origin: Illin	OUT-OF-STA gate cu/yds. 0 0	tons 0 0 0 0 Origin: Illinois onl	% of total 0 0 0
2003	gate cu. yds 452,925 387,266 359,255 e of Origin: Illinois onl	tons 137,250 117,353 108,865 ly 2003 State of	tons/day 528 451 419 of Origin: Illin pacities: Ja	OUT-OF-STA gate cu/yds. 0 0 0 0 ois only 2004 State of C	tons 0 0 0 prigin: Illinois only, 2005	% of total 0 0 0
2003	gate cu. yds 452,925 387,266 359,255 e of Origin: Illinois onl R 2004 ce	tons 137,250 117,353 108,865 ly 2003 State of cemaining Capertified gate cu. y	tons/day 528 451 419 of Origin: Illin pacities: Ja yds. (tons)	OUT-OF-STA gate cu/yds. 0 0 0 0 ois only 2004 State of O n. 1, 2004 and Jan. 1	tons 0 0 0 0 0rigin: Illinois onl , 2005	% of total 0 0 0 y
003	gate cu. yds 452,925 387,266 359,255 e of Origin: Illinois onl R 2004 ce	tons 137,250 117,353 108,865 ly 2003 State of the common terms and the common terms are common terms.	tons/day 528 451 419 of Origin: Illin pacities: Ja yds. (tons)	OUT-OF-STA gate cu/yds. 0 0 0 0 ois only 2004 State of O n. 1, 2004 and Jan. 1 896,000	tons 0 0 0 0 0rigin: Illinois onl , 2005	% of total 0 0 0 y 72,000)
2003	gate cu. yds 452,925 387,266 359,255 e of Origin: Illinois onl R 2004 ce	tons 137,250 117,353 108,865 ly 2003 State of the control of t	tons/day 528 451 419 of Origin: Illin pacities: Ja vds. (tons)	OUT-OF-STA gate cu/yds. 0 0 0 0 ois only 2004 State of O n. 1, 2004 and Jan. 1 896,000	tons 0 0 0 0 0rigin: Illinois onl , 2005	% of total 0 0 0 y 72,000)
2003	gate cu. yds 452,925 387,266 359,255 e of Origin: Illinois onl R 2004 ce	tons 137,250 117,353 108,865 ly 2003 State of the control of t	tons/day 528 451 419 of Origin: Illin pacities: Ja yds. (tons) Audits and	OUT-OF-STA gate cu/yds. 0 0 0 0 ois only 2004 State of C n. 1, 2004 and Jan. 1 896,000 790,000	tons 0 0 0 0 0rigin: Illinois onl , 2005	% of total 0 0 0 y 72,000)
2003	gate cu. yds 452,925 387,266 359,255 e of Origin: Illinois onl R 2004 cc	tons 137,250 117,353 108,865 ly 2003 State of the control of t	tons/day 528 451 419 of Origin: Illin pacities: Ja vds. (tons) vds. (tons) Audits and did in 2004	OUT-OF-STA gate cu/yds. 0 0 0 0 ois only 2004 State of C n. 1, 2004 and Jan. 1 896,000 790,000 Inspections	tons 0 0 0 0 0rigin: Illinois onl , 2005	% of total 0 0 0 y 72,000)
003	gate cu. yds 452,925 387,266 359,255 e of Origin: Illinois onl R 2004 cc	tons 137,250 117,353 108,865 ly 2003 State of the control of t	tons/day 528 451 419 of Origin: Illin pacities: Ja yds. (tons) Audits and did in 2004 ounty/City	OUT-OF-STA gate cu/yds. 0 0 0 0 ois only 2004 State of C n. 1, 2004 and Jan. 1 896,000 790,000 Inspections \$160,085	tons 0 0 0 0 0rigin: Illinois onl , 2005 (2	% of total 0 0 0 y 72,000)
2003	gate cu. yds 452,925 387,266 359,255 e of Origin: Illinois onl R 2004 cc	tons 137,250 117,353 108,865 ly 2003 State of the control of t	tons/day 528 451 419 of Origin: Illin pacities: Ja yds. (tons) vds. (tons) Audits and hid in 2004 bunty/City spected by	OUT-OF-STA gate cu/yds. 0 0 0 0 ois only 2004 State of C n. 1, 2004 and Jan. 1 896,000 790,000 Inspections \$160,085 Cook (WCCSWA) Illinois EPA, Des Plaines	tons 0 0 0 0 0rigin: Illinois onl , 2005 (2	% of total 0 0 0 y 72,000)
2003 2004 2002 Stat	gate cu. yds 452,925 387,266 359,255 e of Origin: Illinois onl R 2004 cc	tons 137,250 117,353 108,865 ly 2003 State of the control of t	tons/day 528 451 419 of Origin: Illin pacities: Ja yds. (tons) Audits and hid in 2004 bunty/City spected by Con	OUT-OF-STA gate cu/yds. 0 0 0 0 ois only 2004 State of Con. 1, 2004 and Jan. 1 896,000 790,000 Inspections \$160,085 Cook (WCCSWA) Illinois EPA, Des Plaines	tons 0 0 0 0 0rigin: Illinois onl , 2005 (2	% of total 0 0 0 y 72,000)
Owner	gate cu. yds 452,925 387,266 359,255 e of Origin: Illinois onl R 2004 cc	tons 137,250 117,353 108,865 ly 2003 State of the control of t	tons/day 528 451 419 of Origin: Illin pacities: Ja yds. (tons) Audits and did in 2004 bunty/City spected by Con	OUT-OF-STA gate cu/yds. 0 0 0 0 ois only 2004 State of C n. 1, 2004 and Jan. 1 896,000 790,000 Inspections \$160,085 Cook (WCCSWA) Illinois EPA, Des Plaines	tons 0 0 0 0 Origin: Illinois only, 2005 (2 (2	% of total 0 0 0 y 72,000)

Hillside, IL 60162-1900 Contact: James Butler

2 708-547-3703

Hillside, IL 60162-1900

Contact: James Butler **2** 708-547-3703

Countryside Landfill Inc.

County	Lake
Municipality	Grayslake
Location	31725 N. Route 83
Location 2	847-223-2722
House of angustion	MonFri.: 6 a.m 4 p.m.; Sat.: 7 a.m noon; Sat.: 7 a.m 2
Hours of operation	p.m. if a holiday week
Waste accepted	Municipal, nonhazardous special
Tipping fee	\$43.45 per ton
Owner	Countryside Landfill Inc.**
Operator	Countryside Landfill Inc.**

Facility Facts

Facility Facts		
Identification number	0970250003	
Design capacity, cu.yds.	14,400,000	
Total permitted landfill area, acres	201	
Permitted disposal area, acres	153*	
Highest permitted elevation, feet (msl)	930	
Leachate monitoring stations	7	
Groundwater monitoring wells	25	
Mathama collection and an	Operational; enclosed flare and gas-to-energy (modified &	
Methane collection system	expanded)	
Years remaining, estimated by landfill	11.6	
Date/year to open Date/year to close	12-7-76 - 2016	
*N	5 22 02 Nr. 1 1151 7 21 02 1.4 C	

^{*}New cell (Subcell 4A east) commenced disposal operations on 5-23-03. Mod. #51 on 7-31-03 approved the operation of a landfill gas/leachate extraction system. Subcells 4B opened 7-24-04 & 5A opened 12-20-04.

Waste Received: 2002, 2003, 2004

	TOTAL WASTE ACCEPTED		OUT-OF-STATE WASTE ACCEPTED		EPTED	
	gate cu. yds	tons	tons/day	gate cu/yds.	tons	% of total
2002	1,803,372	546,476	2,102	0	0	0
2003	1,796,279	544,327	2,094	0	0	0
2004	1,881,489	570,148	2,193	0	0	0
2002 State	e of Origin: Illinois only	2003 State of	of Origin: Illinois only	2004 State of C	rigin: Illinois only	

Remaining Capacities: Jan. 1, 2004 and Jan. 1, 2005

2004 certified gate cu. yds. (tons)	21,830,000	(6,615,000)
2005 certified gate cu. yds. (tons)	21,735,000	(6,586,000)

Audits and Inspections

Solid Waste Mgt. Fees paid in 2004	\$939,283
LF Paid Local SW Fees to County/City	Lake
Facility inspected by	Illinois FPA Des Plaines Regional Office & Lake Co.

Facility inspected by Illinois EPA, Des Plaines Regional Office & Lake County
Health Department

Contacts

Owner Operator

Countryside Landfill Inc.**
31725 N. Route 83
Grayslake, IL 60030
Contact: Chris Rubak
8 847-223-2722

Countryside Landfill Inc.** 31725 N. Route 83 Grayslake, IL 60030 Contact: Chris Rubak

2 847-223-2722

^{**}A subsidiary of Waste Management of IL & Waste Management Inc. Midwest, 1001 Fannin, Suite 4000, Houston, TX 77002, 713-512-6200. Regional Office: Waste Management of Illinois Inc., 1411 Opus Place, Suite 400, Downers Grove, IL 60515, 630-724-8400.

County	Grundy
Municipality	Morris
Location	1800 N. Ashley Road
Location 2	815-942-1800
Hours of operation	MonSat.: 5 a.m 6 p.m.
Waste accepted	Municipal, nonhazardous special
Tipping fee	\$35 per ton
Owner	Environtech Inc.**
Operator	Environtech Inc.**

Facil	ity Facts
Identification number	0638140002
Design capacity, cu.yds.	13,304,485
Total permitted landfill area, acres	169
Permitted disposal area, acres	80
Highest permitted elevation, feet (msl)	592
Leachate monitoring stations	2
Groundwater monitoring wells	13
Methane collection system	Active (gas-to-energy plant operating)
Years remaining, estimated by landfill	9*
Date/year to open Date/year to close	9-5-87 - 2014
ΨΤ.: .: . 1.d	:11 dddiit-1:fti12014 Ddit2

^{*}It is anticipated that as site capacity decreases, gate volume will decrease extending site life until 2014. Renewed permit on 2-11-04. Fill area 7 of Phase II (5.6 acres) approved on 12-28-04.

Waste Received: 2002, 2003, 2004

	TOTAL WASTE ACCEPTED			OUT-OF-STATE WASTE ACCEPTED		
	gate cu. yds	tons	tons/day	gate cu/yds.	tons	% of total
2002	1,835,948	556,348	2,140	0	0	0
2003	1,346,988	408,178	1,570	0	0	0
2004	1,147,644	347,771	1,338	0	0	0
2002 State	e of Origin: Illinois only	2003 State o	of Origin: Illinois only	2004 State of C	rigin: Illinois only	

Remaining Capacities: Jan. 1, 2004 and Jan. 1, 2005 2004 certified gate cu. yds. (tons) 3,550,000 (1,076,000)

3,236,000

(981,000)

Audits and	l Inspections
Solid Waste Mgt. Fees paid in 2004	\$619,421
LF Paid Local SW Fees to County/City	Grundy (City of Morris)
Facility inspected by	Illinois FPA Des Plaines Regional Office

Contacts

OwnerOperatorEnvirontech Inc.**Environtech Inc.**14832 S. Kostner Ave.1800 N. Ashley RoadCrestwood, IL 60445Morris, IL 60450Contact: John McDonnellContact: Mark Dykema☎ 708-824-3060☎ 815-942-1800

2005 certified gate cu. yds. (tons)

^{**}A subsidiary of Allied Waste Industries Inc., 15880 N. Greenway-Hayden Loop, Suite 100, Scottsdale, AZ 85260, 480-627-2700.

Kankakee Recycling and Disposal Facility County Kankakee Municipality Chebanse 6259 S. Route 45 & 52 Location **Location** 815-937-5539 Mon.-Fri.: 6 a.m. - 3:30 p.m. Hours of operation Waste accepted Municipal, nonhazardous special* Tipping fee \$14.50 per cubic yard (loose) Owner Waste Management of Illinois Inc.** Operator Waste Management of Illinois Inc.** *County wastes only. **Facility Facts** 0910550006 **Identification number** Design capacity, cu.yds. 4,200,000 Total permitted landfill area, acres 57* Permitted disposal area, acres 708 Highest permitted elevation, feet (msl) Leachate monitoring stations 13 **Groundwater monitoring wells** 15 Methane collection system Gas-to-energy Years remaining, estimated by landfill < 1 12-31-74 - 11-05 Date/year to open -- Date/year to close *Includes vertical sidereal expansion (Phase 4) of 14 ac. on 11-19-04. Waste Received: 2002, 2003, 2004 TOTAL WASTE ACCEPTED OUT-OF-STATE WASTE ACCEPTED % of total gate cu. yds tons tons/day gate cu/yds. tons 2002 373,956 113,320 436 0 0 0 2003 380,117 115,187 443 0 0 0 2004 433,135 131,253 505 0 0 0 2002 State of Origin: Illinois only 2003 State of Origin: Illinois only 2004 State of Origin: Illinois only Remaining Capacities: Jan. 1, 2004 and Jan. 1, 2005 2004 certified gate cu. yds. (tons) 718,000 (218,000)2005 certified gate cu. yds. (tons) 296,000 (90,000)

Audits and	d Inspections
Solid Waste Mgt. Fees paid in 2004	\$241,868
LF Paid Local SW Fees to County/City	Kankakee
Facility inspected by	Illinois EPA, Des Plaines Regional Office & Kankakee County Planning Department

Contacts

Waste Management of Illinois Inc.**

6259 S. Routes 45 & 52 Chebanse, IL 60922 Contact: Mark Batherson

2 815-423-5120

Owner

Operator

Waste Management of Illinois Inc.**

6259 S. Routes 45 & 52 Chebanse, IL 60922 Contact: Mark Batherson **2** 815-423-5120

**A subsidiary of Waste Management of IL & Waste Management Inc. Midwest, 1001 Fannin, Suite 4000, Houston, TX 77002, 713-512-6200. Regional Office: Waste Management of Illinois Inc., 1411 Opus Place, Suite 400, Downers Grove, IL 60515, 630-724-8400.

	ay Recycling ar			****		
			County W			
		Munic		wood		
				101 W. Laraway Road 5-727-6148		
		Hours of ope		onSat.: 6 a.m 6 p.m.		
		Waste ac		onhazardous special, che	omical inert ache	etos liquids
				23.50 per cubic yard	illicai, ilicit, asoc	stos, fiquius
				aste Management of Illi	nois Inc.**	
				aste Management of Illi		
				<i>-</i>		
			Facility 1	Facts		
		Identification n	umber 19	70450002		
		Design capacity, o	_	185,414		
		tted landfill area				
		ted disposal area				
		ted elevation, fee		55-672		
		ate monitoring st				
		water monitoring				
		thane collection s	•	one		
		g, estimated by l				
XX7	Date/year to op	en Date/year t	o close	072 - 2011 :		
waste rec	ceived will be limited to re	-			•	
	TOTAL W			002, 2003, 2004		CEPTED
	gate cu. yds	ASTE ACCEPTE tons	tons/day	gate cu/yds.	ATE WASTE AC tons	% of total
002	65,819	19,945	77	0	0	0
003	19,688	5,966	23	0	0	0
004	2,629	797	3	0	0	0
	of Origin: Illinois only	2003 State of C			rigin: Illinois on	
	Ren	naining Capac	cities: Jan.	1, 2004 and Jan. 1,	, 2005	
	2004 certi	fied gate cu. yds.	(tons)	23,000	(7,000)
	2005 certi	fied gate cu. yds.	(tons)	22,000	(7,000)
		A 11	dita and In	gnestions		
	Solid Wosto	Mgt. Fees paid i	n 2004 S	7,260		
		Wigt. Fees paid i		alse		
	LE PAIG LOCALS	overees to Coun	ty/City Fa	1150		
		Facility inspec	tod by Ti	linois EPA, Des Plaines	Dagional Office	2 Will County: I

Contacts

Owner Operator

Waste Management of Illinois Inc.** 21101 W. Laraway Road Elwood, IL 60421

Contact: Scott Combis **☎** 815-423-5120 Waste Management of Illinois Inc.** 21101 W. Laraway Road Elwood, IL 60421 Contact: Scott Combis

☎ 815-423-5120

^{**}A subsidiary of Waste Management of IL & Waste Management Inc. Midwest, 1001 Fannin, Suite 4000, Houston, TX 77002, 713-512-6200. Regional Office: Waste Management of Illinois Inc., 1411 Opus Place, Suite 400, Downers Grove, IL 60515, 630-724-8400.

Onyx Zion Landfill	
County	Lake
Municipality	Zion
Location	701 N. Green Bay Road
Location 2	847-599-5910
Hours of operation	MonFri.: 6:00 a.m 4:00 p.m.; Sat.: 6 a.m 1 p.m.; 6 a.m
Hours of operation	4 p.m. on Sat. after holiday
Waste accepted	Municipal, nonhazardous special
Tipping fee	\$45 per ton
Owner	Onyx Zion Landfill Inc.**
Operator	Onyx Zion Landfill Inc.**
Facil	ity Facts
Identification number	0978020002
Design capacity, cu.yds.	10,970,000
Total permitted landfill area, acres	191.7
Permitted disposal area, acres	131.2

Date/year to open -- Date/year to close 5-26-98 - 2011

Mod. #21 approved Site 2 expansion - Cell 5A (9.2 ac.) on 2-15-02. Renewal permit 3-26-02. Mod. #26 approved Site 2 expansion - Cell 5B (4.7 ac.) on 10-1-02. Site 2 expansion - Cell 8A (13 acres) on 12-6-04.

Waste Received: 2002, 2003, 2004

850

8

43

Gas-to-energy (active 4-1-02)

	TOTAL WASTE ACCEPTED			OUT-OF-STATE WASTE ACCEPTED		
	gate cu. yds	tons	tons/day	gate cu/yds.	tons	% of total
2002	2,463,544	746,528	2,871	91,440	27,709	4
2003	2,661,210	806,427	3,102	84,000	25,455	3
2004	2,593,587	785,935	3,023	81,528	24,705	3
2002 State	e of Origin: Illinois, W	visconsin 2003 S	State of Origin: Illi	nois, Wisconsin	2004 State of Origin	n: Illinois,

Wisconsin

Highest permitted elevation, feet (msl)

Years remaining, estimated by landfill

Leachate monitoring stations

Methane collection system

Groundwater monitoring wells

Remaining Capacities: Jan.	. 1, 2004 and Jan. 1, 20	005
2004 certified gate cu. yds. (tons)	17,222,000	(5,219,000)
2005 certified gate cu. yds. (tons)	15,688,000	(4,754,000)

Audits and Inspections						
Solid Waste Mgt. Fees paid in 2004 \$1,169,679						
LF Paid Local SW Fees to County/City Lake						
Facility inspected by Illinois EPA, Des Plaines Regional Office & Lake County Health Department						

Contacts

OwnerOperatorOnyx Zion Landfill Inc.**Onyx Zion Landfill Inc.**701 N. Green Bay Road701 N. Green Bay RoadZion, IL 60099Zion, IL 60099

Contact: James A. Lewis Contact: James A. Lewis

★ 847-599-5900 ★ 847-599-5900

**An affiliate of Onyx Waste Services, 125 S. 84th St., Suite 200, Milwaukee, WI 53214, 414-479-7800 and a subsidiary of Onyx North America, 1605 Main St., Ste. 904, Sarasota, FL 34236, 941-953-9111 and Veolia Environnement, France.

Prairie View Recycling and Disposal Facility (New)

County	Will
Municipality	Wilmington
Location	29755 S. Prairie View Dr.
Location 2	815-423-5120
Hours of operation	MonFri.: 6 a.m 5 p.m.; Sat.: 6 a.m noon
Waste accepted	Municipal, nonhazardous special, C & D debris recycling*
Tipping fee	\$33 per ton
Owner	Will County Land Use Department, Waste Services Div.
Operator	Waste Management of Illinois Inc.**

^{*}Waste accepted from Will County and adjoining municipalities that are partially in Will County. Amounts in tons are calculated, not reported.

Facility Facts						
Identification number 1971105050						
Design capacity, cu.yds.	30,196,438					
Total permitted landfill area, acres	408					
Permitted disposal area, acres	223					
Highest permitted elevation, feet (msl)	795					
Leachate monitoring stations	10					
Groundwater monitoring wells	29					
Methane collection system	Proposed; enclosed flare					
Years remaining, estimated by landfill	23*					
Date/year to open Date/year to close	2004-2027*					
						

^{*}Development permit application issued on 9-24-03. Phase 1A south (8.06 ac.) opened and operating permit issued 1-16-04. Started accepting waste 1-19-04. Phase 1B south (5.76 ac.) opened 3-3-04. Phase 1 north disposal area opened 9-13-04. Phase 2 west disposal area opened 12-21-04.

	TOTAL WASTE ACCEPTED			OUT-OF-STATE WASTE ACCEPTED		
	gate cu. yds	tons	tons/day	gate cu/yds.	tons	% of total
2002	0	0	0	0	0	0
2003	0	0	0	0	0	0
2004	1,885,665	571,414	2,198	0	0	0
2002 State	e of Origin: N/A	2003 State of Origin	: N/A 2004 Sta	te of Origin: Illinois o	only	

Remaining Capacities: Jan. 1, 2004 and Jan. 1, 2005

2004 certified gate cu. yds. (tons)	0	(0)
2005 certified gate cu. yds. (tons)	78,022,000	(23,643,000)

Audits and Inspections

Solid Waste Mgt. Fees paid in 2004	\$762,515
LF Paid Local SW Fees to County/City	Will County
Facility inspected by	Illinois EPA, Des Plaines Regional Office

Contacts

Owner

Will County Land Use Department, Waste Services Div. 58 E. Clinton St., Suite 500

Joliet, IL 60432 Contact: Dean Olson

2 815-774-7891

Operator Waste Ma

Waste Management of Illinois Inc.**

^{**}A subsidiary of Waste Management of IL & Waste Management Inc. Midwest, 1001 Fannin, Suite 4000, Houston, TX 77002, 713-512-6200. Regional Office: Waste Management of Illinois Inc., 1411 Opus Place, Suite 400, Downers Grove, IL 60515, 630-724-8400.

River	Bend Prairie	Landfill				
			County	Cook		
		Muni	icipality	Dolton		
		I	Location	801 E. 138th St.		
			ation 🖀	773-264-8508		
		Hours of op		MonSat.: 5:30 a.m.		
			accepted	Municipal, nonhazaro		
		Tip	ping fee	\$11.50 per cubic yard	1	
		0	Owner Operator	Land & Lakes Co. Land & Lakes Co.		
			perator	Land & Lakes Co.		
			Facilit	y Facts		
		Identification		0310690003		
		Design capacity		10,800,000		
		rmitted landfill are		68		
		mitted disposal are		55		
		mitted elevation, fe		690		
		eachate monitoring		12		
	Gro	undwater monitori		29		
		Methane collection	_	Gas-to-energy		
		ining, estimated by		7.7		
		o open Date/year	to close	12-31-77 - 2013		
Permit rer	newed 8-9-04.					
		Waste	Received:	2002, 2003, 2004		
	TOTAL gate cu. yds	WASTE ACCEPT tons	TED tons/da		<u>S-STATE WASTE A</u> . tons	CCEPTED % of total
•						
2002	620,753	188,107	723	31,138	9,436	5
2003	663,684	201,116	774	28,189	8,542	4
2004	716,530	217,130	835	2,630	797	0
2002 State	e of Origin: Illinois, I				04 State of Origin: Il	linois, Indiana
				nn. 1, 2004 and Ja		242.000
		certified gate cu. yd		7,399,000		,242,000)
	2005 (certified gate cu. yd	is. (tons)	5,517,000	(1	,672,000)
		A	udits and	Inspections		
	Solid W	aste Mgt. Fees paid	l in 2004	\$275,914		
	LF Paid Lo	cal SW Fees to Cou	nty/City	Cook (Village of Dol	lton)	
		Facility insp	ected by	Illinois EPA, Des Pla	ines Regional Office	
			Con	tacts		
Owner			Con	Operator		
Land & I	alras Co			Land & Lakes Co		

Land & Lakes Co.

123 N. Northwest Highway, P.O. Box 778
Park Ridge, IL 60068
Contact: James J. Cowhey, Jr.

847-825-5000

Contact: James J. Cowhey, Jr.

847-825-5000

Settler's Hill Recycling and Disposal Facility County Kane Municipality Batavia Location 1031 E. Fabyan Parkway **Location** 630-232-7664 Mon.-Fri.: 6 a.m. - 6 p.m.; Sat.: 6 a.m. - noon Hours of operation Municipal, nonhazardous special Waste accepted Tipping fee \$45 per ton Owner Kane County Dept. of Environmental Management Operator Waste Management of Illinois Inc.** **Facility Facts** 0890100009 **Identification number** 24,000,000 Design capacity, cu.yds. Total permitted landfill area, acres 291 197 Permitted disposal area, acres 903 Highest permitted elevation, feet (msl) Leachate monitoring stations 9 **Groundwater monitoring wells** Gas-to-energy & flares Methane collection system 2 Years remaining, estimated by landfill 1982 - 2006* Date/year to open -- Date/year to close *Per local agreement, site must close on or before 12-31-06. Phase 10B (7.5 acres) disposal area approved on 10-4-04. Waste Received: 2002, 2003, 2004

	TOTAL WASTE ACCEPTED			OUT-OF-STATE WASTE ACCEPTED		
	gate cu. yds	tons	tons/day	gate cu/yds.	tons	% of total
2002	4,299,246	1,302,802	5,011	0	0	0
2003	4,766,833	1,444,495	5,556	0	0	0
2004	2,461,334	745,859	2,869	0	0	0
2002 State	e of Origin: Illinois only	2003 State of	of Origin: Illinois only	2004 State of C	rigin: Illinois only	

Remaining Capacities: Jan. 1, 2004 and Jan. 1, 2005 2004 certified gate cu. yds. (tons) 8,015,000 (2,429,000)2005 certified gate cu. yds. (tons) 4,651,000 (1,409,000)

Audits and Inspections			
Solid Waste Mgt. Fees paid in 2004 \$1,121,100			
LF Paid Local SW Fees to County/City Kane			
Facility inspected by Illinois EPA, Des Plaines Regional Office			

Contacts

Owner Operator Kane County Dept. of Environmental Management Waste Management of Illinois Inc.** 719 S. Batavia Ave. 1031 E. Fabyan Parkway Geneva, IL 60134 Batavia, IL 60510 Contact: Tim Harbaugh Contact: Ian Johnson **2** 630-208-5173 **2** 630-232-7664

**A subsidiary of Waste Management of IL & Waste Management Inc. Midwest, 1001 Fannin, Suite 4000, Houston, TX 77002, 713-512-6200. Regional Office: Waste Management of Illinois Inc., 1411 Opus Place, Suite 400, Downers Grove, IL 60515, 630-724-8400.

Woodland Recycling and Disposal Facility (Closed) County Kane Municipality South Elgin Location 7 N. 500 Route 25 **Location** N/A Hours of operation N/A Waste accepted N/A Tipping fee N/A Owner Waste Management of Illinois Inc.** Operator Waste Management of Illinois Inc.** **Facility Facts** 0894830005 **Identification number** 13,000,000 Design capacity, cu.yds. Total permitted landfill area, acres 213 103 Permitted disposal area, acres Highest permitted elevation, feet (msl) 852 **Leachate monitoring stations** 4 24 **Groundwater monitoring wells** Methane collection system Gas-to-energy Years remaining, estimated by landfill 0 12-31-76 - 11-5-02* Date/year to open -- Date/year to close *Ceased accepting waste November 5, 2002. Closure started 11-20-02. Certificate of Closure issued on 8-6-03. Ownership transferred to Waste Management of IL Inc. Waste Received: 2002, 2003, 2004 TOTAL WASTE ACCEPTED OUT-OF-STATE WASTE ACCEPTED gate cu. yds tons/day gate cu/yds. % of total tons tons 2002 928,610 281,397 1,082 180 55 0 2003 0 0 0 0 0 0 0 0 0 2004 0 2002 State of Origin: Illinois, Wisconsin 2003 State of Origin: N/A 2004 State of Origin: N/A Remaining Capacities: Jan. 1, 2004 and Jan. 1, 2005 2004 certified gate cu. yds. (tons) 0 (0)0 2005 certified gate cu. yds. (tons) (0)

Audits and Inspections			
Solid Waste Mgt. Fees paid in 2004 \$0			
LF Paid Local SW Fees to County/City	False		
Facility inspected by Illinois EPA, Des Plaines Regional Office			

Contacts

Waste Management of Illinois Inc.**
N 96 W 13600 County Line Rd.
Germantown, WI 53022
Contact: Michael Peterson

■ 262-253-8626 Ext. 115

Owner

Operator

Waste Management of Illinois Inc.**
N 96 W 13600 County Line Rd.
Germantown, WI 53022
Contact: Michael Peterson

■ 262-253-8626 Ext. 115

^{**}A subsidiary of Waste Management Inc. Midwest, 1001 Fannin, Suite 4000, Houston, TX 77002, 713-512-6200.

34th Street Material Recovery & Recycling Facility (Active)

County	Cook
Municipality	Chicago
Location	3757 W. 34th St.
Location 2	773-843-3341
Hours of operation	Continuous from 5 a.m. Mon 5 p.m. Sat.
Waste accepted	Municipal, recyclables*
Tipping fee	N/A
Owner	Chicago Department of Streets & Sanitation
Operator	Allied Waste Transportation Inc.**
	-

^{*}Blue Bag recycling participant only. Overnight storage of waste permitted 1-31-03. New operator on 2-15-03. AKA Chicago Sorting Center - 34th Street.

Facility Facts

Identification number	0316300004
Opened, year	1995
Facility acreage	8.3

Waste Received: 2002, 2003, 2004

	Tons per year	Tons per day (average)
2002	221,921	854
2003	166,525	653
2004	167,975	654

Inspections

Facility inspected by Illinois EPA, Des Plaines Regional Office & Chicago Department of Environment

Contacts

Owner	Operator

Chicago Department of Streets & Sanitation

Michael J. Picardi

Robert Kalebich

121 N. LaSalle St., Room 704

Chicago, IL 60602

3757 W. 34th St.

Chicago, IL 60623

312-744-4611

773-927-6773

^{**}A subsidiary of Allied Waste Industries Inc., 15880 N. Greenway-Hayden Loop, Suite 100, Scottsdale, AZ 85260, 480-627-2700. Regional Office: 13832 S. Kostner, Crestwood, IL 60445, 708-824-3060.

County	Cook
Municipality	Hoffman Estates
Location	1601 Beverly Road & Prairie Stone
Location 2	N/A
Hours of operation	MonFri.: 7 a.m 4 p.m.; Sat.: 7 a.m 3 p.m.*
Waste accepted	Landscape waste only
Tipping fee	\$38/ton
Owner	American Wood Recycling Inc.
Operator	American Wood Recycling Inc.
en nine months during the year.	
Facil	ity Facts
Identification number	0314490002
Opened, year	1996
Facility acreage	5.01
Waste Received	1: 2002, 2003, 2004
Tons per year	Tons per day (average)

	Tons per year	Tons per day (average)
2002	19,734	92
2003	18,692	87
2004	0	0
Tone per year	or and average tone per day are unknown	

Tons per year and average tons per day are unknown.

Inspections

Facility inspected by Illinois EPA, Des Plaines Regional Office

Contacts Operator

American Wood Recycling Inc. 2560 Beverly Rd. Hoffman Estates, IL 60192 **8** 847-426-6354

Owner

American Wood Recycling Inc. 16077 Depot Place Prairie View, IL 60069 ■ 847-426-6354

Apollo Disposal Service Transfer Station (Active)

Kankakee
Momence
120 E. Industrial Drive
815-472-3332
MonFri.: 7 a.m 4:30 p.m.; Sat.: 7 a.m 11 a.m.
Municipal
\$14.66/cu. yd. (\$30 min.)
Allied Waste Transportation Inc.**
Allied Waste Transportation Inc.**

Facility Facts

Identification number	0910650003
Opened, year	1997
Facility acreage	<1

Waste Received: 2002, 2003, 2004

	Tons per year	Tons per day (average)
2002	20,640	80
2003 2004	25,489	100
2004	29,112	115

Inspections

Facility inspected by Illinois EPA, Des Plaines Regional Office & Kankakee County Planning Department

Contacts

Allied Waste Transportation Inc.**

Ed Kalebich

John Larsen

120 E. Industrial Dr.

Momence, IL 60954

↑ 815-472-3332

Allied Waste Transportation Inc.**

John Larsen

120 E. Industrial Dr.

Momence, IL 60954

↑ 815-472-3332

^{**}A subsidiary of Allied Waste Industries Inc., 15880 N. Greenway-Hayden Loop, Suite 100, Scottsdale, AZ 85260, 480-627-2700. Regional Office: 13832 S. Kostner, Crestwood, IL 60445, 708-824-3060.

ARC Disposal & Recycling (Active)

Cook
Mt. Prospect
2101 S. Busse Road
847-981-0091
MonFri.: 6 a.m 9 p.m.; Sat.: 6 a.m 6 p.m.
Municipal, industrial, commercial
\$47/ton
ARC Disposal & Recycling**
ARC Disposal & Recycling**

Facility Facts

Identification number	0318040001
Opened, year	1984
Facility acreage	3.28*
1.01	

*Site consists of two buildings to accommodate separate waste and recyclables and operation of a LSW transfer area.

Waste Received: 2002, 2003, 2004

	Tons per year	Tons per day (average)
2002	328,416	1,070
2003	331,741	1,180
2004	352,456	1,248

Inspections

Facility inspected by Illinois EPA, Des Plaines Regional Office

Contacts

Owner Operator

ARC Disposal & Recycling**

Bernie Boer, Operations Manager

2101 S. Busse Road

Mt. Prospect, IL 60056

847-981-0091 Ext. 148

ARC Disposal & Recycling**

Richard Bulthuis, General Manager

2101 S. Busse Road

Mt. Prospect, IL 60056

847-758-2280

^{**}A subsidiary of Republic Services Inc., 110 SE 6th St., Suite 2800, Ft. Lauderdale, FL 33301, 954-769-2400.

Banner - Western Transfer & Recycling Center (Active)

County	Will
Municipality	Rockdale
Location	2100 Moen Ave.
Location 2	815-725-4200
Hours of operation	MonFri.: 6 a.m 5 p.m.
Waste accepted	Municipal, landscape waste (limited), recyclables*
Tipping fee	N/A
Owner	Waste Management of Illinois Inc.
Operator	Waste Management of Illinois Inc.**
di A	<u> </u>

*Accepts inter-company waste only.

Facility Facts

Identification number	1970850012
Opened, year	1993
Facility acreage	4.62

Waste Received: 2002, 2003, 2004

	Tons per year	Tons per day (average)
2002	152,954	460
2003	153,238	563
2004	81,505	312

Inspections

Facility inspected by

Illinois EPA, Des Plaines Regional Office & Will County Land Use Department, Waste Services Division

Contacts

Owner Operator

Waste Management of Illinois Inc. Waste Management of Illinois Inc.**

 Dean Van der Baan
 Mark Batherson

 1411 Opus Place, Suite 400
 2100 Moen Ave.

 Downers Grove, IL 60515
 Rockdale, IL 60436

 ☎ 630-724-8400
 ☎ 815-423-5120

^{**}A subsidiary of Waste Management Inc. Midwest, 1001 Fannin, Suite 4000, Houston, TX 77002, 713-512-6200.

Best Lawns Transfer Station (Active)		
County	Cook	
Municipality	Streamwood	
Location	1435 Yorkshire Drive	
Location 2	630-213-7900	
Hours of operation	MonFri.: 6:30 a.m 5 p.m.; Sat.: 7 a.m noon	
Waste accepted	Landscape waste only	
Tipping fee	N/A	
Owner	Best Lawns Inc.**	
Operator	Best Lawns Inc.	
·		
Facility Facts		
Identification number	0313065042	

Waste Received: 2002, 2003, 2004

1995

2.98

Opened, year

Facility acreage

	Tons per year	Tons per day (average)
2002	0	0
2003	0	0
2004	0	0

Tons per year and average tons per day are unknown.

Owner

Inspections

Facility inspected by Illinois EPA, Des Plaines Regional Office

Contacts Operator

	-
Michael Cavaliere	Michael Cavaliere
Best Lawns Inc.**	Best Lawns Inc.
1435 Yorkshire Drive	1435 Yorkshire Drive
Streamwood, IL 60137	Streamwood, IL 60107
630-213-7900	2 630-213-7900

^{**}Trust #8822, West Suburban Bank, 711 S. Westmore Ave., Lombard, IL 60148, 630-916-1195.

County	Cook
Municipality	Chicago Heights
Location	56 E. 25th St.
Location 2	630-879-3006
Hours of operation	MonFri.: 7 a.m 5 p.m.; Sat.: 7 a.m 12 noon
Waste accepted	Landscape waste only
Tipping fee	N/A
Owner	C & L LLC
Operator	Skyline Disposal Co. Inc.

Facility Facts

Identification number	0310455101
Opened, year	2000
Facility acreage	3

Waste Received: 2002, 2003, 2004

	Tons per year	Tons per day (average)
2002	0	0
2003	0	0
2004	0	0

Tons per year and average tons per day are unknown.

Inspections

Facility inspected by Illinois EPA, Des Plaines Regional Office

Contacts

Owner	Operator

C & L LLC Skyline Disposal Co. Inc. Gary Blue Clem DeLuca 66 E. 24th St. 66 E. 24th St. Chicago Heights, IL 60411 Chicago Heights, IL 60411 **2** 630-879-3006

2 708-754-5460

Columnt Transfer Station* (Active)	
Calumet Transfer Station* (Active)	
County	Cook
Municipality	Chicago
Location	2040 E. 106th St.
Location 2	312-284-5201
Hours of operation	24 hours per day
Waste accepted	Municipal
Tipping fee	\$65/ton
Owner	Liberty Waste Services of Illinois LLC**
Operator	Liberty Waste Services of Illinois LLC**
*Also known as Liberty Waste.	
Facili	ity Facts
Identification number	0316005603
Opened, vear	1998

28

Facility acreage

	Tons per year	Tons per day (average)
2002	0	0
2003	250,957	984
2004	279,960	1,089

Inspections

Facility inspected by Illinois EPA, Des Plaines Regional Office & Chicago Department of Environment

Contacts

Operator

	•
Liberty Waste Services of Illinois LLC**	Liberty Waste Services of Illinois LLC**
James Lanenga	James Lanenga
2400 S. Loomis St.	2400 S. Loomis St.
Chicago, IL 60608	Chicago, IL 60608
3 312-492-0014	3 312-492-0014

Owner

^{**}A subsidiary of Allied Waste Industries Inc., 15880 N. Greenway-Hayden Loop, Suite 100, Scottsdale, AZ 85260, 480-627-2700. Regional Office: 13832 S. Kostner, Crestwood, IL 60445, 708-824-3060.

CID Transfer Station (Active)

County	Cook
Municipality	Chicago
Location	13707 S. Jeffrey Ave.
Location 2	773-646-3099
Hours of operation	Mon.: 5 a.m. to Sat.: 5 p.m. (24 hours a day)
Waste accepted	Municipal
Tipping fee	N/A
Owner	Waste Management of Illinois Inc.**
Operator	Waste Management of Illinois Inc.**
-	-

Facility Facts

Identification number	0310395011
Opened, year	1995
Facility acreage	13.6

Waste Received: 2002, 2003, 2004

	Tons per year	Tons per day (average)
2002	237,622	914
2003	22,462	46
2004	3,149	74

Inspections

Facility inspected by Illinois EPA, Des Plaines Regional Office & Chicago Department of Environment

Contacts

Waste Management of Illinois Inc.**

Scott Combis

138th & I-94, P.O. Box 1309

Waste Management of Illinois Inc.**

Scott Combis

138th & I-94, P.O. Box 1309

Calumet City, IL 60409

\$\mathbb{C}\$ 773-646-3099

\$\mathbb{C}\$ 773-646-3099

^{**}A subsidiary of Waste Management of IL & Waste Management Inc. Midwest, 1001 Fannin, Suite 4000, Houston, TX 77002, 713-512-6200. Regional Office: Waste Management of Illinois Inc., 1411 Opus Place, Suite 400, Downers Grove, IL 60515, 630-724-8400.

Citiwaste Transfer Station (Active)	
County	Will
Municipality	Joliet
Location	808 S. Joliet St.
Location T	815-723-3200
Hours of operation	MonFri.: 6:30 a.m 4 p.m.; Sat.: 6:30 a.m noon
Waste accepted	C & D debris, landscape waste, recyclables (no garbage)
Tipping fee	N/A
Owner	Citiwaste Inc.**
Operator	Citiwaste Inc.**
Facil	ity Facts
Identification number	1978093002

Opened, year Facility acreage

1994

4.91

	Tons per year	Tons per day (average)
2002	47,626	0
2003	46,244	178
2004	46,225	177

Inspections

Facility inspected byIllinois EPA, Des Plaines Regional Office & Will County Land Use Department, Waste Services Division

	Contacts	
Owner	Operator	
Citiwaste Inc.**	Citiwaste Inc.**	
808 S. Joliet St.	808 S. Joliet St.	
Joliet, IL 60436	Joliet, IL 60436	
2 815-723-3200	2 815-723-3200	

^{**}A subsidiary of Allied Waste Industries Inc., 15880 N. Greenway-Hayden Loop, Suite 100, Scottsdale, AZ 85260, 480-627-2700. Regional Office: 13832 S. Kostner, Crestwood, IL 60445, 708-824-3060.

City Waste Transfer (Active)

County	Cook
Municipality	Chicago
Location	2464 S. Laflin St.
Location 2	312-491-1154
Hours of operation	MonFri.: 5 a.m 8 p.m.; Sat.: 5 a.m 2 p.m.
Waste accepted	Municipal, recyclables
Tipping fee	N/A
Owner	City Transfer Systems**
Operator	City Transfer Systems

Facility Facts

Identification number	0316310003
Opened, year	1984
Facility acreage	1.25

Waste Received: 2002, 2003, 2004

	Tons per year	Tons per day (average)
2002	32,600	163
2003	178,500	700
2004	179,900	700

Inspections

Facility inspected by Illinois EPA, Des Plaines Regional Office & Chicago Department of Environment

Contacts

Owner Op	erato

City Transfer Systems**

James Lanenga

745 McClintock Dr., Suite 230

Burr Ridge, IL 60608

312-492-0014

City Transfer Systems

James Lanenga

2464 S. Laflin Ave.

Chicago, IL 60608

312-492-0014

^{**}A subsidiary of Allied Waste Industries Inc., 15880 N. Greenway-Hayden Loop, Suite 100, Scottsdale, AZ 85260, 480-627-2700. Regional Office: 13832 S. Kostner, Crestwood, IL 60445, 708-824-3060.

Municipality Elgin Location 1320 Spaulding Road	Municipality Elgin Location 1320 Spaulding Road		County	Cook
Location	Hours of operation Hours of operation Waste accepted Topend, year Tops per vear Tons per dav (average) Tons per vear Tons per vear Tons per vear Tons per vear Tons per dav (average) Tons per vear and average tons per day are unknown. Tons per vear and average tons per day are unknown. Tons per vear Tons per vear Tons per vear Tons per vear Tons per dav (average) Tons per vear and average tons per day are unknown. Tons per vear and average tons per day are unknown. Tons per vear and average tons per day are unknown. Tons per vear and average tons per day are unknown. Tons per vear and average tons per day are unknown. Tons per vear Tons per dav (average) Operator Midwest Compost LLC Contacts Operator Midwest Compost LLC Charles J. Murphy Charles J. Murphy Charles J. Murphy S20 Spaulding Road Elgin, IL 60120			Elgin
Location	Hours of operation Hours of operation Waste accepted Facility Facts Identification number Operator Operator Operator Topped, year Operator Tons per vear Tons per dav (average) Tons per vear Tons per vear Tons per vear Tons per dav (average) Tons per vear and average tons per day are unknown. Tons per vear and average tons per day are unknown. Tons per vear Tons per vear Tons per vear and average tons per day are unknown. Tons per vear and average tons per day are unknown. Tons per vear Tons per vear Tons per vear Tons per dav (average) Ullinois EPA, Des Plaines Regional Office Contacts Operator Midwest Compost LLC Charles J. Murphy Aiguin, IL 60120 Elgin, IL 60120			1320 Spaulding Road
Waste accepted Landscape waste only	Waste accepted Landscape waste only		Location 2	
Tipping fee	Tipping fee			MonFri.: 7 a.m 5 p.m.
Nower Midwest Compost LLC	Midwest Compost LLC			
Tacility Facts Identification number 0314385091 0914385091 001	Tacility Facts			
Facility Facts 1dentification number 0314385091 2001 2001	Facility Facts Identification number 0314385091			
Identification number 0314385091	Identification number 0314385091		<u>Operator</u>	Midwest Compost LLC
Opened, year 2001	Opened, year 2001		Facili	ity Facts
Facility acreage 5.1	Facility acreage 5.1		Identification number	0314385091
Waste Received: 2002, 2003, 2004 Tons per vear Tons per day (average) 2002 0 0 2003 0 0 2004 0 0 Tons per year and average tons per day are unknown. Inspections Facility inspected by Illinois EPA, Des Plaines Regional Office Contacts Owner Operator Midwest Compost LLC Charles J. Murphy 1320 Spaulding Road Elgin, IL 60120 Elgin, IL 60120	Waste Received: 2002, 2003, 2004 Tons per vear Tons per day (average) 2002 0 0 2003 0 0 2004 0 0 Tons per year and average tons per day are unknown. Inspections Facility inspected by Illinois EPA, Des Plaines Regional Office Contacts Owner Operator Midwest Compost LLC Charles J. Murphy 1320 Spaulding Road Elgin, IL 60120 Elgin, IL 60120			2001
Tons per year Tons per day (average) 2002 0 0 2003 0 0 2004 0 0 Tons per year and average tons per day are unknown. Inspections Facility inspected by Illinois EPA, Des Plaines Regional Office Contacts Owner Operator Midwest Compost LLC Charles J. Murphy 1320 Spaulding Road Elgin, IL 60120 Elgin, IL 60120	Tons per vear Tons per day (average) 2002 0 0 0 2003 0 0 0 0 0 0 0 0 0 0 0		Facility acreage	5.1
2002 0 0 2003 0 0 2004 0 0 Tons per year and average tons per day are unknown. Inspections	2002 0 0 2003 0 0 2004 0 0 Tons per year and average tons per day are unknown. Inspections		Waste Received	l: 2002, 2003, 2004
2003 0 0 2004 0 0 Tons per year and average tons per day are unknown. Inspections	2003 0 0 2004 0 0 Tons per year and average tons per day are unknown. Inspections		Tons per year	Tons per day (average)
Contacts Compost LLC Charles J. Murphy 1320 Spaulding Road Elgin, IL 60120 Cons per year and average tons per day are unknown. Inspections Illinois EPA, Des Plaines Regional Office Contacts Midwest Compost LLC Charles J. Murphy 1320 Spaulding Road Elgin, IL 60120 O Illinois EPA, Des Plaines Regional Office Contacts Operator Midwest Compost LLC Charles J. Murphy 1320 Spaulding Road Elgin, IL 60120	Contacts Compost LLC Charles J. Murphy 1320 Spaulding Road Elgin, IL 60120 Cons per year and average tons per day are unknown. Inspections Illinois EPA, Des Plaines Regional Office Contacts Midwest Compost LLC Charles J. Murphy 1320 Spaulding Road Elgin, IL 60120 O Inspections Illinois EPA, Des Plaines Regional Office Charles J. Musest Compost LLC Charles J. Murphy 1320 Spaulding Road Elgin, IL 60120	002	0	0
Inspections Facility inspected by Illinois EPA, Des Plaines Regional Office Contacts Owner Operator Midwest Compost LLC Charles J. Murphy 1320 Spaulding Road Elgin, IL 60120 Illinois EPA, Des Plaines Regional Office Midwest Compost LLC Charles J. Murphy 1320 Spaulding Road Elgin, IL 60120	Inspections Facility inspected by Illinois EPA, Des Plaines Regional Office Contacts Owner Operator Midwest Compost LLC Charles J. Murphy 1320 Spaulding Road Elgin, IL 60120 Illinois EPA, Des Plaines Regional Office Midwest Compost LLC Charles J. Murphy 1320 Spaulding Road Elgin, IL 60120	003	0	0
Tacility inspected by Illinois EPA, Des Plaines Regional Office Contacts Owner Operator Midwest Compost LLC Charles J. Murphy 1320 Spaulding Road Elgin, IL 60120 Elgin, IL 60120 Illinois EPA, Des Plaines Regional Office Midwest Compost LLC Charles J. Murphy 1320 Spaulding Road Elgin, IL 60120	Inspections Facility inspected by Illinois EPA, Des Plaines Regional Office Contacts Owner Operator Midwest Compost LLC Charles J. Murphy 1320 Spaulding Road Elgin, IL 60120 Elgin, IL 60120 Illinois EPA, Des Plaines Regional Office Charles Plaines Regional Office	004	0	0
Tacility inspected by Illinois EPA, Des Plaines Regional Office Contacts Owner Operator Midwest Compost LLC Charles J. Murphy 1320 Spaulding Road Elgin, IL 60120 Illinois EPA, Des Plaines Regional Office Contacts Operator Midwest Compost LLC Charles J. Murphy 1320 Spaulding Road Elgin, IL 60120	Tacility inspected by Illinois EPA, Des Plaines Regional Office Contacts Owner Operator Midwest Compost LLC Charles J. Murphy 1320 Spaulding Road Elgin, IL 60120 Illinois EPA, Des Plaines Regional Office Midwest Compost LLC Charles J. Murphy 1320 Spaulding Road Elgin, IL 60120	ons per year and averag	ge tons per day are unknown.	
Contacts Owner Operator Midwest Compost LLC Charles J. Murphy Charles J. Murphy 1320 Spaulding Road Elgin, IL 60120 Contacts Midwest Compost LLC Charles J. Murphy 1320 Spaulding Road Elgin, IL 60120	Contacts Owner Operator Midwest Compost LLC Charles J. Murphy Charles J. Murphy 1320 Spaulding Road Elgin, IL 60120 Elgin, IL 60120			ections
Owner Operator Midwest Compost LLC Charles J. Murphy Charles J. Murphy 1320 Spaulding Road Elgin, IL 60120 Elgin, IL 60120 Operator Midwest Compost LLC Charles J. Murphy 1320 Spaulding Road Elgin, IL 60120	Owner Operator Midwest Compost LLC Charles J. Murphy Charles J. Murphy 1320 Spaulding Road Elgin, IL 60120 Operator Midwest Compost LLC Charles J. Murphy 1320 Spaulding Road Elgin, IL 60120		Facility inspected by	Illinois EPA, Des Plaines Regional Office
Owner Operator Midwest Compost LLC Charles J. Murphy Charles J. Murphy 1320 Spaulding Road Elgin, IL 60120 Elgin, IL 60120 Operator Midwest Compost LLC Charles J. Murphy 1320 Spaulding Road Elgin, IL 60120	Owner Operator Midwest Compost LLC Charles J. Murphy Charles J. Murphy 1320 Spaulding Road Elgin, IL 60120 Operator Midwest Compost LLC Charles J. Murphy 1320 Spaulding Road Elgin, IL 60120		Co	ntacts
Charles J. Murphy 1320 Spaulding Road Elgin, IL 60120 Charles J. Murphy 1320 Spaulding Road Elgin, IL 60120	Charles J. Murphy Charles J. Murphy 1320 Spaulding Road Elgin, IL 60120 Elgin, IL 60120 Charles J. Murphy 1320 Spaulding Road Elgin, IL 60120	Owner		
1320 Spaulding Road 1320 Spaulding Road Elgin, IL 60120 Elgin, IL 60120	1320 Spaulding Road 1320 Spaulding Road Elgin, IL 60120 Elgin, IL 60120	Midwest Compost LLC		Midwest Compost LLC
1320 Spaulding Road 1320 Spaulding Road Elgin, IL 60120 Elgin, IL 60120	1320 Spaulding Road 1320 Spaulding Road Elgin, IL 60120 Elgin, IL 60120			
Elgin, IL 60120 Elgin, IL 60120	Elgin, IL 60120 Elgin, IL 60120	320 Spaulding Road		
	☎ 847-931-2900 ☎ 847-931-2900	Elgin, IL 60120		Elgin, IL 60120
☎ 847-931-2900 ☎ 847-931-2900		₹ 847-931-2900		2 847-931-2900

D & D Loop Transfer-Laflin* (Active)

County	Cook
Municipality	Chicago
Location	2251 S. Laflin St.
Location 2	312-225-6774
Hours of operation	24 hours per day
Waste accepted	Municipal, C & D debris
Tipping fee	\$65/ton
Owner	Allied Waste North America Inc.**
Operator	Allied Waste Transportation Inc.**

*AKA Loop Transfer - Laflin

Facility Facts

Identification number	0316310014
Opened, year	1989
Facility acreage	5.6

Waste Received: 2002, 2003, 2004

	Tons per year	Tons per day (average)
2002	396,000	1,500
2003	386,791	1,517
2004	305,547	1,189

Inspections

Illinois EPA, Des Plaines Regional Office & Chicago Facility inspected by Department of Environment

Contacts

Allied Waste North America Inc.** Allied Waste Transportation Inc.** James Lanenga James Lanenga 2400 S. Loomis St. 2400 S. Loomis St. Chicago, IL 60608 Chicago, IL 60608 **2** 312-492-0014 **2** 312-492-0014

^{**}A subsidiary of Allied Waste Industries Inc., 15880 N. Greenway-Hayden Loop, Suite 100, Scottsdale, AZ 85260, 480-627-2700. Regional Office: 13832 S. Kostner, Crestwood, IL 60445, 708-824-3060.

Des Plaines Transfer Station (Inactive)

County	Cook
Municipality	Des Plaines
Location	1111 Joseph J. Schwab Rd.
Location 2	847-391-5300
Hours of operation	MonFri.: 7 a.m 6 p.m.
Waste accepted	Leaves, woodchips, clean C & D debris*
Tipping fee	N/A
Owner	City of Des Plaines, City Hall
Operator	City of Des Plaines, Public Works
13.5 1	

*Maximum amounts: 2,000 cu. yds. concrete & clean asphalt; 6,000 cu. yds. dirt/sand; 10,000 cu. yds. leaves.

Facility Facts

Identification number	0310630073
Opened, year	1994
Facility acreage	2.8

Application for expansion approved 3-22-05.

Waste Received: 2002, 2003, 2004

	Tons per year	Tons per day (average)
2002	3,461	0
2003	0	0
2004	0	0

Inspections

Facility inspected by Illinois EPA, Des Plaines Regional Office

Contacts

Owner Operator

City of Des Plaines, City HallCity of Des Plaines, Public WorksDavid NiemeyerChristine W. Bajor1420 Miner St.1111 Joseph Schwab RoadDes Plaines, IL 60016Des Plaines, IL 60016☎ 847-391-5300☎ 847-391-5464

Disposal Management Systems Inc. (Active) County Cook DesPlaines Municipality Location 103 Sell Road Location **2** 847-375-9626 Hours of operation Sun.-Sat.: 7 a.m. - 7 p.m. Waste accepted C & D debris, pallets, cardboard Tipping fee N/A Disposal Management Systems Inc. Owner Operator Disposal Management Systems Inc. **Facility Facts** 0310635488 **Identification number** Opened, year 2003* Facility acreage < 1

*Open 5-5-03

Waste Received: 2002, 2003, 2004

	Tons per year	Tons per day (average)
2002	0	0
2003 2004	0	0
2004	0	0

Tons per year and average tons per day are unknown.

Inspections

Facility inspected by Illinois EPA & Des Plaines Regional Office

Contacts

OwnerOperatorDisposal Management Systems Inc.Disposal Management Systems Inc.Joe AndersonJoe Anderson

Joe Anderson
420 Cutters Mill Ln.
Schaumburg, IL 60194
\$\mathbb{R}\$ 847-884-7676

Schaumburg, IL 60194
\$\mathbb{R}\$ 847-884-7676

DK (LSW) Transfer Station	(Active)
---------	--------------------	----------

County	Lake
Municipality	Lake Bluff
Location	30088 N. Skokie Hwy.
Location 2	847-689-0266
Hours of operation	MonFri.: 7:45 a.m 4 p.m.; Sat.: 7:45 a.m 1 p.m.
Waste accepted	Landscape waste only*
Tipping fee	\$16/cu. yd.
Owner	Scott Byron & Co.
Operator	DK Organics LLC**
11.000	

^{*}Amount accepted not to exceed 1,200 cu yds per day.

Facility Facts

Identification number	0970750009
Opened, year	2002*
Facility acreage	1.51
MD 10 10 100	

^{*}Permitted to operate 10-1-02.

Waste Received: 2002, 2003, 2004

	Tons per year	Tons per day (average)
2002	0	0
2003	11,189	0
2004	9,459	0

Inspections

Facility inspected by Illinois EPA, Des Plaines Regional Office & Lake County Health Department

Contacts

Owner Operator

Scott Byron & Co.
Scott Byron
30088 N. Skokie Highway
Lake Bluff, IL 60044
\$\mathref{8}\$ 847-689-0266

**New operator as of 8-18-03.

DK Organics LLC**

David Gorter

725 N. Skokie Highway Lake Bluff, IL 60044 ☎ 847-234-5499

DuKane Transfer Facility (Active)

County	DuPage
Municipality	West Chicago
Location	East of Powis Road, South of North Ave.
Location 2	630-587-5672
Hours of operation	MonFri.: 5 a.m 5 p.m.
Waste accepted	Municipal
Tipping fee	N/A
Owner	Groot Industries Inc.
Operator	Crown Recycling & Waste Services Inc.

Facility Facts

Identification number	0430905819
Opened, year	1999
Facility acreage	6.3
Permit to increase throughput to 3,000 tons per day approved on 3-7-02.	

000 tons per day approved on 3-7-02.

Waste Received: 2002, 2003, 2004

	Tons per year	Tons per day (average)
2002	0	0
2003	518,053	1,733
2004	0	0

Tons per year and average tons per day are unknown.

Inspections

Facility inspected byIllinois EPA, Des Plaines Regional Office & DuPage County
Dept. of Economic Development and Planning

Contacts

Owner Operator

Groot Industries Inc.

Neil Andersen

2500 Landmeier Road
Elk Grove Village, IL 60007

Crown Recycling & Waste Services Inc.

Neil Andersen

2500 Landmeier Road
Elk Grove Village, IL 60007

2 847-734-6400 **2** 847-734-6400

	County	DuPage
	Municipality	West Chicago
	Location	1195 W. Washington St.
	Location T	630-876-8900
	Hours of operation	MonFri.: 7 a.m 4 p.m.
	Waste accepted	Landscape waste only
	Tipping fee	N/A
	Owner	Midwest Compost LLC
	Operator	Midwest Compost LLC
	T2 '1	24 E. 4
	Facil	ity Facts
	Identification number	0430905794
	Opened, year	1996
	Facility acreage	1
	Waste Received	1: 2002, 2003, 2004
	Tons per year	Tons per day (average)
002	0	0
003	0	0
004	0	0
ons per year and	average tons per day are unknown.	
	Insp	oections
	Facility inspected by	Illinois EPA, Des Plaines Regional Office & DuPage County Dept. of Economic Development and Planning

Contacts		
Owner	Operator	
Midwest Compost LLC	Midwest Compost LLC	
Charles J. Murphy	Charles Murphy	
1195 W. Washington St.	1195 W. Washington St.	
West Chicago, IL 60185	West Chicago, IL 60185	
2 630-876-8900	☎ 630-876-8900	

County	Will
Municipality	Bolingbrook
Location	449 Murphy Road
Location 2	630-898-3333
Hours of operation	MonSat.: 7:30 a.m 4:30 p.m.
Waste accepted	Landscape waste only
Tipping fee	N/A
Owner	Joan Tameling
Operator	E.C. Rizzi & Assoc. Inc.
Facili	ity Facts
Identification number	1974155082
Opened, year	1997
Facility acreage	3.3
Waste Received	: 2002, 2003, 2004
Tons per year	Tons per day (average)

	Tons per year	Tons per day (average)
2002	0	0
2003	0	0
2004	0	0
Т		

Tons per year and average tons per day are unknown.

Owner

Inspections

Facility inspected byIllinois EPA, Des Plaines Regional Office & Will County Land Use Department, Waste Services Division

Contacts Operator

 Joan Tameling
 E.C. Rizzi & Assoc. Inc.

 7500 S. Madison St.
 31 W. 310 Schoger Dr.

 Willowbrook, IL 60521
 Naperville, IL 60564

 ☎ 630-323-7171
 ☎ 630-898-3333

Glencoe Water Tower Site & Material Storage Facility (Active)

County	Cook
Municipality	Glencoe
Location	1900 Frontage Rd.
Location 847-835-4111	
Hours of operation	MonSat.: 6 a.m - 6 p.m. (seasonal)
Waste accepted	Landscape waste only
Tipping fee	N/A
Owner	Village of Glencoe, Public Works Dept.
Operator Village of Glencoe, Public Works Dept.	

Facility Facts

Identification number	0310995024
Opened, year	2002*
Facility acreage	2.5
177 1 1	

*Permitted to operate on 9-26-02.

Waste Received: 2002, 2003, 2004

	Tons per year	Tons per day (average)
2002	1,606	0
2003	1,909	0
2004	1,912	0

Inspections

Facility inspected by Illinois EPA, Des Plaines Regional Office

Contacts

Owner Operator

Village of Glencoe, Public Works Dept.VDavid C. MauD675 Village Court66Glencoe, IL 60022G☎ 847-835-4111☎

Village of Glencoe, Public Works Dept. David C. Mau 675 Village Court Glencoe, IL 60022-1369 ☎ 847-835-4111

Great Lakes Disposal Services Transfer Station* (Active)

County	Cook
Municipality	Blue Island
Location	13546 S. Western Ave.
Location 2	708-388-9999
Hours of operation	MonSat.: 6 a.m 6 p.m.
Waste accepted	Municipal, recyclables
Tipping fee	N/A
Owner	Great Lakes Disposal Inc.**
Operator	Great Lakes Disposal Inc.**

*Permitted as a transfer station but used as a recycling center named Metro Recycling.

Facility Facts

Identification number	0310240023
Opened, year	1991
Facility acreage	N/A

Waste Received: 2002, 2003, 2004

	Tons per year	Tons per day (average)
2002	0	0
2003 2004	0	0
2004	0	0

Tons per year and average tons per day are unknown.

Inspections

Facility inspected by Illinois EPA, Des Plaines Regional Office

Contacts

Owner	Operator

Great Lakes Disposal Inc.**

Paul Beashold

13832 S. Kostner Ave.

Crestwood, IL 60445

708-824-1895

Great Lakes Disposal Inc.**

Paul Beashold

13832 S. Kostner Ave.

Crestwood, IL 60445

708-824-1895

^{**}A subsidiary of Allied Waste Industries Inc., 15880 N. Greenway-Hayden Loop, Suite 100, Scottsdale, AZ 85260, 480-627-2700. Regional Office: 13832 S. Kostner, Crestwood, IL 60445, 708-824-3060.

Greenwood Development (Active) County Cook Maywood Municipality 1301 Greenwood Ave. Location Location **2** 708-344-5000 Hours of operation Mon.-Sat: 6 a.m. - 6 p.m. Landscape waste only* Waste accepted Tipping fee N/A Greenwood Development LLC Owner Operator Greenwood Development LLC *Not to exceed 3,000 tons per year. **Facility Facts** 0311835117 **Identification number** Opened, year 2003* Facility acreage < 1 *Open 5-6-03 Waste Received: 2002, 2003, 2004 Tons per year Tons per day (average) 2002 0 2003 0 0 2004 0 Tons per year and average tons per day are unknown. **Inspections** Illinois EPA, Des Plaines Regional Office Facility inspected by

Contacts		
Owner	Operator	
Greenwood Development LLC	Greenwood Development LLC	
Dale Brooks	Dale Brooks	
1201 Greenwood Ave.	1201 Greenwood Ave.	
Maywood, IL 60153	Maywood, IL 60153	
708-344-5000	2 708-344-5000	

Groen Waste Services/Crestwood Transfer Station (Active)

Cook
Crestwood
4330 W. 137th Place
708-389-6389
MonFri.: 5 a.m 10 p.m.; Sat.: 5 a.m 3 p.m.
Municipal, landscape waste, recyclables
\$14.66/cu. yd. (\$30 min.)
Allied Waste Transportation Inc.**
Groen Waste Services

Facility Facts

Identification number	0310600001
Opened, year	1981
Facility acreage	3.04
racinty acreage	3.04

Waste Received: 2002, 2003, 2004

	Tons per year	Tons per day (average)
2002	343,774	1,307
2003	342,196	1,351
2004	334,452	1,317

Inspections

Facility inspected by Illinois EPA, Des Plaines Regional Office

Contacts

Owner	Operator
Allied Waste Transportation Inc.**	Groen Waste Services
Ed Kalebich	John Larsen
13701 S. Kostner Ave.	13701 S. Kostner Ave.
Crestwood, IL 60445	Crestwood, IL 60445
7 708-385-8252	2 708-385-8252

^{**}A subsidiary of Allied Waste Industries Inc., 15880 N. Greenway-Hayden Loop, Suite 100, Scottsdale, AZ 85260, 480-627-2700. Regional Office: 13832 S. Kostner, Crestwood, IL 60445, 708-824-3060.

County	Cook
Municipality	Chicago
Location	6747 N. Elmhurst Road
Location 2	773-242-1977
Hours of operation	Mon.: 12:00 a.m Sun: 12:00 a.m.
Waste accepted	Municipal, C & D debris
Tipping fee	N/A
Owner	Groot Industries Inc.
Operator	Groot Industries Inc.

Facility Facts

Identification number	0316760001
Opened, year	1983
Facility acreage	6

Waste Received: 2002, 2003, 2004

	Tons per year	Tons per day (average)
2002	484,217	1,862
2003	502,161	1,931
2004	563,985	2,169

Inspections

Illinois EPA, Des Plaines Regional Office & Chicago Facility inspected by Department of Environment

Contacts

Owner Operator

Groot Industries Inc. Groot Industries Inc. Bob Cordell Bob Cordell 2500 Landmeier Road 2500 Landmeier Road Elk Grove Village, IL 60007 Elk Grove Village, IL 60007

2 847-734-6400 **2** 847-734-6400

	County	Cook
	Municipality	McCook
	Location	8475 W. 53rd St.
	Location 2	708-485-0900
	Hours of operation	MonSat.: 24 hours/day (with 1 hour for cleanup)
	Waste accepted Tipping fee	Municipal, landscape waste, recyclables N/A
	Owner	Groot Industries Inc.
	Operator	Groot Industries Inc.
	0 0 0 0 0 0 0 0 0 0 0 0 0 0 0 0 0 0 0 0	Stoot measures me
	Facili	ity Facts
	Identification number	0311740016
	Opened, year	1988
	Facility acreage	4.9
	Waste Received	1: 2002, 2003, 2004
Ton	ns per year	Tons per day (average)
2002	0	0
	5,411	752
004	0	0
	Insp	pections
	Facility inspected by	Illinois EPA, Des Plaines Regional Office
	Со	ontacts
`		Operator
Owner		
Owner Groot Industries Inc.		Groot Industries Inc.
Groot Industries Inc.		Neil Andersen
Groot Industries Inc. Jeil Andersen 500 Landmeier Road		Neil Andersen 2500 Landmeier Road
root Industries Inc. eil Andersen 500 Landmeier Road lk Grove Village, IL 60007		Neil Andersen 2500 Landmeier Road Elk Grove Village, IL 60007
Groot Industries Inc. Weil Andersen 500 Landmeier Road Elk Grove Village, IL 60007	,	Neil Andersen 2500 Landmeier Road
	,	Neil Andersen 2500 Landmeier Road Elk Grove Village, IL 60007
Groot Industries Inc. Neil Andersen 2500 Landmeier Road Elk Grove Village, IL 60007	r	Neil Andersen 2500 Landmeier Road Elk Grove Village, IL 60007
Groot Industries Inc. Neil Andersen 2500 Landmeier Road Elk Grove Village, IL 60007	,	Neil Andersen 2500 Landmeier Road Elk Grove Village, IL 60007
Groot Industries Inc. Neil Andersen 2500 Landmeier Road Elk Grove Village, IL 60007	,	Neil Andersen 2500 Landmeier Road Elk Grove Village, IL 60007
Groot Industries Inc. Weil Andersen 1500 Landmeier Road Elk Grove Village, IL 60007	ı	Neil Andersen 2500 Landmeier Road Elk Grove Village, IL 60007
Groot Industries Inc. Jeil Andersen 500 Landmeier Road Elk Grove Village, IL 60007	,	Neil Andersen 2500 Landmeier Road Elk Grove Village, IL 60007
Groot Industries Inc. Weil Andersen 1500 Landmeier Road Elk Grove Village, IL 60007	,	Neil Andersen 2500 Landmeier Road Elk Grove Village, IL 60007
Groot Industries Inc. Weil Andersen 500 Landmeier Road Ulk Grove Village, IL 60007	,	Neil Andersen 2500 Landmeier Road Elk Grove Village, IL 60007
Groot Industries Inc. Weil Andersen 1500 Landmeier Road Elk Grove Village, IL 60007	,	Neil Andersen 2500 Landmeier Road Elk Grove Village, IL 60007
Groot Industries Inc. Weil Andersen 1500 Landmeier Road Elk Grove Village, IL 60007		Neil Andersen 2500 Landmeier Road Elk Grove Village, IL 60007
Groot Industries Inc. Neil Andersen 2500 Landmeier Road Elk Grove Village, IL 60007		Neil Andersen 2500 Landmeier Road Elk Grove Village, IL 60007
Groot Industries Inc. Weil Andersen 1500 Landmeier Road Elk Grove Village, IL 60007		Neil Andersen 2500 Landmeier Road Elk Grove Village, IL 60007

Harvey Transfer Station (Active)		
County	Cook	
Municipality	Harvey	
Location	298 E. 152nd St.	
Location 2	708-331-6066	
Hours of operation	MonFri.: 6 a.m 9 p.m.; Sat.: 6 a.m - 4 p.m.	
Waste accepted	C & D debris & landscape waste	
Tipping fee	N/A	
Owner	J & L Enterprises	
Operator	Contractors Recycling Service	

Facility Facts

Identification number	0311110039
Opened, year	2002*
Facility acreage	1/2

*Permitted to operate 3-26-02.

Waste Received: 2002, 2003, 2004

	Tons per year	Tons per day (average)
2002	0	0
2003	12,500	50
2004	14,000	60

Inspections

Facility inspected by Illinois EPA, Des Plaines Regional Office

Contacts

Owner	Operator

J & L EnterprisesContractors Recycling ServiceLouis MeneghinDon Stienstra298 E. 152nd St.; P. O. Box 2308P.O. Box 1426

Harvey, IL 60426 South Holland, IL 60473

☎ N/A **☎** 708-331-6066

County	Lake
Municipality	Highland Park
Location	1150 Half Day Road
Location 2	847-432-0807
Hours of operation	MonFri.: 7 a.m 5 p.m.
Waste accepted	Landscape waste only*
Tipping fee	N/A
Owner	City of Highland Park, Public Services Center
Operator	City of Highland Park, Public Services Center
*G ' 1 II' 11 1D 1	

*Services only Highland Park.

Facility Facts

Identification number	0970500007
Opened, year	2001
Facility acreage	5
Facility acreage	5

Waste Received: 2002, 2003, 2004

	Tons per year	Tons per day (average)
2002	0	0
2003	50	1
2004	50	1

Inspections

Facility inspected by Illinois EPA, Des Plaines Regional Office & Lake County Health Department

Contacts

Owner	Operato

City of Highland Park, Public Services Center Bob McCraren, Facilities Manager 1150 Half Day Road Highland Park, IL 60035

2 847-432-0807

City of Highland Park, Public Services Center

Bob McCraren, Facilities Manager

1150 Half Day Road Highland Park, IL 60035

2 847-432-0807

Homewood Scavenger Service Transfer Station (Active)			
County	Cook		
Municipality	East Hazel Crest		
Location	17415 S. Ashland Ave.		
Location 2	708-798-1004		
Hours of operation	MonFri.: 5 a.m 4 p.m.		
Waste accepted	Municipal		
Tipping fee	N/A		
Owner	Star Investments LLC		
Operator	Homewood Scavenger Service Inc.		
Facili	Facility Facts		
Identification number	0310750002		
Opened, year	1983		
Facility acreage	1		
Waste Received:	2002, 2003, 2004		

	Tons per year	Tons per day (average)
2002	0	0
2003	0	0
2004	0	0

Tons per year and average tons per day are unknown.

Inspections

Facility inspected by Illinois EPA, Des Plaines Regional Office

Contacts Operator

Star Investments LLC
Tom Agema
17415 S. Ashland Ave.
East Hazel Crest, IL 60429
708-798-1004

Owner

Homewood Scavenger Service Inc. Tom Agema

17415 S. Ashland Ave. East Hazel Crest, IL 60429 ☎ 708-798-1004

Hooker Street Transfer Station* (Active)

-	
County	Cook
Municipality	Chicago
Location	1500 N. Hooker St.
Location 2	312-994-6031
Hours of operation	MonSun.: 24 hours daily
Waste accepted	Municipal
Tipping fee	N/A
Owner	Waste Management of Illinois Inc.
Operator	Waste Management of Illinois Inc.**
15 1 1 1 1 1 1 1 1 1 1 1 1 1 1 1 1 1 1	2 5 1

*Formerly known as Waste Management-Metro/Chicago Transfer Station

Facility Facts

Identification number	0316000052
Opened, year	1981
Facility acreage	7.95

Waste Received: 2002, 2003, 2004

	Tons per year	Tons per day (average)
2002	0	0
2003	0	0
2004	356,930	1,151

Inspections

Facility inspected by Illinois EPA, Des Plaines Regional Office & Chicago Department of Environment

Contacts

Waste Management of Illinois Inc. Waste Management of Illinois Inc.**

 Dean Van der Baan
 Henry Parker

 1411 Opus Place, Suite 400
 1500 N. Hooker St.

 Downers Grove, IL 60515
 Chicago, IL 60622

 ☎ 630-724-8400
 ☎ 312-915-4780

**A subsidiary of Waste Management of IL & Waste Management Inc. Midwest, 1001 Fannin, Suite 4000, Houston, TX 77002, 713-512-6200. Regional Office: Waste Management of Illinois Inc., 1411 Opus Place, Suite 400, Downers Grove, IL 60515, 630-724-8400.

JKS Ventures Inc. (Active)

County	Cook
Municipality	Melrose Park
Location	3800 W. Lake Avenue - A
Location 2	708-338-3408
Hours of operation	MonSat.: 6 a.m. to 6 p.m.
Waste accepted	Landscape waste only*
Tipping fee	N/A
Owner	LaSalle National Trust, North America**
Operator	JKS Ventures Inc.***

^{*}Landscape waste may be stored for a maximum of three days or 300 tons, whichever occurs first, before transfer.

Facility Facts

Identification number	0311860039
Opened, year	1994
Facility acreage	<1
1 / 5	<1

Waste Received: 2002, 2003, 2004

	Tons per year	Tons per day (average)
2002	0	0
2003	0	0
2004	0	0

Tons per year and average tons per day are unknown.

Inspections

Facility inspected by Illinois EPA, Des Plaines Regional Office

Contacts

Owner Operator

LaSalle National Trust, North America**
Nancy A. Stack
135 S. LaSalle St., Suite 1840
Chicago, IL 60603

2 312-904-2000

JKS Ventures Inc.***
Josephine DiFronzo

8601 W. Bryn Mawr, Suite 116

Chicago, IL 60631 **2** 773-714-9330

^{**}Trust #117478.

^{***}New operator address, phone, and contact person as of 5-27-03.

	County	Cook
	Municipality	Cicero
	Location	1800 S. Laramie Ave.
	Location 2	708-652-0025
	Hours of operation	MonSat.: 5 a.m 6 p.m.
	Waste accepted Tipping fee	Municipal, recyclables, C & D debris \$50/ton
	Owner	Frank F. Kucera Co.
	Operator	Frank F. Kucera Co.
	Facili	ity Facts
	Identification number	0310510004
	Opened, year	1984
	Facility acreage	2.35
	Waste Received	: 2002, 2003, 2004
	Tons per year	Tons per day (average)
2002	0	0
2003	0	0
2004	0	0
Tons per year and average	e tons per day are unknown.	
	Insp	ections
	Facility inspected by	Illinois EPA, Des Plaines Regional Office
	Со	ntacts
Owner		Operator
Frank F. Kucera Co.		Frank F. Kucera Co.
Dan Aichinger		Dan Aichinger
1800 S. Laramie Ave.		1800 S. Laramie Ave.
Cicero, IL 60850		Cicero, IL 60850
2 708-652-0025		2 708-652-0025

Lake Forest Transfer Facility (Active)

County	Lake
Municipality	Lake Forest
Location	1381 W. Kennedy Road-B
Location 2	847-234-5499
Hours of operation	Daily: 7 a.m 7 p.m.
Waste accepted	Landscape waste for Lake Forest only*
Tipping fee	Free to residents
Owner	City of Lake Forest
Operator	DK Organics LLC**

*Active mainly on weekends. Under contract with city, for city residents only.

Facility Facts

Identification number	0970805082
Opened, year	1998
Facility acreage	<1
Facility acreage	<1

Waste Received: 2002, 2003, 2004

	Tons per year	Tons per day (average)
2002	0	0
2003	0	0
2004	0	0

Under contract, seldom used

Inspections

Facility inspected by Illinois EPA, Des Plaines Regional Office & Lake County Health Department

Contacts

Owner Operator

City of Lake Forest Elizabeth Marquez 220 E. Deer Path Lake Forest, IL 60045

2 847-615-4218

DK Organics LLC**
David Gorter

725 N. Skokie Highway Lake Bluff, IL 60044 **2** 847-234-5499

^{**}New operator as of 8-18-03.

Land & Lakes/Willow Ranch (LSW) Transfer Station (Active)

County	Will
Municipality	Romeoville
Location	1371 N. Joliet Road*
Location 2	708-720-5100
Hours of operation	MonFri.: 5 a.m 5 p.m.; Sat.: 5 a.m 3:30 p.m.
Waste accepted	Landscape waste only
Tipping fee	N/A
Owner	LaSalle Bank National Association
Operator	Land and Lakes Yard Waste Reclamation Inc.

*See pg. R2-87 for site at same location. Maximum volume shall not exceed 3,000 cu. yds. per day.

Facility Facts

Identification	n number	1978030003
Ope	ned, year	2003*
Facility	y acreage	<1
*0 5.22.02		

*Open 5-22-03.

Waste Received: 2002, 2003, 2004

	Tons per year	Tons per day (average)
2002	0	0
2003	0	0
2004	0	0

Tons per year and average tons per day are unknown.

Inspections

Facility inspected byIllinois EPA, Des Plaines Regional Office & Will County Land Use Department, Waste Services Division

Contacts

Owner Operator

LaSalle Bank National Association
Dorothy Denning
2355 S. Arlington Heights Road
Arlington Heights, IL 60005
8847-545-5480

Land and Lakes Yard Waste Reclamation Inc. James J. Cowhey, Jr. 123 N. Northwest Highway, P.O. Box 778 Park Ridge, IL 60068-0778 8847-825-5000

Land and Lanes/ Wheeling LS W Transier (190	Wheeling LSW Transfer (New)
---	-----------------------------

County	Lake
Municipality	Deerfield
Location	21488 N Milwaukee Ave.
Location 2	847-520-1857
Hours of operation	MonSat.: 5:30 a.m 5:30 p.m.
Waste accepted	landscape waste only
Tipping fee	N/A
Owner	Prairie Recreational Development Inc.
Operator	Land and Lakes Yard Waste Reclamation Inc.

Facility Facts

	Identification number	0978120004
	Opened, year	2004*
	Facility acreage	<1
*0 5 20 04		

*Open 5-20-04

Waste Received: 2002, 2003, 2004

	Tons per year	Tons per day (average)
2002	0	0
2003	0	0
2004	0	0

Tons per year and average tons per day are unknown.

Inspections

Facility inspected by Illinois EPA, Des Plaines Regional Office & Lake County Health Department

Contacts

Owner Operator

Prairie Recreational Development Inc. James J. Cowhey, Jr. 123 N. Northwest Highway, P.O. Box 778 Park Ridge, IL 60068-0778

9 047 025 5000

2 847-825-5000

Land and Lakes Yard Waste Reclamation Inc. James J. Cowhey, Jr. 123 N. Northwest Highway, P.O. Box 778

Park Ridge, IL 60068-0778

2 847-825-5000

Land Restoration Products Transfer Station* (Closed)

County	Lake
Municipality	Lake Bluff
Location	30120 N. Skokie Highway
Location 2	847-234-5499
Hours of operation	N/A
Waste accepted	Landscape waste only
Tipping fee	N/A
Owner	MBL Development
Operator	DK Recycling Systems Inc.**
*CI 1117 02 C .:C . CCI 1 .1 .1	

*Closed 1-15-03. Certificate of Closure has not been issued.

Facility Facts

Identification number	0970750013
Opened, year	1995
Facility acreage	1.55

Waste Received: 2002, 2003, 2004

	Tons per year	Tons per day (average)
2002	195	0
2003 2004	0	0
2004	0	0

Inspections

Illinois EPA, Des Plaines Regional Office & Lake County Facility inspected by Health Department

Contacts

Owner Operator

MBL Development Robert Lenzini 1950 Beverly Highland Park, IL 60035

2 847-634-9561

DK Recycling Systems Inc.**

Thomas Scheidt P.O. Box 412

Lake Bluff, IL 60044 **2** 847-234-5499

**Company no longer exists.

Liberty Waste/McCook Transfer Station (Active)		
County	Cook	
Municipality	McCook	
Location	5100 S. Lawndale Ave.	
Location 2	N/A	
Hours of operation	MonFri.: 6 a.m 6 p.m.; Sat.: 6 a.m noon	
Waste accepted	Municipal, landscape, used tires, recyclables, C & D debris	
Tipping fee	\$55/ton	
Owner	Liberty Waste Services of Illinois LLC**	
Operator	Liberty Waste Services of McCook LLC**	

Facility Facts	
Identification number	0311745027
Opened, year	1997
Facility acreage	11.7

Waste Received: 2002, 2003, 2004		_	
Tons per year		Tons per day (average)	
2002	0	0	_
2003	150 500	590	

2004 158,118 615

Inspections

Illinois EPA, Des Plaines Regional Office Facility inspected by

Contacts Owner Operator

Liberty Waste Services of Illinois LLC** Liberty Waste Services of McCook LLC** James Lanenga James Lanenga 2400 S. Loomis St. 2400 S. Loomis St. Chicago, IL 60608 Chicago, IL 60608 **2** 312-492-0014 **2** 312-492-0014

^{**}A subsidiary of Allied Waste Industries Inc., 15880 N. Greenway-Hayden Loop, Suite 100, Scottsdale, AZ 85260, 480-627-2700. Regional Office: 13832 S. Kostner, Crestwood, IL 60445, 708-824-3060.

Loop Transfer - 64th Street (Active)	
County	Cook
Municipality	Chicago
Location	16 W. 64th St.
Location 2	773-994-6031
Hours of operation	MonSun.: 24 hours per day
Waste accepted	Municipal*
Tipping fee	\$65/ton
Owner	Allied Waste North America Inc.**
Operator	Loop Transfer Inc.
*Not to exceed 1,200 cu. yds./day or 100 garbage trucks.	•
Facility Facts	
Identification number	0216690002

Identification number	0316680003
Opened, year	1986
Facility acreage	5.9
racinty acreage	3.9

Waste Received: 2002, 2003, 2004

	Tons per year	Tons per day (average)
2002	264,000	1,000
2003	180,847	709
2004	163,374	636

Inspections

Facility inspected by Illinois EPA, Des Plaines Regional Office & Chicago Department of Environment

Contacts

Owner	Operator	
Allied Waste North America Inc.**	Loop Transfer Inc.	
James Lanenga	James Lanenga	
2400 S. Loomis St.	2400 S. Loomis St.	
Chicago, IL 60608	Chicago, IL 60608	
3 12-492-0014	3 12-492-0014	

^{**}A subsidiary of Allied Waste Industries Inc., 15880 N. Greenway-Hayden Loop, Suite 100, Scottsdale, AZ 85260, 480-627-2700. Regional Office: 13832 S. Kostner, Crestwood, IL 60445, 708-824-3060.

Medill Material Recovery & Recycling Facility (Active)

County	Cook
Municipality	Chicago
Location	1633 W. Medill Ave.
Location T	773-843-3341
Hours of operation	MonSat.: 24 hours
Waste accepted	Municipal, recyclables*
Tipping fee	N/A
Owner	Chicago Department of Streets & Sanitation
Operator	Allied Waste Transportation Inc.**

*Blue Bag recycling participant only. Overnight storage is allowed experimentally on 1-31-03. New operator as of 5-22-03.

Facility Facts

Identification number	0316075074
Opened, year	1995
Facility acreage	5.4

Waste Received: 2002, 2003, 2004

	Tons per year	Tons per day (average)
2002	232,130	893
2003	199,100	781
2004	204,339	795

Inspections

Facility inspected by Illinois EPA, Des Plaines Regional Office & Chicago Department of Environment

Contacts

Owner Operator

Chicago Department of Streets & Sanitation

Michael J. Picardi

Robert Kalebich

121 N. LaSalle St., Room 704

Chicago, IL 60602

3757 W. 34th St.

Chicago, IL 60623

372-744-4611

773-927-6773

^{**}A subsidiary of Allied Waste Industries Inc., 15880 N. Greenway-Hayden Loop, Suite 100, Scottsdale, AZ 85260, 480-627-2700. Regional Office: 13832 S. Kostner, Crestwood, IL 60445, 708-824-3060.

Meyer Material Co. (MDC Landscape Waste Transfer Station) (New) McHenry County Municipality McHenry Location 1819 N. Dot St. Location **2** 815-385-4920 Hours of operation Mon.-Fri.: 7 a.m. - 5 p.m. Waste accepted Landscape waste Tipping fee N/A Meyer Material Co. Owner Operator Marengo Disposal Company This two-acre site is leased and operated within the fooprint of the quarry's property by Marengo Disposal Company (MDC). **Facility Facts** 1110600004 **Identification number** Opened, year 2004* Facility acreage *Open 7-29-04 Waste Received: 2002, 2003, 2004 Tons per year Tons per day (average) 2002 0 2003 0 0 2004 1,200 0 Tons per day is seasonal **Inspections** Illinois EPA, Des Plaines Regional Office & McHenry County Facility inspected by Health Department

Contacts		
Owner	Operator	
Meyer Material Co.	Marengo Disposal Company	
Alan Miller	Greg York	
1819 Dot St.	1050 Greenlee St.	
McHenry, IL 60050	Marengo, IL 60152	
	2 815-568-7274	
	C ,	

Midtown Transfer (Active)	
County	Cook
Municipality	Chicago
Location	1220 W. Carroll Ave.
Location 2	312-492-0014
Hours of operation	MonFri.: 5 a.m 7 p.m.
Waste accepted	Municipal
Tipping fee	\$65/ton
Owner	BFI Waste Systems of North America Inc.**
Operator	BFI Waste Systems of North America Inc.**

Facility Facts		
Identification number 0316280008		
Opened, year	1982	
Facility acreage	1.09	

Waste Received: 2002, 2003, 2004		
	Tons per year	Tons per day (average)
2002	237,600	900
2003	180,979	710
2004	223.413	869

Inspections

Facility inspected by Illinois EPA, Des Plaines Regional Office & Chicago Department of Environment

Contacts

Owner	Operator
BFI Waste Systems of North America Inc.**	BFI Waste Systems of North America Inc.**
James Lanenga	James Lanenga
1220 W. Carroll Ave.	1220 W. Carroll Ave.
Chicago, IL 60607	Chicago, IL 60607
3 12-492-0014	3 12-492-0014

^{**}A subsidiary of Allied Waste Industries Inc., 15880 N. Greenway-Hayden Loop, Suite 100, Scottsdale, AZ 85260, 480-627-2700. Regional Office: 13832 S. Kostner, Crestwood, IL 60445, 708-824-3060.

Montgomery Landscape Waste Collection Site (Active)

County	Kane
Municipality	Montgomery
Location	891 Knell Road
Location 2	630-896-9241
Hours of operation	MonFri.: 7 a.m 3 p.m.
Waste accepted	Leaves*
Tipping fee	N/A
Owner	Village of Montgomery, Public Works Dept.
Operator	Village of Montgomery, Public Works Dept.
M	

^{*}Leaves are collected in the Fall from the Village only.

Facility Facts

Identification number	0894690004
Opened, year	2000
Facility acreage	<1

Waste Received: 2002, 2003, 2004

Tons per year		Tons per day (average)	
2002	0	0	
2003	0	0	
2004	0	0	

Tons per year and average tons per day are unknown.

Inspections

Facility inspected by Illinois EPA, Des Plaines Regional Office

Contacts

Owner Operator

Village of Montgomery, Public Works Dept.Village of Montgomery, Public Works Dept.Mike PubentzMike Pubentz1300 S. Broadway1300 S. BroadwayMontgomery, IL 60538Montgomery, IL 60538☎ 630-896-1354☎ 630-896-1354

Mr K's Cordon	& Material Cente	or Transfor Sta	tion (Activo)
Mr. K S Garden	& Material Cent	er i ransier Sta	luon (Acuve)

County	Cook
Municipality	Park Ridge
Location	1440 W. Higgins Road
Location 2	847-692-2118
Hours of operation	MonFri.: 8 a.m 7 p.m.
Waste accepted	Landscape waste only
Tipping fee	N/A
Owner	Mr. K's Garden & Material Center
Operator	Mr. K's Garden & Material Center

Facility Facts

Identification number	0312460019
Opened, year	1996
Facility acreage	2.19

Waste Received: 2002, 2003, 2004

Tons per year		Tons per day (average)
2002	0	0
2003	0	0
2004	0	0

Tons per year and average tons per day are unknown.

Inspections

Facility inspected by Illinois EPA, Des Plaines Regional Office

Contacts

Owner	Operator

Mr. K's Garden & Material Center Mark Kowalski 1440 W. Higgins Road Park Ridge, IL 60068 ☎ 847-692-2118 Mr. K's Garden & Material Center Mark Kowalski 1440 W. Higgins Road Park Ridge, IL 60068 ☎ 847-692-2118

Northbrook Transfer Station (Active)

Cook
Northbrook
2750 Shermer Road
847-272-4145
MonFri.: 5 a.m 5 p.m.; Sat.: 5 a.m 2 p.m.
Municipal, recyclables
\$55/ton
Onyx Waste Services Midwest Inc.
Onyx Waste Services Midwest Inc.

Facility Facts

0312073004
1983
1

Waste Received: 2002, 2003, 2004

	Tons per year	Tons per day (average)
2002	117,000	450
2003	130,000	500
2004	140,000	550

Inspections

Facility inspected by Illinois EPA, Des Plaines Regional Office

Contacts

Owner	Operator
-------	----------

Onyx Waste Services Midwest Inc.Onyx Waste Services Midwest Inc.Raymond StrongRaymond Strong2750 Shermer Road2750 Shermer RoadNorthbrook, IL 60062-7709Northbrook, IL 60062-7709★ 847-272-4145★ 847-272-4145

^{**}An affiliate of Onyx Waste Services, 125 S. 84th St., Suite 200, Milwaukee, WI 53214, 414-479-7800 and a subsidiary of Onyx North America, 1605 Main St., Ste. 904, Sarasota, FL 34236, 941-953-9111 and Veolia Environnement, France.

Northwest Material Recovery & Recycling Facility (Active)

County	Cook
Municipality	Chicago
Location	750 N. Kilbourn Ave.
Location 2	773-473-6801
Hours of operation	Continuous from 5 a.m. Mon 5 p.m. Sat.
Waste accepted	Municipal, landscape waste, recyclables*
Tipping fee	N/A
Owner	Chicago Department of Streets & Sanitation
Operator	Allied Waste Transportation Inc.**
*DI D 1: 1 0 :1	2.17.02

*Blue Bag recycling participant only. Overnight storage of waste is permitted. New operator on 2-15-03.

Facility Facts

Identification number	0316265018
Opened, year	1995
Facility acreage	10.01

Waste Received: 2002, 2003, 2004

	Tons per year	Tons per day (average)
2002	373,136	1,435
2003	296,544	1,163
2004	334,250	1,301

Inspections

Facility inspected by Illinois EPA, Des Plaines Regional Office & Chicago Department of Environment

Contacts

Owner Operator

Chicago Department of Streets & Sanitation

Michael J. Picardi

121 N. LaSalle St., Room 704

Chicago, IL 60602

312-744-4611

Allied Waste Transportation Inc.**

Robert Kalebich

3757 W. 34th St.

Chicago, IL 60623

773-927-6773

^{**}A subsidiary of Allied Waste Industries Inc., 15880 N. Greenway-Hayden Loop, Suite 100, Scottsdale, AZ 85260, 480-627-2700. Regional Office: 13832 S. Kostner, Crestwood, IL 60445, 708-824-3060.

Oak Forest Public Works (Active)

County	Cook
Municipality	Oak Forest
Location	5400 159th St.
Location 2	708-687-4050
Hours of operation	SunSat.: 7 a.m 3 p.m.
Waste accepted	Landscape waste only
Tipping fee	N/A
Owner	City of Oak Forest, Dept. of Public Works
Operator	City of Oak Forest, Dept. of Public Works

Facility Facts

	Identification number	0312195064
	Opened, year	2003*
	Facility acreage	<1
*O 5 2 02		

*Open 5-2-03

Waste Received: 2002, 2003, 2004

	Tons per year	Tons per day (average)
2002	0	0
2003	0	0
2004	0	0

Inspections

Facility inspected by Illinois EPA, Des Plaines Regional Office & Chicago Department of Environment

Contacts

Owner Operator

City of Oak Forest, Dept. of Public Works
Kent Royster

15440 S. Central Ave.
Oak Forest, IL 60452

↑ 708-687-4050

City of Oak Forest, Dept. of Public Works
Kent Royster

15440 S. Central Ave.
Oak Forest, IL 60452

↑ 708-687-4050

Onyx Waste Services/Evanston Transfer (Active)

County	Cook
Municipality	Evanston
Location	1711 Church St.
Location 2	847-328-3427
Hours of operation	MonSat.: 6 a.m 6 p.m.
Waste accepted	Municipal*
Tipping fee	\$67/ton
Owner	Onyx Waste Services Inc.**
Operator	Onyx Waste Services Inc.**

*Only accepts waste hauled by their own company.

Facility Facts

Identification number	0310810003
Opened, year	1984
Facility acreage	1.69

Waste Received: 2002, 2003, 2004

	Tons per year	Tons per day (average)
2002	0	0
2003	5,000	750
2004	150,000	650

Inspections

Facility inspected by Illinois EPA, Des Plaines Regional Office

Contacts

Owner Operato

Onyx Waste Services Inc.**

Raymond Strong

2800 Shermer Road
Northbrook, IL 60062-7711

Onyx Waste Services Inc.**

Raymond Strong

2800 Shermer Road

Northbrook, IL 60062-7711

☎ 847-412-6100 **☎** 847-412-6100

^{**}An affiliate of Onyx Waste Services, 125 S. 84th St., Suite 200, Milwaukee, WI 53214, 414-479-7800 and a subsidiary of Onyx North America, 1605 Main St., Ste. 904, Sarasota, FL 34236, 941-953-9111 and Veolia Environnement, France.

Onyx Waste Services/Melrose Park Transfer (Active)

Cook
Melrose Park
4700 W. Lake St.
708-345-7735
24 hours per day
Municipal
N/A
Onyx Waste Services Inc.**
Onyx Waste Services Inc.**

Facility Facts

Identification number	0311865053
Opened, year	1998
Facility acreage	4

Waste Received: 2002, 2003, 2004

	Tons per year	Tons per day (average)
2002	500,900	1,926
2003	505,000	1,942
2004	0	0

Tons per year and average tons per day are unknown.

Inspections

Facility inspected by Illinois EPA, Des Plaines Regional Office

Contacts

Owner	Operator

Onyx Waste Services Inc.**Onyx Waste Services Inc.**Mike FenwickMike Fenwick4700 W. Lake St.4700 W. Lake St.Melrose Park, IL 60160Melrose Park, IL 60160☎ 708-345-7735☎ 708-345-7735

^{**}An affiliate of Onyx Waste Services, 125 S. 84th St., Suite 200, Milwaukee, WI 53214, 414-479-7800 and a subsidiary of Onyx North America, 1605 Main St., Ste. 904, Sarasota, FL 34236, 941-953-9111 and Veolia Environnement, France.

Planet Recovery Transfer Station* (Active)

Cook
Chicago
1750-1850 W. Carroll Ave.
312-226-0092
MonSun.: 24 hours
Municipal, recyclables
\$65/ton
Allied Waste of North America Inc.**
Allied Waste Transportation Inc.**

*Newly constructed transfer building opened for business on 11-13-02.

Facility Facts

Identification number	0316280012
Opened, year	1985
Facility acreage	1.7

Waste Received: 2002, 2003, 2004

	Tons per year	Tons per day (average)
2002	290,400	1,100
2003	456,081	1,789
2004	510,702	1,987

Inspections

Facility inspected by Illinois EPA, Des Plaines Regional Office & Chicago Department of Environment

Contacts

Owner Operator

Allied Waste of North America Inc.**

James Lanenga

2400 S. Loomis St.

Chicago, IL 60608

■ 312-492-0014

Allied Waste Transportation Inc.**

James Lanenga

2400 S. Loomis St.

Chicago, IL 60608

■ 312-492-0014

^{**}A subsidiary of Allied Waste Industries Inc., 15880 N. Greenway-Hayden Loop, Suite 100, Scottsdale, AZ 85260, 480-627-2700. Regional Office: 13832 S. Kostner, Crestwood, IL 60445, 708-824-3060.

Ravenswood Disposal Service Transfer Station (Active)		
County	Cook	
Municipality	Chicago	
Location	200 N. Talman Ave.	
Location T	773-638-7676	

Hours of operationMon.-Fri.: 6 a.m. - 11 p.m.; Sat.: 6 a.m. - 5 p.m.Waste acceptedC & D debrisTipping fee\$55/tonOwnerRavenswood Disposal Service Inc.OperatorRavenswood Disposal Service Inc.

Facility Facts

Identification number	0316270011
Opened, year	1994
Facility acreage	1.6

Waste Received: 2002, 2003, 2004

	Tons per year	Tons per day (average)
2002	34,500	1,200
2003	355,430	0
2004	369,600	1,400

Inspections

Facility inspected by Illinois EPA, Des Plaines Regional Office & Chicago Department of Environment

Contacts

Owner	Operator
Ravenswood Disposal Service Inc.	Ravenswood Disposal Service Inc.

 Branko Vardijan
 Branko Vardijan

 221 N. Washtenaw
 200 N. Talman Ave.

 Chicago, IL 60612
 Chicago, IL 60612

 ☎ 773-638-7676
 ☎ 773-638-7676

River Bend Prairie Recycling & Transfer Facility* (Active)

Cook
Chicago
1300 E. 138th St.
773-995-7631
MonSun.: 24 hours daily if necessary
MSW, non-special bulk waste, landscape waste, recyclables
N/A
Marina Developments Inc.**
Land & Lakes Co.

*Also known as Land & Lakes Transfer Station. Maximum volume shall not exceed 1,000 tons per day.

Facility Facts

Identification number	0316550016
Opened, year	1999
Facility acreage	6.76

Waste Received: 2002, 2003, 2004

	Tons per year	Tons per day (average)
2002	0	0
2003	0	0
2004	0	0

Tons per year and average tons per day are unknown.

Inspections

Facility inspected by Illinois EPA, Des Plaines Regional Office & Chicago Department of Environment

Contacts

Owner Operator

Marina Developments Inc.**
James J. Cowhey, Jr.
123 N. Northwest Highway; P.O. Box 778
Park Ridge, IL 60068

2 847-825-5000

**A subsidiary of Land and Lakes Company.

Land & Lakes Co. James J. Cowhey, Jr. 123 N. Northwest Highway, P.O. Box 778 Park Ridge, IL 60068-0778

2 847-825-5000

	County	Cook
	Municipality	Riverdale
	Location	13903 S. Ashland Ave.
	Location 2	708-388-9910
	Hours of operation	SunSat.: 24 hours daily
	Waste accepted	Municipal, recyclables
	Tipping fee Owner	N/A Riverdale Recycling Inc.
	Operator	Tri-State Disposal Inc.
	Орегани	111-State Disposai IIIC.
	Facili	ity Facts
	Identification number	0312580014
	Opened, year	1997
	Facility acreage	11.5
	Waste Received	: 2002, 2003, 2004
	Tons per year	Tons per day (average)
2002	171,600	550
2002	0	0
2004	0	0
	e tons per day are unknown.	· · · · · · · · · · · · · · · · · · ·
		ections
	Facility inspected by	Illinois EPA, Des Plaines Regional Office
	Co	ntacts
Owner		Operator
Riverdale Recycling Inc.		Tri-State Disposal Inc.
		Sheryl Germany
Kristi Vorderer 13901 S. Ashland Ave.		13903 S. Ashland Ave.
Kristi Vorderer		13903 S. Ashland Ave. Riverdale, IL 60827

Rocks-Ann Trucking Inc. (Active)

County	Lake
Municipality	Waukegan
Location	3030 10th St.
Location 2	847-249-9120
Hours of operation	MonFri.: 7 a.m 4 p.m.; Sat.: 7 a.m noon
Waste accepted	Landscape waste only
Tipping fee	N/A
Owner	State Bank of the Lakes**
Operator	Rocks-Ann Trucking Inc.

Facility Facts

Identification number	0971900053
Opened, year	2003*
Facility acreage	1.1

*Permitted to operate 6-30-03.

Waste Received: 2002, 2003, 2004

	Tons per year	Tons per day (average)
2002	0	0
2003	0	0
2004	0	0

Tons per year and average tons per day are unknown.

Inspections

Facility inspected by Illinois EPA, Des Plaines Regional Office & Lake County Health Department

Contacts

Owner Operator

State Bank of the Lakes**
Carolyn J. Blanchette
400 Lake St.
Antioch, IL 60002-1406

Antiocii, IL 00002-1400

2 630-223-0414

**Trust 97-108.

Rocks-Ann Trucking Inc.

Ann Slayton 3030 10th St.

Waukegan, IL 60085 **☎** 847-249-9120

Rolling Meadows Transfer Station (Active)

County	Cook
Municipality	Rolling Meadows
Location	3851 Berdnick St.
Location 2	847-776-7529
Hours of operation	MonFri.: 6 a.m 4 p.m.; Sat.: 6 a.m 11 a.m.
Waste accepted	Municipal
Tipping fee	\$45/ton (2 ton minimum)
Owner	City of Rolling Meadows
Operator	Onyx Waste Services Inc.**

Facility Facts

Identification number	0312730009
Opened, year	1991
Facility acreage	2.5

Waste Received: 2002, 2003, 2004

	Tons per year	Tons per day (average)
2002	245,364	873
2003 2004	254,320	850
2004	0	0

Tons per year and average tons per day are unknown.

Inspections

Facility inspected by Illinois EPA, Des Plaines Regional Office

Contacts

Owner	Operator

City of Rolling Meadows
3900 Berdnick St.

Rolling Meadows, IL 60008

Onyx Waste Services Inc.**

Marc Moxon
3851 Berdnick St.

28 847-963-0500 Rolling Meadows, IL 60008

2 847-776-7529

^{**}An affiliate of Onyx Waste Services, 125 S. 84th St., Suite 200, Milwaukee, WI 53214, 414-479-7800 and a subsidiary of Onyx North America, 1605 Main St., Ste. 904, Sarasota, FL 34236, 941-953-9111 and Veolia Environnement, France.

Shred-All Recycling	Systems	Transfer	Station*	(Active)

County	Cook
Municipality	Chicago
Location	1231 W. 42nd St.
Location 2	773-523-6900
Hours of operation	MonSat.: 23 hours daily - 3 a.m 2 a.m.
Waste accepted	Municipal, recyclables
Tipping fee	\$65/ton
Owner	American Disposal Services of Illinois Inc.**
Operator	Shred-All Recycling Systems Inc.**

*See also SRS North Lot on pg. R2.75

Facility Facts

Identification number	0316610042
Opened, year	1993
Facility acreage	2.89

Waste Received: 2002, 2003, 2004

	Tons per year	Tons per day (average)
2002	211,200	800
2003	249,063	977
2004	206,254	803

Inspections

Facility inspected by Illinois EPA, Des Plaines Regional Office & Chicago Department of Environment

Contacts

American Disposal Services of Illinois Inc.**

James Lanenga

2400 S. Loomis St.

Chicago, IL 60608

Shred-All Recycling Systems Inc.**

James Lanenga

2400 S. Loomis St.

Chicago, IL 60608

≅ 312-492-0014 **≅** 312-492-0014

^{**}A subsidiary of Allied Waste Industries Inc., 15880 N. Greenway-Hayden Loop, Suite 100, Scottsdale, AZ 85260, 480-627-2700. Regional Office: 13832 S. Kostner, Crestwood, IL 60445, 708-824-3060.

SRS North Lot* (Active)

County	Cook	
Municipality	Chicago	
Location	1230 W. 42nd St.	
Location T	312-492-0014	
Hours of operation	MonSun.: 3 a.m 2 a.m.	
Waste accepted	C & D debris	
Tipping fee	\$65/ton	
Owner	E.L.K. Corporation	
Operator	Shred-All Recycling Systems Inc.**	
*Di		

*Designed to function in conjunction with Shred-All Recycling Systems facility to the south. See also pg. R2-74.

Facility Facts

Identification number	0316595045
Opened, year	1996
Facility acreage	1.03
Opened, year	1996

Waste Received: 2002, 2003, 2004

	Tons per year	Tons per day (average)
2002	211,200	800
2003	134,631	528
2004	133,817	521

Inspections

Facility inspected by Illinois EPA, Des Plaines Regional Office & Chicago Department of Environment

Contacts

Owner	Operator

E.L.K. Corporation Shred-All Recycling Systems Inc.**
Eugene Kohn James Lanenga
4230 S. Racine Ave. 2400 S. Loomis St.
Chicago, IL 60609 Chicago, IL 60608

₹ 773-523-1566 ₹ 312-492-0014

^{**}A subsidiary of Allied Waste Industries Inc., 15880 N. Greenway-Hayden Loop, Suite 100, Scottsdale, AZ 85260, 480-627-2700. Regional Office: 13832 S. Kostner, Crestwood, IL 60445, 708-824-3060.

Star Disposal LSW Transfer Station (New)		
County	Cook	
Municipality	Park Forest	
Location	27 South St.	
T and in a	709 709 1004	

Facility Facts

	Identification number	0314745050
	Opened, year	2004*
	Facility acreage	2.91
*O 10 10 04		

*Open 12-13-04

2 708-798-1004

Waste Received: 2002, 2003, 2004

	Tons per year	Tons per day (average)
2002	0	0
2003	0	0
2004	0	0

Inspections

Facility inspected by Illinois EPA, Des Plaines Regional Office

2 708-798-1004

Contacts

Owner Operator

Star Investments LLC
Tom Agema
Tom Agema
17415 S. Ashland Ave.
East Hazel Crest, IL 60429
Homewood Scavenger Service Inc.
Tom Agema
17415 S. Ashland Ave.
East Hazel Crest, IL 60429

Star Disposal Service Transfer Station (Active)

County	Cook
Municipality	Park Forest
Location	25 South St.
Location 2	708-748-8381
Hours of operation	MonFri.: 4 a.m 6 p.m.
Waste accepted	Municipal
Tipping fee	N/A
Owner	Star Investments LLC
Operator	Homewood Scavenger Service Inc.
	·

Expansion of transfer operations approved 12-13-04.

Facility Facts

Identification number	0314740001
Opened, year	1981
Facility acreage	3.08

Waste Received: 2002, 2003, 2004

	Tons per year	Tons per day (average)
2002	0	0
2003 2004	0	0
2004	0	0

Tons per year and average tons per day are unknown.

Inspections

Facility inspected by Illinois EPA, Des Plaines Regional Office

Contacts

Owner

Star Investments LLC
Tom Agema
17415 S. Ashland Ave.
East Hazel Crest, IL 60429

2 708-798-1004

New owner 12-13-04.

Operator

Homewood Scavenger Service Inc.

Tom Agema

17415 S. Ashland Ave.

East Hazel Crest, IL 60429

2 708-798-1004

United Disposal of Bradley Transfer Station (Active)

County	Kankakee
Municipality	Bradley
Location	1000 E. Liberty, P. O. Box 179
Location 2	815-933-0081
Hours of operation	MonSat.: 6 a.m 5 p.m.
Waste accepted	Municipal
Tipping fee	N/A
Owner	United Disposal of Bradley Inc.**
Operator	United Disposal of Bradley Inc.**

Facility Facts

Identification number	0910200013
Opened, year	1995
Facility acreage	4.7

Waste Received: 2002, 2003, 2004

	Tons per year	Tons per day (average)
2002	0	0
2003	0	0
2004	0	0

Tons per year and average tons per day are unknown.

Inspections

Facility inspected by Illinois EPA, Des Plaines Regional Office & Kankakee County Planning Department

Contacts

Owner Operator

United Disposal of Bradley Inc.**

Mike Watson

1000 E. Liberty, P.O. Box 179

Bradley, IL 60915

United Disposal of Bradley Inc.**

Mike Watson

1000 E. Liberty, P.O. Box 179

Bradley, IL 60915

^{**}Trust #0799, Municipal Trust & Savings Bank, Box 146, Bourbonnais, IL 60914, 815-226-9803.

Waste Management-Elburn Transfer (Active)

County	Kane
Municipality	Elburn
Location	1 N. 138th Linlar St.
Location 2	630-232-4390
Hours of operation	MonSat.: 6 a.m 6 p.m.
Waste accepted	Non-special waste, municipal
Tipping fee	\$47.25/ton
Owner	Waste Management of Illinois Inc.**
Operator	Waste Management of Illinois Inc.**

Facility Facts

Identification number	0898030004
Opened, year	1992
Facility acreage	4.7

Waste Received: 2002, 2003, 2004

	Tons per year	Tons per day (average)
2002	0	0
2003	107,572	0
2004	154,580	0

Inspections

Facility inspected by Illinois EPA, Des Plaines Regional Office

Contacts

Owner	Operator
Waste Management of Illinois Inc.**	Waste Management of Illinois Inc.**
Doug Hopkins	Doug Hopkins
1 N. 138 Linlar Dr.	1 N. 138 Linlar Dr.
Elburn, IL 60119	Elburn, IL 60119
630-232-4390	6 30-232-4390

^{**}A subsidiary of Waste Management Inc. Midwest, 1001 Fannin, Suite 4000, Houston, TX 77002, 713-512-6200. Regional Office: Waste Management of Illinois Inc., 1411 Opus Place, Suite 400, Downers Grove, IL 60515, 630-724-8400.

Waste Management-Joliet Transfer Station* (Active)

County	Will
Municipality	Joliet
Location	2850 Mound Road
Location 2	815-729-4105
Hours of operation	MonSat.: 4 a.m 8 p.m.
Waste accepted	Municipal, C & D debris
Tipping fee	\$50.25/ton
Owner	Waste Management of Illinois Inc.**
Operator	Waste Management of Illinois Inc.
	·

*Formerly CDT Transfer Material Recovery Facility; new name in 2002.

Facility Facts

Identification number	1970450096
Opened, year	1996
Facility acreage	8.73

Waste Received: 2002, 2003, 2004

	Tons per year	Tons per day (average)
2002	171,041	546
2003	188,748	640
2004	294,743	942

Inspections

Facility inspected by Illinois EPA, Des Plaines Regional Office & Will County Land Use Department, Waste Services Division

Contacts

Waste Management of Illinois Inc.**

Waste Management of Illinois Inc.

Mark Batherson

Mark Batherson

 Mark Batherson
 Mark Batherson

 2850 Mound Road
 2850 Mound Road

 Joliet, IL 60634
 Joliet, IL 60436

 ☎ 815-423-5120
 ☎ 815-423-5120

**A subsidiary of Waste Management Inc. Midwest, 1001 Fannin, Suite 4000, Houston, TX 77002, 713-512-6200. Regional Office: Waste Management of Illinois Inc., 1411 Opus Place, Suite 400, Downers Grove, IL 60515, 630-724-8400.

Waste Mgt.-Metro/Stickney Transfer Station (Active)

County	Cook
Municipality	Stickney
Location	3815 S. Laramie Ave.
Location 2	708-656-5350
Hours of operation	MonSat.: 12 a.m 4 p.m.
Waste accepted	Municipal, PIMW*
Tipping fee	N/A
Owner	Waste Management of Illinois Inc.
Operator	Waste Management of Illinois Inc.**
- Operator	., note 1.1mmgement of 11111010 1110.

*PIMW at site collected by another owner/operator.

Facility Facts

Identification number	0313000001
Opened, year	1980
Facility acreage	9.27

Waste Received: 2002, 2003, 2004

	Tons per year	Tons per day (average)
2002	255,231	819
2003	315,477	1,008
2004	356,599	1,176

Inspections

Facility inspected by Illinois EPA, Des Plaines Regional Office

Contacts

Owner	Operator

Waste Management of Illinois Inc.

Dean Van der Baan

Tim Kuerschner

1411 Opus Place, Suite 400

3815 S. Laramie Ave.

1411 Opus Place, Suite 400

Downers Grove, IL 60515

Stickney, IL 60650

₹ 630-724-8400

₹ 708-656-5350 or 708-222-5031

**A subsidiary of Waste Management Inc. Midwest, 1001 Fannin, Suite 4000, Houston, TX 77002, 713-512-6200. Regional Office: Waste Management of Illinois Inc., 1411 Opus Place, Suite 400, Downers Grove, IL 60515, 630-724-8400.

Waste Mgt.-North/McHenry (LSW) Transfer Station (Inactive)

McHenry
McHenry
1713 S. Route 31
815-385-2863
MonFri.: 6 a.m 7 p.m.; Sat.: 6 a.m 4 p.m.
Landscape waste only
N/A
Waste Management of Illinois Inc.**
Waste Management - North/McHenry**

Facility Facts

Identification number	1110605043
Opened, year	1998
Facility acreage	4.74

Waste Received: 2002, 2003, 2004

	Tons per year	Tons per day (average)
2002	869	0
2003	160	0
2004	0	0
Inactive during 2004		

Inspections

Facility inspected by Illinois EPA, Des Plaines Regional Office & McHenry County Health Department

Contacts

Owner	Operator

Waste Management of Illinois Inc.**

Norm Lewis

2233 W. Highway 173

Antioch, IL 60002

Waste Management - North/McHenry**

Norm Lewis

1713 S. Route 31

McHenry, IL 60050

≅ 847-395-2020 **≅** 847-395-2020

^{**}A subsidiary of Waste Management Inc. Midwest, 1001 Fannin, Suite 4000, Houston, TX 77002, 713-512-6200. Regional Office: Waste Management of Illinois Inc., 1411 Opus Place, Suite 400, Downers Grove, IL 60515, 630-724-8400.

Waste Mgt.-Northwest/Wheeling Transfer Station (Active)

Cook
Wheeling
350 Sumac Road
847-520-0059 x 16
MonFri.: 5 a.m 6:30 p.m.; Sat.: 6 a.m noon
Municipal, recyclables
\$50/ton
Waste Management of Illinois Inc.
Waste Management of Illinois Inc.**

Facility Facts

Identification number	0313240004
Opened, year	1984
Facility acreage	1.32

Waste Received: 2002, 2003, 2004

	Tons per year	Tons per day (average)
2002	349,276	1,369
2003	344,813	1,326
2004	325,690	1,188

Inspections

Facility inspected by Illinois EPA, Des Plaines Regional Office

Contacts

Waste Management of Illinois Inc. Waste Management of Illinois Inc.**

Dean Van der Baan John Gerger

1411 Opus Place, Suite 400 1021 E. Green St., P.O. Box 278

1411 Opus Place, Suite 400

Downers Grove, IL 60515

630-724-8400

1021 E. Green St., P.O. Box 278
Franklin Park, IL 60131

847-520-0059 Ext. 16

^{**}A subsidiary of Waste Management Inc. Midwest, 1001 Fannin, Suite 4000, Houston, TX 77002, 713-512-6200. Regional Office: Waste Management of Illinois Inc., 1411 Opus Place, Suite 400, Downers Grove, IL 60515, 630-724-8400.

Waste Mgt.-South Suburbs/Recycle America (Active) County Cook Municipality Alsip 11601 S. Austin Ave. Location 708-388-8855 Location **2** Mon.-Fri.: 4 a.m. - 8 p.m. Hours of operation Waste accepted Municipal Tipping fee N/A Owner Waste Management of Illinois Inc. Waste Management - Alsip Transfer** Operator

Facility Facts		
Identification number	0310030003	
Opened, year	1982	
Facility acreage	1.8	

Waste Received: 2002, 2003, 2004 Tons per year Tons per day (average) 2002 136,704 526 2003 169,566 652 2004 152,704 668

Inspections

Facility inspected by Illinois EPA, Des Plaines Regional Office

Contacts

Owner	Operator
Waste Management of Illinois Inc.	Waste Management - Alsin Transfer

Dean Van der Baan

Jeff Mack

 1411 Opus Place, Suite 400
 11601 S. Austin Ave.

 Downers Grove, IL 60515
 Alsip, IL 60803

 ☎ 630-724-8400
 ☎ 708-388-8855

^{**}A subsidiary of Waste Management Inc. Midwest, 1001 Fannin, Suite 4000, Houston, TX 77002, 713-512-6200. Regional Office: Waste Management of Illinois Inc., 1411 Opus Place, Suite 400, Downers Grove, IL 60515, 630-724-8400.

	County Municipality Location Location Hours of operation Waste accepted Tipping fee Owner	Cook Forest View 6201 W. Canal Bank Road 708-458-9800 MonSun.: 24 hours daily Municipal, C & D debris
	Location Location Hours of operation Waste accepted Tipping fee Owner	6201 W. Canal Bank Road 708-458-9800 MonSun.: 24 hours daily Municipal, C & D debris
	Location Hours of operation Waste accepted Tipping fee Owner	MonSun.: 24 hours daily Municipal, C & D debris
	Waste accepted Tipping fee Owner	Municipal, C & D debris
	Waste accepted Tipping fee Owner	
	Owner	¢ 4 5 /4
		\$45/ton
		Town and Country Transfer LLC
	Operator	Heartland Recycling LLC
	Facili	ity Facts
Ide	entification number	0310930005
	Opened, year	1997
	Facility acreage	4.96
	Waste Received	1: 2002, 2003, 2004
Tons per year		Tons per day (average)
2002 275,000		1,100
2003 275,000		1,100
2004 275,000		1,100
	Insp	pections
F	acility inspected by	Illinois EPA, Des Plaines Regional Office
	Co	ntacts
Owner		Operator
Town and Country Transfer LLC		Heartland Recycling LLC
Loretta F. Volini		Loretta F. Volini
6201 W. Canal Bank Road		6201 W. Canal Bank Road
Forest View, IL 60402		Forest View, IL 60402
2 708-458-9800		₹ 708-458-9800

	County	Cook
	Municipality	Glenview
	Location	3 Providence Drive
	Location 🖀	847-390-6820
	Hours of operation	MonFri.: 6 a.m 9 p.m.; Sat.: 6 a.m noon
	Waste accepted	Municipal, landscape waste
	Tipping fee	N/A
	Owner	Solid Waste Agency of Northern Cook Co.
	Operator	Groot Industries Inc.
	Facili	ity Facts
		•
	Identification number	0310630059
	Opened, year	1994 7
	Facility acreage	1
	Waste Received	: 2002, 2003, 2004
	Tons per year	Tons per day (average)
2002	299,994	1,154
003	302,504	1,164
004	311,986	1,199
	Insp	ections
		W
	Facility inspected by	Illinois EPA, Des Plaines Regional Office
	Co	ntacts

Owner	Operator
Solid Waste Agency of Northern Cook Co.	Groot Industries Inc.
C. Brooke Beal	Fred Folkerts
2700 Patriot Blvd., Suite 110	2500 Landmeier Road
Glenview, IL 60026	Elk Grove Village, IL 60007
8 47-724-9205	8 47-734-6400

Willow Ranch Composting Inc. Landscape Waste Transfer Facility (Active)

Will
Romeoville
1371-A N. Joliet Rd.
708-720-5100
MonFri.: 5 a.m 5 p.m.; Sat.: 5 a.m 3:30 p.m.
Landscape waste only*
N/A
LaSalle Bank National Association
Land and Lakes Yard Waste Reclamation Inc.

*May not accept more than 3,000 cu. yds. per day.

Facility Facts

Identification number	1970100001
Opened, year	2003*
Facility acreage	4.04
0.2	

*Open 5-23-03

Waste Received: 2002, 2003, 2004

	Tons per year	Tons per day (average)
2002	0	0
2003 2004	0	0
2004	0	0

Tons per year and average tons per day are unknown.

Inspections

Facility inspected byIllinois EPA, Des Plaines Regional Office & Will County Land Use Department, Waste Services Division

Contacts

Owner Operator

LaSalle Bank National Association
Dorothy Denning
2355 S. Arlington Heights Road
Arlington Heights, IL 60005
8847-545-5480

Land and Lakes Yard Waste Reclamation Inc.
James J. Cowhey, Jr.
123 N. Northwest Highway, P.O. Box 778
Park Ridge, IL 60068-0778

8 847-825-5000

	County	Cook
	Municipality	Wilmette
	Location	711 Laramie Ave.
	Location 2	N/A
	Hours of operation	MonFri.: 7 a.m 7 p.m.; Sat.: 8 a.m 5 p.m.
	Waste accepted	Landscape waste (leaves)
	Tipping fee	N/A
	Owner	Village of Wilmette
	Operator	Village of Wilmette
	Facili	ity Facts
	Identification number	0313305030
	Opened, year	1998 0.2
	Facility acreage	0.2
	Waste Received	1: 2002, 2003, 2004
	Tons per year	Tons per day (average)
002	8,000	200
003	9,800	245
004	8,550	225
	Insp	pections
	Easility inspected by	Illinois EPA, Des Plaines Regional Office
	Facility inspected by	Illinois El A, Des Flames Regional Office
	Co	ntacts
wner		Operator
WIICI		Village of Wilmette
		Ken Kennedy
illage of Wilmette		Hen Hennedy
illage of Wilmette en Kennedy		1200 Wilmette Ave.
Fillage of Wilmette Len Kennedy 200 Wilmette Ave. Vilmette, IL 60091-	0400	

Winnetka Municipal Landscape Waste Transfer Facility (New)

County	Cook
Municipality	Winnetka
Location	501 Green Bay Road
Location 2	847-501-6000
Hours of operation	MonFri.: 7 a.m 5:30 p.m.; Sat.: 7 a.m 3:30 p.m.
Waste accepted	Landscape waste only*
Tipping fee	N/A
Owner	Village of Winnetka, Public Works
Operator	Village of Winnetka, Public Works

*Can be stored for up to 72 hours as of 9-30-02.

Facility Facts

Identification number	0313330001
Opened, year	2001
Facility acreage	N/A

Waste Received: 2002, 2003, 2004

	Tons per year	Tons per day (average)
2002	0	0
2003	0	0
2004	1,330	7

Inspections

Facility inspected by Illinois EPA, Des Plaines Regional Office

Contacts

Owner Operator

Village of Winnetka, Public Works Steven Saunders 510 Green Bay Road Winnetka, IL 60093 ☎ 847-716-3534 Village of Winnetka, Public Works Steven Saunders

510 Green Bay Road Winnetka, IL 60093 ☎ 847-716-3534

Woodland RDF Landscape Waste Transfer Area (Active)

County	Kane
Municipality	South Elgin
Location	Area 4 of Woodland II, 7 N. 500 Route 25*
Location 2	847-741-0219
Hours of operation	N/A
Waste accepted	Landscape waste only
Tipping fee	N/A
Owner	Oak Brook Bank, Trust #8-1735
Operator	Waste Management of Illinois Inc.**
	<u> </u>

*New site location re-permitted on 5-22-02.

Facility Facts

Identification number	0894830005
Opened, year	1995
Facility acreage	<1
1 / 0	1995 <1

Waste Management of Illinois Inc.**

Waste Received: 2002, 2003, 2004

	Tons per year	Tons per day (average)
2002	0	0
2003	0	0
2004	0	0

Tons per year and average tons per day are unknown.

Inspections

Facility inspected by Illinois EPA, Des Plaines Regional Office

Doug Hopkins

1031 E. Fabyan Parkway

Batavia, IL 60510

2 630-232-7664

Contacts

Owner Operator

Oak Brook Bank, Trust #8-1735 Kathy Blumenthal or Adriana Rodek 1400 W. 16th St. Oak Brook, IL 60521

2 630-571-1050

**A subsidiary of Waste Management Inc. Midwest, 1001 Fannin, Suite 4000, Houston, TX 77002, 713-512-6200. Regional Office: Waste Management of Illinois Inc., 1411 Opus Place, Suite 400, Downers Grove, IL 60515, 630-724-8400.

Zion Municipal Transfer Station (Active)

County	Lake
Municipality	Zion
Location	29th Street & Damascus
Location 2	None
Hours of operation	MonFri.: 7 a.m 3:30 p.m.
Waste accepted	Street sweepings, leaves, & wood chips*
Tipping fee	N/A
Owner	City of Zion, Public Works Dept.
Operator	City of Zion, Public Works Dept.
	1 0 1 0

*Maximum volume of waste stored shall be less than 400 cu. yds. Services only Zion.

Facility Facts

Identification number	0972005048
Opened, year	2001
Facility acreage	1

Waste Received: 2002, 2003, 2004

	Tons per year	Tons per day (average)
2002	960	0
2003	1,289	0
2004	1,195	0

Inspections

Facility inspected by Illinois EPA, Des Plaines Regional Office & Lake County Health Department

Contacts

Owner Operator

City of Zion, Public Works Dept. Ron Colangelo or Charlie Fisher 2828 Sheridan Road Zion, IL 60099 8 847-746-4054 City of Zion, Public Works Dept. Ron Colangelo or Charlie Fisher 2828 Sheridan Road Zion, IL 60099 847-746-4054

	County	Will	
	Municipality	Joliet	
	Location	2851 Mound Road	
	Location 2	815-741-0736	
	Hours of operation	MonFri.: 6 a.m 4 p.m.,	, Sat.: 6 a.m noon*
	Waste Accepted		leaves, tree limbs, wood chips
	Owner	CDT Landfill Corp.	
	Operator	CDT Landfill Corp.	
•	owing holidays, hours are 6 a.m 4 p.m.		
Facility Facts			
	Identification number	1978170005	
	Date/Year Open - Date/Year Closed	7-31-95 -	
	Permit Expires	7-15-05*	
	Facility Inspected By		Regional Office & Will County Land
		Use Department, Waste Se	ervices Division
	ill under review in December 2005.		
Landscape Waste	Received (cu. yds): 2002, 2003 & 2004		
	Grass	Leaves	Brush
	cu. yds.	cu. yds.	cu. yds.
2002	36,456	45,415	8,688
2003	50 200	26,605	220
2000	59,200	20,003	228
2004	56,433 Waste Received (tons): 2002, 2003 & 200 2002 tons per year	15,200	896
2004	56,433 Waste Received (tons): 2002, 2003 & 200	15,200	896
2004	56,433 Waste Received (tons): 2002, 2003 & 200 2002 tons per year	15,200)4 21,32	896 23 35
2004 Total Landscape \	56,433 Waste Received (tons): 2002, 2003 & 200 2002 tons per year 2003 tons per year	15,200 04 21,32 29,03	896 23 35
2004 Total Landscape \	56,433 Waste Received (tons): 2002, 2003 & 200 2002 tons per year 2003 tons per year 2004 tons per year	15,200 04 21,32 29,03	896 23 35
2004 Total Landscape \	56,433 Waste Received (tons): 2002, 2003 & 200 2002 tons per year 2003 tons per year 2004 tons per year	15,200 14 21,32 29,03 20,28	896 23 35 32
2004 Total Landscape \	56,433 Waste Received (tons): 2002, 2003 & 200 2002 tons per year 2003 tons per year 2004 tons per year	15,200 04 21,32 29,03 20,28 Composted	23 35 32 Chipped/Shredded
2004 Total Landscape \	56,433 Waste Received (tons): 2002, 2003 & 200 2002 tons per year 2003 tons per year 2004 tons per year ed/Sold (cubic yards) Land Reclamation Daily Landfill Cover	15,200 04 21,32 29,03 20,28 Composted 0	23 35 32 Chipped/Shredded 0
2004 Total Landscape \	56,433 Waste Received (tons): 2002, 2003 & 200 2002 tons per year 2003 tons per year 2004 tons per year ed/Sold (cubic yards) Land Reclamation Daily Landfill Cover Final Landfill Cover	15,200 21,32 29,03 20,28 Composted 0 0 0	23 23 25 26 27 28 28 28 28 29 29 20 20 20 20 20 20 20 20 20 20 20 20 20
Total Landscape V 2004 Amounts Use	56,433 Waste Received (tons): 2002, 2003 & 200 2002 tons per year 2003 tons per year 2004 tons per year ed/Sold (cubic yards) Land Reclamation Daily Landfill Cover Final Landfill Cover Landscaping	15,200 14 21,32 29,03 20,28 Composted 0 0 0 16,428	23 35 82 Chipped/Shredded 0 0 0 0 0
Total Landscape V 2004 Amounts Use	56,433 Waste Received (tons): 2002, 2003 & 200 2002 tons per year 2003 tons per year 2004 tons per year ed/Sold (cubic yards) Land Reclamation Daily Landfill Cover Final Landfill Cover Landscaping on at Agronomic Rates	15,200 14 21,32 29,03 20,28 Composted 0 0 0 16,428 0	23 35 32 Chipped/Shredded 0 0 0 0 0 0
Total Landscape V 2004 Amounts Use	56,433 Waste Received (tons): 2002, 2003 & 200 2002 tons per year 2003 tons per year 2004 tons per year ed/Sold (cubic yards) Land Reclamation Daily Landfill Cover Final Landfill Cover Landscaping on at Agronomic Rates Other	15,200 14 21,32 29,03 20,28 Composted 0 0 0 16,428 0 0	23 35 82 Chipped/Shredded 0 0 0 0 0
Total Landscape V 2004 Amounts Use	56,433 Waste Received (tons): 2002, 2003 & 200 2002 tons per year 2003 tons per year 2004 tons per year ed/Sold (cubic yards) Land Reclamation Daily Landfill Cover Final Landfill Cover Landscaping on at Agronomic Rates	15,200 14 21,32 29,03 20,28 Composted 0 0 0 16,428 0	23 23 25 26 27 28 28 28 29 29 20 20 20 20 20 20 20 20 20 20 20 20 20
2004 Total Landscape V 2004 Amounts Use Land Application	56,433 Waste Received (tons): 2002, 2003 & 200 2002 tons per year 2003 tons per year 2004 tons per year ed/Sold (cubic yards) Land Reclamation Daily Landfill Cover Final Landfill Cover Landscaping on at Agronomic Rates Other	15,200 14 21,32 29,03 20,28 Composted 0 0 16,428 0 0 16,428	23 23 25 26 27 28 28 28 29 29 20 20 20 20 20 20 20 20 20 20 20 20 20
2004 Total Landscape V 2004 Amounts Use	56,433 Waste Received (tons): 2002, 2003 & 200 2002 tons per year 2003 tons per year 2004 tons per year ed/Sold (cubic yards) Land Reclamation Daily Landfill Cover Final Landfill Cover Landscaping on at Agronomic Rates Other	15,200 14 21,32 29,03 20,28 Composted 0 0 0 16,428 0 0	23 23 25 26 27 28 28 28 29 29 20 20 20 20 20 20 20 20 20 20 20 20 20
2004 Total Landscape V 2004 Amounts Use Land Application	Waste Received (tons): 2002, 2003 & 200 2002 tons per year 2003 tons per year 2004 tons per year ed/Sold (cubic yards) Land Reclamation Daily Landfill Cover Final Landfill Cover Landscaping on at Agronomic Rates Other TOTAL	15,200 14 21,32 29,03 20,28 Composted 0 0 16,428 0 0 16,428	23 23 25 26 27 28 28 28 29 29 20 20 20 20 20 20 20 20 20 20 20 20 20
2004 Total Landscape V 2004 Amounts Use Land Application Contacts Owner	Waste Received (tons): 2002, 2003 & 200 2002 tons per year 2003 tons per year 2004 tons per year ed/Sold (cubic yards) Land Reclamation Daily Landfill Cover Final Landfill Cover Landscaping on at Agronomic Rates Other TOTAL	15,200 14 21,32 29,03 20,28 Composted 0 0 16,428 0 0 16,428 Operator	23 23 25 26 27 28 28 29 29 20 20 20 20 20 20 20 20 20 20 20 20 20
2004 Total Landscape V 2004 Amounts Use Land Application Contacts Owner CDT Landfill Corp	Waste Received (tons): 2002, 2003 & 200 2002 tons per year 2003 tons per year 2004 tons per year ed/Sold (cubic yards) Land Reclamation Daily Landfill Cover Final Landfill Cover Landscaping on at Agronomic Rates Other TOTAL	15,200 14 21,32 29,03 20,28 Composted 0 0 16,428 0 0 16,428 Operator CDT Landfill Corp.	23 23 25 26 27 28 28 29 29 20 20 20 20 20 20 20 20 20 20 20 20 20

Chicago Botanic Garden (Closed)		
County	Cook	
Municipality	Glencoe	
Location	1000 Lake Cook Rd.	
Location T	847-835-5500 N/A	
Hours of operation Waste Accepted	N/A	
Owner	Cook County Forest Preserve	Dist
Operator	Chicago Botanic Garden	Dist.
Facility Facts		
Identification number	0310990003	
Date/Year Open - Date/Year Closed	6-5-90 - 7-7-03*	
Permit Expires	3-1-03	
Facility Inspected By	Illinois EPA, Des Plaines Reg	gional Office
*Certificate of Closure issued 7-7-03.		
Landscape Waste Received (cu. yds): 2002, 2003 & 2004		
Grass	Leaves	Brush
cu. yds.	cu. yds.	cu. yds.
2002 193	499	991
2003 0	0	0
Total Landscape Waste Received (tons): 2002, 2003 & 2004		0
	•	0
Total Landscape Waste Received (tons): 2002, 2003 & 2004 2002 tons per year	4 375	0
Total Landscape Waste Received (tons): 2002, 2003 & 2004 2002 tons per year 2003 tons per year	4 375 0	0
Total Landscape Waste Received (tons): 2002, 2003 & 2004 2002 tons per year 2003 tons per year 2004 tons per year 2004 Amounts Used/Sold (cubic yards)	4 375 0	Chipped/Shredded
Total Landscape Waste Received (tons): 2002, 2003 & 2004 2002 tons per year 2003 tons per year 2004 tons per year 2004 Amounts Used/Sold (cubic yards)	4 375 0 0	
Total Landscape Waste Received (tons): 2002, 2003 & 2004 2002 tons per year 2003 tons per year 2004 tons per year 2004 Amounts Used/Sold (cubic yards)	4 375 0 0	Chipped/Shredded
Total Landscape Waste Received (tons): 2002, 2003 & 2004 2002 tons per year 2003 tons per year 2004 tons per year 2004 Amounts Used/Sold (cubic yards) Land Reclamation	4 375 0 0 Composted	Chipped/Shredded
Total Landscape Waste Received (tons): 2002, 2003 & 2004 2002 tons per year 2003 tons per year 2004 tons per year 2004 Amounts Used/Sold (cubic yards) Land Reclamation Daily Landfill Cover	4 375 0 0 0 Composted 0 0	Chipped/Shredded 0 0
Total Landscape Waste Received (tons): 2002, 2003 & 2004 2002 tons per year 2003 tons per year 2004 tons per year 2004 Amounts Used/Sold (cubic yards) Land Reclamation Daily Landfill Cover Final Landfill Cover	4 375 0 0 0 Composted 0 0 0	Chipped/Shredded 0 0 0
Total Landscape Waste Received (tons): 2002, 2003 & 2004 2002 tons per year 2003 tons per year 2004 tons per year 2004 Amounts Used/Sold (cubic yards) Land Reclamation Daily Landfill Cover Final Landfill Cover Landscaping	4 375 0 0 0 Composted 0 0 0 0	Chipped/Shredded 0 0 0 0
Total Landscape Waste Received (tons): 2002, 2003 & 2004 2002 tons per year 2003 tons per year 2004 tons per year 2004 Amounts Used/Sold (cubic yards) Land Reclamation Daily Landfill Cover Final Landfill Cover Landscaping Land Application at Agronomic Rates	4 375 0 0 0 Composted 0 0 0 0 0 0 0	Chipped/Shredded 0 0 0 0 0
Total Landscape Waste Received (tons): 2002, 2003 & 2004 2002 tons per year 2003 tons per year 2004 tons per year 2004 Amounts Used/Sold (cubic yards) Land Reclamation Daily Landfill Cover Final Landfill Cover Landscaping Land Application at Agronomic Rates Other TOTAL	4 375 0 0 0 Composted 0 0 0 0 0 0 0 0 0 0	Chipped/Shredded 0 0 0 0 0 0 0
Total Landscape Waste Received (tons): 2002, 2003 & 2004 2002 tons per year 2003 tons per year 2004 tons per year 2004 Amounts Used/Sold (cubic yards) Land Reclamation Daily Landfill Cover Final Landfill Cover Landscaping Land Application at Agronomic Rates Other	4 375 0 0 0 0 Composted 0 0 0 0 0 0 0 0 0 0 0 0 0 0 0	Chipped/Shredded 0 0 0 0 0 0 0
Total Landscape Waste Received (tons): 2002, 2003 & 2004 2002 tons per year 2003 tons per year 2004 tons per year 2004 Amounts Used/Sold (cubic yards) Land Reclamation Daily Landfill Cover Final Landfill Cover Landscaping Land Application at Agronomic Rates Other TOTAL Contacts Owner	4 375 0 0 0 0 Composted 0 0 0 0 0 0 0 0 O O O O O O O O O O O	Chipped/Shredded 0 0 0 0 0 0 0
Total Landscape Waste Received (tons): 2002, 2003 & 2004 2002 tons per year 2003 tons per year 2004 tons per year 2004 Amounts Used/Sold (cubic yards) Land Reclamation Daily Landfill Cover Final Landfill Cover Landscaping Land Application at Agronomic Rates Other TOTAL Contacts Owner Cook County Forest Preserve Dist.	4 375 0 0 0 Composted 0 0 0 0 0 0 0 O O O O O O O O O O O O	Chipped/Shredded 0 0 0 0 0 0 0
Total Landscape Waste Received (tons): 2002, 2003 & 2004 2002 tons per year 2003 tons per year 2004 tons per year 2004 Amounts Used/Sold (cubic yards) Land Reclamation Daily Landfill Cover Final Landfill Cover Landscaping Land Application at Agronomic Rates Other TOTAL Contacts Owner Cook County Forest Preserve Dist. 536 N. Harlem Ave.	4 375 0 0 0 Composted 0 0 0 0 0 0 0 O O O O O O O O O O O O	Chipped/Shredded 0 0 0 0 0 0 0
Total Landscape Waste Received (tons): 2002, 2003 & 2004 2002 tons per year 2003 tons per year 2004 tons per year 2004 Amounts Used/Sold (cubic yards) Land Reclamation Daily Landfill Cover Final Landfill Cover Landscaping Land Application at Agronomic Rates Other TOTAL Contacts Owner Cook County Forest Preserve Dist.	4 375 0 0 0 Composted 0 0 0 0 0 0 0 O O O O O O O O O O O O	Chipped/Shredded 0 0 0 0 0 0 0

County	McHenry	
Municipality		
Location	•	
Location 2	815-459-2020	
Hours of operation	MonFri.: 7 a.m. to 5 p 4:30 p.m. (OctMar.)	o.m. (AprSept.) & MonFri.: 8 a.m.
Waste Accepted	30)]*	os, [street sweeping leaves (Oct. 1 - No
Owner	3 3	
Operator		
Total volume of leaves, woodchips and finished compost or	n site shall not exceed 28,000	cu yds. For City of Crystal Lake only
Cacility Facts		
Identification number		
Date/Year Open - Date/Year Closed	6-5-92 -	
Permit Expires	5-15-10	
Facility Inspected By	Illinois EPA, Des Plaine Health Department	es Regional Office & McHenry Count
andscape Waste Received (cu. yds): 2002, 2003 & 2004		
Grass	Leaves	Brush
cu. yds.	cu. yds.	cu. yds.
002 0	11,543	6,917
003 0	8,383	9,636
004 0	8,162	9.171
2002 tons per year 2003 tons per year		3,346 3,122
2004 tons per year	3	3,008
004 Amounts Used/Sold (cubic yards)		
7004 Amounts Osca/Bola (Cable yaras)		
	Composted	Chipped/Shredded
Land Reclamation	Composted 0	0
Land Reclamation	0	0
Land Reclamation Daily Landfill Cover	0	0
Land Reclamation Daily Landfill Cover Final Landfill Cover	0 0 0	0 0 0
Land Reclamation Daily Landfill Cover Final Landfill Cover Landscaping	0 0 0 640	0 0 0 1,232
Land Reclamation Daily Landfill Cover Final Landfill Cover Landscaping Land Application at Agronomic Rates	0 0 0 640 0	0 0 0 1,232 0
Land Reclamation Daily Landfill Cover Final Landfill Cover Landscaping Land Application at Agronomic Rates Other	0 0 0 640 0	0 0 0 1,232 0
Land Reclamation Daily Landfill Cover Final Landfill Cover Landscaping Land Application at Agronomic Rates Other TOTAL	0 0 0 640 0	0 0 0 1,232 0

DK-Lake Bluff (Active)

County	Lake
Municipality	Lake Bluff
Location	664 Rockland Road
Location 2	847-234-0774
Hours of operation	MonSat.: 7 a.m 6 p.m.
Waste Accepted	Grass, leaves, brush*
Owner	Village of Lake Bluff
Operator	DK Organics LLC

^{*}For City of Lake Bluff residents only. New operator as of 5-1-03. *Total volume of landscape waste accepted shall not exceed 25,000 cu yds.

Facility Facts

Identification number	0970750012
Date/Year Open - Date/Year Closed	8-2-95 -
Permit Expires	3-1-10
Facility Inspected By	Illinois EPA, Des Plaines Regional Office & Lake County Health Department

Landscape Waste Received (cu. yds): 2002, 2003 & 2004

	Grass	Leaves	Brush
	cu. yds.	cu. yds.	cu. yds.
2002	2,573	3,330	1,885
2003	769	2,015	606
2004	1,305	2,420	675

Total Landscape Waste Received (tons): 2002, 2003 & 2004

2002 tons per year	1,978	
2003 tons per year	801	
2004 tons per year	1,107	

2004 Amounts Used/Sold (cubic yards)

	Composted	Chipped/Shredded
Land Reclamation	0	0
Daily Landfill Cover	0	0
Final Landfill Cover	0	0
Landscaping	1,525	0
Land Application at Agronomic Rates	0	0
Other	0	0
TOTAL	1,525	0

Contacts

Owner Operator

Village of Lake Bluff Kent S. Street 40 E. Center Ave. Lake Bluff, IL 60044 \$\mathbb{\textit{8}} 847-234-0774 DK Organics LLC Thomas R. Scheidt 725 N. Skokie Highway Lake Bluff, IL 60044 847-234-5499

Green Organics Inc. (Active)	Vandall	
<u>Coun</u> Municipali		
Locatio		
Location 2		
Hours of operation		· Sat · 7 a m - noon
Waste Accepte		, 541 7 4.111. 110011
Own		
Operate	•	
acility Facts		
Identification numb	er 0938010005	
Date/Year Open - Date/Year Close	ed 1993 -	
Permit Expir	res 1-1-07*	
Facility Inspected I		Regional Office
Permit modified and renewed on 2-22-02 for five more year	ears.	
Landscape Waste Received (cu. yds): 2002, 2003 & 200)4	
Grass	Leaves	Brush
cu. yds.	cu. yds.	cu. yds.
2002 24,273	54,655	80,719
2003 19,104	54,674	87,577
2004 13,433	24,071	47,184
2002 tons per yes	ar 38,7	
2002 tons per year 2003 tons per year	ar 38,74 ar 31,5	33
2002 tons per ye	ar 38,74 ar 31,5	33
2002 tons per yes 2003 tons per yes 2004 tons per yes	ar 38,74 ar 31,5	33
2002 tons per yes 2003 tons per yes 2004 tons per yes	ar 38,74 ar 31,55 ar 19,66	33 02
2002 tons per yes 2003 tons per yes 2004 tons per yes 2004 Amounts Used/Sold (cubic yards)	ar 38,74 ar 31,53 ar 19,60 Composted	33 02 Chipped/Shredded
2002 tons per yes 2003 tons per yes 2004 tons per yes 2004 Amounts Used/Sold (cubic yards) Land Reclamation	ar 38,74 ar 31,55 ar 19,66	Chipped/Shredded
2002 tons per yes 2003 tons per yes 2004 tons per yes 2004 Amounts Used/Sold (cubic yards)	ar 38,74 ar 31,53 ar 19,60 Composted	33 02 Chipped/Shredded
2002 tons per yes 2003 tons per yes 2004 tons per yes 2004 Amounts Used/Sold (cubic yards) Land Reclamation	ar 38,7- ar 31,5 ar 19,6 Composted 0	Chipped/Shredded
2002 tons per yes 2003 tons per yes 2004 tons per yes 2004 Amounts Used/Sold (cubic yards) Land Reclamation Daily Landfill Cover	38,74 ar 31,53 ar 19,66 Composted 0 0	Chipped/Shredded 0 0
2002 tons per yes 2003 tons per yes 2004 tons per yes 2004 Amounts Used/Sold (cubic yards) Land Reclamation Daily Landfill Cover Final Landfill Cover	28,74 28 29 20 20 20 20 20 20 20 20 20 20 20 20 20	Chipped/Shredded 0 0 0
2002 tons per yes 2003 tons per yes 2004 tons per yes 2004 Amounts Used/Sold (cubic yards) Land Reclamation Daily Landfill Cover Final Landfill Cover Landscaping	28,7-4 28	Chipped/Shredded 0 0 0 0 0
2003 tons per yes 2004 tons per yes 2004 Amounts Used/Sold (cubic yards) Land Reclamation Daily Landfill Cover Final Landfill Cover Landscaping Land Application at Agronomic Rates	28,74 28 21,53 29 21,54 20 21,55 20 21,	Chipped/Shredded 0 0 0 0 0 0 0
2002 tons per yes 2003 tons per yes 2004 tons per yes 2004 Amounts Used/Sold (cubic yards) Land Reclamation Daily Landfill Cover Final Landfill Cover Landscaping Land Application at Agronomic Rates Other TOTAL	28,74 28 21,55 28 21,56 29 20	Chipped/Shredded
2002 tons per yes 2003 tons per yes 2004 tons per yes 2004 Amounts Used/Sold (cubic yards) Land Reclamation Daily Landfill Cover Final Landfill Cover Landscaping Land Application at Agronomic Rates Other TOTAL	28,74 28 29 20 20 20 20 20 20 20 20 20 20 20 20 20	Chipped/Shredded 0 0 0 0 0 0 0 0
2002 tons per yes 2003 tons per yes 2004 tons per yes 2004 Amounts Used/Sold (cubic yards) Land Reclamation Daily Landfill Cover Final Landfill Cover Landscaping Land Application at Agronomic Rates Other TOTAL Contacts Owner	28,7-29 28 29 20 20 20 20 20 20 20 20 20 20 20 20 20	Chipped/Shredded 0 0 0 0 0 0 0 0
2002 tons per yes 2003 tons per yes 2004 tons per yes 2004 Amounts Used/Sold (cubic yards) Land Reclamation Daily Landfill Cover Final Landfill Cover Landscaping Land Application at Agronomic Rates Other TOTAL Contacts Owner Aurora Blacktop Inc.**	28,74 28	Chipped/Shredded
2002 tons per yes 2003 tons per yes 2004 tons per yes 2004 Amounts Used/Sold (cubic yards) Land Reclamation Daily Landfill Cover Final Landfill Cover Landscaping Land Application at Agronomic Rates Other TOTAL Contacts Owner Aurora Blacktop Inc.** David Leifheit	Composted O	Chipped/Shredded Chipped/Shredded 0 0 0 0 0 0 0
2002 tons per yes 2003 tons per yes 2004 tons per yes 2004 Amounts Used/Sold (cubic yards) Land Reclamation Daily Landfill Cover Final Landfill Cover Landscaping Land Application at Agronomic Rates Other TOTAL Contacts Owner Aurora Blacktop Inc.**	28,74 28	Chipped/Shredded 0 0 0 0 0 0 0 0 0 0

^{**}Co-owned with Undesser Corporation, Richard Undesser, 10318 Galena Road, Bristol, IL 60512, 630-553-5841.

Harbor View Compost Facility (Inactive) County Cook Municipality Chicago Location 2000 E. 122nd St. Location **2** N/A N/A Hours of operation Landscape waste* Waste Accepted Stony Island Reclamation Company Owner Operator Land and Lakes Yard Waste Reclamation Inc.** *Total volume of landscape waste accepted shall not exceed 392,000 cu yds. **Facility Facts Identification number** 0316000034 Date/Year Open - Date/Year Closed 3-16-90 -**Permit Expires** 1-1-08* **Facility Inspected By** Illinois EPA, Des Plaines Regional Office & Chicago Department of Environment *Permit renewed for five more years on 1-29-03. Landscape Waste Received (cu. yds): 2002, 2003 & 2004 Grass Leaves **Brush** cu. yds. cu. yds. cu. yds. 2002 0 0 0 2003 0 0 0 2004 0 0 0 Total Landscape Waste Received (tons): 2002, 2003 & 2004 2002 tons per year 0 2003 tons per year 0 2004 tons per year 0 2004 Amounts Used/Sold (cubic yards) Composted Chipped/Shredded **Land Reclamation** 0 **Daily Landfill Cover** 0 0 0 **Final Landfill Cover** 0 0 Landscaping **Land Application at Agronomic Rates** 0 0 0 0 Other **TOTAL** 0 0

Contacts

Owner Operator

Stony Island Reclamation Company James Cowhey Jr. 123 N. Northwest Highway, P.O. Box 778 Park Ridge, IL 60068-0778

≅ 847-825-5000

**A subsidiary of Land and Lakes Company.

Land and Lakes Yard Waste Reclamation Inc.**
James J. Cowhey, Jr.
123 N. Northwest Highway, P.O. Box 778
Park Ridge, IL 60068-0778

2 847-825-5000

	rest Composting (Active)		
		unty Cook	
	Municip	· ·	
	Loca		
	Locatio		4 W 1 4 1 14 7 C 4
	Hours of opera	MonFri.: /:30 a.m Sun.: 10 a.m 4 p.m.	4 p.m.; Wed. extended to 7 p.m.; Sat
	Waste Acce		
		vner Village of Hazel Crest	
	Oper		
*No longer ac	ecepts yard waste from other companies. A		
Facility Fact		•	, , , , , , , , , , , , , , , , , , ,
, , , , , , , , , , , , , , , , , , ,	Identification num	nber 0311170002	
	Date/Year Open - Date/Year Cl		
	•		
	Permit Exp		
	Facility Inspecte	d By Illinois EPA, Des Plair	nes Regional Office
*Permit renev	ved 5-11-04 for five more years		
Landscape V	Vaste Received (cu. yds): 2002, 2003 & 2	2004	
	Grass	Leaves	Brush
	cu. yds.	cu. yds.	cu. yds.
2002	2,677	3,427	1,200
2002			
2003	4,464	6,938	0
2004	3,446 cape Waste Received (tons): 2002, 2003	4,294 & 2004	0
2004	3,446	4,294 & 2004 year	
2004	3,446 cape Waste Received (tons): 2002, 2003 2002 tons per	4,294 & 2004 year	1,936
2004	3,446 cape Waste Received (tons): 2002, 2003 2002 tons per 2003 tons per	4,294 & 2004 year	1,936 3
2004 Total Landso	3,446 cape Waste Received (tons): 2002, 2003 2002 tons per 2003 tons per	4,294 & 2004 year	1,936 3
2004 Total Landso	3,446 cape Waste Received (tons): 2002, 2003 2002 tons per 2003 tons per 2004 tons per	4,294 & 2004 year year	1,936 3 2,236
2004 Total Landso	3,446 cape Waste Received (tons): 2002, 2003 2002 tons per 2003 tons per 2004 tons per ts Used/Sold (cubic yards)	4,294 & 2004 year year Composted	1,936 3 2,236 Chipped/Shredded
2004 Total Landso	3,446 cape Waste Received (tons): 2002, 2003 2002 tons per 2003 tons per 2004 tons per ts Used/Sold (cubic yards) Land Reclamation	4,294 & 2004 year year year 0	1,936 3 2,236 Chipped/Shredded
2004 Total Landso	3,446 cape Waste Received (tons): 2002, 2003 2002 tons per 2003 tons per 2004 tons per ts Used/Sold (cubic yards) Land Reclamation Daily Landfill Cover	4,294 & 2004 year year year Composted 0 0	1,936 3 2,236 Chipped/Shredded 0
2004 Total Landso	3,446 cape Waste Received (tons): 2002, 2003 2002 tons per 2003 tons per 2004 tons per 2004 tons per ts Used/Sold (cubic yards) Land Reclamation Daily Landfill Cover Final Landfill Cover	4,294 & 2004 year year Composted 0 0 0	1,936 3 2,236 Chipped/Shredded 0 0
2004 Total Landso	3,446 cape Waste Received (tons): 2002, 2003 2002 tons per 2003 tons per 2004 tons per ts Used/Sold (cubic yards) Land Reclamation Daily Landfill Cover	4,294 & 2004 year year year Composted 0 0	1,936 3 2,236 Chipped/Shredded 0
2004 Total Landso	3,446 cape Waste Received (tons): 2002, 2003 2002 tons per 2003 tons per 2004 tons per 2004 tons per ts Used/Sold (cubic yards) Land Reclamation Daily Landfill Cover Final Landfill Cover	4,294 & 2004 year year Composted 0 0 0	1,936 3 2,236 Chipped/Shredded 0 0
2004 Amoun	3,446 cape Waste Received (tons): 2002, 2003 2002 tons per 2003 tons per 2004 tons per ts Used/Sold (cubic yards) Land Reclamation Daily Landfill Cover Final Landfill Cover Landscaping	4,294 & 2004 year year year Composted 0 0 0 150	1,936 3 2,236 Chipped/Shredded 0 0 0 0
2004 Total Landso	3,446 cape Waste Received (tons): 2002, 2003 2002 tons per 2003 tons per 2004 tons per ts Used/Sold (cubic yards) Land Reclamation Daily Landfill Cover Final Landfill Cover Landscaping lication at Agronomic Rates Other	4,294 & 2004 year year year 0 0 150 0 0	1,936 3 2,236 Chipped/Shredded 0 0 0 0 0 0 0
2004 Total Landso	3,446 cape Waste Received (tons): 2002, 2003 2002 tons per 2003 tons per 2004 tons per ts Used/Sold (cubic yards) Land Reclamation Daily Landfill Cover Final Landfill Cover Landscaping lication at Agronomic Rates	4,294 & 2004 year year year 0 0 150 0	1,936 3 2,236 Chipped/Shredded 0 0 0 0 0
2004 Amoun Land App	3,446 cape Waste Received (tons): 2002, 2003 2002 tons per 2003 tons per 2004 tons per ts Used/Sold (cubic yards) Land Reclamation Daily Landfill Cover Final Landfill Cover Landscaping lication at Agronomic Rates Other	4,294 & 2004 year year year 0 0 150 0 0	1,936 3 2,236 Chipped/Shredded 0 0 0 0 0 0 0
2004 Total Landso	3,446 cape Waste Received (tons): 2002, 2003 2002 tons per 2003 tons per 2004 tons per ts Used/Sold (cubic yards) Land Reclamation Daily Landfill Cover Final Landfill Cover Landscaping lication at Agronomic Rates Other	4,294 & 2004 year year year 0 0 150 0 0	1,936 3 2,236 Chipped/Shredded 0 0 0 0 0 0 0
2004 Amoun 2004 Amoun Land App Contacts Owner	2,446 cape Waste Received (tons): 2002, 2003 2002 tons per 2003 tons per 2004 tons per 2004 tons per ts Used/Sold (cubic yards) Land Reclamation Daily Landfill Cover Final Landfill Cover Landscaping lication at Agronomic Rates Other TOTAL	4,294 & 2004 year year year 0 0 0 150 0 150 Operator	1,936 3 2,236 Chipped/Shredded 0 0 0 0 0 0 0
2004 Amoun 2004 Amoun Land App Contacts Owner Village of Ha	2,446 cape Waste Received (tons): 2002, 2003 2002 tons per 2003 tons per 2004 tons per 2004 tons per ts Used/Sold (cubic yards) Land Reclamation Daily Landfill Cover Final Landfill Cover Landscaping lication at Agronomic Rates Other TOTAL	4,294 & 2004 year year year Composted 0 0 150 0 150 0 150 Operator Village of Hazel Crest	1,936 3 2,236 Chipped/Shredded 0 0 0 0 0 0 0
2004 Total Landso 2004 Amoun Land App Contacts Owner Village of Ha Robert L. Pal	2,446 cape Waste Received (tons): 2002, 2003 2002 tons per 2003 tons per 2004 tons per 2004 tons per ts Used/Sold (cubic yards) Land Reclamation Daily Landfill Cover Final Landfill Cover Landscaping lication at Agronomic Rates Other TOTAL zel Crest	4,294 & 2004 year year year Composted 0 0 150 0 150 0 150 Operator Village of Hazel Crest Timothy G. Fassnacht	1,936 3 2,236 Chipped/Shredded 0 0 0 0 0 0 0
2004 Total Landso 2004 Amoun Land App Contacts Owner Village of Ha	ape Waste Received (tons): 2002, 2003 2002 tons per 2003 tons per 2004 tons per 2004 tons per ts Used/Sold (cubic yards) Land Reclamation Daily Landfill Cover Final Landfill Cover Landscaping lication at Agronomic Rates Other TOTAL zel Crest mer h Place	4,294 & 2004 year year year Composted 0 0 150 0 150 0 150 Operator Village of Hazel Crest	1,936 3 2,236 Chipped/Shredded 0 0 0 0 0 0 0 0 0 0

Numicipality Location Location 2222 Oakton St.		Count	y Cook	
N/A N/A			·	
Hours of operation MonFri.: 7 a.m 3 p.m. Grass, leaves Grass, leaves City of Evanston				
Maste Accepted Owner City of Evanston				
Owner Operator City of Evanston Operator Operator City of Evanston				
Operator				
Maximum amounts accepted 10,000 cu. yds. per year.				
	Maximum amo	±	ety of Evansion	
Identification number 0310810013 8-10-90 -		J. T. J. T. J. T. J. T.		
Date/Year Open - Date/Year Closed 8-10-90 - Permit Expires 11-1-08* Facility Inspected By Illinois EPA, Des Plaines Regional Office Permit renewal approved on 11-20-03 for another five years. Illinois EPA, Des Plaines Regional Office Permit renewal approved on 11-20-03 for another five years. Illinois EPA, Des Plaines Regional Office Permit renewal approved on 11-20-03 for another five years. Illinois EPA, Des Plaines Regional Office Permit renewal approved on 11-20-03 for another five years. Illinois EPA, Des Plaines Regional Office Permit renewal approved on 11-20-03 for another five years. Illinois EPA, Des Plaines Regional Office Permit renewal approved on 11-20-03 for another five years. Illinois EPA, Des Plaines Regional Office Permit renewal approved on 11-20-03 for another five years. Illinois EPA, Des Plaines Regional Office Permit renewal approved on 11-20-03 for another five years. Illinois EPA, Des Plaines Regional Office Permit renewal approved on 11-20-03 for another five years. Illinois EPA, Des Plaines Regional Office Permit renewal approved services. Illinois EPA, Des Plaines Regional Office Illinois EPA, Des Plaines Illinois EPA, Des		Identification number	or 0310810013	
Permit Expires 11-1-08*				
Facility Inspected By Illinois EPA, Des Plaines Regional Office		-		
Permit renewal approved on 11-20-03 for another five years. Indicates In		-		
Composed Chipped/Shredde			-	legional Office
Grass Cu. yds. Cu. yds. Cu. yds. Cu. yds.		**		
Cu. yds. Cu. yds. Cu. yds. Cu. yds. Cu. yds.	andscape Was	te Received (cu. yds): 2002, 2003 & 200	4	
1,371		Grass	Leaves	Brush
1,371		•	-	•
Cotal Landscape Waste Received (tons): 2002, 2003 & 2004	2002	476	4,158	0
Cotal Landscape Waste Received (tons): 2002, 2003 & 2004	2003	1,371	6,000	0
2002 tons per year 1,390 2003 tons per year 2,211 2004 tons per year 1,927 2004 tons per year 2,211 2004 tons per year 2,211 2,211 2,211 2,211 2,211 2,211 2,211 2,211 2,211 2,211 2,211 2,211 2,211 2,211 2,211 2,211 2,211	004	300	6,123	0
Composted Chipped/Shreddee				
Composted Chipped/Shredded Land Reclamation 0 0 Daily Landfill Cover 0 0 Final Landfill Cover 0 0 Landscaping 6,423 0 Land Application at Agronomic Rates 0 0 Other 0 0 TOTAL 6,423 0 Also reported accepting woodchips/firewood/logs (128,000 board feet). Contacts Owner Operator City of Evanston Operator		2004 tons ner vea	ı r 1,92	7
Land Reclamation00Daily Landfill Cover00Final Landfill Cover00Landscaping6,4230Land Application at Agronomic Rates00Other00TOTAL6,4230Also reported accepting woodchips/firewood/logs (128,000 board feet).OperatorContactsOperatorCity of Evanston Oavid C. Jennings 100 Ridge Ave.City of Evanston Zeltee Edwards 100 Ridge Ave.		2001 tolls per year		
Daily Landfill Cover00Final Landfill Cover00Landscaping6,4230Land Application at Agronomic Rates00Other00TOTAL6,4230Also reported accepting woodchips/firewood/logs (128,000 board feet).ContactsOperatorCity of Evanston David C. Jennings 100 Ridge Ave.City of Evanston Zeltee Edwards 2100 Ridge Ave.	2004 Amounts V			
Final Landfill Cover 0 0 Landscaping 6,423 0 Land Application at Agronomic Rates 0 0 Other 0 0 TOTAL 6,423 0 Also reported accepting woodchips/firewood/logs (128,000 board feet). Contacts Owner Operator City of Evanston City of Evanston 2 2 2 2 2 2 2 2 2 2 2 2 2 2 2 2 2 2 2	2004 Amounts U			Chipped/Shredded
Land Application at Agronomic Rates00Other00TOTAL6,4230Also reported accepting woodchips/firewood/logs (128,000 board feet).OperatorContactsOperatorCity of Evanston Oavid C. Jennings 100 Ridge Ave.City of Evanston Zeltee Edwards 2100 Ridge Ave.	2004 Amounts V	Used/Sold (cubic yards)	Composted	
Land Application at Agronomic Rates00Other00TOTAL6,4230Also reported accepting woodchips/firewood/logs (128,000 board feet).OperatorContactsOperatorCity of Evanston Oavid C. Jennings 100 Ridge Ave.City of Evanston Zeltee Edwards 2100 Ridge Ave.	2004 Amounts V	Used/Sold (cubic yards) Land Reclamation	Composted 0	0
Land Application at Agronomic Rates 0 0 Other 0 0 TOTAL 6,423 0 Also reported accepting woodchips/firewood/logs (128,000 board feet). Contacts Owner Operator City of Evanston Oavid C. Jennings Zeltee Edwards 100 Ridge Ave. 2100 Ridge Ave.	2004 Amounts V	Used/Sold (cubic yards) Land Reclamation Daily Landfill Cover	Composted 0 0	0
Other 0 0 TOTAL 6,423 0 Also reported accepting woodchips/firewood/logs (128,000 board feet). Contacts Owner Operator City of Evanston Oavid C. Jennings Zeltee Edwards 100 Ridge Ave. 2100 Ridge Ave.	2004 Amounts U	Used/Sold (cubic yards) Land Reclamation Daily Landfill Cover Final Landfill Cover	Composted 0 0 0	0 0 0
TOTAL 6,423 0 Also reported accepting woodchips/firewood/logs (128,000 board feet). Contacts Owner Operator City of Evanston Oavid C. Jennings Zeltee Edwards 100 Ridge Ave. 2100 Ridge Ave.		Used/Sold (cubic yards) Land Reclamation Daily Landfill Cover Final Landfill Cover Landscaping	Composted 0 0 0 6,423	0 0 0 0
Also reported accepting woodchips/firewood/logs (128,000 board feet). Contacts Owner Operator City of Evanston Oavid C. Jennings Zeltee Edwards 100 Ridge Ave. 2100 Ridge Ave.		Used/Sold (cubic yards) Land Reclamation Daily Landfill Cover Final Landfill Cover Landscaping ation at Agronomic Rates	Composted 0 0 0 6,423	0 0 0 0
Contacts Owner Operator City of Evanston Oavid C. Jennings 100 Ridge Ave. City of Evanston 2100 Ridge Ave.		Used/Sold (cubic yards) Land Reclamation Daily Landfill Cover Final Landfill Cover Landscaping ation at Agronomic Rates Other	Composted 0 0 0 6,423 0 0	0 0 0 0 0
Owner Operator City of Evanston Oavid C. Jennings Zeltee Edwards 100 Ridge Ave. 2100 Ridge Ave.	Land Applica	Land Reclamation Daily Landfill Cover Final Landfill Cover Landscaping ation at Agronomic Rates Other	Composted 0 0 0 6,423 0 0 6,423	0 0 0 0 0
City of Evanston Oavid C. Jennings Zeltee Edwards 100 Ridge Ave. Zity of Evanston Zeltee Edwards 2100 Ridge Ave.	Land Applica	Land Reclamation Daily Landfill Cover Final Landfill Cover Landscaping ation at Agronomic Rates Other	Composted 0 0 0 6,423 0 0 6,423	0 0 0 0 0
David C. Jennings Zeltee Edwards 100 Ridge Ave. 2100 Ridge Ave.	Land Applica Also reported ac Contacts	Land Reclamation Daily Landfill Cover Final Landfill Cover Landscaping ation at Agronomic Rates Other	Composted 0 0 0 6,423 0 6,423 board feet).	0 0 0 0 0
David C. Jennings Zeltee Edwards 100 Ridge Ave. 2100 Ridge Ave.	Land Applica	Land Reclamation Daily Landfill Cover Final Landfill Cover Landscaping ation at Agronomic Rates Other	Composted 0 0 0 6,423 0 6,423 board feet).	0 0 0 0 0
100 Ridge Ave. 2100 Ridge Ave.	Land Applica Also reported ac Contacts Owner	Used/Sold (cubic yards) Land Reclamation Daily Landfill Cover Final Landfill Cover Landscaping ation at Agronomic Rates Other TOTAL cepting woodchips/firewood/logs (128,000	Composted 0 0 0 6,423 0 6,423 board feet).	0 0 0 0
	Land Applica Also reported ac Contacts Dwner City of Evanstor	Used/Sold (cubic yards) Land Reclamation Daily Landfill Cover Final Landfill Cover Landscaping ation at Agronomic Rates Other TOTAL cepting woodchips/firewood/logs (128,000)	Composted 0 0 0 6,423 0 6,423 board feet). Operator City of Evanston	0 0 0 0 0
2 847-328-2100 2 847-866-2922	Land Application Also reported ac Contacts Owner City of Evanstor David C. Jenning	Used/Sold (cubic yards) Land Reclamation Daily Landfill Cover Final Landfill Cover Landscaping ation at Agronomic Rates Other TOTAL cepting woodchips/firewood/logs (128,000	Composted 0 0 0 6,423 0 6,423 board feet). Operator City of Evanston Zeltee Edwards	0 0 0 0 0

	County	Kankakee	
	Municipality	Essex	
	Location	13256 W 3000 N. Road	1
	Location 🖀	815-426-2133	
	Hours of operation	MonFri.: 6 a.m 7 p	.m.; Sat.: 6 a.m noon
	Waste Accepted	(additive)*	ee limbs, fresh fruit and vegetable wast
	Owner	Home Star Bank, Land	
kMavimum as	Operator mounts accepted 170,000 cu. yds. per year.	Joyce Farms Recycling	; Inc.
	· · · · · · · · · · · · · · · · · · ·		
Facility Facts		0010077001	
	Identification number	0910355001	
	Date/Year Open - Date/Year Closed	9-12-00 -	
	Permit Expires	9-1-05*	
	Facility Inspected By	Illinois EPA, Des Plain Planning Department	es Regional Office & Kankakee Count
*Renewal of p	permit application still pending.		
Landscape W	Vaste Received (cu. yds): 2002, 2003 & 2004		
	Grass	Leaves	Brush
	cu. yds.	cu. yds.	cu. yds.
2002	66,825	54,075	25,575
			== ;= . =
	61,966	53,632	50,648
2003		34,000	· · · · · · · · · · · · · · · · · · ·
2003 2004	61,966 48,000	34,000 04	50,648
2003 2004	61,966 48,000 ape Waste Received (tons): 2002, 2003 & 20 2002 tons per year	34,000 04 4	50,648 33,000 1,381
2003 2004 Total Lands c	61,966 48,000 ape Waste Received (tons): 2002, 2003 & 20 2002 tons per year 2003 tons per year 2004 tons per year	34,000 04 4	50,648 33,000 1,381 3,109
2003 2004 Fotal Landsc	61,966 48,000 ape Waste Received (tons): 2002, 2003 & 20 2002 tons per year 2003 tons per year	34,000 04 4 4 31	50,648 33,000 1,381 3,109 0,950
2003 2004 Fotal Landsc	61,966 48,000 ape Waste Received (tons): 2002, 2003 & 20 2002 tons per year 2003 tons per year 2004 tons per year	34,000 04 4	50,648 33,000 1,381 3,109
2003 2004 Total Lands c	61,966 48,000 ape Waste Received (tons): 2002, 2003 & 20 2002 tons per year 2003 tons per year 2004 tons per year ts Used/Sold (cubic yards) Land Reclamation	34,000 04 4 4 30 Composted 0	50,648 33,000 1,381 3,109 0,950 Chipped/Shredded
2003 2004 Total Lands c	61,966 48,000 ape Waste Received (tons): 2002, 2003 & 20 2002 tons per year 2003 tons per year 2004 tons per year ts Used/Sold (cubic yards) Land Reclamation Daily Landfill Cover	34,000 04 4 4 50 Composted 0 0	50,648 33,000 1,381 3,109 0,950 Chipped/Shredded 0
2003 2004 Total Landsc	61,966 48,000 ape Waste Received (tons): 2002, 2003 & 20 2002 tons per year 2003 tons per year 2004 tons per year ts Used/Sold (cubic yards) Land Reclamation Daily Landfill Cover Final Landfill Cover	34,000 04 4 4: 30 Composted 0 0 0	50,648 33,000 1,381 3,109 0,950 Chipped/Shredded 0 0
2003 2004 Total Landsc	61,966 48,000 ape Waste Received (tons): 2002, 2003 & 20 2002 tons per year 2003 tons per year 2004 tons per year 2004 tons per year Land Reclamation Daily Landfill Cover Final Landfill Cover Landscaping	34,000 04 4 4 30 Composted 0 0 0 13,414	50,648 33,000 1,381 3,109 0,950 Chipped/Shredded 0 0
2003 2004 Total Landsc	61,966 48,000 ape Waste Received (tons): 2002, 2003 & 20 2002 tons per year 2003 tons per year 2004 tons per year 2004 tons per year Land Reclamation Daily Landfill Cover Final Landfill Cover Landscaping lication at Agronomic Rates	34,000 04 4 4 30 Composted 0 0 13,414 0	50,648 33,000 1,381 3,109 0,950 Chipped/Shredded 0 0 0
2003 2004 Total Landsc	61,966 48,000 ape Waste Received (tons): 2002, 2003 & 20 2002 tons per year 2003 tons per year 2004 tons per year 2004 tons per year Land Reclamation Daily Landfill Cover Final Landfill Cover Landscaping	34,000 04 4 4 30 Composted 0 0 0 13,414	50,648 33,000 1,381 3,109 0,950 Chipped/Shredded 0 0
2003 2004 Total Landsc	61,966 48,000 ape Waste Received (tons): 2002, 2003 & 20 2002 tons per year 2003 tons per year 2004 tons per year 2004 tons per year Land Reclamation Daily Landfill Cover Final Landfill Cover Landscaping lication at Agronomic Rates	34,000 04 4 4 30 Composted 0 0 13,414 0	50,648 33,000 1,381 3,109 0,950 Chipped/Shredded 0 0 0
2003 2004 Total Landsc 2004 Amount	61,966 48,000 ape Waste Received (tons): 2002, 2003 & 20 2002 tons per year 2003 tons per year 2004 tons per year 2004 tons per year ts Used/Sold (cubic yards) Land Reclamation Daily Landfill Cover Final Landfill Cover Landscaping lication at Agronomic Rates Other	34,000 04 4 4 30 Composted 0 0 13,414 0 0	50,648 33,000 1,381 3,109 0,950 Chipped/Shredded 0 0 0 0 0 0 0
2003 2004 Total Landso 2004 Amount Land App	61,966 48,000 ape Waste Received (tons): 2002, 2003 & 20 2002 tons per year 2003 tons per year 2004 tons per year 2004 tons per year ts Used/Sold (cubic yards) Land Reclamation Daily Landfill Cover Final Landfill Cover Landscaping lication at Agronomic Rates Other	34,000 04 4 4 30 Composted 0 0 13,414 0 0	50,648 33,000 1,381 3,109 0,950 Chipped/Shredded 0 0 0 0 0 0 0 0
2003 2004 Total Landso 2004 Amount Land App Contacts Owner	61,966 48,000 ape Waste Received (tons): 2002, 2003 & 20 2002 tons per year 2003 tons per year 2004 tons per year 2004 tons per year ts Used/Sold (cubic yards) Land Reclamation Daily Landfill Cover Final Landfill Cover Landscaping lication at Agronomic Rates Other TOTAL	34,000 04 4 4 30 Composted 0 0 13,414 0 13,414 Operator	50,648 33,000 1,381 3,109 0,950 Chipped/Shredded 0 0 0 0
2003 2004 Total Landso 2004 Amount Land App Contacts Owner Home Star Ba	ape Waste Received (tons): 2002, 2003 & 20 2002 tons per year 2003 tons per year 2004 tons per year 2004 tons per year st Used/Sold (cubic yards) Land Reclamation Daily Landfill Cover Final Landfill Cover Landscaping lication at Agronomic Rates Other TOTAL	34,000 04 4 4 30 Composted 0 0 13,414 0 13,414 Operator Joyce Farms Recycling	50,648 33,000 1,381 3,109 0,950 Chipped/Shredded 0 0 0 0 0
2003 2004 Total Landso 2004 Amount Land App Contacts Owner Home Star Ba Jacklene Sue	61,966 48,000 ape Waste Received (tons): 2002, 2003 & 20 2002 tons per year 2003 tons per year 2004 tons per year 2004 tons per year ts Used/Sold (cubic yards) Land Reclamation Daily Landfill Cover Final Landfill Cover Landscaping lication at Agronomic Rates Other TOTAL	34,000 04 4 4 30 Composted 0 0 13,414 0 13,414 Operator	50,648 33,000 1,381 3,109 0,950 Chipped/Shredded 0 0 0 0
2003 2004 Total Landso 2004 Amount Land App Contacts Owner	61,966 48,000 ape Waste Received (tons): 2002, 2003 & 20 2002 tons per year 2003 tons per year 2004 tons per year 2004 tons per year ts Used/Sold (cubic yards) Land Reclamation Daily Landfill Cover Final Landfill Cover Landscaping lication at Agronomic Rates Other TOTAL ank, Land Trust #883 Bruhn lustrial Dr. 60915	34,000 04 4 4 30 Composted 0 0 13,414 0 13,414 Operator Joyce Farms Recycling Patrick J. Joyce	50,648 33,000 1,381 3,109 0,950 Chipped/Shredded 0 0 0 0 0

Со	unty Lake	
Municip		
Loca		
Locatio		~ -
Hours of opera Waste Acce		n.; Sat.: 7 a.m noon
	wner Village of Lake Bluff	
Oper	<u> </u>	
For City of Lake Bluff residents only. New operator a		ccepted 6,800 cu. yds. per year.
Facility Facts		
Identification nur	nber 0970750002	
Date/Year Open - Date/Year Cl	losed 4-2-90 -	
Permit Ex		
Facility Inspecte		s Regional Office & Lake County
racinty inspecte	Health Department	s Regional Office & Lake County
Permit renewal approved 6-25-02 for five more years.	coomic c opinionic	
Landscape Waste Received (cu. yds): 2002, 2003 & 2	2004	
Grass	Leaves	Brush
cu. yds.	cu. yds.	cu. yds.
2002 1,331	0	444
2003 694	1,945	231
2004 0	2,005	0
2002 tons per	year	599
Fotal Landscape Waste Received (tons): 2002, 2003 2002 tons per 2003 tons per 2004 tons per	year year	599 701 401
2002 tons per 2003 tons per 2004 tons per	year year	701
2002 tons per 2003 tons per	year year	701
2002 tons per 2003 tons per 2004 tons per	year year year	701 401
2002 tons per 2003 tons per 2004 tons per 2004 Amounts Used/Sold (cubic yards)	year year Year Composted	701 401 Chipped/Shredded
2002 tons per 2003 tons per 2004 tons per 2004 Amounts Used/Sold (cubic yards) Land Reclamation	year year year Composted 0	701 401 Chipped/Shredded 0
2002 tons per 2003 tons per 2004 tons per 2004 Amounts Used/Sold (cubic yards) Land Reclamation Daily Landfill Cover Final Landfill Cover	year year year Composted 0 0 0	701 401 Chipped/Shredded 0 0
2002 tons per 2003 tons per 2004 tons per 2004 Amounts Used/Sold (cubic yards) Land Reclamation Daily Landfill Cover Final Landfill Cover Landscaping	year year year Composted 0 0	701 401 Chipped/Shredded 0 0 0
2002 tons per 2003 tons per 2004 tons per 2004 Amounts Used/Sold (cubic yards) Land Reclamation Daily Landfill Cover Final Landfill Cover Landscaping Land Application at Agronomic Rates	year year year Composted 0 0 0 1,100 0	701 401 Chipped/Shredded 0 0 0 0 0 0
2002 tons per 2003 tons per 2004 tons per 2004 Amounts Used/Sold (cubic yards) Land Reclamation Daily Landfill Cover Final Landfill Cover Landscaping Land Application at Agronomic Rates Other	year year year Composted 0 0 0 1,100 0 0	701 401 Chipped/Shredded 0 0 0 0 0 0 0 0
2002 tons per 2003 tons per 2004 tons per 2004 Amounts Used/Sold (cubic yards) Land Reclamation Daily Landfill Cover Final Landfill Cover Landscaping Land Application at Agronomic Rates	year year year Composted 0 0 0 1,100 0	701 401 Chipped/Shredded 0 0 0 0 0 0
2002 tons per 2003 tons per 2004 tons per 2004 Amounts Used/Sold (cubic yards) Land Reclamation Daily Landfill Cover Final Landfill Cover Landscaping Land Application at Agronomic Rates Other TOTAL	year year year Composted 0 0 0 1,100 0 0	701 401 Chipped/Shredded 0 0 0 0 0 0 0 0
2002 tons per 2003 tons per 2004 tons per 2004 Amounts Used/Sold (cubic yards) Land Reclamation Daily Landfill Cover Final Landfill Cover Landscaping Land Application at Agronomic Rates Other TOTAL	year year year Composted 0 0 0 1,100 0 1,100 1,100	701 401 Chipped/Shredded 0 0 0 0 0 0 0 0
2002 tons per 2003 tons per 2004 tons per 2004 Amounts Used/Sold (cubic yards) Land Reclamation Daily Landfill Cover Final Landfill Cover Landscaping Land Application at Agronomic Rates Other TOTAL	year year year Composted 0 0 0 1,100 0 0	701 401 Chipped/Shredded 0 0 0 0 0 0 0 0
2002 tons per 2003 tons per 2004 tons per 2004 Amounts Used/Sold (cubic yards) Land Reclamation Daily Landfill Cover Final Landfill Cover Landscaping Land Application at Agronomic Rates Other TOTAL	year year year Composted 0 0 0 1,100 0 1,100 1,100	701 401 Chipped/Shredded 0 0 0 0 0 0 0 0
2002 tons per 2003 tons per 2004 tons per 2004 Amounts Used/Sold (cubic yards) Land Reclamation Daily Landfill Cover Final Landfill Cover Landscaping Land Application at Agronomic Rates Other TOTAL Contacts Owner Village of Lake Bluff Kent S. Street	year year year Composted 0 0 0 1,100 0 1,100 1,100 Operator DK Organics LLC Thomas R. Scheidt	701 401 Chipped/Shredded 0 0 0 0 0 0 0 0
2002 tons per 2003 tons per 2004 tons per 2004 Amounts Used/Sold (cubic yards) Land Reclamation Daily Landfill Cover Final Landfill Cover Landscaping Land Application at Agronomic Rates Other TOTAL Contacts Owner Village of Lake Bluff	year year year Composted 0 0 0 1,100 0 1,100 1,100 Operator DK Organics LLC	701 401 Chipped/Shredded 0 0 0 0 0 0 0 0

Lake Forest Recycling & Compost Center (Active)

County	Lake
Municipality	Lake Forest
Location	Route 60; 1381 W. Kennedy Road
Location 2	N/A
Hours of operation	SunSat.: 7 a.m 7 p.m.
Waste Accepted	Grass, leaves, brush*
Owner	City of Lake Forest
Operator	DK Organics LLC

^{*}Maximum amounts accepted 20,000 cu. yds. per year. For City of Lake Forest residents only. New operator as of 5-1-03. Joint operation with the City.

Facility Facts

Identification number	0970800005
Date/Year Open - Date/Year Closed	1993 -
Permit Expires	8-01-07*
Facility Inspected By	Illinois EPA, Des Plaines Regional Office & Lake County Health Department

^{*}Permit renewed on 8-26-02 for five more years.

Landscape Waste Received (cu. yds): 2002, 2003 & 2004

	Grass	Leaves	Brush
	cu. yds.	cu. yds.	cu. yds.
2002	4,649	6,166	2,981
2003	6,434	6,226	3,911
2004	4,416	6,681	2,775

Total Landscape Waste Received (tons): 2002, 2003 & 2004		
2002 tons per year	3,540	
2003 tons per year	4,405	
2004 tons per year	3,519	

2004 Amounts Used/Sold (cubic yards)

	Composted	Chipped/Shredded
Land Reclamation	0	0
Daily Landfill Cover	0	0
Final Landfill Cover	0	0
Landscaping	5,800	0
Land Application at Agronomic Rates	0	0
Other	0	0
TOTAL	5,800	0

Contacts

Owner Operator

City of Lake Forest Tom Naatz 220 E. Deer Path Lake Forest, IL 60045 8 847-615-4218 DK Organics LLC Thomas R. Scheidt 725 N. Skokie Highway Lake Bluff, IL 60044 847-234-5499

County	Cook	
Municipality	Chicago	
Location	1220 E. 138th St.	
Location 🖀	708-720-5100	
Hours of operation	MonSat.: 5:30 a.m	5:30 p.m.
Waste Accepted	Grass, leaves, brush*	
Owner	MCM Land Co.**	T. D. J
Operator 1204 000	Land and Lakes Yard	Waste Reclamation Inc.**
Maximum amounts accepted 384,000 cu. yds. per year.		
Facility Facts		
Identification number	0316000005	
Date/Year Open - Date/Year Closed	2-23-90 -	
Permit Expires	2-15-08*	
Facility Inspected By	Illinois EPA, Des Plair	es Regional Office & Chicago
	Department of Environ	
Permit renewed on 7-18-03 for five more years.		
Landscape Waste Received (cu. yds): 2002, 2003 & 2004		
Grass	Leaves	Brush
cu. yds.	cu. yds.	cu. yds.
2002 0	0	0
2003 0	0	0
2004 0	0	0
Components of the waste system were not itemized.		
Total Landscape Waste Received (tons): 2002, 2003 & 200	<u>/</u>	
- · · · · · · · · · · · · · · · · · · ·	-	0
2002 tons per year		0
2003 tons per year		4,157
2004 tons per year		148
2004 tons per year		148
2004 tons per year 2004 Amounts Used/Sold (cubic yards)		148
2004 Amounts Used/Sold (cubic yards)	Composted	
2004 Amounts Used/Sold (cubic yards)	Composted 0	Chipped/Shreddec
2004 Amounts Used/Sold (cubic yards) Land Reclamation	0	Chipped/Shreddeo
2004 Amounts Used/Sold (cubic yards) Land Reclamation Daily Landfill Cover	0	Chipped/Shredded 0 0
2004 Amounts Used/Sold (cubic yards) Land Reclamation Daily Landfill Cover Final Landfill Cover	0 0 0	Chipped/Shredded 0 0 0
Land Reclamation Daily Landfill Cover Final Landfill Cover Landscaping	0 0 0 0	Chipped/Shredded 0 0 0 0
2004 Amounts Used/Sold (cubic yards) Land Reclamation Daily Landfill Cover Final Landfill Cover	0 0 0	Chipped/Shredded 0 0 0
Land Reclamation Daily Landfill Cover Final Landfill Cover Landscaping	0 0 0 0	Chipped/Shredded 0 0 0 0
Land Reclamation Daily Landfill Cover Final Landfill Cover Landscaping Land Application at Agronomic Rates	0 0 0 0	Chipped/Shredded 0 0 0 0 0 0
Land Reclamation Daily Landfill Cover Final Landfill Cover Landscaping Land Application at Agronomic Rates Other	0 0 0 0 0	Chipped/Shredded 0 0 0 0 0 0 0 0
Land Reclamation Daily Landfill Cover Final Landfill Cover Landscaping Land Application at Agronomic Rates Other TOTAL	0 0 0 0 0	Chipped/Shredded 0 0 0 0 0 0 0 0
Land Reclamation Daily Landfill Cover Final Landfill Cover Landscaping Land Application at Agronomic Rates Other TOTAL	0 0 0 0 0 0	Chipped/Shredded 0 0 0 0 0 0 0 0
Land Reclamation Daily Landfill Cover Final Landfill Cover Landscaping Land Application at Agronomic Rates Other TOTAL	0 0 0 0 0	Chipped/Shredded 0 0 0 0 0 0 0 0
Land Reclamation Daily Landfill Cover Final Landfill Cover Landscaping Land Application at Agronomic Rates Other TOTAL Contacts Owner MCM Land Co.**	0 0 0 0 0 0 0	Chipped/Shredded 0 0 0 0 0 0 0 0
Land Reclamation Daily Landfill Cover Final Landfill Cover Landscaping Land Application at Agronomic Rates Other TOTAL Contacts Owner MCM Land Co.** James Cowhey, Jr.	0 0 0 0 0 0 0 0 0 0 0 Operator Land and Lakes Yard W James J. Cowhey, Jr.	Chipped/Shredded 0 0 0 0 0 0 0 0 0 0 0 0 0 0 0 0 0
Land Reclamation Daily Landfill Cover Final Landfill Cover Landscaping Land Application at Agronomic Rates Other TOTAL Contacts Owner MCM Land Co.**	0 0 0 0 0 0 0 0 0 0 Operator Land and Lakes Yard W	Chipped/Shredded 0 0 0 0 0 0 0 0 0 0 0 0 0 0 0 0 0

**A subsidiary of Land and Lakes Company.

County	Lake	
Municipality	Deerfield	
Location	21488 N. Milwaukee	
Location 2	708-720-5100	
Hours of operation	MonSat.: 5:30 a.m	
Waste Accepted	Grass, leaves, brush, tre	
Owner Operator	Prairie Recreational De	Vaste Reclamation Inc.**
*AKA Land and Lakes #5 Compost Facility. ***Maximum an		
Facility Facts	iounts accepted 50 1,000 et	yas. per year.
Identification number	0978120004	
Date/Year Open - Date/Year Closed	4-2-90 -	
Permit Expires	11-1-07*	
Facility Inspected By		es Regional Office & Lake County
*D	Health Department	
*Permit renewed on 12-16-02 for five more years.		
Landscape Waste Received (cu. yds): 2002, 2003 & 2004		
Grass	Leaves	Brush
cu. yds.	cu. yds.	cu. yds.
2002 0	0	0
2003 0	0	0
2004 0	0	0
Components of waste stream were not itemized.		
Total Landscape Waste Received (tons): 2002, 2003 & 200	4	
2002 tons per year	27	7,662
2003 tons per year	28	3,562
2004 tons per year	27	7,499
Operator used conversion factor of 500 pounds per cubic yard	for all components.	
2004 Amounts Used/Sold (cubic yards)		
	Composted	Chipped/Shredded
Land Reclamation	()	()
	0	0
Daily Landfill Cover	-	
Final Landfill Cover	0	0
Landscaping	34,878	0
Land Application at Agronomic Rates	0	0
Other	0	1,058
TOTAL	34,878	1,058
Other classified as Woodchips.		,
other etassified as woodemps.		
Contacts		
	Operator	
Contacts Owner	Operator	
Owner Prairie Recreational Development Inc.	Land and Lakes Yard W	aste Reclamation Inc.**
Owner Prairie Recreational Development Inc. James J. Cowhey, Jr.	Land and Lakes Yard W James J. Cowhey, Jr.	
Owner Prairie Recreational Development Inc.	Land and Lakes Yard W	vay, P.O. Box 778

^{**}A subsidiary of Land and Lakes Company.

Land & Lakes/Willow Ranch Compo	Will	•
County Municipality	Romeoville	
Location	1371 N. Joliet Road	
Location 2	708-720-5100	
Hours of operation		.m.; Sat.: 5 a.m 3:30 p.m.
Waste Accepted	Grass, leaves, brush,tre	ee limbs*
Owner		Association, Trust #2624-EG
Operator	Land and Lakes Yard V	Waste Reclamation Inc.**
*Maximum amounts accepted 256,000 cu. yds. per year.		
Facility Facts		
Identification number	1978030003	
Date/Year Open - Date/Year Closed	4-2-90 -	
Permit Expires	9-1-07*	
Facility Inspected By	Illinois EPA, Des Plair	es Regional Office & Will County Land
· · · ·	Use Department, Wast	
*Permit renewed on 12-16-02 for five more years.		
Landscape Waste Received (cu. yds): 2002, 2003 & 2004		
Grass	Leaves	Brush
cu. yds.	cu. yds.	cu. yds.
2002 0	0	0
2003 0	0	0
2004 0	0	0
*Landscape waste components not itemized.		
Total Landscape Waste Received (tons): 2002, 2003 & 200	04	
• • • • • •		5,959
2002 tons per year		<u>'</u>
2003 tons per year		9,799
2004 tons per year	1	3,597
2004 Amounts Used/Sold (cubic yards)		
	Composted	Chipped/Shredded
Land Reclamation	0	0
Daily Landfill Cover	0	0
Final Landfill Cover	0	0
Landscaping	12,149	0
	12,147	
	0	Λ
Land Application at Agronomic Rates	0	0
Land Application at Agronomic Rates Other	0	0
Land Application at Agronomic Rates	-	
Land Application at Agronomic Rates Other TOTAL	0	0
Land Application at Agronomic Rates Other TOTAL Contacts	0 12,149	0
Land Application at Agronomic Rates Other TOTAL	0	0
Land Application at Agronomic Rates Other TOTAL Contacts	0 12,149 Operator	0
Land Application at Agronomic Rates Other TOTAL Contacts Owner LaSalle Bank National Association, Trust #2624-EG Dorothy Denning	0 12,149 Operator Land and Lakes Yard W James J. Cowhey, Jr.	0 0
Land Application at Agronomic Rates Other TOTAL Contacts Owner	0 12,149 Operator Land and Lakes Yard W	0 0 Vaste Reclamation Inc.**

**A subsidiary of Land and Lakes Company.

I DV Commont (Classed)			
LDK Compost* (Closed)			
	County	Lake	
	Municipality	Lake Bluff	
	Location	30120 N. Skokie Hwy.	
	Location 2	N/A N/A	
I	Iours of operation Waste Accepted	Grass, leaves, brush	
	Owner	MBL Development	
	Operator	DK Recycling Systems	Inc **
*Also known as DK-Lenzini Compost Si		DK Recycling Bysteins	me.
Facility Facts			
	tification number	0971250014	
Date/Year Open -		7-26-89 - 1-31-03	
Dute, I cui open	Permit Expires	N/A	
East	cility Inspected By	·	es Regional Office & Lake County
rac	mity inspected by	Health Department	es Regional Office & Lake County
*Site ceased accepting waste in Oct. 2002	Certificate of Closur	•	
, ,		c issued Jan. 51, 2005.	
Landscape Waste Received (cu. yds): 2	3002, 2003 & 2004	T	
Grass		Leaves	Brush
cu. yds. 2002 17.872		cu. yds.	cu. yds.
.,		4,814	10,772
2003 0		0	0
2004 0		0	0
Total Landscape Waste Received (tons)	: 2002, 2003 & 2004		
	2002 tons per year	9	9,728
2	2002 tons per year 2003 tons per year	(9,728 0
2	2002 tons per year		,
	2002 tons per year 2003 tons per year	9	0
	2002 tons per year 2003 tons per year		0
	2002 tons per year 2003 tons per year 2004 tons per year	omposted	0
	2002 tons per year 2003 tons per year 2004 tons per year		0 0
2004 Amounts Used/Sold (cubic yards)	2002 tons per year 2003 tons per year 2004 tons per year Con	omposted	0 0 Chipped/Shredded
2004 Amounts Used/Sold (cubic yards) Land Reclamatio	2002 tons per year 2003 tons per year 2004 tons per year Con	composted 0	Chipped/Shredded 0
2004 Amounts Used/Sold (cubic yards) Land Reclamatic Daily Landfill Cove	2002 tons per year 2003 tons per year 2004 tons per year Con	Composted 0 0	Chipped/Shredded 0 0
2004 Amounts Used/Sold (cubic yards) Land Reclamatic Daily Landfill Cove	2002 tons per year 2003 tons per year 2004 tons per year Con er	Composted 0 0 0	Chipped/Shredded 0 0 0
2004 Amounts Used/Sold (cubic yards) Land Reclamatic Daily Landfill Cove Final Landfill Cove	2002 tons per year 2003 tons per year 2004 tons per year Con er er	0 0 0 0	0 0 Chipped/Shredded 0 0 0
2004 Amounts Used/Sold (cubic yards) Land Reclamatic Daily Landfill Cove Final Landfill Cove Landscapin Land Application at Agronomic Rat	2002 tons per year 2003 tons per year 2004 tons per year Com er er er ag	0 0 0 0 0	0 0 Chipped/Shredded 0 0 0
2004 Amounts Used/Sold (cubic yards) Land Reclamatic Daily Landfill Cove Final Landfill Cove Landscapir Land Application at Agronomic Rat	2002 tons per year 2003 tons per year 2004 tons per year Com er er er ag	0 0 0 0 0 0	0 0 Chipped/Shredded 0 0 0 0 0 0 0 0 0
2004 Amounts Used/Sold (cubic yards) Land Reclamatic Daily Landfill Cove Final Landfill Cove Landscapin Land Application at Agronomic Rat Othe	2002 tons per year 2003 tons per year 2004 tons per year Com er er er ag	0 0 0 0 0 0	0 0 Chipped/Shredded 0 0 0 0 0 0 0 0 0
2004 Amounts Used/Sold (cubic yards) Land Reclamatic Daily Landfill Cove Final Landfill Cove Landscapin Land Application at Agronomic Rat Othe TOTA	2002 tons per year 2003 tons per year 2004 tons per year Com er er er ag	0 0 0 0 0 0 0	0 0 Chipped/Shredded 0 0 0 0 0 0 0 0 0
2004 Amounts Used/Sold (cubic yards) Land Reclamatic Daily Landfill Cove Final Landfill Cove Landscapin Land Application at Agronomic Rat Othe TOTA Contacts Owner	2002 tons per year 2003 tons per year 2004 tons per year Com er er er ag	0 0 0 0 0 0 0 0 0	Chipped/Shredded 0 0 0 0 0 0 0 0 0 0 0 0
2004 Amounts Used/Sold (cubic yards) Land Reclamatic Daily Landfill Cove Final Landfill Cove Landscapin Land Application at Agronomic Rat Othe TOTA Contacts Owner MBL Development	2002 tons per year 2003 tons per year 2004 tons per year Com er er er ag	Omposted 0 0 0 0 0 0 0 0 Omposted Ompo	Chipped/Shredded 0 0 0 0 0 0 0 0 0 0 0 0
2004 Amounts Used/Sold (cubic yards) Land Reclamatic Daily Landfill Cove Final Landfill Cove Landscapin Land Application at Agronomic Rat Othe TOTA Contacts Owner MBL Development L. Robert Lenzini	2002 tons per year 2003 tons per year 2004 tons per year Com er er er ag	Omposted 0 0 0 0 0 0 0 0 Omposted Ompo	Chipped/Shredded 0 0 0 0 0 0 0 0 0 0 0 0 0 0 0 0 0
2004 Amounts Used/Sold (cubic yards) Land Reclamatic Daily Landfill Cove Final Landfill Cove Landscapin Land Application at Agronomic Rat Othe TOTA Contacts Owner MBL Development L. Robert Lenzini 200 Industrial Drive	2002 tons per year 2003 tons per year 2004 tons per year Com er er er ag	Omposted 0 0 0 0 0 0 0 0 0 Omposited 0 0 0 0 1 Omposited 0 0 0 0 1 Omposited 0 0 0 0 1 Omposited 0 0 0 0 0 1 Omposited 0 0 0 0 0 0 0 0 0 0 0 0 0 0 0 0 0 0 0	Chipped/Shredded 0 0 0 0 0 0 0 0 0 0 0 0 0 0 0 0 0
2004 Amounts Used/Sold (cubic yards) Land Reclamatic Daily Landfill Cove Final Landfill Cove Landscapin Land Application at Agronomic Rat Othe TOTA Contacts Owner MBL Development L. Robert Lenzini	2002 tons per year 2003 tons per year 2004 tons per year Com er er er ag	Omposted 0 0 0 0 0 0 0 0 Omposted Ompo	Chipped/Shredded 0 0 0 0 0 0 0 0 0 0 0 0 0 0 0 0 0

**Company no longer exists.

	County	Kankakee	
	Municipality	Kankakee	
	Location	3200 E. Court Street	
	Location 2	815-933-0472	
	Hours of operation	MonFri.: 7 a.m 3 p.	m.
	Waste Accepted	Brush	
	Owner	City of Kankakee, Dept	. of Public Works
	Operator	City of Kankakee, Dept	. of Public Works
Facility Facts			
	Identification number	0918045001	
	Date/Year Open - Date/Year Closed	3-18-98 -	
	Permit Expires	3-01-08*	
	Facility Inspected By	Illinois EPA, Des Plaine Planning Department	es Regional Office & Kankakee Count
*Permit was renew	yed on 4-29-03 for five more years.		
Landscape Waste	Received (cu. yds): 2002, 2003 & 2004		
	Grass	Leaves	Brush
	cu. yds.	cu. yds.	cu. yds.
2002	0	0	14,334
2003	0	0	15,188
	0 at compared	0	15,635
Chipped brush is n	*		15,635
Chipped brush is n	ot composted	14	2,150
Chipped brush is n	ot composted Waste Received (tons): 2002, 2003 & 200	14	
Chipped brush is n	ot composted Waste Received (tons): 2002, 2003 & 200 2002 tons per year	2 2	2,150
Chipped brush is n Fotal Landscape	waste Received (tons): 2002, 2003 & 200 2002 tons per year 2003 tons per year	2 2	2,150
Chipped brush is n Fotal Landscape	Waste Received (tons): 2002, 2003 & 200 2002 tons per year 2003 tons per year 2004 tons per year ed/Sold (cubic yards)	2 2	2,150
Chipped brush is n Fotal Landscape	Waste Received (tons): 2002, 2003 & 200 2002 tons per year 2003 tons per year 2004 tons per year ed/Sold (cubic yards)	2 2 2	2,150 2,278 2,345
Chipped brush is n Fotal Landscape	Waste Received (tons): 2002, 2003 & 200 2002 tons per year 2003 tons per year 2004 tons per year ed/Sold (cubic yards)	Composted	2,150 2,278 2,345 Chipped/Shredded
Chipped brush is n Fotal Landscape	Waste Received (tons): 2002, 2003 & 200 2002 tons per year 2003 tons per year 2004 tons per year ed/Sold (cubic yards) Land Reclamation Daily Landfill Cover	Composted 0 0	2,150 2,278 2,345 Chipped/Shredded 0
Chipped brush is n Fotal Landscape	Waste Received (tons): 2002, 2003 & 200 2002 tons per year 2003 tons per year 2004 tons per year ed/Sold (cubic yards) Land Reclamation Daily Landfill Cover Final Landfill Cover	Composted 0 0 0	2,150 2,278 2,345 Chipped/Shredded 0 0
Chipped brush is n Fotal Landscape 2004 Amounts Us	Waste Received (tons): 2002, 2003 & 200 2002 tons per year 2003 tons per year 2004 tons per year ed/Sold (cubic yards) Land Reclamation Daily Landfill Cover Final Landfill Cover Landscaping	Composted 0 0 0 0	2,150 2,278 2,345 Chipped/Shredded 0 0 0 4,065
Chipped brush is n Total Landscape 2004 Amounts Us	Waste Received (tons): 2002, 2003 & 200 2002 tons per year 2003 tons per year 2004 tons per year ed/Sold (cubic yards) Land Reclamation Daily Landfill Cover Final Landfill Cover Landscaping ion at Agronomic Rates	Composted 0 0 0 0 0	2,150 2,278 2,345 Chipped/Shredded 0 0 4,065 0
Chipped brush is n Total Landscape 2004 Amounts Us	Waste Received (tons): 2002, 2003 & 200 2002 tons per year 2003 tons per year 2004 tons per year ed/Sold (cubic yards) Land Reclamation Daily Landfill Cover Final Landfill Cover Landscaping ion at Agronomic Rates Other	Composted 0 0 0 0 0 0 0	2,150 2,278 2,345 Chipped/Shredded 0 0 4,065 0 0
Chipped brush is n Total Landscape 2004 Amounts Us	Waste Received (tons): 2002, 2003 & 200 2002 tons per year 2003 tons per year 2004 tons per year ed/Sold (cubic yards) Land Reclamation Daily Landfill Cover Final Landfill Cover Landscaping ion at Agronomic Rates	Composted 0 0 0 0 0	2,150 2,278 2,345 Chipped/Shredded 0 0 4,065 0
Chipped brush is n Total Landscape 2004 Amounts Us Land Applicati	Waste Received (tons): 2002, 2003 & 200 2002 tons per year 2003 tons per year 2004 tons per year ed/Sold (cubic yards) Land Reclamation Daily Landfill Cover Final Landfill Cover Landscaping ion at Agronomic Rates Other	Composted 0 0 0 0 0 0 0	2,150 2,278 2,345 Chipped/Shredded 0 0 4,065 0 0
Chipped brush is n Total Landscape 2004 Amounts Us Land Applicati Contacts	Waste Received (tons): 2002, 2003 & 200 2002 tons per year 2003 tons per year 2004 tons per year ed/Sold (cubic yards) Land Reclamation Daily Landfill Cover Final Landfill Cover Landscaping ion at Agronomic Rates Other	Composted 0 0 0 0 0 0 0	2,150 2,278 2,345 Chipped/Shredded 0 0 4,065 0 0
Contacts Owner	Waste Received (tons): 2002, 2003 & 200 2002 tons per year 2003 tons per year 2004 tons per year ed/Sold (cubic yards) Land Reclamation Daily Landfill Cover Final Landfill Cover Landscaping ion at Agronomic Rates Other TOTAL	Composted 0 0 0 0 0 0 0 0 O O O O O O O O O O O	2,150 2,278 2,345 Chipped/Shredded 0 0 4,065 0 4,065
Contacts Cotal Candacape Land Applicati Contacts Cowner City of Kankakee,	Waste Received (tons): 2002, 2003 & 200 2002 tons per year 2003 tons per year 2004 tons per year ed/Sold (cubic yards) Land Reclamation Daily Landfill Cover Final Landfill Cover Landscaping ion at Agronomic Rates Other	Composted 0 0 0 0 0 0 0 0 Operator City of Kankakee, Dept.	2,150 2,278 2,345 Chipped/Shredded 0 0 4,065 0 4,065
2004 Amounts Us Land Applicati Contacts Owner	Waste Received (tons): 2002, 2003 & 200 2002 tons per year 2003 tons per year 2004 tons per year ed/Sold (cubic yards) Land Reclamation Daily Landfill Cover Final Landfill Cover Landscaping ion at Agronomic Rates Other TOTAL	Composted 0 0 0 0 0 0 0 O O O O O O O O O O O O	2,150 2,278 2,345 Chipped/Shredded 0 0 4,065 0 4,065
Contacts Owner City of Kankakee, Bert Dear	Waste Received (tons): 2002, 2003 & 200 2002 tons per year 2003 tons per year 2004 tons per year ed/Sold (cubic yards) Land Reclamation Daily Landfill Cover Final Landfill Cover Landscaping ion at Agronomic Rates Other TOTAL Dept. of Public Works	Composted 0 0 0 0 0 0 0 0 Operator City of Kankakee, Dept.	2,150 2,278 2,345 Chipped/Shredded 0 0 4,065 0 4,065

	(County McHenry	
	Munic	<u> </u>	
		ocation 28955 W. Route 173-	В
		ion 2 847-395-3313	
	Hours of ope		p.m.
	Waste Ac	cepted Grass, leaves, brush,	organics**
		Owner Thelen Sand & Grave	
		Thelen Sand & Grave	
	this fact sheet is for Site #1 only. **	Total volume of landscape waste	accepted shall not exceed 250,000 cu yds
Facility Facts			
	Identification n		
	Date/Year Open - Date/Year		
	Permit E	Expires 2-1-10	
	Facility Inspec	ted By Illinois EPA, Des Pla Health Department	ines Regional Office & McHenry County
Site #2, at same Site #3 accepts		t number 1997-055-DE/OP, issue	d 6-4-97, renewed 5-18-00, is inactive.
	ste Received (cu. yds): 2002, 2003 &	& 2004	
	Grass	Leaves	Brush
	cu. yds.	cu. yds.	cu. yds.
2002	61,730	68,900	10,485
2003	84,179	48,116	8,807
2004	97,510	62,007	14,097
Fotal Landsca	pe Waste Received (tons): 2002, 200	03 & 2004	
	2002 tons pe	er vear	40,045
	- _	71 J UU 2	<u> </u>
	2003 tons pe		44,616
		er year	44,616 53,521
2004 Amounts	2003 tons pe 2004 tons pe	er year	
2004 Amounts	2003 tons pe	er year er year	53,521
2004 Amounts	2003 tons pe 2004 tons pe Used/Sold (cubic yards)	er year er year Composted	53,521 Chipped/Shredded
2004 Amounts	2003 tons pe 2004 tons pe Used/Sold (cubic yards)	Composted 0	Chipped/Shredded 0
2004 Amounts	2003 tons po 2004 tons po Used/Sold (cubic yards) Land Reclamation Daily Landfill Cover	Composted 0 0	Chipped/Shredded 0 0
2004 Amounts	2003 tons per 2004 tons per 20	Composted 0 0 0	Chipped/Shredded 0 0 0
	2003 tons po 2004 tons po Used/Sold (cubic yards) Land Reclamation Daily Landfill Cover Final Landfill Cover Landscaping	Composted 0 0 0 36,536	Chipped/Shredded 0 0 0 0 0
	2003 tons per 2004 tons per 20	Composted 0 0 0	Chipped/Shredded 0 0 0
	2003 tons po 2004 tons po Used/Sold (cubic yards) Land Reclamation Daily Landfill Cover Final Landfill Cover Landscaping	Composted 0 0 0 36,536	Chipped/Shredded 0 0 0 0 0
	2003 tons po 2004 tons po 2004 tons po Used/Sold (cubic yards) Land Reclamation Daily Landfill Cover Final Landfill Cover Landscaping cation at Agronomic Rates	Composted 0 0 0 36,536 0	Chipped/Shredded 0 0 0 0 0 0
Land Applic	2003 tons per 2004 tons per 20	Composted 0 0 0 36,536 0 0	53,521 Chipped/Shredded 0 0 0 0 0 0 0 0
Land Applic	2003 tons per 2004 tons per 20	Composted 0 0 0 36,536 0 0 36,536	53,521 Chipped/Shredded 0 0 0 0 0 0 0 0
Land Applic	2003 tons per 2004 tons per 20	Composted 0 0 0 36,536 0 0	53,521 Chipped/Shredded 0 0 0 0 0 0 0 0
Land Applic Contacts Owner Fhelen Sand &	2003 tons por 2004 tons por 2005 tons por 20	Composted 0 0 0 36,536 0 0 36,536 Operator Thelen Sand & Gravel	Chipped/Shredded 0 0 0 0 0 0 0 0 0 0 0
Land Applic Contacts Owner Fhelen Sand & Steve Thelen	2003 tons po 2004 tons po 2004 tons po Used/Sold (cubic yards) Land Reclamation Daily Landfill Cover Final Landfill Cover Landscaping eation at Agronomic Rates Other TOTAL	Composted 0 0 0 36,536 0 0 36,536 Operator Thelen Sand & Gravel Steve Thelen	Chipped/Shredded 0 0 0 0 0 0 0 0 0 0 0 0
Land Applic Contacts Owner Fhelen Sand &	2003 tons po 2004 tons po 2004 tons po Used/Sold (cubic yards) Land Reclamation Daily Landfill Cover Final Landfill Cover Landscaping eation at Agronomic Rates Other TOTAL Gravel	Composted 0 0 0 36,536 0 0 36,536 Operator Thelen Sand & Gravel	Chipped/Shredded 0 0 0 0 0 0 0 0 0 0 0 0

	County Kankakee	
	cipality Momence	
	ocation 2584 North 8000	East Road
	815-472-3540	
Hours of op		ı 6 p.m.
Waste A	ccepted Leaves, brush* Owner Edward Van Dru	
0	perator Edward Van Dru	
*Maximum amounts accepted 28,000 cu. yds. per ye	<u> </u>	iicii
Facility Facts		
Identification 1	number 0910655024	
Date/Year Open - Date/Year		
-		
Permit		
Facility Inspe	cted By Illinois EPA, Des Planning Departr	s Plaines Regional Office & Kankakee County ment
*Permitted as a compost facility on 9-29-03.		
Landscape Waste Received (cu. yds): 2002, 2003	& 2004	
Grass	Leaves	Brush
cu. yds.	cu. yds.	cu. yds.
2002 0	0	0
2003 0	16,000	0
2004 0	11,050	0
2002 tons p 2003 tons p 2004 tons p	oer year	0 3,200 2,200
2004 Amounts Used/Sold (cubic yards)		
		Chipped/Shredded
	Composted	Cilippeu/Sili edded
Land Reclamation	Composted 0	0
Land Reclamation Daily Landfill Cover		
	0	0
Daily Landfill Cover	0	0
Daily Landfill Cover Final Landfill Cover	0 0 0 407	0 0 0
Daily Landfill Cover Final Landfill Cover Landscaping Land Application at Agronomic Rates	0 0 0	0 0 0 0
Daily Landfill Cover Final Landfill Cover Landscaping Land Application at Agronomic Rates Other	0 0 0 407 12,511 0	0 0 0 0 0
Daily Landfill Cover Final Landfill Cover Landscaping Land Application at Agronomic Rates	0 0 0 407 12,511	0 0 0 0 0
Daily Landfill Cover Final Landfill Cover Landscaping Land Application at Agronomic Rates Other TOTAL	0 0 0 407 12,511 0	0 0 0 0 0
Daily Landfill Cover Final Landfill Cover Landscaping Land Application at Agronomic Rates Other	0 0 0 407 12,511 0 12,918	0 0 0 0 0
Daily Landfill Cover Final Landfill Cover Landscaping Land Application at Agronomic Rates Other TOTAL Contacts Owner	0 0 0 407 12,511 0 12,918	0 0 0 0 0 0
Daily Landfill Cover Final Landfill Cover Landscaping Land Application at Agronomic Rates Other TOTAL Contacts Owner Edward Van Drunen	0 0 0 407 12,511 0 12,918 Operator Edward Van Drun	0 0 0 0 0 0
Daily Landfill Cover Final Landfill Cover Landscaping Land Application at Agronomic Rates Other TOTAL Contacts Owner	0 0 0 407 12,511 0 12,918	0 0 0 0 0 0 0

	Count	tv Lake	
	Municipalit	•	
	Locatio	-	
	Location	9	
	Hours of operation		.m.
	Waste Accepte		
	Owne		pt. of Public Works
	Operato	<u> </u>	
*Maximum amount	s accepted 28,000 cu. yds. per year.	, , ,	
Facility Facts			
	Identification number	er 0971905407	
	Date/Year Open - Date/Year Close		
	-		
	Permit Expire		
	Facility Inspected B		es Regional Office & Lake County
		Health Department	
*Permitted to open			
Landscape Waste	Received (cu. yds): 2002, 2003 & 200	4	
	Grass	Leaves	Brush
	cu. yds.	cu. yds.	cu. yds.
2002	0	0	0
2002	0	10.1==	
2003	0	13.657	0
2004	0 Vaste Received (tons): 2002, 2003 & 2		0
2004	0 Vaste Received (tons): 2002, 2003 & 2 2002 tons per yea	13,290 2004 ar	0
2004	0 Vaste Received (tons): 2002, 2003 & 2 2002 tons per yea 2003 tons per yea	13,290 2004 nr	0 0 2,731
2004	0 Vaste Received (tons): 2002, 2003 & 2 2002 tons per yea	13,290 2004 nr	0
2004 Fotal Landscape V	0 Waste Received (tons): 2002, 2003 & 2 2002 tons per yea 2003 tons per yea 2004 tons per yea	13,290 2004 nr	0 0 2,731
2004 Fotal Landscape V	0 Vaste Received (tons): 2002, 2003 & 2 2002 tons per yea 2003 tons per yea	13,290 2004 ar	0 2,731 1,993
2004 Fotal Landscape V	Vaste Received (tons): 2002, 2003 & 2 2002 tons per yea 2003 tons per yea 2004 tons per yea 20d/Sold (cubic yards)	13,290 2004 ar ar Composted	0 2,731 1,993 Chipped/Shredded
2004 Fotal Landscape V	0 Waste Received (tons): 2002, 2003 & 2 2002 tons per yea 2003 tons per yea 2004 tons per yea	13,290 2004 ar	0 2,731 1,993
2004 Fotal Landscape V	Vaste Received (tons): 2002, 2003 & 2 2002 tons per yea 2003 tons per yea 2004 tons per yea 20d/Sold (cubic yards)	13,290 2004 ar ar Composted	0 2,731 1,993 Chipped/Shredded
2004 Fotal Landscape V	Vaste Received (tons): 2002, 2003 & 2 2002 tons per yea 2003 tons per yea 2004 tons per yea ed/Sold (cubic yards) Land Reclamation	13,290 2004 nr nr Composted 0	0 2,731 1,993 Chipped/Shredded
2004 Fotal Landscape V	Vaste Received (tons): 2002, 2003 & 2 2002 tons per yea 2003 tons per yea 2004 tons per yea 20d/Sold (cubic yards) Land Reclamation Daily Landfill Cover Final Landfill Cover	13,290 2004 ar ar Composted 0 0 0	0 2,731 1,993 Chipped/Shredded 0
2004 Total Landscape V 2004 Amounts Use	Vaste Received (tons): 2002, 2003 & 2 2002 tons per yea 2003 tons per yea 2004 tons per yea 20d/Sold (cubic yards) Land Reclamation Daily Landfill Cover Final Landfill Cover Landscaping	13,290 2004 ar ar Composted 0 0 0 4,687	0 2,731 1,993 Chipped/Shredded 0 0 0 0
2004 Total Landscape V 2004 Amounts Use	Vaste Received (tons): 2002, 2003 & 2 2002 tons per yea 2003 tons per yea 2004 tons per yea 2004 tons per yea 20d/Sold (cubic yards) Land Reclamation Daily Landfill Cover Final Landfill Cover Landscaping on at Agronomic Rates	13,290 2004 ar ar Composted 0 0 4,687 0	0 2,731 1,993 Chipped/Shredded 0 0 0 0 0 0
2004 Total Landscape V 2004 Amounts Use	Vaste Received (tons): 2002, 2003 & 2 2002 tons per yea 2003 tons per yea 2004 tons per yea 2004 tons per yea 20d/Sold (cubic yards) Land Reclamation Daily Landfill Cover Final Landfill Cover Landscaping on at Agronomic Rates Other	13,290 2004 nr nr Composted 0 0 4,687 0 0	0 2,731 1,993 Chipped/Shredded 0 0 0 0 0 0 0 0
2004 Amounts Use	Vaste Received (tons): 2002, 2003 & 2 2002 tons per yea 2003 tons per yea 2004 tons per yea 2004 tons per yea 20d/Sold (cubic yards) Land Reclamation Daily Landfill Cover Final Landfill Cover Landscaping on at Agronomic Rates	13,290 2004 ar ar Composted 0 0 4,687 0	0 2,731 1,993 Chipped/Shredded 0 0 0 0 0 0
2004 Total Landscape V 2004 Amounts Use	Vaste Received (tons): 2002, 2003 & 2 2002 tons per yea 2003 tons per yea 2004 tons per yea 2004 tons per yea 20d/Sold (cubic yards) Land Reclamation Daily Landfill Cover Final Landfill Cover Landscaping on at Agronomic Rates Other	13,290 2004 nr nr Composted 0 0 4,687 0 0	0 2,731 1,993 Chipped/Shredded 0 0 0 0 0 0 0 0
2004 Total Landscape V 2004 Amounts Use Land Application	Vaste Received (tons): 2002, 2003 & 2 2002 tons per yea 2003 tons per yea 2004 tons per yea 2004 tons per yea 20d/Sold (cubic yards) Land Reclamation Daily Landfill Cover Final Landfill Cover Landscaping on at Agronomic Rates Other	13,290 2004 ar ar Composted 0 0 4,687 0 4,687	0 2,731 1,993 Chipped/Shredded 0 0 0 0 0 0 0 0
2004 Total Landscape V 2004 Amounts Use Land Application Contacts Owner	Vaste Received (tons): 2002, 2003 & 2 2002 tons per yea 2003 tons per yea 2004 tons per yea 20d/Sold (cubic yards) Land Reclamation Daily Landfill Cover Final Landfill Cover Landscaping on at Agronomic Rates Other TOTAL	13,290 2004 ar ar Composted 0 0 4,687 0 4,687 Operator	0 2,731 1,993 Chipped/Shredded 0 0 0 0 0 0 0 0 0
2004 Total Landscape V 2004 Amounts Use Land Application Contacts Owner City of Waukegan,	Vaste Received (tons): 2002, 2003 & 2 2002 tons per yea 2003 tons per yea 2004 tons per yea 2004 tons per yea 20d/Sold (cubic yards) Land Reclamation Daily Landfill Cover Final Landfill Cover Landscaping on at Agronomic Rates Other	13,290 2004 ar ar Composted 0 0 4,687 0 4,687 Operator City of Waukegan, Dept	0 2,731 1,993 Chipped/Shredded 0 0 0 0 0 0 0 0 0
2004 Total Landscape V 2004 Amounts Use Land Application Contacts Owner City of Waukegan, William Johnston	Vaste Received (tons): 2002, 2003 & 2 2002 tons per yea 2003 tons per yea 2004 tons per yea 2004 tons per yea 20d/Sold (cubic yards) Land Reclamation Daily Landfill Cover Final Landfill Cover Landscaping on at Agronomic Rates Other TOTAL Dept. of Public Works	13,290 2004 ar ar Composted 0 0 4,687 0 0 4,687 Operator City of Waukegan, Dept William Johnston	0 2,731 1,993 Chipped/Shredded 0 0 0 0 0 0 0 0 0
2004 Total Landscape V 2004 Amounts Use Land Application Contacts Owner	Vaste Received (tons): 2002, 2003 & 2 2002 tons per yea 2003 tons per yea 2004 tons per yea 2004 tons per yea 20d/Sold (cubic yards) Land Reclamation Daily Landfill Cover Final Landfill Cover Landscaping on at Agronomic Rates Other TOTAL Dept. of Public Works	13,290 2004 ar ar Composted 0 0 4,687 0 4,687 Operator City of Waukegan, Dept	0 2,731 1,993 Chipped/Shredded 0 0 0 0 0 0 0 0 0

	Count	v Will	
	Municipalit	J	
	Locatio		
	Location 1		
	Hours of operatio		
	Waste Accepte		
	Owne		Association, Trust #2624-EG
*Maximum ama	Operator Ope	r Land and Lakes Yard V	Waste Reclamation Inc.**
	builts accepted 480,000 cu. yds. per year.		
Facility Facts		407040004	
	Identification number		
	Date/Year Open - Date/Year Close	d 7-28-89 -	
	Permit Expire	es 11-1-07*	
	Facility Inspected B	y Illinois EPA, Des Plain Use Department, Waste	nes Regional Office & Will County Land e Services Division
*Permit renewed	d on 12-16-02 for five more years.		
Landscape Wa	ste Received (cu. yds): 2002, 2003 & 200	4	
	Grass	Leaves	Brush
	cu. yds.	cu. yds.	cu. yds.
2002	0	0	0
2003	0	0	0
2004	0	0	0
Landscape wast	e components not itemized.		
Total Landscap	pe Waste Received (tons): 2002, 2003 & 2	2004	
	2002 tons per yea	r 1	0.639
	2003 tons per yea		6,600
	2004 tons per yea		6,850
	2004 tons per yea	II.	0,030
2004 Amounts	Used/Sold (cubic yards)		
	essensora (easte garas)	C	China Mana Had
	T 10 1 "	Composted	Chipped/Shredded
	Land Reclamation	0	0
	Daily Landfill Cover	0	0
	Final Landfill Cover	0	0
	Landscaping	6,120	0
Land Applic	ation at Agronomic Rates	0	0
	Other	0	0
	TOTAL	6,120	0
Contacts			
Owner		Operator	
LaSalle Bank N Dorothy Dennin	ational Association, Trust #2624-EG g on Heights Road	-	vaste Reclamation Inc.** way, P.O. Box 778
	its, IL 60005	Park Ridge, IL 60068-	
Ariington Heigi	its, IL 00003	raik Kluge, IL 00000-	0//8

**A subsidiary of Land and Lakes Company.

2 847-545-5480

2 847-825-5000

(County Cook	
Munic		
	ocation 1390 Willow Road	
	tion 2 847-234-5499	
Hours of ope		
Waste Ac		
	Owner Village of Winnetka Pub	olic Works
Ор	perator Village of Winnetka Pub	olic Works
Inactive 4-1-01 to 2004. Maximum amounts accepted	ed 15,000 cu. yds. per year.	
Facility Facts		
Identification n	number 0313330001	
Date/Year Open - Date/Year		
Permit E		
Facility Inspec		s Regional Office
Permit renewed on 7-22-03	minois El A, Des Flame	o Regional Office
Landscape Waste Received (cu. yds): 2002, 2003 &	8- 2004	
<u> </u>		n1
Grass	Leaves	Brush
cu. yds.	cu. yds.	cu. yds.
0	0	0
0003	0	0
0004 0	0	0
2002 tons pe 2003 tons pe	er year er year	0
2002 tons pe	er year er year	
2002 tons pe 2003 tons pe 2004 tons pe	er year er year	0
2002 tons pe 2003 tons pe 2004 tons pe	er year er year	0
2002 tons pe 2003 tons pe 2004 tons pe	er year er year	0
2002 tons pe 2003 tons pe 2004 tons pe	er year er year er year	0 0
2002 tons per 2003 tons per 2004 tons per 2004 Amounts Used/Sold (cubic yards) Land Reclamation	er year er year er year Composted	0 0 Chipped/Shredded
2002 tons per 2003 tons per 2004 tons per 2004 Amounts Used/Sold (cubic yards) Land Reclamation Daily Landfill Cover	er year er year er year Composted 0 0	Chipped/Shredded 0 0
2002 tons per 2003 tons per 2004 tons per 2004 Amounts Used/Sold (cubic yards) Land Reclamation Daily Landfill Cover Final Landfill Cover	cer year er year er year Composted 0 0 0	Chipped/Shredded 0 0 0
2002 tons per 2003 tons per 2004 tons per 2004 Amounts Used/Sold (cubic yards) Land Reclamation Daily Landfill Cover Final Landfill Cover Landscaping	Composted 0 0 0 0	Chipped/Shredded 0 0 0 0 0 0 0
2002 tons per 2003 tons per 2004 tons per 2004 Amounts Used/Sold (cubic yards) Land Reclamation Daily Landfill Cover Final Landfill Cover Landscaping Land Application at Agronomic Rates	Composted 0 0 0 0 0	0 0 Chipped/Shredded 0 0 0
2003 tons per 2004 tons per 2004 Amounts Used/Sold (cubic yards) Land Reclamation Daily Landfill Cover Final Landfill Cover Landscaping Land Application at Agronomic Rates Other	Composted 0 0 0 0 0 0 0	0 0 Chipped/Shredded 0 0 0 0
2002 tons per 2003 tons per 2004 tons per 2004 Amounts Used/Sold (cubic yards) Land Reclamation Daily Landfill Cover Final Landfill Cover Landscaping Land Application at Agronomic Rates	Composted 0 0 0 0 0	0 0 Chipped/Shredded 0 0 0
2002 tons per 2003 tons per 2004 tons per 2004 Amounts Used/Sold (cubic yards) Land Reclamation Daily Landfill Cover Final Landfill Cover Landscaping Land Application at Agronomic Rates Other TOTAL	Composted 0 0 0 0 0 0 0	0 0 Chipped/Shredded 0 0 0 0
2002 tons per 2003 tons per 2004 tons per 2004 Amounts Used/Sold (cubic yards) Land Reclamation Daily Landfill Cover Final Landfill Cover Landscaping Land Application at Agronomic Rates Other TOTAL	Composted 0 0 0 0 0 0 0 0 0	0 0 Chipped/Shredded 0 0 0 0
2002 tons per 2003 tons per 2004 tons per 2004 Amounts Used/Sold (cubic yards) Land Reclamation Daily Landfill Cover Final Landfill Cover Landscaping Land Application at Agronomic Rates Other TOTAL	Composted 0 0 0 0 0 0 0	0 0 Chipped/Shredded 0 0 0 0
2002 tons per 2003 tons per 2004 tons per 2004 Amounts Used/Sold (cubic yards) Land Reclamation Daily Landfill Cover Final Landfill Cover Landscaping Land Application at Agronomic Rates Other TOTAL Contacts Owner Village of Winnetka, Public Works	Composted Composted 0 0 0 0 0 0 O O Village of Winnetka, Pub	0 0 0 Chipped/Shredded 0 0 0 0 0 0 0 0
2002 tons per 2003 tons per 2004 tons per 2004 Amounts Used/Sold (cubic yards) Land Reclamation Daily Landfill Cover Final Landfill Cover Landscaping Land Application at Agronomic Rates Other TOTAL Contacts Owner Village of Winnetka, Public Works Steven M. Saunders	Composted Composted 0 0 0 0 0 0 O Village of Winnetka, Pub Steven M. Saunders	0 0 Chipped/Shredded 0 0 0 0 0 0 0 0 0
2002 tons per 2003 tons per 2004 tons per 2004 Amounts Used/Sold (cubic yards) Land Reclamation Daily Landfill Cover Final Landfill Cover Landscaping Land Application at Agronomic Rates Other TOTAL Contacts Owner Village of Winnetka, Public Works	Composted Composted 0 0 0 0 0 0 O O Village of Winnetka, Pub	0 0 Chipped/Shredded 0 0 0 0 0 0 0 0 0
2002 tons per 2003 tons per 2004 tons per 2004 tons per 2004 Amounts Used/Sold (cubic yards) Land Reclamation Daily Landfill Cover Final Landfill Cover Landscaping Land Application at Agronomic Rates Other TOTAL Contacts Owner Village of Winnetka, Public Works	Composted Composted 0 0 0 0 0 0 O O Village of Winnetka, Pub	0 0 Chipped/Shreddee

Region Three: Peoria/Quad Cities

Landfills Transfer Stations Compost Facilities



Illinois EPA's permit for Indian Creek Landfill #2, Hopedale, requires the site's side slopes to be lined with geotextile fabric. An 18-inch protective soil layer is placed approximately 10 feet up the landfill's side wall to hold the geonet in place until trash is placed in the cell.

ANDFILLS IN REGION THREE ACCOUNTED FOR 20.6 PERCENT OF the more than 986.5 million gate cubic yards of disposal capacity remaining statewide on Jan. 1, 2005, leading the State in capacity share.

The State's largest landfill, Spoon Ridge Landfill, Fairview, housed 64.1 percent of the capacity in the region, translating to 13.2 percent of the capacity in the State. It ranked next to last in terms of wastes received in 2004, yet first in the State in terms of remaining landfill capacity since Jan. 1, 1997.

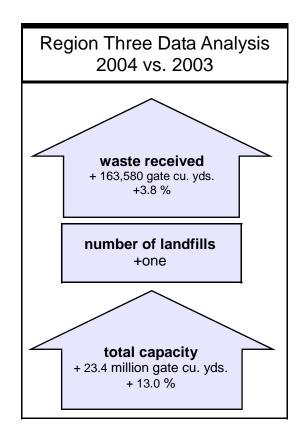
Total capacity in the region increased 13 percent from the previous year. This increase is based upon the re-opening of Indian Creek Landfill No. 2, horizontal and vertical expansions at Envirofil of Illinois and several new areas or cells that were permitted to open during 2004.

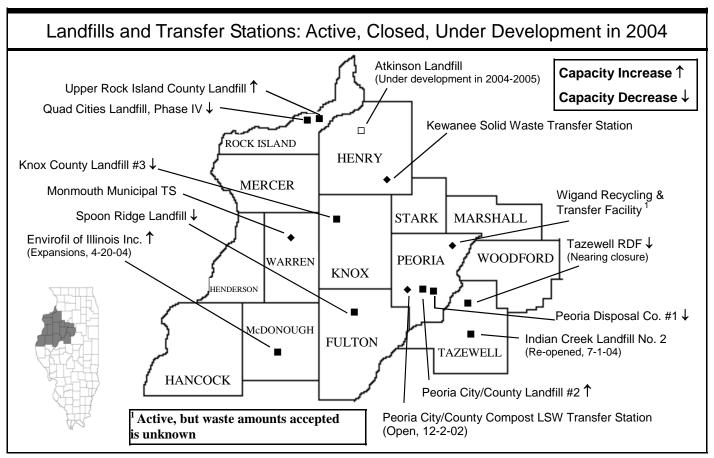
Waste disposal increased 3.8 percent

The Region's landfills reported accepting more than 4.5 million gate cubic yards of waste for disposal during 2004.

In Region Three, the amount of waste received in 2004 by nine active landfills was up 163,580 gate cubic yards from that received a year earlier, a 3.8 percent increase.

No landfills in this region were on the top ten list in terms of waste received in the State.





Region Three Solid Waste Statistics

Counties 14
Area (square miles) 8,170
Population (est.) 760,824

Landfill life expectancy
Years remaining 45 *

Landfills
Active in 2004 9
Re-opened in 2004 1
Under Development
in 2004 1

Transfer Stations
Active in 2004 4
New in 2002 1

Compost facilities
Active in 2004

Indian Creek Landfill No. 2 re-opens, as another landfill in Tazewell County nears closure

In Hopedale, Indian Creek Landfill No. 2 received a significant modification to its permit in order to develop Areas 2 and 3. This permit was approved on Nov. 26, 2003. An Illinois EPA permit to open was granted on June 30, 2004. Its capacity, as reported on Jan. 1, 2005, was 4.7 million gate cubic yards. This site had previously been inactive since the early 1990's.

All active landfills in the region expect to remain open into 2005. However, the operator for Tazewell Recycling and Disposal Facility, East Peoria, had proposed an August, 2005, closure date. The site was still open in December, 2005.

As Envirofil of Illinois Inc. expands, Atkinson Landfill also receives approval to expand

Illinois EPA approved two expansions at a Macomb, Illinois, landfill on Apr. 20, 2004. Envirofil of Illinois Inc. expanded horizontally by 57 acres and by 19 acres vertically, adding 9.25 million cubic yards of airspace to its facility.

Atkinson Landfill, Atkinson, also received a significant modification permit on Jan. 16, 2004; this process includes a new liner and waste excavation, along with a vertical and horizontal expansion. The site is still under construction as of May 18, 2005.

Knox County Landfill #3, Oneida, opened Cell 9 (5.9 acres) on July 2, 2004. Quad Cities Landfill, Phase IV, Milan, opened two portions of Module 6 in August and September 2004. Upper Rock Island County Landfill, East Moline, opened a 5.87 acre cell on Feb. 9, 2004.

Landfills: Waste Accepted 2004; Remaining Capacities Jan. 1, 2005

			Wast	<u>e</u>	Capac	city	Disp. Area	Close
	Municipality	County	Cu. Yds.	Rank ¹	Cu. Yds.	Rank ²	Acres	Year
UD Atkinson Landfill ³	Atkinson	Henry	0	NA	0	NA	125.8	2025
Envirofil of Illinois Inc. * 4	Macomb	McDonough	200,492	42	17,256,000	17	53.08	2091
New Indian Creek Landfill No. 2 ⁵	Hopedale	Tazewell	356,162	32	4,721,000	32	36.27	2018
Knox County Landfill #3 *	Oneida	Knox	460,366	26	5,249,000	30	42	2016
Peoria City/County Landfill #2	Brimfield	Peoria	513,433	24	9,805,000	21	60	2024
Peoria Disposal Co. Inc. *	Peoria	Peoria	175,952	44	424,000	45	74	2007
Quad Cities Landfill, Phase IV *	Milan	Rock Island	1,254,030	12	15,725,000	18	67.76	2017
Spoon Ridge Landfill	Fairview	Fulton	8,359	51	130,458,000	1	372	2048
Tazewell Recyc. and Disp. Facility	East Peoria	Tazewell	471,923	25	442,000	44	84	2005
Upper Rock Island County Landfill *	East Moline	Rock Island	1,080,568	15	19,224,000	14	107.56	2022
Total			4,521,285		203,304,000			

^{*} Five landfills accepted out-of-state waste during 2004 totaling 1,283,081 gate cubic yards, or 28.4% of the region's total, from nine other states.

^{*}Total remaining capacity (from table below) divided by total waste accepted. Tells how long the region may be served by local landfills at current disposal rates, barring capacity adjustments, until capacity is depleted.

¹ Standing among 52 landfills that accepted waste during 2004.

² Standing among 51 landfills that reported capacity as of Jan. 1, 2005.

³ UD = Under Development as of 1-16-04, a lateral and a vertical expansion is being developed.

⁴57 ac. horizontal expansion & 19 ac. vertical expansion approved on 4-20-04.

⁵ Significant modification to permit approved 11-26-03, approved site opening on 6-30-04.

Spoon Ridge Landfill ranks first in capacity since 1997

The Agency granted Spoon Ridge Landfill, near Fairview, a permit in December, 1997, that allowed the facility's owner and operator to expand the disposal area from 80 to 372 acres, the total landfill area changed from 995 to 1,038 acres, and raise peak elevation from 813.5 to 915 feet. With a design capacity of 84.6 million airspace cubic yards, the facility has been the state's largest landfill for the past seven years, but next to last in terms of waste received.

On June 30, 1998, the owners announced a change to temporarily close Spoon Ridge as part of a nationwide effort to cut costs. The landfill owners said, in published reports, they would use the time to continue developing transfer stations and securing waste contracts that will eventually allow waste from greater Chicago area and southeastern Wisconsin to be transported to Spoon Ridge.

Delegated inspections performed in Tazewell County

The Illinois EPA has delegated inspection authority to Tazewell County Health Department for duties usually performed by the Agency's field office, such as investigating citizen complaints about open dumping and open burning, and for inspecting the county's two active landfills and one compost facility. Tazewell County's program was the first delegation partnership in the State, in place since 1987.

Transfer station operators report 14,367 tons handled

The City of Kewanee's municipally owned and operated transfer station handled almost 9,000 gate tons of waste, 62 percent of the amount reported for the region. However, one transfer station did not voluntarily report. A landscape waste transfer station, Peoria City/County Compost LSW Transfer Station, Brimfield, opened in December, 2002. Peoria Recycling and Transfer, Peoria, at the present time takes recyclables, yet is not permitted by Illinois EPA as a transfer station so it cannot accept municipal waste for transfer at this time.

Transfer Stations: Waste Handled 2004						
	Municipality	County	Tons			
Kewanee Solid Waste Trans. Stn.	Kewanee	Henry	8,930			
Monmouth Municipal Trans. Stn.	Monmouth	Warren	1,796			
Peoria City/Co. Comp. LSW TS	Brimfield	Peoria	3,641			
Wigand Recycl. & Trans. Facility ¹	Chillicothe	Peoria	0			
Total						
Active in 2004, but waste amounts accepted unknown						

Questions and Complaints

Illinois EPA Region Three personnel investigate reports of suspected illegal waste disposal, and inspect the Region's landfills, transfer stations and compost facilities, except in **Tazewell County**, where joint responsibility has been delegated to a local authority.

Questions or complaints concerning pollution control facilities, open dumping or other incidents should be directed to the office having jurisdiction over the site:

Illinois EPA

7620 N. University, Suite 201 Peoria. IL 61614

Phone: 309-693-5462 Fax: 309-693-5324

Tazewell County Health Department

21306 Illinois Route 9 Tremont, IL 61568-9252 Phone: 309-925-5511 Fax: 309-925-4381

Peoria/Quad Cities Area takes in waste from nine other states in 2004

State	Accepted By
Arkansas	PDC #1
Indiana	PDC #1
Iowa	Five landfills (Envirofil of Illinois Inc., Knox Co. LF #3, PDC #1, Quad Cities LF, Phase IV & Upper Rock Island Co. LF)
Kentucky	PDC #1
Minnesota	PDC #1
Missouri	PDC #1
Nebraska	PDC #1
Tennessee	PDC #1
Wisconsin	PDC #1 &
	Quad Cities LF, Phase IV

Municipal Waste Management Plans

The Solid Waste Planning and Recycling Act requires all Illinois counties and the city of Chicago to develop, adopt and implement 20-year municipal waste management plans.

Plans include programs and recommendations to achieve solid waste management goals, which typically include waste reduction, recycling, incineration and landfilling as program options.

The law requires each plan to include a program designed to recycle 15 percent of municipal waste by the end of the third year of the program and 25 percent of municipal waste by the end of the fifth year, depending upon the availability of markets.

Every five years each plan must identify changes in planning areas, evaluate progress in plan implementation and, if necessary, revise plan recommendations and goals. The county also has the option of updating its solid waste generation rate. The plan is then submitted to the Illinois EPA for review and comment.

Five year plan updates have been adopted by all counties except for Hancock County. Ten year plan updates have been adopted by Henry, Marshall, Peoria, Rock Island, Stark and Tazewell counties. Hancock County has completed its 15-year plan update.

Questions concerning these plans and their availability should be directed to the appropriate local administrators listed in Appendix K of this report.

Details concerning Region Three landfills, transfer stations, and compost facilities follow on pages R3.5 through R3.23.

Forty-four percent of landscape waste receipts handled at one site

The Peoria/Quad Cities region's compost facilities processed 25,720 gate tons of landscape wastes during 2004, 9.9 percent more than in the previous year. About 44.4 percent of the landscape waste in the region handled in 2004 was managed at the compost facility located at Peoria City/County Landfill #1, ranked tenth in the State.

Compost Facilities: Waste Accepted 2004					
	Municipality	County	Tons		
Knox County Landfill 1	Wataga	Knox	3,628		
Monmouth Municipal ¹	Monmouth	Warren	3,471		
Pekin Composting Facility ¹	Pekin	Tazewell	3,561		
Peoria City/Co. LF #1 1	Brimfield	Peoria	11,419		
Upper Rock Island County	East Moline	Rock Island	3,641		
Total			25,720		
¹ Permit renewed in 2003 or 2004.					

Recycling rates average 27.5 percent

The Agency does not regulate recycling, and it is not required to, but does survey recycling coordinators statewide. Recycling rates ranging from 1.5 to 49.3 percent were reported. The regional recycling rate of 27.5 percent is viewed as the average rate for 2004. Five counties did not voluntarily report new data for 2004. ◆

Municipal Waste Recycled					
County	Estimated Population	Waste Ge Tons	enerated PCD	Waste Tons	Recycled Percent
Fulton	38,250	29,537	4.2	4,116	13.9
Hancock	21,146	15,602	4.0	280	1.8
Henderson 1 & 2	8,213	7,494	5.0	2,101	28.0
Henry ^{1 & 2}	51,020	32,589	3.5	4,034	12.4
Knox ^{1 & 2}	56,100	46,200	4.5	14,050	30.4
Marshall ¹	13,180	9,621	4.0	2,028	21.1
McDonough ¹	32,913	12,455	2.1	2,090	16.8
Mercer 1	16,957	3,630	1.2	510	14.0
Peoria ²	183,443	337,551	10.1	119,714	35.5
Rock Island	149,374	242,621	8.9	64,545	26.6
Stark ¹	6,332	3,467	3.0	347	10.0
Tazewell	128,521	148,936	6.3	39,597	26.6
Warren ¹	18,735	10,230	3.0	5,048	49.3
Woodford	36,640	40,789	6.1	632	1.5
Totals	760,824	940,722	6.8	259,092	27.5% ³

¹ Has residential recycling ordinance.

² Has commercial recycling ordinance.

³ Regional average.

Atkinson Landfill (Under Development)

County	Henry
Municipality	Atkinson
Location	137 Commercial Dr.
Location 2	309-936-7468
Hours of operation	N/A
Waste accepted	Municipal and nonhazardous special
Tipping fee	N/A
Owner	Atkinson Landfill Co.
Operator	Atkinson Landfill Co.

*Formerly named Henry County Landfill #2

Transit	1:4	To ata	
racı	III.V	Facts	

Identification number	0730200003
Design capacity, cu.yds.	14,100,000
Total permitted landfill area, acres	249.8
Permitted disposal area, acres	125.8
Highest permitted elevation, feet (msl)	790
Leachate monitoring stations	N/A
Groundwater monitoring wells	7
Methane collection system	None
Years remaining, estimated by landfill	20
Date/year to open Date/year to close	1980 - 2025
+G 1 (1607 P	16 1000 101 1 1 0 1 16 0 1 16

^{*}Ceased accepting waste under prior owners on 6-16-97. Removed from report in 1999, 13th annual report. On 1-16-04, Sig. Mod. permitted a new liner and waste excavation. Lateral and vertical expansions also approved for construction on 1-16-04. Landfills under development report design capacity. As of 5-05 it is still under development.

Waste Received: 2002, 2003, 2004

				<u> </u>		
	TOT	TOTAL WASTE ACCEPTED		OUT-OF-STATE WASTE ACCEPTED		
	gate cu. yds	tons	tons/day	gate cu/yds.	tons	% of total
2002	0	0	0	0	0	0
2003	0	0	0	0	0	0
2004	0	0	0	0	0	0
2002 State	of Origin: N/A	2003 State of Origin:	N/A 2004 Stat	te of Origin: N/A		

Remaining Capacities: Jan. 1, 2004 and Jan. 1, 2005 2004 certified gate cu. yds. (tons) 0 (0) 2005 certified gate cu. yds. (tons) 0 (0)

Audits and Inspections Solid Waste Mgt. Fees paid in 2004 N/A LF Paid Local SW Fees to County/City Henry (Village of Atkinson) Facility inspected by Illinois EPA, Peoria Regional Office

Contacts

Owner

Atkinson Landfill Co. 221 N. Washtenaw Ave. Chicago, IL 60612 Contact: Branko Vardijan 773-761-7706

Operator

Atkinson Landfill Co. 221 N. Washtenaw Ave. Chicago, IL 60612 Contact: Branko Vardijan 773-761-7706

Envirofil of Illinois Inc. County McDonough Municipality Macomb Location 13998 E. 1400th St., P.O. Box 375 Location 2309-836-2728 Hours of operation Mon.-Sun.: 6 a.m. - 6 p.m. Waste accepted Municipal, nonhazardous special, liquids Tipping fee \$32.25 per ton

Owner Operator

Facility Facts				
Identification number	1098100003			
Design capacity, cu.yds.	1,751,040			
Total permitted landfill area, acres	156.1*			
Permitted disposal area, acres	53.08			
Highest permitted elevation, feet (msl)	744			
Leachate monitoring stations	10			
Groundwater monitoring wells	24			
Methane collection system	Utility landfill gas flare			
Years remaining, estimated by landfill	86.1			
Date/year to open Date/year to close	1974 - 2091			
17 1 1 1 1 1 1 1 1 1 1 1 1 1 1 1 1 1 1				

^{*}Permit approved on 4-20-04 for a 57 ac. horizontal expansion and a 19 ac. vertical expansion, adding 9.25 million cu. yds. of airspace. Mod. #41 on 5-17-05 approved the proposal to solidify liquid waste.

Waste	Received:	2002.	, 2003,	, 2004

				,		
	TOTAL WASTE ACCEPTED			OUT-OF-STATE WASTE ACCEPTED		
	gate cu. yds	tons	tons/day g	gate cu/yds.	tons	% of total
2002	285,788	86,602	333	1,252	379	0
2003	291,823	88,431	340	6	2	0
2004	200,492	60,755	234	126	38	0
2002 State	of Origin: Illinois, Indian	a 2003 Sta	te of Origin: Illinois, Iov	va 2004 State	of Origin: Illino	is, Iowa

Remaining Capacities: Jan. 1, 2004 and Jan. 1, 2005 2004 certified gate cu. yds. (tons) 582,000 (176,000) 2005 certified gate cu. yds. (tons) 17,256,000 (5,229,000)

Waste Management of Illinois Inc.**

Waste Management of Illinois Inc.**

Audits and Inspections					
Solid Waste Mgt. Fees paid in 2004 \$128,124					
LF Paid Local SW Fees to County/City	McDonough				
Facility inspected by	Illinois EPA, Peoria Regional Office				

Contacts

Waste Management of Illinois Inc.** 13998 E. 1400th St., P.O. Box 375

Macomb, IL 61455

Contact: Steve R. Harenberg

3309-694-0295

Owner

Operator

Waste Management of Illinois Inc.** 13998 E. 1400th St., P.O. Box 375

Macomb, IL 61455

Contact: Steven R. Harenberg

2 309-694-0295

^{**}A subsidiary of Waste Management of IL & Waste Management Inc. Midwest, 1001 Fannin, Suite 4000, Houston, TX 77002, 713-512-6200. Regional Office: Waste Management of Illinois Inc., 1411 Opus Place, Suite 400, Downers Grove, IL 60515, 630-724-8400.

Indian Creek Landfill No. 2* County Tazewell Municipality Hopedale Location 24501 McMullen Rd. **Location** 309-449-6864 Mon.-Sat.: 6 a.m. - 6 p.m. Hours of operation Waste accepted Municipal and nonhazardous special waste Tipping fee \$35 per ton Tazewell County Landfill Inc.** Owner Tazewell County Landfill Inc.** Operator *Permit significantly modified and re-opened; though inactive since 1990's.

Facility Facts				
Identification number	1790305011			
Design capacity, cu.yds.	2,395,022			
Total permitted landfill area, acres	216			
Permitted disposal area, acres	36.27			
Highest permitted elevation, feet (msl)	645			
Leachate monitoring stations	3			
Groundwater monitoring wells	13			
Methane collection system	No			
Years remaining, estimated by landfill	13.3			
Date/year to open Date/year to close	7-1-04 - 2018			

^{*}Sig. Mod. to develop Area 2 and 3 approved 11-26-03. Permit to operate Phase A1 issued 6-30-04. Area 2, Phase B (3.82 acres) opened 3-15-05.

	Waste Received: 2002, 2003, 2004						
TOTAL WASTE ACCEPTED				OUT-OF-ST	ATE WASTE AC	CCEPTED	
	gate cu. yds	tons	tons/day	gate cu/yds.	tons	% of total	
2002	0	0	0	0	0	0	
2003	0	0	0	0	0	0	
2004	356,162	107,928	415	0	0	0	
2002 State	e of Origin: N/A	2003 State of Origin: 1	N/A 2004 Stat	te of Origin: Illinois o	only		

Remaining Capacities: Jan. 1, 2004 and Jan. 1, 2005					
2004 certified gate cu. yds. (tons)	0	(0)			
2005 certified gate cu. yds. (tons)	4,721,000	(1,431,000)			

Audits and Inspections					
Solid Waste Mgt. Fees paid in 2004 \$173,796					
LF Paid Local SW Fees to County/City	Tazewell				
Facility inspected by Illinois EPA, Peoria Regional Office & Tazewell Cou Health Department					

Contacts

Owner Operator

Tazewell County Landfill Inc.**
4700 W. Sterling Ave., P.O. Box 9071

Peoria, IL 61612-9071 Contact: Ronald L. Edwards **3**09-676-4893 Ext. 204 Tazewell County Landfill Inc.**
4700 W. Sterling Ave., P.O. Box 9071

Peoria, IL 61612-9071 Contact: Ronald L. Edwards **3**09-676-4893 Ext. 204

^{**}A separately incorporated affiliate of Peoria Disposal Company, 4700 N. Sterling Ave., P.O. Box 9071, Peoria, IL 61614, 309-676-4893.

Knox (County Landfill	#3					
			County	Knox			
			cipality	Oneida			
			ocation	996 Kn	ox Road 2150 Nort	h, P.O. Box 407	
		Loca	tion 🖀	309-375		,	
		Hours of op	eration	MonS	at.: 5 a.m 6 p.m.		
		Waste ac	cepted	Municip	al, nonhazardous s	special, C & D deb	ris
		Tipp	oing fee	\$22.50			
			Owner		ounty Landfill Cor	nmittee	
		OI	perator	Knox C	ounty Landfill #3		
			Facilit	y Facts			
		Identification n		095816			
		esign capacity,		1,800,0	00		
		ted landfill area		139.7			
		ed disposal area	,	42			
	Highest permitte	,		845			
		te monitoring s		1			
		vater monitorin		8	1 ,		
		hane collection			evelopment		
	Years remaining	,		11.4	1016		
C 11.0 (5.0	Date/year to ope		to close	1982 - 2	2016		
Cell 9 (5.9	acres) permitted to operat						
				2002,	2003, 2004		
		STE ACCEPTI		_		ATE WASTE ACC	
	gate cu. yds	tons	tons/day	y	gate cu/yds.	tons	% of total
2002	435,720	132,036	508		555	168	0
2003	518,000	156,970	604		0	0	0
2004	460,366	139,505	537		11	3	0
	of Origin: Illinois, Iowa	2003 State of		inois only		Origin: Illinois, Io	wa
	Rem	aining Capa	cities: Ja	ın. 1, 20	004 and Jan. 1,	, 2005	
	2004 certif	ied gate cu. yds	(tons)		5,780,000	(1,75	2,000)
	2005 certif	ied gate cu. yds	. (tons)		5,249,000	(1,59	1,000)
		Aı	udits and	Inspec	tions		
	Solid Waste	Mgt. Fees paid	in 2004	\$274,38	30		
LF Paid Local SW Fees to County/City Knox							
		Facility inspe	cted by	Illinois	EPA, Peoria Regio	onal Office	
			Con	tacts			
Owner				Operato			
	nty Landfill Committee				unty Landfill #3		
	nty Courthouse			P.O. Box			
Galesburg,	IL 61401			_	IL 61448		
					Crag Ingla		

R3.8 ❖ Nonhazardous Solid Waste Management and Landfill Capacity in Illinois: 2004

Peoria	City/County L	andfill #2					
1 00110	elty/county 1	andin #2	County	Peoria			
		Mun	nicipality	Brimfield			
			Location		ottonwood Ro	ad	
			cation 2	309-565-428		44	
		Hours of o			a.m 6 p.m.	; Holidays: 5 a.m.	- 9 a.m. (Mon.
		Waste a	accepted	0 /		special, liquids	
			pping fee	\$35 per ton			
			Owner		d County of F	Peoria, Solid Waste	Disposal Board
		(Operator		gement of Illi		
			- F		9		
			Facility	y Facts			
		Identification	number	1438165003			
		Design capacity	y, cu.yds.	7,477,800			
	Total perm	itted landfill ar	ea, acres	99.6			
	Permi	tted disposal ar	ea, acres	60			
		tted elevation, f		782			
	Leach	nate monitoring	g stations	2			
		lwater monitori		9			
Methane collection system			n system	Under constr	uction		
	Years remaini	ng, estimated by	y landfill	19.1			
	Date/year to o	pen Date/year	r to close	3-9-98 - 2024	4		
Mod. #48	on 5-18-05 approved a li						
		Waste	Received:	2002, 2003	3, 2004		
	TOTAL W	ASTE ACCEPT	TED		OUT-OF-STA	ATE WASTE ACC	CEPTED
	gate cu. yds	tons	tons/day	y gate	e cu/yds.	tons	% of total
2002	596,422	180,734	695		0	0	0
2003	624,804	189,335	728		0	0	0
2004	513,433	155,586	598		0	0	0
2002 State	of Origin: Illinois only	2003 State of	f Origin: Illin	ois only 20	004 State of C	Origin: Illinois only	7
	Rei	maining Cap	acities: Ja	n. 1, 2004 a	and Jan. 1,	, 2005	
2004 certified gate cu. yds. (tons)			9,	738,000	(2,95	1,000)	
2005 certified gate cu. yds. (tons)			9,8	805,000	(2,97	1,000)	
			\J:4 1	Tm am c -42 :			
	G 11 177		Audits and		S		
		e Mgt. Fees paid		\$385,075			
	LF Paid Local	SW Fees to Cou		Peoria			
		Facility insp	ected by	Illinois EPA	, Peoria Regio	onal Office	

Contacts

Joint City and County of Peoria, Solid Waste Disposal Board Waste

419 Fulton St., Room 307 Peoria, IL 61602

Contact: Stephen Van Winkle

2 309-494-8800

Operator

Waste Management of Illinois Inc.**

11501 W. Cottonwood Road Brimfield, IL 61517

Contact: Steven R. Harenberg

2 309-565-4281

**A subsidiary of Waste Management Inc. Midwest, 1001 Fannin, Suite 4000, Houston, TX 77002, 713-512-6200. Regional Office: Waste Management of Illinois Inc., 1411 Opus Place, Suite 400, Downers Grove, IL 60515, 630-724-8400.

Peoria Disposal Co. Inc. County Peoria Municipality Peoria Location 4349 W. Southport Road **Location** 309-676-4893 Ext. 204 Mon.-Fri.: 7 a.m. - 3:30 p.m. Hours of operation Certified non-special process and remediation waste, special, Waste accepted hazardous* \$100 per ton Tipping fee Owner Peoria Disposal Co. Operator Peoria Disposal Co.

*Holds permit to accept hazardous waste.

Facil	litx	Facts

= ****===**J = ******				
Identification number	1438120003			
Design capacity, cu.yds.	1,847,000			
Total permitted landfill area, acres	90			
Permitted disposal area, acres	74			
Highest permitted elevation, feet (msl)	670			
Leachate monitoring stations	9			
Groundwater monitoring wells	26			
Methane collection system	None			
Years remaining, estimated by landfill	2.4			
Date/year to open Date/year to close	1979 - 2007			
·				

Waste Received: 2002, 2003, 2004

	TOTAL WASTE ACCEPTED			OUT-OF-STATE WASTE ACCEPTED		
	gate cu. yds	tons	tons/day	gate cu/yds.	tons	% of total
2002	139,075	42,144	162	64,549	19,560	46
2003	141,584	42,904	165	67,199	20,363	47
2004	175,952	53,319	205	96,317	29,187	55

2002 State of Origin: Arkansas, Illinois, Indiana, Iowa, Kentucky, Minnesota, Missouri, Nebraska, Tennessee, Wisconsin 2003 State of Origin: Arkansas, Illinois, Indiana, Iowa, Kentucky, Minnesota, Missouri, Nebraska, Tennessee, Wisconsin 2004 State of Origin: Arkansas, Illinois, Indiana, Iowa, Kentucky, Minnesota, Missouri, Nebraska, Tennessee, Wisconsin

Remaining Capacities: Jan. 1, 2004 and Jan. 1, 2005

2004 certified gate cu. yds. (tons)	744,000	(225,000)	
2005 certified gate cu. yds. (tons)	424,000	(128,000)	

Audits and Inspections

Solid Waste Mgt. Fees paid in 2004	\$23,790
LF Paid Local SW Fees to County/City	Peoria

Facility inspected by Illinois EPA, Peoria Regional Office

Contacts

Owner

Peoria Disposal Co. 4700 N. Sterling Ave., P.O. Box 9071

Peoria, IL 61614

Contact: Ronald L. Edwards 309-676-4893 Ext. 204

Operator

Peoria Disposal Co.

4700 N. Sterling Ave., P.O. Box 9071

Peoria, IL 61614

Contact: Ronald L. Edwards **3**09-676-4893 Ext. 204

Quad Cities Landfill, Phase IV

County	Rock Island
Municipality	Milan
Location	13606 Knoxville Road
Location 2	309-787-2303
Hours of operation	MonSat.: 5 a.m 6 p.m.
Waste accepted	Municipal, nonhazardous special, asbestos
Tipping fee	\$11 per cubic yard
Owner	Millennium Waste Inc.
Operator	Millennium Waste Inc.

Facility Facts

racinty racis				
Identification number	1610400018			
Design capacity, cu.yds.	7,852,200			
Total permitted landfill area, acres	142.21			
Permitted disposal area, acres	67.76			
Highest permitted elevation, feet (msl)	825			
Leachate monitoring stations	3			
Groundwater monitoring wells	20			
Methane collection system	Gas-to-energy (approved)			
Years remaining, estimated by landfill	12.5			
Date/year to open Date/year to close	1983 - 2017			
D : 1 (24.04.35.11.6 : 1 : /1.5	1 0004 35 11 6 1 1 1 1 1 1 1 1 1 1 1 1 1 1 1 1 1			

Permit renewed on 6-24-04. Module 6 west south portion (1.5 acres) approved on 8-9-04. Module 6 west north portion (1.75 acres) approved 9-28-04.

Waste Received: 2002, 2003, 2004

	TOTAL WASTE ACCEPTED			OUT-OF-STATE WASTE ACCEPTED		
	gate cu. yds	tons	tons/day	gate cu/yds.	tons	% of total
2002	877,625	265,947	1,023	434,075	131,538	49
2003	917,857	278,138	1,070	515,723	156,280	56
2004	1,254,030	380,009	1,462	826,858	250,563	66
2002 State	e of Origin: Illinois, Id	wa. Wisconsin	2003 State of Orig	in: Illinois, Iowa, W	isconsin 2004 S	State of Origin:

2002 State of Origin: Illinois, Iowa, Wisconsin 2003 State of Origin: Illinois, Iowa, Wisconsin 2004 State of Origin: Illinois, Iowa, Wisconsin

Remaining Capacities: Jan. 1, 2004 and Jan. 1, 2005

2004 certified gate cu. yds. (tons)	16,669,000	(5,051,000)
2005 certified gate cu. vds. (tons)	15.725.000	(4.765,000)

Audits and Inspections

Solid Waste Mgt. Fees paid in 2004	\$411,603
LF Paid Local SW Fees to County/City	Rock Island
Facility inspected by	Illinois EPA, Peoria Regional Office

Contacts

Owner Operator

Millennium Waste Inc. 13606 Knoxville Road Milan, IL 61264

Contact: Dominic J. Remmes

2 309-787-2303

Millennium Waste Inc. 13606 Knoxville Road Milan, IL 61264

Contact: Dominic J. Remmes

2 309-787-2303

Spoon Ridge Landfill County **Fulton** Municipality Fairview Location Route 1, Highway 97 North **Location** 309-778-2787 Mon.-Sun.: 24 hours a day Hours of operation Municipal, nonhazardous special Waste accepted Tipping fee N/A Owner BFI Waste Systems of North America Inc.** Operator BFI Waste Systems of North America Inc.**

Facility Facts				
Identification number	0578080002			
Design capacity, cu.yds.	84,620,000			
Total permitted landfill area, acres	1,038			
Permitted disposal area, acres	372			
Highest permitted elevation, feet (msl)	915			
Leachate monitoring stations	19			
Groundwater monitoring wells	32			
Methane collection system	None			
Years remaining, estimated by landfill	43*			
Date/year to open Date/year to close	5-31-93 - 2048			
Date/year to open Date/year to close	3-31-93 - 2046			

^{*}The site is operating in a diminished capacity, in response to unfavorable market conditions. Under fully operating conditions, the waste volume could be three million cu. yds. per year.

Waste	Received:	2002	2003	2004
vv asic	NCCCIVCU.	4004.	-4VV.).	400+

	TOTAL WA	TOTAL WASTE ACCEPTED			ATE WASTE ACCE	PTED
	gate cu. yds	tons	tons/day	gate cu/yds.	tons	% of total
2002	13	4	0	13	4	100
2003	10	3	0	0	0	0
2004	8,359	2,533	10	0	0	0
2002 State	e of Origin: Illinois, Iowa	2003 State	of Origin: Illinois only	2004 State of	Origin: Illinois only	

Remaining Capacities: Jan. 1, 2004 and Jan. 1, 2005 2004 certified gate cu. yds. (tons) 130,465,000 (39,535,000) 2005 certified gate cu. yds. (tons) 130,458,000 (39,533,000)

Audits and Inspections			
Solid Waste Mgt. Fees paid in 2004 \$0*			
LF Paid Local SW Fees to County/City	False		
Facility inspected by	Illinois EPA, Peoria Regional Office		

^{*}No fees were paid due to credit balance

Contacts

BFI Waste Systems of North America Inc.**
Route 1, Highway 97 North

Fairview, IL 61432 Contact: John McDonnell

Owner

2 309-778-2787 or 708-824-3060

Operator

BFI Waste Systems of North America Inc.**

Route 1, Highway 97 North Fairview, IL 61432 Contact: John McDonnell

2 309-778-2787 or 708-824-3060

^{**}A subsidiary of Allied Waste Industries Inc., 15880 N. Greenway-Hayden Loop, Suite 100, Scottsdale, AZ 85260, 480-627-2700. Regional Office: 13832 S. Kostner, Crestwood, IL 60445, 708-824-3060.

Tazev	vell Recycling an	nd Disposa	al Facilit	\mathbf{y}			
			County	Tazewe	1		
		Mun	nicipality	East Peo			
			Location		Washington St.		
			cation 2	309-694			
		Hours of o			nt.: 5 a.m 6 p.m.	; Holidays: Mon	-Sat.: 5 a.m 9
		Waste	accepted	•	al, nonhazardous s	special, liquids fo	r solidification
			pping fee	\$35 per		•	
		•	Owner	Waste N	Ianagement of Illin	nois Inc.**	
		(Operator	Waste N	Ianagement of Illin	nois Inc.**	
			•				
			Facility	y Facts			
		Identification		1798060			
		Design capacity		4,806,70)9		
		itted landfill ar		154			
		ted disposal ar		84			
	Highest permit			764.8			
Leachate monitoring stations			g stations	2			
Groundwater monitoring wells		ing wells	20				
Methane collection system			n system	Gas-to-e	energy, flares		
Years remaining, estimated by landfill			y landfill	< 1			
	Date/year to op	oen Date/year	r to close	1975 - 2	005*		
*Site still	open as of December 200	5.					
		Waste	Received:	2002,	2003, 2004		
	TOTAL W.	ASTE ACCEPT	TED	_	OUT-OF-STA	TE WASTE AC	CCEPTED
	gate cu. yds	tons	tons/day	7	gate cu/yds.	tons	% of total
2002	774,567	234,717	903		0	0	0
2003	921,317	279,187	1,074		0	0	0
2004	471,923	143,007	550		0	0	0
	e of Origin: Illinois only		f Origin: Illin	ois only		rigin: Illinois on	
	Rer	naining Cap	acities: Ja	n. 1, 20	04 and Jan. 1,	2005	
	2004 cert	ified gate cu. yo	ds. (tons)		530,000	(1	61,000)
2005 certified gate cu. yds. (tons)			442,000	(1	34,000)		
			ال مده ماناد ا	T	4:0		
	Solid Woods	e Mgt. Fees paid	Audits and				
				\$331,20 Tazewe			
LF Paid Local SW Fees to County/City						1000 0 =	11.0
		Facility insp	pected by		EPA, Peoria Regio Department	onal Office & Taz	ewell County

Solid Waste Mgt. Fees paid in 2004	\$331,206
LF Paid Local SW Fees to County/City	Tazewell
Facility inspected by	Illinois EPA, Peoria Regional Office & Tazewell County Health Department

Contacts

Owner Operator Waste Management of Illinois Inc.**

Waste Management of Illinois Inc.** 3550 E. Washington St. East Peoria, IL 61611

Contact: Steven R. Harenberg **2** 309-694-0295

3550 E. Washington St. East Peoria, IL 61611 Contact: Steven R. Harenberg

2 309-694-0295

**A subsidiary of Waste Management of IL & Waste Management Inc. Midwest, 1001 Fannin, Suite 4000, Houston, TX 77002, 713-512-6200. Regional Office: Waste Management of Illinois Inc., 1411 Opus Place, Suite 400, Downers Grove, IL 60515, 630-724-8400.

Upper Rock Island County Landfill County Rock Island Municipality East Moline 17201 20th Ave. North Location **Location** 309-496-2396 Mon.-Sat.: 6 a.m. - 6 p.m. Hours of operation Waste accepted Municipal, nonhazardous special Tipping fee \$34 per ton Owner Upper Rock Island County Landfill Inc.** Upper Rock Island County Landfill Inc.** Operator

Facility Facts					
Identification number	1618100014				
Design capacity, cu.yds.	11,079,400				
Total permitted landfill area, acres	195*				
Permitted disposal area, acres	107.56				
Highest permitted elevation, feet (msl)	742				
Leachate monitoring stations	10				
Groundwater monitoring wells	15				
Methane collection system	Gas-to-energy				
Years remaining, estimated by landfill	18				
Date/year to open Date/year to close	12-31-81 - 2022				

^{*}Permit Mod. #34 approved operation of fill area for a 5.87 ac. cell on 2-9-04. Phase 2 of the leachate recycling system installed on 8-26-04.

Waste	Received:	2002.	2003.	2004
v v asic	MCCCIVCU.	4004	4000	4VVT

	TOTAL WA	TOTAL WASTE ACCEPTED		OUT-OF-STATE WASTE ACCEPTED		PTED
	gate cu. yds	tons	tons/day g	gate cu/yds.	tons	% of total
2002	926,911	280,882	1,080	337,082	102,146	36
2003	942,310	285,548	1,098	275,804	83,577	29
2004	1,080,568	327,445	1,259	359,769	109,021	33
2002 Stat	e of Origin: Illinois, Iowa	2003 State	e of Origin: Illinois, Iowa	2004 State	of Origin: Illinois, Iow	a

Remaining Capacities: Jan. 1, 2004 and Jan. 1, 2005

2004 certified gate cu. yds. (tons)	15,367,000	(4,657,000)
2005 certified gate cu. yds. (tons)	19,224,000	(5,825,000)

Audits and Inspections

Solid Waste Mgt. Fees paid in 2004	\$566,806
LF Paid Local SW Fees to County/City	Rock Island
Facility inspected by	Illinois EPA, Peoria Regional Office

Contacts

Upper Rock Island County Landfill Inc.**

17201 20th Avenue North, P.O. Box 159 East Moline, IL 61244

Contact: David Geier 309-496-2396

Operator

Upper Rock Island County Landfill Inc.**
17201 20th Avenue North, P.O. Box 159

East Moline, IL 61244 Contact: David Geier ■ 309-496-2396

^{**}A subsidiary of Allied Waste Industries Inc., 15880 N. Greenway-Hayden Loop, Suite 100, Scottsdale, AZ 85260, 480-627-2700. Regional Office: 13832 S. Kostner, Crestwood, IL 60445, 708-824-3060.

Kewanee Solid Waste Transfer Station (Active)		
County	Henry	
Municipality	Kewanee	
Location	Fisher Avenue	
Location 		
Hours of operation	MonFri.: 7 a.m 3 p.m.	
Waste accepted	Municipal, C & D debris	

\$36.27/ton

City of Kewanee

City of Kewanee

Facility Facts

Identification number	0730650023
Opened, year	1993
Facility acreage	2.1

Tipping fee Owner

Operator

Waste Received: 2002, 2003, 2004

	Tons per year	Tons per day (average)
2002	8,300	34
2003	10,050	41
2004	8,930	36

Inspections

Facility inspected by Illinois EPA, Peoria Regional Office

Contacts

Owner	Operator	
City of Kewanee	City of Kewanee	
Kip Spear	Kip Spear	
401 E. Third St.	401 E. Third St.	
Kewanee, IL 61443	Kewanee, IL 61443	
3 09-852-2611	3 309-852-2611	

Monmouth Municipal Transfer Station (Active)		
County	Warren	
Municipality Monmouth		
Location	836 186th Ave.	
Location 309-734-2515		
Hours of operation MonFri.: 8 a.m 4 p.m.; Sat.: 8 a.m noon		
Waste accepted	Municipal	

Tipping fee

Owner Operator

Facility Facts Identification number 1878080001 Opened, year 1983 Facility acreage 3.5

\$17.50/yd. (compacted), \$8.50/yd. (loose)

City of Monmouth, Public Works

City of Monmouth, Public Works

Waste Received: 2002, 2003, 2004

	Tons per year	Tons per day (average)
2002	1,755	7
2003	2,175	9
2004	1,796	6

Inspections

Facility inspected by Illinois EPA, Peoria Regional Office

Contacts

Owner		Operator

City of Monmouth, Public Works Andrew Jackson 100 E. Broadway Monmouth, IL 61462 \$\approx 309-734-2141 City of Monmouth, Public Works Andrew Jackson 100 E. Broadway Monmouth, IL 61462 309-734-2141

Peoria City/County Compost LSW Transfer Station (New)

County	Peoria	
Municipality	Brimfield	
Location	11501 W. Cottonwood Road	
Location 🖀	309-565-4281	
Hours of operation	MonSat.: 6 a.m 7 p.m.	
Waste accepted	ed Landscape waste only	
Tipping fee	N/A	
Owner	Joint City and County of Peoria Solid Waste Disposal Board	
Operator	Waste Management of Illinois Inc.**	

Facility Facts

Identification number	1438165005
Opened, year	2002*
Facility acreage	1.4
*0 12.2.02	

*Open, 12-2-02

Waste Received: 2002, 2003, 2004

	Tons per year	Tons per day (average)
2002	0	0
2003	3,400	12
2004	3,641	13

Inspections

Facility inspected by Illinois EPA, Peoria Regional Office

Contacts

Owner Operator

Joint City and County of Peoria Solid Waste Disposal Board Stephen Van Winkle 419 Fulton St., Room 307

Peoria, IL 61602

2 309-494-8800

Waste Management of Illinois Inc.**

Steven R. Harenberg 11501 W. Cottonwood Road Brimfield, IL 61517

2 309-565-4281

^{**}A subsidiary of Waste Management of IL & Waste Management Inc. Midwest, 1001 Fannin, Suite 4000, Houston, TX 77002, 713-512-6200. Regional Office: Waste Management of Illinois Inc., 1411 Opus Place, Suite 400, Downers Grove, IL 60515, 630-724-8400.

Wigand Recycling & Transfer Facility (Active)

County	Peoria
Municipality	Chillicothe
Location	19908 N. Route 29
Location 2	309-274-4589
Hours of operation	MonFri.: 5:30 a.m 6 p.m.; Sat. 7a.m 2p.m.
Waste accepted	Municipal, recyclables, landscape waste
Tipping fee	N/A
Owner	Wigand Disposal Co.**
Operator	Wigand Disposal Co.

Facility Facts

Identification number	1430205031
Opened, year	1998
Facility acreage	2.1

Waste Received: 2002, 2003, 2004

	Tons per year	Tons per day (average)
2002	0	0
2003	0	0
2004	0	0

Tons per year and average tons per day are unknown.

Inspections

Facility inspected by Illinois EPA, Peoria Regional Office

Contacts

Owner	Operator

Wigand Disposal Co.**

Ronald L. Edwards

4700 N. Sterling Ave., P.O. Box 9071

Wigand Disposal Co.

Ronald L. Edwards

4700 N. Sterling Ave.

4700 N. Sterling Ave., P.O. Box 9071
Peoria, IL 61612-9071
Peoria, IL 61612-9071
Peoria, IL 61612-9071

Peoria, IL 61612-9071 Peoria, IL 61612 **☎** 309-676-4893 **☎** 309-676-4893

^{**}A subsidiary of Coulter Companies, P.O. Box 9071, Peoria, IL 61612-9071, 309-676-4893.

Knox County Landfill Compost Site (A	Knox	
County Municipality	Oneida	
Location	996 Knox Rd. 2150E, P.O. I	Box 407
Location 2	309-375-6795	DOX 407
Hours of operation	MonFri.: 8 a.m 4 p.m.; \$	Sat.: 8 a.m noon
Waste Accepted	Landscape waste*	<u> </u>
Owner	Knox County Landfill Dept.	
Operator	Knox County Landfill Dept.	
*Maximum amounts accepted 50,000 cu. yds. per year.		
Facility Facts		
Identification number	0950600001	
Date/Year Open - Date/Year Closed	4-10-90 -	
Permit Expires	10-1-08*	
Facility Inspected By	Illinois EPA, Peoria Region	al Office
*Permit renewed on 11-26-03 for another five years.	, ,	
Landscape Waste Received (cu. yds): 2002, 2003 & 2004		
Grass	Leaves	Brush
cu. yds.	cu. yds.	cu. yds.
2002 0	0	0
2003 0	0	0
2004 0	0	0
*Landscape waste components not itemized.	0	<u> </u>
Γotal Landscape Waste Received (tons): 2002, 2003 & 200	1	
)
2002 tons per year	3,298	
2003 tons per year	3,555	
2004 tons per year	3,628	3
2004 A		
2004 Amounts Used/Sold (cubic yards)		
	Composted	Chipped/Shredded
Land Reclamation	0	0
Daily Landfill Cover	0	0
Final Landfill Cover	360	0
Landscaping	0	0
Land Application at Agronomic Rates	0	0
Other	0	0
TOTAL	360	0
-		
Contacts		
Owner	Operator	
Vnov County I andfill Dont	_	
Knox County Landfill Dept. Larry Larson	Knox County Landfill Dept. Larry Larson	
1361 W. Fremont St.	1361 W. Fremont St.	
Galesburg, IL 61401	Galesburg, IL 61401	

Monmouth Municipal (Active)	W/			
County	Warren			
Municipality Location	Monmouth 836 186th Ave.			
Location 2	309-734-4026			
Hours of operation		m.; Sat.: 7:30 a.m 11:30 p.m		
Waste Accepted	Grass, leaves, brush	, Sat 7.30 a.m. 11.30 p.m.		
Owner	City of Monmouth, Public Wo	orks		
Operator	City of Monmouth, Public Wo			
*Maximum amounts accepted 20,000 cu. yds. per year.				
Facility Facts				
Identification number	1878080001			
Date/Year Open - Date/Year Closed	6-15-90 -			
Permit Expires	1-1-09*			
Facility Inspected By	Illinois EPA, Peoria Regional	Office		
*Permit renewed, 1-27-04.	,			
Landscape Waste Received (cu. yds): 2002, 2003 & 2004				
Grass	Leaves	Brush		
cu. yds.	cu. yds.	cu. yds.		
2002 3,238	4,528	2,168		
2003 4,111	4,070	2,342		
	,	,		
2004 3,448	3,101	9,818		
		9,818		
		9,818		
		9,818		
Total Landscape Waste Received (tons): 2002, 2003 & 2004	1	9,818		
Total Landscape Waste Received (tons): 2002, 2003 & 2004 2002 tons per year	2,526	9,818		
Total Landscape Waste Received (tons): 2002, 2003 & 2004 2002 tons per year 2003 tons per year	2,526 2,810	9,818		
Total Landscape Waste Received (tons): 2002, 2003 & 2004 2002 tons per year 2003 tons per year 2004 tons per year	2,526 2,810	9,818		
Total Landscape Waste Received (tons): 2002, 2003 & 2004 2002 tons per year 2003 tons per year 2004 tons per year 2004 Amounts Used/Sold (cubic yards)	2,526 2,810	9,818 Chipped/Shredded		
Total Landscape Waste Received (tons): 2002, 2003 & 2004 2002 tons per year 2003 tons per year 2004 tons per year 2004 Amounts Used/Sold (cubic yards)	2,526 2,810 3,471			
Total Landscape Waste Received (tons): 2002, 2003 & 2004 2002 tons per year 2003 tons per year 2004 tons per year 2004 Amounts Used/Sold (cubic yards)	2,526 2,810 3,471	Chipped/Shredded		
Total Landscape Waste Received (tons): 2002, 2003 & 2004 2002 tons per year 2003 tons per year 2004 tons per year 2004 Amounts Used/Sold (cubic yards)	2,526 2,810 3,471 Composted	Chipped/Shredded		
Total Landscape Waste Received (tons): 2002, 2003 & 2004 2002 tons per year 2003 tons per year 2004 tons per year 2004 Amounts Used/Sold (cubic yards) Land Reclamation Daily Landfill Cover	2,526 2,810 3,471 Composted 0	Chipped/Shredded 0 0		
Total Landscape Waste Received (tons): 2002, 2003 & 2004 2002 tons per year 2003 tons per year 2004 tons per year 2004 Amounts Used/Sold (cubic yards) Land Reclamation Daily Landfill Cover Final Landfill Cover Landscaping	2,526 2,810 3,471 Composted 0 0	Chipped/Shredded 0 0 0		
Total Landscape Waste Received (tons): 2002, 2003 & 2004 2002 tons per year 2003 tons per year 2004 tons per year 2004 Amounts Used/Sold (cubic yards) Land Reclamation Daily Landfill Cover Final Landfill Cover Landscaping Land Application at Agronomic Rates	2,526 2,810 3,471 Composted 0 0 0	Chipped/Shredded 0 0 0 118		
Total Landscape Waste Received (tons): 2002, 2003 & 2004 2002 tons per year 2003 tons per year 2004 tons per year 2004 Amounts Used/Sold (cubic yards) Land Reclamation Daily Landfill Cover Final Landfill Cover Landscaping Land Application at Agronomic Rates Other	2,526 2,810 3,471 Composted 0 0 0 172 0	Chipped/Shredded 0 0 0 118 0		
Total Landscape Waste Received (tons): 2002, 2003 & 2004 2002 tons per year 2003 tons per year 2004 tons per year 2004 Amounts Used/Sold (cubic yards) Land Reclamation Daily Landfill Cover Final Landfill Cover Landscaping Land Application at Agronomic Rates	2,526 2,810 3,471 Composted 0 0 0 172 0 0	Chipped/Shredded 0 0 0 118 0 0		
Total Landscape Waste Received (tons): 2002, 2003 & 2004 2002 tons per year 2003 tons per year 2004 tons per year 2004 Amounts Used/Sold (cubic yards) Land Reclamation Daily Landfill Cover Final Landfill Cover Landscaping Land Application at Agronomic Rates Other TOTAL	2,526 2,810 3,471 Composted 0 0 0 172 0 0	Chipped/Shredded 0 0 0 118 0 0		
Total Landscape Waste Received (tons): 2002, 2003 & 2004 2002 tons per year 2003 tons per year 2004 tons per year 2004 Amounts Used/Sold (cubic yards) Land Reclamation Daily Landfill Cover Final Landfill Cover Landscaping Land Application at Agronomic Rates Other TOTAL	2,526 2,810 3,471 Composted 0 0 0 172 0 0	Chipped/Shredded 0 0 0 118 0 0		
Total Landscape Waste Received (tons): 2002, 2003 & 2004 2002 tons per year 2003 tons per year 2004 tons per year 2004 Amounts Used/Sold (cubic yards) Land Reclamation Daily Landfill Cover Final Landfill Cover Landscaping Land Application at Agronomic Rates Other TOTAL Contacts Owner	2,526 2,810 3,471 Composted 0 0 0 172 0 0 172	Chipped/Shredded 0 0 0 118 0 0 118		
Total Landscape Waste Received (tons): 2002, 2003 & 2004 2002 tons per year 2003 tons per year 2004 tons per year 2004 Amounts Used/Sold (cubic yards) Land Reclamation Daily Landfill Cover Final Landfill Cover Landscaping Land Application at Agronomic Rates Other TOTAL Contacts Owner City of Monmouth, Public Works	2,526 2,810 3,471 Composted 0 0 172 0 172 Operator City of Monmouth, Public Work Output Composted Output C	Chipped/Shredded 0 0 0 118 0 0 118		
Total Landscape Waste Received (tons): 2002, 2003 & 2004 2002 tons per year 2003 tons per year 2004 tons per year 2004 Amounts Used/Sold (cubic yards) Land Reclamation Daily Landfill Cover Final Landfill Cover Landscaping Land Application at Agronomic Rates Other TOTAL	2,526 2,810 3,471 Composted 0 0 0 172 0 0 172	Chipped/Shredded 0 0 0 118 0 0 118		
Total Landscape Waste Received (tons): 2002, 2003 & 2004 2002 tons per year 2003 tons per year 2004 tons per year 2004 Amounts Used/Sold (cubic yards) Land Reclamation Daily Landfill Cover Final Landfill Cover Landscaping Land Application at Agronomic Rates Other TOTAL Contacts Owner City of Monmouth, Public Works Andrew Jackson	2,526 2,810 3,471 Composted 0 0 172 0 0 172 Operator City of Monmouth, Public Work Andrew Jackson	Chipped/Shredded 0 0 0 118 0 0 118		

	County	Tazewell			
	Municipality	Pekin			
	Location	14379 Illinois Route 29	1		
	Location 🖀	309-347-7166			
	Hours of operation	MonFri.: 7:30 a.m 4	4 p.m.		
	Waste Accepted	Grass, leaves, brush			
	Owner	D. J. Mahoney Inc.			
	Operator	City of Pekin, Mayor's	Office**		
Facility Facts					
	Identification number	1790600019			
Date/Year	Open - Date/Year Closed	9-20-90 -			
	Permit Expires	3-31-09*			
	Facility Inspected By	Illinois EPA, Peoria Regional Office & Tazewell County Head Department			
*Permit renewed on 9-1-04					
Landscape Waste Received (cu.	yds): 2002, 2003 & 2004				
Grass		Leaves	Brush		
cu. yds	•	cu. yds.	cu. yds.		
2002 2,351		3,200	2,830		
2003 2,150		3,050	2,560		
2004 0		0	0		
*Landscape waste components no	ot itemized.				
Total Landscape Waste Receive	ed (tons): 2002, 2003 & 2004	1			
	2002 tons per year		1,960		
	2003 tons per year		1,854		
	2004 tons per year	3	3,561		
2004 Amounts Used/Sold (cubic	yards)				
	(Composted	Chipped/Shredded		
Land Red	clamation	0	0		
Daily Land	fill Cover	0	0		
Final Land		0	0		
	ndscaping	0	0		
Land Application at Agronor	mic Rates	10,685	0		
	Other	0	0		
	TOTAL	10,685	0		

Owner Operator

D. J. Mahoney Inc. Jerry Mahoney 14379 Illinois Route 29 Pekin, IL 61554

2 309-347-2874

City of Pekin, Mayor's Office**
Frank Mackaman
111 S. Capitol St.
Pekin, IL 61554
309-477-2300

^{**}City of Pekin holds operator permit, but D. J. Mahoney Inc. actually owns and operates the compost facility.

	County	Peoria			
	Municipality	Brimfield			
	Location	11501 W. Cottonwood	Road		
	Location 🖀	309-565-4281			
	Hours of operation	MonSat.: 6 a.m 7 p	o.m.		
	Waste Accepted	Grass, leaves, brush*			
	Owner	City of Peoria/County			
		Joint Solid Waste Disp			
2.5	Operator	Waste Management of Illinois Inc.**			
Maximum amounts accepted	1 60,000 cu. yds. per year.				
Facility Facts					
	Identification number	1438165005			
Date/Y	ear Open - Date/Year Closed	6-1-90 -			
	Permit Expires	10-1-08*			
	Facility Inspected By	Illinois EPA, Peoria Re	egional Office		
*Permit renewed for five mor	re years on 11-7-03.		-		
	(cu. yds): 2002, 2003 & 2004				
	rass	Leaves	Brush		
cu.	yds.	cu. yds.	cu. yds.		
	827	11,308	52,769		
2003 3,	190	12,760	59,553		
2004 2.	.855	11,419	53,288		
		,	,		
Total Landscape Waste Rec	eived (tons): 2002, 2003 & 200	04			
•	2002 tons per year		1,308		
	2003 tons per year		2,761		
	2004 tons per year		1,419		
	2004 tons per year	1	1,417		
2004 Amounts Used/Sold (co	ubic yards)				
	·	Composted	Chipped/Shredded		
Land	Reclamation	0	0		
	andfill Cover	0	10,600		
	andfill Cover	0	0		
	Landscaping	107	0		
Land Application at Agre	<u> </u>		0		
Land Application at Agre		0			
	Other	0	0		
	TOTAL	107	10,600		

Owner

City of Peoria/County of Peoria, Solid Waste Disposal Board Stephen VanWinkle 419 Fulton St., Room 307 Peoria, IL 61602 \$\mathrm{2}\$ 309-494-8800

Operator

Waste Management of Illinois Inc.**
Steven R. Harenberg
11501 W. Cottonwood Road
Brimfield, IL 61517

☎ 309-565-4281

Upper Rock Island County Landfill Compost Site #2 (Active) County Rock Island Municipality East Moline Location 17201 20th Ave. North 309-496-2396 **Location** Mon.-Sat.: 6 a.m. - 6 p.m. Hours of operation Grass, leaves, brush* Waste Accepted Upper Rock Island County Landfill Inc.** Owner Operator Upper Rock Island County Landfill Inc.** *Maximum amounts accepted 10,000 cu. yds. per year. **Facility Facts Identification number** 1618100014 Date/Year Open - Date/Year Closed 8-16-93 & 12-13-01 - Site 1 - 2002 **Permit Expires** Site 1 - 9-1-06; Site 2 10-1-07* **Facility Inspected By** Illinois EPA, Peoria Regional Office *New permit issued 11-1-02. Site 1 ceased accepting waste in 2002. Letter of Closure needed for Site 1. Landscape Waste Received (cu. yds): 2002, 2003 & 2004 Grass **Brush** Leaves cu. yds. cu. yds. cu. yds. 2002 2,718 2,718 1,629 2003 3,553 3,648 1,758 2004 5,877 6,401 2,082 Total Landscape Waste Received (tons): 2002, 2003 & 2004 2002 tons per year 1,876 2,427 2003 tons per year 2004 tons per year 3,641 2004 Amounts Used/Sold (cubic yards) Composted Chipped/Shredded **Land Reclamation** 0 10,480 0 **Daily Landfill Cover** 0 Final Landfill Cover 0 Landscaping 0 0 **Land Application at Agronomic Rates** 0 0 0 0 Other

Contacts

Owner Operator

TOTAL

Upper Rock Island County Landfill Inc.**
David Geier

17201 20th Ave. North, P.O. Box 159 East Moline, IL 61244

2 309-496-2396

Upper Rock Island County Landfill Inc.**

0

David Geier

10,480

17201 20th Ave. North, P.O. Box 159

East Moline, IL 61244

2 309-496-2396

^{**}A subsidiary of Allied Waste Industries Inc., 15880 N. Greenway-Hayden Loop, Suite 100, Scottsdale, AZ 85260, 480-627-2700. Regional Office: 13832 S. Kostner, Crestwood, IL 60445, 708-824-3060.

Region Four: East Central Illinois

Landfills Transfer Stations Compost Facilities

Trash Could Ruin Us All!

Dirty roads and messy streets,
How will we survive?
Air is dirty,
Waters black,
The trees are going to cry.

The air is filled with gas and oil, There are tires in the streets, And leaks in tanks go washing down, Quickly through the streams.

> Birds are dying, Fish are too. It's time to clean up, So how about you?

Does it seem like a lot?
What can you do?
Recycle clean up,
And there's more you can do.

I don't have time to name them all, But if nobody helps, TRASH COULD RUIN US ALL!

Kelsey Swindle - Lisle Junior High School, Lisle

2003-2004 Winner of Illinois EPA's School Poetry, Prose and Poster Contest for 5th and 6th graders

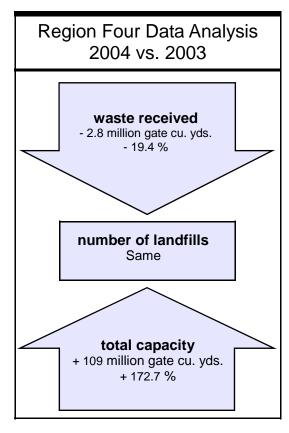
ORE THAN 11.2 MILLION GATE CUBIC YARDS OF WASTE WAS accepted in East Central Illinois during 2004. This figure is down 19.4 percent from the previous year, a difference of 2.8 million cubic yards. Sixty-four percent of that region's total waste receipts was accepted at Livingston Landfill, Pontiac.

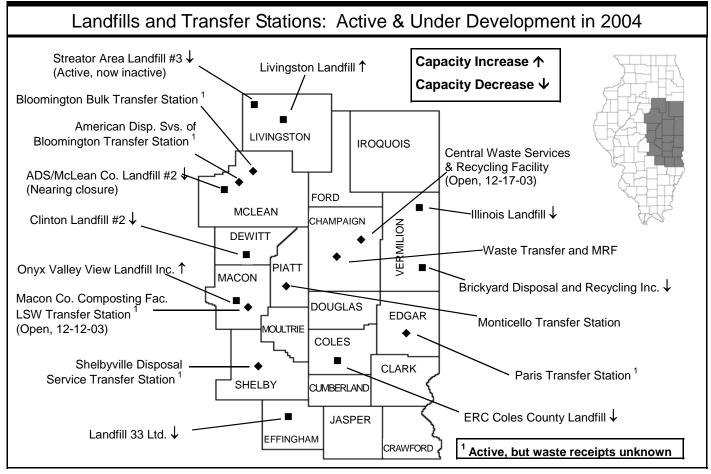
In fact, Livingston Landfill accepted more waste than any other landfill in the State, a total of almost 7.6 million gate cubic yards, almost double that of the next to largest recipient. Onyx/Orchard Hills Landfill, Davis Junction, took the number two slot, having accepted 4.7 million gate cubic yards of waste in 2004.

As of Jan. 1, 2005, an additional 109 million gate cubic yards of landfill capacity was available in Region Four, this figure increased 172.7 percent from the previous year.

Available capacity reported in the region on Jan. 1, 2005 at nine landfills was almost 171.9 million gate cubic yards.

American Disposal Services/McLean County Landfill, Bloomington, proposed to close some time during 2005. This site was still open, as of September, 2005. Another landfill, Streator Area Landfill #3, Streator, was active during 2004, but became inactive in April, 2005. The landfill is being prepared for future waste acceptance.





Region Four Solid Waste Statistics

Counties 19
Area (square miles) 12,096
Population (est.) 863,227

Landfill life expectancy
Years remaining 15 *

Landfills
Active in 2004 9

Transfer Stations
Active in 2004 8
New in 2003 2

Compost facilities
Active in 2004 4
New in 2004 1

*Total remaining capacity (from table below) divided by total waste accepted. Tells how long the region may be served by local landfills at current disposal rates, barring capacity adjustments, until capacity is depleted.

Livingston Landfill ranked second in capacity remaining

Almost 70 percent of the capacity available in the region is at Livingston Landfill, ranked second in the State. Fifteen years of capacity remain in the region.

On Oct. 8, 2004, Illinois EPA approved Livingston Landfill's permit that included a 48 acre horizontal expansion of Parcel ABC, a 159 acre horizontal expansion of Parcel D, and a 75 foot vertical increase over Parcel D. This added 50.5 million cubic yards airspace capacity at this landfill.

Clinton Landfill #2 also received an Illinois EPA permit to open a new area named Phase 5B on March 25, 2004.

Streator Area Landfill's vertical expansion was approved on June 4, 2003. This landfill became inactive as of April, 2005, while the landfill is being prepared to accept waste. New cells opened at Brickyard Disposal and Recycling, Danville, on Feb. 7, 2003 and Dec. 11, 2003, and at Livingston Landfill on Dec. 30, 2003.

An expansion of almost 1.2 million in-place cubic yards was approved for Landfill 33, Effingham, on June 28, 2002. Two lateral expansions totaling 1.6 million in-place cubic yards at ERC Coles County Landfill, Charleston, were approved on May 13th and September 10th in 2002. A 12 acre cell 10B opened on April 20, 2005 at ERC Coles County Landfill.

Landfills: Waste Accepted 2004; Remaining Capacities Jan. 1, 2005

			Was	te	Сара		Disp. Area	Close
	Municipality	County	Cu. Yds.	Rank	Cu. Yds.	Rank ²	Acres	Year
ADS/McLean County Landfill #2	Bloomington	McLean	249,705	39	138,000	50	31	2005
Brickyard Disp. and Recyc. Inc. *3	Danville	Vermilion	1,057,408	16	18,837,000	15	152*	2022
Clinton Landfill #2 * 4	Clinton	DeWitt	937,526	18	3,518,000	36	63.9*	2008
ERC Coles County Landfill 5	Charleston	Coles	283,959	36	799,000	42	43	2007
Illinois Landfill *	Hoopeston	Vermilion	182,789	43	21,503,000	12	120.5	2122
Landfill 33 Ltd. ⁶	Effingham	Effingham	256,139	38	3,280,000	38	40.6*	2017
Livingston Landfill 7	Pontiac	Livingston	7,547,607	1	119,986,000	2	254	2026
Onyx Valley View Landfill Inc. *	Decatur	Macon	740,857	21	3,831,000	35	64.1	2010
Streator Area Landfill #3 * 8	Streator	Livingston	554,032	23	239,000	48	20.4	2005
Totals			11,255,990		171,892,000			

^{*} Five landfills accepted out-of-state waste during 2004 totaling 116,062 gate cubic yards, or 1% of the region's total.

¹ Standing among 52 landfills that accepted waste during 2004.

² Standing among 51 landfills that reported capacity as of Jan. 1, 2005.

³ Cell 4C approved on 2-7-03; and Cell 5A approved on 12-11-03.

⁴ Mod. #35 approved operation of Phase 5B on 3-25-04.

⁵ Permits for lateral expansions of one million and 600,000 in-place cubic yards approved on 5-13-02 and 9-10-02. Operation of Cell 10B approved on 4-20-05.

⁶ Permit for a vertical expansion of 1.2 million in-place cubic yards approved on 6-28-02.

⁷ Operation of Cell D-6 permitted on 12-30-03. Expansions totalling 50.5 million in-place cu. yds. of capacity approved on 10-8-04.

⁸ Vertical expansion of 480,000 in-place cu. yds. approved on 6-4-03. Site became inactive as of 4-05.

Ambraw Valley Solid Waste Agency, Macon and Vermilion counties have delegated duties

The Illinois EPA has delegated inspection authority to Ambraw Valley Solid Waste Agency covering the counties of Crawford, Lawrence and Richland, the Macon County Solid Waste Management Department and the Vermilion County Health Department.

Delegation agreements authorize these agencies to conduct many of the duties that would otherwise have to be performed by the Illinois EPA's Champaign field office: investigations into complaints about open dumping, inspecting pollution control facilities, investigating and enforcing suspected violations of land pollution laws.

Transfer station reporting is voluntary

Only three of the Region's eight transfer stations voluntarily reported solid waste accepted in 2004. The 99,500 ton figure of waste receipts underrepresents what is actually happening in the region due to the lack of data being voluntarily reported.

Transfer Stations: Waste Handled 2004					
	Municipality	County	Tons		
American Disp. Serv. TS ¹	Bloomington	McLean	0		
Bloomington Bulk Transfer Station 1	Bloomington	McLean	0		
Central Waste Services & Recycling ²	Urbana	Champaign	90,150		
Macon County Composting ^{1 & 3}	Decatur	Macon	0		
Monticello Transfer Station	Monticello	Piatt	1,400		
Paris Transfer Station	Paris	Edgar	0		
Shelbyville Disposal Service TS ¹	Shelbyville	Shelby	0		
Waste Transfer & Mat'l. Recovery	Champaign	Champaign	8,000		
Total			99,550		
¹ Active in 2004, but waste receipts	unknown.				
² Open, 12-17-03					
³ LSW transfer station open, 12-12-	∙03.				

Composting activity reported to Illinois EPA

Almost 27,000 gate tons of landscape waste were processed at four compost facilities in Region Four. Macon County Composting, Decatur, opened under a new operator in 2003. Decatur Compost Inc. opened for business in April, 2004.

Compost Facilities	: Waste A	Accepted	2004
	Municipality	County	Tons
Brickyard Disp. & Recy. Compost	Danville	Vermilion	3,678
Decatur Compost Inc. 1	Decatur	Macon	2,965
Macon County Composting ²	9,144		
Urbana Municipal Landscape	Urbana	Champaign	11,029
Total			26,816
¹ Open, 4-5-04 ² New o	operator in 2003	3	

Expansions approved at Livingston Landfill, Pontiac in October, 2004

Illinois EPA approved on 10-8-04, a 207 acre horizontal and 75 foot vertical expansion totalling 50.5 million in-place cu. yds.

Questions and Complaints

Illinois EPA Region Four personnel investigate reports of suspected illegal waste disposal, and inspect the region's landfills, transfer stations and compost facilities, except in **Crawford, Macon and Vermilion counties**, where joint responsibility has been delegated to local authorities.

Questions or complaints concerning pollution control facilities, open dumping or other incidents should be directed to the office having jurisdiction over the site:

Illinois EPA 2125 S. 1st St. Champaign, IL 61820

Phone: 217-278-5800 Fax: 217-278-5808

Ambraw Valley Solid Waste Agency (Crawford County)

P.O. Box 83, 1630-1700 S. Eaton St.

Robinson, IL 62454-3638 Phone: 618-544-7045 Fax: 618-544-5027

Macon County Solid Waste Management Department Room 212

141 S. Main

Decatur, IL 62523-1293 Phone: 217-425-4505 Fax: 217-424-1459

Vermilion County Health Department

200 S. College St., Suite A

Danville, IL 61832 Phone: 217-431-2662 Fax: 217-431-7483

Municipal Waste Management Plans

The Solid Waste Planning and Recycling Act requires all Illinois counties and the City of Chicago to develop, adopt and implement 20-year municipal waste management plans.

Plans include programs and recommendations to achieve solid waste management goals, which typically include waste reduction, recycling, incineration and landfilling as program options.

The law requires each plan to include a program designed to recycle 15 percent of municipal waste by the end of the third year of the program and 25 percent of municipal waste by the end of the fifth year, depending upon the availability of markets.

Every five years each plan must identify changes in planning areas, evaluate progress in plan implementation and, if necessary, revise plan recommendations and goals. The county also has the option of updating its solid waste generation rate. The plan is then submitted to the Illinois EPA for review and comment.

Five year plan updates were submitted by Champaign, Clark, Crawford, DeWitt, Douglas, Effingham, Iroquois, Jasper, Livingston, Macon, McLean, Piatt, Shelby and Vermilion Counties. Champaign, Crawford, Effingham, Ford, Iroquois, Jasper, McLean, Piatt and Vermilion Counties completed ten year plan updates.

Questions concerning these plans and their availability should be directed to the appropriate local administrators listed in Appendix K in this report.

Details concerning Region Four landfills, transfer stations, and compost facilities follow on pages R4.5 through R4.26.

Average recycling rate is 20 percent

The Agency does not regulate recycling; however, it does seek current waste generation and recycling information from recycling coordinators statewide. Recycling rates in this region range from 4.6 percent to 28.2 percent.

In Region Four, nine of 19 county recycling coordinators offered data for 2004, a 47.4 percent response rate. Therefore, 52.6 percent of the data is from before 2004.

The region's multi-year average recycling rate is 20 percent. ◆

Municipal Waste Recycled Estimated **Waste Generated** Waste Recycled PCD County **Population** Tons Tons Percent Champaign 168,473 194,569 6.3 43,948 22.6 Clark 17,008 18,623 6.0 1,544 8.3 Coles 53.196 70.870 7.3 7.500 10.6 15.9 Crawford 20,251 17,000 4.6 2,700 Cumberland 1,035 8.0 11,172 12,860 6.3 DeWitt 16,516 11,303 3.7 999 8.8 Douglas 19.922 13.200 3.6 905 6.9 Edgar 19.905 22.339 6.1 1.091 4.9 Effingham 33,700 18,451 3.0 4,925 26.7 Ford 5.9 14,049 7,948 3.1 468 28,093 5.0 Iroquois 30,787 3,669 13.1 Jasper 10.117 3.323 1.8 241 7.3 Livingston 39,678 46,344 6.4 8,800 19.0 Macon 114,706 218,729 50,800 23.2 10.4 McLean 156,879 235,335 8.2 66,294 28.2 Moultrie 14,287 16,426 6.3 1,351 8.2 Piatt 16.369 8,595 2.9 397 4.6 Shelby 22,893 25,903 6.2 2,159 8.3 Vermilion 83,319 98,837 6.5 14,418 14.6 **Totals** 863,227 1,068,748 6.8 213,244 20.0%¹

ADS/McLean County Landfill #2 County McLean Municipality Bloomington Location 2105 W. Oakland Ave.* Location 2 309-827-8631 Mon.-Sat.: 5 a.m. - 9 p.m. Hours of operation Waste accepted Municipal, nonhazardous special Tipping fee \$8.35 per cubic yard Owner American Disposal Services of Illinois Inc.** American Disposal Services of Illinois Inc.** Operator *Interstate Route 55 at Oakland Avenue #2. **Facility Facts** 1130200042 **Identification number** Design capacity, cu.yds. 1,900,000 Total permitted landfill area, acres 55 Permitted disposal area, acres 31 790 Highest permitted elevation, feet (msl) Leachate monitoring stations 4 19 **Groundwater monitoring wells** Methane collection system None Years remaining, estimated by landfill < 1 4-30-90 - 2005 Date/year to open -- Date/year to close Still open as of December, 2005 Waste Received: 2002, 2003, 2004 TOTAL WASTE ACCEPTED OUT-OF-STATE WASTE ACCEPTED % of total gate cu/yds. gate cu. yds tons tons/day tons 2002 517,121 156,703 603 0 2003 546,582 165,631 637 0 0 0 2004 249,705 75,668 291 0 0 0 2002 State of Origin: Illinois only 2003 State of Origin: Illinois only 2004 State of Origin: Illinois only Remaining Capacities: Jan. 1, 2004 and Jan. 1, 2005 2004 certified gate cu. yds. (tons) 347,000 (105,000)2005 certified gate cu. yds. (tons) 138,000 (42,000)**Audits and Inspections** Solid Waste Mgt. Fees paid in 2004 \$148,307 LF Paid Local SW Fees to County/City McLean Illinois EPA, Champaign Regional Office Facility inspected by **Contacts**

Owner Operator

American Disposal Services of Illinois Inc.** 2112 W. Washington Bloomington, IL 61704

American Disposal Services of Illinois Inc.**

2112 W. Washington Bloomington, IL 61704 Contact: Daniel Winters

2 309-827-8631

^{**}A subsidiary of Allied Waste Industries Inc., 15880 N. Greenway-Hayden Loop, Suite 100, Scottsdale, AZ 85260, 480-627-2700. Regional Office: 13832 S. Kostner Ave., Crestwood, IL 60445, 708-824-3060.

Brickyard Disposal and Recycling Inc. County Vermilion Municipality Danville Location 601 E. Brickyard Road **Location** 217-443-3128 Mon.-Sat.: 2 a.m. - 10 p.m. Hours of operation Waste accepted Municipal, nonhazardous special Tipping fee \$25 per ton Owner Brickyard Disposal and Recycling Inc.** Operator Brickyard Disposal and Recycling Inc.** **Facility Facts** 1838040029 **Identification number** Design capacity, cu.yds. 14,200,000 Total permitted landfill area, acres 293 152* Permitted disposal area, acres Highest permitted elevation, feet (msl) 716 Leachate monitoring stations 6 **Groundwater monitoring wells** Unit 1 gas collection system designed Methane collection system 17.8 Years remaining, estimated by landfill Date/year to open -- Date/year to close 12-31-72 - 2022 *Permit Mod. #37 granted on 2-7-03 the operation of Cell 4C. Permit Mod. #41 granted on 12-11-03 the operation of Cell 5A. Waste Received: 2002, 2003, 2004 TOTAL WASTE ACCEPTED OUT-OF-STATE WASTE ACCEPTED % of total gate cu. yds tons tons/day gate cu/yds. tons 2002 995,895 301,786 1,161 40,202 12,182 2003 917,086 277,905 1,069 77,246 23,408 8 2004 1,057,408 320,427 1,232 109,281 33,115 10 2002 State of Origin: Illinois, Indiana 2003 State of Origin: Illinois, Indiana 2004 State of Origin: Illinois, Indiana Remaining Capacities: Jan. 1, 2004 and Jan. 1, 2005 2004 certified gate cu. yds. (tons) 19,699,000 (5,969,000)2005 certified gate cu. yds. (tons) 18,837,000 (5,708,000)Audits and Inspections

Addits and hispections					
Solid Waste Mgt. Fees paid in 2004	\$510,805				
LF Paid Local SW Fees to County/City	Vermilion				
Facility inspected by	Illinois EPA, Champaign Regional Office & Vermilion County Health Department				

Contacts

Owner Operator Brickyard Disposal and Recycling Inc.**

1730 Dirksen Parkway Springfield, IL 62707 Contact: Randy Salmich **2**17-522-7797

Brickyard Disposal and Recycling Inc.** 601 E. Brickyard Road, P.O. Box 985 Danville, IL 61834-0985

Contact: Ken Samet **2**17-443-3128

^{**}A subsidiary of Allied Waste Industries Inc., 15880 N. Greenway-Hayden Loop, Suite 100, Scottsdale, AZ 85260, 480-627-2700. Regional Office: 13832 S. Kostner Ave., Crestwood, IL 60445, 708-824-3060.

Clinton Landfill #2

County	DeWitt
Municipality	Clinton
Location	Route 51 South, RR 2, Box 216L
Location 2	217-935-8028
Hours of operation	MonFri.: 6 a.m 6 p.m.; Sat.: 7 a.m noon
Waste accepted	Municipal, nonhazardous special
Tipping fee	\$36 per ton
Owner	Clinton Landfill Inc.**
Operator	Clinton Landfill Inc.**

I	₹ลด	ilit	tv 1	Fac	ets

racinty racts				
Identification number	0398080007			
Design capacity, cu.yds.	4,700,000			
Total permitted landfill area, acres	153			
Permitted disposal area, acres	63.9*			
Highest permitted elevation, feet (msl)	758			
Leachate monitoring stations	7			
Groundwater monitoring wells	16			
Methane collection system	Phase 3 landfill gas management system			
Years remaining, estimated by landfill	3.8			
Date/year to open Date/year to close	1990 - 2008			
*** 1 "0" 1.1 .: CDI "D 2.2" 04 M	1,420, 1,21,07, 1, 1, 1, 1, 1, 1, 1, 1, 1, 1, 1, 1, 1,			

^{*}Mod. #35 approved the operation of Phase 5B on 3-25-04. Mod. #38 on 1-31-05 approved construction of the leachate recirculation system.

Waste Received: 2002, 2003, 2004

	TOTAL	TOTAL WASTE ACCEPTED			OUT-OF-STATE WASTE ACCEPTED		
	gate cu. yds	tons	tons/day	gate cu/yds.	tons	% of total	
2002	881,215	267,035	1,027	1,839	557	0	
2003	907,068	274,869	1,057	2,602	788	0	
2004	937,526	284,099	1,093	1,223	371	0	

2002 State of Origin: Illinois, Indiana, Iowa, Michigan, Missouri 2003 State of Origin: Illinois, Indiana, Iowa, Missouri, Wisconsin 2004 State of Origin: Illinois, Indiana, Iowa, Missouri

Remaining Capacities: Jan. 1, 2004 and Jan. 1, 2005

2004 certified gate cu. yds. (tons)	4,429,000	(1,342,000)
2005 certified gate cu. vds. (tons)	3,518,000	(1,066,000)

Audits and Inspections

Solid Waste Mgt. Fees paid in 2004	\$551,023
LF Paid Local SW Fees to County/City	DeWitt
Facility inspected by	Illinois EPA, Champaign Regional Office

Contacts

Owner

Clinton Landfill Inc.**
4700 N. Sterling Ave., P.O. Box 9071
Peoria, IL 61612-9071
Contact: Ronald L. Edwards

☎ 309-676-4893 Ext. 204

Operator

Clinton Landfill Inc.**

4700 N. Sterling Ave., P.O. Box 9071

Peoria, IL 61612-9071 Contact: Ronald L. Edwards 309-676-4893 Ext. 204

^{**}A separately incorporated affiliate of Peoria Disposal Co.

ERC Coles County Landfill* County Coles Municipality Charleston Location 6351 W. State St. **Location** 217-345-7404 Mon.-Sat.: 6 a.m. - 5 p.m. Hours of operation Waste accepted Municipal, nonhazardous special \$10.05 per cubic yard Tipping fee Owner Environmental Reclamation Co.** Operator Environmental Reclamation Co.** *New name in 2002. **Facility Facts** 0298050007 **Identification number** 2,291,000 Design capacity, cu.yds. Total permitted landfill area, acres 80 43 Permitted disposal area, acres Highest permitted elevation, feet (msl) 735 **Leachate monitoring stations** 2 19 **Groundwater monitoring wells** Methane collection system Flares 2.8 Years remaining, estimated by landfill 1979 - 2007* Date/year to open -- Date/year to close *Permit 2001-152-LF approved on 5-13-02 a lateral expansion of one million in-place cu. yds.; on 9-10-02, a lateral expansion of 600,000 in-place cu. yds. was approved. Mod. #33 on 4-20-05 approved operation of a 1.2 acre (Cell 10B). Waste Received: 2002, 2003, 2004

	TOTAL WASTE ACCEPTED		OUT-OF-STATE WASTE ACCEP		EPTED	
	gate cu. yds	tons	tons/day	gate cu/yds.	tons	% of total
2002	298,080	90,327	347	0	0	0
2003	322,086	97,602	375	0	0	0
2004	283,959	86,048	331	0	0	0
2002 State	e of Origin: Illinois only	2003 State o	of Origin: Illinois only	2004 State of C	Origin: Illinois only	

Remaining Capacities: Jan. 1, 2004 and Jan. 1, 2005 2004 certified gate cu. yds. (tons) 1,496,000 (453,000) 2005 certified gate cu. yds. (tons) 799,000 (242,000)

Audits and Inspections				
Solid Waste Mgt. Fees paid in 2004	\$145,823			
LF Paid Local SW Fees to County/City	Coles			
Facility inspected by	Illinois EPA, Champaign Regional Office			

Contacts

Environmental Reclamation Co.** 6351 W. State St., P.O. Box 137 Charleston, IL 61920 Contact: Rich Galloway

Owner

217-345-7404

Operator Environmental Reclamation Co.** 6351 W. State St., P.O. Box 137

Charleston, IL 61920 Contact: Rich Galloway ₹ 217-345-7404

**A subsidiary of Allied Waste Industries Inc., 15880 N. Greenway-Hayden Loop, Suite 100, Scottsdale, AZ 85260, 480-627-2700. Regional Office: 13832 S. Kostner Ave., Crestwood, IL 60445, 708-824-3060.

Illinois Landfill	
County	Vermilion
Municipality	Hoopeston
Location	16310 E. 4000 North Rd.
Location 2	217-283-5968
Hours of operation	MonSat.: 5 a.m 4 p.m.
Waste accepted	Municipal, nonhazardous special
Tipping fee	\$9 per cubic yard
Owner	Illinois Landfill Inc.**
Operator	Illinois Landfill Inc.**
Facil	ity Facts
Identification number	1830450009
Design capacity, cu.yds.	11,400,000
T. 4-1	120.5

Facility Facts		
Identification number	1830450009	
Design capacity, cu.yds.	11,400,000	
Total permitted landfill area, acres	120.5	
Permitted disposal area, acres	120.5	
Highest permitted elevation, feet (msl)	807	
Leachate monitoring stations	N/A	
Groundwater monitoring wells	N/A	
Methane collection system	Gas-to-energy (planned)	
Years remaining, estimated by landfill	117	
Date/year to open Date/year to close	12-31-91 - 2122*	
*Permit Mod #16 on 2-28-03 approved the renewal of the net	rmit for five more years. Permit now expires on 1-15-08	

Permit Mod. #16, on 2-28-03, approved the renewal of the permit for five more years. Permit now expires on 1-15-08.

Waste Received: 2002, 2003, 2004

	TOTAL WASTE ACCEPTED		OUT-OF-STATE WASTE ACCEPTED		CEPTED	
	gate cu. yds	tons	tons/day	gate cu/yds.	tons	% of total
2002	281,469	85,294	328	3,087	935	1
2003	224,563	68,049	262	1,926	584	1
2004	182,789	55,391	213	2,908	881	2
2002 State	e of Origin: Illinois, Indian	a 2003 Sta	ate of Origin: Illinois	s, Indiana 2004	State of Origin: Illi	nois, Indiana

Remaining Capacities: Jan. 1, 2004 and Jan. 1, 2005 2004 certified gate cu. yds. (tons) 21,952,000 (6,652,000)21,503,000 (6,516,000) 2005 certified gate cu. yds. (tons)

Audits and Inspections				
Solid Waste Mgt. Fees paid in 2004	\$109,321			
LF Paid Local SW Fees to County/City	Vermilion			
Facility inspected by	Illinois EPA, Champaign Regional Office & Vermilion County Health Department			

Contacts

Owner Operator Illinois Landfill Inc.** Illinois Landfill Inc.** P.O. Box 985 P.O. Box 985

Danville, IL 61834-0985 Danville, IL 61834-0985 Contact: Ken Samet Contact: Ken Samet **2**17-283-6242 **2**17-283-6242

^{**}A subsidiary of Allied Waste Industries Inc., 15880 N. Greenway-Hayden Loop, Suite 100, Scottsdale, AZ 85260, 480-627-2700. Regional Office: 13832 S. Kostner Ave., Crestwood, IL 60445, 708-824-3060.

Landfill 33 Ltd. **County** Effingham Municipality Effingham Location 1713 S. Willow St. **Location** 217-342-3747 Mon.-Sat.: 5 a.m. - 7 p.m. Hours of operation Waste accepted Municipal, nonhazardous special Tipping fee \$10.50 per cubic yard Owner Wendt Family Trust, Landfill 33 Ltd., R. Deibel** Landfill 33 Ltd. Operator

Facility Facts		
Identification number	0498100007	
Design capacity, cu.yds.	1,392,000	
Total permitted landfill area, acres	96.31	
Permitted disposal area, acres	40.6	
Highest permitted elevation, feet (msl)	644*	
Leachate monitoring stations	5	
Groundwater monitoring wells	21	
Methane collection system	None	
Years remaining, estimated by landfill	12.8	
Date/year to open Date/year to close	12-1981 - 2017	
*Permit 2001-248-LF mod. #9 approved a vertical expansion of	f 1 175 000 in-place cu. vds. on 6-28-02	

Permit 2001-248-LF mod. #9 approved a vertical expansion of 1,175,000 in-place cu. yds. on 6-28-02.

Waste Received: 2002, 2003, 2004

	TOTAL W	TOTAL WASTE ACCEPTED		OUT-OF-STATE WASTE ACCE		EPTED
	gate cu. yds	tons	tons/day	gate cu/yds.	tons	% of total
2002	174,887	52,996	204	0	0	0
2003	225,000	68,182	262	0	0	0
2004	256,139	77,618	299	0	0	0
2002 State	e of Origin: Illinois only	2003 State of	f Origin: Illinois only	2004 State of C	rigin: Illinois only	

Remaining Capacities: Jan. 1, 2004 and Jan. 1, 2005 2004 certified gate cu. yds. (tons) 3,426,000 (1,038,000)3,280,000 (994,000) 2005 certified gate cu. yds. (tons)

Audits and Inspections		
Solid Waste Mgt. Fees paid in 2004	\$155,238	
LF Paid Local SW Fees to County/City	False	
Facility inspected by	Illinois EPA, Champaign Regional Office	

Contacts

Owner Operator Wendt Family Trust, Landfill 33 Ltd., R. Deibel**

1713 S. Willow St., P.O. Box 703

Effingham, IL 62401 Contact: Brian Hayes **2**17-342-3747

Landfill 33 Ltd.

1713 S. Willow St., P.O. Box 703

Effingham, IL 62401 Contact: Brian Hayes **2**17-342-3747

^{**}Mildred Wendt Estate, Landfill 33 Ltd., and Richard Deibel co-owners.

Livingston LandfillCountyLivingstonMunicipalityPontiacLocation14206 East 2100 North RoadLocation815-844-3054Hours of operationMon.-Sat.: 5:30 a.m. - 6:30 p.m.Waste acceptedMunicipal, nonhazardous special

\$33 per ton

American Disposal Services of Illinois Inc.**

American Disposal Services of Illinois Inc.

Tipping fee

Owner Operator

Facility Facts		
Identification number	1058210002	
Design capacity, cu.yds.	25,585,145	
Total permitted landfill area, acres	550	
Permitted disposal area, acres	254	
Highest permitted elevation, feet (msl)	785	
Leachate monitoring stations	36	
Groundwater monitoring wells	44	
Methane collection system	Gas-to-energy (operating)	
Years remaining, estimated by landfill	21	
Date/year to open Date/year to close	1978 - 2026*	

^{*}Operation of Cell D-6 is permitted on 12-30-03 per Mod. #42. Mod. #48 approved on 10-8-04 a 48 acre horizontal expansion of Parcel ABC; a 159 acre horizontal expansion of Parcel D; and a 75 foot increase in final height of Parcel D adding 50.5 million airspace cubic yards of capacity

Waste Received:	2002.	2003.	2004
-----------------	-------	-------	------

	TOTAL	TOTAL WASTE ACCEPTED		OUT-OF-STA	OUT-OF-STATE WASTE ACCEPTED	
	gate cu. yds	tons	tons/day	gate cu/yds.	tons	% of total
2002	9,630,512	2,918,337	11,224	0	0	0
2003	10,550,336	3,197,072	12,296	0	0	0
2004	7,547,607	2,287,154	8,797	0	0	0
2002 Stat	e of Origin: Illinois, I	ndiana 2003 Stat	te of Origin: Illinoi	is only 2004 State of	of Origin: Illinois	only

Remaining Capacities:	Jan. 1, 2004 and Jan. 1, 200)5	
2004 certified gate cu. yds. (tons)	7,301,000	(2,212,000)	
2005 certified gate cu. yds. (tons)	119,986,000	(36,359,000)	

Audits and Inspections		
Solid Waste Mgt. Fees paid in 2004	\$4,571,766	
LF Paid Local SW Fees to County/City	False	
Facility inspected by	Illinois EPA, Champaign Regional Office	

Contacts

Owner Operator

American Disposal Services of Illinois Inc.** 13832 S. Kostner Ave.

Crestwood, IL 60445 Contact: Khalid Umer 708-824-3060 American Disposal Services of Illinois Inc. 14206 East 2100 North Road, P.O. Box 646

Pontiac, IL 61764 Contact: Paul Beezhold ☎ 815-844-3054

^{**}A subsidiary of Allied Waste Industries Inc., 15880 N. Greenway-Hayden Loop, Suite 100, Scottsdale, AZ 85260, 480-627-2700.

Onyx Valley View Landfill Inc.

County	Macon
Municipality	Decatur
Location	1363 Bear Road
Location 2	217-963-2976
Hours of operation	MonSat.: 6 a.m 6 p.m.
Waste accepted	Municipal, nonhazardous special
Tipping fee	\$33.34 per ton
Owner	Onyx Valley View Landfill Inc.**
Operator	Onyx Valley View Landfill Inc.**

Facility Facts

racinty racis		
Identification number	1158040008	
Design capacity, cu.yds.	3,491,540	
Total permitted landfill area, acres	234	
Permitted disposal area, acres	64.1	
Highest permitted elevation, feet (msl)	705	
Leachate monitoring stations	8	
Groundwater monitoring wells	45	
Methane collection system	Gas-to-energy (non operational), flares	
Years remaining, estimated by landfill	5.2	
Date/year to open Date/year to close	1978 - 2010	
*** 1 HOO : 10 00 00 d : 6d 1 16	*11	

^{*}Mod. #28, issued 8-28-03 approves the expansion of the landfill gas extraction system and installation of the initial portion of a leachate re-circulation system. Mod. #41 approved on 4-18-05 Area 4B, Section IV (5.3 acres).

Waste Received: 2002, 2003, 2004

	TOTAL	TOTAL WASTE ACCEPTED		OUT-OF-STATE WASTE ACCEPTED		CEPTED
	gate cu. yds	tons	tons/day	gate cu/yds.	tons	% of total
2002	859,173	260,355	1,001	90	27	0
2003	591,235	179,162	689	9	3	0
2004	740,857	224,502	863	5	2	0
2002 State	e of Origin: Illinois, Ir	diana, Missouri	2003 State of Origin:	Illinois, Indiana	2004 State of O	rigin: Illinois,
Indiana						

Remaining Capacities:	Jan. 1, 2004 and Jan. 1, 2005	
2004 certified gate cu. yds. (tons)	3,765,000	(1,141,000)
2005 certified gate cu. yds. (tons)	3,831,000	(1,161,000)

Audits and Inspections		
Solid Waste Mgt. Fees paid in 2004	\$348,344	
LF Paid Local SW Fees to County/City	Macon	
Facility inspected by	Illinois EPA, Champaign Regional Office & Macon County Solid Waste Management Department	

Contacts

OwnerOperatorOnyx Valley View Landfill Inc.**Onyx Valley View Landfill Inc.**1363 Bear Road1363 Bear RoadDecatur, IL 62522Decatur, IL 62522

 Decatur, IL 62522
 Decatur, IL 62522

 Contact: Chris Peters
 Contact: Chris Peters

 ☎ 217-963-2976
 ☎ 217-963-2976

^{**}An affiliate of Onyx Waste Services, 125 S. 84th St., Suite 200, Milwaukee, WI 53214, 414-479-7800 and a subsidiary of Onyx North America, 1605 Main St., Ste. 904, Sarasota, FL 34236, 941-953-9111 and Veolia Environnement, France.

Streator Area Landfill #3 (Active, now inactive)

County	Livingston
Municipality	Streator
Location	2111 Coalville Road
Location 2	815-672-0097
Hours of operation	MonSat.: 6 a.m 5 p.m.
Waste accepted	Municipal, nonhazardous special
Tipping fee	\$37.50 per ton
Owner	Streator Area Landfill Inc.**
Operator	Streator Area Landfill Inc.**

Facility Facts

racinty racts		
Identification number	1054900003	
Design capacity, cu.yds.	2,352,723	
Total permitted landfill area, acres	42.3	
Permitted disposal area, acres	20.4	
Highest permitted elevation, feet (msl)	657	
Leachate monitoring stations	7	
Groundwater monitoring wells	20	
Methane collection system	Gas-to-energy	
Years remaining, estimated by landfill	<1	
Date/year to open Date/year to close	1995 - 2005*	
*D '. C 1	11:: 1400,000: 1 1 1 1 1:: 16	

^{*}Permit for a vertical expansion to allow for the disposal of an additional 480,000 in-place cu. yds. and permit renewal for another five years approved 6-4-03 with Mod. #28. Additionally, a horizontal expansion received local siting approval on 3-14-02. Inactive as of 4-05 as it prepares itself for future waste acceptance.

Waste Received: 2002, 2003, 2004

	TOTAL	TOTAL WASTE ACCEPTED			OUT-OF-STATE WASTE ACCEPTED	
	gate cu. yds	tons	tons/day	gate cu/yds.	tons	% of total
2002	173,077	52,448	202	1,403	425	1
2003	369,803	112,062	431	5,393	1,634	1
2004	554,032	167,888	646	2,645	802	0
2002 State	e of Origin: Illinois, In	diana 2003 Stat	te of Origin: Illino	is, Indiana, Minnesota	2004 State of	Origin: Illinois,

Indiana, Wisconsin

Remaining Capacities: Jan. 1, 2004 and Jan. 1, 2005

2004 certified gate cu. yds. (tons)	713,000	(216,000)
2005 certified gate cu. yds. (tons)	239,000	(72,000)

Audits and Inspections

Solid Waste Mgt. Fees paid in 2004	\$288,036
LF Paid Local SW Fees to County/City	False
Facility inspected by	Illinois EPA, Champaign Regional Office

Contacts

Owner

Streator Area Landfill Inc.** 13832 S. Kostner Ave. Crestwood, IL 60445 Contact: Khalid Umer **2** 708-824-3060

Operator

Streator Area Landfill Inc.** 2111 Coalville Road, P.O. Box 755 Streator, IL 61364

Contact: Jim Allen **2** 815-672-0097

^{**}A subsidiary of Allied Waste Industries Inc., 15880 N. Greenway-Hayden Loop, Suite 100, Scottsdale, AZ 85260, 480-627-2700.

American Disposal Services of Bloomington Transfer Stn. (Active)

County	McLean
Municipality	Bloomington
Location	Rural Route 9 West
Location 2	309-828-4214
Hours of operation	MonFri.: 7:30 a.m 3:30 p.m.; Sat.: 7:30 a.m 11:30 p.m.
Waste accepted	Municipal, recyclables, medical waste
Tipping fee	N/A
Owner	American Disposal Services of Illinois Inc.**
Operator	American Disposal Services of Illinois Inc.

Facility Facts

Identification number	1138040002
Opened, year	1978
Facility acreage	7

Waste Received: 2002, 2003, 2004

	Tons per year	Tons per day (average)
2002	0	0
2003	0	0
2004	0	0

Tons per year and average tons per day are unknown.

Inspections

Facility inspected by Illinois EPA, Champaign Regional Office

Contacts

Owner	Operator

American Disposal Services of Illinois Inc.**

Rich DeYoung

745 McClintock Dr., Suite 230

Burr Ridge, IL 60521

708-449-1250

American Disposal Services of Illinois Inc.

Rich Kogler

2112 W. Washington

Bloomington, IL 61704

309-828-3383

**A subsidiary of Allied Waste Industries Inc., 15880 N. Greenway-Hayden Loop, Suite 100, Scottsdale, AZ 85260, 480-627-2700. Regional Office: 13832 S. Kostner Ave., Crestwood, IL 60445, 708-824-3060.

Bloomington Bulk Transfer Station (Active)	
McLean	
Bloomington	
401 S. East St.	
309-434-4220	
MonFri.: 7 a.m 3 p.m.	
White goods, scrap metal, furniture, C & D debris and	
landscape waste	
N/A	
City of Bloomington, Public Service Department	
City of Bloomington, Public Service Department	
s of Bloomington Transfer Station	
ty Facts	
1130200073	
1997	
<1	
•	

	Tons per year	Tons per day (average)
2002	0	0
2003	0	0
2004	0	0

Inspections

Facility inspected by Illinois EPA, Champaign Regional Office

Contacts Operator

Owner	Operator
City of Bloomington, Public Service Department	City of Bloomington, Public Service Department
Brian Brakebill	Brian Brakebill
401 S. East St.	401 S. East St.
Bloomington, IL 61701	Bloomington, IL 61701
☎ 309-434-2220	3 09-434-2220
e ,	E ,

Central Waste Services & Recycling Facility (New)

County	Champaign
Municipality	Urbana
Location	921 W. Saline Ct.
Location 2	N/A
Hours of operation	MonSat.: midnight to 10 p.m.
Waste accepted	Municipal, recyclables
Tipping fee	N/A
Owner	Allied Waste Transportation Inc.**
Operator	Allied Waste Transportation Inc.**

Maximum volume shall not exceed 500 tons per day.

Facility Facts

Identification number	0191055163
Opened, year	2003
Facility acreage	11.367
7 1 1 1 1 1 1 1 1 1 1 1 1 1 1 1 1 1 1 1	

Permitted to operate on 12-17-03

Waste Received: 2002, 2003, 2004

	Tons per year	Tons per day (average)
2002	0	0
2003	0	0
2004	90,150	335

Inspections

Facility inspected by Illinois EPA, Champaign Regional Office

Contacts

Owner	Operator

Allied Waste Transportation Inc.**

Randy Salmich

1817 S. Neil St., Suite 102

Champaign, IL 61820

217-355-9933

Allied Waste Transportation Inc.**

Randy Salmich

1817 S. Neil St., Suite 102

Champaign, IL 61820

217-355-9933

^{**}A subsidiary of Allied Waste Industries Inc., 15880 N. Greenway-Hayden Loop, Suite 100, Scottsdale, AZ 85260, 480-627-2700. Regional Office: 13832 S. Kostner Ave., Crestwood, IL 60445, 708-824-3060.

Macon County Composting Facility (LSW Transfer Station) (New)

County	Macon
Municipality	Decatur
Location	4225 N. Bearsdale Road
Location T	N/A
Hours of operation	N/A
Waste accepted	Landscape waste only
Tipping fee	N/A
Owner	Edward Larry Garver, Jr.
Operator	Evans Recycling Inc.

Facility Facts

Identification number	1150150066
Opened, year	2003*
Facility acreage	2

*Permit to operate issued 12-12-03

Waste Received: 2002, 2003, 2004

	Tons per year	Tons per day (average)
2002	0	0
2003	0	0
2004	0	0

Tons per year and average tons per day are unknown.

Inspections

Illinois EPA, Champaign Regional Office & Macon County Facility inspected by Solid Waste Management Department

Contacts

Owner Operator

Edward Larry Garver, Jr. Evans Recycling Inc. Rex D. Evans 3455 N. Bearsdale Road Decatur, IL 62526 1868 Midway Road **217-428-1039** Murrayville, IL 62668 **2**17-882-2081

Monticello Transfer Station (Active)

County	Piatt
Municipality	Monticello
Location	904 Allerton Road
Location 2	N/A
Hours of operation	Limited*
Waste accepted	Municipal
Tipping fee	\$0
Owner	City of Monticello
Operator	City of Monticello

*Open two weeks each year for clean-up days: one week in the fall and one week in the spring.

Facility Facts

Identification number	1478040003
Opened, year	1984
Facility acreage	1.8

Waste Received: 2002, 2003, 2004

	Tons per year	Tons per day (average)
2002	1,400	0
2003	1,400	0
2004	1,400	0

Inspections

Facility inspected by Illinois EPA, Champaign Regional Office

217-762-2583

Contacts

Owner Operator

217-762-2583

City of Monticello
Floyd L. Allsop
Floyd L. Allsop
Floyd L. Allsop
210 N. Hamilton, P.O. Box 437
Monticello, IL 61856
City of Monticello
Floyd L. Allsop
210 N. Hamilton, P.O. Box 437
Monticello, IL 61856

Paris Transfer Station (Active)

Edgar
Paris
Two miles west on Springfield Road
217-463-9220
MonFri.: 9 a.m 4 p.m.
Municipal
N/A
City of Paris
Ingrum Waste Disposal**

Facility Facts

Identification number	0458080003
Opened, year	1979
Facility acreage	2

Waste Received: 2002, 2003, 2004

	Tons per year	Tons per day (average)
2002	0	0
2003	0	0
2004	0	0

Tons per year and average tons per day are unknown.

Inspections

Facility inspected by Illinois EPA, Champaign Regional Office

Contacts

Owner	Operator

City of Paris Ingrum Waste Disposal**
City Building Scott Ingrum
Paris, IL 61944 501 Grandview Ave., P.O.

Paris, IL 61944 501 Grandview Ave., P.O. Box 1088 ■ 217-465-7601 Paris, IL 61944

217-465-3335

^{**}A subsidiary of Allied Waste Industries Inc., 15880 N. Greenway-Hayden Loop, Suite 100, Scottsdale, AZ 85260, 480-627-2700. Regional Office: 13832 S. Kostner Ave., Crestwood, IL 60445, 708-824-3060.

nelbyville Disposal Service Transfer Station (Active)		
County	Shelby	
Municipality	Shelbyville	
Location	West Route 16	
Location 2	217-744-5625	
Hours of operation	MonFri.: 5:30 a.m 3 p.m.; Sat.: 5:30 a.m noon	
Waste accepted	Municipal	
Tipping fee	N/A	
Owner	Shelbyville Disposal Service Inc.	
Operator	Shelbyville Disposal Service Inc.	
Facil	ity Facts	
Identification number	1738170003	
Opened, year	1984	
Facility acreage	1	

Waste Received:	2002	2003	2004
Waste Received:	2002.	-2003.	. 2004

	Tons per year	Tons per day (average)
2002	0	0
2003	0	0
2004	0	0

Tons per year and average tons per day are unknown.

Inspections

Facility inspected by Illinois EPA, Champaign Regional Office

Contacts

Owner	Operator

Shelbyville Disposal Service Inc. Marsha L. Grubb West Route 16, P.O. Box 143 Shelbyville, IL 62565 ☎ 217-774-5625 Shelbyville Disposal Service Inc. Marsha L. Grubb West Route 16, P.O. Box 143 Shelbyville, IL 62565 ☎ 217-774-5625

County	Champaign	
Municipality	Champaign	
Location	10 E. St. Mary's Road	
Location T	217-244-7283	
Hours of operation	MonFri.: 7 a.m 3:30 p.m.	
Waste accepted	Recyclables & waste from University only	
Tipping fee	\$19.05/ton	
Owner	University of Illinois; Physical Plant Services Bldg. University of Illinois; Waste Transfer & MRF	
Operator		

Facility Facts

Identification number	0190105219
Opened, year	1996
Facility acreage	2.2

Waste Received: 2002, 2003, 2004

	Tons per year	Tons per day (average)
2002	0	0
2003	8,000	31
2004	8,000	31

Inspections

Facility inspected by Illinois EPA, Champaign Regional Office

Contacts

Owner	Operator
Ormon	Operator
Owner	Operator

University of Illinois; Physical Plant Services Bldg.

Tim Hoss

1501 S. Oak St.

Champaign, IL 61820

217-244-7283

University of Illinois; Waste Transfer & MRF

Tim Hoss

1501 S. Oak St.

Champaign, IL 61820

217-244-7283

County	Vermilion Vermilion	
Municipality	Danville	
Location	601 E. Brickyard Road	
Location 2	217-443-3128	
Hours of operation	MonFri.: 7 a.m 6 p.	m.; Sat.: 7 a.m noon
Waste Accepted Owner	Grass, leaves, brush Brickyard Disposal & Recycling Inc.** City of Danville	
City of Danville leases this property from the landfill and opera		
Facility Facts Identification number	1929040020	
Date/Year Open - Date/Year Closed	1838040029	
Permit Expires	6-1-90 - 4-1-06	
Facility Inspected By	7.7	
racinty inspected by	Illinois EPA, Champaign Regional Office & Vermilion Coun Health Department	
Landscape Waste Received (cu. yds): 2002, 2003 & 2004		
Grass	Leaves	Brush
cu. yds. 2002 2.795	cu. yds. 1,523	cu. yds. 1,690
2002 2,793 2003 2.170	2.659	1,100
2004 1,690	3,450	15,415
,	<i>,</i>	,
Total Landscape Waste Received (tons): 2002, 2003 & 2004		
2002 tons per year	6,008	
2003 tons per year	1,565	
2004 tons per year	3,678	
2004 Amounts Used/Sold (cubic yards)		
(Composted	Chipped/Shredded
Land Reclamation	0	0
Daily Landfill Cover	0	0
Final Landfill Cover	0	0
Landscaping	405	61
		0
Land Application at Agronomic Rates	0	0
	0	0

Contacts

OwnerOperatorBrickyard Disposal & Recycling Inc.**City of DanvilleKen SametTimothy R. Smiley601 E. Brickyard Road, P.O. Box 98517 W. Main St.Danville, IL 61834-0985Danville, IL 61832☎ 217-442-8139☎ 217-431-2287

^{**}A subsidiary of Allied Waste Industries Inc., 15880 N. Greenway-Hayden Loop, Suite 100, Scottsdale, AZ 85260, 480-627-2700. Regional Office: 13832 S. Kostner Ave., Crestwood, IL 60445, 708-824-3060.

	County	Coles	
	Municipality	Charleston	
	Location	6351 W. State St.	
	Location 2	217-345-7404	
	Hours of operation	N/A	
	Waste Accepted Owner	N/A Environmental Reclamat	ion Co **
	Operator	Environmental Reclamat	
	operator		ion cor
Facility Fact	s		
	Identification number	0298050007	
	Date/Year Open - Date/Year Closed	8-25-89 - 2002	
	Permit Expires	N/A	
	Facility Inspected By	Illinois EPA, Champaigr	Regional Office
Landscape V	Vaste Received (cu. yds): 2002, 2003 & 2004		
	Grass	Leaves	Brush
2002	cu. yds. 5	cu. yds. 5	cu. yds. 10
		J	
2003	0	0	0
2003			
2003 2004	0	0	0
2003 2004	0 0	0	0
2003 2004	0 0 cape Waste Received (tons): 2002, 2003 & 2004	0	0
2003 2004	0 0 cape Waste Received (tons): 2002, 2003 & 2004 2002 tons per year	0	0 0
2003 2004 Total Landso	0 0 cape Waste Received (tons): 2002, 2003 & 2004 2002 tons per year 2003 tons per year 2004 tons per year	0	0 0 4 0
2003 2004 Total Landso	0 0 cape Waste Received (tons): 2002, 2003 & 2004 2002 tons per year 2003 tons per year 2004 tons per year ts Used/Sold (cubic yards)	0 0	0 0
2003 2004 Total Landso	0 0 cape Waste Received (tons): 2002, 2003 & 2004 2002 tons per year 2003 tons per year 2004 tons per year ts Used/Sold (cubic yards)	0 0 4	0 0 4 0 0 0 Chipped/Shredded
2003 2004 Total Landso	0 0 cape Waste Received (tons): 2002, 2003 & 2004 2002 tons per year 2003 tons per year 2004 tons per year ts Used/Sold (cubic yards) Land Reclamation	0 0 4 Composted	0 0 4 0 0 0 Chipped/Shredded
2003 2004 Total Landso	0 0 cape Waste Received (tons): 2002, 2003 & 2004 2002 tons per year 2003 tons per year 2004 tons per year ts Used/Sold (cubic yards) Land Reclamation Daily Landfill Cover	0 0 4 4 Composted 0	0 0 0 4 0 0 Chipped/Shredded 0 0
2003 2004 Total Landso	0 0 cape Waste Received (tons): 2002, 2003 & 2004 2002 tons per year 2003 tons per year 2004 tons per year ts Used/Sold (cubic yards) Land Reclamation Daily Landfill Cover Final Landfill Cover	0 0 4 4 Composted 0 0	0 0 0 0 0 0 Chipped/Shredded 0 0
2003 2004 Total Landso 2004 Amoun	0 0 cape Waste Received (tons): 2002, 2003 & 2004 2002 tons per year 2003 tons per year 2004 tons per year ts Used/Sold (cubic yards) Land Reclamation Daily Landfill Cover Final Landfill Cover Landscaping	0 0 4	0 0 0 4 0 0 0 Chipped/Shredded 0 0 0
2003 2004 Total Landso 2004 Amoun	0 0 2002 tons per year 2002 tons per year 2003 tons per year 2004 tons per year 2004 tons per year Land Reclamation Daily Landfill Cover Final Landfill Cover Landscaping	0 0 4	0 0 0 4 0 0 0 Chipped/Shredded 0 0 0 0
2003 2004 Total Landso 2004 Amoun	0 0 cape Waste Received (tons): 2002, 2003 & 2004 2002 tons per year 2003 tons per year 2004 tons per year ts Used/Sold (cubic yards) Land Reclamation Daily Landfill Cover Final Landfill Cover Landscaping	0 0 4	0 0 0 4 0 0 0 Chipped/Shredded 0 0 0

Contacts

Owner Operator

Environmental Reclamation Co.**
Randy Salmich
P.O. Box 137

Charleston, IL 61920 **☎** 217-345-7404

Environmental Reclamation Co.** Rich Galloway

P.O. Box 137 Charleston, IL 61920

≈ 217-345-7404

^{**}A subsidiary of Allied Waste Industries Inc., 15880 N. Greenway-Hayden Loop, Suite 100, Scottsdale, AZ 85260, 480-627-2700. Regional Office: 13832 S. Kostner Ave., Crestwood, IL 60445, 708-824-3060.

Decatur Compost Inc.			
	County	Macon	
	Municipality	Decatur	
	Location	3680 Bearsdale Road	
	Location 2	N/A	
	Hours of operation Waste Accepted	MonSun.: 6 a.m 6 p.m	
	Owner	Grass, leaves, brush and w Decatur Compost Inc.	ood emps
	Operator	Decatur Compost Inc. Decatur Compost Inc.	
Maximum amount accepted 10,000 cu		Decatur Compost me.	
Facility Facts	yas. per year.		
•	Identification number	1150155553	
Date/Year Ope	en - Date/Year Closed	4-5-04 -	
	Permit Expires	1-1-09	
	Facility Inspected By	Illinois EPA, Champaign F	Regional Office & Macon County
		Solid Waste Management.	Department
Open, 4-5-04			
Landscape Waste Received (cu. yds	a): 2002, 2003 & 2004		
Grass		Leaves	Brush
cu. yds.		cu. yds.	cu. yds.
2002 0		0	0
2003 0		0	0
			U
	·	2,251	3,662
.,	ons): 2002, 2003 & 2004 2002 tons per year 2003 tons per year	·	
.,	2002 tons per year	·	3,662 0 0
.,	2002 tons per year 2003 tons per year	4	3,662 0 0
Total Landscape Waste Received (t	2002 tons per year 2003 tons per year 2004 tons per year	4	3,662 0 0
Total Landscape Waste Received (t	2002 tons per year 2003 tons per year 2004 tons per year	2,96	3,662 0 0 0 55
Total Landscape Waste Received (t	2002 tons per year 2003 tons per year 2004 tons per year rds)	2,96 Composted	3,662 0 0 0 55 Chipped/Shredded
Total Landscape Waste Received (t	2002 tons per year 2003 tons per year 2004 tons per year rds)	2,96 Composted	3,662 0 0 0 65 Chipped/Shredded 0
Total Landscape Waste Received (t 2004 Amounts Used/Sold (cubic yar Land Reclam Daily Landfill (2002 tons per year 2003 tons per year 2004 tons per year rds) (attion Cover	2,96 Composted 0 0	3,662 0 0 55 Chipped/Shredded 0 0
Total Landscape Waste Received (t 2004 Amounts Used/Sold (cubic yar Land Reclam Daily Landfill (Final Landfill (2002 tons per year 2003 tons per year 2004 tons per year 2004 tons per year rds) mation Cover	2,90 Composted 0 0 0	3,662 0 0 0 55 Chipped/Shredded 0 0 0
Total Landscape Waste Received (t 2004 Amounts Used/Sold (cubic yar Land Reclam Daily Landfill (Final Landfill (Landsc	2002 tons per year 2003 tons per year 2004 tons per year 2004 tons per year rds) (nation Cover Cover aping	2,96 Composted 0 0 0 0	3,662 0 0 0 555 Chipped/Shredded 0 0 0 66
Total Landscape Waste Received (t 2004 Amounts Used/Sold (cubic yar Land Reclam Daily Landfill (Final Landfill (Landsc	2002 tons per year 2003 tons per year 2004 tons per year 2004 tons per year rds) (nation Cover Cover aping Rates	2,96 Composted 0 0 0 0 0	3,662 0 0 0 55 Chipped/Shredded 0 0 0 66 0
Total Landscape Waste Received (t 2004 Amounts Used/Sold (cubic yar Land Reclam Daily Landfill (Final Landfill (Landsc	2002 tons per year 2003 tons per year 2004 tons per year 2004 tons per year rds) (nation Cover Cover aping	2,96 Composted 0 0 0 0	3,662 0 0 0 555 Chipped/Shredded 0 0 0 0 66
Total Landscape Waste Received (t 2004 Amounts Used/Sold (cubic yar Land Reclam Daily Landfill (Final Landfill (Landscape Land Application at Agronomic)	2002 tons per year 2003 tons per year 2004 tons per year 2004 tons per year rds) (nation Cover Cover aping Rates	2,96 Composted 0 0 0 0 0	3,662 0 0 0 55 Chipped/Shredded 0 0 0 66 0
Total Landscape Waste Received (total Landscape Waste Received (total Land Reclam Daily Landfill (Landscape Land Application at Agronomic Land Application at Agronomic Landscape Landscap	2002 tons per year 2003 tons per year 2004 tons per year 2004 tons per year rds) (anation Cover Cover aping Rates Other	2,96 Composted 0 0 0 0 0 0 0	3,662 0 0 0 55 Chipped/Shredded 0 0 0 66 0 0
Total Landscape Waste Received (t 2004 Amounts Used/Sold (cubic yar Land Reclam Daily Landfill (Final Landfill (Landscape Land Application at Agronomic)	2002 tons per year 2003 tons per year 2004 tons per year 2004 tons per year rds) (anation Cover Cover aping Rates Other	2,96 Composted 0 0 0 0 0 0 0	3,662 0 0 0 55 Chipped/Shredded 0 0 0 66 0 0
Total Landscape Waste Received (t 2004 Amounts Used/Sold (cubic yar Land Reclam Daily Landfill (Final Landfill (Landsc Land Application at Agronomic () TO Contacts Owner	2002 tons per year 2003 tons per year 2004 tons per year 2004 tons per year rds) (anation Cover Cover aping Rates Other	2,90 Composted 0 0 0 0 0 0 O O O O O O O	3,662 0 0 0 55 Chipped/Shredded 0 0 0 66 0 0
Total Landscape Waste Received (t 2004 Amounts Used/Sold (cubic yar Land Reclam Daily Landfill (Final Landfill (Landsc Land Application at Agronomic) (C TO	2002 tons per year 2003 tons per year 2004 tons per year 2004 tons per year rds) (anation Cover Cover aping Rates Other	2,96 Composted 0 0 0 0 0 0 0 0 0 0	3,662 0 0 0 55 Chipped/Shredded 0 0 0 66 0 0
Total Landscape Waste Received (t 2004 Amounts Used/Sold (cubic yar Land Reclam Daily Landfill (Final Landfill (Landsc Land Application at Agronomic) Contacts Owner Decatur Compost Inc.	2002 tons per year 2003 tons per year 2004 tons per year 2004 tons per year rds) (anation Cover Cover aping Rates Other	2,90 Composted 0 0 0 0 0 0 O O O O Decatur Compost Inc.	3,662 0 0 0 55 Chipped/Shredded 0 0 0 66 0 0
2004 Amounts Used/Sold (cubic yar Land Reclam Daily Landfill (Final Landfill (Landse: Land Application at Agronomic (Contacts Owner Decatur Compost Inc. Don Roderick	2002 tons per year 2003 tons per year 2004 tons per year 2004 tons per year rds) (anation Cover Cover aping Rates Other	2,90 Composted 0 0 0 0 0 0 O O O O O O O	3,662 0 0 0 55 Chipped/Shredded 0 0 0 66 0 0

Coun	tv Macon	
Municipali	- 0	
Location	·	
Location		
Hours of operation	on MonSat.: 7:30 a.m 4:30	p.m.
Waste Accepte		
Owne	3 /	
Operato	, <u>, , , , , , , , , , , , , , , , , , </u>	12.12.02
*Maximum amounts accepted 55,300 cu. yds. per year. Si	te mactive in 2002. New operator	on 12-12-03.
Facility Facts		
Identification number		
Date/Year Open - Date/Year Close	ed 6-15-90 -	
Permit Expire	es 11-1-08*	
Facility Inspected E	By Illinois EPA, Champaign R	egional Office & Macon County
	Solid Waste Management.	
*Permit renewed for five more years on 12-12-03.		
Landscape Waste Received (cu. yds): 2002, 2003 & 200)4	
Grass	Leaves	Brush
cu. yds.	cu. yds.	cu. yds.
2002 0	0	0
2003 11,295	15,050	9,783
2004 4,315	11,322	6,797
Wood chips 27,560 cu. yds.	11,022	5,777
Total Landscape Waste Received (tons): 2002, 2003 &	2004	
2002 tons per yea	•••	0
2003 tons per yea	·	
2004 tons per yea	ar 9,14	4
2004 Amounts Used/Sold (cubic yards)		
	Composted	Chipped/Shredded
Land Reclamation	0	0
Daily Landfill Cover	0	13,610
Final Landfill Cover	0	0
Landscaping	555	972
Lanuscaving		
	10,800	0
Land Application at Agronomic Rates	·	
Land Application at Agronomic Rates Other	0	1,109
Land Application at Agronomic Rates	·	1,109 15,691
Land Application at Agronomic Rates Other	0	<u> </u>
Land Application at Agronomic Rates Other TOTAL	0	<u> </u>
Land Application at Agronomic Rates Other TOTAL Other: Livestock bedding	0	<u> </u>
Land Application at Agronomic Rates Other TOTAL Other: Livestock bedding Contacts Owner	0 11,355 Operator	<u> </u>
Land Application at Agronomic Rates Other TOTAL Other: Livestock bedding Contacts Owner Edward Larry Garver, Jr.	0 11,355 Operator Evans Recycling Inc.	<u> </u>
Land Application at Agronomic Rates Other TOTAL Other: Livestock bedding Contacts Owner Edward Larry Garver, Jr. 3455 N. Bearsdale Road	0 11,355 Operator Evans Recycling Inc. Rex D. Evans	<u> </u>
Land Application at Agronomic Rates Other TOTAL Other: Livestock bedding Contacts Owner Edward Larry Garver, Jr.	0 11,355 Operator Evans Recycling Inc.	<u> </u>

County	Champaign	
Municipality	Urbana	
Location	1210 E. University Av	ve.
Location 2	217-384-2342	
Hours of operation	MonSun.: 6 a.m 1	
Waste Accepted	Grass, leaves, mixed b	
Owner	City of Urbana, Public	
*Maximum amounts accepted 100,000 cu. yds. per year.	City of Urbana, Public	e works Dept.
Facility Facts		
Identification number	0198270001	
Date/Year Open - Date/Year Closed	6-22-90 -	
Permit Expires	9-1-07	
Facility Inspected By	Illinois EPA, Champa	ign Regional Office
Landana Wasta Bassinal (ar. ada). 2002-2002-9-2004		
Landscape Waste Received (cu. yds): 2002, 2003 & 2004	T	D1
Grass cu. yds.	Leaves cu. yds.	Brush cu. yds.
2002 796	38,769	1,513
2003 1,180	37,160	10,267
2004 966	37,261	0
10,636 cu. yds. mixed material. Clean brush & 50 percent mix		•
Total Landscape Waste Received (tons): 2002, 2003 & 200		
2002 tons per year		11,754
2003 tons per year		10,985
2003 tons per year		11,029
2004 tons per year	<u> </u>	11,029
2004 Amounts Used/Sold (cubic yards)		
·	Composted	Chinned/Chredded
	()	Chipped/Shredded
Land Dadlamation		0
Land Reclamation		200
Daily Landfill Cover	800	300
Daily Landfill Cover Final Landfill Cover	800	0
Daily Landfill Cover	800	
Daily Landfill Cover Final Landfill Cover	800	0
Daily Landfill Cover Final Landfill Cover Landscaping	800 0 1,228	0 5,605
Daily Landfill Cover Final Landfill Cover Landscaping Land Application at Agronomic Rates	800 0 1,228 0	0 5,605 0
Daily Landfill Cover Final Landfill Cover Landscaping Land Application at Agronomic Rates Other	800 0 1,228 0 300	0 5,605 0 0
Daily Landfill Cover Final Landfill Cover Landscaping Land Application at Agronomic Rates Other TOTAL	800 0 1,228 0 300	0 5,605 0 0
Daily Landfill Cover Final Landfill Cover Landscaping Land Application at Agronomic Rates Other TOTAL Other: on-site re-vegetation efforts at landfill.	800 0 1,228 0 300	0 5,605 0 0
Daily Landfill Cover Final Landfill Cover Landscaping Land Application at Agronomic Rates Other TOTAL Other: on-site re-vegetation efforts at landfill. Contacts Owner	800 0 1,228 0 300 2,328 Operator	0 5,605 0 0 5,905
Daily Landfill Cover Final Landfill Cover Landscaping Land Application at Agronomic Rates Other TOTAL Other: on-site re-vegetation efforts at landfill. Contacts Owner City of Urbana, Public Works Dept.	800 0 1,228 0 300 2,328 Operator City of Urbana, Public	0 5,605 0 0 5,905
Daily Landfill Cover Final Landfill Cover Landscaping Land Application at Agronomic Rates Other TOTAL Other: on-site re-vegetation efforts at landfill. Contacts Owner City of Urbana, Public Works Dept. Michael J. Brunk	800 0 1,228 0 300 2,328 Operator City of Urbana, Public Michael J. Brunk	0 5,605 0 0 5,905
Daily Landfill Cover Final Landfill Cover Landscaping Land Application at Agronomic Rates Other TOTAL Other: on-site re-vegetation efforts at landfill. Contacts Owner City of Urbana, Public Works Dept.	800 0 1,228 0 300 2,328 Operator City of Urbana, Public	0 5,605 0 0 5,905 Works Dept.

Region Five: West Central Illinois

Landfills Transfer Stations Compost Facilities



Re-opening Sangamon Valley Landfill required the efforts of many people with talents in engineering, design, development, and construction. A new landfill cell is being prepared. The closed portion of the landfill shows erosion that required remedial attention.

ASTE LANDFILLED IN WEST CENTRAL ILLINOIS (REGION Five) during 2004 amounted to only 3.6 percent of the state's total, the lowest in the State.

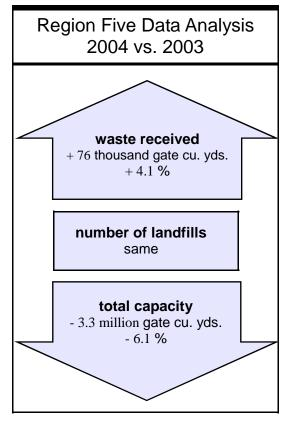
Region Five's five active landfills accepted more than 1.9 million gate cubic yards of waste during 2004. This volume differed slightly from 2003's total waste landfilled by adding 4.1 percent, or an increase of just more than 76,000 gate cubic yards.

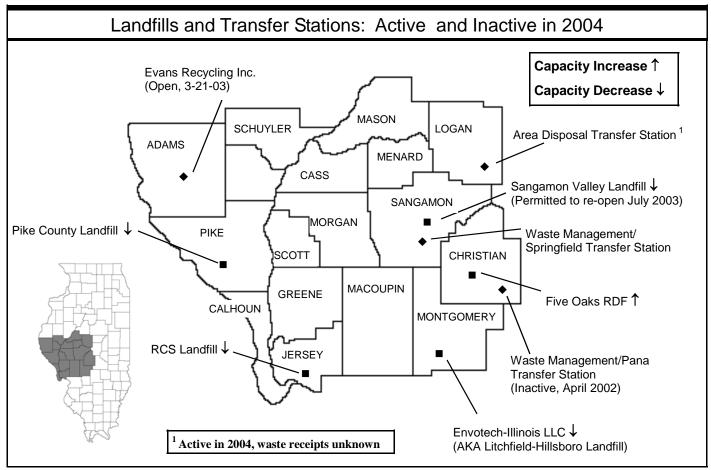
Landfill life exceeds statewide average

As a region, West Central Illinois has the third most landfill life remaining: 26 years; Southern Illinois (Region 7) at 58 years and Region Three (Peoria/Quad Cities) at 45 years have more years of landfill life remaining. On the low end, Chicago Metropolitan Area (Region 2) has 11 years remaining. The whole state has 18 years of landfill capacity left.

The region's capacity decreased by 3.3 million gate cubic yards as reported on Jan. 1, 2005, a 6.1 percent decline from the previous year.

Five Oaks Recycling and Disposal Facility, Taylorville, is ranked eighth in terms of capacity remaining at Illinois landfills as of Jan. 1, 2005, with 30.2 million gate cubic yards of capacity left.





Region Five Solid Waste Statistics

Counties 17
Area (square miles) 9,408
Population (est.) 562,749

Landfill life expectancy
Years remaining 26*

Landfills
Active in 2004 5

Transfer Stations
Active in 2004 3

Compost facilities
Active in 2004

Region Five Capacity Increases

Envotech-Illinois LLC 4.1 ac. Cell 7,

Phase 2B, opened

12-22-03

Pike County LF 5.2 ac. Phases 10

and 11A open on 1-

16-04

Sangamon Valley Landfill re-opened in July 2003

One full year of waste disposal is now available for Sangamon Valley Landfill. It re-opened in the latter part of 2003, under its new operators.

Sangamon Valley Landfill's owners re-activated a site that had been inactive since 1995 (with Illinois EPA's approval) on July 7, 2003, when the operators opened Cell 1A, Area II.

New cells open at three other landfills

Cell 7, Phase 2B (4.1 acres) opened at Envotech-Illinois LLC, Litchfield, on Dec. 22, 2003. This is in addition to the 4.5 acre cell that opened on May 22, 2002, at this landfill. On Jan. 16, 2004, Pike County Landfill received a permit to operate Phases 10 and 11A, adding 5.2 acres to their permitted disposal area. Additionally, RCS Inc. Landfill, Jerseyville, opened Cell #2 (side slope) and Cell #3A, adding 3.5 acres to their operating disposal area.

Three counties have delegation agreements

The Illinois EPA has delegated inspection authority to the Christian County Solid Waste Management Department, Montgomery County Coordinated Services Office and Sangamon County Department of Public Health.

Delegation agreements authorize these agencies to conduct many of the duties that would otherwise have to be performed by the Illinois EPA's Springfield field office: investigating and enforcing suspected violations of land pollution laws and reports of open dumping, and inspecting landfills, transfer stations and compost facilities permitted through the Agency's Bureau of Land.

Landfills: Waste Accepted 2004; Remaining Capacities Jan. 1, 2005

			Was	<u>Wastes</u>		Capacity		Close
	Municipality	County	Cu. Yds.	Rank ¹	Cu. Yds.	Rank ²	Acres	Year
Envotech-Illinois LLC * 3	Litchfield	Montgomery	228,332	41	4,000,000	34	62	2022
Five Oaks RDF	Taylorville	Christian	814,114	19	30,269,000	8	175	2042
Pike County Landfill * 4	Baylis	Pike	332,599	34	4,825,000	31	72	2019
RCS Landfill	Jerseyville	Jersey	90,538	47	2,915,000	40	23.6	2036
Sangamon Valley Landfill 5	Springfield	Sangamon	459,739	27	8,636,000	23	74.42	2023
Totals			1,925,322		50,645,000			

^{*} Two landfills accepted out-of-state waste during 2004 from Iowa and Missouri totaling 36,436 gate cubic yards, or 1.9% of the region's total.

^{*}Total remaining capacity (from table below) divided by total waste accepted. Tells how long the region may be served by local landfills at current disposal rates, barring capacity adjustments, until capacity is depleted.

¹ Standing among 52 landfills that accepted waste during 2004.

² Standing among 51 landfills that reported capacity as of Jan. 1, 2005.

³ Cell 7, Phases 2A and 2B open, 5-22-02 and 12-22-03.

⁴ Phases 10 and 11A open, 1-16-04.

⁵ Re-opened, July 7, 2003.

(Inspections also include nonhazardous industrial waste landfills, or monofills, and landfills that closed prior to 2002; these facilities are not included in this report.)

Christian and Montgomery counties each have one active landfill. Sangamon County's landfill was re-activated in 2003.

Sangamon County has an active transfer station; Montgomery County and Christian County do not. Sangamon County also has an active compost facility.

Transfer station's activity in 2004 is largely Springfield's waste

Only one of Region Five's three transfer stations voluntarily reported accepting municipal waste during 2004. This means that 165,000 tons of waste reported as being transferred tells only part of the story.

Evans Recycling Inc. now operates a landscape waste transfer operation in Quincy. It opened on March 21, 2003.

Transfer Stations: Waste Handled 2004 Municipality County Tons Area Disposal TS 1 Lincoln Logan 0 Evans Recycling Inc. 1 & 2 Quincv Adams Waste Mgt./Springfield Springfield Sangamon 165,000 Total 165,000 Active in 2004, waste receipts unknown. Permitted to develop and operate, 3-21-03.

One compost site in the region receives landscape waste

Thirteen gate tons of landscape wastes (an amount less than one percent of regional wastes landfilled) were processed through the region's only compost site active in 2004. Dirksen Parkway Compost Facility manages landscape waste generated from the State Capitol complex in downtown Springfield. Its permit was renewed on Sept. 8, 2005.

Quincy Compost Facility, Quincy, was certified closed on July 30, 2003.

Compost Facilities: Waste Accepted 2004						
	County	Tons				
Dirksen Parkway Compost 1	Springfield	Sangamon	13			
Total						
¹ Permit renewed, 9-8-05.						

Questions and Complaints

Illinois EPA Region Five personnel investigate reports of suspected illegal waste disposal, and inspect the region's landfills, transfer stations and compost facilities, except in Christian,

Montgomery and Sangamon counties, where joint responsibility has been delegated to local authorities.

Questions or complaints concerning pollution control facilities, open dumping or other incidents should be directed to the office having jurisdiction over the site:

Illinois EPA 4500 South Sixth Street Road Springfield, IL 62706 Phone: 217-786-6892 Fax: 217-786-6357

Christian County Solid Waste Management Department 214 W. Market St.
Taylorville, IL 62568-2233
Phone: 217-287-2334

Fax: 217-287-7755

Montgomery County Coordinated Services

P.O. Box 122 Hillsboro, IL 62049-1137 Phone: 217-532-9577

Fax: 217-532-9585

Sangamon County Department of

Public Health

2501 N. Dirksen Parkway Springfield, IL 62702-1405 Phone: 217-535-3100

Fax: 217-535-3104

Municipal Waste Management Plans

The Solid Waste Planning and Recycling Act requires all Illinois counties and the City of Chicago to develop, adopt and implement 20-year municipal waste management plans.

Plans include programs and recommendations to achieve solid waste management goals, which typically include waste reduction, recycling, incineration and landfilling as program options.

The law requires each plan to include a program designed to recycle 15 percent of municipal waste by the end of the third year of the program and 25 percent of municipal waste by the end of the fifth year, depending upon the availability of markets.

Every five years each plan must identify changes in planning areas, evaluate progress in plan implementation and, if necessary, revise plan recommendations and goals. The county also has the option of updating its solid waste generation rate. The plan is then submitted to the Illinois EPA for review and comment.

Five year plan updates have been adopted by Brown, Calhoun, Cass, Christian, Greene, Logan, Macoupin, Mason, Menard, Montgomery, Morgan, Pike, Sangamon, Schuyler and Scott Counties.

Additionally, Christian, Jersey, Logan, Menard and Sangamon County completed their ten year plan updates.

Questions concerning these plans and their availability should be directed to the appropriate local administrators listed in Appendix K of this report.

Details concerning Region Five landfills, transfer stations and compost facilities follow on pages R5.5 through R5.15.

Recycling rates range from 1.3 to 48.8 percent, for an average rate of 23.1 percent

The Illinois EPA encourages but does not regulate recycling, and is not obligated to collect and report recycling data; it does, however, as a public service, seek this information from county recycling coordinators.

Seven recycling coordinators (out of 17 counties) in Region Five provided new data for 2004, a 41 percent response rate.

The multi-year average for the full region, which includes recycling data reaching back to 1992, is 23.1 percent. ◆

Municipal Waste Recycled **Waste Generated Waste Recycled** Estimated **Population** PCD Tons County Tons Percent Adams 68,277 74,763 6.0 19,438 26.0 Brown 1 6,345 2.6 90 3.0 2,965 Calhoun 5,084 2,879 3.1 36 1.3 Cass 1 13.223 7.245 3.0 1.6 117 Christian 25,425 3.9 12,417 48.8 35,372 Greene 14,573 10,904 4.1 168 1.5 6.1 Jersey 23,363 21,318 5.0 1,295 Logan 1 & 2 31.183 20.500 3.6 5.000 24.4 Macoupin 49.019 18.786 2.1 3.243 17.3 Mason 1 16.885 9.193 3.0 242 2.6 Menard 12,703 6.723 2.9 103 1.5 Montgomery 17.341 3.1 4.476 25.8 30.652 Morgan 28.2 36,616 28,734 4.3 8,103 Pike 1 17,287 9,709 3.1 293 3.0 Sangamon 188,951 206,603 6.0 53,357 25.8 Schuyler 1 7,625 4,217 3.0 112 2.7 Scott 1 2.7 5.591 3.192 3.1 85 **Totals** 562,749 470.497 4.6 108.575 23.1%³

¹ Has residential recycling ordinance.

² Has commercial recycling ordinance.

³ Regional average.

Envotech-Illinois LLC* County Montgomery Municipality Litchfield Location Route 16 East **Location** 217-324-2811 Mon.-Sat.: 6 a.m. - 6 p.m. Hours of operation Waste accepted Municipal, nonhazardous special Tipping fee \$42.15 per ton Envotech-Illinois LLC** Owner Envotech-Illinois LLC** Operator *Also known as Litchfield-Hillsboro Landfill

Facility Facts				
Identification number	1358150007			
Design capacity, cu.yds.	5,546,400			
Total permitted landfill area, acres	4.5			
Permitted disposal area, acres	62			
Highest permitted elevation, feet (msl)	723			
Leachate monitoring stations	3			
Groundwater monitoring wells	13			
Methane collection system	Flare*			
Years remaining, estimated by landfill	17.5			

Date/year to open -- Date/year to close *Mod. #25 approved on 5-22-02, the operation for Cell 7, Phase 2A (4.5 ac.). Mod. #30 approved on 12-22-03, the operation of Cell 7, Phase 2B (4.1 ac.). *Permit Mod. #27 approved active landfill gas collection and disposal system on 7-1-03.

1976 - 2022

Waste Received: 2002, 2003, 2004

	TOTAL WASTE ACCEPTED			OUT-OF-STATE WASTE ACCEPTED		
	gate cu. yds	tons	tons/day	gate cu/yds.	tons	% of total
2002	468,325	141,917	546	0	0	0
2003	405,365	122,838	472	0	0	0
2004	228,332	69,192	266	10,985	3,329	5
2002 State	of Origin: Illinois only	2003 State o	f Origin: Illinois only	2004 State of C	Origin: Illinois, Mis	souri

Remaining Capacities: Jan. 1, 2004 and Jan. 1, 2005 4,023,000 (1,219,000)2004 certified gate cu. yds. (tons) (1,212,000)2005 certified gate cu. yds. (tons) 4,000,000

Audits and Inspections					
Solid Waste Mgt. Fees paid in 2004 \$99,664					
LF Paid Local SW Fees to County/City	False				
Facility inspected by	Illinois EPA, Springfield Regional Office & Montgomery				
	County Coordinated Services				

Contacts

Owner Operator

Envotech-Illinois LLC** 2782 Landfill Trail, P.O. Box 97

Litchfield, IL 62056 Contact: Tim Johnson **2**17-324-2811

Envotech-Illinois LLC** 2782 Landfill Trail, P.O. Box 97 Litchfield, IL 62056

Contact: Tim Johnson **2** 618-781-0199

**A subsidiary of Allied Waste Industries Inc., 15880 N. Greenway-Hayden Loop, Suite 100, Scottsdale, AZ 85260, 480-627-2700. Regional Office: 13832 S. Kostner Ave., Crestwood, IL 60445, 708-824-3060.

Five Oaks Recycling and Disposal Facility

County	Christian
Municipality	Taylorville
Location	890 E. 1500 North Road
Location 2	217-824-3942 Ext. 115
Hours of operation	MonSat.: 6 a.m 6 p.m.; extended for special events
Waste accepted	Municipal, nonhazardous special, liquids for solidification
Tipping fee	\$35 per ton
Owner	Waste Management of Illinois Inc.**
Operator	Waste Management of Illinois Inc.**

Facility Facts

2 40000				
Identification number	0218160006			
Design capacity, cu.yds.	13,887,700			
Total permitted landfill area, acres	213			
Permitted disposal area, acres	175			
Highest permitted elevation, feet (msl)	685			
Leachate monitoring stations	3			
Groundwater monitoring wells	18			
Methane collection system	Active extraction with flare*			
Years remaining, estimated by landfill	37.2			
Date/year to open Date/year to close	12-31-78 - 2042			
*M-1 #21 2 12 02				

^{*}Mod. #31 on 2-13-03, approves operation of active gas management system in Unit 6, Phase III, Units 7-I and 7-II.

Waste Received: 2002, 2003, 2004

	TOTAL WASTE ACCEPTED			OUT-OF-STATE WASTE ACCEPTED		
	gate cu. yds	tons	tons/day	gate cu/yds.	tons	% of total
2002	841,367	254,960	981	12,580	3,812	1
2003	765,270	231,900	892	3,508	1,063	0
2004	814,114	246,701	949	0	0	0
2002 State	e of Origin: Georgia,	Illinois, Indiana, Ka	nsas, Kentucky, M	lissouri, Wisconsin	2003 State of Or	igin: Georgia,

2002 State of Origin: Georgia, Illinois, Indiana, Kansas, Kentucky, Missouri, Wisconsin 2003 State of Origin: Georgia, Illinois, Indiana, Kansas, Missouri, Wisconsin 2004 State of Origin: Illinois only

Remaining Capacities: Jan. 1, 2004 and Jan. 1, 2005

2004 certified gate cu. yds. (tons)	29,729,000	(9,009,000)	
2005 certified gate cu. yds. (tons)	30,269,000	(9,172,000)	

Audits and Inspections

Solid Waste Mgt. Fees paid in 2004	\$451,144
LF Paid Local SW Fees to County/City	Christian
Facility inspected by	Illinois EPA, Springfield Regional Office & Christian County

Solid Waste Management Department

Contacts

Owner Operator

Waste Management of Illinois Inc.**
890 East 1500 North Road
Taylorville, IL 62568
Contact: Mark Baccadutre

217-824-3942 Ext. 115

Waste Management of Illinois Inc.**
890 East 1500 North Road

Taylorville, IL 62568 Contact: Mark Baccadutre ☎ 217-824-3942 Ext. 115

^{**}A subsidiary of Waste Management of IL & Waste Management Inc. Midwest, 1001 Fannin, Suite 4000, Houston, TX 77002, 713-512-6200. Regional Office: Waste Management of Illinois Inc., 1411 Opus Place, Suite 400, Downers Grove, IL 60515, 630-724-8400.

Pike County Landfill	
County	Pike
Municipality	Baylis
Location	32246 375th St.
Location 2	217-833-2732
Hours of operation	MonSat.: 6 a.m 6 p.m.
Waste accepted	Municipal, nonhazardous special
Tipping fee	\$37 per cubic yard
Owner	Pike County Landfill Inc.**
Operator	Pike County Landfill Inc.**

Facility Facts			
Identification number	1498160001		
Design capacity, cu.yds.	4,700,000		
Total permitted landfill area, acres	77		
Permitted disposal area, acres	72*		
Highest permitted elevation, feet (msl)	836		
Leachate monitoring stations	5		
Groundwater monitoring wells	11		
Methane collection system	Yes		
Years remaining, estimated by landfill	14.5		
Date/year to open Date/year to close	12-31-75 - 2019		
*Permit modification #36 approved on 1-16-04 Phases 10 and 11 \(\Delta \) (5.2 ac.)			

^{*}Permit modification #36 approved on 1-16-04, Phases 10 and 11A (5.2 ac.).

Waste Received: 2002, 2003, 2004

	TOTAL WASTE ACCEPTED			OUT-OF-STATE WASTE ACCEPTED		
	gate cu. yds	tons	tons/day	gate cu/yds.	tons	% of total
2002	329,660	99,897	384	43,456	13,168	13
2003	340,583	103,207	397	44,730	13,555	13
2004	332,599	100,788	388	25,451	7,712	8
2002 State of Origin: Illinois, Iowa, Missouri, Nebraska		a 2003 Stat	e of Origin: Illinois, l	lowa, Missouri	2004 State of	
Origin: Illinois, Iowa, Missouri						

Remaining Capacities: Jan. 1, 2004 and Jan. 1, 2005 2004 certified gate cu. yds. (tons) 8,171,000 (2,476,000) 2005 certified gate cu. yds. (tons) 4,825,000 (1,462,000)

Audits and Inspections			
Solid Waste Mgt. Fees paid in 2004 \$207,145			
LF Paid Local SW Fees to County/City	False		
Facility inspected by	Illinois EPA, Springfield Regional Office		

Contacts

Owner

Pike County Landfill Inc.** 4700 W. Sterling Ave., P.O. Box 9071 Peoria, IL 61612-9071

Operator

Pike County Landfill Inc.**

4700 W. Sterling Ave., P.O. Box 9071 Peoria, IL 61612-9071

^{**}A separately incorporated affiliate of Peoria Disposal Co.

RCS Inc. Landfill County Jersey Jerseyville Municipality Location 23407 Crystal Lake Road **Location** 618-498-2024 Hours of operation Mon.-Sat.: 6 a.m. - 6 p.m. Waste accepted Municipal, nonhazardous special \$35 per ton Tipping fee RCS Inc. Landfill** Owner RCS Inc. Landfill** Operator **Facility Facts** 0830250012 **Identification number** 2,526,239 Design capacity, cu.yds. Total permitted landfill area, acres 190.6 23.6* Permitted disposal area, acres Highest permitted elevation, feet (msl) 662 **Leachate monitoring stations** 2 **Groundwater monitoring wells**

*Mod. #20 approved waste disposal in Cell #2 side slope and Cell #3A (3.5 acre) on 1-24-05.

Methane collection system

Years remaining, estimated by landfill

Date/year to open -- Date/year to close

Waste Received: 2002, 2003, 2004

32.2

Passive gas flares

1-31-95 - 2036

	TOTAL WASTE ACCEPTED		OUT-OF-STATE WASTE ACCEP		PTED	
	gate cu. yds	tons	tons/day	gate cu/yds.	tons	% of total
2002	108,522	32,885	126	0	0	0
2003	144,513	43,792	168	0	0	0
2004	90,538	27,436	106	0	0	0
2002 State	e of Origin: Illinois only	2003 State o	f Origin: Illinois only	2004 State of C	rigin: Illinois only	

Remaining Capacities: Jan. 1, 2004 and Jan. 1, 2005 2004 certified gate cu. yds. (tons) 2,919,000 (885,000) 2005 certified gate cu. yds. (tons) 2,915,000 (883,000)

Audits and Inspections			
Solid Waste Mgt. Fees paid in 2004 \$2,520			
LF Paid Local SW Fees to County/City	False		
Facility inspected by	Illinois EPA, Springfield Regional Office		

Contacts

OwnerOperatorRCS Inc. Landfill**RCS Inc. Landfill**

**A subsidiary of Allied Waste Industries Inc., 15880 N. Greenway-Hayden Loop, Suite 100, Scottsdale, AZ 85260, 480-627-2700. Regional Office: 13832 S. Kostner Ave., Crestwood, IL 60445, 708-824-3060.

Sangamon Valley Landfill*	
County	Sangamon
Municipality	Springfield
Location	2565 Sand Hill Road
Location 2	217-528-9256
Hours of operation	MonFri.: 6 a.m 6 p.m.; Sat.: 6 a.m noon; extended hours MonSun.: 3 a.m 12 a.m. (7 days before, during and 14 days after IL State Fair)
Waste accepted	Municipal, nonhazardous special
Tipping fee	N/A
Owner	Sangamon Valley Landfill Inc.**
Operator	Sangamon Valley Landfill Inc.**
*Permitted to re-open July 7, 2003	
Facili	ty Facts
Identification number	1678220037
Design capacity, cu.yds.	1,405,222 (Area I) + 5,135,625 (Area II)*
Total permitted landfill area, acres	198.24

racinty racis		
Identification number	1678220037	
Design capacity, cu.yds.	1,405,222 (Area I) + 5,135,625 (Area II)*	
Total permitted landfill area, acres	198.24	
Permitted disposal area, acres	24.11 (Area I) + 50.31 (Area II) = 74.42	
Highest permitted elevation, feet (msl)	668 (Area I); 654 (Area II)	
Leachate monitoring stations	4	
Groundwater monitoring wells	34	
Methane collection system	Gas-to-energy (non operational), flares	
Years remaining, estimated by landfill	18.78	
Date/year to open Date/year to close	3-12-81 - 2023	
*D : 2000 121 LEM 110 24 02 1 1 :	· · · · · · · · · · · · · · · · · · ·	

^{*}Permit 2000-131-LFM approved 10-24-02, reduced capacity remaining to 9.2 million gate cu. yds. Permit Mod. #4 issued 7-7-03 allowed Cell 1A, Area II to operate. Mod. #11 issued 8-9-04, allowed Cell 1B to operate. Mod. #14 on 5-26-05, opens Cell 2A and a landfill gas flare system.

Waste Received: 2002, 2003, 2004

	TOTAL WASTE ACCEPTED			OUT-OF-STATE WASTE ACCEPTED		
	gate cu. yds	tons	tons/day	gate cu/yds.	tons	% of total
2002	0	0	0	0	0	0
2003	193,379	58,600	225	0	0	0
2004	459,739	139,315	536	0	0	0
2002 State	of Origin: N/A	2003 State of Origin:	Illinois only	2004 State of Origin: I	llinois only	

Remaining Capacities: Jan. 1, 2004 and Jan. 1, 2005 2004 certified gate cu. yds. (tons) 9,082,000 (2,752,000) 2005 certified gate cu. yds. (tons) 8,636,000 (2,617,000)

Audits and Inspections			
Solid Waste Mgt. Fees paid in 2004 \$215,785			
LF Paid Local SW Fees to County/City	False		
Facility inspected by	Illinois EPA, Springfield Regional Office & Sangamon County Department of Public Health		

Contacts

Owner

Sangamon Valley Landfill Inc.**
1730 S. Dirksen Parkway
Springfield, IL 62703
Contact: Terry Bent

217-522-7797

Operator

Sangamon Valley Landfill Inc.** 2565 Sandhill Road Springfield, IL 62707 Contact: David Farley

217-528-9256

^{**}A subsidiary of Allied Waste Industries Inc., 15880 N. Greenway-Hayden Loop, Suite 100, Scottsdale, AZ 85260, 480-627-2700. Regional Office: 13832 S. Kostner Ave., Crestwood, IL 60445, 708-824-3060.

Area Disposal Transfer Station (Active)

County	Logan
Municipality	Lincoln
Location	835 1575th St.
Location 2	217-735-5881
Hours of operation	MonFri.: 8 a.m 5 p.m.
Waste accepted	Municipal, recyclables
Tipping fee	N/A
Owner	Area Disposal Co.**
Operator	Area Disposal Co.**

Facility Facts

Identification number	1078160001
Opened, year	1982
Facility acreage	15-20

Waste Received: 2002, 2003, 2004

	Tons per year	Tons per day (average)
2002	0	0
2003	0	0
2004	0	0

Tons per year and average tons per day are unknown.

Inspections

Facility inspected by Illinois EPA, Springfield Regional Office

Contacts

Operato

Area Disposal Co.**

Ronald L. Edwards

Area Disposal Co.**

Ronald L. Edwards

Area Disposal Co.**

4700 N. Sterling Ave., P.O. Box 9071
Peoria, IL 61612-9071
Peoria, IL 61612-9071
Peoria, IL 61612-9071

Peoria, IL 61612-9071 Peoria, IL 61612 **☎** 309-676-4893 **☎** 309-676-4893

^{**}A subsidiary of Coulter Companies, P.O. Box 9071, Peoria, IL 61612-9071, 309-676-4893.

Evans Recycling Inc. (Active)

County	Adams
Municipality	Quincy
Location	711 W. Radio Rd.
Location 2	N/A
Hours of operation	MonSun.: 6 a.m 6 p.m.
Waste accepted	Landscape waste only*
Tipping fee	N/A
Owner	Evans Recycling Inc.
Operator	Evans Recycling Inc.
13.5	

*Maximum amounts accepted 15,000 cu. yds. per year

Facility Facts

Identification number	0010655258
Opened, year	2003*
Facility acreage	26.69

*Permitted to develop and operate on 3-21-03

Waste Received: 2002, 2003, 2004

	Tons per year	Tons per day (average)
2002	0	0
2003 2004	0	0
2004	0	0

Tons per year and average tons per day are unknown.

Inspections

Facility inspected by Illinois EPA, Springfield Regional Office

Contacts

Owner Operator

Evans Recycling Inc.

Rex D. Evans

Rex D. Evans

1868 Midway Road

Murrayville, IL 62688

217-882-2081

Evans Recycling Inc.

Rex D. Evans

1868 Midway Road

Murrayville, IL 62668

217-882-2081

Waste Management/Pana	Transfer	Station	(Inactive)*

County	Christian
Municipality	Pana
Location	500 N. Hickory
Location 2	217-562-4011
Hours of operation	N/A
Waste accepted	Municipal
Tipping fee	N/A
Owner	Waste Management of Illinois Inc.**
Operator	Waste Management of Illinois Inc.**
*I .: 6 A :1 2002	

*Inactive as of April 2002

Facility Facts

Identification number	0218100002
Opened, year	1978
Facility acreage	2
	2

Waste Received: 2002, 2003, 2004

	Tons per year	Tons per day (average)
2002	179	14
2003	0	0
2004	0	0

Inspections

Facility inspected by Illinoi

Illinois EPA, Springfield Regional Office & Christian County Solid Waste Management Department

Contacts

Owner Operator

Waste Management of Illinois Inc.**
Mark Baccadutre
890 East 1500 North Road

Taylorville, IL 62568 **2** 217-824-3942 Ext. 115

■ 217-824-3942 EXt. 113

Waste Management of Illinois Inc.**

Mark Baccadutre

890 East 1500 North Road Taylorville, IL 62658

217-824-3942 Ext. 115

^{**}A subsidiary of Waste Management Inc. Midwest, 1001 Fannin, Suite 4000, Houston, TX 77002, 713-512-6200. Address given for owner/operator is for Five Oaks Recycling & Disposal Facility.

Waste Management/Springfield Transfer Station (Active)

County	Sangamon
Municipality	Springfield
Location	3000 E. Ash St.
Location 2	217-523-5497
Hours of operation	SunSat.: 5 a.m 6 p.m. or extended upon approval
Waste accepted	Municipal, recyclables, solid waste
Tipping fee	\$42/ton
Owner	Waste Management of Illinois Inc.**
Operator	Waste Management of Illinois Inc.**

Facility Facts

Identification number	1671200127
Opened, year	1980
Facility acreage	3.6

Waste Received: 2002, 2003, 2004

	Tons per year	Tons per day (average)
2002	167,517	500
2003	165,000	500
2004	165,000	500

Inspections

Facility inspected by Illinois EPA, Springfield Regional Office & Sangamon County Department of Public Health

Contacts

Waste Management of Illinois Inc.**
Roy Whittinghill
3000 E. Ash St.
Springfield, IL 62703

217-523-5498

Waste Management of Illinois Inc.**

Roy Whittinghill 3000 E. Ash St. Springfield, IL 62703 217-523-5498

^{**}A subsidiary of Waste Management of IL & Waste Management Inc. Midwest, 1001 Fannin, Suite 4000, Houston, TX 77002, 713-512-6200. Regional Office: Waste Management of Illinois Inc., 1411 Opus Place, Suite 400, Downers Grove, IL 60515, 630-724-8400.

	County	Sangamon	
	Municipality	Springfield	
	Location	2901 S. Dirksen Parkw	ay
	Location 2	N/A	
	Hours of operation	N/A	
	Waste Accepted	Grass, leaves, brush*	
	Owner	Secretary of State, Phys	
	Operator	Secretary of State, Phys	sical Services
	aste accepted from State Capitol Complex prop	perties only.	
Facility Facts			
	Identification number	1671200110	
	Date/Year Open - Date/Year Closed	6-22-90 -	
	Permit Expires	8-1-10*	
	Facility Inspected By	Illinois EPA, Springfiel Department of Public H	ld Regional Office & Sangamon County Health
Permit renewed	d, 9-8-05	*	
Landscape Wa	aste Received (cu. yds): 2002, 2003 & 2004		
	Grass	Leaves	Brush
	cu. yds.	cu. yds.	cu. yds.
2002	14	21	10
2003	15	35	10
2004	13	37	0
Total Landsca	pe Waste Received (tons): 2002, 2003 & 20	04	
	2002 tons per year		11
	2003 tons per year		15
	2004 tons per year		13
2004 Amounts	s Used/Sold (cubic yards)		
		Composted	Chipped/Shredded
	Land Reclamation	0	0
	Daily Landfill Cover	0	0
	Final Landfill Cover	0	0
	Landscaping	25	0
	Lanuscaping		
Land Appli	cation at Agronomic Rates	0	0
Land Appli		0	0

Contacts

Owner Operator

Secretary of State, Physical Services Dave Rusciolelli Room 189, Howlett Building Springfield, IL 62756 217-782-6530 Secretary of State, Physical Services Dave Rusciolelli 107 1/2 E. Monroe Springfield, IL 62756 217-782-6530

Zumcy C	ompost Facility (Closed)		
	County	Adams	
	Municipality	Quincy	
	Location	200 E. Lock & Dam Road	
	Location 2	N/A	
	Hours of operation	N/A	
	Waste Accepted	N/A	
	Owner	City of Quincy	
	Operator	City of Quincy	
Facility Facts			
v	Identification number	0010650038	
	Date/Year Open - Date/Year Closed	2-27-90 - 7-30-03	
	Permit Expires	9-24-03*	
	Facility Inspected By	lllinois EPA, Springfield Reg	ional Office
	Closure issued on 7-30-03		
Landscape Wa	ste Received (cu. yds): 2002, 2003 & 2004		
	Grass	Leaves	Brush
	cu. yds.	cu. yds.	cu. yds.
2002	2,873	6,656	70,000
2003	0	0	0
	0 De Waste Received (tons): 2002, 2003 & 200		0
2004 Total Landscap	· ·	•	0
	pe Waste Received (tons): 2002, 2003 & 200 2002 tons per year	12,980	0
	pe Waste Received (tons): 2002, 2003 & 200 2002 tons per year 2003 tons per year	12,980 0	0
Гotal Landscaр	pe Waste Received (tons): 2002, 2003 & 200 2002 tons per year 2003 tons per year	12,980 0	0
Total Landscap	2002 tons per year 2003 tons per year 2004 tons per year 2004 tons per year	12,980 0	O Chipped/Shredded
Total Landscap	2002 tons per year 2003 tons per year 2004 tons per year 2004 tons per year	12,980 0 0	
Total Landscap	2002 tons per year 2003 tons per year 2004 tons per year 2004 tons per year Used/Sold (cubic yards) Land Reclamation Daily Landfill Cover	12,980 0 0	Chipped/Shredded
Total Landscap	2002 tons per year 2003 tons per year 2004 tons per year 2004 tons per year Used/Sold (cubic yards) Land Reclamation	12,980 0 0 Composted	Chipped/Shredded 0 0 0
Total Landscap	De Waste Received (tons): 2002, 2003 & 200 2002 tons per year 2003 tons per year 2004 tons per year Used/Sold (cubic yards) Land Reclamation Daily Landfill Cover Final Landfill Cover Landscaping	12,980 0 0 0 Composted 0 0 0 0 0	Chipped/Shredded 0 0 0 0
Total Landscap	2002 tons per year 2003 tons per year 2004 tons per year 2004 tons per year 2004 tons per year Land Reclamation Daily Landfill Cover Final Landfill Cover	12,980 0 0 0 Composted 0 0 0	Chipped/Shredded 0 0 0 0 0 0
Total Landscap	2002 tons per year 2003 tons per year 2004 tons per year 2004 tons per year 2004 tons per year 2004 tons per year Land Reclamation Daily Landfill Cover Final Landfill Cover Landscaping ation at Agronomic Rates Other	12,980 0 0 0 0 Composted 0 0 0 0 0 0 0 0 0	Chipped/Shredded 0 0 0 0 0 0 0
Total Landscap	De Waste Received (tons): 2002, 2003 & 200 2002 tons per year 2003 tons per year 2004 tons per year Used/Sold (cubic yards) Land Reclamation Daily Landfill Cover Final Landfill Cover Landscaping ation at Agronomic Rates	12,980 0 0 0 Composted 0 0 0	Chipped/Shredded 0 0 0 0 0
Total Landscap 2004 Amounts Land Applic	2002 tons per year 2003 tons per year 2004 tons per year 2004 tons per year 2004 tons per year 2004 tons per year Land Reclamation Daily Landfill Cover Final Landfill Cover Landscaping ation at Agronomic Rates Other	12,980 0 0 0 0 Composted 0 0 0 0 0 0 0 0 0	Chipped/Shredded 0 0 0 0 0 0 0
Total Landscap 2004 Amounts Land Applic Contacts	2002 tons per year 2003 tons per year 2004 tons per year 2004 tons per year 2004 tons per year 2004 tons per year Land Reclamation Daily Landfill Cover Final Landfill Cover Landscaping ation at Agronomic Rates Other	12,980 0 0 0 0 0 0 0 0 0 0 0 0 0 0 0 0 0 0	Chipped/Shredded 0 0 0 0 0 0 0
Total Landscap 2004 Amounts Land Applic Contacts Owner	2002 tons per year 2003 tons per year 2004 tons per year 2004 tons per year 2004 tons per year 2004 tons per year Land Reclamation Daily Landfill Cover Final Landfill Cover Landscaping ation at Agronomic Rates Other	12,980 0 0 0 0 Composted 0 0 0 0 0 0 0 0 O O O O O O O O O O O	Chipped/Shredded 0 0 0 0 0 0 0
2004 Amounts Land Applic Contacts Owner City of Quincy	2002 tons per year 2003 tons per year 2004 tons per year 2004 tons per year 2004 tons per year 2004 tons per year Land Reclamation Daily Landfill Cover Final Landfill Cover Landscaping ation at Agronomic Rates Other	12,980 0 0 0 Composted 0 0 0 0 0 0 0 0 0 O O O O O O O O O O	Chipped/Shredded 0 0 0 0 0 0 0
Contacts Owner City of Quincy Rod Davis	De Waste Received (tons): 2002, 2003 & 200 2002 tons per year 2003 tons per year 2004 tons per year Used/Sold (cubic yards) Land Reclamation Daily Landfill Cover Final Landfill Cover Landscaping ation at Agronomic Rates Other TOTAL	12,980 0 0 0 0 0 0 0 0 0 0 0 0 0 0 0 0 0 0	Chipped/Shredded 0 0 0 0 0 0 0
Contacts Owner City of Quincy Rod Davis 730 Maine St., S	De Waste Received (tons): 2002, 2003 & 200 2002 tons per year 2003 tons per year 2004 tons per year Used/Sold (cubic yards) Land Reclamation Daily Landfill Cover Final Landfill Cover Landscaping ation at Agronomic Rates Other TOTAL	12,980 0 0 0 0 0 0 0 0 0 0 0 0 0 0 0 0 0 0	Chipped/Shredded 0 0 0 0 0 0 0
Contacts Owner City of Quincy Rod Davis	De Waste Received (tons): 2002, 2003 & 200 2002 tons per year 2003 tons per year 2004 tons per year Used/Sold (cubic yards) Land Reclamation Daily Landfill Cover Final Landfill Cover Landscaping ation at Agronomic Rates Other TOTAL	12,980 0 0 0 0 0 0 0 0 0 0 0 0 0 0 0 0 0 0	Chipped/Shredded 0 0 0 0 0 0 0

Region Six: Metropolitan East St. Louis

Landfills Transfer Stations Compost Facilities



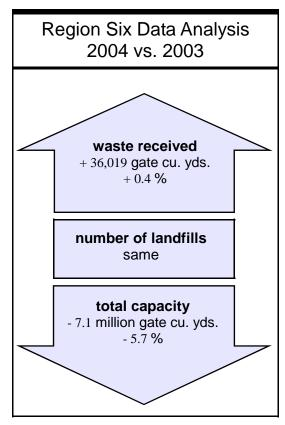
Many closed landfills such as BFI Modern Landfill Site #2, Belleville, serve as a destination for homeowners to bring their grass clippings, leaves and brush. St. Louis Composting, the new operator, began operations in October 2003.

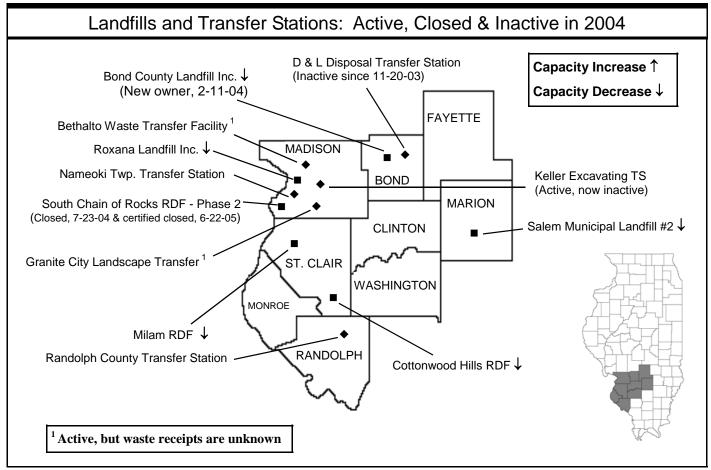
HERE A LANDFILL IS LOCATED CERTAINLY DOES matter. Region Six is the closest region to St. Louis, Missouri, and 55.3 percent of its waste came from Missouri and five other states.

During 2004, six Metropolitan East St. Louis facilities received 17.1 percent of solid wastes landfilled statewide. The amount disposed in 2004 increased less than one percent from the previous year. Almost 9.2 million gate cubic yards of wastes were landfilled in the Metropolitan East St. Louis area in 2004. Figures differed by 36,019 gate cubic yards year to year.

On Jan. 1, 2005, Region Six landfill capacity decreased almost 7.1 million gate cubic yards, or down 5.7 percent from the previous year. Operators in the region reported 13 years of capacity remaining for waste disposal.

The 85 million gate cubic yards of capacity reported on Jan. 1, 2005, by Cottonwood Hills RDF, Marissa, is 72.6 percent of the landfill capacity available in the region. On the lower end, South Chain of Rocks RDF-Phase 2, Granite City, depleted its capacity when it ceased accepting waste on July 23, 2004, and certified closed on June 22, 2005.





Region Six Solid Waste Statistics

Counties 9
Area (square miles) 5,061
Population (est.) 710,514

Landfill life expectancy
Years remaining 13 *

Landfills
Active in 2004 6
Open into 2005 5

Transfer Stations
Active in 2004 5
Inactive in 2004 1

Compost facilities
Active in 2004 6
Open into 2005 5

Construction of new cells permitted at all six landfills

All six landfills applied for and received permits to construct new cells or areas during 2003 to early 2005. More details about these developments are found on the landfill specification pages that follow this regional overview.

Expansion permits are approved by Illinois EPA

The Illinois EPA approved on Oct. 16, 2003, a 4.75 million cubic yard vertical expansion at Milam RDF, East St. Louis. At the same site, its Phase IV Northeast expansion received approval on Jan. 26, 2004; and Phase V Northwest area changes received approval on Jan. 5, 2005.

Later on in 2005, at Roxana Landfill Authority, Roxana, a 99.49 acre horizontal and 20.5 million cubic yards air-space vertical expansion received Illinois EPA approval on June 6, 2005.

Three landfills rank in top 10

Milam RDF had the distinction of ranking 4th in the state in quantities of all the municipal waste disposed during 2004, and Roxana Landfill Inc. ranked 5th. Cottonwood Hills RDF ranked 10th of 52 landfills accepting waste in 2004. These three landfills accepted 95 percent of all of the waste that was landfilled in the region.

Landfills: Waste Accepted 2004; Remaining Capacities Jan. 1, 2005

			<u>Was</u>	stes	Capa	city	Disp. Area	Close
	Municipality	County	Cu. Yds.	Rank	¹ Cu. Yds.	Rank ²	Acres	Year
Bond County Landfill Inc. * 3	Greenville	Bond	366,600	30	8,113,000	25	63	2026
Cottonwood Hills RDF * 4	Marissa	St. Clair	1,429,435	10	85,016,000	4	206	2065
Milam Recyc. and Disp. Facility * 5	East St. Louis	St. Clair	3,810,272	4	17,699,000	16	176	2010
Roxana Landfill Inc. * 6	Roxana	Madison	3,423,830	5	5,847,000	27	204.826	2019
Salem Municipal Landfill #2 7	Salem	Marion	98,968	46	375,000	46	22	2009
So. Chain of Rocks RDF-Phase II * 8	Granite City	Madison	71,980	48	0	NA	64	2004
Totals			9,129,105		117,050,000			

^{*} Five landfills accepted waste from six other states during 2004 totaling 5,049,580 gate cubic yards, or 55.3% of the region's total.

^{*}Total remaining capacity (from table below) divided by total waste accepted. Tells how long the region may be served by local landfills at current disposal rates, barring capacity adjustments, until capacity is depleted.

¹ Standing among 52 landfills that accepted waste during 2004.

² Standing among 51 landfills that reported capacity as of Jan. 1, 2005.

³ Mod. #20 opened Phase IIIB (4.3 ac.) on 1-21-05.

⁴ Phase 1A South & North approved on 8-26-02 and 11-20-03. Phase 3 Northwest (4.32 ac.) and all of Phase I East slope was open by 12-16-04.

⁵ Phase IV NW expansion approved on 2-25-03; 4.75 million cu. yds. vertical expansion approved on 10-16-03; Phase IV NE expansion approved on 1-26-04; Phase V NW approved on 1-5-05.

⁶ New modules approved in 2003 and 2004. Vertical expansion (20.5 million air-space cu. yds.) and 99.49 ac. horizontal expansion approved on 6-6-05.

Phase II East approved on 9-24-03; Phase II West approved on 10-4-04.

⁸ Ceased accepting waste on 7-23-04; certified closed on 6-22-05.

More than half of wastes disposed came from six other states

Salem Municipal Landfill #2 was the only active facility in the region that did not accept out-of-state waste. Of the total waste accepted in Region Six, almost 5.1 million cubic yards, or 55.3 percent, originated elsewhere.

Region 6 sites received waste from these states: Arkansas, Iowa, Kansas, Kentucky, Michigan and Missouri.

Landfills and their percentage accepted from other states include: Bond County Landfill (1 percent); Cottonwood Hills (78 percent); Milam RDF (62 percent); Roxana Landfill Inc. (44 percent), and South Chain of Rocks (70 percent).

Madison and St. Clair counties also conduct inspections

The Illinois EPA has delegated inspection authority to the Madison County Planning and Development Department and the St. Clair County Health Department.

Delegation agreements authorize these agencies to conduct many of the duties that would otherwise be performed by the Illinois EPA's Collinsville field office: investigating and enforcing suspected violations of land pollution laws and reports of open dumping, and inspecting landfills, transfer stations and compost facilities permitted through the Agency's Bureau of Land.

(Inspections also include nonhazardous industrial waste landfills, or monofills, and landfills that closed prior to 2002; these facilities are not included in this report.)

Both Madison and St. Clair Counties have two active landfills each. Both counties also have compost facilities, but only Madison County has transfer stations (four).

Five transfer stations were open for business, and two voluntarily reported

Two of the five transfer stations in Region Six voluntarily reported that 126 tons were transferred during 2004. The amount of waste transferred by these facilities is underrepresented, because three of them did not report.

Transfer Stations: Waste Handled 2004					
	Municipality	County	Tons		
Bethalto Waste Transfer ¹	Bethalto	Madison	0		
Granite City Landscape 1	Granite City	Madison	0		
Keller Excavating TS ²	Edwardsville	Madison	91		
Nameoki Township	Granite City	Madison	35		
Randolph County Trans. Stn.	Sparta	Randolph	0		
Total			126		
¹ Active in 2004, but waste receip	ots unknown				
² Active in 2004, now inactive					

Questions and Complaints

Illinois EPA Region Six field office personnel investigate reports of suspected illegal waste disposal, and inspect the region's landfills, transfer stations and compost facilities, except in **Madison and St. Clair counties**, where joint responsibility has been delegated to local authorities.

Questions or complaints concerning pollution control facilities, open dumping or other incidents should be directed to the office having jurisdiction over the site:

Illinois EPA 2009 Mall St.

Collinsville, IL 62234 Phone: 618-346-5120 Fax: 618-346-5155

Madison County Planning and Development Dept. 157 N. Main, Suite 254 Edwardsville, IL 62025-1964 Phone: 618-692-7040 Ext. 4663

Fax: 618-692-8982

St. Clair County Health Department 19 Public Square, Suite 150 Belleville, IL 62220-1624 Phone: 618-233-7769

Fax: 618-236-0676 or 618-233-7713

Expansion approved after Jan. 1, 2005 figure was calculated

Lan	dfill	Details
Roxa Auth	ana Landfill nority, Roxana	99.49 ac. horizontal and 20.5 million air space cu. yds. vertical

Municipal Waste Management Plans

The Solid Waste Planning and Recycling Act requires all Illinois counties and the City of Chicago to develop, adopt and implement 20-year municipal waste management plans.

Plans include programs and recommendations to achieve solid waste management goals, which typically include waste reduction, recycling, incineration and landfilling as program options.

The law requires each plan to include a program designed to recycle 15 percent of municipal waste by the end of the third year of the program and 25 percent of municipal waste by the end of the fifth year, depending upon the availability of markets.

Every five years each plan must identify changes in planning areas, evaluate progress in plan implementation and, if necessary, revise plan recommendations and goals. The county also has the option of updating its solid waste generation rate. The plan is then submitted to the Illinois EPA for review and comment.

Five year plan updates have been adopted by all the Region Six counties.

Additionally, Madison, Monroe and St. Clair counties have also completed ten year plan updates.

Questions concerning these plans and their availability should be directed to the appropriate local administrators listed in Appendix K of this report.

Details concerning Region Six landfills, transfer stations and compost facilities follow on pages R6.5 through R6.23.

BFI Modern Landfill Compost Facility Site #2 leads

St. Louis Composting (the new operator at Belleville's only compost facility) accepted 53,775 tons of landscape waste in 2004. It accepted 254 more tons than second-ranked Thelen Sand and Gravel Site #1, Antioch. Both sites handled 14 percent of the amount that was composted in Illinois during 2004.

The six compost facilities in the region processed 100,990 gate tons of landscape waste in 2004. The region's sites handled 26 percent of the total landscape waste received for composting in Illinois.

Centralia Landscape and Waste Recycling, Centralia, closed on Nov. 5, 2004, and was certified closed on Jan. 11, 2005, so only five sites were open into 2005.

Compost Facilit	ies: Waste	Accepted 2	2004
	Municipality	County	Tons
BFI Modern Landfill	Belleville	St. Clair	53,775
Centralia Landscape 1	Centralia	Marion	752
Milam RDF	East St. Louis	St. Clair	36,405
Nashville Municipal	Nashville	Washington	223
Roxana Landfill Compost ²	Roxana	Madison	9,005
Salem Municipal Landfill #2	Salem	Marion	830
Total			100,990
¹ Ceased accepting waste, 11	I-5-04 and certifie	d closed. 1-11-05	5

Ceased accepting waste, 11-5-04 and certified closed, 1-11-05 Compost site expansion approved, 3-8-04.

Recycling rates varied from 2.1 to 35.2 percent

The Illinois EPA encourages but does not regulate recycling, and is not obligated to collect and report recycling data; it does, however, as a public service, seek this information from county recycling coordinators. Eight of the nine counties in the region voluntarily responded to the recycling survey in 2004.

Recycling rates in Region Six ranged from 2.1 percent to 35.2 percent. The regional average recycling rate was 26.8 percent.

	Aunicinal V	Macta E	Pocycl	24	
IV	/Iunicipal \	Masie r	(C CyCi	eu	
	Estimated	Waste Ge	nerated	Waste	Recycled
County	Population	Tons	PCD	Tons	Percent
Bond	17,070	21,807	7.0	1,371	6.3
Clinton	35,600	17,215	2.6	3,000	17.4
Fayette	21,838	19,927	5.0	409	2.1
Madison ¹	258,941	330,500	7.0	100,421	30.4
Marion	41,691	41,086	5.4	6,840	16.6
Monroe	30,250	19,322	3.5	2,315	12.0
Randolph	33,893	25,979	4.2	2,721	10.5
St. Clair	256,082	140,205	3.0	49,384	35.2
Washington	15,149	6,912	2.5	327	4.7
Totals	710,514	622,953	4.8	166,788	26.8% ²
¹ Has residential re-	cycling ordinar	1CE			

Has residential recycling ordinance.

² Regional average.

Bond County Landfill Inc.* County Bond Municipality Greenville Location 825 Willard Street, RR 3 **Location** 618-664-2587 Mon.-Sat.: 5 a.m. - 8 p.m. Hours of operation Waste accepted Municipal, nonhazardous special Tipping fee \$26 per ton Owner Bond County Landfill Inc.** Operator Bond County Landfill Inc.** *New owner/operator as of 2-11-04. **Facility Facts** 0050055055 **Identification number** Design capacity, cu.yds. 4,500,000 Total permitted landfill area, acres 217 Permitted disposal area, acres 63 Highest permitted elevation, feet (msl) 605

Total permitted landfill area, acres 217

Permitted disposal area, acres 63

Highest permitted elevation, feet (msl) 605

Leachate monitoring stations 1

Groundwater monitoring wells 26

Methane collection system None

Years remaining, estimated by landfill 22.1

Date/year to open -- Date/year to close 2-7-95 - 2026

^{*}New identification number (#0050050001) for Subtitle D site formerly known as D & L Landfill (closed Part 807 site). Mod. #20 issued 1-21-05 opened Phase IIIB (4.3 acres).

Waste	Received:	2002.	, 2003.	2004

	TOTAL WASTE ACCEPTED			OUT-OF-STATE WASTE ACCEPTED		
	gate cu. yds	tons	tons/day	gate cu/yds.	tons	% of total
2002	227,549	68,954	265	3,863	1,171	2
2003	314,357	95,260	366	7,852	2,379	2
2004	366,600	111,091	427	4,834	1,465	1
2002 State	e of Origin: Illinois, N	Iissouri 2003 S	State of Origin: Illin	ois, Missouri 20	004 State of Origin:	Illinois, Missouri

Remaining Capacities: Jan. 1, 2004 and Jan. 1, 2005

2004 certified gate cu. yds. (tons)	8,296,000	(2,514,000)	
2005 certified gate cu. yds. (tons)	8,113,000	(2,458,000)	

Audits and Inspections

Solid Waste Mgt. Fees paid in 2004	\$136,385
LF Paid Local SW Fees to County/City	False
Facility inspected by	Illinois EPA, Collinsville Regional Office

Contacts

 Owner
 Operator

 Bond County Landfill Inc.**
 Bond County Landfill Inc.**

 825 Willard St., R.R. 3
 825 Willard St., R.R. 3

 Greenville, IL 62246
 Greenville, IL 62246

 Contact: Tim Johnson
 Contact: Tim Johnson

 ☎ 618-664-2587
 ☎ 618-664-2587

^{**}A subsidiary of Allied Waste Industries Inc., 15880 N. Greenway-Hayden Loop, Suite 100, Scottsdale, AZ 85260, 480-627-2700. Regional Office: 13832 S. Kostner Ave., Crestwood, IL 60445, 708-824-3060.

Cottonwood Hills RDF

County	St. Clair
Municipality	Marissa
Location	10400 Hillstown Road
Location 2	618-295-2809
Hours of operation	SunSat.: 3 a.m midnight
Waste accepted	Municipal, nonhazardous special
Tipping fee	\$27.50 per ton
Owner	Waste Management of Illinois Inc.**
Operator	Waste Management of Illinois Inc.**

Facility Facts	
Identification number	1630755017
Design capacity, cu.yds.	39,336,000
Total permitted landfill area, acres	437
Permitted disposal area, acres	206
Highest permitted elevation feet (msl)	575

Highest permitted elevation, feet (msl) 575

Leachate monitoring stations 10

Groundwater monitoring wells 10

Methane collection system 67 extraction wells

Years remaining, estimated by landfill 60

Date/year to open -- Date/year to close 11-1-00 - 2065*

Waste Received: 2002, 2003, 2004

	TOTAL	TOTAL WASTE ACCEPTED		OUT-OF-STATE WASTE ACCEPTED		ACCEPTED
	gate cu. yds	tons	tons/day	gate cu/yds	. tons	% of total
2002	1,035,802	313,879	1,207	694,809	210,548	67
2003	1,269,306	384,638	1,479	949,515	287,732	75
2004	1,429,435	433,162	1,666	1,117,894	338,756	78
2002 Stat	e of Origin: Arkansas,	Illinois, Kentucky,	, Missouri 20	003 State of Origin:	Arkansas, Illinois,	Kentucky, Missouri
2004 State	e of Origin: Arkansas,	Illinois, Kentucky,	, Missouri			

Remaining Capacities: Jan. 1, 2004 and Jan. 1, 2005 2004 certified gate cu. yds. (tons) 86,368,000 (26,172,000) 2005 certified gate cu. yds. (tons) 85,016,000 (25,762,000)

Audits and Inspections		
Solid Waste Mgt. Fees paid in 2004	\$835,031	
LF Paid Local SW Fees to County/City	St. Clair	
Facility inspected by	Illinois EPA, Collinsville Regional Office & St. Clair County	
	Health Department	

Contacts

Owner Operator

Waste Management of Illinois Inc.**
601 Madison Road
East St. Louis, IL 62201
Contact: Ernest H. Dennison

☎ 618-271-6788 Ext. 122

Waste Management of Illinois Inc.** 601 Madison Road East St. Louis, IL 62201 Contact: Ernest H. Dennison

☎ 618-271-6788 Ext. 122

**A subsidiary of Waste Management of IL & Waste Management Inc. Midwest, 1001 Fannin, Suite 4000, Houston, TX 77002, 713-512-6200. Regional Office: Waste Management of Illinois Inc., 1411 Opus Place, Suite 400, Downers Grove, IL 60515, 630-724-8400.

^{*}Permit Mod. #9 approved, on 8-26-02, the operation of Phase 1A South; on 11-20-03, the operation of Phase 1A North and on 3-8-04 Phase 1 East Slope/Southwest corner opened. Renewed permit 12-16-04. Phase 3 northwest (4.32 acres) and remainder of Phase 1 east slope (approx. 0.11 acres) opened 12-16-04.

Milam Recycling and Disposal Facility

County	St. Clair
Municipality	East St. Louis
Location	601 Madison Road
Location 2	618-271-6788 Ext. 122
Hours of operation	SunSat.: 3 a.m midnight
Waste accepted	Municipal, nonhazardous special
Tipping fee	\$30.33 per ton
Owner	Waste Management of Illinois Inc.**
Operator	Waste Management of Illinois Inc.**

Facility Facts

racinty racis		
Identification number	1630450001	
Design capacity, cu.yds.	19,450,000	
Total permitted landfill area, acres	208	
Permitted disposal area, acres	176	
Highest permitted elevation, feet (msl)	630	
Leachate monitoring stations	1	
Groundwater monitoring wells	26	
Methane collection system	Gas-to-energy	
Years remaining, estimated by landfill	4.6	
Date/year to open Date/year to close	1974 - 2010*	
4D 135 1 105 1 0 0 0 0 1 1 0 D	TILL 1	

^{*}Permit Mod. #26 approved on 2-25-03 the operation of Phase IV Northwest expansion. Permit #2002-095-SM27 allowed a 4.75 million cu. yd. vertical expansion to be permitted on 10-16-03, that changed design capacity and elevation. Permit Mod. #28 approved on 01-26-04 the operation of Phase IV Northeast expansion. Mod. #29 approved Phase V northwest on 1-5-05.

Waste Received: 2002, 2003, 2004

	TOTAI	WASTE ACCEP	red	OUT-OF-ST	TATE WASTE AC	CCEPTED
	gate cu. yds	tons	tons/day	gate cu/yds.	tons	% of total
2002	3,975,535	1,204,708	4,633	2,389,397	724,060	60
2003	4,205,148	1,274,287	4,901	2,418,457	732,866	58
2004	3,810,272	1,154,628	4,441	2,370,040	718,194	62

2002 State of Origin: Illinois, Indiana, Missouri, Tennessee 2003 State of Origin: Georgia, Illinois, Iowa, Kansas, Missouri 2004 State of Origin: Illinois, Iowa, Kansas, Michigan, Missouri

Remaining Capacities: Jan. 1, 2004 and Jan. 1, 2005

2004 certified gate cu. yds. (tons)	20,663,000	(6,262,000)
2005 certified gate cu. yds. (tons)	17,699,000	(5,363,000)

Audits and Inspections

Solid Waste Mgt. Fees paid in 2004	\$1,605,631
LF Paid Local SW Fees to County/City	St. Clair
Facility inspected by	Illinois EPA, Collinsville Regional Office & St. Clair County

Health Department

Contacts

Owner Operator

Waste Management of Illinois Inc.**
601 Madison Road
East St. Louis, IL 62201
Contact: Ernest H. Dennison

☎ 618-271-6788 Ext. 122

Waste Management of Illinois Inc.**
601 Madison Road
East St. Louis, IL 62201
Contact: Ernest H. Dennison

**A subsidiary of Waste Management of IL & Waste Management Inc. Midwest, 1001 Fannin, Suite 4000, Houston, TX 77002, 713-512-6200. Regional Office: Waste Management of Illinois Inc., 1411 Opus Place, Suite 400, Downers Grove, IL 60515, 630-724-8400.

☎ 618-271-6788 Ext. 122

Roxana Landfill Inc. County Madison Municipality Roxana Location 4600 Cahokia Road, P.O. Box 97 Location 18-656-6912 Hours of operation Mon.-Sat.: 3 a.m. - midnight Waste accepted Municipal, nonhazardous special, C & D debris Tipping fee \$35.35 per ton

Roxana Landfill Authority Inc.**

Roxana Landfill Authority Inc.**

Owner

Operator

Facility Facts		
Identification number	1190900002	
Design capacity, cu.yds.	29,781,395	
Total permitted landfill area, acres	576.4	
Permitted disposal area, acres	204.8	
Highest permitted elevation, feet (msl)	634	
Leachate monitoring stations	4	
Groundwater monitoring wells	17	
Methane collection system	Flares & gas-to-energy	
Years remaining, estimated by landfill	14	
Date/year to open Date/year to close	1975 - 2019	

Module 8A (4.8 ac.) approved on 9-8-03; Module 9A (5 ac.) & Module 10A (1.8 ac.) approved 1-21-04; southern half of Module 10A approved 6-24-04. Module 10A north and 11A (5.1 ac.) approved 11-10-04. A horizontal (99.49 ac.) and vertical expansion of 20,536,485 cu. yds. airspace was approved on 6-6-05.

Waste Received: 2002, 2003, 2004

	TOTAL WASTE ACCEPTED			OUT-OF-STATE WASTE ACCEPTED		
	gate cu. yds	tons	tons/day	gate cu/yds	. tons	% of total
2002	2,477,125	750,644	2,887	761,646	230,802	31
2003	3,120,712	945,670	3,637	963,461	291,958	31
2004	3,423,830	1,037,524	3,990	1,506,738	456,587	44
2002 State	e of Origin: Illinois, I	Missouri 2003 Sta	te of Origin: Illin	ois, Missouri	2004 State of Origin:	Illinois, Missouri

Remaining Capacities: Jan	. 1, 2004 and Jan. 1, 20	05
2004 certified gate cu. yds. (tons)	8,220,000	(2,491,000)
2005 certified gate cu. yds. (tons)	5,847,000	(1,772,000)

Audits and Inspections				
Solid Waste Mgt. Fees paid in 2004	\$1,459,056			
LF Paid Local SW Fees to County/City	Madison			
Facility inspected by	Illinois EPA, Collinsville Regional Office & Madison County			
	Planning & Development Department			

Contacts

Owner

Roxana Landfill Authority Inc.**
4600 Cahokia Creek Road, P. O. Box 97

Roxana, IL 62084-0097 Contact: Jay Ross 618-656-6912

Operator

Roxana Landfill Authority Inc.**
4600 Cahokia Creek Road, P.O. Box 97

Roxana, IL 62084-0097 Contact: Jay Ross 618-656-6912

**A subsidiary of Allied Waste Industries Inc., 15880 N. Greenway-Hayden Loop, Suite 100, Scottsdale, AZ 85260, 480-627-2700. Regional Office: 13832 S. Kostner Ave., Crestwood, IL 60445, 708-824-3060.

Salem Municipal Landfill #2

County	Marion
Municipality	Salem
Location	900 E. Lake St.
Location 2	618-548-2222
Hours of operation	MonFri.: 7:30 a.m 4 p.m.
Waste accepted	Municipal
Tipping fee	\$7.50 per cubic yard
Owner	City of Salem, Mayor's Office
Operator	City of Salem, Public Works Office

Facility Facts

racinty racts							
Identification number	1218130007						
Design capacity, cu.yds.	457,000						
Total permitted landfill area, acres	49						
Permitted disposal area, acres	22						
Highest permitted elevation, feet (msl)	574						
Leachate monitoring stations	2						
Groundwater monitoring wells	12						
Methane collection system	None						
Years remaining, estimated by landfill	3.8						
Date/year to open Date/year to close	1977 - 2009*						
4D 135 1 115 1 0 00 00 d 1 0 d	1.0.0						

^{*}Permit Mod. #15 approved on 8-22-03 the renewal of the permit for five more years. Mod. #16 approved operation of east half of Phase II on 9-24-03. South Unit certified closed on 5-10-04. Mod. #22 approved on 10-4-04 the operation of the west half of Phase II (1.3 acres).

Waste Received: 2002, 2003, 2004

	TOTAL WASTE ACCEPTED			OUT-OF-STATE WASTE ACCEPTED		
	gate cu. yds	tons	tons/day	gate cu/yds.	tons	% of total
2002	73,819	22,369	86	0	0	0
2003	77,047	23,348	90	0	0	0
2004	98,968	29,990	115	0	0	0
2002 State	of Origin: Illinois only	2003 State of	f Origin: Illinois only	2004 State of C	Origin: Illinois only	

Remaining Capacities: Jan. 1, 2004 and Jan. 1, 2005

2004 certified gate cu. yds. (tons)	4/5,000	(144,000)
2005 certified gate cu. yds. (tons)	375,000	(114,000)

Audits and Inspections

Solid Waste Mgt. Fees paid in 2004	\$23,790
LF Paid Local SW Fees to County/City	False
Facility inspected by	Illinois EPA, Collinsville Regional Office

Contacts

Owner

City of Salem, Mayor's Office 101 S. Broadway Salem, IL 62881-1699 Contact: James W. Snider ☎ 618-548-2222

Operator

City of Salem, Public Works Office 101 S. Broadway Salem, IL 62881-1699 Contact: John Pruden ☎ 618-548-2222 Ext. 232

South Chain of Rocks RDF-Phase II (Active, now closed)

County	Madison
Municipality	Granite City
Location	3399 W. Chain of Rocks Road
Location 2	618-271-6788
Hours of operation	N/A
Waste accepted	Municipal, nonhazardous special
Tipping fee	N/A
Owner	Waste Management of Illinois Inc.**
Operator	Waste Management of Illinois Inc.**

Facility Facts

racinty racis					
Identification number	1198010002				
Design capacity, cu.yds.	6,200,000				
Total permitted landfill area, acres	82				
Permitted disposal area, acres	64				
Highest permitted elevation, feet (msl)	500				
Leachate monitoring stations	2				
Groundwater monitoring wells	14				
Methane collection system	Active				
Years remaining, estimated by landfill	0				
Date/year to open Date/year to close	1978 - 7-23-2004*				
77 1 0 7 7 7 7 7 7 7 7 7 7 7 7 7 7 7 7 7	1 (00.07.101) 00 1				

^{*}Last receipt of waste was on 7-23-04. Certification of Closure approved on 6-22-05. Minimum 30-year post-closure care period began on 4-30-05.

Waste Received: 2002, 2003, 2004

	TOTAL WASTE ACCEPTED			OUT-OF-STATE WASTE ACCEPTED		
	gate cu. yds	tons	tons/day	gate cu/yds	s. tons	% of total
2002	378,319	114,642	441	301,888	91,481	80
2003	178,496	54,090	208	163,442	49,528	92
2004	71,980	21,812	84	50,074	15,174	70
2002 State	of Origin: Illinois, M	issouri 2003 S	tate of Origin: Illin	ois. Missouri	2004 State of Origin:	Illinois, Missouri

Remaining Capacities: Jan. 1, 2004 and Jan. 1, 2005

2004 certified gate cu. yds. (tons)	127,000	(38,000)	
2005 certified gate cu. yds. (tons)	0	(0)	

Audits and Inspections

Solid Waste Mgt. Fees paid in 2004	\$12,307
LF Paid Local SW Fees to County/City	Madison

Facility inspected by Illinois EPA, Collinsville Regional Office & Madison County Planning & Development Department

Contacts

Owner Operator

Waste Management of Illinois Inc.**
601 Madison Road
East St. Louis, IL 62201
Contact: Ernest H. Dennison

☎ 618-271-6788 Ext. 122

Waste Management of Illinois Inc.** 601 Madison Road

East St. Louis, IL 62201 Contact: Ernest H. Dennison

^{**}A subsidiary of Waste Management of IL & Waste Management Inc. Midwest, 1001 Fannin, Suite 4000, Houston, TX 77002, 713-512-6200. Regional Office: Waste Management of Illinois Inc., 1411 Opus Place, Suite 400, Downers Grove, IL 60515, 630-724-8400.

Bethalto Waste Transfer Facility (Active)		
County	Madison	
Municipality	Bethalto	
Location	Albers Lane & Culp Lane	
Location 2	608-377-8013	
Hours of operation	By appointment	
Waste accepted	Bulk municipal	

Facility Facts

Tipping fee

Owner Operator

Identification number	1190150006
Opened, year	1991
Facility acreage	16

Waste Received: 2002, 2003, 2004

	Tons per year	Tons per day (average)
2002	0	0
2003 2004	0	0
2004	0	0

Tons per year and average tons per day are unknown.

Inspections

Facility inspected by Illinois EPA, Collinsville Regional Office & Madison County Planning & Development Department

Village of Bethalto, Public Works

Village of Bethalto, Public Works

Contacts

Owner	Operato

Village of Bethalto, Public Works
213 N. Prairie
Bethalto, IL 62010

☎ 618-377-8013

Village of Bethalto, Public Works 213 N. Prairie Bethalto, IL 62010 ☎ 618-377-8013

D & L Disposal Transfer Station (Inactive)

County	Bond
Municipality	Greenville
Location	815 Willard St.
Location 2	618-664-3185
Hours of operation	N/A
Waste accepted	Municipal
Tipping fee	N/A
Owner	D & L Disposal LLC**
Operator	D & L Disposal LLC**

Facility Facts

	Identification number	0050055049
	Opened, year	1994
	Facility acreage	<1
T .: 11 20 02		

Inactive, 11-20-03

Waste Received: 2002, 2003, 2004

	Tons per year	Tons per day (average)
2002	44,872	157
2003	30,471	117
2004	0	0

Inspections

Facility inspected by Illinois EPA, Collinsville Regional Office

Contacts

Owner	Operator

D & L Disposal LLC**

Robert London

900 Willard St.; P.O. Box 405

D & L Disposal LLC**

Robert London

900 Willard St.; P.O. Box 405

^{**}A subsidiary of Allied Waste Industries Inc., 15880 N. Greenway-Hayden Loop, Suite 100, Scottsdale, AZ 85260, 480-627-2700. Regional Office: 13832 S. Kostner Ave., Crestwood, IL 60445, 708-824-3060.

Granite City Landscape Transfer (Active)	
County	Madison
Municipality	Granite City
Location	800 25th St.
Location 2	618-452-6222
Hours of operation	Mon.: 8:15 a.m3:30 p.m.; TuesFri: 8:15 a.m8:30 p.m.; Sat.:
	1:00 p.m8:30 p.m.; Sun: noon-6:00 p.m.
Waste accepted	Landscape waste only
Tipping fee	N/A
Owner	City of Granite City, City Hall
Operator	City of Granite City, Street Department
Winter (January 1 to March 31) hours: MonFri.: 8 a.m 4 p.m.	
Facility Facts	
Identification number	1190405136
Opened, year	1997
Facility acreage	5.2

	Tons per year	Tons per day (average)
2002	0	0
2003 2004	0	0
2004	0	0

Tons per year and average tons per day are unknown.

Inspections

Facility inspected by Illinois EPA, Collinsville Regional Office & Madison County Planning & Development Department

Owner	Operator
City of Granite City, City Hall	City of Granite City, Street Department
Rick Fancher	Rick Fancher
2000 Edison Ave.	2301 Adams St.
Granite City, IL 62040	Granite City, IL 62040
8 618-452-6214	1 618-452-6222

Keller Excavating Transfer Station (Active, now inactive)

Madison
Edwardsville
6507 Center Grove Road
N/A
MonFri.: 8 a.m 5 p.m.
C & D Debris*
\$0
Keller Construction Company Inc.
Keller Construction Company Inc.

*Waste accepted from their own company only.

Facility Facts

Identification number	1190255081
Opened, year	2003*
Facility acreage	11.54
15 1 1 1 1 1 1 1 1 1 1 1 1 1 1 1 1 1 1	

*Permitted to develop and operate on 4-2-03.

Waste Received: 2002, 2003, 2004

	Tons per year	Tons per day (average)
2002	0	0
2003 2004	104	0
2004	91	1

Inspections

Illinois EPA, Collinsville Regional Office & Madison County Facility inspected by Planning & Development Department

Contacts

Owner Operator

Keller Construction Company Inc. Keller Construction Company Inc. Tom Lavelle/Dale V. Keller Tom Lavelle/Dale V. Keller 13 Cougar Dr. 13 Cougar Dr.

Glen Carbon, IL 62034 Glen Carbon, IL 62034

2 618-656-0033 **2** 618-656-0033

Nameoki Township Transfer Station (Active)

Madison
Granite City
4250 Highway 162
618-931-1290
First Monday of the month, twice per year
Bulk Municipal
N/A
Nameoki Township Highway Department
Nameoki Township Highway Department

Facility Facts

Identification number	1198130023
Opened, year	1992
Facility acreage	N/A
Facility acreage	N/A

Waste Received: 2002, 2003, 2004

	Tons per year	Tons per day (average)
2002	0	0
2003	20	0
2004	35	0

Inspections

Facility inspected by Illinois EPA, Collinsville Regional Office & Madison County Planning & Development Department

Contacts

Owner	Operator
-------	----------

Nameoki Township Highway Department Otis O'Brien 4250 Highway 162 Granite City, IL 62040 ☎ 618-931-1290 Nameoki Township Highway Department Otis O'Brien 4250 Highway 162

Granite City, IL 62040 **☎** 618-931-1290

Randolph County Transfer Station (Active)					
County	Randolph				
Municipality	Sparta				
Location	8384 Valley Steel Road				
Location 2	618-443-2802				
Hours of operation MonFri.: 7 a.m 4 p.m.; Sat.: 7 a.m noon					
Waste accepted Municipal, recyclables					
Tipping fee	N/A				
Owner	Larry Henderson				
Operator	Continental Waste Industries of Illinois Inc.**				
Facil	ity Facts				
Identification number	1570600020				
Opened, year	1994				

Waste Received: 2002, 2003, 2004

26.5

Facility acreage

	Tons per year	Tons per day (average)
2002	28,734	95
2003	29,614	103
2004	0	0

Tons per year and average tons per day accepted in 2004 are unknown.

Inspections

Facility inspected by Illinois EPA, Collinsville Regional Office

Owner Contacts Operator

Larry Henderson

102 Patricia Lane

Sparta, IL 62286

■ N/A

Continental Waste Industries of Illinois Inc.**

Gary Pearson

1540 Landfill Road, P.O. Box 750

DeSoto, IL 62924

■ 618-867-2356

^{**}A subsidiary of Republic Services Inc., 110 SE 6th St., Suite 2800, Ft. Lauderdale, FL 33301, 954-769-2400.

BFI Modern Landfill Compost Facility Site #2 (Active) County St. Clair Belleville Municipality Location 3521 Centerville Ave. Location **2** 618-656-6912 Mon.-Sat.: 5:30 a.m. - 5:30 p.m. Hours of operation Grass, leaves, brush* Waste Accepted BFI Waste Systems of N. America Inc.** Owner Operator St. Louis Composting Inc. *Maximum amounts accepted 354,000 cu. yds. per year. **Facility Facts Identification number** 1630100022 Date/Year Open - Date/Year Closed 10-20-03 -**Permit Expires** 12-15-07* Illinois EPA, Collinsville Regional Office & St. Clair County **Facility Inspected By** Health Department *Permit renewed on 10-20-03, under new operator, St. Louis Composting Inc. Expansion of composting operations to encompass former compost site. Landscape Waste Received (cu. yds): 2002, 2003 & 2004 Grass Leaves **Brush** cu. vds. cu. yds. cu. yds. 2002 0 0 0 3,407 2003 0 39,173 2004 101,299 47,654 24,826 Total Landscape Waste Received (tons): 2002, 2003 & 2004 0 2002 tons per year 2003 tons per year 8,346 2004 tons per year 53,775 2004 Amounts Used/Sold (cubic yards) Composted Chipped/Shredded **Land Reclamation Daily Landfill Cover** 0 0 0 Final Landfill Cover 32,000 0 Landscaping 0 **Land Application at Agronomic Rates** 0 0 0 Other **TOTAL** 32,000 0

Contacts

OwnerOperatorBFI Waste Systems of N. America Inc.**St. Louis Composting Inc.Tim CurryPatrick Geraty, President3521 Centerville Ave.39 Old Elam Ave.Belleville, IL 62223Valley Park, MO 63088☎ 618-656-6912☎ 636-861-3344

^{**}A subsidiary of Allied Waste Industries Inc., 15880 N. Greenway-Hayden Loop, Suite 100, Scottsdale, AZ 85260, 480-627-2700. Regional Office: 13832 S. Kostner Ave., Crestwood, IL 60445, 708-824-3060.

County	Marion	
Municipality	Centralia	
Location	300 E & 200 N Township Road	d
Location 2	N/A	
Hours of operation	N/A	
Waste Accepted	Grass, leaves	
Owner	City of Centralia, Public Work City of Centralia, Public Work	
Operator	City of Centralia, Fublic Work	8
acility Facts		
Identification number	1218020012	
Date/Year Open - Date/Year Closed	2-28-90 - 11-5-04*	
Permit Expires	7-14-03	
Facility Inspected By	Illinois EPA, Collinsville Regi	onal Office
*Certificate of Closure approved 1-11-05		
Landscape Waste Received (cu. yds): 2002, 2003 & 2004		
Grass	Leaves	Brush
cu. yds.	cu. yds.	cu. yds.
2002 160	70	0
2003 1,278	3,835	0
0	3,762	0
7. 1		
Total Landscape Waste Received (tons): 2002, 2003 & 200		
2002 tons per year	78	
2003 tons per year	1,278	
2003 tons per year 2004 tons per year	1,278 752	
2004 tons per year	· · · · · · · · · · · · · · · · · · ·	
2004 tons per year	· · · · · · · · · · · · · · · · · · ·	
2004 tons per year 2004 Amounts Used/Sold (cubic yards)	752 Composted	Chipped/Shredded
2004 tons per year 2004 Amounts Used/Sold (cubic yards) Land Reclamation	752 Composted 0	0
2004 tons per year 2004 Amounts Used/Sold (cubic yards)	752 Composted	
2004 tons per year 2004 Amounts Used/Sold (cubic yards) Land Reclamation	752 Composted 0	0
2004 tons per year 2004 Amounts Used/Sold (cubic yards) Land Reclamation Daily Landfill Cover	752 Composted 0 0	0
2004 tons per year 2004 Amounts Used/Sold (cubic yards) Land Reclamation Daily Landfill Cover Final Landfill Cover	752 Composted 0 0 0	0 0 0
2004 tons per year 2004 Amounts Used/Sold (cubic yards) Land Reclamation Daily Landfill Cover Final Landfill Cover Landscaping	752 Composted 0 0 0 210	0 0 0 0
2004 tons per year 2004 Amounts Used/Sold (cubic yards) Land Reclamation Daily Landfill Cover Final Landfill Cover Landscaping Land Application at Agronomic Rates	752 Composted 0 0 0 210 0	0 0 0 0
2004 tons per year 2004 Amounts Used/Sold (cubic yards) Land Reclamation Daily Landfill Cover Final Landfill Cover Landscaping Land Application at Agronomic Rates Other	752 Composted 0 0 0 210 0 0	0 0 0 0 0
2004 tons per year 2004 Amounts Used/Sold (cubic yards) Land Reclamation Daily Landfill Cover Final Landfill Cover Landscaping Land Application at Agronomic Rates Other TOTAL	752 Composted 0 0 0 210 0 0	0 0 0 0 0
2004 tons per year 2004 Amounts Used/Sold (cubic yards) Land Reclamation Daily Landfill Cover Final Landfill Cover Landscaping Land Application at Agronomic Rates Other	752 Composted 0 0 0 210 0 0	0 0 0 0 0
2004 tons per year 2004 Amounts Used/Sold (cubic yards) Land Reclamation Daily Landfill Cover Final Landfill Cover Landscaping Land Application at Agronomic Rates Other TOTAL	752 Composted 0 0 0 210 0 210 210	0 0 0 0 0
2004 tons per year 2004 Amounts Used/Sold (cubic yards) Land Reclamation Daily Landfill Cover Final Landfill Cover Landscaping Land Application at Agronomic Rates Other TOTAL Contacts Owner City of Centralia, Public Works Shirley Jones	Composted 0 0 0 210 0 210 0 210 Operator City of Centralia, Public Works Shirley Jones	0 0 0 0 0
2004 tons per year 2004 Amounts Used/Sold (cubic yards) Land Reclamation Daily Landfill Cover Final Landfill Cover Landscaping Land Application at Agronomic Rates Other TOTAL Contacts Owner City of Centralia, Public Works Shirley Jones 222 S. Poplar St.	Composted 0 0 0 210 0 210 0 210 Operator City of Centralia, Public Works Shirley Jones 222 S. Poplar St.	0 0 0 0 0
2004 tons per year 2004 Amounts Used/Sold (cubic yards) Land Reclamation Daily Landfill Cover Final Landfill Cover Landscaping Land Application at Agronomic Rates Other TOTAL Contacts Owner City of Centralia, Public Works Shirley Jones	Composted 0 0 0 210 0 210 0 210 Operator City of Centralia, Public Works Shirley Jones	0 0 0 0 0

Cottonwood Hills Compost Facility (Inactive, now active) County St. Clair Municipality Marissa Location 10400 Hillstown Road **Location** 618-271-6788 Ext. 122 Sun.-Mon.: 3 a.m. - 5 p.m. Hours of operation Waste Accepted Grass, leaves, brush, tree limbs* Waste Management of Illinois Inc.** Owner Operator Waste Management of Illinois Inc.** *Maximum amounts accepted 60,000 cu. yds. per year (36,000 cu. yds. at any one time). **Facility Facts** 1630755017 **Identification number** Date/Year Open - Date/Year Closed 4-05 -**Permit Expires** 11-15-06 **Facility Inspected By** Illinois EPA, Collinsville Regional Office & St. Clair County Health Department *Permit 2001-244-DE/OP to develop and operate issued 11-21-01. Opened 4-05. Landscape Waste Received (cu. yds): 2002, 2003 & 2004 Grass Leaves Brush cu. yds. cu. yds. cu. yds. 2002 2003 0 0 0 2004 0 0 0 Total Landscape Waste Received (tons): 2002, 2003 & 2004 2002 tons per year 0 0 2003 tons per year 2004 tons per year 0 2004 Amounts Used/Sold (cubic yards) Composted Chipped/Shredded **Land Reclamation** 0 0 **Daily Landfill Cover** 0 0 **Final Landfill Cover** 0 0 Landscaping 0 0 **Land Application at Agronomic Rates** 0 0 Other 0 0 TOTAL 0 0

Contacts

Owner Operator

Waste Management of Illinois Inc.** Ernest H. Dennison 601 Madison Road

East St. Louis, IL 62201 **6**18-271-6788 Ext. 122

Waste Management of Illinois Inc.**

Ernest H. Dennison 601 Madison Road East St. Louis, IL 62201 22 618-271-6788 Ext. 122

^{**}A subsidiary of Waste Management Inc. Midwest, 1001 Fannin, Suite 4000, Houston, TX 77002, 713-512-6200.

Milam RDF Compost Facility Site #3 County St. Clair Municipality East St. Louis Location 601 Madison Road Location **2** 618-271-6788 Ext. 124 Mon.-Sun.: 3 a.m. - 12 midnight Hours of operation Grass, leaves, brush* Waste Accepted Waste Management of Illinois Inc.** Owner Operator Waste Management of Illinois Inc.** *Maximum amounts accepted 160,000 cu. yds. (42,000 tons) per year. **Facility Facts Identification number** 1630450001 Date/Year Open - Date/Year Closed 4-22-96 -**Permit Expires** 4-1-06* **Facility Inspected By** Illinois EPA, Collinsville Regional Office & St. Clair County Health Department *Sites #1 & #2 have been certified closed on 7-17-02 and 7-18-02. Permit application to renew pending. Landscape Waste Received (cu. yds): 2002, 2003 & 2004 Grass Leaves **Brush** cu. yds. cu. yds. cu. yds. 2002 41,130 41,130 20,565 23,960 2003 47,922 47,922 2004 55,474 55,474 27,736 Estimated to be 40 percent grass, 40 percent leaves and 20 percent brush. Total Landscape Waste Received (tons): 2002, 2003 & 2004 2002 tons per year 22,394 2003 tons per year 26,690 2004 tons per year 36,405 2004 Amounts Used/Sold (cubic yards) Composted Chipped/Shredded **Land Reclamation Daily Landfill Cover** 138,684 0 0 **Final Landfill Cover** 0 0 Landscaping **Land Application at Agronomic Rates** 0 0 0 0 Other

Owner Operator

TOTAL

Waste Management of Illinois Inc.** Ernest H. Dennison 601 Madison Road East St. Louis, IL 62201

☎ 618-271-6788 Ext. 122

Waste Management of Illinois Inc.**
Ernest H. Dennison
601 Madison Road
East St. Louis, IL 62201

☎ 618-271-6788 Ext. 122

0

138,684

^{**}A subsidiary of Waste Management Inc. Midwest, 1001 Fannin, Suite 4000, Houston, TX 77002, 713-512-6200.

County	Washington				
Municipality	Nashville				
Location					
Location 2	N/A				
Hours of operation					
Waste Accepted					
Owner	<u> </u>				
Operator Maximum amounts accepted 5,300 cu. yds. per year.	City of Nashville				
Facility Facts					
Identification number	1890300009				
Date/Year Open - Date/Year Closed					
Permit Expires					
Facility Inspected By	Illinois EPA, Collinsville R	Legional Office			
Permit was renewed on 8-6-02 for five more years.					
Landscape Waste Received (cu. yds): 2002, 2003 & 2004					
Grass	Leaves	Brush			
cu. yds.	cu. yds.	cu. yds.			
2002 306	606	0			
2003 422	932	0			
2004 279	556	0			
2003 tons per year 2004 tons per year					
2004 Amounts Used/Sold (cubic yards)					
	Composted	Chipped/Shredded			
Land Reclamation	0	0			
Daily Landfill Cover	0	0			
Final Landfill Cover	66	0			
Landscaping	119	0			
Land Application at Agronomic Rates	0	0			
	110	0			
	110	0			
Other	205	0			
	295				
Other TOTAL	295				
Other TOTAL Contacts					
Other TOTAL Contacts	295 Operator				
Other TOTAL Contacts Owner					
Other TOTAL Contacts Owner City of Nashville Mayor Raymond Kolweier	Operator City of Nashville Gary Winka				
Other TOTAL Contacts Owner City of Nashville	Operator City of Nashville				
Other TOTAL Contacts Owner City of Nashville	Operator City of Nashville				

Roxana Landfill Compost Site*							
	C	County Madison					
	Munic	ipality Roxana	Roxana				
		cation 4600 Cahokia Creek Ro	oad				
	Locat						
	Hours of ope		.m.				
	Waste Acc		- T **				
		Owner Laidlaw Waste Systems erator Laidlaw Waste Systems					
*Maximum am	ount accepted 42,300 cu. yds. per year		s nic.				
Facility Facts	ount accepted 42,300 cu. yus. per year	•					
	Identification n	umber 1190250011					
	Date/Year Open - Date/Year (
	Permit E						
	Facility Inspec	ted By Illinois EPA, Collinsvil Planning & Developme	le Regional Office & Madison County				
*Permit renewe	ed for five more years on 10-2-03. Cor						
	ste Received (cu. yds): 2002, 2003 &	· · · · · · · · · · · · · · · · · · ·					
	Grass	Leaves	Brush				
	cu. yds.	cu. yds.	cu. yds.				
2002	18,859	14,668	8,384				
2003	18,740	14,574	8,327				
2004	19,558	15,212	8,692				
Total Landsca	pe Waste Received (tons): 2002, 200	3 & 2004					
	2002 tons pe	r year 10	0,531				
	2003 tons pe	r year {	8,368				
	2004 tons pe		9,005				
		-					
2004 Amounts	Used/Sold (cubic yards)						
		Composted	Chipped/Shredded				
	Land Reclamation	0	0				
	Daily Landfill Cover	43,462	0				
	Final Landfill Cover	0	0				
	Landscaping	0	0				
Land Applic	cation at Agronomic Rates	0	0				
	Other	0	0				
	TOTAL	43,462	0				

Owner Operator

Laidlaw Waste Systems Inc.** Jay Ross

4600 Cahokia Creek Road, P.O. Box 97

Roxana, IL 62084 **2** 618-656-6912

Laidlaw Waste Systems Inc.** Jay Ross

4600 Cahokia Creek Road, P.O. Box 97

Roxana, IL 62084 **2** 618-656-6912

**A subsidiary of Allied Waste Industries Inc., 15880 N. Greenway-Hayden Loop, Suite 100, Scottsdale, AZ 85260, 480-627-2700. Regional Office: 13832 S. Kostner Ave., Crestwood, IL 60445, 708-824-3060.

County	Marion	
Municipality	Salem	
Location	900 E. Lake St.	
Location 2	618-548-2222	
Hours of operation	MonFri.: 8 a.m 4 p	o.m.
Waste Accepted	Grass, leaves, brush*	
Owner	City of Salem, Public	
Operator	City of Salem, Public	Works Office
*Maximum amounts accepted 2,000 cu. yds. per year.		
Facility Facts		
Identification number	1218130007	
Date/Year Open - Date/Year Closed	5-16-90 -	
Permit Expires	7-30-08*	
Facility Inspected By	Illinois EPA, Collinsvi	ille Regional Office
*Permit renewed for five more years on 6-15-04.	, , , , , , , , , , , , , , , , , , , ,	
Landscape Waste Received (cu. yds): 2002, 2003 & 2004		
Grass	Leaves	Brush
cu. yds.	cu. yds.	cu. yds.
2002 555	2,867	22
2003 621	2,363	107
2004 663	2,790	42
Total Landscape Waste Received (tops): 2002-2003 & 200	04	
	04	700
2002 tons per year	04	798
2002 tons per year 2003 tons per year	04	737
2002 tons per year	04	
2002 tons per year 2003 tons per year 2004 tons per year	04	737
2002 tons per year 2003 tons per year 2004 tons per year	04	737
2002 tons per year 2003 tons per year 2004 tons per year	04 Composted	737
2002 tons per year 2003 tons per year 2004 tons per year		737 830
2002 tons per year 2003 tons per year 2004 tons per year 2004 Amounts Used/Sold (cubic yards) Land Reclamation	Composted	737 830 Chipped/Shredded
2002 tons per year 2003 tons per year 2004 tons per year 2004 Amounts Used/Sold (cubic yards) Land Reclamation Daily Landfill Cover	Composted 0 1,350	737 830 Chipped/Shredded 0 0
2002 tons per year 2003 tons per year 2004 tons per year 2004 Amounts Used/Sold (cubic yards) Land Reclamation Daily Landfill Cover Final Landfill Cover	Composted 0 1,350 0	737 830 Chipped/Shredded 0 0 0
2002 tons per year 2003 tons per year 2004 tons per year 2004 Amounts Used/Sold (cubic yards) Land Reclamation Daily Landfill Cover Final Landfill Cover Landscaping	Composted 0 1,350 0 0	737 830 Chipped/Shredded 0 0 0
2002 tons per year 2003 tons per year 2004 tons per year 2004 Amounts Used/Sold (cubic yards) Land Reclamation Daily Landfill Cover Final Landfill Cover Landscaping Land Application at Agronomic Rates	Composted 0 1,350 0 0 0	737 830 Chipped/Shredded 0 0 0 0 0 0
2003 tons per year 2004 tons per year 2004 Amounts Used/Sold (cubic yards) Land Reclamation Daily Landfill Cover Final Landfill Cover Landscaping Land Application at Agronomic Rates Other	Composted 0 1,350 0 0 0 0 0	737 830 Chipped/Shredded 0 0 0
2002 tons per year 2003 tons per year 2004 tons per year 2004 Amounts Used/Sold (cubic yards) Land Reclamation Daily Landfill Cover Final Landfill Cover Landscaping Land Application at Agronomic Rates	Composted 0 1,350 0 0 0	737 830 Chipped/Shredded 0 0 0 0 0 0
2002 tons per year 2003 tons per year 2004 tons per year 2004 Amounts Used/Sold (cubic yards) Land Reclamation Daily Landfill Cover Final Landfill Cover Landscaping Land Application at Agronomic Rates Other	Composted 0 1,350 0 0 0 0	737 830 Chipped/Shredded 0 0 0 0 0 0 0
2002 tons per year 2003 tons per year 2004 tons per year 2004 Amounts Used/Sold (cubic yards) Land Reclamation Daily Landfill Cover Final Landfill Cover Landscaping Land Application at Agronomic Rates Other TOTAL	Composted 0 1,350 0 0 0 0 1,350	737 830 Chipped/Shredded 0 0 0 0 0 0 0
2002 tons per year 2003 tons per year 2004 tons per year 2004 Amounts Used/Sold (cubic yards) Land Reclamation Daily Landfill Cover Final Landfill Cover Landscaping Land Application at Agronomic Rates Other TOTAL	Composted 0 1,350 0 0 0 0	737 830 Chipped/Shredded 0 0 0 0 0 0 0
2002 tons per year 2003 tons per year 2004 tons per year 2004 Amounts Used/Sold (cubic yards) Land Reclamation Daily Landfill Cover Final Landfill Cover Landscaping Land Application at Agronomic Rates Other TOTAL	Composted 0 1,350 0 0 0 0 1,350	737 830 Chipped/Shredded 0 0 0 0 0 0 0 0 0
2002 tons per year 2003 tons per year 2004 tons per year 2004 Amounts Used/Sold (cubic yards) Land Reclamation Daily Landfill Cover Final Landfill Cover Landscaping Land Application at Agronomic Rates Other TOTAL Contacts Owner	Composted 0 1,350 0 0 0 0 1,350 O O O O O O O O O O O O O O O O O O O	737 830 Chipped/Shredded 0 0 0 0 0 0 0 0 0
2002 tons per year 2003 tons per year 2004 tons per year 2004 Amounts Used/Sold (cubic yards) Land Reclamation Daily Landfill Cover Final Landfill Cover Landscaping Land Application at Agronomic Rates Other TOTAL Contacts Owner City of Salem, Public Works Office John Pruden 101 S. Broadway	Composted 0 1,350 0 0 0 1,350 O 1,350 Operator City of Salem, Public V John Pruden 101 S. Broadway	737 830 Chipped/Shredded 0 0 0 0 0 0 0 0 0 0 0 0 0 0 0 0 0
2002 tons per year 2003 tons per year 2004 tons per year 2004 tons per year 2004 Amounts Used/Sold (cubic yards) Land Reclamation Daily Landfill Cover Final Landfill Cover Landscaping Land Application at Agronomic Rates Other TOTAL Contacts Owner City of Salem, Public Works Office John Pruden	Composted 0 1,350 0 0 0 0 1,350 Operator City of Salem, Public V	737 830 Chipped/Shredded 0 0 0 0 0 0 0 0 Vorks Office

Region Seven: Southern Illinois

Landfills Transfer Stations Compost Facilities

Waste on Earth

There is a lot of waste on our planet. There are piles and piles of waste all over the world. One thing you could do to help save your world is recycle things: like paper, plastic and aluminum. To recycle, you can collect those items and take them to your nearby facility. When you take those items to the facility, they crush them and make them into new ones. My family saves aluminum cans and takes them to a facility, but on the way, I see a lot of piles of waste that are from people just throwing away instead of recycling and reusing. Another thing you can do is to reuse some items. For example, you can cut off the top of a 2-liter soda bottle and plant a flower or a plant in it with dirt. You could also take some pieces of old glass and put them together in a cool design and make a window ornament. There are a lot of things you can do to reduce the amount of waste on our planet. After you read my essay, you can see that you can make a difference in our world.

Kim Whitfield - Oak Grove East School, Bartonville

2003-2004 Winner of Illinois EPA's School Poetry, Prose and Poster Contest for 5th and 6th graders

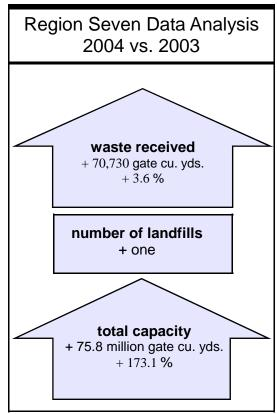
EGION SEVEN'S FIVE ACTIVE LANDFILLS ACCEPTED 2.0 million gate cubic yards of waste during 2004. This volume was up 3.6 percent, or 70,730 gate cubic yards more than 2003's total.

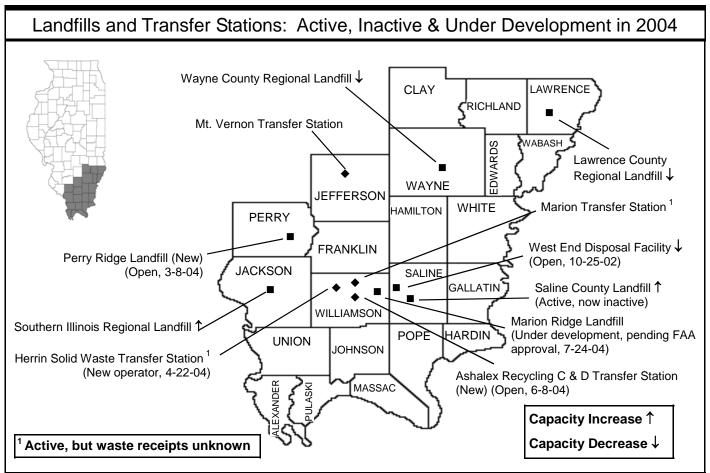
In terms of landfill life in years, Region Seven had the most, 58 years.

Southern Illinois Regional Landfill, near DeSoto, stayed at 11th place in waste disposal ranking of all State landfills in 2004, and accounted for nearly 64.5 percent of the waste landfilled in the region during the year.

Of the 1.3 million gate cubic yards of waste received by Southern Illinois Regional Landfill in 2004, 489,682 gate cubic yards, or 37 percent, came from Arkansas, Kentucky and Missouri. Lawrence County Regional Landfill, Sumner, accepted 72,311 gate cubic yards or 31 percent of its waste in 2004 from Indiana. Saline County Landfill Inc., Harrisburg, and West End Disposal Facility, Thompsonville, accepted seven and six percent of their waste, respectively, from Kentucky.

The regional percentage of imported waste is 28.2 percent, considerably less than Region Six (Metropolitan East St. Louis), where out-of-state waste comprised 55.3 percent of total waste landfilled. The state-wide average of imported waste is 13 percent.





Region Seven Solid Waste Statistics

Counties 22
Area (square miles) 8,421
Population (est.) 435,482

Landfill life expectancy
Years remaining 58 *

Landfills
Active in 2004 6
Open into 2005 6
New in 2002 1
New in 2004 1

Transfer Stations
Active in 2004 4

Compost facilities
Active in 2004 2
New in 2004 1

Three landfills boost capacity

As of Jan. 1, 2005, the region's landfills reported a total capacity of 119.6 million gate cubic yards. Three of the region's landfills contain 81.2 percent of the capacity available in the region for waste disposal thus they are 6th, 9th, and 10th of all the State's 51 landfills reporting remaining capacity.

The largest of these landfills, Southern Illinois Regional Landfill, has almost 51.2 million cubic yards of capacity available. On July 2, 2004, this landfill's South Unit lateral expansion was approved. The landfill contains 143.3 acres and will bring to the region 20.6 million more in-place cubic yards of landfill capacity.

Landfills open in Perry and Saline Counties

The need for more capacity in Region Seven is appeased for the time being by the opening of two landfills: West End Disposal Facility, Thompsonville, on October 25, 2002 and Perry Ridge Landfill, DuQuoin on March 8, 2004.

West End Disposal Facility expects to operate for 28.3 years. The landfill has an initial design capacity of 14.5 million airspace cubic yards.

Perry Ridge Landfill expects to operate for 23 years. This landfill has an initial design capacity of 14.9 million airspace cubic yards.

Saline County Landfill had been active during part of 2004, however, it was temporarily closed on Feb. 22, 2004. On Aug. 19, 2004, a 28.9 acre lateral expansion of the landfill was approved for development, increasing future disposal capacity by 3.1 million cubic yards. The site remains inactive as it prepares itself to accept waste.

A landfill in Marion is proposed to be developed, however it needs FAA review and action before construction takes place.

Landfills: Waste Accepted 2004; Remaining Capacities Jan. 1, 2005

			Wastes		Capacity		Disp. Area	Close
	Municipality	County	Cu. Yds.	Rank ¹	Cu. Yds.	Rank ²	Acres	Year
Lawrence County Regional LF * 3	Sumner	Lawrence	231,717	40	9,086,000	22	42*	2044
UD Marion Ridge Landfill	Marion	Williamson	0	NA	0	NA	189	2022
NEW Perry Ridge Landfill 4	DuQuoin	Perry	68,500	49	23,209,000	9	141	2028
Saline County Landfill * 5	Harrisburg	Saline	27,063	50	5,699,000	28	49.4	2025
Southern Illinois Regional Landfill * 6	DeSoto	Jackson	1,311,738	11	51,150,000	6	113.4	2044
Wayne County Regional Landfill	Fairfield	Wayne	270,104	37	7,640,000	26	82.93*	2032
West End Disposal Facility * 7	Thompsonville	Saline	151,800	45	22,813,000	10	125	2042
Totals			2,033,859		119,597,000			

^{*} Four landfills accepted out-of-state waste from Arkansas, Indiana, Kentucky and Missouri during 2004, totaling 573,590 gate cubic yards, or 28.2% of the region's total.

^{*} Total remaining capacity (from table below) divided by total waste accepted. Tells how long the region may be served by local landfills at current disposal rates, barring capacity adjustments, until capacity is depleted.

¹ Standing among 52 landfills that accepted waste during 2004.

² Standing among 51 landfills that reported capacity as of Jan. 1, 2005.

³ Operation of Cell 3 approved 11-26-02.

⁴ Permitted to operate, 12-12-03. Started accepting waste, 3-8-04.

⁵ Unit 2 (28.9 acres) lateral expansion (3.1 million in-place cu. yds.) approved on 8-19-04; site temporarily closed, 2-11-04.

South unit lateral expansion approved on 7-2-04 (143.3 ac. and 20.6 million in-place cu. yds.).

Permit to open, 10-24-02.

UD = Under Development during 2004, pending FAA approval.

County agencies inspect facilities; investigate dumping

The Illinois EPA has delegated inspection authority to local governments in Jackson, Perry and Wayne counties. A multiple county delegated partner is Ambraw Valley Solid Waste Agency that inspects Lawrence County Regional Landfill and several closed sites in Crawford, Lawrence and Richland counties.

Delegation agreements authorize these agencies to conduct many of the duties that would otherwise have to be performed by the Illinois EPA's Marion field office: investigating and enforcing suspected violations of land pollution laws and reports of open dumping, and inspecting landfills, transfer stations and compost facilities permitted through the Agency's Bureau of Land. (Inspections also include nonhazardous industrial waste landfills, or monofills, and landfills that closed prior to 2002; none of which are included in this report.)

Transfer station activity is underrepresented

In 2004, even though there are only four active transfer stations, they nevertheless play an important role. One facility voluntarily reported handling 120 tons of municipal waste during 2004. Actual amounts of waste received at three other active transfer stations is not known.

Transfer Stations: Waste Handled 2004					
Municipality County Ton					
Ashalex Recycling C & D TS	Marion	Williamson	120		
Herrin Solid Waste ¹	Herrin	Williamson	0		
Marion Transfer Station 1	Marion	Williamson	0		
Mt. Vernon TS ¹	Mt. Vernon	Jefferson	0		
Total 120					
Active in 2004, but waste re	eceipts unknown.				

Ashalex Recycling Compost Site open in Marion

The region's two compost facilities reported handling 1,376 tons of landscape waste, 11 percent less than the amount accepted in the previous year.

A new compost site, Ashalex Recycling Compost Site, Marion opened on Sept. 1, 2004.

Compost Facility: Waste Accepted 2004					
	Municipality	County	Tons		
Ashalex Recycling Compost 1	Marion	Williamson	460		
New Earth	Carterville	Williamson	916		
Total			1,376		
¹ Open, 9-1-04					

Questions and Complaints

Illinois EPA Region Seven field office personnel investigate reports of suspected illegal waste disposal, and inspect the region's landfills, transfer stations and compost facilities, except in Crawford, Jackson, Perry, Lawrence, Richland and Wayne counties, where joint responsibility has been delegated to local authorities.

Questions or complaints concerning pollution control facilities, open dumping or other incidents should be directed to the office having jurisdiction over the site:

Illinois EPA 2309 W. Main St., Suite 116 Marion, IL 62959 Phone: 618-993-7200

Fax: 618-997-1281

Ambraw Valley Solid Waste Agency (Crawford, Lawrence & Richland Counties)

777th and State St., P.O. Box 62 Bridgeport, IL 62417 Phone: 618-945-7707

Phone: 618-945-7707 Fax: 618-945-7118

Jackson County Health Department 415 Health Dept. Road

Box 307

Murphysboro, IL 62966-0307 Phone: 618-684-3143, Ext. 136

Fax: 618-684-6023

Perry County Solid Waste Mgt. Dept. Perry County Government Bldg. 3764 State Rt. 13/127, Room 103 Pinckneyville, IL 62274-1700

Phone: 618-357-3267 Fax: 618-357-3194

Wayne County Health Department 405 N. Basin Road, P.O. Box 645

Fairfield, IL 62837-0645 Phone: 618-842-5166 Fax: 618-842-3305

Municipal Waste Management Plans

The Solid Waste Planning and Recycling Act requires all Illinois counties and the City of Chicago to develop, adopt and implement 20-year municipal waste management plans.

Plans include programs and recommendations to achieve solid waste management goals, which typically include waste reduction, recycling, incineration and landfilling as program options.

The law requires each plan to include a program designed to recycle 15 percent of municipal waste by the end of the third year of the program and 25 percent of municipal waste by the end of the fifth year, depending upon the availability of markets.

Every five years, each plan must identify changes in planning areas, evaluate progress in plan implementation and, if necessary, revise plan recommendations and goals. The county also has the option of updating its solid waste generation data. The plan is then submitted to the Illinois EPA for review and comment.

Five year plan updates have been adopted by Clay, Edwards, Franklin, Gallatin, Hardin, Jackson, Jefferson, Lawrence, Massac, Perry, Pope, Richland, Saline, Union, Wabash, Wayne, and White Counties.

Ten year plan updates have been completed by Lawrence and Richland Counties.

Questions concerning these plans and their availability should be directed to the appropriate local administrators listed in Appendix K of this report.

Details concerning Region Seven landfills, transfer stations and compost facilities follow on pages R7.5 through R7.17.

Average recycling rate is 14.6 percent

The Agency does not regulate recycling nor does it possess any mechanism to compel county recycling coordinators to respond to Agency surveys seeking current recycling rates, or otherwise attest to the viability of local recycling programs.

Recycling rates in Southern Illinois were the lowest of all seven regions, because of its location and distance to markets for the recyclable materials. Rates ranged from 3.4 to a high of 35.0 percent, yielding a multi-year average of 14.6 percent.

Eight of 22 counties in the region offered data for 2004. This would be a survey response rate of 36 percent. ◆

Municipal Waste Recycled							
	Estimated	Waste Generated		Waste F	Recycled		
County	Population	Tons	PCD	Tons	Percent		
Alexander	9,590	10,151	5.8	463	4.6		
Clay	14,450	12,778	4.8	2,989	23.4		
Edwards	6,950	7,823	6.2	2,735	35.0		
Franklin	40,679	31,220	4.2	4,795	15.4		
Gallatin	6,191	6,666	5.9	800	12.0		
Hamilton ¹	8,621	N/A	N/A	N/A	N/A		
Hardin	4,800	5,081	5.8	226	4.4		
Jackson ²	59,612	62,351	5.7	14,499	23.3		
Jefferson	38,966	36,800	5.2	9,680	26.3		
Johnson	12,878	12,926	5.5	484	3.7		
Lawrence	15,287	12,833	4.6	800	6.2		
Massac	15,161	15,218	5.5	642	4.2		
Perry	23,000	17,630	4.2	1,847	10.5		
Pope	4,600	6,826	8.1	230	3.4		
Pulaski	7,348	7,644	5.7	328	4.3		
Richland	16,042	13,467	4.6	1,800	13.4		
Saline	26,080	23,798	5.0	2,856	12.0		
Union	18,293	18,362	5.5	766	4.2		
Wabash	12,731	14,518	6.2	2,955	20.4		
Wayne	16,944	11,441	3.7	1,684	14.7		
White	16,096	15,275	5.2	1,932	12.6		
Williamson	61,163	47,595	4.3	4,465	9.4		
Totals	435,482	390,403	4.9	56,976	14.6% ³		

¹ Hamilton County has not collected any data and has not adopted a plan.

² Has residential and commercial recycling ordinances.

³ Regional average.

Lawrence County Regional Landfill County Lawrence Municipality Sumner Location Illinois Route 250, Road 550 East, Rt. 3, P.O. Box 892 **Location** 618-936-9035 Mon.-Sat.: 6 a.m. - 6 p.m. Hours of operation Waste accepted Municipal, nonhazardous special Tipping fee \$31.50 per ton Waste Management of Illinois Inc.** Owner Operator Waste Management of Illinois Inc.** **Permit modification #9 and #10 shows new owner and operator as of March 28, 2002 and July 9, 2002. **Facility Facts** 1010100002 **Identification number** Design capacity, cu.yds. 4,788,000 Total permitted landfill area, acres 75 42* Permitted disposal area, acres Highest permitted elevation, feet (msl) 620 Leachate monitoring stations 1 **Groundwater monitoring wells** 23 None Methane collection system 39.2 Years remaining, estimated by landfill 4-1-98 - 2044 Date/year to open -- Date/year to close *Permit Mod. #11 on 11-26-02, approved the operation of Cell 3. Waste Received: 2002, 2003, 2004 TOTAL WASTE ACCEPTED OUT-OF-STATE WASTE ACCEPTED % of total gate cu. yds tons tons/day gate cu/yds. tons 2002 268,977 81,508 313 55,012 16,670 20 2003 180,172 54,598 210 19,336 5,859 11 2004 231,717 70,217 270 72,311 21,912 2002 State of Origin: Illinois, Indiana 2003 State of Origin: Illinois, Indiana 2004 State of Origin: Illinois, Indiana Remaining Capacities: Jan. 1, 2004 and Jan. 1, 2005 2004 certified gate cu. yds. (tons) 9,320,000 (2,824,000)2005 certified gate cu. yds. (tons) 9,086,000 (2,753,000)

Audits and Inspections				
Solid Waste Mgt. Fees paid in 2004	\$142,137			
LF Paid Local SW Fees to County/City	Ambraw Valley Solid Waste Agency			
Facility inspected by	Illinois EPA, Marion Regional Office & Ambraw Valley Solid Waste Agency			

Contacts

Waste Management of Illinois Inc.**
601 Madison Road

East St. Louis, IL 62201 Contact: Ernest H. Dennison 618-271-6788 Ext. 122

Owner

Operator

Waste Management of Illinois Inc.**

601 Madison Road
East St. Louis, IL 62201
Contact: Ernest H. Dennison
618-271-6788 Ext. 122

^{**}A subsidiary of Waste Management of IL & Waste Management Inc. Midwest, 1001 Fannin, Suite 4000, Houston, TX 77002, 713-512-6200. Regional Office: Waste Management of Illinois Inc., 1411 Opus Place, Suite 400, Downers Grove, IL 60515, 630-724-8400.

Marion Ridge Landfill (Under Development) Williamson County Municipality Marion Location Skyline Drive **Location** N/A Hours of operation N/A Waste accepted Municipal, nonhazardous special Tipping fee N/A Owner Kibler Development Corp. Marion Ridge Landfill Operator **Facility Facts** 1990555136 **Identification number** 37,150,000 Design capacity, cu.yds. Total permitted landfill area, acres 358 Permitted disposal area, acres 189 640 Highest permitted elevation, feet (msl) Leachate monitoring stations N/A

Landfills under development report design capacity rather than available capacity. Permit issued to develop issued 7-24-04, but it needs Federal Aviation Administration (FAA) review and action before construction can begin.

38

20 N/A - 2022

Flare (not installed yet)

Groundwater monitoring wells

Years remaining, estimated by landfill

Date/year to open -- Date/year to close

Methane collection system

Waste Received: 2002, 2003, 2004

TOTAL WASTE ACCEPTED			ED	OUT-OF-STATE WASTE ACCEPTED		
	gate cu. yds	tons	tons/day	gate cu/yds.	tons	% of total
2002	0	0	0	0	0	0
2003	0	0	0	0	0	0
2004	0	0	0	0	0	0
2002 State	of Origin: N/A	2003 State of Origin:	N/A 2004 Sta	te of Origin: N/A		

Remaining Capacities: Jan. 1, 2004 and Jan. 1, 2005 2004 certified gate cu. yds. (tons) 0 (0) 2005 certified gate cu. yds. (tons) 0 (0)

Audits and Inspections			
Solid Waste Mgt. Fees paid in 2004	N/A		
LF Paid Local SW Fees to County/City	Williamson		
Facility inspected by	Illinois EPA, Marion Regional Office		

Contacts

Kibler Development Corp. 290 S. Main Place Carol Stream, IL 60188

Owner

Contact: Patrick Mazza **☎** 630-653-3700

Operator

Marion Ridge Landfill 290 S. Main Place Carol Stream, IL 60188 Contact: Patrick Mazza 630-653-3700

	Ridge Land	Cou	ntv	Perry		
		Municipa	•	DuQuoin		
		Locat		6305 Sacred Heart Road		
		Location	2	618-357-5577		
		Hours of operat		MonFri.: 7 a.m 5 p.m.		oon
		Waste accep		Municipal, nonhazardous	special	
		Tipping		\$27.50 per ton		
		Ow. Opera		GERE Properties Inc. Perry Ridge Landfill Inc.		
		Орега	1101	Terry Ridge Landini Inc.		
		J	Facility	y Facts		
		Identification num	ber	1450105039		
		Design capacity, cu.y		14,872,900		
		permitted landfill area, ac		373		
		Permitted disposal area, ac		141		
		permitted elevation, feet (n		516		
		Leachate monitoring stati- roundwater monitoring w		<u>4</u> 31		
		Methane collection syst		Planned		
	Vears re	maining, estimated by land		23		
		r to open Date/year to cl		3-8-04 - 2028		
Permit 20		‡1 issued 12-12-03 to operat		started accepting waste, 3-8	-04.	
		Waste Rec	eived:	2002, 2003, 2004		
	TOT	AL WASTE ACCEPTED		OUT-OF-ST	TE WASTE AC	CCEPTED
	gate cu. yds	tons	tons/day	gate cu/yds.	tons	% of total
002	0	0	0	0	0	0
003	0	0	0	0	0	0
003	68,500	20,758	80	0	0	0
004	60:: 31/4	2002 0	200	4 C	nlv	
004	e of Origin: N/A	2003 State of Origin: N/A		4 State of Origin: Illinois o	•	
003 004 002 State	Ţ.	Remaining Capaciti	ies: Ja	n. 1, 2004 and Jan. 1,	•	(0)
004	200	Remaining Capaciti 4 certified gate cu. yds. (to	ies: Ja	n. 1, 2004 and Jan. 1 ,	, 2005	(0)
004	200	Remaining Capaciti	ies: Ja	n. 1, 2004 and Jan. 1,	, 2005	(0)
004	200	Remaining Capaciti 4 certified gate cu. yds. (to 5 certified gate cu. yds. (to	ies: Ja ons)	n. 1, 2004 and Jan. 1 ,	, 2005	. ,
004	200	Remaining Capaciti 4 certified gate cu. yds. (to 5 certified gate cu. yds. (to	des: Ja ons) ons)	n. 1, 2004 and Jan. 1, 0 23,209,000	, 2005	. ,
004	200 200 Solid	Remaining Capaciti 4 certified gate cu. yds. (to 5 certified gate cu. yds. (to	ies: Ja ons) ons) ts and	n. 1, 2004 and Jan. 1, 0 23,209,000 Inspections	, 2005	. ,

GERE Properties Inc. 290 S. Main Place Carol Stream, IL 60188 Contact: Jane G. Witheridge

2 630-933-9200

Perry Ridge Landfill Inc. 290 S. Main Place Carol Stream, IL 60188 Contact: Jane G. Witheridge

2 630-933-9200

Saline County Landfill (Active, now inactive)

County	Saline
Municipality	Harrisburg
Location	5000 Whitesville Road
Location 2	618-252-0237
Hours of operation	MonFri.: 6 a.m 6 p.m.; Sat.: 6 a.m 1 p.m.
Waste accepted	Municipal, nonhazardous special
Tipping fee	N/A
Owner	Saline County Landfill IL Inc.**
Operator	Saline County Landfill IL Inc.**

*Cells under construction 8-19-04. Site inactive after 2-11-04.

Facility Facts

Identification number	1658080001
Design capacity, cu.yds.	3,113,575
Total permitted landfill area, acres	29.2
Permitted disposal area, acres	49.4
Highest permitted elevation, feet (msl)	495
Leachate monitoring stations	6
Groundwater monitoring wells	35
Methane collection system	In-place active system, 9 wells
Years remaining, estimated by landfill	20
Date/year to open Date/year to close	9-15-83 - 2025
Dameit Med #17 approved on 9.10.04 for the development of l	Unit 2 (28 0 sames) lateral symposium (2.1 million sybia yanda

Permit Mod. #17 approved on 8-19-04 for the development of Unit 2 (28.9 acres) lateral expansion (3.1 million cubic yards additional in-place net disposal capacity). Site temporarily closed as of 2-11-04 and throughout 2005.

Waste Received: 2002, 2003, 2004

	TOTAL WA	STE ACCEP	TED	OUT-OF-STATE WASTE ACCEPTED		
	gate cu. yds	tons	tons/day	gate cu/yds.	tons	% of total
2002	19,593	5,937	23	0	0	0
2003	45	14	0	0	0	0
2004	27,063	8,201	32	1,919	582	7
2002 State	e of Origin: Illinois only	2003 State of	f Origin: Illinois only	2004 State of C	rigin: Illinois, Ke	ntucky

Remaining Capacities: Jan. 1, 2004 and Jan. 1, 2005

2004 certified gate cu. yds. (tons)	85,000	(26,000)
2005 certified gate cu. yds. (tons)	5,699,000	(1,727,000)

Audits and Inspections

Solid Waste Mgt. Fees paid in 2004	\$2,632
LF Paid Local SW Fees to County/City	False
Facility inspected by	Illinois EPA Marion Regional Office

Contacts

Owner

Saline County Landfill IL Inc.** 716 Skyline Dr. Marion, IL 62959

Contact: Kenneth Wuehler

2 618-842-4294

Operator

Saline County Landfill IL Inc.**

716 Skyline Dr. Marion, IL 62959

Contact: Kenneth Wuehler

2 618-842-4294

^{**}A subsidiary of Allied Waste Industries Inc., 15880 N. Greenway-Hayden Loop, Suite 100, Scottsdale, AZ 85260, 480-627-2700. Regional Office: 13832 S. Kostner Ave., Crestwood, IL 60445, 708-824-3060.

Southern Illinois Regional Landfill

County	Jackson
Municipality	DeSoto
Location	1540 Landfill Road
Location 2	618-867-2356
Hours of operation	MonFri.: 6 a.m 6 p.m.; Sat.: 6 a.m 5 p.m.
Waste accepted	Municipal, nonhazardous special
Tipping fee	\$7.50 per cubic yard
Owner	Southern Illinois Regional Landfill Inc.**
Operator	Southern Illinois Regional Landfill Inc.**

Facility Facts

racii	ny racis
Identification number	0770200002
Design capacity, cu.yds.	24,550,000
Total permitted landfill area, acres	290.5
Permitted disposal area, acres	113.4
Highest permitted elevation, feet (msl)	560
Leachate monitoring stations	6
Groundwater monitoring wells	51
Methane collection system	Gas-to-energy (planned)
Years remaining, estimated by landfill	39
Date/year to open Date/year to close	1975 - 2044
*D *: 34 1 100 1 7 2 04 1 1 1 1 1 1 1 1 1	

^{*}Permit Mod. #30 approved on 7-2-04. Lateral expansion of the South Unit will expand the landfill footprint by 143.3 acres and add about 20.6 million in-place cubic yards of airspace, and 29 more years of landfill life. Mod. #32 approved on 1-10-05, Cell A (8.5 ac.) may operate.

Waste Received: 2002, 2003, 2004

	TOTAL	TOTAL WASTE ACCEPTED		OUT-OF-STATE WASTE ACCEPTED		
	gate cu. yds	tons	tons/day	gate cu/yds.	tons	% of total
2002	1,117,400	338,606	1,302	356,561	108,049	32
2003	1,190,007	360,608	1,387	451,695	136,877	38
2004	1,311,738	397,496	1,529	489,682	148,388	37
2002 State	e of Origin: Illinois, K	entucky, Missouri	2003 State of O	rigin: Illinois, Kentu	icky, Missouri	2004 State of Origin:
Arkansas	, Illinois, Kentucky, M	lissouri				

Remaining Capacities: Jan. 1, 2004 and Jan. 1, 2005			
2004 certified gate cu. yds. (tons)	3,668,000	(1,112,000)	
2005 certified gate cu. yds. (tons)	51,150,000	(15,500,000)	

Audits and Inspections Solid Waste Mgt. Fees paid in 2004 \$597,349 LF Paid Local SW Fees to County/City Jackson Facility inspected by Illinois EPA, Marion Regional Office & Jackson County Health Department

Contacts

Owner Operator

Southern Illinois Regional Landfill Inc.** 1540 Landfill Road DeSoto, IL 62924 Contact: Gary Pearson

2 618-867-2356

Southern Illinois Regional Landfill Inc.**

1540 Landfill Road DeSoto, IL 62924 Contact: Gary Pearson ☎ 618-867-2356

^{**}A subsidiary of Republic Services Inc., 110 SE 6th St., Suite 2800, Ft. Lauderdale, FL 33301, 954-769-2400.

Wayne County Regional Landfill County Wayne Municipality Fairfield State Route 15 West, RR 1, Box 214 Location Location 2 618-842-4294 Hours of operation Mon.-Fri.: 6 a.m. - 6 p.m.; Sat.: 6 a.m. - 2 p.m. Waste accepted Municipal, nonhazardous special Tipping fee \$26 per ton Owner Wayne County Regional Landfill** Operator Wayne County Regional Landfill** **Facility Facts** 1918040003 **Identification number** 6,239,276.5 Design capacity, cu.yds. Total permitted landfill area, acres 182.7 82.93* Permitted disposal area, acres Highest permitted elevation, feet (msl) 530 Leachate monitoring stations 4 32 **Groundwater monitoring wells** Methane collection system Flares (planned) Years remaining, estimated by landfill 28.3 1989 - 2032 Date/year to open -- Date/year to close *Permit Mod. #16 on 12-12-02 approved Area IIC to operate. Waste Received: 2002, 2003, 2004 TOTAL WASTE ACCEPTED OUT-OF-STATE WASTE ACCEPTED % of total gate cu. yds tons tons/day gate cu/yds. tons 2002 278,880 84,509 325 0 0 0 2003 496,317 150,399 578 0 0 0 315 2004 270,104 81,850 0 0 0 2002 State of Origin: Illinois only 2003 State of Origin: Illinois only 2004 State of Origin: Illinois only Remaining Capacities: Jan. 1, 2004 and Jan. 1, 2005 2004 certified gate cu. yds. (tons) 7,760,000 (2,352,000)2005 certified gate cu. yds. (tons) 7,640,000 (2,315,000)

Audits and Inspections			
Solid Waste Mgt. Fees paid in 2004	\$149,943		
LF Paid Local SW Fees to County/City	Wayne		
Facility inspected by	Illinois EPA, Marion Regional Office & Wayne County Health Department		

Contacts

Wayne County Regional Landfill**

State Route 15 West, RR #1, Box 214

Fairfield, IL 62837 Contact: Kenneth Wuehler

2 618-842-4294

Owner

Operator

Wayne County Regional Landfill**

State Route 15 West, RR #1, Box 214

Fairfield, IL 62837 Contact: Kenneth Wuehler

2 618-842-4294

^{**}A subsidiary of Allied Waste Industries Inc., 15880 N. Greenway-Hayden Loop, Suite 100, Scottsdale, AZ 85260, 480-627-2700. Regional Office: 13832 S. Kostner Ave., Crestwood, IL 60445, 708-824-3060.

West End Disposal Facility County Saline Thompsonville Municipality 1710 McFarland Road Location **Location** 618-268-9412 Hours of operation Mon.-Fri.: 6 a.m. - 4 p.m.; Sat.: 7 a.m. - 3 p.m. Municipal, nonhazardous special Waste accepted Tipping fee Varies Landfill LLC Owner Landfill LLC Operator

Facility Facts		
Identification number	1650155005	
Design capacity, cu.yds.	14,464,000	
Total permitted landfill area, acres	252	
Permitted disposal area, acres	125	
Highest permitted elevation, feet (msl)	505	
Leachate monitoring stations	5	
Groundwater monitoring wells	33	
Methane collection system	None	
Years remaining, estimated by landfill	37	
Date/year to open Date/year to close	10-25-02 - 2042*	
*Permit to develop granted May 16, 2001 and to operate on Oc	t 25 2002 Phase 2 open 2-18-04	

Permit to develop granted May 16, 2001 and to operate on Oct. 25, 2002. Phase 2 open, 2-18-04.

Waste Received: 2002, 2003, 2004

	TOTAL WASTE ACCEPTED		OUT-OF-STATE WASTE ACCEPTED			
	gate cu. yds	tons	tons/day	gate cu/yds.	tons	% of total
2002	9,657	2,926	11	0	0	0
2003	123,651	37,470	144	4,497	1,363	4
2004	151,800	46,000	177	9,678	2,933	6
2002 State	e of Origin: Illinois only	2003 State of	f Origin: Illinois, k	Kentucky 2004 Star	te of Origin: Illin	ois, Kentucky

Remaining Capacities:	Jan. 1, 2004 and Jan. 1, 2005		
2004 certified gate cu. yds. (tons)	22,958,000	(6,957,000)	
2005 certified gate cu. yds. (tons)	22,813,000	(6,913,000)	

Audits and Inspections		
Solid Waste Mgt. Fees paid in 2004 \$52,630		
LF Paid Local SW Fees to County/City	False	
Facility inspected by	Illinois EPA, Marion Regional Office	

Contacts

Landfill LLC 622 N. Granger, P.O. Box 657 Harrisburg, IL 62946 Contact: Rick Lane ☎ 618-252-0551

Owner

Operator
Landfill LLC
622 N. Granger, P.O. Box 657
Harrisburg, IL 62946
Contact: Rick Lane

☎ 618-252-0551

Ashalex Recycling C & D Transfer Station (New)

County	Williamson
Municipality	Marion
Location	Abandoned county road near Skyline Road
Location 2	N/A
Hours of operation	MonFri.: 7 a.m 5 p.m.
Waste accepted	Waste wood, C & D debris recycling*
Tipping fee	N/A
Owner	McVicker Farms
Operator	McVicker Excavating Inc.

^{*}Maximum volume of C & D debris stored shall not exceed 80 cu. yds. Waste wood storage volume should not exceed 750 cu. yds.

Facility Facts

Identification number	1990555107
Opened, year	6-8-04*
Facility acreage	2.5
1D 1 0001 101 DEL 1 0 10 00 1 1 1	

^{*}Permit 2001-136-DE issued on 2-19-02 to develop site; operating permit granted 6-8-04.

Waste Received: 2002, 2003, 2004

	Tons per year	Tons per day (average)
2002	0	0
2003	0	0
2004	120	1
0 1 1	10 04 1 2004	

Open only half of the year during 2004.

Inspections

Facility inspected by Illinois EPA, Marion Regional Office

Contacts

Owner	Operator
Owner	Oper

McVicker Farms Jim McVicker 111 S. McVicker Dr. Energy, IL 62933 ☎ 618-942-3880 McVicker Excavating Inc. Jim McVicker 111 S. McVicker Dr.

Energy, IL 62933

Herrin Solid Waste Transfer Station (Active)

County	Williamson
Municipality	Herrin
Location	Cemetery Road & College Street
Location T	N/A
Hours of operation	MonSat.: 5 a.m 8 p.m.
Waste accepted	Municipal
Tipping fee	N/A
Owner	City of Herrin
Operator	Allied Waste Transportation Inc.

New operator as of 4-22-04

Facility Facts

Identification number	1990400014
Opened, year	2001
Facility acreage	3.4

Waste Received: 2002, 2003, 2004

	Tons per year	Tons per day (average)
2002	0	0
2003	0	0
2004	0	0

Tons per year and average tons per day are unknown.

Inspections

Facility inspected by Illinois EPA, Marion Regional Office

Contacts

Owner	Operator

City of HerrinAllied Waste Transportation Inc.Victor M. Ritter, MayorKen Miller300 N. Park Ave.716 Skyline DriveHerrin, IL 62948Marion, IL 62959☎ 618-942-6166☎ 618-997-9561

**A subsidiary of Allied Waste Industries Inc., 15880 N. Greenway-Hayden Loop, Suite 100, Scottsdale, AZ 85260, 480-627-2700. Regional Office: 13832 S. Kostner Ave., Crestwood, IL 60445, 708-824-3060.

Marion Transfer Station (Active)

Municipality Marion Location 1410 W. Long Street	
Location 1410 W. Long Street	
	_
Location 618-993-8029	
Hours of operation MonSun.: 6:30 a.m 4 p.m.	
Waste accepted Municipal	_
Tipping fee N/A	
Owner City of Marion	_
Operator Continental Waste Industries of Illinois Inc.**	*

Facility Facts

Identification number	1998560011
Opened, year	1987
Facility acreage	2.9

Waste Received: 2002, 2003, 2004

	Tons per year	Tons per day (average)
2002	35,783	115
2003	32,928	115
2004	0	0

Tons per year and average tons per day are unknown.

Inspections

Facility inspected by Illinois EPA, Marion Regional Office

Contacts

Owner	Operator
Owner	Operat

City of Marion

Continental Waste Industries of Illinois Inc.**

Robert L. Butler, Mayor

Gary Pearson

100 Tower Square Plaza

1540 Landfill Road, P.O. Box 750

Marion, IL 62959

DeSoto, IL 62924

618-997-2592

618-867-2356

^{**}A subsidiary of Republic Services Inc., 110 SE 6th St., Suite 2800, Ft. Lauderdale, FL 33301, 954-769-2400.

Mt. Vernon Transfer Station (Active)

County	Jefferson
Municipality	Mt. Vernon
Location	1106 Rackaway
Location 2	618-242-3654
Hours of operation	MonFri.: 6 a.m 10 p.m.; Sat.: 7 a.m 1 p.m.
Waste accepted	Municipal*
Tipping fee	N/A
Owner	Continental Waste Industries of Illinois Inc.**
Operator	Continental Waste Industries of Illinois Inc.**
*Restricted to wastes generated within Mt. Vernon's city limits.	New scale and scale house approved 5-25-05.

Facility Facts

Identification number	0818100011
Opened, year	1985
Facility acreage	7.8

Waste Received: 2002, 2003, 2004

	Tons per year	Tons per day (average)
2002	22,296	75
2003	27,328	95
2004	0	0

Tons per year and average tons per day are unknown.

Inspections

Facility inspected by Illinois EPA, Marion Regional Office

Contacts

Owner	Operator
Continental Waste Industries of Illinois Inc.**	Continental Waste Industries of Illinois Inc.**

Gary Pearson Gary Pearson 1540 Landfill Road, P.O. Box 750 1540 Landfill Road, P.O. Box 750

DeSoto, IL 62924 DeSoto, IL 62924 **2** 618-867-2356 **2** 618-867-2356

^{**}A subsidiary of Republic Services Inc., 110 SE 6th St., Suite 2800, Ft. Lauderdale, FL 33301, 954-769-2400.

	County	Williamson	
	Municipality	Marion	
	Location	N. Skyline Drive	
	Location 2	N/A	
	Hours of operation	MonFri.: 8 a.m 5 p	.m.
	Waste Accepted	Grass, leaves, brush*	
	Owner Operator	McVicker Farms McVicker Excavating	Inc
Maximum ar	nounts accepted 20,000 cu. yds. per year.	We viewer Excavating	nic.
Facility Facts			
	Identification number	1990555107	
	Date/Year Open - Date/Year Closed	9-1-04 -	
	Permit Expires	4-1-07	
	Facility Inspected By	Illinois EPA, Marion R	egional Office
Developmen	t and construction permit 2001-175-DE issued 4	1-4-02. Permit to operate ap	oproved 9-1-04.
Landscape W	Vaste Received (cu. yds): 2002, 2003 & 2004		
	Grass	Leaves	Brush
	cu. yds.	cu. yds.	cu. yds.
2002	0	0	0
2003	0	0	0
2004	0	1,008	1,720
Opened during	g the fall season in 2004.		
Fotal Landsc	ape Waste Received (tons): 2002, 2003 & 200	04	
	2002 tons per year		0
	2003 tons per year		0
	2004 tons per year		460
2004 Amount	s Used/Sold (cubic yards)		
	(Carrier of the Carrier of the Carri	Composted	Chipped/Shredded
	Land Reclamation	0	0
	Daily Landfill Cover	0	0
	Final Landfill Cover	0	0
	Landscaping	0	0
Land Appl	ication at Agronomic Rates	0	0
	Other	0	0
	TOTAL	0	0
Contacta			
Contacts			
		Operator	
Owner McVicker Far		Operator McVicker Excavating In	_

McVicker Farms
James McVicker, Partner
111 S. McVicker Dr.
Energy, IL 62933

618-942-3880

McVicker Excavating Inc. James McVicker, Partner 111 S. McVicker Dr. Energy, IL 62933 ☎ 618-942-3880

New Ear			
	County		
	Municipality		
	Location		
	Location 2		
	Hours of operation	seven days a week	m.; by appointment 8 a.m 6 p.m
	Waste Accepted	· · · · · · · · · · · · · · · · · · ·	
	Owner	Joseph Groskind	
	Operator	Joseph Groskind	
*Maximum an	mounts accepted 15,000 cu. yds. per year.		
Facility Facts			
	Identification number	1998520006	
	Date/Year Open - Date/Year Closed	4-4-90 -	
	Permit Expires	4-1-08*	
	Facility Inspected By	Illinois EPA, Marion Regio	nal Office
*Permit renew	ved on 7-30-03 for five more years.		
Landscape W	Vaste Received (cu. yds): 2002, 2003 & 2004		
	Grass	Leaves	Brush
	cu. yds.	cu. yds.	cu. yds.
2002	300	3,837	1,120
			1,120
2003	265	·	,
2004	265 275 ape Waste Received (tons): 2002, 2003 & 20	5,013 3,257	1,276 1,339
2004	265 275 ape Waste Received (tons): 2002, 2003 & 20 2002 tons per year 2003 tons per year	5,013 3,257 004 . 1,05	1,276 1,339 9
2004	265 275 ape Waste Received (tons): 2002, 2003 & 20 2002 tons per year	5,013 3,257 004 . 1,05	1,276 1,339 9
2004 Total Landsc	265 275 ape Waste Received (tons): 2002, 2003 & 20 2002 tons per year 2003 tons per year	5,013 3,257 004 . 1,05	1,276 1,339 9
2004 Total Landsc	265 275 ape Waste Received (tons): 2002, 2003 & 20 2002 tons per year 2003 tons per year 2004 tons per year	5,013 3,257 004 - 1,05 - 1,55 - 91	1,276 1,339 9 7
2004 Total Landsc	265 275 ape Waste Received (tons): 2002, 2003 & 20 2002 tons per year 2003 tons per year 2004 tons per year	5,013 3,257 004 . 1,05	1,276 1,339 9
2004 Total Landsc	265 275 ape Waste Received (tons): 2002, 2003 & 2002 tons per year 2003 tons per year 2004 tons per year 2004 tons per year Land Reclamation	5,013 3,257 004 1,05 1,55 2 91	1,276 1,339 9 7 6 Chipped/Shredded
2004 Total Landsc	265 275 ape Waste Received (tons): 2002, 2003 & 20 2002 tons per year 2003 tons per year 2004 tons per year 3 Used/Sold (cubic yards) Land Reclamation Daily Landfill Cover	5,013 3,257 004 - 1,05 - 1,55 - 91 - Composted - 0 - 0	1,276 1,339 9 7 6 Chipped/Shredded 0 0
2004 Total Landsc	265 275 ape Waste Received (tons): 2002, 2003 & 20 2002 tons per year 2003 tons per year 2004 tons per year ss Used/Sold (cubic yards) Land Reclamation Daily Landfill Cover Final Landfill Cover	5,013 3,257 004 1,05 1,55 91 Composted 0 0	1,276 1,339 9 7 6 Chipped/Shredded 0
Total Landsc:	265 275 ape Waste Received (tons): 2002, 2003 & 2002 tons per year 2003 tons per year 2004 tons per year 2004 tons per year 2015 Used/Sold (cubic yards) Land Reclamation Daily Landfill Cover Final Landfill Cover Landscaping	5,013 3,257 004 1,05 1,55 910 Composted 0 0 0 0 265	1,276 1,339 9 7 6 Chipped/Shredded 0 0 0
Total Landsc:	265 275 ape Waste Received (tons): 2002, 2003 & 20 2002 tons per year 2003 tons per year 2004 tons per year 2004 tons per year Land Reclamation Daily Landfill Cover Final Landfill Cover Landscaping lication at Agronomic Rates	5,013 3,257 004 1,05 1,55 91 Composted 0 0 0 265 0	1,276 1,339 9 7 6 Chipped/Shredded 0 0 0
Total Landsc:	265 275 ape Waste Received (tons): 2002, 2003 & 20 2002 tons per year 2003 tons per year 2004 tons per year 2004 tons per year Land Reclamation Daily Landfill Cover Final Landfill Cover Landscaping dication at Agronomic Rates Other	5,013 3,257 004 1,05 1,55 910 Composted 0 0 0 265 0 0	1,276 1,339 9 7 6 Chipped/Shredded 0 0 0 0
2004 Amount	265 275 ape Waste Received (tons): 2002, 2003 & 20 2002 tons per year 2003 tons per year 2004 tons per year 2004 tons per year Land Reclamation Daily Landfill Cover Final Landfill Cover Landscaping lication at Agronomic Rates	5,013 3,257 004 1,05 1,55 91 Composted 0 0 0 265 0	1,276 1,339 9 7 6 Chipped/Shredded 0 0 0
2004 Total Landsc: 2004 Amount Land Appl	265 275 ape Waste Received (tons): 2002, 2003 & 20 2002 tons per year 2003 tons per year 2004 tons per year 2004 tons per year Land Reclamation Daily Landfill Cover Final Landfill Cover Landscaping dication at Agronomic Rates Other	5,013 3,257 004 1,05 1,55 910 Composted 0 0 0 265 0 0	1,276 1,339 9 7 6 Chipped/Shredded 0 0 0 0
2004 Total Landsc: 2004 Amount Land Appl Contacts	265 275 ape Waste Received (tons): 2002, 2003 & 20 2002 tons per year 2003 tons per year 2004 tons per year 2004 tons per year Land Reclamation Daily Landfill Cover Final Landfill Cover Landscaping dication at Agronomic Rates Other	5,013 3,257 004 1,05 1,55 910 Composted 0 0 0 265 0 0	1,276 1,339 9 7 6 Chipped/Shredded 0 0 0 0
2004 Total Landsc: 2004 Amount Land Appl Contacts Owner	265 275 ape Waste Received (tons): 2002, 2003 & 20 2002 tons per year 2003 tons per year 2004 tons per year 2004 tons per year Land Reclamation Daily Landfill Cover Final Landfill Cover Landscaping lication at Agronomic Rates Other TOTAL	5,013 3,257 004 1,059 1,559 1,559 000 000 000 000 265 000 000 265	1,276 1,339 9 7 6 Chipped/Shredded 0 0 0 0
2004 Total Landsc: 2004 Amount Land Appl Contacts Owner Joseph Groski	265 275 ape Waste Received (tons): 2002, 2003 & 20 2002 tons per year 2003 tons per year 2004 tons per year 2004 tons per year ss Used/Sold (cubic yards) Land Reclamation Daily Landfill Cover Final Landfill Cover Landscaping dication at Agronomic Rates Other TOTAL	5,013 3,257 004 1,059 1,559 1,559 000 000 000 000 265 000 000 265 Operator Joseph Groskind	1,276 1,339 9 7 6 Chipped/Shredded 0 0 0 0
2004 Total Landsc: 2004 Amount Land Appl Contacts Owner	265 275 ape Waste Received (tons): 2002, 2003 & 20 2002 tons per year 2003 tons per year 2004 tons per year 2004 tons per year ss Used/Sold (cubic yards) Land Reclamation Daily Landfill Cover Final Landfill Cover Landscaping dication at Agronomic Rates Other TOTAL	5,013 3,257 004 1,059 1,559 1,559 000 000 000 000 265 000 000 265	1,276 1,339 9 7 6 Chipped/Shredded 0 0 0 0

Transfer Station Name	Municipality	County	Tons	Tons Per Day ¹	Donk	Domorko	Dogo
Transfer Station Name	Municipality	County	Tons			Remarks	Page
American Disp. Serv. TS	Bloomington	McLean	N/A	N/A	N/A		R4.14
American Wood Recycling TS	Hoffman Estates	Cook	N/A	N/A	N/A		R2.22
Area Disposal Transfer Station	Lincoln	Logan	N/A	N/A	N/A		R5.10
Best Lawns Trans. Stn.	Streamwood	Cook	N/A	N/A	N/A		R2.26
Bethalto Waste Transfer Facility	Bethalto	Madison	N/A	N/A	N/A		R6.1′
Bloomington Bulk Transfer Station	Bloomington	McLean	N/A	N/A	N/A		R4.15
C & L LSW Trans. Stn.	Chicago Heights	Cook	N/A	N/A	N/A		R2.27
Cloverleaf Farms Transfer	Elgin	Cook	N/A	N/A	N/A		R2.32
Disposal Management Systems Inc.	DesPlaines	Cook	N/A	N/A	N/A	Open, 5-5-03	R2.3
DuKane Transfer Facility	West Chicago	DuPage	N/A	N/A	N/A		R2.3
DuPage Yard Waste Trans. Stn.	West Chicago	DuPage	N/A	N/A	N/A		R2.38
E.C. Rizzi & Assoc.	Bolingbrook	Will	N/A	N/A	N/A		R2.39
Evans Recycling Inc.	Quincy	Adams	N/A	N/A	N/A	Open, 3-21-03	R5.1
Granite City Landscape Transfer	Granite City	Madison	N/A	N/A	N/A		R6.13
Great Lakes Disposal Svs. TS	Blue Island	Cook	N/A	N/A	N/A	Used as recycling center	r R2.4′
Greenwood Development	Maywood	Cook	N/A	N/A	N/A	Open, 5-6-03	R2.42
Groot Industries/McCook TS	McCook	Cook	N/A	N/A	N/A		R2.4
Herrin Solid Waste Trans. Stn.	Herrin	Williamson	N/A	N/A	N/A	New operator, 4-22-04	R7.1
Homewood Scavenger Service TS	East Hazel Crest	Cook	N/A	N/A	N/A	•	R2.4
JKS Ventures Inc.	Melrose Park	Cook	N/A	N/A	N/A		R2.5
Kucera Disposal Company	Cicero	Cook	N/A	N/A	N/A		R2.5
Lake Forest Transfer Facility	Lake Forest	Lake	N/A	N/A	N/A	New operator, 8-18-03	R2.5
Land & Lakes/Wheeling LSW	Deerfield	Lake	N/A	N/A	N/A	Open, 5-20-04	R2.5
Land & Lakes/Willow Ranch (LSW) TS	Romeoville	Will	N/A	N/A	N/A	Open, 5-22-03	R2.5
Macon County Composting LSW TS	Decatur	Macon	N/A	N/A	N/A	Open, 12-12-03	R4.1
Marion Transfer Station	Marion	Williamson	N/A	N/A	N/A	opon, 12 12 00	R7.1
Montgomery Landscape Wst. Coll.	Montgomery	Kane	N/A	N/A	N/A		R2.6
Montgomery Trucking	Elizabeth	JoDaviess	N/A	N/A	N/A		R1.1
Mr. K's Garden & Mat'l. Center TS	Park Ridge	Cook	N/A	N/A	N/A		R2.62
Mt. Vernon Transfer Station	Mt. Vernon	Jefferson	N/A	N/A	N/A	Improvements, 5-25-05	R7.1
Oak Forest Public Works	Oak Forest	Cook	N/A	N/A	N/A	Open, 5-2-03	R2.6
	Melrose Park	Cook	N/A	N/A	N/A	Open, 5-2-05	R2.6
Onyx Wst. Svs./Melrose Park Trans. Paris Transfer Station			N/A N/A	N/A N/A	N/A		R4.19
	Paris	Edgar					
Randolph County Trans. Stn.	Sparta	Randolph	N/A	N/A	N/A	AKA Land Q Labor TO	R6.10
River Bend Prairie Recyc. & Trans.	Chicago	Cook	N/A	N/A	N/A	AKA Land & Lakes TS	R2.7
Riverdale Recycling	Riverdale	Cook	N/A	N/A	N/A	Onen 6 20 02	R2.7
Rocks-Ann Trucking Inc.	Waukegan	Lake	N/A	N/A		Open, 6-30-03	R2.7
Rolling Meadows Trans. Stn.	Rolling Meadows	Cook	N/A	N/A	N/A		R2.7
Savanna Solid Waste Trans. Stn.	Savanna	Carroll	N/A	N/A	N/A		R1.1
Shelbyville Disposal Service TS	Shelbyville	Shelby	N/A	N/A	N/A	0 46 46 5	R4.2
Star Disposal LSW Transfer Station	Park Forest	Cook	N/A	N/A	N/A	Open, 12-13-04	R2.7
Star Disposal Service TS	Park Forest	Cook	N/A	N/A	N/A	New Owner, 12-13-04	R2.7
United Disposal of Bradley TS	Bradley	Kankakee	N/A	N/A	N/A		R2.78
Wigand Recycl. & Trans. Facility	Chillicothe	Peoria	N/A	N/A	N/A		R3.1
Willow Ranch Composting Inc.	Romeoville	Will	N/A	N/A	N/A	Open, 5-23-03	R2.8
Woodland RDF LSW Trans.	South Elgin	Kane	N/A	N/A	N/A		R2.9
Totals			7,639,743	28,408			
ased upon 261 operating days per year							
ased upon 201 operating days per year a point and a point with a point and a point a point a point and a point a p							

Solid Waste Landfills

Appendices A, B, C & D



Waste placed in a cell at Prairie View Recycling and Disposal Facility, Joliet, is covered by a layer of soil at the end of each operating day. This landfill is located at the former Joliet Arsenal. An 8.06 acre area opened in January 2004; and another 5.76 acre area opened the following March.

Solid Waste Landfill Owners and Operators Alphabetic by Facility

Landfill Name	Municipality	Owner	Operator	Status	Page
ADS/McLean County Landfill #2	Bloomington	American Disposal Services of Illinois ¹	American Disposal Services of Illinois	Α	R4.5
Atkinson Landfill	Atkinson	Atkinson Landfill Co.	Atkinson Landfill Co.	UD	R3.5
Bond County Landfill Inc.	Greenville	Bond County Landfill Inc. 1	Bond County Landfill Inc. 1	Α	R6.5
Brickyard Disp. and Recyc. Inc.	Danville	Brickyard Disposal and Recycling Inc. 1	Brickyard Disposal and Recycling Inc.	¹ A	R4.6
CID RDF	Calumet City	Waste Management of Illinois Inc. ²	Waste Management of Illinois Inc. ²	Α	R2.9
Clinton Landfill #2	Clinton	Clinton Landfill Inc. ³	Clinton Landfill Inc. ³	Α	R4.7
Community Landfill	Morris	City of Morris	Community Landfill Co.	IA	R2.10
Congress Development Company	Hillside	Congress Development Co.	John Sexton Sand & Gravel Corp.	Α	R2.11
Cottonwood Hills RDF	Marissa	Waste Management of Illinois Inc. ²	Waste Management of Illinois Inc. ²	Α	R6.6
Countryside Landfill Inc.	Grayslake	Countryside Landfill Inc. ²	Countryside Landfill Inc. ²	Α	R2.12
DeKalb County Landfill	DeKalb	Waste Management of Illinois Inc. ²	Waste Management of Illinois Inc. ²	Α	R1.5
Envirofil of Illinois Inc.	Macomb	Waste Management of Illinois Inc. ²	Waste Management of Illinois Inc. ²	Α	R3.6
Environtech Inc.	Morris	Environtech Inc. ¹	Environtech Inc. 1	A	R2.13
Envotech-Illinois LLC	Litchfield	Envotech-Illinois LLC 1	Envotech-Illinois LLC ¹	A	R5.5
ERC Coles County Landfill	Charleston	Environmental Reclamation Co. ¹	Environmental Reclamation Co. ¹	A	R4.8
Five Oaks Recyc. and Disp. Facility	Taylorville	Waste Management of Illinois Inc. ²	Waste Management of Illinois Inc. ²	A	R5.6
Freeport Municipal Landfill #4	Freeport	City of Freeport	City of Freeport	C	R1.6
Illinois Landfill	Hoopeston	Illinois Landfill Inc.	Illinois Landfill Inc. 1	A	R4.9
Indian Creek Landfill No. 2 b	Hopedale	Tazewell County Landfill Inc. 3	Tazewell County Landfill Inc. 3	A	R4.9 R3.7
Kankakee Recyc. and Disp. Facility	Chebanse	Waste Management of Illinois Inc. ²	Waste Management of Illinois Inc. ²	A	R3.7 R2.14
, , ,					
Knox County Landfill #3	Oneida	Knox County Landfill Committee LandComp Corp. ¹	Knox County Landfill #3 LandComp Corp. 1	A	R3.8 R1.7
LandComp Landfill	Ottawa			A	
Landfill 33 Ltd.	Effingham	Wendt Family Trust, Landfill 33 Ltd.	Landfill 33 Ltd.	A	R4.10
Laraway Recyc. and Disp. Facility	Elwood	Waste Management of Illinois Inc. 2	Waste Management of Illinois Inc. 2	A	R2.15
Lawrence County Regional LF	Sumner	Waste Management of Illinois Inc. ²	Waste Management of Illinois Inc. ²	A	R7.5
Lee County Landfill Inc.	Dixon	Lee County Landfill Inc. 1	Lee County Landfill Inc. 1	A	R1.8
Livingston Landfill	Pontiac	American Disposal Services of Illinois 1	American Disposal Services of Illinois	A	R4.11
Marion Ridge Landfill	Marion	Kibler Development Corp.	Marion Ridge Landfill	UD	R7.6
Milam Recyc. and Disp. Facility	East St. Louis	Waste Management of Illinois Inc. ²	Waste Management of Illinois Inc. ²	A	R6.7
Onyx Orchard Hills Landfill	Davis Junction	4	Onyx Orchard Hills Landfill Inc. 4	A	R1.9
Onyx Valley View Landfill Inc.	Decatur	Onyx Valley View Landfill Inc. 4	Onyx Valley View Landfill Inc. 4	Α	R4.12
Onyx Zion Landfill	Zion	Onyx Zion Landfill Inc. 4	Onyx Zion Landfill Inc. 4	Α	R2.16
Peoria City/County Landfill #2	Brimfield	Joint City and County of Peoria	Waste Management of Illinois Inc.	Α	R3.9
Peoria Disposal Co. Inc.	Peoria	Peoria Disposal Co.	Peoria Disposal Co.	Α	R3.10
Perry Ridge Landfill ^c	DuQuoin	GERE Properties Inc.	Perry Ridge Landfill Inc.	N	R7.7
Pike County Landfill	Baylis	Pike County Landfill Inc. 3	Pike County Landfill Inc. 3	Α	R5.7
Prairie Hill Recyc. and Disp. Facility	Morrison	Whiteside County	Waste Management of Illinois Inc. 2	Α	R1.10
Prairie View RDF ^d	Wilmington	Will County Land Use Department	Waste Management of Illinois Inc. 2	N	R2.17
Quad Cities Landfill, Phase IV	Milan	Millennium Waste Inc.	Millennium Waste Inc.	Α	R3.11
RCS Inc. Landfill	Jerseyville	RCS Inc. Landfill ¹	RCS Inc. Landfill ¹	Α	R5.8
River Bend Prairie Landfill	Dolton	Land & Lakes Co.	Land & Lakes Co.	Α	R2.18
Rochelle Municipal Landfill No. 2	Rochelle	City of Rochelle	Rochelle Waste Disposal LLC	Α	R1.11
Roxana Landfill Inc.	Roxana	Roxana Landfill Authority Inc.	Roxana Landfill Authority Inc.	Α	R6.8
Salem Municipal Landfill #2	Salem	City of Salem, Mayor's Office	City of Salem, Public Works Office	Α	R6.9
Saline County Landfill ^e	Harrisburg	Saline County Landfill IL Inc. 1	Saline County Landfill IL Inc.	Α	R7.8
Sangamon Valley Landfill	Springfield	Sangamon Valley Landfill Inc. 1	Sangamon Valley Landfill Inc.	Α	R5.9
Settler's Hill Recyc. and Disp. Facility	Batavia	Kane Co. Dept. of Environmental Mgt.	Waste Management of Illinois Inc. 2	Α	R2.19
South Chain of Rocks RDF-Phase II	Granite City	Waste Management of Illinois Inc. 2	Waste Management of Illinois Inc. 2	С	R6.10
Southern Illinois Regional Landfill	DeSoto	Southern Illinois Regional Landfill Inc. 5	Southern Illinois Regional Landfill Inc.	Α	R7.9

Landfill Name	Municipality	Owner	Operator	Status	Page
Spoon Ridge Landfill	Fairview	BFI Wst. Stms. of North America Inc. 1	BFI Wst. Stms. of North America Inc. 1	Α	R3.12
Streator Area Landfill #3 ⁹	Streator	Streator Area Landfill Inc. 1	Streator Area Landfill Inc. 1	Α	R4.13
Tazewell Recyc. and Disp. Facility	East Peoria	Waste Management of Illinois Inc. 2	Waste Management of Illinois Inc. 2	Α	R3.13
Upper Rock Island County Landfill	East Moline	Upper Rock Island County Landfill Inc.	Upper Rock Island County Landfill Inc.	¹ A	R3.14
Wayne County Regional Landfill	Fairfield	Wayne County Regional Landfill ¹	Wayne County Regional Landfill ¹	Α	R7.10
West End Disposal Facility ^h	Thompsonville	Landfill L.L.C.	Landfill L.L.C.	Α	R7.11
Winnebago Reclamation Service	Rockford	Winnebago Reclamation Service Inc.	Winnebago Reclamation Service Inc.	Α	R1.12
Woodland Recyc. & Disp. Facility	South Elgin	Waste Management of Illinois Inc. 2	Waste Management of Illinois Inc. 2	С	R2.20
Owner/Operator Footnotes: A subsidiary of Allied Waste Industr A subsidiary of Waste Management A separately incorporated affiliate of An affiliate of Onyx North America a	Inc. Midwest f Peoria Disposal and a subsidiary of				
Site Information Footnotes: Ceased accepting waste, 4-5-03 Re-open, 6-30-04					
^c Permit to develop, 9-28-01, operate, 12-12-03, started accepting waste, 3-8-04 New, 1-19-04					
Became inactive when it temporarily closed on 2-11-04					
Ceased accepting waste, 7-23-04; of	certified closed, 6	5-22-05			
Active during 2004, Inactive, 4-05					
h Permit to develop, 5-16-01; permit to operate, 10-25-02; Phase 2 open, 2-18-04					
· cimit to do totop, c · c c i, point		, , , , , , , , , , , , , , , , , , , ,			

IA = Inactive

N = New

UD = Under Development

C = Closed

Status:

A = Active

Solid Waste Landfill Owners and Operators Alphabetic by County

County	Facility		
Municipality	Identification No.	Owner	Operator
Bond	Bond County Landfill	Bond County Landfill Inc.	Bond County Landfill Inc.
Greenville	Inc.	825 Willard St., R.R. 3	825 Willard St., R.R. 3
	0050055055 (New owner/operator, 2-	Greenville, IL 62246 Contact: Tim Johnson	Greenville, IL 62246 Contact: Tim Johnson
	11-04)	618-664-2587	618-664-2587
Christian Taylorville	Five Oaks Recycling and Disposal Facility 0218160006	Waste Management of Illinois Inc. 890 East 1500 North Road Taylorville, IL 62568	Waste Management of Illinois Inc. 890 East 1500 North Road Taylorville, IL 62568
	0218100000	Contact: Mark Baccadutre 217-824-3942 Ext. 115	Contact: Mark Baccadutre 217-824-3942 Ext. 115
Coles	ERC Coles County	Environmental Reclamation Co.	Environmental Reclamation Co.
Charleston	Landfill	6351 W. State St., P.O. Box 137	6351 W. State St., P.O. Box 137
	0298050007 (Expansions approved 5	Charleston, IL 61920	Charleston, IL 61920
	(Expansions approved, 5- 13-02 & 9-10-02)	Contact: Rich Galloway 217-345-7404	Contact: Rich Galloway 217-345-7404
	•	2.7 0.0	2 0.0
Cook	CID Recycling and	Waste Management of Illinois Inc.	Waste Management of Illinois Inc.
Calumet City	Disposal Facility 0310390001	138th and Interstate 94, P.O. Box 1309 Calumet City, IL 60409-1309	138th and Interstate 94, P.O. Box 1309 Calumet City, IL 60409-1309
	(Nearing closure)	Contact: Scott Combis	Contact: Scott Combis
	,	773-646-3099 Ext. 109	773-646-3099 Ext. 109
Cook	Congress Development	Congress Development Co.	John Sexton Sand & Gravel Corp.
Hillside	Company	4415 W. Harrison Street, Suite 535	4415 W. Harrison Street, Suite 535
	0318170002	Hillside, IL 60162-1900	Hillside, IL 60162-1900
		Contact: James Butler	Contact: James Butler
		708-547-3703	708-547-3703
Cook	River Bend Prairie	Land & Lakes Co.	Land & Lakes Co.
Dolton	Landfill 0310690003	123 N. Northwest Highway, P.O. Box 778	123 N. Northwest Highway, P.O. Box 778
	(Renewed permit, 8-9-04)	Park Ridge, IL 60068-0778 Contact: James J. Cowhey, Jr.	Park Ridge, IL 60068-0778 Contact: James J. Cowhey, Jr.
	(,,	847-825-5000	847-825-5000
DeKalb DeKalb	DeKalb County Landfill 0378020001	Waste Management of Illinois Inc. 18370 Somonauk Road	Waste Management of Illinois Inc. 18370 Somonauk Road
	(County wastes only)	DeKalb, IL 60115-8738	DeKalb, IL 60115-8738
		Contact: Mike Wiersema 815-758-6906	Contact: Mike Wiersema 815-758-6906
		015-750-0900	815-756-6906
DeWitt	Clinton Landfill #2	Clinton Landfill Inc.	Clinton Landfill Inc.
Clinton	0398080007 (New cell, 3-25-04)	4700 N. Sterling Ave., P.O. Box 9071 Peoria, IL 61612-9071	4700 W. Sterling Ave., P.O. Box 9071 Peoria, IL 61612-9071
	(INEW Cell, 3-23-04)	Contact: Ronald L. Edwards	Contact: Ronald L. Edwards
		309-676-4893 Ext. 204	309-676-4893 Ext. 204
Effingham	Landfill 33 Ltd.	Wendt Family Trust, Landfill 33 Ltd., R.	Landfill 33 Ltd.
Effingham	0498100007	Deibel	1713 S. Willow St., P.O. Box 703
	(Expansion approved, 6-	1713 S. Willow St., P.O. Box 703 Effingham, IL 62401	Effingham, IL 62401 Contact: Brian Hayes
	28-02)	Contact: Brian Hayes	217-342-3747
		217-342-3747	
Fulton	Spoon Ridge Landfill	BFI Waste Systems of North America Inc.	BFI Waste Systems of North America Inc.
Fairview	0578080002	Route 1, Highway 97 North	Route 1, Highway 97 North
		Fairview, IL 61432	Fairview, IL 61432
		Contact: John McDonnell 309-778-2787 or 708-824-3060	Contact: John McDonnell 309-778-2787 or 708-824-3060
		333 . 10 2101 31 100 024 0000	
Grundy	Community Landfill	City of Morris	Community Landfill Co.
Morris	(Inactive) 0630600001	320 Wauponsee St. Morris, IL 60450	13901 S. Ashland Ave. Riverdale, IL 60827
	(Inactive, 2003-2004)	Contact: Mayor Richard Kopczick	Contact: Robert J. Pruim
	,	815-942-0103	708-489-1900

County Municipality	Facility Identification No.	Owner	Operator
Grundy Morris	Environtech Inc. 0638140002 (New cell, 12-28-04)	Environtech Inc. 14832 S. Kostner Ave. Crestwood, IL 60445 Contact: John McDonnell 708-824-3060	Environtech Inc. 1800 N. Ashley Road Morris, IL 60450 Contact: Mark Dykema 815-942-1800
Henry Atkinson	Atkinson Landfill (Under Development) 0730200003 (Under development, 1-16- 04)	Atkinson Landfill Co. 221 N. Washtenaw Ave. Chicago, IL 60612 Contact: Branko Vardijan 773-761-7706	Atkinson Landfill Co. 221 N. Washtenaw Ave. Chicago, IL 60612 Contact: Branko Vardijan 773-761-7706
Jackson DeSoto	Southern Illinois Regional Landfill 0770200002 (Expansion approved, 7-2- 04)	Southern Illinois Regional Landfill Inc. 1540 Landfill Road DeSoto, IL 62924 Contact: Gary Pearson 618-867-2356	Southern Illinois Regional Landfill Inc. 1540 Landfill Road DeSoto, IL 62924 Contact: Gary Pearson 618-867-2356
Jersey Jerseyville	RCS Inc. Landfill 0830250012 (New cells, 1-24-05)	RCS Inc. Landfill 23407 Crystal Lake Road Jerseyville, IL 62052 Contact: Jay Ross 618-498-2024	RCS Inc. Landfill 23407 Crystal Lake Road Jerseyville, IL 62052 Contact: Jay Ross 618-498-2024
Kane Batavia	Settler's Hill Recycling and Disposal Facility 0890100009 (New cell, 10-4-04)	Kane County Dept. of Environmental Management 719 S. Batavia Ave. Geneva, IL 60134 Contact: Tim Harbaugh 630-208-5173	Waste Management of Illinois Inc. 1031 E. Fabyan Parkway Batavia, IL 60510 Contact: Ian Johnson 630-232-7664
Kane South Elgin	Woodland Recycling and Disposal Facility (Closed) 0894830005 (Closed, 10-5-02 & certified closed, 8-6-03)	Waste Management of Illinois Inc. N 96 W 13600 County Line Rd. Germantown, WI 53022 Contact: Michael Peterson 262-253-8626 Ext. 115	Waste Management of Illinois Inc. N 96 W 13600 County Line Rd. Germantown, WI 53022 Contact: Michael Peterson 262-253-8626 Ext. 115
Kankakee Chebanse	Kankakee Recycling and Disposal Facility 0910550006 (Nearing closure; closed in Nov. 2005)	Waste Management of Illinois Inc. 6259 S. Routes 45 & 52 Chebanse, IL 60922 Contact: Mark Batherson 815-423-5120	Waste Management of Illinois Inc. 6259 S. Routes 45 & 52 Chebanse, IL 60922 Contact: Mark Batherson 815-423-5120
Knox Oneida	Knox County Landfill #3 0958160003 (New cell, 7-2-04)	Knox County Landfill Committee Knox County Courthouse Galesburg, IL 61401 Contact: Larry Larson 309-341-0901	Knox County Landfill #3 P.O. Box 407 Wataga, IL 61448 Contact: Greg Ingle 309-375-6795
Lake Grayslake	Countryside Landfill Inc. 0970250003 (New cells, 7-04 & 12-04)	Countryside Landfill Inc. 31725 N. Route 83 Grayslake, IL 60030 Contact: Chris Rubak 847-223-2722	Countryside Landfill Inc. 31725 N. Route 83 Grayslake, IL 60030 Contact: Chris Rubak 847-223-2722
Lake Zion	Onyx Zion Landfill 0978020002 (New cell, 12-6-04)	Onyx Zion Landfill Inc. 701 N. Green Bay Road Zion, IL 60099 Contact: James A. Lewis 847-599-5900	Onyx Zion Landfill Inc. 701 N. Green Bay Road Zion, IL 60099 Contact: James A. Lewis 847-599-5900
LaSalle Ottawa	LandComp Landfill 0990808103	LandComp Corp. 13832 S. Kostner Ave. Crestwood, IL 60445 Contact: Khalid Umer 708-824-3060	LandComp Corp. P.O. Box 520 Ottawa, IL 61350 Contact: Mark Dykema 815-434-1808

County Municipality	Facility Identification No.	Owner	Operator
Lawrence Sumner	Lawrence County Regional Landfill 1010100002	Waste Management of Illinois Inc. 601 Madison Road East St. Louis, IL 62201	Waste Management of Illinois Inc. 601 Madison Road East St. Louis, IL 62201
	(New owner & operator, 2002; new cell, 11-26-02)	Contact: Ernest H. Dennison 618-271-6788 Ext. 122	Contact: Ernest H. Dennison 618-271-6788 Ext. 122
Lee Dixon	Lee County Landfill Inc. 1030205110 (New cells, 9-21-04 & 10-	Lee County Landfill Inc. 13832 S. Kostner Ave. Crestwood, IL 60445	Lee County Landfill Inc. 1214 S. Bataan Road Dixon, IL 61021
	28-04)	Contact: Khalid Umer 708-824-3060	Contact: David Geier 815-288-4607
Livingston Pontiac	Livingston Landfill 1058210002 (Expansions approved, 10-	American Disposal Services of Illinois Inc. 13832 S. Kostner Ave.	American Disposal Services of Illinois Inc. 14206 East 2100 North Road, P.O. Box 646
	8-04)	Crestwood, IL 60445 Contact: Khalid Umer 708-824-3060	Pontiac, IL 61764 Contact: Paul Beezhold 815-844-3054
Livingston Streator	Streator Area Landfill #3 (Active, now inactive) 1054900003	Streator Area Landfill Inc. 13832 S. Kostner Ave. Crestwood, IL 60445	Streator Area Landfill Inc. 2111 Coalville Road, P.O. Box 755 Streator, IL 61364
	(Expansion approved, 6-4-03; yet inactive, 4-05)	Contact: Khalid Umer 708-824-3060	Contact: Jim Allen 815-672-0097
Macon Decatur	Onyx Valley View Landfill Inc. 1158040008	Onyx Valley View Landfill Inc. 1363 Bear Road Decatur. IL 62522	Onyx Valley View Landfill Inc. 1363 Bear Road Decatur, IL 62522
	1130040000	Contact: Chris Peters 217-963-2976	Contact: Chris Peters 217-963-2976
Madison Roxana	Roxana Landfill Inc. 1190900002 (Expansions, 6-6-05)	Roxana Landfill Authority Inc. 4600 Cahokia Creek Road, P. O. Box 97 Roxana, IL 62084-0097 Contact: Jay Ross 618-656-6912	Roxana Landfill Authority Inc. 4600 Cahokia Creek Road, P.O. Box 97 Roxana, IL 62084-0097 Contact: Jay Ross 618-656-6912
Madison Granite City	South Chain of Rocks RDF-Phase II (Active, now closed) 1198010002 (Closed, 7-23-04, certified closed, 6-22-05)	Waste Management of Illinois Inc. 601 Madison Road East St. Louis, IL 62201 Contact: Ernest H. Dennison 618-271-6788 Ext. 122	Waste Management of Illinois Inc. 601 Madison Road East St. Louis, IL 62201 Contact: Ernest H. Dennison 618-271-6788 Ext. 122
Marion Salem	Salem Municipal Landfill #2 1218130007 (New cells, 9-24-03 & 10-4-04)	City of Salem, Mayor's Office 101 S. Broadway Salem, IL 62881-1699 Contact: James W. Snider 618-548-2222	City of Salem, Public Works Office 101 S. Broadway Salem, IL 62881-1699 Contact: John Pruden 618-548-2222 Ext. 232
McDonough Macomb	Envirofil of Illinois Inc. 1098100003 (Expansion approved, 4- 20-04)	Waste Management of Illinois Inc. 13998 E. 1400th St., P.O. Box 375 Macomb, IL 61455 Contact: Steven R. Harenberg 309-694-0295	Waste Management of Illinois Inc. 13998 E. 1400th St., P.O. Box 375 Macomb, IL 61455 Contact: Steven R. Harenberg 309-694-0295
McLean Bloomington	ADS/McLean County Landfill #2 1130200042 (Nearing closure; still open as of Dec. 2005)	American Disposal Services of Illinois Inc. 2112 W. Washington Bloomington, IL 61704 Contact: Randy Salmich 309-827-8631	American Disposal Services of Illinois Inc. 2112 W. Washington Bloomington, IL 61704 Contact: Daniel Winters 309-827-8631
Montgomery Litchfield	Envotech-Illinois LLC 1358150007 (New cells open, 5-22-02 & 12-22-03)	Envotech-Illinois LLC 2782 Landfill Trail, P.O. Box 97 Litchfield, IL 62056 Contact: Tim Johnson 217-324-2811	Envotech-Illinois LLC 2782 Landfill Trail, P.O. Box 97 Litchfield, IL 62056 Contact: Tim Johnson 618-781-0199

_			
County Municipality	Facility Identification No.	Owner	Operator
Ogle Davis Junction	Onyx Orchard Hills Landfill 1410175005 (Expansion approved, 7- 26-04)	Onyx Orchard Hills Landfill Inc. 8290 Highway 251 South Davis Junction, IL 61020 Contact: Chris Peters 815-874-9000	Onyx Orchard Hills Landfill Inc. 8290 Highway 251 South Davis Junction, IL 61020 Contact: Chris Peters 815-874-9000
Ogle Rochelle	Rochelle Municipal Landfill No. 2 1418030020 (Permit renewed, 2-03)	City of Rochelle 420 N. 6th St. (6th St. & 5th Ave.) Rochelle, IL 61068 Contact: Joe Salitros 815-561-2000	Rochelle Waste Disposal LLC 5450 Wansford Way, Ste. 201B Rockford, IL 61109 Contact: Clyde Gelderloos 815-562-6718
Peoria Brimfield	Peoria City/County Landfill #2 1438165003	Joint City and County of Peoria, Solid Waste Disposal Board 419 Fulton St., Room 307 Peoria, IL 61602 Contact: Stephen Van Winkle 309-494-8800	Waste Management of Illinois Inc. 11501 W. Cottonwood Road Brimfield, IL 61517 Contact: Steven R. Harenberg 309-565-4281
Peoria Peoria	Peoria Disposal Co. Inc. 1438120003 (55% out-of-state waste)	Peoria Disposal Co. 4700 N. Sterling Ave., P.O. Box 9071 Peoria, IL 61614 Contact: Ronald L. Edwards 309-676-4893 Ext. 204	Peoria Disposal Co. 4700 W. Sterling Ave., P.O. Box 9071 Peoria, IL 61612-9071 Contact: Ronald L. Edwards 309-676-4893 Ext. 204
Perry DuQuoin	Perry Ridge Landfill (New) 1450105039 (Open, 3-8-04)	GERE Properties Inc. 290 S. Main Place Carol Stream, IL 60188 Contact: Jane G. Witheridge 630-933-9200	Perry Ridge Landfill Inc. 290 S. Main Place Carol Stream, IL 60188 Contact: Jane G. Witheridge 630-933-9200
Pike Baylis	Pike County Landfill 1498160001 (New cells, 1-16-04)	Pike County Landfill Inc. 4700 W. Sterling Ave., P.O. Box 9071 Peoria, IL 61612-9071 Contact: Ronald L. Edwards 309-676-4893 Ext. 204	Pike County Landfill Inc. 4700 W. Sterling Ave., P.O. Box 9071 Peoria, IL 61612-9071 Contact: Ronald L. Edwards 309-676-4893 Ext. 204
Rock Island Milan	Quad Cities Landfill, Phase IV 1610400018 (66% out-of-state waste)	Millennium Waste Inc. 13606 Knoxville Road Milan, IL 61264 Contact: Dominic J. Remmes 309-787-2303	Millennium Waste Inc. 13606 Knoxville Road Milan, IL 61264 Contact: Dominic J. Remmes 309-787-2303
Rock Island East Moline	Upper Rock Island County Landfill 1618100014 (New cell, 2-9-04)	Upper Rock Island County Landfill Inc. 17201 20th Avenue North, P.O. Box 159 East Moline, IL 61244 Contact: David Geier 309-496-2396	Upper Rock Island County Landfill Inc. 17201 20th Avenue North, P.O. Box 159 East Moline, IL 61244 Contact: David Geier 309-496-2396
Saline Harrisburg	Saline County Landfill (Active, now inactive) 1658080001 (Lateral expansion approved, 8-19-04)	Saline County Landfill IL Inc. 716 Skyline Dr. Marion, IL 62959 Contact: Kenneth Wuehler 618-842-4294	Saline County Landfill IL Inc. 716 Skyline Dr. Marion, IL 62959 Contact: Kenneth Wuehler 618-842-4294
Saline Thompsonville	West End Disposal Facility 1650155005 (Open, 10-25-02)	Landfill LLC 622 N. Granger, P.O. Box 657 Harrisburg, IL 62946 Contact: Rick Lane 618-252-0551	Landfill LLC 622 N. Granger, P.O. Box 657 Harrisburg, IL 62946 Contact: Rick Lane 618-252-0551
Sangamon Springfield	Sangamon Valley Landfill 1678220037 (Re-opened, 7-7-03)	Sangamon Valley Landfill Inc. 1730 S. Dirksen Parkway Springfield, IL 62703 Contact: Terry Bent 217-522-7797	Sangamon Valley Landfill Inc. 2565 Sandhill Road Springfield, IL 62707 Contact: David Farley 217-528-9256

County	Facility		
Municipality	Identification No.	Owner	Operator
St. Clair Marissa	Cottonwood Hills RDF 1630755017 (78% out-of-state waste)	Waste Management of Illinois Inc. 601 Madison Road East St. Louis, IL 62201 Contact: Ernest H. Dennison 618-271-6788 Ext. 122	Waste Management of Illinois Inc. 601 Madison Road East St. Louis, IL 62201 Contact: Ernest H. Dennison 618-271-6788 Ext. 122
St. Clair East St. Louis	Milam Recycling and Disposal Facility 1630450001 (Expansions approved, 2- 25-03, 10-16-03 & 1-26- 04)	Waste Management of Illinois Inc. 601 Madison Road East St. Louis, IL 62201 Contact: Ernest H. Dennison 618-271-6788 Ext. 122	Waste Management of Illinois Inc. 601 Madison Road East St. Louis, IL 62201 Contact: Ernest H. Dennison 618-271-6788 Ext. 122
Stephenson Freeport	Freeport Municipal Landfill #4 (Closed) 1770200015 (Ceased accepting waste, 4-5-03)	City of Freeport 230 W. Stephenson St. Freeport, IL 61032 Contact: Shelly R. Griswold 815-235-8221	City of Freeport 230 W. Stephenson St. Freeport, IL 61032 Contact: Shelly R. Griswold 815-235-8221
Tazewell Hopedale	Indian Creek Landfill No. 2 1790305011 (Re-opened, 6-30-04)	Tazewell County Landfill Inc. 4700 W. Sterling Ave., P.O. Box 9071 Peoria, IL 61612-9071 Contact: Ronald L. Edwards 309-676-4893 Ext. 204	Tazewell County Landfill Inc. 4700 W. Sterling Ave., P.O. Box 9071 Peoria, IL 61612-9071 Contact: Ronald L. Edwards 309-676-4893 Ext. 204
Tazewell East Peoria	Tazewell Recycling and Disposal Facility 1798060004 (Nearing closure; still open as of Dec. 2005)	Waste Management of Illinois Inc. 3550 E. Washington St. East Peoria, IL 61611 Contact: Steven R. Harenberg 309-694-0295	Waste Management of Illinois Inc. 3550 E. Washington St. East Peoria, IL 61611 Contact: Steven R. Harenberg 309-694-0295
Vermilion Danville	Brickyard Disposal and Recycling Inc. 1838040029 (New cell, 2003)	Brickyard Disposal and Recycling Inc. 1730 Dirksen Parkway Springfield, IL 62707 Contact: Randy Salmich 217-522-7797	Brickyard Disposal and Recycling Inc. 601 E. Brickyard Road, P.O. Box 985 Danville, IL 61834-0985 Contact: Ken Samet 217-443-3128
Vermilion Hoopeston	Illinois Landfill 1830450009 (Permit renewed, 2-28-03)	Illinois Landfill Inc. P.O. Box 985 Danville, IL 61834-0985 Contact: Ken Samet 217-283-6242	Illinois Landfill Inc. P.O. Box 985 Danville, IL 61834-0985 Contact: Ken Samet 217-283-6242
Wayne Fairfield	Wayne County Regional Landfill 1918040003 (New cell, 12-12-02)	Wayne County Regional Landfill State Route 15 West, RR #1, Box 214 Fairfield, IL 62837 Contact: Kenneth Wuehler 618-842-4294	Wayne County Regional Landfill State Route 15 West, RR #1, Box 214 Fairfield, IL 62837 Contact: Kenneth Wuehler 618-842-4294
Whiteside Morrison	Prairie Hill Recycling and Disposal Facility 1950350014	Whiteside County Whiteside County Courthouse, 200 E. Knox St. Morrison, IL 61270 Contact: Peter Petrowsky 815-772-7651	Waste Management of Illinois Inc. 18762 Lincoln Road Morrison, IL 61270 Contact: Ian Johnson 630-232-7664
Will Elwood	Laraway Recycling and Disposal Facility 1970450002 (Permit renewed, 9-03)	Waste Management of Illinois Inc. 21101 W. Laraway Road Elwood, IL 60421 Contact: Scott Combis 815-423-5120	Waste Management of Illinois Inc. 21101 W. Laraway Road Elwood, IL 60421 Contact: Scott Combis 815-423-5120
Will Wilmington	Prairie View Recycling and Disposal Facility (New) 1971105050 (Open, 1-19-04)	Will County Land Use Department, Waste Services Div. 58 E. Clinton St., Suite 500 Joliet, IL 60432 Contact: Dean Olson 815-774-7891	Waste Management of Illinois Inc. 29755 S. Prairie View Dr. Wilmington, IL 60481 Contact: Ian Johnson 630-232-7664

County Municipality	Facility Identification No.	Owner	Operator
Williamson Marion	Marion Ridge Landfill (Under Development) 1990555136 (Construction pending FAA approval)	Kibler Development Corp. 290 S. Main Place Carol Stream, IL 60188 Contact: Patrick Mazza 630-653-3700	Marion Ridge Landfill 290 S. Main Place Carol Stream, IL 60188 Contact: Patrick Mazza 630-653-3700
Winnebago Rockford	Winnebago Reclamation Service Inc. 2018080001 (Expansion approved, 4- 27-04)	Winnebago Reclamation Service Inc. 8403 Lindenwood Road Rockford, IL 61109 Contact: John Lichty 815-874-4806	Winnebago Reclamation Service Inc. 8403 Lindenwood Road Rockford, IL 61109 Contact: John Lichty 815-874-4806

Appendix C

Solid Waste Landfills Ranked by Waste Received

2004

Landfill Name	Municipality	County	Gate Cu. Yds.	Calculated Tons	Rank	Remarks	Page
Livingston Landfill	Pontiac	Livingston	7,547,607	2,287,154	1	Expansions approved, 10-8-04	R4.11
Onyx Orchard Hills Landfill	Davis Junction	Ogle	4,721,672	1,430,810	2	Expansion approved, 7-26-04	R1.9
Lee County Landfill Inc.	Dixon	Lee	4,025,263	1,219,777	3	New cells, 9-21-04/10-28-04	R1.8
Milam Recyc. and Disp. Facility	East St. Louis	St. Clair	3,810,272	1,154,628	4	Expansions 2003 & 2004	R6.7
Roxana Landfill Inc.	Roxana	Madison		1,037,524	5	Expansion, 6-6-05	R6.8
Onyx Zion Landfill	Zion	Lake	2,593,587	785,935	6	New cell, 12-6-04	R2.16
Settler's Hill Recyc. and Disp. Facility	Batavia	Kane	2,461,334		7	New cell, 10-4-04	R2.19
Prairie View Recyc. and Disp. Facility	Wilmington	Will	1,885,665	•	8	Open, 1-19-04	R2.17
Countryside Landfill Inc.	Grayslake	Lake	1,881,489	570,148	9	New cells, 7-04 & 12-04	R2.12
Cottonwood Hills RDF	Marissa	St. Clair	1,429,435	433,162	10	78% out-of-state waste	R6.6
Southern Illinois Regional Landfill	DeSoto	Jackson	1,311,738	397,496	11	Expansion approved, 7-2-04	R7.9
Quad Cities Landfill, Phase IV	Milan	Rock Island	1,254,030	380,009	12	66% out-of-state waste	R3.11
Environtech Inc.	Morris	Grundy	1,147,644		13	New cell, 12-28-04	R2.13
Prairie Hill Recyc. and Disp. Facility	Morrison	Whiteside	1,100,359	333,442	14	N	R1.10
Upper Rock Island County Landfill	East Moline	Rock Island	1,080,568	327,445	15	New cell, 2-9-04	R3.14
Brickyard Disp. and Recyc. Inc.	Danville	Vermilion	1,057,408	320,427	16	New cell, 2003	R4.6
Winnebago Reclamation Service	Rockford	Winnebago	1,022,198	309,757	17	Expansion approved, 4-27-04	R1.12
Clinton Landfill #2	Clinton	DeWitt	937,526	284,099	18	New cell, 3-25-04	R4.7
Five Oaks Recyc. and Disp. Facility	Taylorville	Christian	814,114	246,701	19		R5.6
LandComp Landfill	Ottawa	LaSalle	780,344		20		R1.7 R4.12
Onyx Valley View Landfill Inc. River Bend Prairie Landfill	Decatur Dolton	Macon Cook	740,857 716,530	224,502 217,130	21 22	Renewed permit, 8-9-04	R4.12 R2.18
Streator Area Landfill #3	Streator	Livingston	554,032		23	Expansion approved, 6-4-03	R4.13
Peoria City/County Landfill #2	Brimfield	Peoria	513,433		23 24	Expansion approved, 6-4-03	R3.9
Tazewell Recyc. and Disp. Facility	East Peoria	Tazewell	471,923	143,007	25	Nearing closure	R3.13
Knox County Landfill #3	Oneida	Knox	460,366	139,505	26	New cell, 7-2-04	R3.8
Sangamon Valley Landfill	Springfield	Sangamon	459,739	139,315	27	Re-open, 7-7-03	R5.9
CID RDF	Calumet City	Cook	437,089	132,451	28	Nearing closure	R2.9
Kankakee Recyc. and Disp. Facility	Chebanse	Kankakee	433,135	131,253	29	Nearing closure	R2.14
Bond County Landfill Inc.	Greenville	Bond	366,600	111,091	30	New owner/operator, 2-11-04	R6.5
Congress Development Company	Hillside	Cook	359,255		31	,	R2.11
Indian Creek Landfill No. 2	Hopedale	Tazewell	356,162		32	Re-opened, 6-30-04	R3.7
Rochelle Municipal Landfill No. 2	Rochelle	Ogle	348,000	105,455	33	Permit renewed, 2-03	R1.11
Pike County Landfill	Baylis	Pike	332,599	100,788	34	New cells, 1-16-04	R5.7
DeKalb County Landfill	DeKalb	DeKalb	320,041	96,982	35	County wastes only	R1.5
ERC Coles County Landfill	Charleston	Coles	283,959	86,048	36	Expansions approved, 2002	R4.8
Wayne County Regional Landfill	Fairfield	Wayne	270,104	81,850	37	New cell, 12-12-02	R7.10
Landfill 33 Ltd.	Effingham	Effingham	256,139	77,618	38	Expansion approved, 6-28-02	R4.10
ADS/McLean County Landfill #2	Bloomington	McLean	249,705	75,668	39	Nearing closure	R4.5
Lawrence County Regional LF	Sumner	Lawrence	231,717	70,217	40	New cell, 11-26-02	R7.5
Envotech-Illinois LLC	Litchfield	Montgomery	228,332	69,192	41	New cells, 5-22-02/12-22-03	R5.5
Envirofil of Illinois Inc.	Macomb	McDonough	200,492	60,755	42	Expansion approved, 4-20-04	R3.6
Illinois Landfill	Hoopeston	Vermilion	182,789	55,391	43	Permit renewed, 2-28-03	R4.9
Peoria Disposal Co. Inc.	Peoria	Peoria	175,952	53,319	44	55% out-of-state waste	R3.10
West End Disposal Facility	Thompsonville	Saline	151,800	46,000	45	Open, 10-25-02	R7.11
Salem Municipal Landfill #2	Salem	Marion	98,968		46	New cell, 9-24-03 & 10-4-04	R6.9
RCS Inc. Landfill	Jerseyville	Jersey	90,538		47	New cells, 1-24-05	R5.8
South Chain of Rocks RDF-Phase II	Granite City	Madison	71,980	21,812	48	Closed, 7-04, cert. closed, 6-05	
Perry Ridge Landfill	DuQuoin	Perry	68,500		49	Open, 3-8-04	R7.7
Saline County Landfill	Harrisburg	Saline	27,063		50	Lateral expansion approved	R7.8
Spoon Ridge Landfill	Fairview	Fulton	8,359		51		R3.12
Laraway Recyc. and Disp. Facility	Elwood	Will	2,629	797	52	Permit renewed, 9-03	R2.15
Totals Averages			53,754,870 1,033,748	16,289,357 313,257			

Solid Waste Landfills Ranked by Remaining Capacities

as of Jan. 1, 2005

			Gate	Calculated			
Landfill Name	Municipality	County	Cu. Yds.	Tons	Rank	Remarks	Page
Spoon Ridge Landfill	Fairview	Fulton	130,458,000	39,533,000	1	Kemarks	R3.
Livingston Landfill	Pontiac	Livingston	119,986,000	36,359,000	2	Expansions approved, 10-8-04	
Onyx Orchard Hills Landfill	Davis Junction	Ogle	102,387,000	31,026,000	3	Expansion approved, 7-26-04	R1.
Cottonwood Hills RDF	Marissa	St. Clair	85,016,000	25,762,000	4	78% out-of-state waste	R6.
Prairie View Recyc. and Disp. Facility	Wilmington	Will	78,022,000	23,643,000	5	Open, 1-19-04	R2.
Southern Illinois Regional Landfill	DeSoto	Jackson	51,150,000	15,500,000	6	Expansion approved, 7-2-04	R7.
Prairie Hill Recyc. and Disp. Facility	Morrison	Whiteside	44,930,000	13,615,000	7	Expansion approved, 7-2-04	R1.
Five Oaks Recyc. and Disp. Facility	Taylorville	Christian	30,269,000	9,172,000	8		R5.
Perry Ridge Landfill	DuQuoin	Perry	23,209,000	7,033,000	9	Open, 3-8-04	R7.
West End Disposal Facility	Thompsonville	Saline	22,813,000	6,913,000	10	Open, 10-25-02	R7.
Countryside Landfill Inc.	Grayslake	Lake	21,735,000	6,586,000	11	New cells, 7-04 & 12-04	R2.
Illinois Landfill	Hoopeston	Vermilion	21,503,000	6,516,000	12	Permit renewed, 2-28-03	R4.
LandComp Landfill	Ottawa	LaSalle	19,938,000	6,042,000	13	Territoriewed, 2 20 00	R1.
Upper Rock Island County Landfill	East Moline	Rock Island	19,224,000	5,825,000	14	New cell, 2-9-04	R3.
Brickyard Disp. and Recyc. Inc.	Danville	Vermilion	18,837,000	5,708,000	15	New cell, 2003	R4.
Milam Recyc. and Disp. Facility	East St. Louis	St. Clair	17,699,000	5,363,000	16	Expansions 2003 & 2004	R6.
Envirofil of Illinois Inc.	Macomb	McDonough	17,055,000	5,229,000	17	Expansion approved, 4-20-04	R3.
Quad Cities Landfill, Phase IV	Milan	Rock Island	15,725,000	4,765,000	18	66% out-of-state waste	R3.
Onyx Zion Landfill	Zion	Lake	15,723,000	4,754,000	19	New cell, 12-6-04	R2.
Lee County Landfill Inc.	Dixon	Lee	13,744,000	4,165,000	20	New cells, 9-21-04/10-28-04	R1.
Peoria City/County Landfill #2	Brimfield	Peoria	9,805,000	2,971,000	21	New Cells, 9-21-04/10-20-04	R3.
Lawrence County Regional LF	Sumner	Lawrence	9,005,000	2,753,000	22	New cell, 11-26-02	R7.
Sangamon Valley Landfill	Springfield	Sangamon	8,636,000	2,733,000	23	Re-opened, 7-7-03	R5.
Winnebago Reclamation Service	Rockford		8,279,000	2,509,000	24	Expansion approved, 4-27-04	R1.
	Greenville	Winnebago					R6.
Bond County Landfill Inc.	Fairfield	Bond	8,113,000	2,458,000	25 26	New owner/operator, 2-11-04 New cell, 12-12-02	R7.
Wayne County Regional Landfill Roxana Landfill Inc.	Roxana	Wayne Madison	7,640,000	2,315,000	27	Expansion, 6-6-05	R6.
		Saline	5,847,000	1,772,000		•	R7.
Saline County Landfill River Bend Prairie Landfill	Harrisburg Dolton	Cook	5,699,000 5,517,000	1,727,000 1,672,000	28 29	Lateral expansion approved Renewed permit, 8-9-04	R2.
Knox County Landfill #3	Oneida				30	New cell, 7-2-04	R3.
Pike County Landfill		Knox Pike	5,249,000 4,825,000	1,591,000 1,462,000		New cells, 1-16-04	R5.
Indian Creek Landfill No. 2	Baylis Hopedale		* *		31 32	Re-open, 6-30-04	R3.
	•	Tazewell	4,721,000	1,431,000		New cell, 10-4-04	R2.
Settler's Hill Recyc. and Disp. Facility Envotech-Illinois LLC	Batavia	Kane	4,651,000	1,409,000	33	•	R5.
	Litchfield	Montgomery	4,000,000	1,212,000	34	New cells, 5-22-02/12-22-03	
Onyx Valley View Landfill Inc.	Decatur	Macon	3,831,000	1,161,000	35	New cell 2.05.04	R4.
Clinton Landfill #2	Clinton	DeWitt	3,518,000	1,066,000	36	New cell, 3-25-04	R4.
DeKalb County Landfill	DeKalb	DeKalb	3,322,000	1,007,000	37	County wastes only	R1.
Landfill 33 Ltd.	Effingham	Effingham	3,280,000	994,000	38	Expansion approved, 6-28-02	R4.
Environtech Inc.	Morris	Grundy	3,236,000	981,000	39	New cell, 12-28-04	R2.
RCS Inc. Landfill	Jerseyville	Jersey	2,915,000	883,000	40	New cells, 1-24-05	R5.
Rochelle Municipal Landfill No. 2	Rochelle	Ogle	1,013,000	307,000	41	Permit renewed, 2-03	R1.
ERC Coles County Landfill	Charleston	Coles	799,000	242,000	42	Expansions approved, 2002	R4.
Congress Development Company	Hillside	Cook	790,000	239,000	43	Negrina alcoure	R2.
Tazewell Recyc. and Disp. Facility	East Peoria	Tazewell	442,000	134,000	44	Nearing closure	R3.
Peoria Disposal Co. Inc.	Peoria	Peoria Marian	424,000	128,000	45 46	55% out-of-state waste	R3.
Salem Municipal Landfill #2	Salem	Marion	375,000	114,000	46	New cells, 9-24-03 & 10-4-04	R6.
Kankakee Recyc. and Disp. Facility	Chebanse	Kankakee	296,000	90,000	47	Nearing closure	R2.
Streator Area Landfill #3	Streator	Livingston	239,000	72,000	48	Expansion approved, 6-4-03	R4.
CID RDF	Calumet City	Cook	176,000	53,000	49 50	Nearing closure	R2.
ADS/McLean County Landfill #2	Bloomington	McLean	138,000	42,000	50	Nearing closure	R4.
Laraway Recyc. and Disp. Facility	Elwood	Will	22,000	7,000	51	Permit renewed, 9-03	R2.
Totals			986,473,000	298,928,000			
Averages			19,342,608	5,861,333			

Solid Waste Transfer Stations

Appendices E, F, & G



Recyclables are sorted out from the waste stream at the Hooker Street Transfer Station in Chicago. Transfer stations in Chicago are open 24 hours to meet the needs of Illinois' largest city.

Appendix E

Solid Waste Transfer Station Owners and Operators

Alphabetic by Facility

Transfer Station Name	Municipality	Owner	Operator S	Status	Page
34th Street Mat'l. Recov. & Recyc.	Chicago	Chicago Department of Sts.& San.	Allied Waste Transportation Inc. 1	Α	R2.21
American Disp. Serv. TS	Bloomington	American Disposal Services of Illinois ¹	American Disposal Services of Illinois ¹	Α	R4.14
American Wood Recycling TS	Hoffman Estates	American Wood Recycling Inc.	American Wood Recycling Inc.	Α	R2.22
Apollo Disposal Service TS	Momence	Allied Waste Transportation Inc. 1	Allied Waste Transportation Inc. 1	Α	R2.23
ARC Disposal & Recycling	Mt. Prospect	ARC Disposal & Recycling ²	ARC Disposal & Recycling ²	Α	R2.24
Area Disposal Transfer Station	Lincoln	Area Disposal Co. ³	Area Disposal Co. 3	Α	R5.10
Ashalex Recycling C & D TS a	Marion	McVicker Farms	McVicker Excavating Inc.	Ν	R7.12
Banner-Western Trans. & Recyc.	Rockdale	Waste Management of Illinois Inc. 4	Waste Management of Illinois Inc. 4	Α	R2.25
Best Lawns Trans. Stn.	Streamwood	Best Lawns Inc.	Best Lawns Inc.	Α	R2.26
Bethalto Waste Transfer Facility	Bethalto	Village of Bethalto, Public Works	Village of Bethalto, Public Works	Α	R6.11
Bloomington Bulk Transfer Station	Bloomington	City of Bloomington, Public Service	City of Bloomington, Public Service	Α	R4.15
C & L LSW Trans. Stn.	Chicago Heights	C & L LLC	Skyline Disposal Co. Inc.	Α	R2.27
Calumet Transfer Station	Chicago	Liberty Waste Services of Illinois LLC ¹	Liberty Waste Services of Illinois LLC ¹	Α	R2.28
Central Waste Services & Recycling	^b Urbana	Allied Waste Transportation Inc. ¹	Allied Waste Transportation Inc. 1	Ν	R4.16
CID Transfer Station	Chicago	Waste Management of Illinois Inc. 4	Waste Management of Illinois Inc. 4	Α	R2.29
Citiwaste Transfer Station	Joliet	Citiwaste Inc. ¹	Citiwaste Inc. 1	Α	R2.30
City Waste Transfer	Chicago	City Transfer Systems ¹	City Transfer Systems ¹	Α	R2.31
Cloverleaf Farms Transfer	Elgin	Midwest Compost LLC	Midwest Compost LLC	Α	R2.32
D & D Loop Transfer-Laflin	Chicago	Allied Waste North America Inc. 1	Allied Waste Transportation Inc. 1	Α	R2.33
D & L Disposal Trans. Stn.	Greenville	D & L Disposal LLC ¹	D & L Disposal LLC ¹	IA	R6.12
Des Plaines Trans. Stn.	Des Plaines	City of Des Plaines, City Hall	City of Des Plaines, Public Works	IA	R2.34
Disposal Management Stms. Inc. b	DesPlaines	Disposal Management Systems Inc.	Disposal Management Systems Inc.	Α	R2.35
DK Transfer Station	Lake Bluff	Scott Byron & Co.	DK Organics LLC	Α	R2.36
DuKane Transfer Facility	West Chicago	Groot Industries Inc.	Crown Recycling & Waste Services Inc	. А	R2.37
DuPage Yard Waste Trans. Stn.	West Chicago	Midwest Compost LLC	Midwest Compost LLC	Α	R2.38
E.C. Rizzi & Assoc.	Bolingbrook	Joan Tameling	E.C. Rizzi & Assoc. Inc.	Α	R2.39
Evans Recycling Inc. b	Quincy	Evans Recycling Inc.	Evans Recycling Inc.	Α	R5.11
Glencoe Water Tower Site	Glencoe	Village of Glencoe, Public Works Dept.	Village of Glencoe, Public Works Dept.	Α	R2.40
Granite City Landscape Transfer	Granite City	City of Granite City, City Hall	City of Granite City, Street Department	Α	R6.13
Great Lakes Disposal Svs. TS	Blue Island	Great Lakes Disposal Inc. 1	Great Lakes Disposal Inc. 1	Α	R2.41
Greenwood Development b	Maywood	Greenwood Development LLC	Greenwood Development LLC	Α	R2.42
Groen Waste Services/Crestwood TS	S Crestwood	Allied Waste Transportation Inc. 1	Groen Waste Services	Α	R2.43
Groot Industries/Chicago TS	Chicago	Groot Industries Inc.	Groot Industries Inc.	Α	R2.44
Groot Industries/McCook TS	McCook	Groot Industries Inc.	Groot Industries Inc.	Α	R2.45
Harvey Transfer Station	Harvey	J & L Enterprises	Contractors Recycling Service	Α	R2.46
Herrin Solid Waste Trans. Stn.	Herrin	City of Herrin	Allied Waste Transportation Inc. 1	Α	R7.13
Highland Park LSW Trans. Stn.	Highland Park	City of Highland Park, Public Services	City of Highland Park, Public Services	Α	R2.47
Homewood Scavenger Service TS	East Hazel Crest	Star Investments LLC	Homewood Scavenger Service Inc.	Α	R2.48
Hooker Street TS	Chicago	Waste Management of Illinois Inc. 4	Waste Management of Illinois Inc. 4	Α	R2.49
JKS Ventures Inc.	Melrose Park	LaSalle National Trust, North America	JKS Ventures Inc.	Α	R2.50
Keller Excavating TS b	Edwardsville	Keller Construction Company Inc.	Keller Construction Company Inc.	Α	R6.14
Kewanee Solid Waste Trans. Stn.	Kewanee	City of Kewanee	City of Kewanee	A	R3.15
Kucera Disposal Company	Cicero	Frank F. Kucera Co.	Frank F. Kucera Co.	A	R2.51
Lake Forest Transfer Facility	Lake Forest	City of Lake Forest	DK Organics LLC	Α	R2.52
Land & Lakes/Wheeling LSW a	Deerfield	Prairie Recreational Development Inc.	Land and Lakes Yard Waste Reclamati	on N	R2.53

Transfer Station Name	Municipality	Owner	Operator State	us	Page
Land & Lakes/Willow Ranch TS	Romeoville	LaSalle Bank National Association	Land and Lakes Yard Waste Reclamation		R2.54
Land Restoration Products TS	Lake Bluff	MBL Development		С	R2.55
Lee Co. LF LSW TF	Dixon	Lee County Landfill Inc. 1		A	R1.13
Liberty Waste/McCook Trans. Stn.	McCook	Liberty Waste Services of Illinois LLC ¹	1	Α	R2.56
Loop Transfer - 64th Street	Chicago	Allied Waste North America Inc. ¹		A	R2.57
Macon County Composting LSW TS	,	Edward Larry Garver, Jr.		N	R4.17
Marion Transfer Station	Marion	City of Marion	2	A	R7.14
MDI Environmental Systems TS #1	Lanark	Moring Disposal Inc.		A	R1.14
Medill Mat'l. Recov. & Recyc.	Chicago	Chicago Department of Sts. & San.	. 1	A	R2.58
Meyer Material/MDC LSW TS ^a	McHenry	Meyer Material Co.		N.	R2.59
Midtown Transfer	•	BFI Wst. Stms. of North America Inc. ¹	1	A	R2.60
Monmouth Municipal Trans. Stn.	Chicago Monmouth	City of Monmouth		A A	R3.16
Montgomery Landscape Wst. Coll.	Montgomery	Village of Montgomery, Public Works		A	R2.61
Montgomery Trucking	Elizabeth	Montgomery Trucking		A	R1.15
Monticello Transfer Station	Monticello	City of Monticello	• •	A	R4.18
Mr. K's Garden & Mat'l. Center TS	Park Ridge	Mr. K's Garden & Material Center	Mr. K's Garden & Material Center	Α	R2.62
Mt. Vernon Transfer Station	Mt. Vernon	Continental Waste Industries of Illinois ²	Continental Waste Industries of Illinois ²	Α	R7.15
Nameoki Township Transfer Station	Granite City	Nameoki Township Highway Dept.		Α	R6.15
Northbrook Transfer Station	Northbrook	Onyx Waste Services Midwest Inc. ⁵	Onyx Waste Services Midwest Inc. ⁵	Α	R2.63
Northwest Mat'l. Recov. & Recyc.	Chicago	Chicago Department of Sts. & San.	Allied Waste Transportation Inc. 1	Α	R2.64
Oak Forest Public Works ^b	Oak Forest	City of Oak Forest, Public Works	City of Oak Forest, Public Works	Α	R2.65
Onyx Wst. Svs./Evanston Trans.	Evanston	Onyx Waste Services Inc. ⁵	Onyx Waste Services Inc. ⁵	A	R2.66
Onyx Wst. Svs./Melrose Park Trans.	Melrose Park	Onyx Waste Services Inc. 5	5	A	R2.67
Paris Transfer Station	Paris	City of Paris		A	R4.19
Peoria City/Co. Comp. LSW TS	Brimfield	Joint City and County of Peoria	4	A	R3.17
Planet Recovery Transfer Station	Chicago	Allied Waste North America Inc. 1	Allied Waste Transportation Inc. 1	A	R2.68
Princeton Solid Waste Trans. Stn.	Princeton	City of Princeton		A	R1.16
Randolph County Trans. Stn.	Sparta	Larry Henderson	Continental Waste Industries of Illinois ²	A	R6.16
Ravenswood Disposal Service TS	Chicago	Ravenswood Disposal Service Inc.		Α	R2.69
River Bend Prairie Recyc. & Trans.	Chicago	Marina Developments Inc. ⁶		A	R2.70
Riverdale Recycling	Riverdale	Riverdale Recycling Inc.	Tri-State Disposal Inc.	Α	R2.71
Rockford Landscape Waste TS	Cherry Valley	City of Rockford	Winnebago Reclamation Service Inc.	ΙA	R1.17
Rocks-Ann Trucking Inc. b	Waukegan	State Bank of the Lakes	Rocks-Ann Trucking Inc.	A	R2.72
Rolling Meadows Trans. Stn.	Rolling Meadows	City of Rolling Meadows	Onyx Waste Services Inc. ⁵	A	R2.73
Savanna Solid Waste Trans. Stn.	Savanna	City of Savanna		A	R1.18
Shelbyville Disposal Service TS	Shelbyville	Shelbyville Disposal Service Inc.		Α	R4.20
Shred-All Recycling Systems TS	Chicago	American Disposal Services of Illinois ¹	Shred-All Recycling Systems Inc. 1	Α	R2.74
SRS North Lot	Chicago	E.L.K. Corporation	Shred-All Recycling Systems Inc. 1	Α	R2.75
Star Disposal LSW Transfer Station ^a	Park Forest	Star Investments LLC		N	R2.76
Star Disposal Service TS	Park Forest	Star Investments LLC	G	Α	R2.77
United Disposal of Bradley TS	Bradley	United Disposal of Bradley Inc.	United Disposal of Bradley Inc.	Α	R2.78
Waste Management/Pana TS	Pana	Waste Management of Illinois Inc. 4	Waste Management of Illinois Inc. 4	ΙA	R5.12
Waste Management/Rockford TS	Roscoe	Waste Management of Wisconsin Inc. 4	Waste Management of Rockford ⁴	Α	R1.19
Waste Management/Springfield TS	Springfield	Waste Management of Illinois Inc. 4	4	A	R5.13
Waste Management-Elburn	Elburn	Waste Management of Illinois Inc. 4	4	Α	R2.79

Transfer Station Name	Municipality	Owner	Operator	Status	Page
Waste Management-Joliet TS	Joliet	Waste Management of Illinois Inc. 4	Waste Management of Illinois Inc. 4	Α	R2.80
Waste MgtMetro/Stickney TS	Stickney	Waste Management of Illinois Inc. 4	Waste Management of Illinois Inc. 4	Α	R2.81
Waste MgtNorth/McHenry TS	McHenry	Waste Management of Illinois Inc. 4	Waste Management - North/McHenry 4	¹ IA	R2.82
Waste MgtNorthwest/Wheeling TS	Wheeling	Waste Management of Illinois Inc. 4	Waste Management of Illinois Inc. 4	Α	R2.83
Waste MgtSo. Suburbs/Rec. Am.	Alsip	Waste Management of Illinois Inc. 4	Waste Management - Alsip Transfer 4	Α	R2.84
Waste Transfer & Mat'l. Recovery	Champaign	U of I; Physical Plant Services Bldg.	U of I; Waste Transfer & MRF	Α	R4.21
West Cook Transfer Station	Forest View	Town and Country Transfer LLC	Heartland Recycling LLC	Α	R2.85
Wheeling Township Transfer Stn.	Glenview	Solid Wst. Agency of No. Cook Co.	Groot Industries Inc.	Α	R2.86
Wigand Recycl. & Trans. Facility	Chillicothe	Wigand Disposal Co. ³	Wigand Disposal Co. ³	Α	R3.18
Willow Ranch Composting Inc. b	Romeoville	LaSalle Bank National Association	Land and Lakes Yard Waste Reclamat	tion A	R2.87
Wilmette Village Yard	Wilmette	Village of Wilmette	Village of Wilmette	Α	R2.88
Winnetka Municipal LSW Trans.	Winnetka	Village of Winnetka, Public Works	Village of Winnetka, Public Works	Α	R2.89
Woodland RDF LSW Trans.	South Elgin	Oak Brook Bank, Trust #8-1735	Waste Management of Illinois Inc. 4	Α	R2.90
Zion Municipal Trans. Stn.	Zion	City of Zion, Public Works Dept.	City of Zion, Public Works Dept.	Α	R2.91

Owner/Operator Footnotes:

Site Information Footnotes:

a. Open, 2004

b. Open, 2003

Status: A = Active C = Closed IA = Inactive N = New

¹ A subsidiary of Allied Waste Industries Inc.

² A subsidiary of Republic Services Inc.

³ A subsidiary of Coulter Companies

⁴ A subsidiary of Waste Management Inc. Midwest

⁵ An affiliate of Onyx/North America Inc. and a subsidiary of Veolia Environnement, France

 $^{^{6}}$ An affiliate of Land & Lakes Co.

Appendix F

Solid Waste Transfer Station Owners and Operators

Alphabetic by County

0	E 114		
County Municipality	Facility Identification No.	Owner	Operator
Adams	Evans Recycling Inc.	Evans Recycling Inc.	Evans Recycling Inc.
Quincy	(Active)	Rex D. Evans	Rex D. Evans
	0010655258	1868 Midway Road	1868 Midway Road
	(Open, 3-21-03)	Murrayville, IL 62688	Murrayville, IL 62668
	(5,500,500,500)	217-882-2081	217-882-2081
Bond	D & L Disposal Transfer	D & L Disposal LLC	D & L Disposal LLC
Greenville	Station (Inactive)	Robert London	Robert London
	0050055049	900 Willard St.; P.O. Box 405	900 Willard St.; P.O. Box 405
	(Inactive, 11-20-03)	Greenville, IL 62231	Greenville, IL 62231
		618-664-3185 Ext. 106	618-664-3185 Ext. 106
Bureau	Princeton Solid Waste	City of Dringston	Dean's Transfer Services Inc.
Bureau Princeton	Transfer Station (Active)	City of Princeton Steve Wright	Steve Schmitt
Tilliceton	0110850012	2 S. Main St.	1922 Park Ave. West
	(New operator, 2004)	Princeton, IL 61356	Princeton, IL 61356
	(New operator, 2004)	815-875-2631	815-875-2293
		010 070 2001	010 010 2230
Carroll	MDI Environmental	Moring Disposal Inc.	MDI Environmental Systems
Lanark	Systems Transfer Station	Dennis R. Pate	Dennis R. Pate
	#1 (Active)	306 E. Main	P.O. Box 158
	0150100001	Forreston, IL 61030	Forreston, IL 61030
		815-938-3602	815-493-6331
		0,, 10	011 10
Carroll	Savanna Solid Waste	City of Savanna	City of Savanna
Savanna	Transfer Station (Active)	Timothy Schoenig	Timothy Schoenig
	0150250005	101 Main St.	101 Main St.
		Savanna, IL 61074	Savanna, IL 61074
		815-273-2251	815-273-2251
Champaign	Central Waste Services &	Allied Waste Transportation Inc.	Allied Waste Transportation Inc.
Urbana	Recycling Facility (New)	Randy Salmich	Randy Salmich
	0191055163	1817 S. Neil St., Suite 102	1817 S. Neil St., Suite 102
	(Open, 12-17-03)	Champaign, IL 61820	Champaign, IL 61820
	,	217-355-9933	217-355-9933
<u>.</u>			
Champaign	Waste Transfer &	University of Illinois; Physical Plant	University of Illinois; Waste Transfer &
Champaign	Material Recovery	Services Bldg.	MRF
	Facility (Active) 0190105219	Tim Hoss 1501 S. Oak St.	Tim Hoss 1501 S. Oak St.
	0190105219		
		Champaign, IL 61820 217-244-7283	Champaign, IL 61820 217-244-7283
		217-244-7203	217-244-7203
Christian	Waste Management/Pana	Waste Management of Illinois Inc.	Waste Management of Illinois Inc.
Pana	Transfer Station	Mark Baccadutre	Mark Baccadutre
	(Inactive)	890 East 1500 North Road	890 East 1500 North Road
	0218100002	Taylorville, IL 62568	Taylorville, IL 62658
	(Inactive, 4-02)	217-824-3942 Ext. 115	217-824-3942 Ext. 115
Cook	34th Street Material	Chicago Department of Streets &	Allied Waste Transportation Inc.
Chicago	Recovery & Recycling	Sanitation	Robert Kalebich
	Facility (Active)	Michael J. Picardi	3757 W. 34th St.
	0316300004	121 N. LaSalle St., Room 704	Chicago, IL 60623
	(New operator, 2-15-03)	Chicago, IL 60602	773-927-6773
		312-744-4611	
Cook	American Wood	American Wood Recycling Inc.	American Wood Recycling Inc.
Hoffman	Recycling Transfer	2560 Beverly Rd.	16077 Depot Place
Estates	Station (Active)	Hoffman Estates, IL 60192	Prairie View, IL 60069
	0314490002	847-426-6354	847-426-6354
_ <i>.</i>	ADO Diagrando	ADO Disposal & Describ	ADO Diamagal C Describe
Cook	ARC Disposal &	ARC Disposal & Recycling	ARC Disposal & Recycling
Mt. Prospect	Recycling (Active)	Bernie Boer, Operations Manager	Richard Bulthuis, General Manager
	0318040001	2101 S. Busse Road	2101 S. Busse Road
		Mt. Prospect, IL 60056 847-981-0091 Ext. 148	Mt. Prospect, IL 60056 847-758-2280
		047-301-0031 EAL 140	047-730-2200

County Municipality	Facility Identification No.	Owner	Operator
Cook	Best Lawns Transfer	Best Lawns Inc.	Best Lawns Inc.
Streamwood	Station (Active)	Michael Cavaliere	Michael Cavaliere
	0313065042	1435 Yorkshire Drive	1435 Yorkshire Drive
		Streamwood, IL 60137	Streamwood, IL 60107
		630-213-7900	630-213-7900
		000 210 1000	000 210 7000
Cook	C & L Landscape Waste	C & L LLC	Skyline Disposal Co. Inc.
Chicago	Transfer Station (Active)	Clem DeLuca	Gary Blue
Heights	0310455101	66 E. 24th St.	66 E. 24th St.
rieignis	0310433101	Chicago Heights, IL 60411	Chicago Heights, IL 60411
		630-879-3006	708-754-5460
Cook	Calumet Transfer Station	Liberty Waste Services of Illinois LLC	Liberty Waste Services of Illinois LLC
Chicago	(Active)	James Lanenga	James Lanenga
Ormougo	0316005603	2400 S. Loomis St.	2400 S. Loomis St.
	(AKA Liberty Waste)	Chicago, IL 60608	Chicago, IL 60608
	(AIGA LIBERTY Waste)	312-492-0014	312-492-0014
		312 432 0014	312 432 0014
Cook	CID Transfer Station	Waste Management of Illinois Inc.	Waste Management of Illinois Inc.
Chicago	(Active)	Scott Combis	Scott Combis
	0310395011	138th & I-94, P.O. Box 1309	138th & I-94, P.O. Box 1309
	(New name, 5-20-04)	Calumet City, IL 60409	Calumet City, IL 60409
		773-646-3099	773-646-3099
Cook	City Waste Transfer	City Transfer Systems	City Transfer Systems
Chicago	(Active)	James Lanenga	James Lanenga
	0316310003	745 McClintock Dr., Ste. 230	2464 S. Laflin Ave.
		Burr Ridge, IL 60608	Chicago, IL 60608
		312-492-0014	312-492-0014
Cook	Cloverleaf Farms	Midwest Compost LLC	Midwest Compost LLC
Elgin	Transfer (Active)	Charles J. Murphy	Charles J. Murphy
Ligin	0314385091	1320 Spaulding Road	1320 Spaulding Road
	0314363091		
		Elgin, IL 60120	Elgin, IL 60120
		847-931-2900	847-931-2900
Cook	D & D Loop Transfer-	Allied Waste North America Inc.	Allied Waste Transportation Inc.
Chicago	Laflin (Active)	James Lanenga	James Lanenga
· ·	0316310014	2400 S. Loomis St.	2400 S. Loomis St.
	(AKA Loop Transfer-Laflin)	Chicago, IL 60608	Chicago, IL 60608
	(312-492-0014	312-492-0014
Cook	Des Plaines Transfer	City of Des Plaines, City Hall	City of Des Plaines, Public Works
Des Plaines	Station (Inactive)	David Niemeyer	Christine W. Bajor
	0310630073	1420 Miner St.	1111 Joseph Schwab Road
	00.00000.0	Des Plaines, IL 60016	Des Plaines, IL 60016
		847-391-5300	847-391-5464
Cook	Disposal Management	Disposal Management Systems Inc.	Disposal Management Systems Inc.
DesPlaines	Systems Inc. (Active)	Joe Anderson	Joe Anderson
Desi iaiiles	0310635488	420 Cutters Mill Ln.	420 Cutters Mill Ln.
			Schaumburg, IL 60194
	(Open, 5-5-03)	Schaumburg, IL 60194 847-884-7676	847-884-7676
Cook	Glencoe Water Tower	Village of Glencoe, Public Works Dept.	Village of Glencoe, Public Works Dept.
Glencoe	Site & Material Storage	David C. Mau	David C. Mau
	Facility (Active)	675 Village Court	675 Village Court
	0310995024	Glencoe, IL 60022	Glencoe, IL 60022-1369
	(Open, 9-26-02)	847-835-4111	847-835-4111
Cook	Great Lakes Disposal	Great Lakes Disposal Inc.	Great Lakes Disposal Inc.
Blue Island	Services Transfer Station	Paul Beashold	Paul Beashold
		13832 S. Kostner Ave.	13832 S. Kostner Ave.
Dide Island	(ACTIVE)		
Dide iolaria	(Active) 0310240023		
Dide Island	0310240023 (Used as a recycling	Crestwood, IL 60445 708-824-1895	Crestwood, IL 60445 708-824-1895

County Municipality	Facility Identification No.	Owner	Operator
Cook	Greenwood Development	Greenwood Development LLC	Greenwood Development LLC
Maywood	(Active)	Dale Brooks	Dale Brooks
ayoou	0311835117	1201 Greenwood Ave.	1201 Greenwood Ave.
	(Open, 5-6-03)	Maywood, IL 60153	Maywood, IL 60153
	(Open, 0 0 00)	708-344-5000	708-344-5000
Cook	Groen Waste	Allied Waste Transportation Inc.	Groen Waste Services
Crestwood	Services/Crestwood	Ed Kalebich	John Larsen
	Transfer Station (Active)	13701 S. Kostner Ave.	13701 S. Kostner Ave.
	0310600001	Crestwood, IL 60445	Crestwood, IL 60445
		708-385-8252	708-385-8252
Cook	Groot Industries/Chicago	Groot Industries Inc.	Groot Industries Inc.
Chicago	Transfer Station (Active)	Bob Cordell	Bob Cordell
	0316760001	2500 Landmeier Road	2500 Landmeier Road
		Elk Grove Village, IL 60007	Elk Grove Village, IL 60007
		847-734-6400	847-734-6400
Cook	Groot Industries/McCook	Groot Industries Inc.	Groot Industries Inc.
McCook	Transfer Station (Active)	Neil Andersen	Neil Andersen
	0311740016	2500 Landmeier Road	2500 Landmeier Road
		Elk Grove Village, IL 60007	Elk Grove Village, IL 60007
		847-734-6400	847-734-6400
Cook	Harvey Transfer Station	J & L Enterprises	Contractors Recycling Service
Harvey	(Active)	Louis Meneghin	Don Stienstra
	0311110039	298 E. 152nd St.; P. O. Box 2308	P.O. Box 1426
	(Open, 3-26-02)	Harvey, IL 60426	South Holland, IL 60473
	,	N/A	708-331-6066
Cook	Homewood Scavenger	Star Investments LLC	Homewood Scavenger Service Inc.
East Hazel	Service Transfer Station	Tom Agema	Tom Agema
Crest	(Active)	17415 S. Ashland Ave.	17415 S. Ashland Ave.
	0310750002	East Hazel Crest, IL 60429	East Hazel Crest, IL 60429
		708-798-1004	708-798-1004
Cook	Hooker Street Transfer	Waste Management of Illinois Inc.	Waste Management of Illinois Inc.
Chicago	Station (Active)	Dean Van der Baan	Henry Parker
_	0316000052	1411 Opus Place, Suite 400	1500 N. Hooker St.
	(New name, 4-13-04)	Downers Grove, IL 60515	Chicago, IL 60622
	,	630-724-8400	312-915-4780
Cook	JKS Ventures Inc.	LaSalle National Trust, North America	JKS Ventures Inc.
Melrose Park	(Active)	Nancy A. Stack	Josephine DiFronzo
	0311860039	135 S. LaSalle St., Suite 1840	8601 W. Bryn Mawr, Suite 116
		Chicago, IL 60603	Chicago, IL 60631
		312-904-2000	773-714-9330
Cook	Kucera Disposal	Frank F. Kucera Co.	Frank F. Kucera Co.
Cicero	Company (Active)	1800 S. Laramie Ave.	1800 S. Laramie Ave.
	0310510004	Cicero, IL 60850 708-652-0025	Cicero, IL 60850 708-652-0025
Cook	Liberty Waste/McCook	Liberty Waste Services of Illinois LLC	Liberty Waste Services of McCock LLC
McCook	Transfer Station (Active)	Liberty Waste Services of Illinois LLC James Lanenga	Liberty Waste Services of McCook LLC James Lanenga
IVICCOUR	0311745027	2400 S. Loomis St.	2400 S. Loomis St.
	0011170021	Chicago, IL 60608	Chicago, IL 60608
		312-492-0014	312-492-0014
Cook	Loop Transfer - 64th	Allied Waste North America Inc.	Loop Transfer Inc.
Chicago	Street (Active)	James Lanenga	James Lanenga
	0316680003	2400 S. Loomis St.	2400 S. Loomis St.
		Chicago, IL 60608	Chicago, IL 60608
		312-492-0014	312-492-0014
Cook	Medill Material Recovery	Chicago Department of Streets &	Allied Waste Transportation Inc.
Chicago	& Recycling Facility	Sanitation	Robert Kalebich
-	(Active)	Michael J. Picardi	3757 W. 34th St.
	Ò316075074	121 N. LaSalle St., Room 704	Chicago, IL 60623
	(Blue Bag only; New	Chicago, IL 60602	773-927-6773
	operator, 5-22-03)	312-744-4611	

County Municipality	Facility Identification No.	Owner	Operator
Cook	Midtown Transfer	BFI Waste Systems of North America Inc.	BFI Waste Systems of North America Inc
Chicago	(Active)	James Lanenga	James Lanenga
	0316280008	1220 W. Carroll Ave.	1220 W. Carroll Ave.
	001020000	Chicago, IL 60607	Chicago, IL 60607
		312-492-0014	312-492-0014
Cook	Mr. K's Garden &	Mr. K's Garden & Material Center	Mr. K's Garden & Material Center
Park Ridge	Material Center Transfer	Mark Kowalski	Mark Kowalski
T and Mage	Station (Active)	1440 W. Higgins Road	1440 W. Higgins Road
	0312460019	Park Ridge, IL 60068-0778	Park Ridge, IL 60068-0778
	0312400019	847-692-2118	847-692-2118
Cook	Northbrook Transfer	Onyx Waste Services Midwest Inc.	Onyx Waste Services Midwest Inc.
Northbrook	Station (Active)	Raymond Strong	Raymond Strong
NOTHIDIOOK	0312073004	2750 Shermer Road	2750 Shermer Road
	0312073004		
		Northbrook, IL 60062-7709 847-272-4145	Northbrook, IL 60062-7709 847-272-4145
		047-272-4143	047-272-4143
Cook	Northwest Material	Chicago Department of Streets &	Allied Waste Transportation Inc.
Chicago	Recovery & Recycling	Sanitation	Robert Kalebich
	Facility (Active)	Michael J. Picardi	3757 W. 34th St.
	0316265018	121 N. LaSalle St., Room 704	Chicago, IL 60623
	(Blue Bag only; New operator, 2-15-03)	Chicago, IL 60602 312-744-4611	773-927-6773
Ol-	,	City of Oak Farrest Bank of Bublic Works	City of Cala Farrant Parts of Bublic World
Cook	Oak Forest Public Works	City of Oak Forest, Dept. of Public Works	City of Oak Forest, Dept. of Public Work
Oak Forest	(Active)	Kent Royster	Kent Royster
	0312195064	15440 S. Central Ave.	15440 S. Central Ave.
	(Open, 5-2-03)	Oak Forest, IL 60452	Oak Forest, IL 60452
		708-687-4050	708-687-4050
Cook	Onyx Waste	Onyx Waste Services Inc.	Onyx Waste Services Inc.
Evanston	Services/Evanston	Raymond Strong	Raymond Strong
	Transfer (Active)	2800 Shermer Road	2800 Shermer Road
	0310810003	Northbrook, IL 60062-7711	Northbrook, IL 60062-7711
		847-412-6100	847-412-6100
Cook	Onyx Waste	Onyx Waste Services Inc.	Onyx Waste Services Inc.
Melrose Park	Services/Melrose Park	Mike Fenwick	Mike Fenwick
	Transfer (Active)	4700 W. Lake St.	4700 W. Lake St.
	0311865053	Melrose Park, IL 60160	Melrose Park, IL 60160
		708-345-7735	708-345-7735
Cook	Planet Recovery Transfer	Allied Waste of North America Inc.	Allied Waste Transportation Inc.
Chicago	Station (Active)	James Lanenga	James Lanenga
	0316280012	2400 S. Loomis St.	2400 S. Loomis St.
	(New building, 11-13-02)	Chicago, IL 60608	Chicago, IL 60608
		312-492-0014	312-492-0014
Cook	Ravenswood Disposal	Ravenswood Disposal Service Inc.	Ravenswood Disposal Service Inc.
Chicago	Service Transfer Station	Branko Vardijan	Branko Vardijan
	(Active)	221 N. Washtenaw	200 N. Talman Ave.
	0316270011	Chicago, IL 60612	Chicago, IL 60612
		773-638-7676	773-638-7676
Cook	River Bend Prairie	Marina Developments Inc.	Land & Lakes Co.
Chicago	Recycling & Transfer	James J. Cowhey, Jr.	James J. Cowhey, Jr.
	Facility (Active)	123 N. Northwest Highway; P.O. Box 778	123 N. Northwest Highway, P.O. Box 778
	0316550016 (AKA Land & Lakes TS)	Park Ridge, IL 60068-0778 847-825-5000	Park Ridge, IL 60068-0778 847-825-5000
_	,		
Cook	Riverdale Recycling	Riverdale Recycling Inc.	Tri-State Disposal Inc.
Riverdale	(Active)	Kristi Vorderer	Sheryl Germany
	0312580014	13901 S. Ashland Ave.	13903 S. Ashland Ave.
		Riverdale, IL 60827 708-489-1900	Riverdale, IL 60827 708-388-9910

County	Facility		
Municipality	Identification No.	Owner	Operator
Cook	Rolling Meadows	City of Rolling Meadows	Onyx Waste Services Inc.
Rolling	Transfer Station (Active)	3900 Berdnick St.	Marc Moxon
Meadows	0312730009	Rolling Meadows, IL 60008	3851 Berdnick St.
		847-963-0500	Rolling Meadows, IL 60008
			847-776-7529
01-	Olemania Alli Die essellere	American Discount Complete of Illinois	Ohand All Bassallan Osatana las
Cook	Shred-All Recycling	American Disposal Services of Illinois Inc.	Shred-All Recycling Systems Inc.
Chicago	Systems Transfer Station (Active)	James Lanenga	James Lanenga 2400 S. Loomis St.
	0316610042	2400 S. Loomis St.	Chicago, IL 60608
	(Assoc. with SRS North	Chicago, IL 60608	312-492-0014
	Lot)	312-492-0014	0.2 .02 00
	,		
Cook	SRS North Lot (Active)	E.L.K. Corporation	Shred-All Recycling Systems Inc.
Chicago	0316595045	Eugene Kohn	James Lanenga
	(Associated with Shred-All	4230 S. Racine Ave.	2400 S. Loomis St.
	Rec. Sys. TS)	Chicago, IL 60609	Chicago, IL 60608
		773-523-1566	312-492-0014
Cook	Star Disposal LSW	Star Investments LLC	Homewood Scavenger Service Inc.
Park Forest	Transfer Station (New)	Tom Agema	Tom Agema
T dik i dicat	0314745050	17415 S. Ashland Ave.	17415 S. Ashland Ave.
	(Open, 12-13-04)	East Hazel Crest, IL 60429	East Hazel Crest, IL 60429
	(708-798-1004	708-798-1004
Cook	Star Disposal Service	Star Investments LLC	Homewood Scavenger Service Inc.
Park Forest	Transfer Station (Active)	Tom Agema	Tom Agema
	0314740001	17415 S. Ashland Ave.	17415 S. Ashland Ave.
	(New Owner, 12-13-04)	East Hazel Crest, IL 60429	East Hazel Crest, IL 60429
		708-798-1004	708-798-1004
Cook	Waste Mgt	Waste Management of Illinois Inc.	Waste Management of Illinois Inc.
Stickney	Metro/Stickney Transfer	Dean Van der Baan	Tim Kuerschner
• • • • • • • • • • • • • • • • • • • •	Station (Active)	1411 Opus Place, Suite 400	3815 S. Laramie Ave.
	0313000001	Downers Grove, IL 60515	Stickney, IL 60650
		630-724-8400	708-656-5350 or 708-222-5031
Cook	Waste Mgt	Waste Management of Illinois Inc.	Waste Management of Illinois Inc.
Wheeling	Northwest/Wheeling	Dean Van der Baan	John Gerger
	Transfer Station (Active)	1411 Opus Place, Suite 400	1021 E. Green St., P.O. Box 278
	0313240004	Downers Grove, IL 60515 630-724-8400	Franklin Park, IL 60131 847-520-0059 Ext. 16
		030-724-8400	847-320-0039 Ext. 10
Cook	Waste MgtSouth	Waste Management of Illinois Inc.	Waste Management - Alsip Transfer
Alsip	Suburbs/Recycle	Dean Van der Baan	Jeff Mack
'	America (Active)	1411 Opus Place, Suite 400	11601 S. Austin Ave.
	0310030003	Downers Grove, IL 60515	Alsip, IL 60803
		630-724-8400	708-388-8855
		- 10	
Cook	West Cook Transfer	Town and Country Transfer LLC	Heartland Recycling LLC
Forest View	Station (Active) 0310930005	Loretta F. Volini	Loretta F. Volini
	0310830003	6201 W. Canal Bank Road Forest View, IL 60402	6201 W. Canal Bank Road Forest View, IL 60402
		708-458-9800	708-458-9800
		100 100 0000	100 100 0000
Cook	Wheeling Township	Solid Waste Agency of Northern Cook Co.	Groot Industries Inc.
Glenview	Transfer Station (Active)	C. Brooke Beal	Fred Folkerts
	0310630059	2700 Patriot Blvd., Ste. 110	2500 Landmeier Road
		Glenview, IL 60026	Elk Grove Village, IL 60007
		847-724-9205	847-734-6400
0 1	Wilmotto Villana Vand	Village of Wilmotts	Village of Wilmotts
Cook	Wilmette Village Yard	Village of Wilmette	Village of Wilmette Ken Kennedy
Wilmette	(Active) 0313305030	Ken Kennedy 1200 Wilmette Ave.	1200 Wilmette Ave.
	001000000	Wilmette, IL 60091-0400	Wilmette, IL 60091-0400
		847-853-7581	847-853-7581

County Municipality	Facility Identification No.	Owner	Operator
Cook	Winnetka Municipal	Village of Winnetka, Public Works	Village of Winnetka, Public Works
Winnetka	Landscape Waste	Steven Saunders	Steven Saunders
	Transfer Facility (New)	510 Green Bay Road	510 Green Bay Road
	0313330001	Winnetka, IL 60093	Winnetka, IL 60093
	0313330001	847-716-3534	847-716-3534
DuPage	DuKane Transfer Facility	Groot Industries Inc.	Crown Recycling & Waste Services Inc
West Chicago	(Active)	Neil Andersen	Neil Andersen
•	0430905819	2500 Landmeier Road	2500 Landmeier Road
		Elk Grove Village, IL 60007	Elk Grove Village, IL 60007
		847-734-6400	847-734-6400
DuPage	DuPage Yard Waste	Midwest Compost LLC	Midwest Compost LLC
West Chicago	Transfer Station (Active)	Charles J. Murphy	Charles Murphy
	0430905794	1195 W. Washington St.	1195 W. Washington St.
		West Chicago, IL 60185	West Chicago, IL 60185
		630-876-8900	630-876-8900
Edgar	Paris Transfer Station	City of Paris	Ingrum Waste Disposal
Paris	(Active)	City Building	Scott Ingrum
1 0115	0458080003	Paris, IL 61944	501 Grandview Ave., P.O. Box 1088
	0438080003	•	·
		217-465-7601	Paris, IL 61944 217-465-3335
			211-400-0000
Henry	Kewanee Solid Waste	City of Kewanee	City of Kewanee
Kewanee	Transfer Station (Active)	Kip Spear	Kip Spear
	0730650023	401 E. Third St.	401 E. Third St.
		Kewanee, IL 61443	Kewanee, IL 61443
		309-852-2611	309-852-2611
Jefferson	Mt. Vernon Transfer	Continental Waste Industries of Illinois	Continental Waste Industries of Illinois
Mt. Vernon	Station (Active)	Inc.	Inc.
	0818100011	Gary Pearson	Gary Pearson
	(Improvements, 5-25-05)	1540 Landfill Road, P.O. Box 750	1540 Landfill Road, P.O. Box 750
		DeSoto, IL 62924	DeSoto, IL 62924
		618-867-2356	618-867-2356
IoDovices	Montgomery Trucking	Montgomory Trucking	Montgomery Trucking
JoDaviess		Montgomery Trucking	
Elizabeth	(Active)	Gordy Montgomery	Gordy Montgomery
	0850155009	929 Fulton St., P.O. Box 6081	929 Fulton St., P.O. Box 6081
		Galena, IL 61036	Galena, IL 61036
		815-777-0672	815-777-0672
Kane	Montgomery Landscape	Village of Montgomery, Public Works	Village of Montgomery, Public Works
Montgomery	Waste Collection Site	Dept.	Dept.
Monigonicity	(Active)	Mike Pubentz	Mike Pubentz
	0894690004	1300 S. Broadway	1300 S. Broadway
	0094090004		•
		Montgomery, IL 60538 630-896-1354	Montgomery, IL 60538 630-896-1354
		000 000 100 1	550 000 100-T
Kane	Waste Management-	Waste Management of Illinois Inc.	Waste Management of Illinois Inc.
Elburn	Elburn Transfer (Active)	Doug Hopkins	Doug Hopkins
	0898030004	1 N. 138 Linlar Dr.	1 N. 138 Linlar Dr.
		Elburn, IL 60119	Elburn, IL 60119
		630-232-4390	630-232-4390
Kane	Woodland RDF	Oak Brook Bank, Trust #8-1735	Waste Management of Illinois Inc.
South Elgin		Kathy Blumenthal or Adriana Rodek	Doug Hopkins
Journ Eigili	Landscape Waste	1400 W. 16th St.	
	Transfer Area (Active)		1031 E. Fabyan Parkway
	0894830005	Oak Brook, IL 60521 630-571-1050	Batavia, IL 60510 630-232-7664
		333 37 7 1000	550 202 1001
Kankakee	Apollo Disposal Service	Allied Waste Transportation Inc.	Allied Waste Transportation Inc.
Momence	Transfer Station (Active)	Ed Kalebich	John Larsen
	0910650003	120 E. Industrial Dr.	120 E. Industrial Dr.
		Momence, IL 60954	Momence, IL 60954
		815-472-3332	Montolico, IE Coco I

County Municipality	Facility Identification No.	Owner	Operator
Kankakee Bradley	United Disposal of Bradley Transfer Station (Active) 0910200013	United Disposal of Bradley Inc. Mike Watson 1000 E. Liberty, P.O. Box 179 Bradley, IL 60915 815-933-0081	United Disposal of Bradley Inc. Mike Watson 1000 E. Liberty, P.O. Box 179 Bradley, IL 60915 815-933-0017
Lake Lake Bluff	DK Transfer Station (Active) 0970750009 (Open, 10-1-02; new operator, 8-18-03)	Scott Byron & Co. Scott Byron 30088 N. Skokie Highway Lake Bluff, IL 60044 847-689-0266	DK Organics LLC David Gorter 725 N. Skokie Highway Lake Bluff, IL 60044 847-234-5499
Lake Highland Park	Highland Park LSW Transfer Station (Active) 0970500007	City of Highland Park, Public Services Center Bob McCraren, Facilities Manager 1150 Half Day Road Highland Park, IL 60035 847-432-0807	City of Highland Park, Public Services Center Bob McCraren, Facilities Manager 1150 Half Day Road Highland Park, IL 60035 847-432-0807
Lake Lake Forest	Lake Forest Transfer Facility (Active) 0970805082 (New operator, 8-18-03; seldom used)	City of Lake Forest 220 E. Deer Path Lake Forest, IL 60045 847-615-4218	DK Organics LLC David Gorter 725 N. Skokie Highway Lake Bluff, IL 60044 847-234-5499
Lake Deerfield	Land and Lakes/Wheeling LSW Transfer (New) 0978120004 (Open, 5-20-04)	Prairie Recreational Development Inc. James J. Cowhey, Jr. 123 N. Northwest Highway, P.O. Box 778 Park Ridge, IL 60068-0778 847-825-5000	Land and Lakes Yard Waste Reclamation Inc. James J. Cowhey, Jr. 123 N. Northwest Highway, P.O. Box 778 Park Ridge, IL 60068-0778 847-825-5000
Lake Lake Bluff	Land Restoration Products Transfer Station (Closed) 0970750013 (Closed, 1-15-03)	MBL Development Robert Lenzini 1950 Beverly Highland Park, IL 60035 847-634-9561	DK Recycling Systems Inc. Thomas Scheidt P.O. Box 412 Lake Bluff, IL 60044 847-234-5499
Lake Waukegan	Rocks-Ann Trucking Inc. (Active) 0971900053 (Open, 6-30-03)	State Bank of the Lakes Carolyn J. Blanchette 400 Lake St. Antioch, IL 60002-1406 630-223-0414	Rocks-Ann Trucking Inc. Ann Slayton 3030 10th St. Waukegan, IL 60085 847-249-9120
Lake Zion	Zion Municipal Transfer Station (Active) 0972005048 (Services only Zion)	City of Zion, Public Works Dept. Ron Colangelo or Charlie Fisher 2828 Sheridan Road Zion, IL 60099 847-746-4054	City of Zion, Public Works Dept. Ron Colangelo or Charlie Fisher 2828 Sheridan Road Zion, IL 60099 847-746-4054
Lee Dixon	Lee Co. Landfill LSW Transfer Facility (Active) 1030205110 (Open, 4-26-02)	Lee County Landfill Inc. Steve Smith 13832 S. Kostner Crestwood, IL 60445 708-824-3060	Lee County Landfill Inc. David Geier 1214 S. Bataan Road Dixon, IL 61021 815-288-4607
Logan Lincoln	Area Disposal Transfer Station (Active) 1078160001	Area Disposal Co. Ronald L. Edwards 4700 N. Sterling Ave., P.O. Box 9071 Peoria, IL 61612-9071 309-676-4893	Area Disposal Co. Ronald L. Edwards 4700 N. Sterling Ave., P.O. Box 9071 Peoria, IL 61612-9071 309-676-4893
Macon Decatur	Macon County Composting Facility (LSW Transfer Station) (New) 1150150066 (Open, 12-12-03)	Edward Larry Garver, Jr. 3455 N. Bearsdale Road Decatur, IL 62526 217-428-1039	Evans Recycling Inc. Rex D. Evans 1868 Midway Road Murrayville, IL 62668 217-882-2081

County Municipality	Facility Identification No.	Owner	Operator
Madison	Bethalto Waste Transfer	Village of Bethalto, Public Works	Village of Bethalto, Public Works
Bethalto	Facility (Active)	213 N. Prairie	213 N. Prairie
	1190150006	Bethalto, IL 62010	Bethalto, IL 62010
		618-377-8013	618-377-8013
Madison	Granite City Landscape	City of Granite City, City Hall	City of Granite City, Street Department
Granite City	Transfer (Active)	Rick Fancher	Rick Fancher
	1190405136	2000 Edison Ave.	2301 Adams St.
		Granite City, IL 62040 618-452-6214	Granite City, IL 62040 618-452-6222
Madison	Keller Excavating	Keller Construction Company Inc.	Keller Construction Company Inc.
Edwardsville	Transfer Station (Active,	Tom Lavelle/Dale V. Keller	Tom Lavelle/Dale V. Keller
Lawardoville	now inactive)	13 Cougar Dr.	13 Cougar Dr.
	1190255081	Glen Carbon, IL 62034	Glen Carbon, IL 62034
	(Open, 4-2-03)	618-656-0033	618-656-0033
Madison	Nameoki Township	Nameoki Township Highway Department	Nameoki Township Highway Departmen
Granite City	Transfer Station (Active)	Otis O'Brien	Otis O'Brien
,	1198130023	4250 Highway 162	4250 Highway 162
		Granite City, IL 62040	Granite City, IL 62040
		618-931-1290	618-931-1290
McHenry	Meyer Material Co. (MDC	Meyer Material Co.	Marengo Disposal Company
McHenry	Landscape Waste	Alan Miller	Greg York
•	Transfer Station) (New)	1819 Dot St.	1050 Greenlee St.
	1110600004	McHenry, IL 60050	Marengo, IL 60152
	(Open, 7-29-04)	•	815-568-7274
McHenry	Waste Mgt	Waste Management of Illinois Inc.	Waste Management - North/McHenry
McHenry	North/McHenry Transfer	Norm Lewis	Norm Lewis
	Station (Inactive)	2233 W. Highway 173	1713 S. Route 31
	1110605043	Antioch, IL 60002 847-395-2020	McHenry, IL 60050 847-395-2020
McLean Bloomington	American Disposal Services of Bloomington	American Disposal Services of Illinois Inc.	American Disposal Services of Illinois Inc.
3	Transfer Stn. (Active)	Rich DeYoung	Rich Kogler
	1138040002	745 McClintock Dr., Ste. 230	2112 W. Washington
		Burr Ridge, IL 60521	Bloomington, IL 61704
		708-449-1250	309-828-3383
McLean	Bloomington Bulk	City of Bloomington, Public Service	City of Bloomington, Public Service
Bloomington	Transfer Station (Active)	Department	Department
•	1130200073	Brian Brakebill	Brian Brakebill
		401 S. East St.	401 S. East St.
		Bloomington, IL 61701	Bloomington, IL 61701
		309-434-2220	309-434-2220
Peoria	Peoria City/County	Joint City and County of Peoria Solid	Waste Management of Illinois Inc.
Brimfield	Compost LSW Transfer	Waste Disposal Board	Steven R. Harenberg
	Station (New)	Stephen Van Winkle	11501 W. Cottonwood Road
	1438165005	419 Fulton St., Room 307	Brimfield, IL 61517
	(Open, 12-2-02)	Peoria, IL 61602 309-494-8800	309-565-4281
Door!s	Wigand Pasyaling 9		Wigand Dispess! Co
Peoria	Wigand Recycling &	Wigand Disposal Co.	Wigand Disposal Co.
Chillicothe	Transfer Facility (Active) 1430205031	Ronald L. Edwards 4700 N. Sterling Ave., P.O. Box 9071	Ronald L. Edwards 4700 N. Sterling Ave., P.O. Box 9071
	143020303 I	Peoria, IL 61612-9071	Peoria, IL 61612-9071
		309-676-4893	309-676-4893
Piatt	Monticello Transfer	City of Monticello	City of Monticello
Monticello	Station (Active)	Floyd L. Allsop	Floyd L. Allsop
	1478040003	210 N. Hamilton, P.O. Box 437	210 N. Hamilton, P.O. Box 437
		Monticello, IL 61856	Monticello, IL 61856

County Municipality	Facility Identification No.	Owner	Operator
Randolph	Randolph County	Larry Henderson	Continental Waste Industries of Illinois
•	Transfer Station (Active)	102 Patricia Lane	Inc.
Sparta	,		
	1570600020	Sparta, IL 62286	Gary Pearson
		N/A	1540 Landfill Road, P.O. Box 750
			DeSoto, IL 62924
			618-867-2356
Sangamon	Waste	Waste Management of Illinois Inc.	Waste Management of Illinois Inc.
Springfield	Management/Springfield	Roy Whittinghill	Roy Whittinghill
	Transfer Station (Active)	3000 E. Ash St.	3000 E. Ash St.
	1671200127	Springfield, IL 62703	Springfield, IL 62703
	107 1200 127	217-523-5498	217-523-5498
Shelby	Shelbyville Disposal	Shelbyville Disposal Service Inc.	Shelbyville Disposal Service Inc.
Shelbyville	Service Transfer Station	Marsha L. Grubb	Marsha L. Grubb
Choloyvillo	(Active)	West Route 16, P.O. Box 143	West Route 16, P.O. Box 143
	•		
	1738170003	Shelbyville, IL 62565	Shelbyville, IL 62565
		217-774-5625	217-774-5625
Warren	Monmouth Municipal	City of Monmouth, Public Works	City of Monmouth, Public Works
Monmouth	Transfer Station (Active)	Andrew Jackson	Andrew Jackson
	1878080001	100 E. Broadway	100 E. Broadway
		Monmouth, IL 61462	Monmouth, IL 61462
		309-734-2141	309-734-2141
Will	Banner - Western	Waste Management of Illinois Inc.	Waste Management of Illinois Inc.
Rockdale	Transfer & Recycling	Dean Van der Baan	Mark Batherson
	Center (Active)	1411 Opus Place, Suite 400	2100 Moen Ave.
	1970850012	Downers Grove, IL 60515	Rockdale, IL 60436
	1070000012	630-724-8400	815-423-5120
Will	Citiwaste Transfer	Citiwaste Inc.	Citiwaste Inc.
Joliet	Station (Active)	Gregory M. Kutschke	Gregory M. Kutschke
Ooliot	1978093002	808 S. Joliet St.	808 S. Joliet St.
	1976093002		
		Joliet, IL 60436	Joliet, IL 60436
		815-723-3200	815-723-3200
Will	E.C. Rizzi & Assoc.	Joan Tameling	E.C. Rizzi & Assoc. Inc.
Bolingbrook	(Active)	7500 S. Madison St.	31 W. 310 Schoger Drive
	1974155082	Willowbrook, IL 60521	Naperville, IL 60564
		630-323-7171	630-898-3333
Will	Land & Lakes/Willow	LaSalle Bank National Association	Land and Lakes Yard Waste Reclamation
Romeoville	Ranch (LSW) Transfer	Dorothy Denning	Inc.
	Station (Active)	2355 S. Arlington Heights Road	James J. Cowhey, Jr.
	1978030003	Arlington Heights, IL 60005	123 N. Northwest Highway, P.O. Box 778
		847-545-5480	
	(Open, 5-22-03)	047-343-3400	Park Ridge, IL 60068-0778 847-825-5000
Will	Waste Management-	Waste Management of Illinois Inc.	Waste Management of Illinois Inc.
Joliet	•	Mark Batherson	Mark Batherson
Jollet	Joliet Transfer Station		
	(Active)	2850 Mound Road	2850 Mound Road
	1970450096	Joliet, IL 60634	Joliet, IL 60436
		815-423-5120	815-423-5120
Will	Willow Ranch	LaSalle Bank National Association	Land and Lakes Yard Waste Reclamation
Romeoville	Composting Inc.	Dorothy Denning	Inc.
	Landscape Waste	2355 S. Arlington Heights Road	James J. Cowhey, Jr.
	Transfer Facility (Active)	Arlington Heights, IL 60005	123 N. Northwest Highway, P.O. Box 778
	1970100001	847-545-5480	Park Ridge, IL 60068-0778 847-825-5000
	(Open, 5-23-03)		
Williamson Marion	Ashalex Recycling C & D Transfer Station (New)	McVicker Farms Jim McVicker	McVicker Excavating Inc. Jim McVicker
Marion	1990555107	111 S. McVicker Dr.	111 S. McVicker Dr.
	(Open, 6-8-04)	Energy, IL 62933	Energy, IL 62933
	, ,	618-942-3880	618-942-3880

County Municipality	Facility Identification No.	Owner	Operator
Williamson Herrin	Herrin Solid Waste Transfer Station (Active) 1990400014 (New operator, 4-22-04)	City of Herrin Victor M. Ritter, Mayor 300 N. Park Ave. Herrin, IL 62948 618-942-6166	Allied Waste Transportation Inc. Ken Miller 716 Skyline Drive Marion, IL 62959 618-997-9561
Williamson Marion	Marion Transfer Station (Active) 1998560011	City of Marion Robert L. Butler, Mayor 100 Tower Square Plaza Marion, IL 62959 618-997-2592	Continental Waste Industries of Illinois Inc. Gary Pearson 1540 Landfill Road, P.O. Box 750 DeSoto, IL 62924 618-867-2356
Winnebago Roscoe	Waste Management/Rockford Transfer Station (Active) 2010400008	Waste Management of Wisconsin Inc. Richard L. Ancelet West 124 North, 8925 Boundary Road Menomonee Falls, WI 53051 262-251-4000	Waste Management of Rockford Gregory Kaminski 13125 N. 2nd St., P.O. Box 359 Roscoe, IL 61073 815-389-6180

Appendix G

Solid Waste Transfer Stations Ranked by Waste Received

2004

				-			
Transfer Station Name	Municipality	County	Tons	Tons Per Day ¹	Rank	Remarks	Page
Groot Industries/Chicago TS	Chicago	Cook	563,985	2,169	1		R2.44
Planet Recovery Transfer Station	Chicago	Cook	510,702	1,987	2	New building, 11-13-02	R2.68
Ravenswood Disposal Service TS	Chicago	Cook	369,600	1,400	3		R2.69
Hooker Street TS	Chicago	Cook	356,930	1,151	4	New name, 4-13-04	R2.49
Waste MgtMetro/Stickney TS	Stickney	Cook	356,599	1,176	5		R2.81
ARC Disposal & Recycling	Mt. Prospect	Cook	352,456	1,248	6		R2.24
Groen Waste Services/Crestwood TS	Crestwood	Cook	334,452	1,317	7		R2.43
Northwest Mat'l. Recov. & Recyc.	Chicago	Cook	334,250	1,301	8	New operator, 2-15-03	R2.64
Waste MgtNorthwest/Wheeling TS	Wheeling	Cook	325,690	1,188	9		R2.83
Wheeling Township Transfer Stn.	Glenview	Cook	311,986	1,199	10		R2.86
D & D Loop Transfer-Laflin	Chicago	Cook	305,547	1,189	11	AKA Loop Transfer-Lafli	nR2.33
Waste Management-Joliet TS	Joliet	Will	294,743	942	12		R2.80
Calumet Transfer Station	Chicago	Cook	279,960	1,089	13	AKA Liberty Waste	R2.28
West Cook Transfer Station	Forest View	Cook	275,000	1,100	14	•	R2.85
Midtown Transfer	Chicago	Cook	223,413	869	15		R2.60
Shred-All Recycling Systems TS	Chicago	Cook	206,254	803	16	Assoc. with SRS N. Lot	R2.74
Medill Mat'l. Recov. & Recyc.	Chicago	Cook	204,339	795	17	New operator, 5-22-03	R2.58
City Waste Transfer	Chicago	Cook	179,900	700	18		R2.31
34th Street Mat'l. Recov. & Recyc.	Chicago	Cook	167,975	654	19	New operator, 2-15-03	R2.21
Waste Management/Springfield TS	Springfield	Sangamon	165,000	500	20	, , , , , , , , , , , , , , , , , , , ,	R5.13
Loop Transfer - 64th Street	Chicago	Cook	163,374	636	21		R2.57
Liberty Waste/McCook Trans. Stn.	McCook	Cook	158,118	615	22		R2.56
Waste Management-Elburn	Elburn	Kane	154,580	0	23		R2.79
Waste MgtSo. Suburbs/Rec. Am.	Alsip	Cook	152,704	668	24		R2.84
Onyx Wst. Svs./Evanston Trans.	Evanston	Cook	150,000	650	25		R2.66
Northbrook Transfer Station	Northbrook	Cook	140,000	550	26		R2.63
SRS North Lot	Chicago	Cook	133,817	521	27	Assoc. with Shred-All	R2.75
Central Waste Services & Recycling Facility	Urbana	Champaign	90,150	335	28	Open, 12-17-03	R4.16
Banner-Western Trans. & Recyc.	Rockdale	Will	81,505	312	29	opo, oo	R2.25
Waste Management/Rockford TS	Roscoe	Winnebago	78,520	302	30		R1.19
Citiwaste Transfer Station	Joliet	Will	46,225	177	31		R2.30
MDI Environmental Systems TS #1	Lanark	Carroll	45,367	176	32		R1.14
Princeton Solid Waste Trans. Stn.	Princeton	Bureau	30,879	113	33	New Operator, 2004	R1.16
Apollo Disposal Service TS	Momence	Kankakee	29,112	115	34		R2.23
Harvey Transfer Station	Harvey	Cook	14,000	60	35	Open, 3-26-02	R2.46
DK Transfer Station	Lake Bluff	Lake	9,459	0	36	New operator, 8-18-03	R2.36
Kewanee Solid Waste Trans. Stn.	Kewanee	Henry	8,930	36	37	560.000, 6.10.00	R3.15
Wilmette Village Yard	Wilmette	Cook	8,550	225	38		R2.88
Waste Transfer & Mat'l. Recovery	Champaign	Champaign	8,000	31	39		R4.21
Peoria City/Co. Comp. LSW TS	Brimfield	Peoria	3,641	13	40	Open, 12-2-02	R3.17
CID Transfer Station	Chicago	Cook	3,149	74	41	New name, 5-20-04	R2.29
Glencoe Water Tower Site	Glencoe	Cook	1,912	0	42	Open, 9-26-02	R2.40
Monmouth Municipal Trans. Stn.	Monmouth	Warren	1,796	6	43	Opon, o 20 02	R3.16
Lee Co. LF LSW TF	Dixon	Lee	1,753	6	43	Open, 4-26-02	R1.13
Monticello Transfer Station	Monticello	Piatt	1,400	0	45	Opon, 1 20 02	R4.18
Winnetka Municipal LSW Trans.	Winnetka	Cook	1,330	7	46		R2.89
Meyer Material/MDC LSW TS	McHenry	McHenry	1,200	0	47	Open, 7-29-04	R2.59
Zion Municipal Trans. Stn.	Zion	Lake	1,195	0	48	Services only Zion	R2.91
Ashalex Recycling C & D TS	Marion	Williamson	1,193	1	46 49	Open, 6-8-04	R7.12
Keller Excavating TS	Edwardsville	Madison	91	1	50	Open, 4-2-03	R7.12 R6.14
Highland Park LSW Trans. Stn.	Highland Park	Lake	50	1	50 51	Open, 4-2-00	R0.14 R2.47
Nameoki Township Transfer Station	_		35	0	52		
mameoki rownship transfer Station	Granite City	Madison	33	U	52		R6.15

Transfer Station Name	Municipality	County	Tons	Tons Per Day ¹	Donk	Domorko	Dogo
Transfer Station Name	Municipality	County	Tons			Remarks	Page
American Disp. Serv. TS	Bloomington	McLean	N/A	N/A	N/A		R4.14
American Wood Recycling TS	Hoffman Estates	Cook	N/A	N/A	N/A		R2.22
Area Disposal Transfer Station	Lincoln	Logan	N/A	N/A	N/A		R5.10
Best Lawns Trans. Stn.	Streamwood	Cook	N/A	N/A	N/A		R2.26
Bethalto Waste Transfer Facility	Bethalto	Madison	N/A	N/A	N/A		R6.1′
Bloomington Bulk Transfer Station	Bloomington	McLean	N/A	N/A	N/A		R4.15
C & L LSW Trans. Stn.	Chicago Heights	Cook	N/A	N/A	N/A		R2.27
Cloverleaf Farms Transfer	Elgin	Cook	N/A	N/A	N/A		R2.32
Disposal Management Systems Inc.	DesPlaines	Cook	N/A	N/A	N/A	Open, 5-5-03	R2.3
DuKane Transfer Facility	West Chicago	DuPage	N/A	N/A	N/A		R2.3
DuPage Yard Waste Trans. Stn.	West Chicago	DuPage	N/A	N/A	N/A		R2.38
E.C. Rizzi & Assoc.	Bolingbrook	Will	N/A	N/A	N/A		R2.39
Evans Recycling Inc.	Quincy	Adams	N/A	N/A	N/A	Open, 3-21-03	R5.1
Granite City Landscape Transfer	Granite City	Madison	N/A	N/A	N/A		R6.13
Great Lakes Disposal Svs. TS	Blue Island	Cook	N/A	N/A	N/A	Used as recycling center	r R2.4
Greenwood Development	Maywood	Cook	N/A	N/A	N/A	Open, 5-6-03	R2.42
Groot Industries/McCook TS	McCook	Cook	N/A	N/A	N/A		R2.4
Herrin Solid Waste Trans. Stn.	Herrin	Williamson	N/A	N/A	N/A	New operator, 4-22-04	R7.1
Homewood Scavenger Service TS	East Hazel Crest	Cook	N/A	N/A	N/A	•	R2.4
JKS Ventures Inc.	Melrose Park	Cook	N/A	N/A	N/A		R2.5
Kucera Disposal Company	Cicero	Cook	N/A	N/A	N/A		R2.5
Lake Forest Transfer Facility	Lake Forest	Lake	N/A	N/A	N/A	New operator, 8-18-03	R2.5
Land & Lakes/Wheeling LSW	Deerfield	Lake	N/A	N/A	N/A	Open, 5-20-04	R2.5
Land & Lakes/Willow Ranch (LSW) TS	Romeoville	Will	N/A	N/A	N/A	Open, 5-22-03	R2.5
Macon County Composting LSW TS	Decatur	Macon	N/A	N/A	N/A	Open, 12-12-03	R4.1
Marion Transfer Station	Marion	Williamson	N/A	N/A	N/A	opon, 12 12 00	R7.1
Montgomery Landscape Wst. Coll.	Montgomery	Kane	N/A	N/A	N/A		R2.6
Montgomery Trucking	Elizabeth	JoDaviess	N/A	N/A	N/A		R1.1
Mr. K's Garden & Mat'l. Center TS	Park Ridge	Cook	N/A	N/A	N/A		R2.62
Mt. Vernon Transfer Station	Mt. Vernon	Jefferson	N/A	N/A	N/A	Improvements, 5-25-05	R7.1
Oak Forest Public Works	Oak Forest	Cook	N/A	N/A	N/A	Open, 5-2-03	R2.6
	Melrose Park	Cook	N/A	N/A	N/A	Open, 5-2-05	R2.6
Onyx Wst. Svs./Melrose Park Trans. Paris Transfer Station			N/A N/A	N/A	N/A		R4.19
	Paris	Edgar					
Randolph County Trans. Stn.	Sparta	Randolph	N/A	N/A	N/A	AKA Land Q Labor TO	R6.10
River Bend Prairie Recyc. & Trans.	Chicago	Cook	N/A	N/A	N/A	AKA Land & Lakes TS	R2.7
Riverdale Recycling	Riverdale	Cook	N/A	N/A	N/A	Onen 6 20 02	R2.7
Rocks-Ann Trucking Inc.	Waukegan	Lake	N/A	N/A		Open, 6-30-03	R2.7
Rolling Meadows Trans. Stn.	Rolling Meadows	Cook	N/A	N/A	N/A		R2.7
Savanna Solid Waste Trans. Stn.	Savanna	Carroll	N/A	N/A	N/A		R1.1
Shelbyville Disposal Service TS	Shelbyville	Shelby	N/A	N/A	N/A	0 46 46 5	R4.2
Star Disposal LSW Transfer Station	Park Forest	Cook	N/A	N/A	N/A	Open, 12-13-04	R2.7
Star Disposal Service TS	Park Forest	Cook	N/A	N/A	N/A	New Owner, 12-13-04	R2.7
United Disposal of Bradley TS	Bradley	Kankakee	N/A	N/A	N/A		R2.78
Wigand Recycl. & Trans. Facility	Chillicothe	Peoria	N/A	N/A	N/A		R3.1
Willow Ranch Composting Inc.	Romeoville	Will	N/A	N/A	N/A	Open, 5-23-03	R2.8
Woodland RDF LSW Trans.	South Elgin	Kane	N/A	N/A	N/A		R2.9
Totals			7,639,743	28,408			
ased upon 261 operating days per year							
ased upon 201 operating days per year a point and a point with a point and a point							

Landscape Waste Compost Facilities

Appendices H, I & J



Various grades of woodchips are collected, managed, and separated at BFI Modern Landfill Site #2 Compost Facility, Belleville. The public may purchase these soil amendments and landscape materials for their lawns and gardens.

Landscape Waste Compost Facility Owners and Operators Alphabetic by Facility

Compost Facility Name	Municipality	Owner	Operator :	Status	Page
Ashalex Recycling Compost Site ^a	Marion	McVicker Farms	McVicker Excavating Inc.	N	R7.16
BFI Modern Landfill CF Site #2 b	Belleville	BFI Waste Systems of N. America ¹	St. Louis Composting Inc.	Α	R6.17
Brickyard Disp. & Recy. Compost	Danville	Brickyard Disposal & Recycling Inc. 1	City of Danville	Α	R4.22
CDT Landfill Corp.	Joliet	CDT Landfill Corp.	CDT Landfill Corp.	Α	R2.92
Centralia Landscape & Waste Recyc. c	Centralia	City of Centralia, Public Works	City of Centralia, Public Works	IA	R6.18
Chicago Botanic Garden d	Glencoe	Cook County Forest Preserve Dist.	Chicago Botanic Garden	С	R2.93
Cottonwood Hills Compost Fac.	Marissa	Waste Management of Illinois Inc. ²	Waste Management of Illinois Inc. ²	IA	R6.19
Crystal Lake Composting	Crystal Lake	City of Crystal Lake, Engineering Dept	. City of Crystal Lake, Engineering Dept.	Α	R2.94
Decatur Compost Inc. a	Decatur	Decatur Compost Inc.	Decatur Compost Inc.	N	R4.23
DeKalb County Landfill	DeKalb	Waste Management of Illinois Inc. ²	Waste Management of Illinois Inc. ²	Α	R1.20
Dirksen Parkway Compost Facility	Springfield	Secretary of State, Physical Services	Secretary of State, Physical Services	Α	R5.14
DK-Lake Bluff	Lake Bluff	Village of Lake Bluff	DK Organics LLC	Α	R2.05
Freeport Municipal Landfill #4 e	Freeport	City of Freeport	City of Freeport	С	R1.21
Green Organics Inc.	Bristol	Aurora Blacktop Inc. 4	Green Organics Inc.	Α	R2.96
Harbor View Compost Facility	Chicago	Stony Island Reclamation Company	Land and Lakes Yd. Wst. Reclamation ³	i IA	R2.97
Hazel Crest Composting	Hazel Crest	Village of Hazel Crest	Village of Hazel Crest	Α	R2.98
James Park Leaf Compost	Evanston	City of Evanston	City of Evanston	Α	R2.99
Joyce Farms Recycling Inc.	Essex	Home Star Bank, Land Trust #883	Joyce Farms Recycling Inc.	Α	R2.100
Knox County Landfill Compost Site	Oneida	Knox County Landfill Dept.	Knox County Landfill Dept.	Α	R3.19
Lake Bluff Municipal #2 Compost Fac.	Lake Bluff	Village of Lake Bluff	DK Organics LLC	Α	R2.101
Lake Forest Recycling Center	Lake Forest	City of Lake Forest	DK Organics LLC	Α	R2.102
Land & Lakes #1 & #2	Chicago	MCM Land Co. ³	Land and Lakes Yard Waste Reclamation	on ³ A	R2.103
Land & Lakes/Wheeling	Deerfield	Prairie Recreational Development Inc.	Land and Lakes Yard Waste Reclamation	on ³ A	R2.104
Land & Lakes/Willow Ranch	Romeoville	LaSalle Bank National Association	Land and Lakes Yard Waste Reclamation	on ³ A	R2.105
LDK Compost ^f	Lake Bluff	MBL Development	DK Recycling Systems Inc.	С	R2.106
Macon County Composting Facility	Decatur	Edward Larry Garver, Jr.	Evans Recycling Inc.	Α	R4.24
Milam RDF	East St. Louis	Waste Management of Illinois Inc. 2	Waste Management of Illinois Inc. 2	Α	R6.20
Monmouth Municipal	Monmouth	City of Monmouth, Public Works	City of Monmouth, Public Works	Α	R3.20
Nashville Municipal	Nashville	City of Nashville	City of Nashville	Α	R6.21
New Earth	Carterville	Joseph Groskind	Joseph Groskind	Α	R7.17
Pekin Composting Facility	Pekin	D. J. Mahoney Inc.	City of Pekin	Α	R3.21
Peoria City/Co. LF #1 Compost Site	Brimfield	City of Peoria/County of Peoria	Waste Management of Illinois Inc. ²	Α	R3.22
Peru Municipal Landfill #2	Peru	City of Peru	City of Peru	Α	R1.22
Quincy Compost Facility ^g	Quincy	City of Quincy	City of Quincy	С	R5.15
Rockford Composting/Cherry Valley	Cherry Valley	City of Rockford	Rock River Disposal Services Inc.	Α	R1.23
Rockford Composting/Rockford	Rockford	Woodcycle Inc.	Rockford Composting Inc.	Α	R1.24
Roxana Landfill Compost Site	Roxana	Laidlaw Waste Systems Inc. 1	Laidlaw Waste Systems Inc. ¹	Α	R6.22
Salem Municipal Landfill #2	Salem	City of Salem, Public Works	City of Salem, Public Works	Α	R6.23
Starlight Drive-in Compost Facility	Kankakee	City of Kankakee, Public Works	City of Kankakee, Public Works	Α	R2.107

Compost Facility Name	Municipality	Owner	Operator	Status	Page
States Land Improve. LSW Processing	Ottawa	States Land Improvement Corp. ¹	States Land Improvement Corp. 1	Α	R1.25
Thelen Sand & Gravel #1	Antioch	Thelen Sand & Gravel	Thelen Sand & Gravel	Α	R2.108
Upper Rock Island County Landfill	East Moline	Upper Rock Island County Landfill ¹	Upper Rock Island County Landfill ¹	Α	R3.23
Urbana Municipal Landscape Recycling	Urbana	City of Urbana, Public Works Dept.	City of Urbana, Public Works Dept.	Α	R4.25
Van Drunen Farms	Momence	Edward Van Drunen	Edward Van Drunen	Α	R2.109
Waukegan LSW Compost Facility b	Waukegan	City of Waukegan, Public Works	City of Waukegan, Public Works	Α	R2.110
Willow Ranch Composting Facility	Romeoville	LaSalle Bank National Association	Land and Lakes Yard Waste Reclamat	ion ³ A	R2.111
Winnetka Municipal LF Compost	Winnetka	Village of Winnetka, Public Works	Village of Winnetka, Public Works	IA	R2.112
Owner/operator information:					
¹ A subsidiary of Allied Waste Industries	Inc.	² A subsidiary of Waste Management In	nc. Midwest ³ An affiliate of Land an	d Lakes	Co.
⁴ Co-owned with Undresser Corporation	, Bristol				
Site Information Footnotes:					
a. Open, 2004					
b. Open, 2003					
c. Site closed, 11-5-04, certificate of c	closure, 1-11-05				
d. Site closed in 2003; certificate of clo	osure, 7-7-03				

N = New

e. Certified closed, 1-9-04

Status:

Certificate of closure, 7-30-03

A = Active

Site closed in October 2002, certificate of closure, 1-31-03

C = Closed

IA = Inactive

Landscape Waste Compost Facility Owners and Operators Alphabetic by County

2			
County Municipality	Facility Identification No.	Owner	Operator
Adams	Quincy Compost	City of Quincy	City of Quincy
Quincy	Facility (Closed)	Rod Davis	Rod Davis
	0010650038	730 Maine St., Suite 215	730 Maine St., Suite 215
	(Certificate of closure,	Quincy, IL 62301	Quincy, IL 62301
	7-30-03)	217-430-9535	217-430-9535
Champaign	Urbana Municipal	City of Urbana, Public Works Dept.	City of Urbana, Public Works Dept.
Urbana	Landscape Recycling	Michael J. Brunk	Michael J. Brunk
	Center	706 S. Glover Ave.	706 S. Glover Ave.
	0198270001	Urbana, IL 61802-4427	Urbana, IL 61802-4427
		217-384-2393	217-384-2393
Coles	Coles County Landfill	Environmental Reclamation Co.	Environmental Reclamation Co.
Charleston	Compost Facility	Randy Salmich	Rich Galloway
Onanosion	(Closed)	P.O. Box 137	P.O. Box 137
	0298050007	Charleston, IL 61920	Charleston, IL 61920
	(Discontinued accepting	217-345-7404	217-345-7404
	waste in 2002)		
Cook	Chicago Botanic	Cook County Forest Preserve Dist.	Chicago Botanic Garden
Glencoe	Garden (Closed)	536 N. Harlem Ave.	Tom Nissly
	0310990003	River Forest, IL 60305	P.O. Box 400
	(Certified closed, 7-7-	847-835-8300	Glencoe, IL 60022
	03)		847-835-8300
Cook	Harbor View Compost	Stony Island Reclamation Company	Land and Lakes Yard Waste
Chicago	Facility (Inactive)	James J. Cowhey, Jr.	Reclamation Inc.
	0316000034 (Inactive in 2004)	123 N. Northwest Highway, P.O. Box 778 Park Ridge, IL 60068-0778	James J. Cowhey, Jr. 123 N. Northwest Highway, P.O. Box 778
	(mactive in 2004)	847-825-5000	Park Ridge, IL 60068-0778
		047 020 0000	847-825-5000
Cook	Hazel Crest	Village of Hazel Crest	Village of Hazel Crest
Hazel Crest	Composting (Active)	Robert L. Palmer	Timothy G. Fassnacht
	0311170002	3000 W. 170th Place	3000 W. 170th Place
	(Permit renewed, 5-11-	Hazel Crest, IL 60429	Hazel Crest, IL 60429
	04)	708-335-9600	708-335-9600
Cook	James Park Leaf	City of Evanston	City of Evanston
Evanston	Compost (Active)	David C. Jennings	Zeltee Edwards
	0310810013	2100 Ridge Ave.	2100 Ridge Ave.
		Evanston, IL 60201	Evanston, IL 60201
		847-328-2100	847-866-2922
Cook	Land & Lakes #1 & #2	MCM Land Co.	Land and Lakes Yard Waste
Chicago	Compost Facility	James J. Cowhey, Jr.	Reclamation Inc.
Omoago	(Active)	123 N. Northwest Highway, P.O. Box 778	James J. Cowhey, Jr.
	0316000005	Park Ridge, IL 60068-0778	123 N. Northwest Highway, P.O. Box 778
		847-825-5000	Park Ridge, IL 60068-0778
			847-825-5000
Cook	Winnetka Municipal	Village of Winnetka, Public Works	Village of Winnetka, Public Works
Winnetka	Landfill Compost	Steven M. Saunders	Steven M. Saunders
	Facility (Inactive)	510 Green Bay Road	510 Green Bay Road
	0313330001	Winnetka, IL 60093	Winnetka, IL 60093
		847-716-3534	847-716-3534

County	Facility		
Municipality		Owner	Operator
DeKalb DeKalb	DeKalb County Landfill Compost Facility (Active) 0378020001	Waste Management of Illinois Inc. Mike Wiersema 18370 Somonauk Road DeKalb, IL 60115-8738 815-758-6906	Waste Management of Illinois Inc. Mike Wiersema 18370 Somonauk Road DeKalb, IL 60115-8738 815-758-6906
Kankakee Essex	Joyce Farms Recycling Inc. (Active) 0910355001	Home Star Bank, Land Trust #883 Jacklene Sue Bruhn 222 North Industrial Drive Bradley, IL 60915 815-468-2265	Joyce Farms Recycling Inc. Patrick J. Joyce P.O. Box 129 Essex, IL 60935 815-426-2133
Kankakee Kankakee	Starlight Drive-in Compost Facility (Active) 0918045001	City of Kankakee, Dept. of Public Works Bert Dear 401 W. Oak Kankakee, IL 60901 815-933-8472	City of Kankakee, Dept. of Public Works Bert Dear 401 W. Oak Kankakee, IL 60901 815-933-8472
Kankakee Momence	Van Drunen Farms (Active) 0910655024 (Open, 9-29-03)	Edward Van Drunen 214 Mechanic Street Momence, IL 60954 815-472-3080	Edward Van Drunen 214 Mechanic Street Momence, IL 60954 815-472-3080
Kendall Bristol	Green Organics Inc. (Active) 0938010005	Aurora Blacktop Inc. ¹ David Leifheit 1065 Sand Ave. Montgomery, IL 60538 630-892-9389	Green Organics Inc. Joe Mazza 290 S. Main Place Carol Stream, IL 60188-2476 630-588-0993
Knox Oneida	Knox County Landfill Compost Site (Active) 0950600001 (Permit renewed, 11- 26-03)	Knox County Landfill Dept. Larry Larson 1361 W. Fremont St. Galesburg, IL 61401 309-341-0901	Knox County Landfill Dept. Larry Larson 1361 W. Fremont St. Galesburg, IL 61401 309-341-0901
Lake Lake Bluff	DK-Lake Bluff (Active) 0970750012 (New operator, 5-1-03)	Village of Lake Bluff Kent S. Street 40 E. Center Ave. Lake Bluff, IL 60044 847-234-0774	DK Organics LLC Thomas R. Scheidt 725 N. Skokie Highway Lake Bluff, IL 60044 847-234-5499
Lake Lake Bluff	Lake Bluff Municipal #2 Compost Facility (Active) 0970750002 (New operator, 5-1-03)	Village of Lake Bluff Kent S. Street 40 E. Center Ave. Lake Bluff, IL 60044 847-234-0774	DK Organics LLC Thomas R. Scheidt 725 N. Skokie Highway Lake Bluff, IL 60044 847-234-5499
Lake Lake Forest	Lake Forest Recycling & Compost Center (Active) 0970800005 (New operator, 5-1-03)	City of Lake Forest Tom Naatz 220 E. Deer Path Lake Forest, IL 60045 847-615-4218	DK Organics LLC Thomas R. Scheidt 725 N. Skokie Highway Lake Bluff, IL 60044 847-234-5499

County	Facility		
Municipality		Owner	Operator
Lake Deerfield	Land & Lakes/Wheeling (Active) 0978120004 (AKA Land & Lakes #5)	Prairie Recreational Development Inc. James J. Cowhey, Jr. 123 N. Northwest Highway, P.O. Box 778 Park Ridge, IL 60068-0778 847-825-5000	Land and Lakes Yard Waste Reclamation Inc. James J. Cowhey, Jr. 123 N. Northwest Highway, P.O. Box 778 Park Ridge, IL 60068-0778 847-825-5000
Lake Lake Bluff	LDK Compost (Closed) 0971250014 (Site closed, 10-02; certified closed, 1-31- 03)	MBL Development L. Robert Lenzini 200 Industrial Drive Lincolnshire, IL 60069 847-634-9561	DK Recycling Systems Inc. ² Thomas R. Scheidt 21 N. Skokie Highway 105 Lake Bluff, IL 60044 847-234-5499
Lake Waukegan	Waukegan Landscape Waste Compost Facility (Active) 0971905407 (Open, 4-28-03)	City of Waukegan, Dept. of Public Works William Johnston 1700 McAree Road Waukegan, IL 60085 847-360-0944	City of Waukegan, Dept. of Public Works William Johnston 1700 McAree Road Waukegan, IL 60085 847-360-0944
LaSalle Peru	Peru Municipal Landfill #2 Compost Facility (Active) 0990850002	City of Peru Stephen L. Kowalczyk 1727 4th Street Peru, IL 61354 815-223-2962	City of Peru Stephen L. Kowalczyk 1727 4th Street Peru, IL 61354 815-223-2962
LaSalle Ottawa	States Land Improvement LSW Processing and Composting Facility (Active) 0990800040	States Land Improvement Corp. Paul DeGroot P.O. Box 520 Ottawa, IL 61350 815-434-1808	States Land Improvement Corp. Mark Dykema P.O. Box 520 Ottawa, IL 61350 815-434-1808
Macon Decatur	Decatur Compost Inc. (New) 1150155553 (Open, 4-5-04)	Decatur Compost Inc. Don Roderick 3741 Bearsdale Road Decatur, IL 62526 217-877-7697	Decatur Compost Inc. Don Roderick 3741 Bearsdale Road Decatur, IL 62526 217-877-7697
Macon Decatur	Macon County Composting Facility (Active) 1150150066 (New operator, 12-12- 03)	Edward Larry Garver, Jr. 3455 N. Bearsdale Rd. Decatur, IL 62526 217-428-1039	Evans Recycling Inc. Rex D. Evans 1868 Midway Road Murrayville, IL 62668 217-882-2081
Madison Roxana	Roxana Landfill Compost Site 1190250011 (Permit renewed, 10-2- 03. Expansion, 3-8-04)	Laidlaw Waste Systems Inc. Jay Ross 4600 Cahokia Creek Road, P.O. Box 97 Roxana, IL 62084 618-656-6912	Laidlaw Waste Systems Inc. Jay Ross 4600 Cahokia Creek Road, P.O. Box 97 Roxana, IL 62084 618-656-6912
Marion Centralia	Centralia Landscape & Waste Recycling (Active, now closed) 1218020012 (Closed, 11-5-04, certificate of closure, 1- 11-05)	City of Centralia, Public Works Shirley Jones 222 S. Poplar St. Centralia, IL 62801 618-533-7640	City of Centralia, Public Works Shirley Jones 222 S. Poplar St. Centralia, IL 62801 618-533-7640

County Municipality	Facility Identification No.	Owner	Operator
Marion Salem	Salem Municipal Landfill #2 Compost Facility 1218130007 (Permit renewed, 6-15- 04)	City of Salem, Public Works Office John Pruden 101 S. Broadway Salem, IL 62881-1699 618-548-2222 Ext. 232	City of Salem, Public Works Office John Pruden 101 S. Broadway Salem, IL 62881-1699 618-548-2222 Ext. 232
McHenry Crystal Lake	Crystal Lake Composting (Active) 1110150034 (For City of Crystal Lake only)	City of Crystal Lake, Engineering Dept. Eric Lecuyer P.O. Box 597 Crystal Lake, IL 60039-0597 815-459-2020	City of Crystal Lake, Engineering Dept. Eric Lecuyer P.O. Box 597 Crystal Lake, IL 60039-0597 815-459-2020
McHenry Antioch	Thelen Sand & Gravel #1 (Active) 1114200001	Thelen Sand & Gravel Steve Thelen 28955 W. Route 173-B Antioch, IL 60002 847-395-3313	Thelen Sand & Gravel Steve Thelen 28955 W. Route 173-B Antioch, IL 60002 847-395-3313
Peoria Brimfield	Peoria City/County Landfill #1 Compost Site (Active) 1438165005	City of Peoria/County of Peoria, Solid Waste Disposal Board Stephen VanWinkle 419 Fulton St., Room 307 Peoria, IL 61602 309-494-8800	Waste Management of Illinois Inc. Steven R. Harenberg 11501 W. Cottonwood Road Brimfield, IL 61517 309-565-4281
Rock Island East Moline	Upper Rock Island County Landfill Compost Site #2 (Active) 1618100014 (Operating permit, 11-1-02)	Upper Rock Island County Landfill Inc. David Geier 17201 20th Ave. North, P.O. Box 159 East Moline, IL 61244 309-496-2396	Upper Rock Island County Landfill Inc. David Geier 17201 20th Ave. North, P.O. Box 159 East Moline, IL 61244 309-496-2396
Sangamon Springfield	Dirksen Parkway Compost Facility 1671200110 (Permit renewed, 9-8- 05)	Secretary of State, Physical Services Dave Rusciolelli Room 189, Howlett Building Springfield, IL 62756 217-782-6530	Secretary of State, Physical Services Dave Rusciolelli 107 1/2 E. Monroe Springfield, IL 62756 217-782-6530
St. Clair Belleville	BFI Modern Landfill Compost Facility Site #2 (Active) 1630100022 (Re-opened, 10-20-03 under new operator)	BFI Waste Systems of N. America Inc. Tim Curry 3521 Centerville Ave. Belleville, IL 62223 618-656-6912	St. Louis Composting Inc. Patrick Geraty, President 39 Old Elam Ave. Valley Park, MO 63088 636-861-3344
St. Clair Marissa	Cottonwood Hills Compost Facility (Inactive, now active) 1630755017 (Open, April, 2005)	Waste Management of Illinois Inc. Ernest H. Dennison 601 Madison Road East St. Louis, IL 62201 618-271-6788 Ext. 122	Waste Management of Illinois Inc. Ernest H. Dennison 601 Madison Road East St. Louis, IL 62201 618-271-6788 Ext. 122
St. Clair East St. Louis	Milam RDF Compost Facility Site #3 1630450001	Waste Management of Illinois Inc. Ernest H. Dennison 601 Madison Road East St. Louis, IL 62201 618-271-6788 Ext. 122	Waste Management of Illinois Inc. Ernest H. Dennison 601 Madison Road East St. Louis, IL 62201 618-271-6788 Ext. 122

_			
	Facility Identification No.	Owner	Operator
Stephenson Freeport	Freeport Municipal Landfill #4 Compost Facility (Closed) 1770200015 (Certified closed, 1-9- 04)	City of Freeport Shelly R. Griswold 230 W. Stephenson St. Freeport, IL 61032 815-235-8221	City of Freeport Shelly R. Griswold 230 W. Stephenson St. Freeport, IL 61032 815-235-8221
Tazewell Pekin	Pekin Composting Facility (Active) 1790600019 (Permit renewed, 9-1-04)	D. J. Mahoney Inc. Jerry Mahoney 14379 Illinois Route 29 Pekin, IL 61554 309-347-2874	City of Pekin, Mayor's Office Frank Mackaman 111 S. Capitol St. Pekin, IL 61554 309-477-2300
Vermilion Danville	Brickyard Disposal & Recycling Compost Facility 1838040029	Brickyard Disposal & Recycling Inc. Ken Samet 601 E. Brickyard Road, P.O. Box 985 Danville, IL 61834-0985 217-442-8139	City of Danville Timothy R. Smiley 17 W. Main St. Danville, IL 61832 217-431-2287
Warren Monmouth	Monmouth Municipal (Active) 1878080001 (Permit renewed, 1-27- 04)	City of Monmouth, Public Works Andrew Jackson 100 E. Broadway Monmouth, IL 61462 309-734-2141	City of Monmouth, Public Works Andrew Jackson 100 E. Broadway Monmouth, IL 61462 309-734-2141
Washington Nashville	Nashville Municipal Compost Facility 1890300009 (Permit renewed, 8-6- 02)	City of Nashville Mayor Raymond Kolweier 190 N. East Court St. Nashville, IL 62263 618-327-5058	City of Nashville Gary Winka 190 N. East Court St. Nashville, IL 62263 618-327-8918
Will Joliet	CDT Landfill Compost Facility (Active) 1978170005	CDT Landfill Corp. Dan Geiss 2851 Mound Road Joliet, IL 60436 815-741-0736	CDT Landfill Corp. Dan Geiss 2851 Mound Road Joliet, IL 60436 815-741-0736
Will Romeoville	Land & Lakes/Willow Ranch Compost Facility (Active) 1978030003	LaSalle Bank National Association, Trust #2624-EG Dorothy Denning 2355 S. Arlington Heights Road Arlington Heights, IL 60005 847-545-5480	Land and Lakes Yard Waste Reclamation Inc. James J. Cowhey, Jr. 123 N. Northwest Highway, P.O. Box 778 Park Ridge, IL 60068-0778 847-825-5000
Will Romeoville	Willow Ranch Composting Facility (Active) 1970100001	LaSalle Bank National Association, Trust #2624-EG Dorothy Denning 2355 S. Arlington Heights Road Arlington Heights, IL 60005 847-545-5480	Land and Lakes Yard Waste Reclamation Inc. James J. Cowhey, Jr. 123 N. Northwest Highway, P.O. Box 778 Park Ridge, IL 60068-0778 847-825-5000
Williamson Marion	Ashalex Recycling Compost Site (New) 1990555107 (Open, 9-1-04)	McVicker Farms James McVicker, Partner 111 S. McVicker Dr. Energy, IL 62933 618-942-3880	McVicker Excavating Inc. James McVicker, Partner 111 S. McVicker Dr. Energy, IL 62933 618-942-3880

County Municipality		Owner	Operator
Williamson Carterville	New Earth 1998520006 (Permit renewed, 7-30- 03)	Joseph Groskind 11189 Samuel Road Carterville, IL 62918 618-985-5007	Joseph Groskind 11189 Samuel Road Carterville, IL 62918 618-985-5007
Winnebago Cherry Valley	Rockford Composting Facility/Cherry Valley (Active) 2010301128 (Renewed, 7-27-04)	City of Rockford John Gessner 425 E. State St. Rockford, IL 61104-1014 815-967-5637	Rock River Disposal Services Inc. Tom Hilbert 5450 Wansford Way, Ste. 201B Rockford, IL 61109 815-381-5646
Winnebago Rockford	Rockford Composting/Rockford (Active) 2010300109 (New owner/operator & name, 2003)	Woodcycle Inc. IL dba Rockford Composting Inc. Robert Markam 111 E. 3rd St., Union Arcade Bldg., Ste. 515 Davenport, IA 52801 563-322-1783	Rockford Composting Inc. Hank Neblock 1800 S. Meridian Road Rockford, IL 61102 815-703-1165

Notes:

¹Co-owned with Undresser Corporation, Bristol ²DK Recycling Systems Inc. no longer exists

Appendix J


Landscape Waste Compost Facilities Ranked by Waste Received

2004

Thelen Sand & Gravel #1 F Compost Facility Site #3 Dyce Farms Recycling Inc. Land & Lakes/Wheeling Composting/Cherry Valley CDT Landfill Corp. Green Organics Inc. and & Lakes/Willow Ranch Dy/Co. LF #1 Compost Site DeKalb County Landfill County Composting Facility ana Landfill Compost Site Ranch Composting Facility	Belleville Antioch East St. Louis Essex Deerfield Cherry Valley Joliet Bristol Romeoville Brimfield Urbana DeKalb	St. Clair McHenry St. Clair Kankakee Lake Winnebago Will Kendall Will Peoria Champaign	53,775 53,521 36,405 30,950 27,499 25,375 20,282 19,602 13,597	1 2 3 4 5 6 7 8	Re-open, 10-20-03 AKA Land & Lakes #5 Permit renewed, 7-27-04	R6.17 R2.108 R6.20 R2.100 R2.104 R1.23 R2.92
F Compost Facility Site #3 Dyce Farms Recycling Inc. Land & Lakes/Wheeling Composting/Cherry Valley CDT Landfill Corp. Green Organics Inc. and & Lakes/Willow Ranch Dy/Co. LF #1 Compost Site DeKalb County Landfill County Composting Facility Cana Landfill Compost Site	East St. Louis Essex Deerfield Cherry Valley Joliet Bristol Romeoville Brimfield Urbana DeKalb	St. Clair Kankakee Lake Winnebago Will Kendall Will Peoria	36,405 30,950 27,499 25,375 20,282 19,602 13,597	3 4 5 6 7		R6.20 R2.100 R2.104 R1.23
coyce Farms Recycling Inc. Land & Lakes/Wheeling Composting/Cherry Valley CDT Landfill Corp. Green Organics Inc. and & Lakes/Willow Ranch cy/Co. LF #1 Compost Site cipal Landscape Recycling DeKalb County Landfill county Composting Facility cana Landfill Compost Site	Essex Deerfield Cherry Valley Joliet Bristol Romeoville Brimfield Urbana DeKalb	Kankakee Lake Winnebago Will Kendall Will Peoria	30,950 27,499 25,375 20,282 19,602 13,597	4 5 6 7		R2.100 R2.104 R1.23
Land & Lakes/Wheeling Composting/Cherry Valley	Deerfield Cherry Valley Joliet Bristol Romeoville Brimfield Urbana DeKalb	Lake Winnebago Will Kendall Will Peoria	27,499 25,375 20,282 19,602 13,597	5 6 7		R2.104 R1.23
Composting/Cherry Valley CDT Landfill Corp. Green Organics Inc. and & Lakes/Willow Ranch cy/Co. LF #1 Compost Site cipal Landscape Recycling DeKalb County Landfill county Composting Facility cana Landfill Compost Site	Cherry Valley Joliet Bristol Romeoville Brimfield Urbana DeKalb	Winnebago Will Kendall Will Peoria	25,375 20,282 19,602 13,597	6 7		R1.23
CDT Landfill Corp. Green Organics Inc. and & Lakes/Willow Ranch cy/Co. LF #1 Compost Site cipal Landscape Recycling DeKalb County Landfill county Composting Facility cana Landfill Compost Site	Joliet Bristol Romeoville Brimfield Urbana DeKalb	Will Kendall Will Peoria	20,282 19,602 13,597	7	Permit renewed, 7-27-04	
Green Organics Inc. and & Lakes/Willow Ranch cy/Co. LF #1 Compost Site cipal Landscape Recycling DeKalb County Landfill county Composting Facility cana Landfill Compost Site	Bristol Romeoville Brimfield Urbana DeKalb	Kendall Will Peoria	19,602 13,597			R2.92
and & Lakes/Willow Ranch cy/Co. LF #1 Compost Site cipal Landscape Recycling DeKalb County Landfill county Composting Facility cana Landfill Compost Site	Romeoville Brimfield Urbana DeKalb	Will Peoria	13,597	8		
cy/Co. LF #1 Compost Site cipal Landscape Recycling DeKalb County Landfill county Composting Facility cana Landfill Compost Site	Brimfield Urbana DeKalb	Peoria				R2.96
DeKalb County Landfill county Composting Facility cana Landfill Compost Site	Urbana DeKalb		44 440	9		R2.105
DeKalb County Landfill county Composting Facility cana Landfill Compost Site	DeKalb	Champaign	11,419	10		R3.22
ounty Composting Facility cana Landfill Compost Site			11,029	11		R4.25
ana Landfill Compost Site	.	DeKalb	10,598	12		R1.20
•	Decatur	Macon	9,144	13	New operator, 12-12-03	R4.24
Panch Composting Facility	Roxana	Madison	9,005	14	Expansion, 3-8-04	R6.22
varior composing racinty	Romeoville	Will	6,850	15		R2.111
. & Recy. Compost Facility	Danville	Vermilion	3,678	16		R4.22
lock Island County Landfill	East Moline	Rock Island	3,641	17	Operating permit, 11-1-02	R3.23
unty Landfill Compost Site	Oneida	Knox	3,628	18	Permit renewed, 11-26-03	R3.19
Pekin Composting Facility	Pekin	Tazewell	3,561	19	Permit renewed, 9-1-04	R3.21
e Forest Recycling Center	Lake Forest	Lake	3,519	20	New operator, 5-1-03	R2.102
Monmouth Municipal	Monmouth	Warren	3,471	21	Permit renewed, 1-27-04	R3.20
Crystal Lake Composting	Crystal Lake	McHenry	3,008	22	For Crystal Lake only	R2.94
Decatur Compost Inc.	Decatur	Macon	2,965	23	Open, 4-5-04	R4.23
ford Composting/Rockford	Rockford	Winnebago	2,928	24	New owner/operator, 2003	R1.24
Drive-in Compost Facility	Kankakee	Kankakee	2,345	25	·	R2.107
Hazel Crest Composting	Hazel Crest	Cook	2,236	26	Permit renewed, 5-11-04	R2.98
Van Drunen Farms	Momence	Kankakee	2,200	27	Open, 9-29-03	R2.109
gan LSW Compost Facility	Waukegan	Lake		28	·	R2.110
James Park Leaf Compost	Evanston	Cook	1,927	29		R2.99
· · · · · · · · · · · · · · · · · · ·		LaSalle				R1.25
•	Peru			31		R1.22
DK-Lake Bluff	Lake Bluff	Lake		32	New operator, 5-1-03	R2.95
New Earth	Carterville	Williamson	916	33	Permit renewed, 7-30-03	R7.17
m Municipal Landfill #2 CF	Salem	Marion				R6.23
•	Centralia		752		•	R6.18
ex Recycling Compost Site	Marion	Williamson	460	36		R7.16
	Lake Bluff	Lake	401	37	New operator, 5-1-03	R2.101
					•	R6.21
Municipal Compost Facility	Chicago	Cook	148	39	, -	R2.103
·	· ·		13		Permit renewed, 9-8-05	R5.14
Municipal Compost Facility	. 5	5	387,645		, -	
Municipal Compost Facility Land & Lakes #1 & #2						
Ja In F	Van Drunen Farms an LSW Compost Facility ames Park Leaf Compost mprove. LSW Processing Peru Municipal Landfill #2 DK-Lake Bluff New Earth Municipal Landfill #2 CF scape & Waste Recycling Recycling Compost Site unicipal #2 Compost Fac. unicipal Compost Fac. unicipal Compost Facility Land & Lakes #1 & #2 Parkway Compost Facility	Van Drunen Farms Momence an LSW Compost Facility Waukegan ames Park Leaf Compost Evanston Ottawa Peru Municipal Landfill #2 DK-Lake Bluff New Earth Carterville A Municipal Landfill #2 CF Salem Ceape & Waste Recycling Centralia CRecycling Compost Site Unicipal #2 Compost Fac. Unicipal Compost Fac. Unicipal Compost Facility Land & Lakes #1 & #2 Chicago Parkway Compost Facility Springfield	Van Drunen Farms Momence Kankakee an LSW Compost Facility Waukegan Lake ames Park Leaf Compost Evanston Cook mprove. LSW Processing Ottawa LaSalle Peru Municipal Landfill #2 Peru LaSalle DK-Lake Bluff Lake Bluff Lake New Earth Carterville Williamson Municipal Landfill #2 CF Salem Marion Scape & Waste Recycling Centralia Marion Recycling Compost Site Marion Williamson Unicipal #2 Compost Fac. Lake Bluff Lake Unicipal Compost Fac. Lake Bluff Washington Land & Lakes #1 & #2 Chicago Cook Parkway Compost Facility Springfield Sangamon	Van Drunen Farms Momence Kankakee 2,200 an LSW Compost Facility Waukegan Lake 1,993 ames Park Leaf Compost Evanston Cook 1,927 mprove. LSW Processing Ottawa LaSalle 1,530 Peru Municipal Landfill #2 Peru LaSalle 1,114 DK-Lake Bluff Lake Bluff Lake Bluff Lake 1,107 New Earth Carterville Williamson 916 Municipal Landfill #2 CF Salem Marion 830 scape & Waste Recycling Centralia Marion 752 K Recycling Compost Site Marion Williamson 460 unicipal #2 Compost Fac. Lake Bluff Lake 401 unicipal Compost Facility Nashville Washington 223 Land & Lakes #1 & #2 Chicago Cook 148 Parkway Compost Facility Springfield Sangamon 13	Van Drunen Farms Momence Kankakee 2,200 27 an LSW Compost Facility Waukegan Lake 1,993 28 ames Park Leaf Compost Evanston Cook 1,927 29 amprove. LSW Processing Ottawa LaSalle 1,530 30 Peru Municipal Landfill #2 Peru LaSalle 1,114 31 DK-Lake Bluff Lake Bluff Lake Bluff Lake Huffill #2 Peru Hunicipal Landfill #2 Peru Hunicipal Landfill #2 Peru LaSalle 1,107 32 New Earth Carterville Williamson 916 33 Municipal Landfill #2 CF Salem Marion 830 34 Scape & Waste Recycling Centralia Marion 752 35 K Recycling Compost Site Marion Williamson 460 36 Unicipal #2 Compost Fac. Lake Bluff Lake 401 37 Unicipal Compost Facility Nashville Washington 223 38 Land & Lakes #1 & #2 Chicago Cook 148 39 Parkway Compost Facility Springfield Sangamon 13 40	Van Drunen Farms Momence Kankakee 2,200 27 Open, 9-29-03 an LSW Compost Facility Waukegan Lake 1,993 28 Open, 4-28-03 ames Park Leaf Compost Evanston Cook 1,927 29 amprove. LSW Processing Ottawa LaSalle 1,530 30 Peru Municipal Landfill #2 Peru LaSalle 1,114 31 DK-Lake Bluff Lake Bluff Lake 1,107 32 New operator, 5-1-03 New Earth Carterville Williamson 916 33 Permit renewed, 7-30-03 Municipal Landfill #2 CF Salem Marion 830 34 Permit renewed, 6-15-04 scape & Waste Recycling Centralia Marion 752 35 Closed, 11-04; Cert. 1-05 K Recycling Compost Site Marion Williamson 460 36 Open, 9-1-04 unicipal #2 Compost Fac. Lake Bluff Lake 401 37 New operator, 5-1-03 unicipal Compost Facility Nashville Washington 223 38 Permit renewed, 9-8-05 Land & Lakes #1 & #2 Chicago Cook 148 39 Parkway Compost Facility Springfield Sangamon 13 40 Permit renewed, 9-8-05

Solid Waste Planning & Recycling

Appendices K, L & M



Poster by Adrienne Strohm, student, North Elementary School, Marshall, 2003-2004 Winner of Illinois EPA's School Poetry, Prose and Poster Contest for 5th and 6th graders.

Appendix K

Contact List for Solid Waste Planning And Recycling Alphabetic by County

County	Organization	Contact	Phone
Adams	Adams County Health Department	Mr. Leonard Schnellbecker	217-222-8440 Ext. 132
Alexander	Southern Five Regional Planning Commission	Ms. Crystal Davenport	618-634-2284
Bond	Bond County Health Department	Mr. Tom Melvin	618-664-1442 Ext. 149
Boone	Boone County Government	Mr. Kenneth Terrinoni	815-547-4770
Brown	Brown County Courthouse	Ms. Louise Huseman	217-225-3327
Bureau	Bureau County Courthouse	Ms. Kristine Donarski	815-875-2077
Calhoun	Calhoun County	Mr. Vince Tepen	618-576-2666
Carroll	JoDaviess/Carroll County Solid Waste Agency	Mr. Paul Hartman	815-273-2251
Cass	Cass County Courthouse	Mr. H.O. Brownback	217-476-8217
Champaign	Champaign County Administrative Services	Ms. Debra Busey	217-384-3776
Christian	Christian Co. Solid Waste Management Dept.	Mr. Joe Stepping	217-287-2334
Clark		Ms. Cathy Hayden	217-382-4207
Clay	Clay County Health Department	Mr. Bill Jay Bruce	618-662-4406
Clinton	Clinton County Health Department	Mr. Mike McMillan	618-594-2723
Coles	Coles Co. Reg. Planning and Devel. Commission	Mr. Jeff Lahr	217-348-0521
Cook		Mr. Raymond Akers Jr.	312-603-8217
COOK	Chicago Department of Streets and Sanitation	Mr. Christopher Suave	312-744-4616
	South Suburban Mayors and Managers Assoc.	Ms. Karen Hoffschmidt	708-206-1155
	Solid Waste Agency of Northern Cook County	Mr. C. Brooke Beal	847-724-9205
	West Cook County Solid Waste Agency	Mr. Jim Caporusso	708-450-0100 Ext. 254
Crawford	Ambraw Valley Solid Waste Management Agency	Mr. Richard A. Ralston	618-544-7045
Cumberland	Cumberland County Health Department	Mr. Josh McKinney	217-849-3211
DeKalb	·	•	815-748-2408
	DeKalb County Health Department	Ms. Christel Springmire Mr. Andrew L. Killian	
DeWitt	DeWitt County Courthouse	Ms. Amanda S. Minor	217-935-8391
Douglas	Douglas County Health Department		217-253-4137
DuPage	Department of Economic Development and Planning	Ms. Joy Hinz	630-407-6700 217-465-2212 Ext. 238
Edgar Edwards		Ms. Shannon Robison	
	Edwards County Solid Waste Mgt. Effingham County Health Department	Ms. Becky Alka Ms. Donna Overbeck	618-445-2818 217-342-9237
Effingham Fayette		Mr. Matthew Stroud	618-283-1044
Fayette	Fayette County Health Department Ford County Board	Mr. Gene May	217-304-1381
Franklin	Franklin County Courthouse	Mr. Keith Ward	618-439-4038
		Mr. Rex Still	309-647-1134 Ext. 229
Fulton Gallatin	Fulton County Health Department Egyptian Health Department	Mr. Danny January	618-272-4691
Greene	Greene County Board	Mr. David McGraw	217-589-4686
		Mr. Dean Reed	
Grundy	, ,		815-941-3214
Hamilton Hancock	Hamilton County Courthouse	Ms. Lovella Craddock Mr. Kenneth Nudd	618-643-2721 217-453-6502
Hardin	Hancock County Courthouse Hardin County Government	Ms. Mary Ellen Denton	618-287-2551
Henderson	Henderson County Courthouse	Mr. John M. Carrier	309-867-2780
	Henry County Zoning/Building Office	Mr. William J. Philhower	
Henry	Iroquois County Administrative Center	Mr. Brian Martell	309-937-3419 815-683-2905
Iroquois Jackson			618-684-3143 Ext. 136
	Jackson County Health Department Jasper County Highway Department	Mr. Bart Hagston Mr. Richard Patterson	618-783-2915
Jasper Jefferson	Jefferson County Health Department		
	Jersey County Administrative Offices	Mr. Gary Ashby Mr. David Isringhausen	618-244-7134 618-498-5571 Ext. 145
Jersey		_	
JoDaviess	JoDaviess/Carroll County Solid Waste Agency Southern Five Regional Planning Commission	Mr. Paul Hartman	815-273-2251 618-634-2284
Johnson		Ms. Crystal Davenport	
Kane	Kankakoo County Planning Dont	Mr. Gary Mielke	630-208-3841 815-037-2040 Evt 230
Kankakee	Kankakee County Planning Dept.	Ms. Donna Shehane	815-937-2940 Ext. 230
Kendall	Kendall County Health Department	Mr. Marlin Hartman	815-467-9201
Knox	Knox County Landfill Department	Mr. Larry Larson	309-341-0901
Lake	Solid Waste Agency of Lake County	Mr. Peter Adrian	847-336-9340 Ext. 3
LaSalle	LaSalle County Environmental Services and Development		815-434-8666
Lawrence	Ambraw Valley Solid Waste Management Agency	Mr. Richard A. Ralston	618-544-7045

County	Organization	Contact	Phone
Lee	Lee County	Mr. David Anderson	815-857-4141
Livingston	Livingston County Zoning Department	Mr. Charles T. Schopp	815-844-7741
Logan		Ms. Mitzi Rohlfs	217-732-9636
Macon	Macon County Solid Waste Management Dept.	Mr. Luis Perez, III	217-425-4512
Macoupin	Macoupin County	Mr. Richard Lounsbury	217-854-3717
Madison		Ms. Leah Dettmers	618-692-6200 Ext. 4666
Marion		Mr. Sam Nall	618-548-3868
Marshall	•	Ms. Cassie Jeffery	815-875-3396
Mason		Mr. James C. Griffin	309-543-6661
Massac		Ms. Crystal Davenport	618-634-2284
McDonough		Mr. Chad Braatz	309-837-3941
McHenry	McHenry County Planning & Development	Ms. Jean H. Niemann	815-334-4560
McLean	Ecology Action Center	Ms. Michelle Covi	309-454-3169
Menard	Menard County	Mr. Stephen T. Rozanski	217-632-5123
Mercer		Mr. Chad Braatz	309-837-3941
Monroe	Monroe-Randolph Bi-County Health Department	Mr. John Wagner	618-939-3871 Ext. 13
Montgomery	Montgomery Co. Coordinated Services Office	Ms. Christine Daniels	217-532-9577
Morgan	Morgan County Board of Commissioners	Mr. Dan Little	217-243-9404
Moultrie		Ms. Angie Hogan	217-728-4114
Ogle		Mr. Steve Rypkema	815-732-4020
Peoria		Ms. Karen Raithel	309-672-6932
Perry		Mr. Jon Gregory	618-357-3267
•	Piatt County Board	Mr. William John Lyons	217-578-3142
Pike	•	Ms. Jane Johnson	217-285-2331
Pope	Pope County Courthouse	Mr. Larry Richards	618-683-8101
Pulaski	Southern Five Regional Planning Commission	Ms. Crystal Davenport	618-634-2284
Putnam	Three County Recycling Program	Ms. Cassie Jeffery	815-875-3396
Randolph	Randolph County	Mr. Mike Springston	618-443-4127
Richland		Mr. Richard A. Ralston	618-544-7045
Rock Island	Rock Island County Solid Waste Mgt. Agency (RICWMA)		309-788-8925
Saline	Egyptian Health Department	Mr. Danny January	618-272-4691
Sangamon		Ms. Angela Harris	217-535-3100 Ext. 255
=	Schuyler County Courthouse	Mr. Brian Peak	217-322-3464
-	Scott County Courthouse	Mr. Robert Gary Barnett	217-742-5532
Shelby	-	Mr. George Frazier	217-774-4534
•	St. Clair County Health Department	Mr. Greg James	618-233-7769
Stark	·	Mr. Mike Bigger	309-695-6266
Stephenson	Stephenson County Board	Mr. John Blum	815-235-1129
Tazewell	Tazewell County Health Department	Mr. Ray Corey	309-925-5511 Ext. 226
Union	Southern Five Regional Planning Commission	Ms. Crystal Davenport	618-634-2284
Vermilion	Vermilion County Health Department	Ms. Lynn Wolgamot	217-431-2662 Ext. 249
Wabash	Wabash County Health Department	Ms. Marina Sample	618-263-3873
Warren	Tri-County Resource & Waste Mgt. Council	Mr. Chad Braatz	309-837-3941
Washington	Washington County Health Department	Ms. Jamie L. Guymon	618-327-3644
Wayne	Wayne County Health Department	Mr. Clark Griffith	618-842-5166
White	Egyptian Health Department	Mr. Danny January	618-272-4691
Whiteside	Whiteside County Public Works Dept.	Mr. Peter A. Petrowsky	815-772-7651
Will	Will Co. Land Use Dept.	Mr. Dean Olson	815-774-7891
Williamson	Williamson County Courthouse	Ms. Saundra Jent	618-997-1301 Ext. 100
Winnebago	Winnebago County Administration Building	Mr. Steve Chapman	815-987-2590
Woodford	Association for the Developmentally Disabled (ADDWC)	Mr. Roger Crow	309-467-3015
vvoodioid	, account of the postolophichtany bisables (Abbwe)	Rogor Olow	000 101 0010

Appendix L

Adoption Dates
And Updates for
Solid Waste
Management Plans
Alphabetic by County

County Organization Adopted Readopted De Date Ompleted Adams Adams Adams County Health Department 1-13-93 8-10-98 No Bond Bond County Health Department 2-2-95 1-2-96 1-2-91 2-2-10-11 Brown Two Rivers Regional County Operations 2-2-495 9-11-95 9-11-00 9-8-00 Brown Two Rivers Regional County Courtboose 61-305 61-300 61-300 61-300 Carboun Carboun Carboun Carboun 2-19-95 2-16-00 2-16-00 Carboun Carbound Carbound Carbound 2-19-95 9-11-95 9-11-00 9-8-00 Charpaign County Administrative Services 2-19-91 2-19-96 9-11-90 9-11-00 9-8-00 Clark County Health Department 7-12-96 9-11-95 9-11-00 9-9-00 Clark County Health Department 7-9-96 7-12-01 11-10-20 11-10-20 Clay Clay County Health Department 7-9-96 7-12-01 7-2-01 1-12-02			Origi	Original Plan		Plan Update
Alexander Southern Five Regional Planning Commission 4:20-94 9:20-95 12:09 12:00	County	Organization	<u> </u>		•	
Bond Bond County Health Department 2.7-96 1-2-96 1-2-91 12-101	Adams	Adams County Health Department	1-13-93	8-10-93	8-10-98	No
Bond Bond County Health Department 2.7-96 1-2-96 1-2-91 12-101	Alexander	·	4-20-94		9-20-99	No
Boone Boone County Covernment 223-95 223-90 12-10-01	Bond		2-7-95	1-2-96	1-2-01	2-7-01
Bureau Bureau Calunty Courthouse 6-13-96 6-6-01 4-5-01	Boone	•	2-23-95		2-23-00	12-10-01
Bureau Bureau Calunty Courthouse 6-13-96 6-6-01 4-5-01	Brown	Two Rivers Regional Council of Public Officials	2-14-95	9-11-95	9-11-00	9-8-00
Carroll Jobaviess/Carroll County Solid Waste Agency 2-16-95 2-16-90 2-16-90 2-16-90 2-16-90 2-16-90 2-16-90 2-16-90 2-16-90 2-16-96 11-95 9-11-00 9-8-90 Champaign Champaign County Administrative Services 2-19-91 10-11-94 10-11-96 11-19-96 11-19-96 11-19-96 10-12-90 10-1	Bureau		6-13-95		6-13-00	6-13-00
Cass Two Rivers Regional Council of Public Officials 2.27-95 9-11-95 9-11-90 99-80-96 11-19-96 Champaign Champaign County Administrative Services 2-19-94 10-11-94 10-11-99 11-19-96 Clark Chinstian Chistian Chistian 7-12-96 7-12-91 11-10-92 Clary Clary County Health Department 7-12-96 7-12-91 11-10-92 Clard Clard County Health Department 7-9-96 1-15-96 1-15-91 8-1-90 Coles Co. Reg. Planning and Devel. Cormission 7-9-96 5-7-90 10-60 10-60 Cook (CROCK) Coke Cope Dept. of Environmental Control 5-7-96 5-7-90 10-60 Cook (SWANCC) Chicago Department of Streets and Sanitation 3-25-92 3-25-97 12-1-97 Cook (SWANCC) Cold Waste Agency of Northern Cook County 4-10-91 N/A N/A Corbid Waste Agency of Northern Cook County 4-10-91 N/A N/A Combit Agency of Waste Agency of Northern Cook County 4-10-91 N/A N/A Combit Agen	Calhoun	Calhoun County	6-6-96		6-6-01	4-5-01
Champaign Champaign County Administrative Services 2.19-91 2.19-96 11-19-90 Christian Christian Co. Solid Waste Management Dept. 7-12-96 10-11-94 10-11-93 10-12-00 Clark County Health Department 7-9-96 7-9-01 7-02-03 Clinton County Health Department 3-29-95 1-15-96 7-9-01 No Cook Cook Co. Dept of Environmental Control 5-79-96 7-9-01 No Cook (SMMM) Cook Cook Co-Dept of Environmental Control 5-79-96 7-9-01 No Cook (SMMM) Chicago Department of Streets and Sanitation 3-25-92 3-25-97 12-1-97 Cook (SMMM) Solid Waste Agency of Northern Cook County 4-10-91 N/A N/A Cook (SWACSWA) Solid Waste Agency of Northern Cook County 4-10-91 1-79-96 1-8-97 5-3-90 Crawford Crawford Ambraw Valley Solid Waste Management Agency 6-18-92 9-17-92 6-18-97 5-3-90 Crawford Cumberland County Health Department 3-15-95 10-13-90 9-10-10 No Devalt Devi	Carroll	JoDaviess/Carroll County Solid Waste Agency	2-16-95		2-16-00	2-16-00
Christian Chri	Cass	Two Rivers Regional Council of Public Officials	2-27-95	9-11-95	9-11-00	9-8-00
Christian Chri	Champaign	Champaign County Administrative Services	2-19-91		2-19-96	11-19-96
Clay Clay County Health Department 7-9-96			7-12-94	10-11-94	10-11-99	10-12-00
Clinton Clinton County Health Department 3-20-95 1-16-96 1-15-01 8-1-01 Coles Coles Co. Rog. Planning and Davel. Commission 7-9-96 7-9-01 No Cock (Coles Co. Rog. Planning and Davel. Commission 5-7-96 5-7-00 10-6-00 (City of Chicago) Chicago Department of Streets and Sanitation 3-25-92 3-25-97 12-1-97 Cook (SWANCC) Solid Waste Agency of Northern Cook County 4-10-91 N/A N/A Cook (SWANCC) Solid Waste Agency of Northern Cook County 4-10-91 N/A N/A Cordword Ambraw Valley Solid Waste Agency 6-18-92 9-17-92 6-18-97 5-3-00 Cardword Ambraw Valley Solid Waste Agency 1-13-95 10-13-95 10-13-90 10-9-00 Cumberland Cumberland County Health Department 3-15-96 7-9-01 No DuPage Deville Deville County Health Department 1-17-95 9-14-95 9-14-00 5-17-01 DuPage Department of Economic Development and Planning 2-26-96 7-17-01 No 1-17-95 9-12-9	Clark	Clark County Health Department	7-12-96		7-12-01	1-11-02
Coles Coles Co. Reg. Planning and Devel. Commission 7.9-96 7.9-01 No Cook Co. Deb. Ed. Ternizommental Control 5.7-96 5.7-00 10-6-00 (City of Chicago) Chicago Department of Streets and Sanitation 3-25-92 3-25-97 12-1-97 Cook (SMMA) Soluth Suburban Mayors and Managers Assoc. 5-2-91 N/A N/A Cook (WCCSWA) West Cook County Solid Waste Agency 6-18-92 9-17-92 6-18-97 5-3-00 Crawford Ambraw Valley Solid Waste Agency 6-18-92 9-17-92 6-18-97 5-3-00 Cumberland Cumberland County Health Department 7-9-96 7-9-01 No DeValla DeVallad County Health Department 7-9-96 7-9-01 No DeVallad DeVallad Devalum Health Department 1-17-95 9-14-95 9-14-90 DuPage Department of Economic Development and Planning 2-28-91 1-17-01 No Edwards Edwards County Health Department 1-17-96 7-17-01 No Edwards County Good Edwards County Health Department 12-19-99 <t< td=""><td>Clay</td><td>Clay County Health Department</td><td>7-9-96</td><td></td><td>7-9-01</td><td>7-02-03</td></t<>	Clay	Clay County Health Department	7-9-96		7-9-01	7-02-03
Cook Cook Co. Dept. of Environmental Control 5-7-96 5-7-00 10-6-00 (City of Chicago) Chicago Department of Streets and Sanitation 3-25-92 3-25-97 121-97 Cook (SWANCC) Solid Waste Agency of Northern Cook County 4-10-91 N/A N/A Cook (SWANCCW) West Cook County Solid Waste Agency 6-18-92 9-17-92 6-18-97 5-3-00 Cumberland Cumberland County Health Department 7-9-96 7-9-96 7-9-01 No DeWitt DeWitt County Courthouse 1-12-95 9-14-95 9-14-00 5-17-01 Duaglas Douglas County Health Department 1-17-95 9-14-95 9-14-00 5-17-01 Duaglas Douglas County Health Department 1-17-95 9-14-95 9-14-00 5-17-01 Duaglas Douglas County Health Department 1-17-95 9-0-05 1-17-01 No Edyar Edyar County Beard 1-17-95 9-0-20-5 1-17-01 No Edwards County Board 1-17-95 9-12-95 9-12-00 1-17-01	Clinton	Clinton County Health Department	3-20-95	1-15-96	1-15-01	8-1-01
City of Chicago Chicago Department of Streets and Sanitation 3-25-92 3-25-97 12-1-97 Cook (SSMMA) South Suburban Mayors and Managers Assoc. 5-2-91 N/A N/A	Coles	Coles Co. Reg. Planning and Devel. Commission	7-9-96		7-9-01	No
Cook (SSMANA) South Suburban Mayors and Managers Assoc. 5-2-91 N/A N/A Cook (WCGSWANC) Solid Waste Agency of Northern Cook County 4-10-91 N/A N/A Cook (WCGSWA) West Cook County Solid Waste Magency 6-18-92 9-17-92 6-18-97 5-3-00 Crawford Ambraw Valley Solid Waste Management Agency 1-13-95 10-13-95 10-13-00 10-6-00 Cumberland Cumberland County Health Department 3-15-95 3-15-00 4-19-00 DeKalb DeKalb Dekalb County Health Department 1-12-95 9-14-95 9-14-00 5-17-01 DeWitt DeWitt County Courthouse 1-12-95 9-14-95 9-14-00 5-17-01 Dugar Department of Economic Development and Planning 2-26-91 9-20-95 9-20-00 1-17-01 DuPage Edyar County Health Department 7-17-96 7-17-01 No Edyar Edgar County Health Department 12-19-94 12-19-99 12-22-99 Edyar Edgar Sounty Solid Waste Mgt. 6-3-96 6-3-96 7-17-01 No Edyar Edgar Sou	Cook	•	5-7-96		5-7-00	10-6-00
Cook (SSMANA) South Suburban Mayors and Managers Assoc. 5-2-91 N/A N/A Cook (WCGSWANC) Solid Waste Agency of Northern Cook County 4-10-91 N/A N/A Cook (WCGSWA) West Cook County Solid Waste Magency 6-18-92 9-17-92 6-18-97 5-3-00 Crawford Ambraw Valley Solid Waste Management Agency 1-13-95 10-13-95 10-13-00 10-6-00 Cumberland Cumberland County Health Department 3-15-95 3-15-00 4-19-00 DeKalb DeKalb Dekalb County Health Department 1-12-95 9-14-95 9-14-00 5-17-01 DeWitt DeWitt County Courthouse 1-12-95 9-14-95 9-14-00 5-17-01 Dugar Department of Economic Development and Planning 2-26-91 9-20-95 9-20-00 1-17-01 DuPage Edyar County Health Department 7-17-96 7-17-01 No Edyar Edgar County Health Department 12-19-94 12-19-99 12-22-99 Edyar Edgar Sounty Solid Waste Mgt. 6-3-96 6-3-96 7-17-01 No Edyar Edgar Sou	(City of Chicago)	Chicago Department of Streets and Sanitation	3-25-92		3-25-97	12-1-97
Cook (WCCSWA) West Cook County Solid Waste Agency 6-18-92 9-17-92 6-18-97 5-3-00 Crawford Ambraw Valley Solid Waste Management Agency 1-13-95 10-13-95 10-13-00 10-6-00 Cumberland Cumb Health Department 7-9-96 7-9-01 No DeWitt DeWitt County Courthouse 1-12-95 9-14-95 9-14-90 9-14-00 5-17-01 Douglas Douglas Douglac County Health Department 1-17-95 9-20-95 9-20-90 1-17-01 DuPage Department of Economic Development and Planning 2-26-91 2-26-96 11-12-96 Edgar Edgar County Health Department 12-19-94 2-26-96 11-12-96 Edward Edwards Edwards County Bould Waste Mgt. 6-3-96 6-3-01 5-29-01 Effingham Effingham County Health Department 12-19-94 12-19-99 12-22-99 Fayette Fayette County Health Department 12-19-94 12-19-99 12-22-99 Ford Cort County Board 1-17-95 9-12-95 9-12-90 No Franklin			5-2-91		N/A	N/A
Crawford Cumberland Ambraw Valley Solid Waste Management Agency 1-13-95 10-13-95 10-13-90 10-6-00 Cumberland Cumberland County Health Department 7-9-96 7-9-01 No DeWitt DeWitt Deward County Health Department 3-15-95 3-15-00 4-19-00 DeWitt Douglas Deuglas County Health Department 1-12-95 9-14-95 9-14-00 5-17-01 DuPage Department of Economic Development and Planning Edgar County Health Department 1-17-95 9-20-95 9-20-00 1-17-01 Edwards Edwards Edwards County Solid Waste Mgt. 6-3-96 6-3-01 5-29-01 1-17-96 1-12-96 1-12-99 1-22-299 Edwards Edwards County Solid Waste Mgt. 6-3-96 6-3-01 5-29-01 1-12-99 1-22-299 1-22-299 1-22-299 1-22-299 1-22-291 1-22-90 1-22-291 1-22-90 1-22-291 1-22-291 1-22-291 1-22-291 1-22-291 1-22-291 1-22-291 1-22-291 1-22-291 1-22-291 1-22-291 1-22-291 1-22-291 1-22-291 1-22-39 1-22-39 1-22-39 1-22-39 1-22-39	Cook (SWANCC)	Solid Waste Agency of Northern Cook County	4-10-91		N/A	N/A
Crawford Cumberland Ambraw Valley Solid Waste Management Agency 1-13-95 10-13-95 10-13-90 10-6-00 Cumberland Cumberland County Health Department 7-9-96 7-9-01 No DeWitt DeWitt Deward County Health Department 3-15-95 3-15-00 4-19-00 DeWitt Douglas Deuglas County Health Department 1-12-95 9-14-95 9-14-00 5-17-01 DuPage Department of Economic Development and Planning Edgar County Health Department 1-17-95 9-20-95 9-20-00 1-17-01 Edwards Edwards Edwards County Solid Waste Mgt. 6-3-96 6-3-01 5-29-01 1-17-96 1-12-96 1-12-99 1-22-299 Edwards Edwards County Solid Waste Mgt. 6-3-96 6-3-01 5-29-01 1-12-99 1-22-299 1-22-299 1-22-299 1-22-299 1-22-291 1-22-90 1-22-291 1-22-90 1-22-291 1-22-291 1-22-291 1-22-291 1-22-291 1-22-291 1-22-291 1-22-291 1-22-291 1-22-291 1-22-291 1-22-291 1-22-291 1-22-291 1-22-39 1-22-39 1-22-39 1-22-39 1-22-39	Cook (WCCSWA)	West Cook County Solid Waste Agency	6-18-92	9-17-92	6-18-97	5-3-00
Cumberland DeKalb Cumberland County Health Department 7-9-96 7-9-01 No DeWalb DeWitt DeWitt DeWitt County Health Department 3-15-95 3-15-00 4-19-00 DeWitt DeWitt DeWitt County Health Department 1-12-95 9-14-95 9-14-00 5-17-01 Douglas Douglas County Health Department 1-17-95 9-20-95 9-20-00 1-17-01 DuPage Edgar Edgar County Health Dept 7-17-96 7-17-10 No Edwards Edwards County Solid Waste Mgt. 6-3-96 6-3-01 5-29-01 Effingham Effingham County Health Department 12-19-94 12-19-99 12-22-99 Fayette Fayette County Health Department 12-13-94 12-13-99 12-23-99 Ford Ford County Board 1-17-95 9-12-95 9-12-00 No Franklin Franklin County Courthouse 8-20-95 8-20-00 11-20-01 Fulton Fulton County Health Department 7-13-95 7-13-00 11-9-00 Greene Gene County Board 6-12-96 6-12-01 12-6-01 Greene Gounty Board 6-12-96 6-12-01 12-6-01 <td< td=""><td>, , ,</td><td></td><td>1-13-95</td><td>10-13-95</td><td>10-13-00</td><td>10-6-00</td></td<>	, , ,		1-13-95	10-13-95	10-13-00	10-6-00
DeKalb DeKalb County Health Department 3-15-95 3-15-00 4-19-00 DeWitt DeWitt County Courthouse 1-12-95 9-14-95 9-14-00 5-17-01 Douglas Douglas County Health Department 1-17-95 9-20-95 9-20-00 1-17-01 DuPage Department of Economic Development and Planning 2-26-91 2-26-96 11-12-96 Edgar Edgar County Health Dept 7-17-96 7-17-01 No Edwards Cetwards County Solid Waste Mgt. 6-3-96 6-3-01 5-29-01 Effingham Effingham County Health Department 12-19-94 12-19-99 12-22-99 Fayette Fayette County Health Department 12-13-94 12-13-99 12-23-99 Ford Ford County Board 1-17-95 9-12-95 9-12-00 No Franklin Franklin County Courthouse 8-20-95 9-12-95 9-12-00 No Franklin Franklin County Courthouse 8-20-95 7-9-01 7-13-01 Gallatin Egyptian Health Department 7-13-95 7-13-00 <td>Cumberland</td> <td></td> <td>7-9-96</td> <td></td> <td>7-9-01</td> <td>No</td>	Cumberland		7-9-96		7-9-01	No
DeWitt DeWitt County Courthouse 1-12-95 9-14-95 9-14-00 5-17-01 Douglas Douglas County Health Department 1-17-95 9-20-95 9-20-00 1-17-01 Buyang Dupartment of Economic Development and Planning 2-26-96 11-12-96 11-12-96 Edwards Edwards County Health Dept. 7-17-96 7-17-01 No Edwards Edwards County Solid Waste Mgt. 6-3-96 6-3-01 5-29-01 Effingham Edingham County Health Department 12-19-99 12-29-99 12-29-99 Fayette Fayette County Health Department 12-13-94 12-13-99 12-22-99 Ford Ford County Board 1-17-95 9-12-95 9-12-00 No Franklin County Doard 1-17-95 9-12-95 9-12-00 No Franklin County Doard 1-17-95 9-12-95 9-12-00 No Franklin Fulton County County Counthouse 8-20-95 7-9-01 7-13-01 Gallatin Egytian Health Department 7-13-95 7-13-00	DeKalb	•	3-15-95		3-15-00	4-19-00
Douglas Douglas County Health Department 1-17-95 9-20-95 9-20-00 1-17-01 DuPage Department of Economic Development and Planning 2-26-91 2-26-96 11-12-96 Edgar County Health Dept 7-17-96 7-17-96 7-17-91 No Edwards Edwards County Solid Waste Mgt. 6-3-96 6-3-01 5-29-01 Effingham Effingham County Health Department 12-19-94 12-19-99 12-22-99 Fayette Fayette County Health Department 12-13-94 12-19-99 12-23-99 Ford Ford County Board 1-17-95 9-12-95 9-12-00 No Franklin Franklin County Courthouse 8-20-95 8-20-00 11-20-01 Fulton Fulton County Health Department 7-9-96 7-9-01 7-13-01 Gallatin Egyptian Health Department 7-13-95 7-13-00 11-9-00 Greene County Board 6-12-96 6-15-93 6-15-98 6-9-98 Hamilton Hamilton County Courthouse No No No No <tr< td=""><td>DeWitt</td><td></td><td>1-12-95</td><td>9-14-95</td><td>9-14-00</td><td>5-17-01</td></tr<>	DeWitt		1-12-95	9-14-95	9-14-00	5-17-01
DuPage Department of Economic Development and Planning 2-26-91 2-26-96 11-12-96 Edgar County Health Dept. 7-17-96 7-17-01 No Edwards Edwards County Health Department 6-3-96 6-3-01 5-29-01 Effingham Effingham County Health Department 12-19-94 12-19-99 12-22-99 Fayette Fayette County Health Department 12-13-94 12-13-99 12-3-99 Ford Ford County Board 1-17-95 9-12-95 9-12-00 No Franklin Franklin County Courthouse 8-20-95 9-12-95 9-12-00 No Franklin Egyptian Health Department 7-9-96 7-9-01 7-13-01 7-13-01 Gallatin Egyptian Health Department 7-13-95 7-13-00 11-9-00 Greene Greene County Board 6-12-96 6-12-01 12-6-01 Grundy Grounty Office of Solid Waste Mgt. 11-10-92 6-15-93 6-15-98 6-9-98 Hamilton Hamilton County Courthouse No No No No No No Hancock Hancock County Courthouse 7-17-91 7-17-96 No No No Hardin Hardin County Courthouse 9-13-94 9-6-94 9-6-99 3-17-99 Henderson Henderson County Courthouse 9-13-94 9-6-94 9-6-99 3-17-99 Henderson Henderson County Courthouse 9-13-94 9-1-96 4-8-97 Jackson County Health Department 8-14-96 8-14-01 8-8-01 Jasper County Highway Department 12-10-91 12-10-96 4-8-97 Jackson County Health Department 12-14-94 12-14-99 10-5-99 Jefferson Differson County Health Department 12-14-94 9-9-94 9-9-99 No Kane Kane County Dept. of Environmental Mgt. 11-10-92 11-10-97 3-10-98 Kankakee Kankakee Kankakee County Planning Commission 4-20-94 9-9-94 9-9-99 No Kane Kane County Health Department 6-19-96 6-19-01 11-21-01 Knox Knox County Landfill Department 6-19-96 6-19-01 11-21-01 Lake Solid Waste Agency of Lake County 9-13-94 9-1-96 9-13-94 9-1-96 9-13-94 9-1-96 9-13-94 9-1-96 9-13-94 9-1-96 9-13-94 9-1-96 9-13-94 9-1-96 9-13-94 9-1-96 9-13-94 9-1-96 9-13-94 9-1-96 9-13-94 9-1-96 9-13-94 9-1-96 9-13-94 9-1-96 9-13-94 9-1-96 9-13-94 9-1-9	Douglas			9-20-95		
Edgar Edgar County Health Dept. 7-17-96 7-17-01 No Edwards Edwards County Solid Waste Mgt. 6-3-96 6-3-01 5-29-01 Effingham Effingham County Health Department 12-19-94 12-19-99 12-22-99 Fayette Fayette County Health Department 12-13-94 12-13-99 12-3-99 Ford Ford County Board 1-17-95 9-12-95 9-12-00 No Franklin Franklin County Courthouse 8-20-95 8-20-00 11-20-01 Fulton Flutton County Health Department 7-9-96 7-9-01 7-13-01 Gallatin Egyptian Health Department 7-13-95 7-13-00 11-9-00 Greene Greene County Board 6-12-96 6-12-01 12-6-01 Grundy Grundy County Office of Solid Waste Mgt. 11-10-92 6-15-93 6-15-98 6-9-98 Hamilton Hamilton County Courthouse 7-17-91 7-17-96 No Hardin County Courth Courthouse 7-17-91 7-17-96 No Hardin County Courthouse 9-13-94 <td>_</td> <td></td> <td>2-26-91</td> <td></td> <td></td> <td>11-12-96</td>	_		2-26-91			11-12-96
Edwards Edwards County Solid Waste Mgt. 6-3-96 6-3-01 5-29-01 Effingham Effingham County Health Department 12-19-94 12-19-99 12-22-99 Fayette Fayette County Health Department 12-13-94 12-13-99 12-3-99 Ford Ford County Board 1-17-95 9-12-95 9-12-00 No Franklin Franklin County Courthouse 8-20-95 8-20-00 11-20-01 Fulton Fulton County Health Department 7-9-96 7-9-01 7-13-01 Gallatin Egyptian Health Department 7-13-95 7-13-00 11-9-00 Greene Greene County Board 6-12-96 6-12-01 12-6-01 Greene Greene County Board 6-12-96 6-15-98 6-9-98 Hamilton Hamilton County Outhouse No No No No Hancock Hancock County Courthouse 7-17-91 7-17-96 No Henderson County Goverment 4-20-94 9-6-94 9-6-99 3-17-99 Henderson County Zoning/Building Office			7-17-96		7-17-01	No
Effingham Effingham County Health Department 12-19-94 12-19-99 12-22-99 Fayette Fayette County Health Department 12-13-94 12-13-99 12-3-99 Ford Ford County Board 1-17-95 9-12-95 9-12-00 No Franklin Franklin County Courthouse 8-20-95 8-20-00 11-20-01 Fulton Fluthor County Health Department 7-9-96 7-9-01 7-13-01 Gallatin Egyptian Health Department 7-13-95 7-13-00 11-9-00 Greene Greene County Board 6-12-96 6-12-01 12-6-01 Grundy Grundy County Office of Solid Waste Mgt. 11-10-92 6-15-93 6-15-98 6-9-98 Hamilton Hamilton County County Courthouse No No No No No Hancock Hancock County Courthouse 7-17-91 7-17-96 No No Hardin Hardin County Government 4-20-94 9-6-94 9-6-99 3-17-99 Henderson Henderson County Courthouse 9-13-94 9	_	·	6-3-96		6-3-01	5-29-01
Fayette Fayette County Health Department 12-13-94 12-13-99 12-3-99 Ford Ford County Board 1-17-95 9-12-95 9-12-00 No Franklin Franklin County Courthouse 8-20-95 8-20-00 11-20-01 Fulton Fulton County Health Department 7-9-96 7-9-01 7-13-01 Gallatin Egyptian Health Department 7-13-95 7-13-00 11-9-00 Greene Greene County Board 6-12-96 6-15-93 6-15-98 6-998 Hamilton Grundy County Office of Solid Waste Mgt. 11-10-92 6-15-93 6-15-98 6-998 Hamilton County Courthouse No No No No No Harcock Hancock County Courthouse 7-17-91 7-17-96 No Hardin Hardin County Government 4-20-94 9-6-94 9-6-99 3-17-99 Henderson Henderson County Courthouse 9-13-94 9-6-94 9-6-99 3-17-99 Iroquois Iroquois Zounty Administrative Center 10-13-92 10-13-97	Effingham		12-19-94		12-19-99	12-22-99
Ford Ford County Board 1-17-95 9-12-95 9-12-00 No Franklin Franklin County Courthouse 8-20-95 8-20-00 11-20-01 Fulton Fulton County Health Department 7-9-96 7-9-01 7-13-01 Gallatin Egyptian Health Department 7-13-95 7-13-00 11-9-00 Greene Greene County Board 6-12-96 6-12-01 12-6-01 Grundy Grundy County Office of Solid Waste Mgt. 11-10-92 6-15-93 6-15-98 6-9-98 Hamilton Hamilton County Courthouse No No No No Hardin County Courthouse 7-17-91 7-17-96 No Hardin County Government 4-20-94 9-6-94 9-6-99 3-17-99 Henderson Henderson County Courthouse 9-13-94 9-6-94 9-6-99 3-17-99 Henderson Henderson County Zoning/Building Office 10-13-92 10-13-92 10-13-92 10-13-97 5-12-98 Iroquois Iroquois County Administrative Center 12-10-91 2-10-96			12-13-94			12-3-99
Franklin Franklin County Courthouse 8-20-95 8-20-00 11-20-01 Fulton Fulton County Health Department 7-9-96 7-9-01 7-13-01 Gallatin Egyptian Health Department 7-13-95 7-13-00 11-9-00 Greene Greene County Board 6-12-96 6-12-01 11-9-00 Grundy Grundy County Office of Solid Waste Mgt. 11-10-92 6-15-93 6-15-98 6-9-98 Hamilton Hamilton County Courthouse No No No No Hancock Hancock County Government 4-20-94 9-6-94 9-6-99 3-17-99 Henderson Henderson County Government 4-20-94 9-6-94 9-6-99 3-17-99 Hendry Henderson County Courthouse 9-13-94 9-6-99 3-17-99 Hendry Hendry County County Zoning/Building Office 10-13-92 10-13-97 5-12-98 Iroquois Iroquois County Administrative Center 12-10-91 12-10-96 4-8-97 Jackson Jackson County Health Department 8-14-96 8-14-01 <td></td> <td>· · · · · · · · · · · · · · · · · · ·</td> <td>1-17-95</td> <td>9-12-95</td> <td>9-12-00</td> <td>No</td>		· · · · · · · · · · · · · · · · · · ·	1-17-95	9-12-95	9-12-00	No
Fulton Fulton County Health Department 7-9-96 7-9-01 7-13-01 Gallatin Egyptian Health Department 7-13-95 7-13-00 11-9-00 Greene Greene County Board 6-12-96 6-12-01 12-6-01 Grundy Grundy County Office of Solid Waste Mgt. 11-10-92 6-15-93 6-15-98 6-9-98 Hamilton Hamilton County Courthouse No No No No Hancock Hancock County Courthouse 7-17-91 7-17-96 No Hardin Hardin County Government 4-20-94 9-6-94 9-6-99 3-17-99 Henderson Henderson County Courthouse 9-13-94 9-6-94 9-6-99 3-17-99 Henny Henny County Zoning/Building Office 10-13-92 10-13-97 5-12-98 Iroquois Iroquois County Administrative Center 12-10-91 12-10-96 4-8-97 Jasper County Health Department 8-12-96 8-14-01 8-8-01 Jefferson Jefferson County Health Department 8-12-96 8-12-01 12-10-01	Franklin		8-20-95		8-20-00	11-20-01
Greene Greene County Board 6-12-96 6-12-01 12-6-01 Grundy Grundy County Office of Solid Waste Mgt. 11-10-92 6-15-93 6-15-98 6-9-98 Hamilton Hamilton County Courthouse No No No No Hardin Hancock County Courthouse 7-17-91 7-17-96 No Hardin County County Courthouse 9-13-94 9-6-94 9-6-99 3-17-99 Henderson Henderson County Courthouse 9-13-94 9-6-94 9-6-99 3-17-99 Henderson Charling County Courthouse 9-13-94 9-6-94 9-6-99 3-17-99 Henderson County Courthouse 9-13-94 9-6-94 9-6-99 3-17-99 Henderson County Courthouse 9-13-94 9-13-99 4-4-00 Henry County Zoning/Building Office 10-13-92 10-13-97 5-12-98 Iroquois County Administrative Center 12-10-91 12-10-96 4-8-97 Jackson County Health Department 8-14-96 8-14-01 8-8-01 Jasper County Highway Department 8-12-96	Fulton	Fulton County Health Department	7-9-96		7-9-01	7-13-01
Greene Greene County Board 6-12-96 6-12-01 12-6-01 Grundy Grundy County Office of Solid Waste Mgt. 11-10-92 6-15-93 6-15-98 6-9-98 Hamilton Hamilton County Courthouse No No No No Hardin Hancock County Courthouse 7-17-91 7-17-96 No Hardin County Courthouse 9-13-94 9-6-94 9-6-99 3-17-99 Henderson Henderson County Courthouse 9-13-94 9-6-94 9-6-99 3-17-99 Henderson Charlin Strative County Courthouse 9-13-94 9-6-94 9-6-99 3-17-99 Henderson County Courthouse 9-13-94 9-13-99 4-4-00 Henry County Courthouse 10-13-92 10-13-97 5-12-98 Iroquois County Administrative Center 12-10-91 12-10-96 4-8-97 Jackson County Health Department 8-14-96 8-14-01 8-8-01 Jasper County Highway Department 12-14-94 12-14-99 10-5-99 Jefferson County Health Department 8-12-96 8-12-01	Gallatin	Egyptian Health Department	7-13-95		7-13-00	11-9-00
Grundy Grundy County Office of Solid Waste Mgt. 11-10-92 6-15-93 6-15-98 6-9-98 Hamilton Hamilton County Courthouse No No No No Hancock Hancock County Courthouse 7-17-91 7-17-96 No Hardin Hardin County Government 4-20-94 9-6-94 9-6-99 3-17-99 Henderson Henderson County Courthouse 9-13-94 9-13-99 4-4-00 Henderson Henderson County Administrative Center 10-13-92 10-13-97 5-12-98 Iroquois Iroquois County Health Department 8-14-96 8-14-01 8-8-01 Jasper Jasper County Health Department 8-12-96 8-12-01 12-10-01 Jersey Jersey County Administrative Offices <td>Greene</td> <td>Greene County Board</td> <td>6-12-96</td> <td></td> <td>6-12-01</td> <td></td>	Greene	Greene County Board	6-12-96		6-12-01	
Hamilton Hamilton County Courthouse No No No Hancock Hancock County Courthouse 7-17-91 7-17-96 No Hardin Hardin County Government 4-20-94 9-6-94 9-6-99 3-17-99 Henderson Henderson County Courthouse 9-13-94 9-13-99 4-4-00 Henry Henry County Zoning/Building Office 10-13-92 10-13-97 5-12-98 Iroquois Iroquois County Administrative Center 12-10-91 12-10-96 4-8-97 Jackson Jackson County Health Department 8-14-96 8-14-01 8-8-01 Jasper Jasper County Highway Department 12-14-94 12-14-99 10-5-99 Jefferson Jefferson County Health Department 8-12-96 8-12-01 12-10-01 Jersey Jersey County Administrative Offices 6-11-96 6-11-01 No JoDaviess JoDaviess Joarroll County Solid Waste Agency 2-14-95 2-14-00 2-16-00 Johnson Southern Five Regional Planning Commission 4-20-94 9-9-94 9-9-99 N	Grundy		11-10-92	6-15-93	6-15-98	6-9-98
Hancock Hancock County Courthouse 7-17-91 7-17-96 No Hardin Hardin County Government 4-20-94 9-6-94 9-6-99 3-17-99 Henderson Henderson County Courthouse 9-13-94 9-13-99 4-4-00 Henry Henry County Zoning/Building Office 10-13-92 10-13-97 5-12-98 Iroquois Iroquois County Administrative Center 12-10-91 12-10-96 4-8-97 Jackson Jackson County Health Department 8-14-96 8-14-01 8-8-01 Jasper Jasper County Highway Department 12-14-94 12-14-99 10-5-99 Jefferson Jefferson County Health Department 8-12-96 8-12-01 12-10-01 Jersey Jersey County Administrative Offices 6-11-96 6-11-01 No JoDaviess JoDaviess/Carroll County Solid Waste Agency 2-14-95 2-14-00 2-16-00 Johnson Southern Five Regional Planning Commission 4-20-94 9-9-94 9-9-99 No Kane Kane County Dept. of Environmental Mgt. 11-10-92 11-10-97 3-10-98 Kendall Kendall County Health Department 5-16-95 5-16-00 7-1-00	Hamilton					
Hardin Hardin County Government 4-20-94 9-6-94 9-6-99 3-17-99 Henderson Henderson County Courthouse 9-13-94 9-13-99 4-4-00 Henry Henry County Zoning/Building Office 10-13-92 10-13-97 5-12-98 Iroquois Iroquois County Administrative Center 12-10-91 12-10-96 4-8-97 Jackson Jackson County Health Department 8-14-96 8-14-01 8-8-01 Jasper Jasper County Highway Department 12-14-94 12-14-99 10-5-99 Jefferson Jefferson County Health Department 8-12-96 8-12-01 12-10-01 Jersey Jersey County Administrative Offices 6-11-96 6-11-01 No JoDaviess JoDaviess/Carroll County Solid Waste Agency 2-14-95 2-14-00 2-16-00 Johnson Southern Five Regional Planning Commission 4-20-94 9-9-94 9-9-99 No Kane Kane County Dept. of Environmental Mgt. 11-10-92 11-10-97 3-10-98 Kankakee Kankakee County Planning Dept. 10-12-93			7-17-91			No
Henderson Henderson County Courthouse 9-13-94 9-13-99 4-4-00 Henry Henry County Zoning/Building Office 10-13-92 10-13-97 5-12-98 Iroquois Iroquois County Administrative Center 12-10-91 12-10-96 4-8-97 Jackson Jackson County Health Department 8-14-96 8-14-01 8-8-01 Jasper Jasper County Highway Department 12-14-94 12-14-99 10-5-99 Jefferson Jefferson County Health Department 8-12-96 8-12-01 12-10-01 Jersey Jersey County Administrative Offices 6-11-96 6-11-01 No JoDaviess JoPaviess/Carroll County Solid Waste Agency 2-14-95 2-14-00 2-16-00 Johnson Southern Five Regional Planning Commission 4-20-94 9-9-94 9-9-99 No Kane Kane County Dept. of Environmental Mgt. 11-10-92 11-10-97 3-10-98 Kankakee Kankakee County Planning Dept. 10-12-93 8-8-95 8-8-00 8-1-00 Kendall Kendall County Landfill Department 5-16-95 </td <td>Hardin</td> <td>•</td> <td>4-20-94</td> <td>9-6-94</td> <td>9-6-99</td> <td>3-17-99</td>	Hardin	•	4-20-94	9-6-94	9-6-99	3-17-99
Henry Henry County Zoning/Building Office 10-13-92 10-13-97 5-12-98 Iroquois Iroquois County Administrative Center 12-10-91 12-10-96 4-8-97 Jackson Jackson County Health Department 8-14-96 8-14-01 8-8-01 Jasper Jasper County Highway Department 12-14-94 12-14-99 10-5-99 Jefferson Jefferson County Health Department 8-12-96 8-12-01 12-10-01 Jersey Jersey County Administrative Offices 6-11-96 6-11-01 No JoDaviess JoDaviess/Carroll County Solid Waste Agency 2-14-95 2-14-00 2-16-00 Johnson Southern Five Regional Planning Commission 4-20-94 9-9-94 9-9-99 No Kane Kane County Dept. of Environmental Mgt. 11-10-92 11-10-97 3-10-98 Kankakee Kankakee County Planning Dept. 10-12-93 8-8-95 8-8-00 8-1-00 Kendall Kendall County Health Department 5-16-95 5-16-00 7-1-00 Knox Knox County Landfill Department 6-19-96		Henderson County Courthouse			9-13-99	
IroquoisIroquois County Administrative Center12-10-9112-10-964-8-97JacksonJackson County Health Department8-14-968-14-018-8-01JasperJasper County Highway Department12-14-9412-14-9910-5-99JeffersonJefferson County Health Department8-12-968-12-0112-10-01JerseyJersey County Administrative Offices6-11-966-11-01NoJoDaviessJoDaviess/Carroll County Solid Waste Agency2-14-952-14-002-16-00JohnsonSouthern Five Regional Planning Commission4-20-949-9-949-9-99NoKaneKane County Dept. of Environmental Mgt.11-10-9211-10-973-10-98KankakeeKankakee County Planning Dept.10-12-938-8-958-8-008-1-00KendallKendall County Health Department5-16-955-16-007-1-00KnoxKnox County Landfill Department6-19-966-19-0111-21-01LakeSolid Waste Agency of Lake County9-12-899-1-919-1-969-13-94	Henry					
JacksonJackson County Health Department8-14-968-14-018-8-01JasperJasper County Highway Department12-14-9412-14-9910-5-99JeffersonJefferson County Health Department8-12-968-12-0112-10-01JerseyJersey County Administrative Offices6-11-966-11-01NoJoDaviessJoDaviess/Carroll County Solid Waste Agency2-14-952-14-002-16-00JohnsonSouthern Five Regional Planning Commission4-20-949-9-949-9-99NoKaneKane County Dept. of Environmental Mgt.11-10-9211-10-973-10-98KankakeeKankakee County Planning Dept.10-12-938-8-958-8-008-1-00KendallKendall County Health Department5-16-955-16-007-1-00KnoxKnox County Landfill Department6-19-966-19-0111-21-01LakeSolid Waste Agency of Lake County9-12-899-1-919-1-969-13-94	•		12-10-91			4-8-97
JasperJasper County Highway Department12-14-9412-14-9910-5-99JeffersonJefferson County Health Department8-12-968-12-0112-10-01JerseyJersey County Administrative Offices6-11-966-11-01NoJoDaviessJoDaviess/Carroll County Solid Waste Agency2-14-952-14-002-16-00JohnsonSouthern Five Regional Planning Commission4-20-949-9-949-9-99NoKaneKane County Dept. of Environmental Mgt.11-10-9211-10-973-10-98KankakeeKankakee County Planning Dept.10-12-938-8-958-8-008-1-00KendallKendall County Health Department5-16-955-16-007-1-00KnoxKnox County Landfill Department6-19-966-19-0111-21-01LakeSolid Waste Agency of Lake County9-12-899-1-919-1-969-13-94	·		8-14-96		8-14-01	8-8-01
Jefferson Jefferson County Health Department Jersey Jersey County Administrative Offices JoDaviess JoDaviess/Carroll County Solid Waste Agency Johnson Southern Five Regional Planning Commission Kane Kane County Dept. of Environmental Mgt. Kankakee Kankakee County Planning Dept. Kendall Kendall County Health Department Knox County Landfill Department Solid Waste Agency of Lake County 8-12-96 6-11-96 6-11-01 No 2-14-95 2-14-00 2-16-00 4-20-94 9-9-94 9-9-99 No 11-10-97 3-10-98 8-8-95 8-8-00 8-1-00 7-1-00 6-19-96 6-19-01 11-21-01	Jasper	·	12-14-94		12-14-99	
Jersey Jersey County Administrative Offices 6-11-96 6-11-01 No JoDaviess JoDaviess/Carroll County Solid Waste Agency 2-14-95 2-14-00 2-16-00 Johnson Southern Five Regional Planning Commission 4-20-94 9-9-94 9-9-99 No Kane Kane County Dept. of Environmental Mgt. 11-10-92 11-10-97 3-10-98 Kankakee Kankakee County Planning Dept. 10-12-93 8-8-95 8-8-00 8-1-00 Kendall Kendall County Health Department 5-16-95 5-16-00 7-1-00 Knox Knox County Landfill Department 6-19-96 6-19-01 11-21-01 Lake Solid Waste Agency of Lake County 9-13-94	•	. , , , ,				
JoDaviess JoDaviess/Carroll County Solid Waste Agency 2-14-95 2-14-00 2-16-00 Johnson Southern Five Regional Planning Commission 4-20-94 9-9-94 9-9-99 No Kane Kane County Dept. of Environmental Mgt. 11-10-92 11-10-97 3-10-98 Kankakee Kankakee County Planning Dept. 10-12-93 8-8-95 8-8-00 8-1-00 Kendall Kendall County Health Department 5-16-95 5-16-00 7-1-00 Knox Knox County Landfill Department 6-19-96 6-19-01 11-21-01 Lake Solid Waste Agency of Lake County 9-12-89 9-1-91 9-1-96 9-13-94	Jersey					
Johnson Southern Five Regional Planning Commission 4-20-94 9-9-94 9-9-99 No Kane Kane County Dept. of Environmental Mgt. 11-10-92 11-10-97 3-10-98 Kankakee Kankakee County Planning Dept. 10-12-93 8-8-95 8-8-00 8-1-00 Kendall Kendall County Health Department 5-16-95 5-16-00 7-1-00 Knox Knox County Landfill Department 6-19-96 6-19-01 11-21-01 Lake Solid Waste Agency of Lake County 9-12-89 9-1-91 9-1-96 9-13-94						
Kane Kane County Dept. of Environmental Mgt. 11-10-92 11-10-97 3-10-98 Kankakee Kankakee County Planning Dept. 10-12-93 8-8-95 8-8-00 8-1-00 Kendall Kendall County Health Department 5-16-95 5-16-00 7-1-00 Knox Knox County Landfill Department 6-19-96 6-19-01 11-21-01 Lake Solid Waste Agency of Lake County 9-12-89 9-1-91 9-1-96 9-13-94				9-9-94		
Kankakee Kankakee County Planning Dept. 10-12-93 8-8-95 8-8-00 8-1-00 Kendall Kendall County Health Department 5-16-95 5-16-00 7-1-00 Knox Knox County Landfill Department 6-19-96 6-19-01 11-21-01 Lake Solid Waste Agency of Lake County 9-12-89 9-1-91 9-1-96 9-13-94						
Kendall Kendall County Health Department 5-16-95 5-16-00 7-1-00 Knox Knox County Landfill Department 6-19-96 6-19-01 11-21-01 Lake Solid Waste Agency of Lake County 9-12-89 9-1-91 9-1-96 9-13-94				8-8-95		
KnoxKnox County Landfill Department6-19-966-19-0111-21-01LakeSolid Waste Agency of Lake County9-12-899-1-919-1-969-13-94				, <u>-</u> 30		
Lake Solid Waste Agency of Lake County 9-12-89 9-1-91 9-1-96 9-13-94		·				
,				9-1-91		
	LaSalle	LaSalle County Environmental Services and Development	11-7-91	, . . .	11-7-96	11-7-96

		Origi	inal Plan	Five Year	Plan Upda
County	Organization	Adopted	Readopted	Due Date	Complete
Lawrence	Ambraw Valley Solid Waste Management Agency	1-11-95	10-11-95	10-11-00	10-6-0
Lee	Lee County	8-18-93	9-18-93	9-18-98	10-20-9
Livingston	Livingston County Zoning Department	11-8-94		11-8-99	10-14-9
Logan	Logan County Joint Solid Waste Agency	1-17-95	9-19-95	9-19-00	9-19-0
Macon	Macon County Solid Waste Management Dept.	2-13-91		2-13-96	4-11-9
Macoupin	Macoupin County	6-10-96		6-10-01	5-14-
Madison	Madison County Planning and Development Dept.	6-20-90	4-29-91	4-29-96	4-29-
Marion	Marion County Courthouse	12-13-94		12-13-99	8-14-
Marshall	Three County Recycling Program	6-8-95		6-8-00	6-8-
Mason	Two Rivers Regional Council of Public Officials	2-14-95	10-10-95	10-10-00	9-8-
Massac	Southern Five Regional Planning Commission	4-20-94	9-6-94	9-6-99	12-10-
McDonough	Tri-County Resource & Waste Mgt. Council	2-14-95		2-14-00	4-12-
McHenry	McHenry County Planning & Development	8-20-91		8-20-96	11-18-
McLean	Ecology Action Center	10-15-91	10-20-92	10-20-97	12-16-
Menard	Menard County	2-28-95		2-28-00	3-6-
Mercer	Tri-County Resource & Waste Mgt. Council	2-15-95		2-15-00	5-9-
Monroe	Monroe-Randolph Bi-County Health Department	6-20-90	4-29-91	4-29-96	7-16-
Montgomery	Montgomery Co. Coordinated Services Office	6-11-96		6-11-01	1-9-
Morgan	Morgan County Board of Commissioners	2-14-95	9-25-95	9-25-00	9-25-
Moultrie	Moultrie County Health Dept.	7-9-96		7-9-01	1
Ogle	Ogle Co. Solid Waste Management Dept.	11-17-92	6-15-93	6-15-98	6-16-
Peoria	Peoria County	5-13-91	6-11-91	6-11-96	5-3-
Perry	Perry County Solid Waste Management Department	8-27-96		8-27-01	11-27-
Piatt	Piatt County Board	1-17-95	9-19-95	9-19-00	5-5-
Pike	Pike County Health Department	2-17-95	9-26-95	9-26-00	9-8-
Pope	Pope County Courthouse	4-20-94	9-6-94	9-6-99	5-25-
Pulaski	Southern Five Regional Planning Commission	4-20-94	9-6-94	9-6-99	1
Putnam	Three County Recycling Program	6-12-95		6-12-00	6-12-
Randolph	Randolph County	2-27-95	1-16-96	1-16-01	10-25-
Richland	Ambraw Valley Solid Waste Management Agency	1-10-95	10-10-95	10-10-00	10-6-
Rock Island	Rock Island County Solid Waste Mgt. Agency (RICWMA)	2-19-91		2-19-96	1-23-
Saline	Egyptian Health Department	7-20-95		7-20-00	10-19-
Sangamon	Sangamon County Dept. of Public Health	2-5-91	7-9-91	7-9-96	8-13-
Schuyler	Two Rivers Regional Council of Public Officials	2-13-95	9-11-95	9-11-00	9-8-
Scott	Two Rivers Regional Council of Public Officials	2-6-95	9-18-95	9-18-00	9-8-
Shelby	Shelby County Board	7-10-96		7-10-01	4-19-
St. Clair	St. Clair County Health Department	6-20-90	4-29-91	4-29-96	4-29-
Stark	Stark County Board	6-13-95		6-13-00	6-13-
Stephenson	Stephenson County Board	11-9-94		11-9-99	10-12-
Tazewell	Tazewell County Health Department	3-27-91	8-28-91	8-28-96	8-28-
Union	Southern Five Regional Planning Commission	4-20-94	9-7-94	9-7-99	9-20-
Vermilion	Vermilion County Health Department	11-15-94		11-15-99	10-12-
Wabash	Wabash County Health Department	6-3-96		6-3-01	6-18-
Warren	Tri-County Resource & Waste Mgt. Council	3-6-95		3-6-00	4-12-
Washington	Washington County Health Department	3-14-95	3-5-96	3-5-01	5-13-
Wayne	Wayne County Health Department	6-13-96		6-13-01	6-12-
White	Egyptian Health Department	7-19-95		7-19-00	11-14-
Whiteside	Whiteside County Public Works Dept.	9-18-91		9-18-96	11-19-
Will	Will Co. Land Use Dept.	1-17-91		1-17-96	11-16-
Williamson	Williamson County Courthouse	8-29-96		8-29-01	1
Winnebago	Winnebago County Administration Building	2-28-91		2-28-96	2-22-
					12-12-

		Ten Year Plan Update		Fifteen Year	Plan Update
County	Organization		Completed	Due Date	Completed
Adams	Adams County Health Department	8-10-0	•	8-10-08	
Alexander	Southern Five Regional Planning Commission	9-20-04		9-20-09	
Bond	Bond County Health Department	2-7-0	6		
Boone	Boone County Government	12-10-0			
Brown	Two Rivers Regional Council of Public Officials	9-8-0			
Bureau	Bureau County Courthouse	6-13-0	5 No	6-13-10	
Calhoun	Calhoun County	4-5-0			
Carroll	JoDaviess/Carroll County Solid Waste Agency	2-16-0	5 No	2-16-10	
Cass	Two Rivers Regional Council of Public Officials	9-8-0	5		
Champaign	Champaign County Administrative Services	11-19-0 ⁻	1 1-23-02	1-23-07	
Christian	Christian Co. Solid Waste Management Dept.	10-12-0	5 6-13-05	6-13-10	
Clark	Clark County Health Department	1-11-0	7		
Clay	Clay County Health Department	7-02-0	8		
Clinton	Clinton County Health Department	8-1-0	6		
Coles	Coles Co. Reg. Planning and Devel. Commission	7-9-0	6		
Cook	Cook Co. Dept. of Environmental Control	10-6-0	5		
(City of Chicago)	Chicago Department of Streets and Sanitation	12-1-0	2 No	12-1-07	
Cook (SSMMA)	South Suburban Mayors and Managers Assoc.	N/A	Ą		
Cook (SWANCC)	Solid Waste Agency of Northern Cook County	N/A	4		
Cook (WCCSWA)	West Cook County Solid Waste Agency	5-3-0	5 No		
Crawford	Ambraw Valley Solid Waste Management Agency	10-6-0	5 9-20-05	9-20-10	
Cumberland	Cumberland County Health Department	7-9-0	6		
DeKalb	DeKalb County Health Department	4-19-0	5 4-20-05	4-20-10	
DeWitt	DeWitt County Courthouse	5-17-0	6		
Douglas	Douglas County Health Department	1-17-0	6		
DuPage	Department of Economic Development and Planning	11-12-0	1 4-23-02	4-23-07	
Edgar	Edgar County Health Dept.	7-17-0	6		
Edwards	Edwards County Solid Waste Mgt.	5-29-0	6		
Effingham	Effingham County Health Department	12-22-04	4 12-06-04	12-6-09	
Fayette	Fayette County Health Department	12-13-0	4 No	12-13-09	
Ford	Ford County Board	9-12-0	5 5-26-05	5-26-10	
Franklin	Franklin County Courthouse	11-20-0	6		
Fulton	Fulton County Health Department	7-13-0	6		
Gallatin	Egyptian Health Department	11-9-0	5		
Greene	Greene County Board	12-6-0	6		
Grundy	Grundy County Office of Solid Waste Mgt.	6-9-0	3 9-9-03	9-9-08	
Hamilton	Hamilton County Courthouse	Ne	o No	No	
Hancock	Hancock County Courthouse	7-17-0	1 No	7-17-06	1-20-05
Hardin	Hardin County Government	3-17-0	4 No	3-17-09	
Henderson	Henderson County Courthouse	4-4-0	5 No	4-4-10	
Henry	Henry County Zoning/Building Office	5-12-0	3 5-13-03	5-12-08	
Iroquois	Iroquois County Administrative Center	4-8-02	9-10-02	9-10-07	
Jackson	Jackson County Health Department	8-8-0	6		
Jasper	Jasper County Highway Department	10-5-04	5-18-04	5-18-09	
Jefferson	Jefferson County Health Department	12-10-0	6		
Jersey	Jersey County Administrative Offices	6-11-0	6 2-11-05	2-11-10	
JoDaviess	JoDaviess/Carroll County Solid Waste Agency	2-16-0	5 No	2-16-10	
Johnson	Southern Five Regional Planning Commission	9-9-04	4 No	9-9-09	
Kane	Kane County Dept. of Environmental Mgt.	3-10-0	3 5-11-04	5-11-09	
Kankakee	Kankakee County Planning Dept.	8-1-0	5		
Kendall	Kendall County Health Department	7-1-0	5 2-15-05	2-15-10	
Knox	Knox County Landfill Department	11-21-0	6		
Lake	Solid Waste Agency of Lake County	9-13-99		9-14-04	11-09-04
LaSalle	LaSalle County Environmental Services and Development	11-7-0		10-29-06	
Lawrence	Ambraw Valley Solid Waste Management Agency	10-6-0		9-20-10	

			Plan Update	Fifteen Year Plan Update	
County	Organization	Due Date	Completed	Due Date	Complete
Lee	Lee County	10-20-0	3 11-18-03	11-18-08	
Livingston	Livingston County Zoning Department	10-14-0	4 No	10-14-09	
Logan	Logan County Joint Solid Waste Agency	9-19-0	5 7-20-05	7-20-10	
Macon	Macon County Solid Waste Management Dept.	4-11-0	1 No	4-11-06	
Macoupin	Macoupin County	5-14-0	7		
Madison	Madison County Planning and Development Dept.	4-29-0	1 5-16-01	5-16-06	
Marion	Marion County Courthouse	8-14-0	6		
Marshall	Three County Recycling Program	6-8-0	5 6-9-05	6-9-10	
Mason	Two Rivers Regional Council of Public Officials	9-8-0	5		
Massac	Southern Five Regional Planning Commission	12-10-0	6		
McDonough	Tri-County Resource & Waste Mgt. Council	4-12-0	5 No	4-12-10	
McHenry	McHenry County Planning & Development	11-18-0	2 9-03-02	9-3-07	
McLean	Ecology Action Center	12-16-0	2 11-19-02	11-19-07	
Menard	Menard County	3-6-0	5 9-1-05	9-1-10	
Mercer	Tri-County Resource & Waste Mgt. Council	5-9-0	5 No	5-9-10	
Monroe	Monroe-Randolph Bi-County Health Department	7-16-0	1 5-23-01	5-23-06	
Montgomery	Montgomery Co. Coordinated Services Office	1-9-0	7		
Morgan	Morgan County Board of Commissioners	9-25-0	5		
Moultrie	Moultrie County Health Dept.	7-9-0	6		
Ogle	Ogle Co. Solid Waste Management Dept.	6-16-0	3 12-08-03	12-08-08	
Peoria	Peoria County	5-3-0	1 4-12-01	4-12-06	
Perry	Perry County Solid Waste Management Department	11-27-0	6		
Piatt	Piatt County Board	9-19-0	5 5-5-04	5-5-09	
Pike	Pike County Health Department	9-8-0	5		
Pope	Pope County Courthouse	5-25-0	6		
Pulaski	Southern Five Regional Planning Commission	9-6-0	4 No	9-6-09	
Putnam	Three County Recycling Program	6-12-0	5 6-13-05	6-13-10	
Randolph	Randolph County	10-25-0	6		
Richland	Ambraw Valley Solid Waste Management Agency	10-6-0	5 9-20-05	9-20-10	
Rock Island	Rock Island County Solid Waste Mgt. Agency (RICWMA)	1-23-0	1 3-20-01	3-20-06	
Saline	Egyptian Health Department	10-19-0	5		
Sangamon	Sangamon County Dept. of Public Health	8-13-0	1 11-13-01	11-13-06	
Schuyler	Two Rivers Regional Council of Public Officials	9-8-0	5		
Scott	Two Rivers Regional Council of Public Officials	9-8-0	5		
Shelby	Shelby County Board	4-14-0	9		
St. Clair	St. Clair County Health Department	4-29-0	1 1-28-02	1-28-07	
Stark	Stark County Board	6-13-0	5 6-14-05	6-14-10	
Stephenson	Stephenson County Board	10-12-0	4 9-15-04	9-15-09	
Tazewell	Tazewell County Health Department	8-28-0	1 6-27-01	6-27-06	
Union	Southern Five Regional Planning Commission	9-20-0	4 No	9-20-09	
Vermilion	Vermilion County Health Department	10-12-0	4 11-9-04	11-9-09	
Wabash	Wabash County Health Department	6-18-0	6		
Warren	Tri-County Resource & Waste Mgt. Council	4-12-0	5 No	4-12-10	
Washington	Washington County Health Department	5-13-0			
Wayne	Wayne County Health Department	6-12-0			
White	Egyptian Health Department	11-14-0	5		
Whiteside	Whiteside County Public Works Dept.	11-19-0	1 11-1-01	11-1-06	
Will		11-16-0		11-15-06	
	Williamson County Courthouse	8-29-0			
Williamson		2-22-0		2-22-06	
Williamson Winnebago	Winnebago County Administration Building	2-22-0	2 22 01		

Municipal Waste Generation and Recycling Alphabetic by County

Adams			Estimated	Waste	Generated		Wa	ste Recycl	ed
Adsams Cuincy 68:277	County	County Seat							
Bond Greenville 17,070 2003 21,807 7.0 2004 1,371 6.3						6.0	2001	19,438	
Bonne Belvidere 47.467 2004 36.376 4.2 2000 8.802 24.2 Branch Bureau Princeton 35.903 2002 22.030 3.4 2002 2.078 12.2 2.006 2.007	Alexander	Cairo	9,590	2001	10,151	5.8	2001	463	4.6
Brown	Bond	Greenville	17,070	2003	21,807	7.0	2004	1,371	6.3
Bureau	Boone	Belvidere	47,467	2004	36,376	4.2	2000	8,802	24.2
Cahoun Hardin 5.084 2004 2.879 3.1 1996 56 1.3	Brown ¹	Mt. Sterling	6,345	1994	2,965	2.6	1994	90	3.0
Carrol		Princeton	35,503	2002	22,030	3.4	2002	2,678	12.2
Cass	Calhoun	Hardin	5,084	2004	2,879	3.1	1996	36	1.3
Champaign Christan Christan Christan Clark Marshall 17,008 2004 18,623 6.0 2002 1,544 8.8 Cap Christan Clark Marshall 17,008 2004 18,623 6.0 2002 1,544 8.3 Clay Louisville 14,450 1994 12,778 4.8 1994 2,989 23,4 Clary Coles Charleston 53,196 2003 70,870 7.3 2003 7,500 10,6 Cook Christago 5,367,674 2003 4,013,93 4.4 2003 1,230,000 28,6 (City of Chicago 5,367,674 2003 4,013,93 4.4 2003 1,230,000 28,6 (City of Chicago 5,367,674 2003 4,013,93 4.4 2003 1,230,000 28,6 (City of Chicago 6,367,674 2003 4,013,93 4.4 2003 1,230,000 28,6 (City of Chicago 7,367,674 2003 4,013,93 4.4 2003 1,230,000 28,6 (City of Chicago 7,367,674 2003 4,013,93 4.4 2003 1,230,000 28,6 (City of Chicago 6,367,674 2004 5,000 4,500 4,500 4,417,204 5,09 (WCCSWA) 1 Chicago 7,702,81 2003 1,120,992 8.0 2003 403,341 36,0 (WCCSWA) 1 Chicago 7,702,81 2003 1,120,992 8.0 2003 403,341 36,0 (WCCSWA) 1 Chicago 7,702,81 2003 1,120,992 8.0 2003 403,341 36,0 (WCCSWA) 1 Chicago 5,66,948 2003 5,48,123 5,3 2003 170,193 31,1 Crawford Robinson 20,251 2003 17,000 4,6 2003 2,700 15,9 Chicago 7,902,81 2004 14,114 6,7 2004 8,8352 51,1 DeWitt Clinton 16,516 2002 11,303 3,7 2002 999 8.8 DeWage Wheaton 904,161 2003 1,138,564 6,9 2004 127,516 11,2 Edgar Paris 19,905 1994 22,399 6,1 1992 2003 1,138,564 6,9 2004 127,516 11,2 Edgar Paris 19,905 1994 22,399 6,1 1992 2,399 6,9 Edwards Albion 6,950 2002 7,823 6,2 2002 2,735 35,0 Effingham Effingham Effingham Benton 40,679 2004 19,927 5,0 2004 4,795 15,4 Find Find Find Find Relation 14,079 2004 13,200 4,2 2004 4,795 15,4 Find Find Find Relation 14,079 2004 1,235 6,2 2003 1,116 13,9 2003 1,116 1,117 2002 1,136 1,139 1,139 1,139 1,130 1,13	Carroll ¹	Mount Carroll	16,941	1998	10,231	3.3	1998	2,194	21.4
Champaign Christan Christan Christan Clark Marshall 17,008 2004 18,623 6.0 2002 1,544 8.8 Cap Christan Clark Marshall 17,008 2004 18,623 6.0 2002 1,544 8.3 Clay Louisville 14,450 1994 12,778 4.8 1994 2,989 23,4 Clary Coles Charleston 53,196 2003 70,870 7.3 2003 7,500 10,6 Cook Christago 5,367,674 2003 4,013,93 4.4 2003 1,230,000 28,6 (City of Chicago 5,367,674 2003 4,013,93 4.4 2003 1,230,000 28,6 (City of Chicago 5,367,674 2003 4,013,93 4.4 2003 1,230,000 28,6 (City of Chicago 6,367,674 2003 4,013,93 4.4 2003 1,230,000 28,6 (City of Chicago 7,367,674 2003 4,013,93 4.4 2003 1,230,000 28,6 (City of Chicago 7,367,674 2003 4,013,93 4.4 2003 1,230,000 28,6 (City of Chicago 6,367,674 2004 5,000 4,500 4,500 4,417,204 5,09 (WCCSWA) 1 Chicago 7,702,81 2003 1,120,992 8.0 2003 403,341 36,0 (WCCSWA) 1 Chicago 7,702,81 2003 1,120,992 8.0 2003 403,341 36,0 (WCCSWA) 1 Chicago 7,702,81 2003 1,120,992 8.0 2003 403,341 36,0 (WCCSWA) 1 Chicago 5,66,948 2003 5,48,123 5,3 2003 170,193 31,1 Crawford Robinson 20,251 2003 17,000 4,6 2003 2,700 15,9 Chicago 7,902,81 2004 14,114 6,7 2004 8,8352 51,1 DeWitt Clinton 16,516 2002 11,303 3,7 2002 999 8.8 DeWage Wheaton 904,161 2003 1,138,564 6,9 2004 127,516 11,2 Edgar Paris 19,905 1994 22,399 6,1 1992 2003 1,138,564 6,9 2004 127,516 11,2 Edgar Paris 19,905 1994 22,399 6,1 1992 2,399 6,9 Edwards Albion 6,950 2002 7,823 6,2 2002 2,735 35,0 Effingham Effingham Effingham Benton 40,679 2004 19,927 5,0 2004 4,795 15,4 Find Find Find Find Relation 14,079 2004 13,200 4,2 2004 4,795 15,4 Find Find Find Relation 14,079 2004 1,235 6,2 2003 1,116 13,9 2003 1,116 1,117 2002 1,136 1,139 1,139 1,139 1,130 1,13	Cass ¹		13,223	1993	7,245	3.0	1993	117	1.6
Christian Clark Marshall 17,008 2004 18,623 6.0 2002 1,544 8.8 3 Clay Clark Marshall 17,008 2004 18,623 6.0 2002 1,544 8.3 3 Clay Clark Marshall 17,008 2004 18,623 6.0 2002 1,544 8.3 3 0,00 174 Clark Clar		_							
Clark Clay Louisville 14.450 1994 12.778 4.8 1994 2.989 23.4		Taylorville							
Clay Curitor Cartyle 14,450 1994 12,778 4.8 1994 2,989 23,4	Clark								
Clinton Cartyle 33,600 2004 17,215 2.6 1998 3,000 17,4	Clay	Louisville							
Coles	•								
Cook Chicago \$4.2 Chicago \$3.376,74 2003 4.301,303 4.4 2003 1.230,000 28.6		-							
(City of Chicago) ^{1,6,2} Chicago (SSMMA) Chicago (37,628) 2004 520,001 4,5 2004 (19,113) 50,9 (SSMMAC) Chicago 770,281 2003 1,120,302 8,0 2003 403,341 36,0 (WCCSWA) Chicago 770,281 2003 548,123 5.3 2003 403,341 36,0 (WCCSWA) Chicago 790,281 2003 548,123 5.3 2003 170,193 31.1 Chicago Chicago 790,281 2003 17,000 4,6 2003 2,700 15,9 (WCCSWA) Chicago 20,251 2003 17,000 4,6 2003 2,700 15,9 (WCCSWA) Chicago 20,251 2003 17,000 4,6 2003 2,700 15,9 (WCCSWA) Chicago 20,251 2003 17,000 4,6 2003 2,700 15,9 (WCCSWA) Chicago 20,251 2003 17,000 4,6 2003 2,700 15,9 (WCCSWA) Chicago 20,251 20,03 17,000 4,6 2003 2,700 15,9 (WCCSWA) Chicago 20,251 20,03 17,000 3,7 2002 99,9 8,8 (WCCSWA) Chicago 20,251 1,051 2,000 2,0	Cook	Chicago							28.6
(SSMANC) Chicago 637,628 2004 520,001 4.5 2004 109,113 21.0 (SWANCC) Chicago 770,281 2003 1,120,392 8.0 2003 403,341 36.0 (WCCSWA) Chicago 760,6948 2003 548,123 5.3 2003 170,193 31.1 Crawford Robinson 20,251 2003 17,000 4.6 2003 2,700 15.9 Defended Toledo 11,172 1994 12,860 6.3 1992 1,035 8.0 Defended Toledo 11,172 1994 12,860 6.3 1992 1,035 8.0 Defended Toledo 11,172 1994 12,860 6.3 1992 1,035 8.0 Defended Toledo 11,172 1994 12,860 6.3 1992 1,035 8.0 Defended Toledo 11,172 1994 12,860 6.3 1992 1,035 8.0 Defended Toledo 11,172 1994 12,860 6.3 1992 1,035 8.0 Defended Toledo 11,172 1994 12,860 6.3 1992 1,035 8.0 Defended Toledo 11,172 1994 12,860 6.3 1992 1,001 8.8 Defended Toledo 11,172 1994 12,860 6.3 1992 1,002 999 8.8 Defended Toledo 11,172 1994 12,233 9.6 Defended Toledo 11,172 1994 12,233 9.0 Defended Toledo 11,172 1994 12,230 12,20	(City of Chicago) 1 & 2	_							
(SWANCC) Chicago 770,281 2003 1,120,392 8.0 2003 403,341 36.0 (WCCSWA) Chicago 566,948 2003 548,123 5.3 2003 170,193 31.1 Crawford Robinson 20,251 2003 17,000 4.6 2003 2,700 15.9 Cumberland Toledo 11,172 1994 12,860 6.3 1992 1,035 8.0 DeKalb Sycamore 93,089 2004 114,114 6.7 2004 58,352 51.1 DeWitt Clinton 16,516 2002 11,303 3.7 2002 999 8.8 Douglas Tuscola 19,922 2003 113,200 3.6 2003 905 6.9 DuPage Wheaton 904,161 2003 1,138,564 6.9 2004 127,516 11.2 Edgar Paris 19,905 1994 22,339 6.1 1992 1,091 4.9 Edwards Ablion 6,950 2002 7,823 6.2 2002 2,755 35.0 Effingham Effingham 33,700 2002 18,451 3.0 2002 4,925 26.7 Fayette Vandalla 21,838 2004 19,927 5.0 2004 409 2.1 Franklin Benton 40,679 2004 31,220 4.2 2004 4,795 15.4 Failtin Lewiston 38,250 2003 29,537 4.2 2003 41,16 13.9 Gallatin Charles of Carrollton 14,573 2001 10,904 4.1 2004 168 1.5 Greene Carrollton 14,573 2001 10,904 4.1 2004 168 1.5 Greene Carrollton 14,573 2001 10,904 4.1 2004 168 1.5 Greene Carrollton 14,573 2001 10,904 4.1 2004 10,495 23.0 Hardin Henderson 4.2 Hardin Henderson 4.2 Language 1.8 Language 2.1 Murphysboro Mateka 30,787 2002 28,093 5.0 2002 3,669 13.1 Murphysboro Mateka 30,787 2002 28,093 5.0 2004 44,99 2.3 Jasper Newton 10,117 2002 3,323 1.8 2004 11,995 23.0 Harding Shakes 4 4,400 2004 5,681 5.8 1994 226 4.4 Hardin Henderson 4.2 Cambridge 51,020 2002 28,093 5.0 2002 3,669 13.1 Jasper Jersey Wateka 30,787 2002 28,093 5.0 2002 3,669 13.1 Jasper Jersey Wateka 30,787 2002 28,093 5.0 2004 4,499 2.3 Jasper Newton 10,117 2002 3,323 1.8 2004 4,499 23.3 Jasper Newton 10,117 2002 3,333 1.8 2004 4,223 28,2 Kendall Yorkinia 2.8 2004 4,283 28,2 Kendall Yorkinia 2.8 2004 4,56,57 1.8 2004 4,423 28,2 Kendall Yorkinia 2.8 2004 4,58 2004 4,25 2.0 4		•							
(WCCSWA) ¹ Chicago 566,948 2003 548,123 5.3 2003 170,193 31.1 Crawford Róbinson 20,251 2003 17,000 4.6 2003 2,700 15.9 Cumberland Tofedo 11,172 1994 12,860 6.3 1992 1,035 8.0 DeWitt Clinton 16,516 2002 11,303 3.7 2002 999 8.8 Douglas Tuscola 19,922 2003 13,200 3.6 2003 905 6.9 DuPage Wheaton 904,161 2003 1,138,564 6.9 2004 127,516 11.2 Edgar Paris 19,905 1994 22,339 6.1 1992 1.091 4.9 Edwards Albion 6,950 2002 7,823 6.2 2002 2,735 35.0 Effingham Effingham 33,700 2002 18,451 3.0 2002 4,925 26.7 </td <td>` '</td> <td>-</td> <td></td> <td></td> <td></td> <td></td> <td></td> <td></td> <td></td>	` '	-							
Crawford Robinson 20,251 2003 17,000 4.6 2003 2,700 15.9	` .	_							
Cumberland Toledo 11.172 1994 12.860 6.3 1992 1.035 8.0	,	-							
DeKalb Sycamore 93.089 2004 114.114 6.7 2004 58.352 51.1									
De-Witt Clinton 16,516 2002 11,303 3.7 2002 999 8.8									
Douglas Tuscola 19,922 2003 13,200 3.6 2003 905 6.9									
DuPage Wheaton 904,161 2003 1,138,564 6.9 2004 127,516 11.2 Edgar Paris 19,905 1994 22,339 6.1 1992 1,091 4.9 Edwards Albion 6,950 2002 7,823 6.2 2002 2,735 35.0 Effingham Effingham 33,700 2002 18,451 3.0 2002 4,925 26.7 Fayette Vandalia 21,838 2004 19,927 5.0 2004 409 2.1 Ford Paxton 14,049 1997 7,948 3.1 1997 468 5.9 Franklin Benton 40,679 2004 31,220 4.2 2004 4,795 15.4 Fulton Lewiston 38,250 2003 29,537 4.2 2003 800 12.0 Gallatin Shawneetown 6.191 2003 6,666 5.9 2003 800 12.0 Greene Carrollton 14,573 2001 10,904 4.1 2004 168 1.5 Grundy Morris 41,000 2004 45,643 6.1 2004 10,495 23.0 Hamilton McLeansboro 8,621 1997 .0 1997 .0 Hancock Hardin Elizabethtown 4,800 2004 5,081 5.8 1994 226 4.4 Henderson & Carthage 21,146 1988 15,602 4.0 1988 280 1.8 Hendris & Cambridge 51,020 2002 3,2589 3.5 2004 4,034 12.4 Iroquois Jackson & Zambridge 2002 2002 3,2589 3.5 2004 4,034 12.4 Iroquois Jackson & Zambridge 2003 2002 3,669 13.1 Jackson & Zambridge 23,363 2004 21,318 5.0 2002 3,669 13.1 Jackson & Zambridge 23,363 2004 21,318 5.0 2004 241 7.3 Jackson & Zambridge 23,363 2004 21,318 5.0 2004 4,034 12.4 Johnson Vienna 12,878 2001 12,926 5.5 2001 484 3.7 Kanakae Kankakee Kankakee 107,188 2004 2004 46,200 4.5 2004 44,233 28.2 Kendall Vorkville 72,500 2004 46,200 4.5 2004 44,233 28.2 Kendall Vorkville 72,500 2004 46,200 4.5 2004 44,205 28.0 Lawrence Lawrenceville 15,287 2003 12,833 4.6 2003 800 6.2									
Edgar	_								
Edwards									
Effingham Effingham 33,700 2002 18,451 3.0 2002 4,925 26.7 Fayette Vandalia 21,838 2004 19,927 5.0 2004 409 2.1 Ford Paxton 14,049 1997 7,948 3.1 1997 468 5.9 Franklin Benton 40,679 2004 31,220 4.2 2004 4,795 15.4 Fulton Lewiston 38,250 2003 29,537 4.2 2003 4,116 13.9 Gallatin Shawneetown 6,191 2003 6,666 5.9 2003 800 12.0 Greene Carrollton 14,573 2001 10,904 4.1 2004 168 1.5 Grundy Morris 41,000 2004 45,643 6.1 2004 10,495 23.0 Hamilton McLeansboro 8,621 1997 0.0 1997 0.0 Hancock Carthage 21,146 1988 15,602 4.0 1988 280 1.8 Hardin Henderson 8.2 0quawka 8,213 2002 7,494 5.0 2003 2,101 28.0 Henry 8.2 Cambridge 51,020 2002 32,589 3.5 2004 4,034 12.4 Iroquois Watseka 30,787 2002 28,093 5.0 2002 3,669 13.1 Jackson 8.2 Murphysboro 59,612 2003 62,351 5.7 2003 14,499 23.3 Jasper Newton 10,117 2002 3,323 1.8 2004 241 7.3 Jefferson Mt. Vermon 38,966 1999 36,800 5.2 1999 9,680 26.3 Jersey Jerseyville 23,363 2004 21,318 5.0 2004 4,225 6.1 JoDaviess Galena 21,678 1998 12,697 3.2 1998 1,425 11.2 Johnson Vienna 12,878 2001 12,926 5.5 2001 484 3.7 Kankakee Kankakee 107,188 2004 21,318 5.0 2004 44,223 28.2 Kendall Yorkville 72,500 2004 80,100 6.1 2004 45,294 47.8 LaSalle Ottawa 110,000 2004 175,883 4.6 2003 800 6.2 Lawrence Lawrenceville 15,287 2003 12,833 4.6 2003 800 6.2 Lawrence Lawrenceville 15,287 2003 12,833 4.6 2003 2003 6.0 Lawrence Lawrenceville 15,287 2003 21,833 4.6 2003 2003 6.0 Lavernore Lawrenceville 15,287 2003 20,282 2004 20,203 20,203 20,203 20,203 20,203 20,203 20,203 20,203 20,203 2	_								
Fayette									
Ford Paxton 14,049 1997 7,948 3.1 1997 468 5.9 Franklin Benton 40,679 2004 31,220 4.2 2004 4,795 15.4 Fulton Lewiston 38,250 2003 29,537 4.2 2003 4,116 13.9 Gallatin Shawneetown 6,191 2003 6,666 5.9 2003 800 12.0 Greene Carrollton 14,573 2001 10,904 4.1 2004 168 1.5 Grundy Morris 41,000 2004 45,643 6.1 2004 10,495 23.0 Hamilton McLeansboro 8,621 1997 0 1997 0 1997 0 Hancock Carthage 21,146 1988 15,602 4.0 1988 280 1.8 Hardin Elizabethtown 4,800 2004 5,081 5.8 1994 226 4.4 Henderson 1 2 Quawka 8,213 2002 7,494 5.0 2003 2,101 28.0 Henry 1 2 Cambridge 51,020 2002 32,589 3.5 2004 4,034 12.4 Iroquois Watseka 30,787 2002 28,093 5.0 2002 3,669 13.1 Jackson 1 2 Murphysboro 59,612 2003 62,351 5.7 2003 14,499 23.3 Jasper Newton 10,117 2002 3,323 1.8 2004 241 7.3 Jefferson Mt. Vernon 38,966 1999 36,800 5.2 1999 9,680 26.3 Jersey Jerseyville 23,363 2004 21,318 5.0 2004 1,295 6.1 JoDaviess Galena 21,678 1998 12,697 3.2 1998 1,425 11.2 Johnson Vienna 12,878 2001 12,926 5.5 2001 484 3.7 Kanel 8 Geneva 450,000 2003 40,000 6.1 2004 44,000 22.5 Kankakee 4 Kankakee 107,188 2004 156,751 8.0 2004 14,050 30.4 Lake 1 Waukegan 692,895 2004 949,665 7.5 2004 45,294 47.8 LaSalle Ottawa 110,000 2004 175,880 8.8 2004 42,905 28.0 Lawrence Lawrence Lawrenceville 15,287 2003 12,833 4.6 2003 800 6.2		-							
Franklin Benton 40,679 2004 31,220 4.2 2004 4,795 15.4 Fulton Lewiston 38,250 2003 29,537 4.2 2003 4,116 13.9 Gallatin Shawneetown 6,191 2003 6,666 5.9 2003 800 12.0 Greene Carrollton 14,573 2001 10,904 4.1 2004 168 1.5 Grundy 1 Morris 41,000 2004 45,643 6.1 2004 10,495 23.0 Hamilton 3 McLeansboro 8,621 1997 0 1997 0 1997 0 Hancock Carthage 21,146 1988 15,602 4.0 1988 280 1.8 Hardin Elizabethtown 4,800 2004 5,081 5.8 1994 226 4.4 Henderson 1 & 2 Cambridge 51,020 2002 32,589 3.5 2004 4,034 12.4 Iroquois Watseka 30,787 2002 28,093 5.0 2002 3,669 13.1 Jackson 1 & 2 Cambridge 51,020 2002 32,589 3.5 2004 4,034 12.4 Iroquois Watseka 30,787 2002 28,093 5.0 2002 3,669 13.1 Japper Newton 10,117 2002 3,323 1.8 2004 241 7.3 Japper Newton 38,966 1999 36,800 5.2 1999 9,680 26.3 Jersey Jerseyville 23,363 2004 21,318 5.0 2004 1,295 6.1 Johnson Vienna 12,878 2001 12,926 5.5 2001 484 3.7 Kane 1 & Geneva 450,000 2003 63,193 7.7 2003 268,129 42.5 Kankakee 4 Kankakee 107,188 2004 156,751 8.0 2004 44,223 28.2 Kendall Yorkville 72,500 2004 46,200 4,5 2004 45,294 47.8 LaSalle Ottawa 110,000 2004 175,880 8.8 2004 49,205 28.0 Lawrence Lawrenceille 15,287 2003 12,833 4.6 2003 800 6.2									
Fulton Lewiston 38,250 2003 29,537 4.2 2003 4,116 13.9 Gallatin Shawneetown 6,191 2003 6,666 5.9 2003 800 12.0 Greene Carrollton 14,573 2001 10,904 4.1 2004 168 1.5 Grundy Morris 41,000 2004 45,643 6.1 2004 10,495 23.0 Hamilton McLeansboro 8,621 1997 .0 1997 .0 Hancock Carthage 21,146 1988 15,602 4.0 1988 280 1.8 Hardin Henderson 8 / 2 Oquawka 8,213 2002 7,494 5.0 2003 2,101 28.0 Henry 8 / 2 Cambridge 51,020 2002 32,589 3.5 2004 4,034 12.4 Iroquois Watseka 30,787 2002 28,093 5.0 2002 3,669 13.1 Jackson 8 / 2 Murphysboro 59,612 2003 62,351 5.7 2003 14,499 23.3 Japper Newton 10,117 2002 3,323 1.8 2004 241 7.3 Jefferson Mt. Vernon 38,966 1999 36,800 5.2 1999 9,680 26.3 Jersey Jerseyville 23,363 2004 21,318 5.0 2004 1,295 6.1 JoDaviess Galena 21,678 1998 12,697 3.2 1998 1,425 11.2 Johnson Vienna 12,878 2001 12,926 5.5 2001 484 3.7 Kane 8 / 2 Geneva 450,000 2003 630,193 7.7 2003 268,129 42.5 Kankakee Kankakee 107,188 2004 156,751 8.0 2004 44,223 28.2 Kendall Yorkville 72,500 2004 46,200 4.5 2004 45,294 47.8 LaSalle Ottawa 110,000 2004 175,880 8.8 2004 49,205 28.0 Lawrence Lawrenceville 15,287 2003 12,833 4.6 2003 800 6.2									
Gallatin Greene Shawneetown Carrollton 6,191 (1,573) 2003 (3,666) 5.9 (2,003) 800 (12.0) Greene Garundy 1 Grundy 1 Hamilton 3 Hamilton 3 Hamilton 3 Hamilton 4 Hamilton 3 Hamilton 4 Hamilton 6 Carthage (21,146) 41,000 (2004) 45,643 (6.1) (2004) 10,495 (23.0) Hancock Hardin Henderson 1 & 2 Carthage (21,146) 1988 (2004) 15,602 (4.0) (1988) 280 (1.8) Henderson 1 & 2 Carthage (21,146) 1988 (2004) 5,081 (5.8) (1994) 226 (4.4) Henderson 1 & 2 Carthage (21,146) 1988 (2004) 5,081 (5.8) (1994) 226 (4.4) Henderson 1 & 2 Carthage (21,146) 1988 (2004) 5,081 (5.8) (1994) 226 (4.4) Henderson 1 & 2 Carthage (21,146) 1988 (2004) 5,081 (5.8) (1994) 226 (4.4) Henderson 1 & 2 Carthage (21,146) 1988 (2002) 7,494 (5.0) (2003) 2,003 (2,101) 28.0 Henderson 1 & 2 Carthage (21,146) 1988 (2002) 23,589 (3.5) (2004) 2,003 (2,101) 28.0 Henderson 1 & 2 Carthage (21,146) 1988 (21,242) 3,55 (2004) 4,034 (12,424) 12.4 Iroquis (21,146) Watseka (30,787) 2002 (23,589) 3.5 2004 (2004) 241 (7.3)									
Greene Carrollton 14,573 2001 10,904 4.1 2004 168 1.5 Grundy¹ Morris 41,000 2004 45,643 6.1 2004 10,495 23.0 Hamilton³ McLeansboro 8,621 1997 .0 1997 .0 Hancock Carthage 21,146 1988 15,602 4.0 1988 280 1.8 Hardin Elizabethtown 4,800 2004 5,081 5.8 1994 226 4.4 Henderson¹ *2 Oquawka 8,213 2002 7,494 5.0 2003 2,101 28.0 Henry¹ *2 Cambridge 51,020 2002 32,589 3.5 2004 4,034 12.4 Iroquois Watseka 30,787 2002 28,093 5.0 2002 3,669 13.1 Jackson¹ *2 Murphysboro 59,612 2003 62,351 5.7 2003 14,499 23.3 Jefreson </td <td></td> <td></td> <td></td> <td></td> <td></td> <td></td> <td></td> <td></td> <td></td>									
Grundy I Hamilton All Morris Morris Al,000 2004 45,643 6.1 2004 10,495 23.0 Hamilton All Hamilton All Morris McLeansboro 8,621 1997 .0 1997 .0 Hancock Carthage 21,146 1988 15,602 4.0 1988 280 1.8 Hardin Henderson All Elizabethtown 4,800 2004 5,081 5.8 1994 226 4.4 Henderson All Elizabethtown 4,800 2002 7,494 5.0 2003 2,101 28.0 Henry All Elizabethtown 4,813 2002 7,494 5.0 2003 2,101 28.0 Henry All Elizabethtown 4,820 2002 32,589 3.5 2004 4,034 12.4 Henry All Elizabethtown 4,820 2002 28,093 5.0 2002 3,669 13.1 Jackson All Elizabethtown 4,820 2002 28,093 5.0 2002 3,669 13.1 Jackson All Elizabethtown 4,820<									
Hamilton									
Hancock Hardin Elizabethtown 4,800 2004 5,081 5.8 1994 226 4.4 Henderson 1 8 2 Oquawka 8,213 2002 7,494 5.0 2003 2,101 28.0 Henry 1 8 2 Cambridge 51,020 2002 32,589 3.5 2004 4,034 12.4 Iroquois Watseka 30,787 2002 28,093 5.0 2002 3,669 13.1 Jackson 1 8 2 Murphysboro 59,612 2003 62,351 5.7 2003 14,499 23.3 Jasper Newton 10,117 2002 3,323 1.8 2004 241 7.3 Jefferson Mt. Vernon 38,966 1999 36,800 5.2 1999 9,680 26.3 Jersey Jerseyville 23,363 2004 21,318 5.0 2004 1,295 6.1 JoDaviess 1 Galena 21,678 1998 12,697 3.2 1998 1,425 11.2 Johnson Vienna 12,878 2001 12,926 5.5 2001 484 3.7 Kane 1 8 2 Geneva 450,000 2003 630,193 7.7 2003 268,129 42.5 Kankakee 4 Kankakee 107,188 2004 156,751 8.0 2004 44,223 28.2 Kendall 1 Yorkville 72,500 2004 80,100 6.1 2004 18,010 22.5 Knox 1 8 2 Galesburg 56,100 2004 46,200 4.5 2004 454,294 47.8 LaSalle Ottawa 110,000 2004 175,880 8.8 2004 49,205 28.0 Lawrence Lawrenceville 15,287 2003 12,833 4.6 2003 800 6.2					75,075			10,475	
Hardin Henderson					15 602			280	
Henderson 1		•							
Henry ^{1 8 2} Cambridge 51,020 2002 32,589 3.5 2004 4,034 12.4 Iroquois Watseka 30,787 2002 28,093 5.0 2002 3,669 13.1 Jackson ^{1 8 2} Murphysboro 59,612 2003 62,351 5.7 2003 14,499 23.3 Jasper Newton 10,117 2002 3,323 1.8 2004 241 7.3 Jefferson Mt. Vernon 38,966 1999 36,800 5.2 1999 9,680 26.3 Jersey Jerseyville 23,363 2004 21,318 5.0 2004 1,295 6.1 JoDaviess Galena 21,678 1998 12,697 3.2 1998 1,425 11.2 Johnson Vienna 12,878 2001 12,926 5.5 2001 484 3.7 Kane ^{1 8 2} Geneva 450,000 2003 630,193 7.7 2003 268,129 42.5 Kankakee Kankakee 107,188 2004 156,751 8.0 2004 44,223 28.2 Kendall Yorkville 72,500 2004 80,100 6.1 2004 18,010 22.5 Knox ^{1 8 2} Galesburg 56,100 2004 46,200 4.5 2004 454,294 47.8 LaSalle Ottawa 110,000 2004 175,880 8.8 2004 49,205 28.0 Lawrence Lawrenceville 15,287 2003 12,833 4.6 2003 800 6.2	Hondorson 1 & 2								
Iroquois	Heriderson 1 & 2								
Jackson ^{1 & 2} Murphysboro 59,612 2003 62,351 5.7 2003 14,499 23.3 Jasper Newton 10,117 2002 3,323 1.8 2004 241 7.3 Jefferson Mt. Vernon 38,966 1999 36,800 5.2 1999 9,680 26.3 Jersey Jerseyville 23,363 2004 21,318 5.0 2004 1,295 6.1 JoDaviess ¹ Galena 21,678 1998 12,697 3.2 1998 1,425 11.2 Johnson Vienna 12,878 2001 12,926 5.5 2001 484 3.7 Kane ^{1 & 2} Geneva 450,000 2003 630,193 7.7 2003 268,129 42.5 Kankakee ⁴ Kankakee 107,188 2004 156,751 8.0 2004 44,223 28.2 Kendall ¹ Yorkville 72,500 2004 80,100 6.1 2004 14,050 </td <td></td> <td>-</td> <td></td> <td></td> <td></td> <td></td> <td></td> <td></td> <td></td>		-							
Jasper Newton 10,117 2002 3,323 1.8 2004 241 7.3 Jefferson Mt. Vernon 38,966 1999 36,800 5.2 1999 9,680 26.3 Jersey Jerseyville 23,363 2004 21,318 5.0 2004 1,295 6.1 JoDaviess ¹ Galena 21,678 1998 12,697 3.2 1998 1,425 11.2 Johnson Vienna 12,878 2001 12,926 5.5 2001 484 3.7 Kane ^{1 & 2} Geneva 450,000 2003 630,193 7.7 2003 268,129 42.5 Kankakee ⁴ Kankakee 107,188 2004 156,751 8.0 2004 44,223 28.2 Kendall ¹ Yorkville 72,500 2004 80,100 6.1 2004 18,010 22.5 Knox ^{1 & 2} Galesburg 56,100 2004 46,200 4.5 2004 14,050	iroquois								
Jefferson Mt. Vernon 38,966 1999 36,800 5.2 1999 9,680 26.3 Jersey Jerseyville 23,363 2004 21,318 5.0 2004 1,295 6.1 JoDaviess ¹ Galena 21,678 1998 12,697 3.2 1998 1,425 11.2 Johnson Vienna 12,878 2001 12,926 5.5 2001 484 3.7 Kane ^{1 & 2} Geneva 450,000 2003 630,193 7.7 2003 268,129 42.5 Kankakee ⁴ Kankakee 107,188 2004 156,751 8.0 2004 44,223 28.2 Kendall ¹ Yorkville 72,500 2004 80,100 6.1 2004 18,010 22.5 Knox ^{1 & 2} Galesburg 56,100 2004 46,200 4.5 2004 14,050 30.4 Lake ¹ Waukegan 692,895 2004 949,665 7.5 2004 4									
Jersey Jerseyville 23,363 2004 21,318 5.0 2004 1,295 6.1 JoDaviess ¹ Galena 21,678 1998 12,697 3.2 1998 1,425 11.2 Johnson Vienna 12,878 2001 12,926 5.5 2001 484 3.7 Kane ^{1 & 2} Geneva 450,000 2003 630,193 7.7 2003 268,129 42.5 Kankakee ⁴ Kankakee 107,188 2004 156,751 8.0 2004 44,223 28.2 Kendall ¹ Yorkville 72,500 2004 80,100 6.1 2004 18,010 22.5 Knox ^{1 & 2} Galesburg 56,100 2004 46,200 4.5 2004 14,050 30.4 Lake ¹ Waukegan 692,895 2004 949,665 7.5 2004 454,294 47.8 LaSalle Ottawa 110,000 2004 175,880 8.8 2004 49,	· ·								
JoDaviess ¹ Galena 21,678 1998 12,697 3.2 1998 1,425 11.2 Johnson Vienna 12,878 2001 12,926 5.5 2001 484 3.7 Kane ^{1 & 2} Geneva 450,000 2003 630,193 7.7 2003 268,129 42.5 Kankakee ⁴ Kankakee 107,188 2004 156,751 8.0 2004 44,223 28.2 Kendall ¹ Yorkville 72,500 2004 80,100 6.1 2004 18,010 22.5 Knox ^{1 & 2} Galesburg 56,100 2004 46,200 4.5 2004 14,050 30.4 Lake ¹ Waukegan 692,895 2004 949,665 7.5 2004 454,294 47.8 LaSalle Ottawa 110,000 2004 175,880 8.8 2004 49,205 28.0 Lawrence Lawrenceville 15,287 2003 12,833 4.6 2003 <t< td=""><td></td><td></td><td></td><td></td><td></td><td></td><td></td><td></td><td></td></t<>									
Johnson Vienna 12,878 2001 12,926 5.5 2001 484 3.7 Kane ^{1 & 2} Geneva 450,000 2003 630,193 7.7 2003 268,129 42.5 Kankakee ⁴ Kankakee 107,188 2004 156,751 8.0 2004 44,223 28.2 Kendall ¹ Yorkville 72,500 2004 80,100 6.1 2004 18,010 22.5 Knox ^{1 & 2} Galesburg 56,100 2004 46,200 4.5 2004 14,050 30.4 Lake ¹ Waukegan 692,895 2004 949,665 7.5 2004 454,294 47.8 LaSalle Ottawa 110,000 2004 175,880 8.8 2004 49,205 28.0 Lawrence Lawrenceville 15,287 2003 12,833 4.6 2003 800 6.2	•								
Kane ^{1 & 2} Geneva 450,000 2003 630,193 7.7 2003 268,129 42.5 Kankakee ⁴ Kankakee 107,188 2004 156,751 8.0 2004 44,223 28.2 Kendall ¹ Yorkville 72,500 2004 80,100 6.1 2004 18,010 22.5 Knox ^{1 & 2} Galesburg 56,100 2004 46,200 4.5 2004 14,050 30.4 Lake ¹ Waukegan 692,895 2004 949,665 7.5 2004 454,294 47.8 LaSalle Ottawa 110,000 2004 175,880 8.8 2004 49,205 28.0 Lawrence Lawrenceville 15,287 2003 12,833 4.6 2003 800 6.2									
Kankakee Kankakee 107,188 2004 156,751 8.0 2004 44,223 28.2 Kendall Yorkville 72,500 2004 80,100 6.1 2004 18,010 22.5 Knox Galesburg 56,100 2004 46,200 4.5 2004 14,050 30.4 Lake Waukegan 692,895 2004 949,665 7.5 2004 454,294 47.8 LaSalle Ottawa 110,000 2004 175,880 8.8 2004 49,205 28.0 Lawrence Lawrenceville 15,287 2003 12,833 4.6 2003 800 6.2									
Kendall 1 Yorkville 72,500 2004 80,100 6.1 2004 18,010 22.5 Knox1 8 2 Galesburg 56,100 2004 46,200 4.5 2004 14,050 30.4 Lake 1 Waukegan 692,895 2004 949,665 7.5 2004 454,294 47.8 LaSalle Ottawa 110,000 2004 175,880 8.8 2004 49,205 28.0 Lawrence Lawrenceville 15,287 2003 12,833 4.6 2003 800 6.2		Geneva	450,000		630,193			268,129	42.5
Knox ^{1 & 2} Galesburg 56,100 2004 46,200 4.5 2004 14,050 30.4 Lake ¹ Waukegan 692,895 2004 949,665 7.5 2004 454,294 47.8 LaSalle Ottawa 110,000 2004 175,880 8.8 2004 49,205 28.0 Lawrence Lawrenceville 15,287 2003 12,833 4.6 2003 800 6.2		Kankakee	107,188	2004	156,751	8.0	2004	44,223	28.2
Knox ^{1 & 2} Galesburg 56,100 2004 46,200 4.5 2004 14,050 30.4 Lake ¹ Waukegan 692,895 2004 949,665 7.5 2004 454,294 47.8 LaSalle Ottawa 110,000 2004 175,880 8.8 2004 49,205 28.0 Lawrence Lawrenceville 15,287 2003 12,833 4.6 2003 800 6.2		Yorkville	72,500	2004	80,100	6.1	2004	18,010	22.5
Lake ¹ Waukegan 692,895 2004 949,665 7.5 2004 454,294 47.8 LaSalle Ottawa 110,000 2004 175,880 8.8 2004 49,205 28.0 Lawrence Lawrenceville 15,287 2003 12,833 4.6 2003 800 6.2	Knox ^{1 & 2}								
LaSalle Ottawa 110,000 2004 175,880 8.8 2004 49,205 28.0 Lawrence Lawrenceville 15,287 2003 12,833 4.6 2003 800 6.2		•							
Lawrence Lawrenceville 15,287 2003 12,833 4.6 2003 800 6.2									
Lee Dixon 36,063 2001 32,906 5.0 2004 8,383 25.5	Lee	Dixon	36,063	2001		5.0	2004	8,383	25.5
Livingston Pontiac 39,678 2002 46,344 6.4 2002 8,800 19.0									

		Estimated		<u>Generated</u>			te Recycl	
County	County Seat	Population	Latest Data	Tons	PCD	Latest Data	Tons	Percen
Logan ^{1 & 2}	Lincoln	31,183	2002	20,500	3.6	2002	5,000	24.4
Macon	Decatur	114,706	2004	218,729	10.4	2004	50,800	23.2
Macoupin	Carlinville	49,019	2002	18,786	2.1	2002	3,243	17.3
Madison ¹	Edwardsville	258,941	2004	330,500	7.0	2004	100,421	30.4
Marion	Salem	41,691	2003	41,086	5.4	2003	6,840	16.6
Marshall ¹	Lacon	13,180	2001	9,621	4.0	2003	2,028	21.1
Mason ¹	Havana	16,885	1994	9,193	3.0	1994	242	2.6
Massac	Metropolis	15,161	2001	15,218	5.5	2001	642	4.2
McDonough 1	Macomb	32,913	2004	12,455	2.1	2004	2,090	16.8
McHenry 1	Woodstock	296,389	2004	335,444	6.2	2004	129,112	38.5
McLean	Bloomington	156,879	2004	235,335	8.2	2004	66,294	28.2
Menard	Petersburg	12,703	2004	6,723	2.9	1992	103	1.5
Mercer 1	Aledo	16,957	2004	3,630	1.2	2004	510	14.0
Monroe	Waterloo	30,250	2004	19,322	3.5	2004	2,315	12.0
Montgomery	Hillsboro	30,652	2003	17,341	3.1	2004	4,476	25.8
Morgan	Jacksonville	36,616	2003	28,734	4.3	2003	8,103	28.2
Moultrie	Sullivan	14,287	2003	16,426	6.3	1992	1,351	8.2
Ogle	Oregon	53,686	2004	41,150	4.2	2004	13,409	32.6
Peoria ²	Peoria	183,443	2004	337,551	10.1	2004	119,714	35.5
Perry	Pinckneyville	23,000	2004	17,630	4.2	1995	1,847	10.5
Piatt	Monticello	16,369	2002	8,595	2.9	2002	397	4.6
Pike ¹	Pittsfield	17,287	1994	9,709	3.1	1994	293	3.0
Pope	Golconda	4,600	2004	6,826	8.1	2004	230	3.4
Pulaski	Mound City	7,348	2001	7,644	5.7	2001	328	4.3
Putnam ¹	Hennepin	6,086	2001	4,332	3.9	2003	552	12.7
Randolph	Chester	33,893	2003	25,979	4.2	2004	2,721	10.5
Richland	Olney	16,042	2003	13,467	4.6	2003	1,800	13.4
Rock Island	Rock Island	149,374	2004	242,621	8.9	2004	64,545	26.6
Saline	Harrisburg	26,080	2003	23,798	5.0	2003	2,856	12.0
Sangamon	Springfield	188,951	2004	206,603	6.0	2004	53,357	25.8
Schuyler ¹	Rushville	7,625	1994	4,217	3.0	1994	112	2.7
Scott 1	Winchester	5,591	1994	3,192	3.1	1993	85	2.7
Shelby	Shelbyville	22,893	2000	25,903	6.2	1992	2,159	8.3
St. Clair	Belleville	256,082	2002	140,205	3.0	2004	49,384	35.2
Stark ¹	Toulon	6,332	2001	3,467	3.0	2003	347	10.0
Stephenson	Freeport	48,979	2002	49,163	5.5	2002	2,190	4.5
Tazewell	Pekin	128,521	2002	148,936	6.3	2004	39,597	26.6
Union	Jonesboro	18,293	2001	18,362	5.5	2001	766	4.2
Vermilion	Danville	83,319	2002	98,837	6.5	2004	14,418	14.6
Wabash	Mt. Carroll	12,731	1995	14,518	6.2	1995	2,955	20.4
Warren ¹	Monmouth	18,735	2004	10,230	3.0	2004	5,048	49.3
Washington	Nashville	15,149	2000	6,912	2.5	2004	327	4.7
Wayne	Fairfield	16,944	2004	11,441	3.7	2004	1,684	14.7
White	Carmi	16,096	2003	15,275	5.2	2004	1,932	12.6
Whiteside	Morrison	60,186	2003	42,763	3.9	2003	1,303	3.0
Will ^{1 & 2}	Joliet	586,706	2004	804,898	7.5	2004	239,031	29.7
Williamson	Marion	61,163	1995	47,595	4.3	1995	4,465	9.4
Winnebago	Rockford	288,900	2004	336,000	6.4	2004	69,100	20.6
Woodford	Eureka	36,640	2004	40,789	6.1	2004	632	1.5
	Luiena							36.5
Total	ng ordinance (2	17,549,827		3,686,744	7.4	ه nmercial hauler r	,642,929	

Has residential recycling ordinance (28).
 Has commercial recycling ordinance (9).
 Did not adopt a plan, no data is available.

50272-101

1. REPORT NO. IEPA/BOL/05-004	2.	3. Recipient's Accession No.					
4. Title and Subtitle Nonhazardous Solid Waste Management and Landfill Capacity in Illinois:							
		6.					
		8. Performing Organization Rept. No.					
ction and Compliance Section	1						
ress		10. Project/Task/Work Unit No.					
ction Agency		IEPA/BOL/05-004					
etion rigency		11. Contract (C) or Grant (G) No.					
, P.O. Box 19276		(C)					
9276		(G)					
		` '					
		13. Type of Report & Period Covered					
ction Agency		Annual: 2004					
P.O. Roy 19276		14.					
	IEPA/BOL/05-004 e Management and Landfil	IEPA/BOL/05-004 The Management and Landfill Capacity in Illinois: The Management and Landfill Capacity in					

15. Supplementary Notes

16. Abstract (Limit 200 words)

This 18th annual report on municipal solid waste disposal and remaining landfill capacity is arranged by Illinois EPA administrative regions. Featured are specification pages describing the chief characteristics of 57 municipal solid waste landfills; their status (active, inactive, closed, under development); locations and hours of operation; tipping fees; quantities of wastes received in 2002, 2003 and 2004; remaining capacities on Jan. 1, 2004, and Jan. 1, 2005; solid waste management fees paid in 2004; names, addresses and phone numbers of landfill owners and operators. Quantities reported by landfills are given in gate cubic yards; as a convenience to the reader, those volumes are divided by 3.3 to provide rough equivalents in tons. The report also includes scaled-down specifications for 103 municipal solid waste transfer stations and 47 compost facilities.

During 2004, 52 landfills reported receiving 53.8 million gate cubic yards of waste. This volume was almost 3.3 million gate cubic yards less than the total received during 2003, a 5.8 percent increase. As of Jan. 1, 2005, 51 landfills reported remaining capacities totaling 986.5 million gate cubic yards, or 311.8 million gate cubic yards more than on Jan. 1, 2004, an increase of 46.2 percent. Dividing wastes disposed during 2004 by capacity remaining on Jan. 1, 2005, suggests a landfill life expectancy in Illinois of 18 years, at current (2004) disposal rates, barring capacity adjustments, until capacity is depleted.

- 17. Document Analysis a. Descriptors
 municipal solid waste
 solid waste landfills
 solid waste transfer stations
 landscape waste compost facilities
 municipal waste planning and recycling
 - b. Identifiers/Open-Ended Terms

Illinois

c. COSATI Field/Group

18. Availability Statement Available from Illinois EPA or from NTIS	19. Security Class (This Report) Unclassified	21. No. of Pages 375	
Available from filmois El A of from 14115	20. Security Class (This Page) Unclassified	22. Price Free	