

IEPA/BOL/04-021

## Nonhazardous Solid Waste Management and Landfill Capacity in Illinois



#### 2003 Annual Report

- Waste disposed in landfills, 2001-2003
- Specification pages for 56 landfills, 111 transfer stations and 59 compost sites
- Waste handled by transfer stations, 2001-2003

- **Topics Covered**
- Remaining disposal capacity as of Jan. 1, 2003, and Jan. 1, 2004
- Waste generated and recycled, 2003
- Waste composted, 2001-2003

# Nonhazardous Solid Waste Management And Landfill Capacity In Illinois: 2003

Reporting period for waste disposal: Jan. 1 to Dec. 31, 2003 Reporting date for landfill capacity: Jan. 1, 2004

This report has been prepared for the Governor of the State of Illinois and the General Assembly in accordance with Section 4 of the Illinois Solid Waste Management Act.

Illinois Environmental Protection Agency
Bureau of Land
Division of Land Pollution Control
Waste Reduction and Compliance Section

1021 North Grand Avenue East P.O. Box 19276 Springfield, IL 62794-9276

### **Contents**

Additional Information and Acknowledgements	vii
Photo Credits	viii
Preface	ix
How to Use the Illinois EPA Landfill Capacity Report	x
Executive Summary	xi
Introduction	1
Maps	17
Region One: Northwestern Illinois	R1.1
Region Two: Chicago Metropolitan	R2.1
Region Three: Peoria/Quad Cities	R3.1
Region Four: East Central Illinois	R4.1
Region Five: West Central Illinois	R5.1
Region Six: Metropolitan East St. Louis	R6.1
Region Seven: Southern Illinois	R7.1
Appendix A: Solid Waste Landfill Owners and Operators: Alphabetic by Facility	A1
Appendix B: Solid Waste Landfill Owners and Operators: Alphabetic by County	B1
Appendix C: Solid Waste Landfills Ranked by Waste Received: 2003	C1
Appendix D: Solid Waste Landfills Ranked by Remaining Capacities; as of Jan. 1, 2004	D1
Appendix E: Solid Waste Transfer Station Owners and Operators: Alphabetic by Facility	E1
Appendix F: Solid Waste Transfer Station Owners and Operators: Alphabetic by County	F1
Appendix G: Solid Waste Transfer Stations Ranked by Waste Received: 2003	G1
Appendix H: Landscape Waste Compost Facility Owners and Operators: Alphabetic by Facility	H1
Appendix I: Landscape Waste Compost Facility Owners and Operators: Alphabetic by County	11
Appendix J: Landscape Waste Compost Facilities Ranked by Waste Received: 2003	J1
Appendix K: Contact List for Solid Waste Planning and Recycling: Alphabetic by County	K1
Appendix L: Adoption Dates and Updates of Solid Waste Management Plans:  Alphabetic by County	L1
Appendix M: Municipal Waste Generation and Recycling: Alphabetic by County	M1

## **Maps and Tables**

State Solid Waste Surcharge Fees	2
National Figures for 2000 Reported by USEPA	4
State of Origin of Waste Received at Illinois Landfills in 2003	5
Illinois Landfills: Waste Accepted in 2003 Versus 2002	5
Illinois Landfills: Remaining Capacities Jan. 1, 2004 Versus Jan. 1, 2003	6
Waste Disposed and Landfill Capacity Per Capita; Landfill Life Expectancy	6
Statewide Landfill Capacity Is Abundant Despite Same Number of Facilities	7
New Facilities Permitted to be Developed or Constructed	8
Municipal Waste Management in Illinois: 2003	8
Municipal Waste Generated & Recycled	9
Compost Facilities: Waste Handled in 2003	
Transfer Stations: Waste Handled in 2003	11
Local Agencies Delegated to Inspect Pollution Control Facilities for the Illinois EPA (map)	17
Illinois Landfills, 2003 (map)	19
Landfills: Active, Closed & Under Development in 2003 (map)	21
Landfills Receiving Waste from Other States in 2003 (map)	23
Illinois Environmental Protection Agency Administrative Regions (map)	25
Region One: Landfills and Transfer Stations in 2003 (map depicting capacity gains or losses)	R1.1
Region One: Landfills: Waste Accepted 2003; Remaining Capacities Jan. 1, 2004	
Region One: Transfer Stations: Waste Handled 2003	
Region One: Compost Facilities: Waste Accepted 2003	
Region One: Municipal Waste Recycled	R1.4
Region Two: Chicago Metro Area Landfills and Transfer Stations 2003 (map)	
Region Two: Landfills: Waste Accepted 2003; Remaining Capacities Jan. 1, 2004	
Region Two: Solid Waste Statistics	
Region Two: Transfer Stations: Waste Handled 2003	
Region Two: Compost Facilities: Waste Accepted 2003	
Region Two: Region 2's Inactive or Closed Compost Sites	
Region Two: Municipal Waste Recycled	
Region Three: Landfills and Transfer Stations in 2003 (map depicting capacity gains or losses)	
Region Three: Landfills: Waste Accepted 2003; Remaining Capacities Jan. 1, 2004	
Region Three: Transfer Stations: Waste Handled 2003	
Region Three: Compost Facilities: Waste Accepted 2003	
Region Three: Municipal Waste Recycled	
Region Four: Landfills and Transfer Stations in 2003 (map depicting capacity gains or losses)	
Region Four: Landfills: Waste Accepted 2003; Remaining Capacities Jan. 1, 2004	
Region Four: Transfer Stations: Waste Handled 2003	
Region Four: Compost Facilities: Waste Accepted 2003	
Region Four: Municipal Waste Recycled	R4 4

## Maps and Tables

Region Five: Landfills and Transfer Stations in 2003 (map depicting capacity gains or losses)	R5 1
Region Five: Landfills: Waste Accepted 2003; Remaining Capacities Jan. 1, 2004	R5.2
Region Five: Transfer Stations: Waste Handled 2003	R5.3
Region Five: Compost Facilities: Waste Accepted 2003	R5.3
Region Five: Municipal Waste Recycled	R5.4
Region Six: Landfills and Transfer Stations in 2003 (map depicting capacity gains or losses)	R6.1
Region Six: Landfills: Waste Accepted 2003; Remaining Capacities Jan. 1, 2004	R6.2
Region Six: Transfer Stations: Waste Handled 2003	R6.3
Region Six: Compost Facilities: Waste Accepted 2003	R6.4
Region Six: Municipal Waste Recycled	R6.4
Region Seven: Landfills and Transfer Stations in 2003 (map depicting capacity gains or losses)	R7.1
Region Seven: Landfills: Waste Accepted 2003; Remaining Capacities Jan. 1, 2004	R7.2
Region Seven: Transfer Stations: Waste Handled 2003	R7.3
Region Seven: Compost Facilities: Waste Accepted 2003	R7.3
Region Seven: Municipal Waste Recycled	R7.4

#### **Additional Information and Acknowledgements**

#### **How to Obtain Additional Information**

To learn more about municipal solid waste landfills, transfer stations or compost facilities in Illinois, please call 217-785-8604, or write to:

Illinois Environmental Protection Agency Bureau of Land Division of Land Pollution Control Waste Reduction and Compliance Section P.O. Box 19276 Springfield, IL 62794-9276

Our Internet address is http://www.epa.state.il.us

When using courier services (UPS, Airborne, etc.), please use the following street address and zip code:

1021 North Grand Avenue East Springfield, IL 62702

#### Acknowledgements

This document is produced by the Illinois Environmental Protection Agency, Renee Cipriano, Director, and is published by the Agency's Office of Public Information, Dennis McMurray, Manager. Primary Editor was Ellen Robinson of the Waste Reduction and Compliance Section, Bureau of Land.

The report is printed in the Agency's print shop. Many thanks to Tom Davis who provided publishing advice to the Primary Editor. Nina Dugger provided editing. Excellent typing and design was provided by Judy Brubaker, the Section's clerical support. Photos were chosen by Terry Bent of Allied Waste, David Gambach, Ellen Robinson, Gary Steele and Robert Wiatrolik. Poems were from fifth and sixth graders throughout the State who won our 2003-2004 contest. Full length, fold-out State of Illinois and Chicago Metropolitan area maps using GIS software, were designed by Ted Prescott.

Illinois EPA Bureau of Land personnel contributed their time and expertise to the development of this publication. Computer data calculation was provided by Darrel Watkins, ensuring better data accuracy throughout the report. Assistance with compost site permitting and inspecting was provided by Gary Cima and Gary Steele. Neelu Reddy of the Remedial Project Management Section provided information about our abandoned landfill program. Jim Moore explained closure procedures for landfills.

The Agency also wishes to thank the 18 delegated counties, plus Ambraw Valley Solid Waste Agency and the City of Chicago who inspect and have first-hand knowledge of approximately 50 percent of the landfills, transfer stations and compost sites covered in this report. Our seven regional offices and their regional managers are responsible for inspecting all Agency-permitted pollution control facilities.

#### **Photo Credits**

Cover Photo: Photo of Sangamon Valley Landfill, Springfield, by Rich Johnson, Assistant Regional

Manager Illinois EPA, Springfield Regional Office

Page 1 Photo of a Chicago transfer station by Ellen Robinson, Project Manager, Illinois EPA,

Springfield Headquarters

**Region 1:** Essay: "Waste on Earth", Kim Whitfield, Oak Grove East School, Bartonville

Region 2: Photo of Hooker Street Transfer Station, Chicago by Ellen Robinson, Project Manager,

Illinois EPA, Springfield Headquarters

**Region 3:** Poem: "Put Waste in Its Place", Kora Bestold, student, Oak Grove East School,

Bartonville

Region 4: Aerial photo of Livingston Landfill, Pontiac, provided by Michael Friend, R. Russell and

Associates, Pontiac and edited by Barbara Nowack of Andrews Environmental

Engineering, Springfield

**Region 5:** Photo of Sangamon Valley Landfill, Springfield, by Hannah Van Zutphen-Kann, published

in The State Journal-Register, February 12, 2004, reprinted with permission

Region 6: Photo of Roxana Landfill, Roxana, by David Terry, Solid Waste Inspector, Madison

County Planning and Development, Edwardsville

Region 7: Poem: "Trash Could Ruin Us All!" Kelsey Swindle, student, Lisle Junior High School, Lisle

Landfills

Appendices A-D: Photo courtesy of David Farley, operator, Sangamon Valley Landfill, Springfield

**Transfer Stations** 

Appendices E-G: Photo of Waste Management/Springfield Transfer Station by Dan Erni, Environmental

Engineer, Waste Management, Taylorville

**Compost Sites** 

Appendices H-J: Photo of Dirksen Parkway Compost Facility, Springfield, by Rochelle Gillespie,

Associate Sanitarian, Sangamon County Department of Public Health, Springfield

Solid Waste Planning & Recycling

Appendices K-M: Recycling Activities at Lake Area Recycling Center, Springfield. Photo by Robert

Wiatrolik, Photographer, Illinois EPA, Springfield Headquarters

#### **Preface**

Ithough the capacity remaining in Illinois landfills declined slightly, the available space is still adequate and should serve our citizens for at least another 12 years. In this, the Agency's 17th annual report on landfill disposal and available landfill capacity in Illinois, we report to you not only the remaining capacity, but many other useful facts about landfills and pollution control facilities throughout the state.

Since its inception in 1970, the Illinois EPA has overseen the development and operation of a productive system of modern sanitary landfills. The Agency continues to ensure that these facilities meet the strictest disposal standards in history, and that they are engineered to be fully protective of human health and the environment, especially where it concerns any possibility of groundwater contamination.

In 2003, the number of active landfills in Illinois accepting waste was 50. Regional capacity, however, varied tremendously. Region 4, which includes counties in East Central Illinois, has about four remaining years. The Chicago Metropolitan Region had five years of landfill capacity remaining at the end of 2003.

In July 2003, Sangamon Valley Landfill, Springfield re-opened after approval was received for a 50.31 acre lateral expansion that added 5.1 million cubic yards of airspace for waste disposal.

In October 2003, Milam Recycling and Disposal Facility, East St. Louis provided a 4.75 million cubic yards expansion to the state, adding 19.5 cubic yards of airspace for waste disposal.

Other landfills that expanded or were constructed at the beginning of 2004, include Winnebago Reclamation Services, Rockford; Prairie View Recycling and Disposal Facility, Wilmington; Envirofil of Illinois Inc, Macomb; Indian Creek Landfill #2, Hopedale; and Perry Ridge, DuQuoin. More about these facilities will be in the 18th annual report.

In 2003, there were additionally 91 active transfer stations and 38 active compost facilities that help manage the waste generated in Illinois.

Additionally, the Illinois EPA's seven regional offices and 18 counties, the Ambraw Valley Solid Waste Agency and the City of Chicago have been delegated the authority to inspect landfills, transfer stations and compost sites in their jurisdictions, providing a needed service to the citizens of Illinois.

The Illinois EPA hopes you will find this information useful and instructive and welcomes your comments and suggestions as to how it may be improved.

Renee Cipriano Director Illinois EPA



#### How to Use the Illinois EPA Landfill Capacity Report

Nonhazardous Solid Waste Management and Landfill Capacity in Illinois is Illinois EPA's annual report describing the management of nonhazardous municipal solid waste by the State's solid waste landfills, transfer stations and compost facilities. The report is divided into sections representing Illinois EPA's administrative regions. Region 1 includes Northwestern Illinois counties; Region 2 includes Chicago Metropolitan counties; Region 3 includes Peoria/Quad Cities area counties; Region 4 includes East Central Illinois counties; Region 6 includes Metropolitan East St. Louis area counties; and Region 7 includes Southern Illinois counties.



Each regional section includes newly designed specification pages describing the chief physical characteristics of each landfill. Provided are: its location and hours of operation, tipping fee, quantities of wastes received for the last three years, the landfill's certified remaining capacity (in gate cubic yards) for the last two reporting dates, solid waste management fees paid in 2003, the Agency regional field office or delegated local authority that inspects the facility, and the name, address and phone number of the landfill's owner and operator. Similar, but scaled down specification pages, are included for each transfer station. In all, this report includes details of 56 landfills, 111 transfer stations and 59 compost facilities. Those sites included accepted some waste in 2001, 2002 and/or 2003.

Landfill details are found in Appendices A through D; transfer station details are found in Appendices E through G; landscape waste compost facility information is found in Appendices H through J; the contact list for local (county) solid waste planning and recycling coordinators is found in Appendix K; in Appendix L, information is found about updated local (county) solid waste plans; and found in Appendix M is information about local municipal waste generation and recycling.

Additionally, this 17th edition of the report contains a state map designed with GIS software showing locations of Illinois landfills. A Chicago Metropolitan area map also shows the locations of transfer stations in addition to the location of landfills.



#### **Executive Summary**

HIS IS THE ILLINOIS EPA'S 17TH ANNUAL REPORT describing the management of nonhazardous municipal solid waste by the state's solid waste landfills, transfer stations and compost facilities.

The report is divided into sections representing Illinois EPA administrative regions. Each regional section includes specification pages describing the chief physical characteristics of each landfill.

Provided in this report are each facility's location and hours of operation, tipping fee, quantities of wastes received for the last three years (2001, 2002 and 2003), in both gate cubic yards and gate tons; the landfill's certified remaining capacity for the last two reporting dates Jan. 1, 2004, and Jan. 1, 2003, in gate cubic yards; solid waste management fees paid to the State in 2003; the Agency Regional office or delegated local authority that inspects the facility; and the name, address and phone number of the landfill's owner and operator.

Similar, but scaled down specification pages are included for each transfer station and compost facility. In all, this report includes details of 56 landfills, 111 transfer stations and 59 compost facilities. Any landfill, transfer station or compost site that accepted waste in 2001, 2002 and/or 2003 is included in the report. The list of active pollution control facilities during 2003 includes 50 landfills, 91 transfer stations and 38 compost sites.

Illinois municipal solid waste landfills are required to report to the Illinois EPA the quantities of solid waste they receive each year, and to calculate and report the amount of remaining capacity on the first day of the following year.

During 2003, 50 landfills reported receiving a total of 57 million gate cubic yards (17.3 million gate tons) of waste. This volume was almost 2.4 million gate cubic yards more than the total received during 2002, a 4.4 percent increase.

As of January 1, 2004, 49 landfills reported having a combined remaining capacity of 674.6 million gate cubic yards (almost 204.4 million tons), or 26 million gate cubic yards less than on January 1, 2003, a decline of 3.7 percent. One landfill did not report its capacity.

Dividing wastes disposed during 2003 by capacity remaining on January 1, 2004, indicates an overall landfill life expectancy in Illinois of 12 years, at 2003 disposal rates and barring capacity adjustments.

Areas to watch and monitor are the East Central Illinois area and Chicago Metropolitan Area with four and five years of capacity remaining respectively.

Introduction

## Nonhazardous Solid Waste Management And Landfill Capacity

2003

UNICIPAL SOLID WASTE IS THE TERM USED TO DESCRIBE the garbage discarded by America's households, stores, offices, factories, restaurants, schools and other institutions. "Discarded" most often, in Illinois, means disposed of in Agency-permitted landfills. Waste is also handled through other alternative means of solid waste management: recycling and composting, after it is collected.

The U.S. EPA's *Municipal Solid Waste in the United States: 2000 Facts & Figures* says that nationwide 55.3 percent of solid waste was landfilled, 30.1 percent was recycled or composted, and 14.5 percent was incinerated. National figures for 2003 were not yet published when this report was printed.

In 2003, Illinois landfills accepted more than 57 million gate cubic yards of solid waste. Most Illinois waste was discarded in landfills within our borders. Wastes entering or leaving Illinois are not believed to noticeably affect this equation. Of all solid waste landfilled in Illinois in 2003, 11 percent, or about 6.2 million cubic yards or 1.9 million tons, came from 11 other states. We know this because Illinois landfills have reported these quantities to the Illinois EPA since 1992. However, waste haulers are not required to report how much Illinois waste they transport to landfills in other states or from which counties in Illinois waste is transported. Some local solid waste coordinators may have this information. Their contact information is found in Appendix K of this report.

#### Almost 37 percent of municipal waste is recycled

Much of Illinois is rural and far from recycling markets. However, most local governments have attempted to continue recycling education efforts, and to collect recycling data from haulers as an additional public service.

Local recycling coordinators in Illinois claim that almost 6 million tons of municipal waste were recycled in 2003. Total municipal waste generated is 16.2 million tons. Dividing the amount recycled (6 million tons) by the amount generated (16.2 million tons) equals a 37 percent recycling rate.

Most of the counties in the Chicago Metropolitan area voluntarily report recycling and waste generation figures annually. In this area, there are adequate recycling markets and public interest and recycling is high. In general, the most populated areas of the State voluntarily report waste generation and recycling data annually to the Illinois EPA.

## What's happening in the solid waste industry in Illinois?

- Fifty active landfills in 2003, most with larger capacity
- In Southern Illinois, new landfills are open or proposed and two plan to expand
- A few compost facilities are closing. The agricultural community is managing landscape waste at "agronomic rates" on their farmland
- Continued private ownership and operation of landfills in Illinois
- Waste transfer out of metropolitan Chicago area into adjacent states, and to north and central Illinois counties continues into 2003
- More transfer stations in Chicagoland suburbs and elsewhere in Illinois obtain local siting and permits to operate.



#### 2003 Annual Report

- Waste disposed in landfills, 2001-2003 (in gate cubic yards and in gate tons)
- Remaining disposal capacity as of Jan. 1, 2003, and Jan. 1, 2004 (in gate cubic yards)
- Specification pages for 56 landfills, 111 transfer stations and 59 compost sites
- Waste generated and recycled, 2003 (in tons)
- Waste handled by transfer stations, 2001-2003 (in tons)
- Waste composted, 2001-2003 (in tons)

**Topics Covered** 

## Burn Barrels Outreach Campaign

Illinois EPA began a Burn Barrel Public Education Campaign in September 2004, with funding from U.S. EPA. The goal of this 10-week initiative is to educate the public about the environmental hazards of burning household waste and help them find alternative disposal options. The campaign will consist of newspaper advertisements and radio spots targeted in various parts of Illinois.

Local governments, including Solid Waste & Recycling Coordinators and delegated agencies, could become a great asset for us in promoting this public education campaign. Our limited resources with combined partnerships (federal funding) could still influence some citizens to make better choices for waste disposal.

Two newspaper ads may include local contact information, and may be placed in local newspapers. Our web site, www.lllinoisburnbarrels.org could link to yours. Illinois EPA brochures and fliers or U.S. EPA brochures are also available for distribution.

For more information, contact Robert Fanning, Associate Director's Office, at 217-558-6716. ♦

## New and Expanded Environmental Program Fees in Illinois

The Illinois General Assembly approved Governor Rod R. Blagojevich's proposal for new and increased fees for several types of environmental programs operated by Illinois Environmental Protection Agency to implement federal and state regulations.

Those fees are authorized under Senate Bill 1903 (Public Act 93-32, signed into law on June 20, 2003), and the fees became effective on July 1, 2003, the beginning of the state fiscal year.

The fees will impact a wide range of facilities, including landfills.

Municipal waste landfill operators currently pay two fees based upon the volume of waste received each year. Both of these fees (Solid Waste Tipping Fee and Subtitle D Fee) have been increased beginning with the waste received on or after July 1, 2003.

The fee depends on the total volume of waste received in a calendar year. Operators that received more than 150,000 cubic yards of waste in a year have the option of measuring waste by volume (cubic yards) or weight (tons) and deciding which unit to use to calculate the fee payment. Operators that receive less than 150,000 cubic yards in a year might fall into one of four other fee payment categories (see table below). These categories have remained the same.

Notices were sent by Illinois EPA to current permit-holders specifying their obligations under the new fee schedule. Permit-holders should be aware that failure to pay fees when they are due could result in a referral to the Attorney General's Office and potential penalties, pursuant to statute.

However, solid waste surcharges paid to local governments remain the same as those mentioned in the Illinois Environmental Protection Act, Section 22.15(j).

Additional information or assistance is available by contacting the Bureau of Land Financial Management Unit at 217-524-4337.

#### State Solid Waste Surcharge Fees would pay a new and a new solid waste fee of: Landfills Receiving: Subtitle D Fee greater than 150,000 cu. yds./yr. \$2.00/ton or \$0.95/cy \$0.22/ton or \$0.101/cy between 100,000 and 150,000 cu. yds./yr. \$52,630 \$7,020 between 50,000 and 100,000 cu. yds./yr. \$23,790 \$3.120 between 10,000 and 50,000 cu. yds./yr. \$7,260 \$975 less than 10,000 cu. yds./yr. \$1,050 \$210

#### **About \$1 million per acre**

Developing a landfill requires enormous investments in land and equipment totaling millions of dollars, plus engineering expenses, fees to state and local governments, taxes, normal operating costs and additional millions set aside for post-closure care. One industry rule of thumb says it takes about \$1 million per acre to design, build, permit, operate, and conduct post-closure care at a landfill today. Patrick Engineering Inc., Springfield, designed plans for several counties in Illinois in 1994, which included landfill economic studies, describing costs necessary to build 100 tons per day (TPD), 500 TPD and 1,000 TPD landfills. As with everything, costs have gone up, no doubt.

These costs included pre-development stage, site development, site operation, closure costs, post-closure costs, and financing issues.

#### Landfills are developed cell by cell

Landfills are divided into sections called cells, which are developed as needed, filled systematically so that specific loads of waste can be located weeks or months later, and covered with soil or other materials to prevent the spread of odors and vermin.

Trucks arriving at a landfill are inspected for prohibited nonhazardous wastes (Illinois bans landfilling of liquids, motor oil, whole tires, and landscape wastes) and for hazardous wastes. Loads are weighed and details about them are recorded. They are then taken to the exposed portion of the active cell, which is known as the working face.

Trucks empty their loads at the working face, where specially modified bulldozers spread and compact the waste, crushing it to eliminate air pockets and squeezing it into the smallest space possible.

During 2003, 50 Illinois landfills reported receiving a total of 57 million gate cubic yards (almost 17.3 million gate tons) of solid waste. A ranking of these facilities (Appendix C) finds the top five landfills received 50.5 percent of waste received in Illinois. This unequal distribution of waste creates a large difference between an *average* landfill, which would have accepted almost 1.1 million gate cubic yards (about 346 thousand gate tons) of waste, and a *median* landfill, which would have received about 518 thousand gate cubic yards (almost 157 thousand gate tons).

#### **Closings cut capacity**

Three landfills closed their gates between 2001 and 2003. They were: Region 1: Freeport Municipal Landfill #4 (ceased accepting waste in April 2003); Region 2: Wheatland Prairie RDF (June 18, 2001) and CID RDF (Area 3 only) Dec. 31, 2003. Area 4 is a hazardous waste site that remains open.

Landfills projecting closure dates prior to the end of 2003 are as follows: Region 3: Streator Area Landfill #3 (expansion under review); Region 6: South Chain of Rocks RDF (still open as of September 2003); and in Region 7: Saline County Landfill (temporarily closed, appealing permit denial).

## **Delegated Inspection Program**

The Illinois EPA has delegated inspection authority to 17 county agencies, the Ambraw Valley Solid Waste Agency, and Chicago. This program takes advantage of additional staff resources at the local level.

Delegation agreements authorize these agencies to conduct many of the duties that would otherwise be performed by an Illinois EPA field office: investigating suspected violations of land pollution laws and reports of open dumping, and inspecting landfills, transfer stations and compost facilities permitted through the Agency's Bureau of Land. Inspections can also include industrial landfills and monofills (private facilities that do not accept municipal solid waste).

Thousands of inspections of pollution control facilities and other sites were completed by delegated agencies during 2003. These efforts at the local level stimulate the regulated community to take all necessary steps to comply with environmental regulations. Also, prompt response by local authorities does much to curtail open dumping, unfortunately still a common practice throughout Illinois.

In 2003, a team of county and Agency staff developed a solid waste inspection training manual for its field operations personnel at the Agency's regional offices and for our delegated partners.

## Average Illinois Landfill, 2003

#### Waste Disposed

1.1 million gate cu. yds. (about 346 thousand gate tons)

#### **Capacity Available**

13.8 million gate cu. yds. (4.2 million gate tons)

#### **Gate Cubic Yards and Tons**

Illinois landfills are required to report to the Illinois EPA the quantities of waste received during each calendar year. They must also calculate how much capacity remains available for future waste disposal as of Jan. 1.

These figures are submitted to the Agency in "gate cubic yards," or the volume of waste entering the landfill's gate. Remaining capacities are expressed as *certified* gate cubic yards, meaning that the calculations have been certified as true and accurate by a licensed professional engineer. These numbers are found on the landfill specification pages in each regional section of this report.

The term "in-place cubic yards" is used to indicate wastes that have been compressed to a half or a third or a quarter of their original volume, depending on the degree of compaction achieved by the landfill.

Gate cubic yards can be difficult to visualize. To aid the reader, we have divided gate cubic yards by an industry standard of 3.3 to achieve approximate tons. In other words **3.3 gate cubic yards = one ton.** 

Waste combusted

Ac	ronyms Used in this Report
AKA	Also known as
CS	Compost site
LF	Landfill
LSW	Landscape waste
MRRF	Material Recycling and Recovery Facility
PPD/PCD	Pounds per person per day/Pounds per capita per day
RDF	Recycling and Disposal Facility
TPD	Tons per day
TPY	Tons per year
TS	Transfer station

#### Landfills seek to expand

Milam Recycling Disposal Facility, East St. Louis, increased its permitted disposal area in 2002. Streator Area Landfill #3, Streator, and Saline County Landfill, Harrisburg plan to expand their disposal areas in the near future.

Additional capacity at Sangamon Valley Landfill in Region Five was unavailable until July 2003, then the new owner/operator remedied the site's environmental issues to appease the county court. Illinois EPA also approved its application to re-open.

Southern Illinois Regional Landfill, DeSoto, also has a permit application under review to expand.

#### **USEPA's MSW Report, 2000**

National solid waste data are available in the report Municipal Solid Waste in the United States: 2000 Facts & Figures, published June 2002. To get a copy, contact USEPA at www.epa.gov/osw and search by report number EPA530-S-02-001. This report contains information about waste generation and categorizes the municipal solid waste stream by waste type. The executive summary is abstracted below. No newer figures were available at the federal level.

14.5

Natio	nal Figures for	2000 Reported	by USEPA1

Number of municipal solid waste landfills in the USA 1.967 Average number of landfills per state 39 PPD<sup>2</sup> **Million Tons Percent** Waste generated 231.9 4.5 Waste recycled and composted 69.9 Waste recycled 53.4 30.1 Waste composted 16.5 70 Waste landfilled and combusted 162.0 55.3 Waste landfilled 128.3

33.7

Source: Municipal Solid Waste in the United States: 2000 Facts & Figures, USEPA Office of Solid Waste and Emergency Response, June 2002
PPD = Pounds Per Person Per Day

#### Waste imported and exported in 2003

Perhaps even more revealing, state data show, in the table on bottom of page 6, views of waste disposal and landfill capacities on a per capita basis. Chicago Metropolitan Region has the lowest remaining capacity per capita. There is a moratorium against landfills within Chicago's city limits and land prices have high values. Waste generated by 8.6 million people of the Chicago Metropolitan region then becomes a state-wide problem, and also affects available capacity in adjacent states of Indiana and Wisconsin.

Siting of new landfills or expansion of existing landfills in Northwest and Central Illinois might help alleviate this situation. Land prices are found to be lower in these areas.

Indiana Department of Environmental Management (IDEM), Indianapolis, has not yet released its 2003 edition, but reported in its "2002 Summary of Indiana Solid Waste Facility Data" that 88 percent of waste imports come from 29 Illinois counties. Almost 1.4 million tons of Illinois waste were imported into Indiana in 2002. Illinois waste in 2002 was sent to 14 landfills in 12 Indiana counties for disposal: Fulton, Greene, Hendricks, Lake, LaPorte, Newton, Pike, Putnam, Vanderburgh, Vermilion, Vigo and White.

Cook County, Illinois, (County Seat, Chicago) sent to Indiana's landfills and transfer stations almost 1.2 million tons of waste in 2002.

Any limits to out-of-state waste disposal in other states, or capacity shortages, would put pressure on the Chicago Metropolitan areas waste management systems and could cause a local shortage in landfill disposal capacity.

The tonnage of waste from Indiana counties that was sent to Illinois landfills in 2003 as reported by them totaled 42,210 tons. Indiana's waste was managed by 10 Illinois landfills, located mainly in East Central Illinois.

For a copy of Indiana's 2003 report, contact Michelle Weddle (IDEM) at 317-233-4624.

#### State of Origin of Wastes Received at Illinois Landfills in 2003<sup>1</sup>

Eleven percent of all solid waste landfilled in Illinois in 2003 is 6.2 million gate cubic yards (1.9 million tons). This is the amount which came from out-of-state. However, waste haulers are not required to report how much Illinois waste they transport to landfills in other states or from which counties (in Illinois) waste is transported. The 2003 amount is up just one percent from the previous year.

Most states exporting waste to Illinois are neighbors of Illinois and share its borders.

State of Origin	Cu. Yds.	Percent
Missouri	4,993,966	80%
Iowa	878,321	14%
Indiana	139,293	2%
Kentucky	5,339	< 1%
Wisconsin	165,068	3%
Other States <sup>2</sup>	24,868	<u>&lt; 1</u> %
Total	6,206,855	100%

<sup>&</sup>lt;sup>1</sup> Twenty-five Illinois landfills accepted waste from 11 other states in 2003.

#### Illinois Landfills: Waste Accepted in 2003 Versus 2002

	Landfills Accepting Waste	Waste Acce	oted, Gate Cu. Yds.	Yearly Ch	ange	2003 Waste Share of
Region	2003	2003 2	20023	Cu. Yds.	Percent	State Total
One: Northwestern Illinois	8	12,631,640	11,221,557	+ 1,410,083	+ 12.6	22.1
Two: Chicago Metropolitan	9	12,402,321	13,970,429	- 1,568,108	- 11.2	21.7
Three: Peoria/Quad Cities	8	4,357,705	4,036,121	+ 321,584	+ 8.0	7.6
Four: East Central Illinois	9	14,653,759	13,811,429	+ 842,330	+ 6.1	25.7
Five: West Central Illinois	5	1,849,110	1,747,874	+ 101,236	+ 5.8	3.2
Six: Metropolitan East St. Louis	6	9,165,066	8,168,149	+ 996,917	+ 12.2	16.1
Seven: Southern Illinois	5	1,990,192	1,694,507	+ 295,685	+ 17.4	3.5
Totals	50	57,049,793	54,650,066	+ 2,399,727	+ 4.4	100

Includes facilities that accepted municipal waste for less than one complete calendar year.

<sup>&</sup>lt;sup>2</sup> Arkansas, Georgia, Kansas, Minnesota, Nebraska, and Tennessee

<sup>&</sup>lt;sup>2</sup> Includes 6,206,855 cubic yards of out-of-state waste (11% of state total) accepted by 25 Illinois landfills during 2003.

Includes 5.800.977 cubic vards of out-of-state waste (10% of state total) accepted by 26 Illinois landfills during 2002,

#### Illinois Landfills: Remaining Capacities Jan. 1, 2004 Versus Jan. 1, 2003

	Landfills Reporting	Demontral Connec	situ. Ooto Ou Vdo	Vaarby Cha		Capacity
Region	Capacity 1-1-04	1-1-04	city, Gate Cu. Yds 1-1-03	Yearly Cha Gate Cu. Yds.	nge Percent	Share of State Total
One: Northwestern Illinois	7	150,019,000	158,998,000	- 8,979,000	- 5.6	22.2
Two: Chicago Metropolitan <sup>2</sup>	9	59,755,000	73,994,000	- 14,239,000	- 19.2	8.9
Three: Peoria/Quad Cities	8	179,875,000	177,195,000	+ 2,680,000	+ 1.5	26.7
Four: East Central Illinois	9	63,128,000	80,712,000	- 17,584,000	- 21.8	9.4
Five: West Central Illinois	5	53,924,000	51,499,000	+ 2,425,000	+ 4.7	8.0
Six: Metropolitan East St. Louis	6	124,149,000	112,470,000	+ 11,679,000	+ 10.4	18.4
Seven: Southern Illinois <sup>3</sup>	5	43,791,000	45,794,000	- 2,003,000	- 4.4	6.5
Totals	49	674,641,000	700,662,000	- 26,021,000	- 3.7	100

<sup>&</sup>lt;sup>1</sup> Includes capacity at one reactivated facility: Sangamon Valley Landfill which re-opened in July 2003.

#### Slight capacity loss documented on Jan. 1, 2004

In a year that brought a 3.7 percent decline in landfill capacity, Southern Illinois declined only 4.4 percent and Northwestern Illinois only 5.6 percent. The largest drop was in East Central Illinois, a 21.8 percent decline.

The table below compares landfill remaining capacities in "snapshots" taken Jan. 1, 2003, and Jan. 1, 2004. Capacity drops of 21.8 percent and 19.2 percent in East Central Illinois and Chicago Metropolitan areas respectively, are somewhat counter-balanced by expansions in Metropolitan East St. Louis, which had a capacity spurt of 10.4 percent.

Next year, capacity will be boosted by two new landfills (Prairie View Landfill, Wilmington, and Perry Ridge Landfill, DuQuoin), four expansions and one upgraded landfill (Indian Creek Landfill #2, Hopedale).

## Landfill Opening Planned in Southern Illinois

Southern Illinois anticipates the opening of Perry Ridge Landfill in DuQuoin (Perry County) which planned to open in March 2004. Southern Illinois Regional Landfill also received Illinois EPA approval to expand on July 2, 2004.

#### Waste Disposed and Landfill Capacity Per Capita; Landfill Life Expectancy

	Estimated	Waste Dispos	ed, Cu. Yds. 1	Remaining Cap	oacity, Cu. Yds	Landfill Life
Region	Population	2003	Per Capita	Jan. 1, 2004	Per Capita	Years <sup>2</sup>
One: Northwestern Illinois	807,640	12,631,640	15.6	150,019,000	185.7	12
Two: Chicago Metropolitan	8,576,656	12,402,321	1.4	59,755,000	7.0	5
Three: Peoria/Quad Cities	760,144	4,357,705	5.7	179,875,000	236.6	41
Four: East Central Illinois	858,790	14,653,759	17.1	63,128,000	73.5	4
Five: West Central Illinois	561,922	1,849,110	3.3	53,924,000	96.0	29
Six: Metropolitan East St. Louis	708,732	9,165,066	12.9	124,149,000	175.2	14
Seven: Southern Illinois	434,527	1,990,192	4.6	43,791,000	100.8	22
Totals	12,708,411	57,049,793	4.5	674,641,000	53.1	12

<sup>&</sup>lt;sup>1</sup> Amounts reported in gate cu. yds.

<sup>&</sup>lt;sup>2</sup> Does not include any capacity for Community Landfill or Prairie View Landfill (new in 2004).

<sup>&</sup>lt;sup>3</sup> Does not include capacity for Perry Ridge Landfill (new in 2004).

<sup>&</sup>lt;sup>2</sup> Remaining capacity divided by waste disposed. Tells how long a region may be served by local landfills at current disposal rates, barring capacity adjustments, until capacity is depleted..

#### Statewide Landfill Capacity Is Abundant Despite Same Number of Facilities

At the end of each year, Illinois landfill operators calculate how much waste they will be able to accept in the future. This volume is known as remaining or available capacity, and is expressed in gate cubic yards, meaning waste received at the landfill's gate before it is compacted. One industry rule of thumb says 10 gate cubic yards of waste can be compressed into five compacted cubic yards. Obviously, the greater the compaction, the more waste can be buried.

In 2003, 50 landfills reported accepting 57 million gate cu. yds. of waste from Illinois counties and 11 other states besides Illinois. The 675 million cubic yards of available capacity allows for 12 years of landfill life.

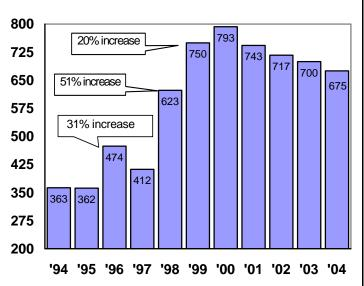
#### **Tight Regulations Force Cutbacks**

#### Active landfills accepting waste each year

#### 180 150 120 90 60 59 58 56 53 53 52 50 30 0 '95 '96 '97 '98 '99 '00 '01 '02 '03

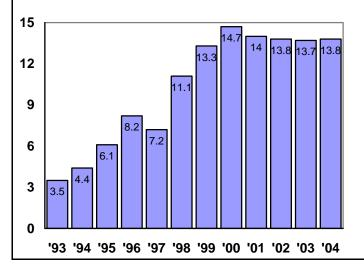
#### **Pushing Survivors To Build Capacity**

Available landfill space, millions of gate cubic yards



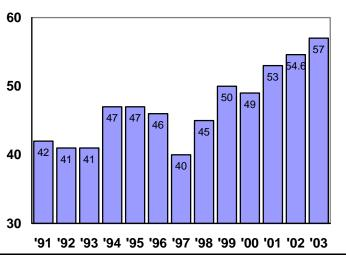
#### **Average Landfill Capacity Steady**

#### Millions of gate cubic yards



#### **While Disposal Rates Remained Constant**

Wastes landfilled, millions of gate cubic yards



Nev	v Facilities Pern	nitted to be	e Constru	icted or to Expand	
Region	Landfill	Municipality	Opening Date	Details	Design Airspace (cu. yds.) <sup>1</sup>
One: Northwestern Illinois	Winnebago Rec. Svs.	Rockford	4-27-04	N & S Unit Vertical & Horizontal expansion	1,798,840
Two: Chicago Metropolitan	Prairie View RDF	Wilmington	1-16-04	223 ac.	30,196,438
Three: Peoria/Quad Cities	Envirofil of Illinois Inc.	Macomb	4-20-04	57 ac. horizontal/19 ac. vertical	9,250,000
Three: Peoria/Quad Cities	Indian Creek LF #2	Hopedale	6-30-04	36.27 ac.	2,661,136
Five: West Central Illinois	Sangamon Valley LF	Springfield	7-7-03	50.31 ac. lateral exp.	5,135,625
Six: Metro East St. Louis	Milam RDF	E. St. Louis	10-16-03	4.75 million exp.	19,450,000
Seven: Southern Illinois	Perry Ridge	DuQuoin	5-2004	141 ac.	14,872,900
<b>Total</b> <sup>1</sup> Includes space for waste, in	ntermediate or daily cov	er and capacity	(in-place cubi	c yards)	83,364,939

#### Municipal Waste Management Plans and Plan Updates

The Solid Waste Planning and Recycling Act requires all Illinois counties and the city of Chicago to develop, adopt and implement 20-year municipal waste management plans.

Every five, 10 and 15 years, each plan must identify changes in planning areas, evaluate progress in the plan implementation and, if necessary, revise plan recommendations and goals. A county also has the option of updating its solid waste generation rate. The plan is then submitted to the Illinois EPA for review and comment.

Questions concerning these plans should be directed to the appropriate local administrators listed in Appendix K of this report. Due dates for plan updates are found in Appendix L.

Contact Ellen Robinson for more information about this requirement of state law at 217-785-8604.

#### Municipal waste management in Illinois: 2003

Landfilling continues to play the largest role in the handling of municipal waste in Illinois. It is estimated that almost 75 percent was landfilled in 2003. Waste data collected from landfills (17.3 million tons), compost sites (366,571 tons), and the amount reported as recycled by local recycling coordinators (about 6.0 million tons) were added together and percentages of each were calculated.

Waste generation as calculated by recycling coordinators does not include the composted amounts managed by homeowners, or incineration for volume reduction using burn barrels. Neither does the composted amount include that managed on-farm at agronomic rates. No amount was burned in commercial incinerators in 2003 in Illinois.

Municipal waste management computes to the following rates: landfilling: 73.1 percent; recycling: 25.3 percent and composting: 1.6 percent. These figures as outlined below in the pie chart might be the more accurate figures for Illinois.



#### **Amount recycled**

Solid waste coordinators have many priorities to balance. More pressing priorities of public health concern such as West Nile Virus and bioterrorism, plus limited funding for solid waste planning studies, have diverted the attention of many away from solid waste management issues during the past few years. Therefore, the 37 percent recycling rate reported should be considered an estimate. Actual figures may be lower or higher.



Municipal Waste Generated & Recycled							
	Estimated <u>Waste Generated</u> <u>Waste</u>						
Region	Population	Tons	PCD 1	Tons	Percent		
One: Northwestern Illinois	807,640	820,148	5.6	190,895	23.3		
Two: Chicago Metropolitan	8,576,656	11,903,588	7.6	5,017,329	42.1		
Three: Peoria/Quad Cities	760,144	926,220	6.7	243,008	26.2		
Four: East Central Illinois	858,790	952,240	6.1	210,538	22.1		
Five: West Central Illinois	561,922	538,045	5.2	81,732	15.2		
Six: Metropolitan East St. Louis	708,732	632,188	4.9	182,873	28.9		
Seven: Southern Illinois	434,527	389,469	4.9	56,637	14.5		
Total	12,708,411	16,161,898	7.0	5,983,012	37.0		

#### **State Solid Waste and Recycling Grants**

The Department of Commerce and Economic Opportunity (DCEO), Bureau of Energy and Recycling issues a number of grants to governments, not-for-profit organizations and businesses.

For information about grant programs promoting recycling efforts, contact these DCEO staff members.

<u>Di</u>	<u>vision and Contact Person</u>	<u>Phone</u>
•	Recycling & Waste Reduction Division	217-782-7887
•	Resource Recovery Section	217-524-0933
•	Resource Development Section	217-785-2006
<b>♦</b>	Education, Research and Development Ron Swager, Manager	217-785-3498

For information about recycling, visit their web site at www. illinoisbiz.biz and click on the energy and recycling tab.

## Who to Call for Help With Specific Problem Waste

The Illinois EPA supports a number of waste disposal and recycling efforts aimed at helping households and selected institutions safely dispose of household hazardous waste, scrap tires, leftover paint, used motor oil, educational hazardous waste and more.

To obtain the latest information about these programs, or to learn the dates, times and locations of drop-off collections, please call one of the following:

- Dan Rion, at 217-782-9294, concerning scheduling of Household Hazardous Waste collections; concerning what to do with waste paint and used motor oil;
- ◆ Tap Hefley or Todd Marvel, at 217-785-8604, concerning scrap/used tire disposal;
- ◆ David Saladino, at 217/558-4115 concerning high school laboratory hazardous waste and used fluorescent and high intensity light bulb disposal.

## On-Farm Composting Facilities

In rural areas, farming provides an outlet for landscape waste management through the Illinois Environmental Protection Act's provisions for on-farm exemption and agronomic rate application, Section 830.106 a) and b). While the agronomic rate application has only one limit (20 tons per acre per year); other requirements must be met to be permit exempt:

- The site and where the finished compost is to be used, must be on property operated by the farmer doing the composting. The property used for the composting process cannot be more than two percent of that farmer's total acreage.
- The compost site, and the land where the compost is to be used, shall be "principally and diligently devoted to the production of agricultural crops."
- The land used and the farmer shall not be connected to a waste hauling company, or a generator of non-agricultural compost materials (tree trimming businesses, nurseries, cemeteries and utility companies). If the farmer is paid to haul the landscape waste to the site, he would not be qualified for the exemption.
- The compost needs to be used within 18 months from the day waste was first brought to the site.
- The compost site and use area meet required setbacks from wells (200 feet), nearest residence (onefourth mile) and groundwater (five feet). It cannot be within the 10year flood plain, or have more than 10 occupied non-farm homes within one-half mile.
- The farmer registers the site with the Illinois EPA, and submits an annual report.

#### Composting is increasing by 3.5 percent

Landscape wastes were banned from Illinois landfills beginning July 1, 1990. The number of compost sites now stands at 38, two less than in 2002.

Compost facilities report to the Agency each year the quantities of waste accepted. In 2003, the state's compost facilities processed 366,571 tons of landscape waste, a 3.5 percent increase from 2002's total of 354,333 tons.

Chicago Metropolitan area compost sites take five of the top 10 spots in terms of waste accepted in 2003. Number one, two and three ranked sites, located in McHenry, Kankakee and Kendall counties respectively, took in one-third of the wastes composted in Illinois in 2003.

However, increasing amounts of landscape wastes in all parts of the State are being handled by permit-exempt farms, which are described next.

Compost Facilities: Waste Handled 2003				
ons				
,125				
,863 ,407				
,830				
15				
,774				
,557				
,571				
•				

#### **On-farm composting facilities**

If the farmer meets the requirements shown in the adjacent sidebar, then a composting permit is not needed. However, the sites are still subject to the minimum performance standards of Section 830.202 of the Act. These requirements include controlling odors, processing waste within five days, run-off and run-on control and windrow construction. They must have written plans for the intended use and for odor control. The only minimum standards they are not required to meet are posting an entrance sign and record keeping of complaints. They are not subject to any of the standards for permitted compost sites.

Due to the limitations of the exemption, the finished compost may not be sold, given to others, or used as alternate daily cover at landfills.

#### Transfer station and recycling center regulations proposed

The Agency has met with interested parties and organizations about regulations for recycling and transfer stations. The Illinois Pollution Control Board web site **www.ipcb.state.il.us** has more details about the rule-making process.

Transfer Stations: Waste Handled in 2003					
Region	Facilities	Tons			
One: Northwestern Illinois	6	146,216			
Two: Chicago Metropolitan	62	4,801,549			
Three: Peoria/Quad Cities	4	15,625			
Four: East Central Illinois	7	9,400			
Five: West Central Illinois	3	165,000			
Six: Metropolitan East St. Louis	6	60,209			
Seven: Southern Illinois	3	60,256			
Total	91	5,258,255			

Each region contains active sites that did not report amounts of waste accepted.

In 2003, 44 of the 91 active transfer stations (48.4 percent) voluntarily reported handling nearly 5.3 million tons of trash, or nearly 30.4 percent of waste landfilled statewide. If the number of active landfills falls from 50 in 2003, to the mid-40s, or even the upper-30s, over the next decade, the number of transfer stations can be expected to grow, as will the amount of waste they will handle.

The Agency requested data from transfer stations, but not all of the facilities chose to voluntarily return the survey; so it is assumed that transferred amounts of waste are under-represented in this report.

We do know which transfer stations were accepting waste, because they are inspected on a regular basis by our Field Operations staff and the delegated agencies.

#### **Project TREAD launched**

Project TREAD (Tire Reduction, Education and Disposal) is the Illinois EPA's outreach effort to increase the public's awareness and assistance for the Illinois EPA's Used Tire Program in response to the serious West Nile Virus situation in Illinois.

In addition, the Illinois EPA issued a fact sheet in early 2003 called "Used Tires and the West Nile Virus." This fact sheet identifies the link between improperly managed used and waste tires and the proliferation of disease-carrying mosquitoes that results in an increased risk and occurrence of West Nile Virus. The fact sheet is available on our web site at <a href="http://www.epa.state.il.us/land/tires/images/project-tread.pdf">http://www.epa.state.il.us/land/tires/images/project-tread.pdf</a>.

For further information on the Illinois EPA's Used Tire Program, go to http://www.epa.state.il.us/land/tires/index.html.

## Illinois EPA Enlists More Citizen "Tire Spotters": Project TREAD Launched

Illinois Environmental Protection Agency Director Renee Cipriano announced on March 20, 2003, the launch of "Project TREAD" that will seek additional help from the public and local officials to identify and remove illegal tire dumps.

"Illinois EPA's Used Tire Management Program cleaned up more than 1.1 million waste tires last year that were potential breeding grounds for mosquitoes that may spread West Nile virus and other diseases," said Director Cipriano.

"Project TREAD (Tire Reduction, Education and Disposal) will urge citizens and local officials to report improperly discarded tires to the Illinois EPA and/or to local police," Director Cipriano added.

Fact sheets addressing the hazards posed by abandoned used tires will also be sent to local officials across the state.

Public Service Announcements will also be mailed to radio stations statewide and Illinois EPA will give special recognition to those officials and citizens who make outstanding contributions to Project TREAD.

"In addition to the more than 1,000 inspections done by our staff each year, we rely on tips from the public and local officials to track down renegade tires," noted Director Cipriano.

If mosquito larvae are found, the inspector applies a larvacide and takes immediate action to have the tires removed and disposed of properly.

Illinois EPA is part of the state's West Nile Virus Task Force and last year cleaned up more than 50,000 waste tires at the request of the Illinois Department of Public Health and local health departments.

Approximately 12 million used tires are generated each year in Illinois. While most are now managed properly as a result of oversight by our Used Tire Management Unit, there are still hundreds of thousands of tires that need to be removed from illegal sites each year. •

## Alternative re-use of Construction and Demolition Debris

The Illinois Environmental Protection Act was amended in July 2003 to increase the opportunities for beneficial reuse of clean construction and demolition debris. Clean construction or demolition debris includes uncontaminated concrete with no protruding metal bars, bricks, rock, stone; reclaimed asphalt pavement; and soil from construction or demolition activities.

Prior to July 2003, use of this material without being classified as disposal of solid waste was mainly limited projects where it was used "below grade." This meant the material was used to fill a quarry, borrow pit or other constructed excavation. It could also be used in engineered construction projects.

The changes to Section 3.160 of the Act removed the "below grade" requirement. It was replaced by the limitation that the fill is placed no higher than the existing elevation of the area immediately adjacent to the site prior to filling. With this change, leveling parking lots and filling in ravines can now be done without being part of an engineered project. Please refer to the whole text of Section 3.160 prior to beginning a project, as there are other limitations and conditions that must be taken into account before using the material.

The Illinois Environmental Protection Act and the Rules and Regulations of the Illinois Pollution Control Board are available on the Internet. Go to the Agency's web site, www.epa.state.il.us and choose "Rules and Regulations". This will provide links to the Illinois Pollution Control Board and Secretary of State web sites where this information is kept.◆

#### Permitting requirements of Illinois EPA

New landfills or landfill expansions cannot be built unless the Bureau of Land issues a permit. Issuance of a Bureau of Air permit to a landfill identifying it as a potential new source of air pollution must also be obtained.

An initial completeness review of a permit application normally takes 30 days. If omissions are found, the application is rejected as incomplete. The applicant then has 35 days to provide additional information to make an application complete. Once an application is found to be complete, technical reviews are conducted.

#### Approval or denial of permit applications

During the review period, comments are solicited from Bureau of Land's Regional Office, Groundwater Assistance Unit and the Solid Waste Unit. After review of the application, the addenda, and comments from public officials, the general public and the regional office, final action is ready to be taken.

If the reviewers have found the application to completely adhere to applicable environmental regulations, the permit is approved outright or with special conditions. If the application is deficient, the Permit Section denies the permit.

Rather than sending out a formal denial letter, the reviewer prepares a draft denial letter which explains the areas in the application that are deficient. The applicant has a choice of either providing some additional information in the form of an addenda to the original application or asking the reviewer for a formal denial that could be appealed to the Illinois Pollution Control Board. Additional information is usually provided. Approval or denial of a permit application takes 180 days, unless an extension is granted.

If the application is denied, an owner/operator could submit a new application, appeal the Agency's denial of the permit through the Illinois Pollution Control Board or they could abandon the project. Most choose to submit a new application, starting the 180-day process over again.

Permits for landfills contain detailed requirements for the design, construction, capacity and operation of the landfills. They also contain stringent requirements for monitoring the groundwater beneath and around the landfill to detect releases from the landfill that would adversely impact the quality of the groundwater. Finally, the permit contains detailed requirements to properly "close" the landfill once it has been filled to permitted capacity and to provide for proper care of the landfill after it has been closed.

From time to time, the owner/operator of a landfill must modify the facility's permit. These modifications can address many things, including changes in construction and/or operational practices; construction of cells within the permitted landfill boundaries; and groundwater monitoring issues.

This report attempts to document significant permit actions. However, only those permit actions which change the items mentioned in "Facility Facts" section of the landfill specification pages are acknowledged. Pay close attention to the footnotes on each facility specification page for permit actions made during 2001, 2002 and 2003, and on page eight of the Introduction there is a chart entitled "New Facilities Permitted to be Constructed or to Expand."

For more information about items discussed in this report, contact the Agency's Freedom of Information Officer at FOIA@epa.state.il. us. You may also fax requests on letterhead to 217/782-9290. Be very specific in your request for information and include the site's identification number, if possible.

#### Closure and post-closure care period

Once a landfill has received its permitted volume of waste, it must be "closed" in accordance with an approved plan and with Illinois landfill regulations. Proper closure of a landfill includes establishing a proper grading plan to allow for precipitation to run off of the landfill, constructing a final cover over the waste to minimize the amount of precipitation that can infiltrate the landfill, establishing a vegetative cover system over the final cover system to minimize erosion and finalizing the gas and leachate management systems to ensure that gas and leachate generated in the landfill after the landfill is closed are properly managed.

After a landfill has been properly closed, it must then receive at least 30 years of post-closure care. Proper post-closure care includes maintaining the vegetative cover to ensure it does not erode, monitoring the groundwater to ensure there have been no releases due to the landfill, and removing the gas and leachate generated in the landfill to ensure that they do not have adverse impacts on the area surrounding the landfill.

Closure activities, depending on the site, may include: capping the landfill; installing monitoring devices if they are not already in place; providing topsoil, seeding, and mulching as necessary; and possibly converting the land for follow-up use. Routine post-closure care continues for 30 years after a landfill ceases to accept waste and includes maintaining the surface cover, monitoring gas produced, flaring or collecting any gas, monitoring, pumping and transporting any leachate, and monitoring groundwater. Estimates for both closure and post-closure care costs must be based on an engineering estimate of the cost for a third party to perform the necessary work and maintenance. Financial assurance is also required for corrective action measures, such as remediation of groundwater contamination.

## Financial Assurance Requirements

Funding for landfill closure, postclosure maintenance and corrective action must be provided by the landfill owners and operators, ensuring costs are not borne by taxpayers. Many different mechanisms are available to help landfill owners prove now that they will be able to pay later.

Financial assurance mechanisms for landfill closure and long-term care fall into three broad categories: cash-inhand, in the form of trust funds or escrow accounts; third-party insurance, including letters of credit and surety bonds; and various types of selfinsurance. Self-insurance can include a financial test, a guarantee by a parent corporation or government entity, or deferred funding in the form of pledge of revenues. The state can further determine which mechanisms are allowable for publicly and privately owned landfills and how landfill owners and operators must provide accounting.

Closure and long-term cost estimates are revisited annually for active landfills. For those which closed under Part 807 regulations, review takes place every two years. Costs are updated based upon the remaining capacity in the landfill, the remaining post-closure care period, and adjusted for inflation. The funds available must be adequate to cover the projected costs.

For more information about Illinois regulations regarding financial assurance, contact Greg Bouillon, Bureau of Land, at 217-785-8604. ◆

## Solid Waste Landfill Terms Defined

Closure: procedure that a solid or hazardous waste management facility undergoes to cease operations and ensure protection of human health and the environment for the future.

Final Cover System: the materials or layers (i.e., erosion/vegetative layer, infiltration/barrier layer, drainage layer) installed over the top of a closed landfill to minimize infiltration and erosion.

Leachate: any liquid, including any suspended components in the liquid, which percolates through or is drained from waste.

Operation & Maintenance: activities conducted at a site to ensure that the treatment and containment system is functioning properly. This may include: grading, seeding and mowing the vegetative layer, monitoring and repairing gas and leachate collection systems; treating collected leachate; groundwater monitoring and maintaining; and repairing the physical integrity of drainage control structures.

Response Action: an action taken to reduce or control risks to human health and the environment.

Site Investigation: a study designed to gather data needed to determine the nature and extent of contamination.

#### Thirty-three abandoned landfills targeted for clean-up

In March 1999, the Illinois General Assembly appropriated \$50 million to clean up 33 abandoned landfills located in 21 counties throughout the state. Although these landfills stopped accepting waste, they were not properly closed. Resulting risks include contaminated drinking water, surface water pollution from run-off, odors and dead vegetation from methane accumulation, presence of vectors and other rodents, exposure to pathogens, exposure to hazardous materials present in exposed refuse, infectious wastes or hazardous substances present in the exposed refuse, and/or landslides due to differential settling or unstable slopes.

The corrective action conducted at these landfills often includes pumping of accumulated leachate, constructing an impermeable cover, grading and slope stabilization, and seeding of vegetation for erosion control. Several years of post-corrective care will also be necessary for maintenance and monitoring.

When corrective action is complete at all 33 landfills, as many as 12 of these may be available for use as green space using native vegetation, or serve municipal functions as city garages or parking lots.

Five years after inception of the program, 69 percent of the \$50 million allotted to clean up the 33 abandoned landfills has been spent. In 2003, response actions were completed at the Anna Municipal Landfill, Anna; Bi-State Disposal, Belleville; Chicago Heights Refuse Depot, Chicago Heights; Lewis Landfill, Beardstown; Prior Landfill and Prior-Blackwell Landfill, Centralia and H & L Landfill, Danville. Construction began at three landfills: Lewis Landfill, Beardstown; Chicago Heights Refuse Depot, Chicago Heights and Anna Municipal Landfill, Anna. Site investigations were conducted at four landfills: Bishop Landfill, Litchfield; Delta Regional Landfill, Mounds; Triem, Chicago Heights; and Morrison City Dump, Morrison. Operation and maintenance activities continued at Carlinville Landfill, Carlinville; Western Lion and Service Disposal Landfill, Mattoon; Steagall Landfill, Galesburg; Multi-County Landfill, Villa Grove; Waste Hauling Landfill, Decatur; Bath Landfill, Decatur; Paxton II Landfill, Chicago; Centralia Environmental Services Landfill, Centralia.

The Illinois EPA will make every effort to recover the State's corrective action costs from responsible parties.

For more information: a report entitled <u>Illinois FIRST Abandoned Landfill Program</u> is available on our Bureau of Land website; (click on clean-up programs, state response program, publications) or contact State Response Action Program Acting Manager, Neelu Reddy at 217-782-6761.

### Landfill liner study and continuing engineering education for Illinois EPA staff

Illinois EPA's Bureau of Land, Permit Section, wrote some recommendations in January 2003 for the 92nd General Assembly in fulfillment of House Resolution 715.

"A Study of the Merits and Effectiveness of Alternate Liner Systems at Illinois Landfills" is outlined on our web site. Methodology and conclusions reached, as well as the entire report, can be accessed at www.epa.state.il.us/land/publications/#solidwaste-permits.

In addition, Illinois EPA has provided civil engineering training for its staff. Topics included landfill liquid management, landfill gas emissions, slope stability and slope failures, and geotechnical engineering analysis. These classes were taught by civil engineering professors from Clemson University, Clemson, South Carolina, and University of Illinois, Urbana.

## Nonhazardous Solid Waste Management and Landfill Capacity in Illinois: 17th Annual Report (2003)

Section 4 of the Illinois Solid Waste Management Act requires the Agency to "publish a report regarding the projected disposal capacity available for solid waste in sanitary landfills. . . . Such reports shall present the data on an appropriate regional basis. . . [and] shall include an assessment of the life expectancy of each site."

This legislative mandate explains why the main body of this report is organized by seven Illinois EPA administrative regions, and why landfill capacity and life expectancy are emphasized in nearby tables and charts, and in text, tables, map symbology and landfill specification pages in the regional sections.

Other states which write a report similar to this are Florida, Indiana, Washington and Virginia. For more information contact Peter Gorer, Florida Dept. of Environmental Protection at 850-487-9532; Michelle Weddle, Indiana Dept. of Environmental Management at 317-233-4624; Ellen Caywood, Washington Dept. of Ecology at 206-459-6259; and John Ely, Virginia Dept. of Environmental Quality at 804-698-4249. Virginia's report is only available on the internet.

#### Conclusion

Our state-wide analysis of solid waste management is now concluded.

For more details about solid waste management throughout the seven Illinois EPA administrative regions of Illinois, see the body of the document on pages R1.1 through R7.16.

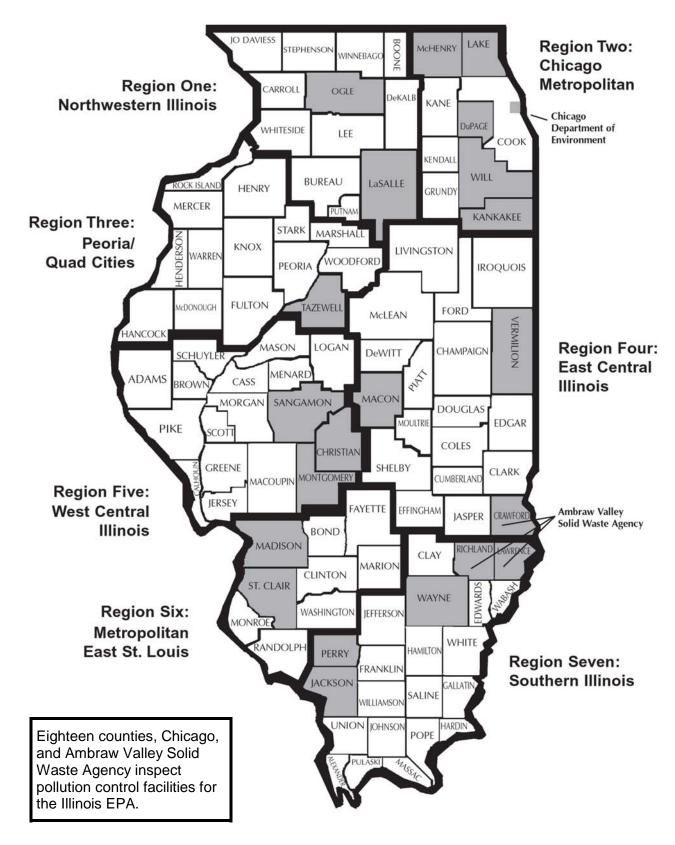
The Appendices also contain supporting documentation that will be useful. ◆◆

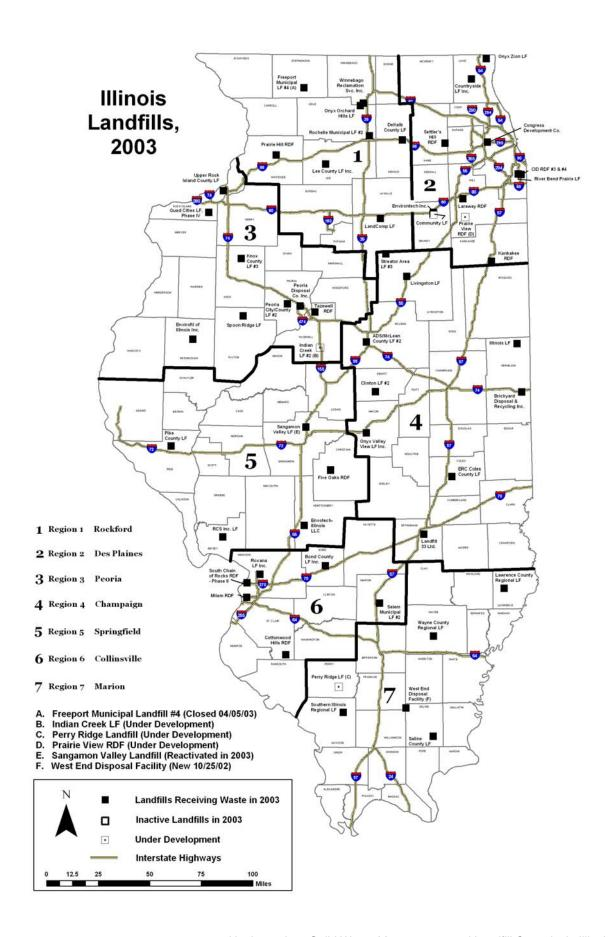
## Case Study of Prior 1,2,3,4 and Prior-Blackwell Landfill, Centralia

The Prior 1,2,3,4 and Prior-Blackwell Landfills are located about three miles south of Centralia, on Perrine Avenue just south of Greenview Road. These two landfills are adjacent to each other and have similar environmental problems. These sites are in close proximity to the Centralia Environmental Services Landfill and together these three sites span approximately 72 acres of waste disposal. Prior-Blackwell was in operation for 12 years from 1975 to 1986 and Prior 1,2,3,4 was in operation for only five years from 1981 to 1986.

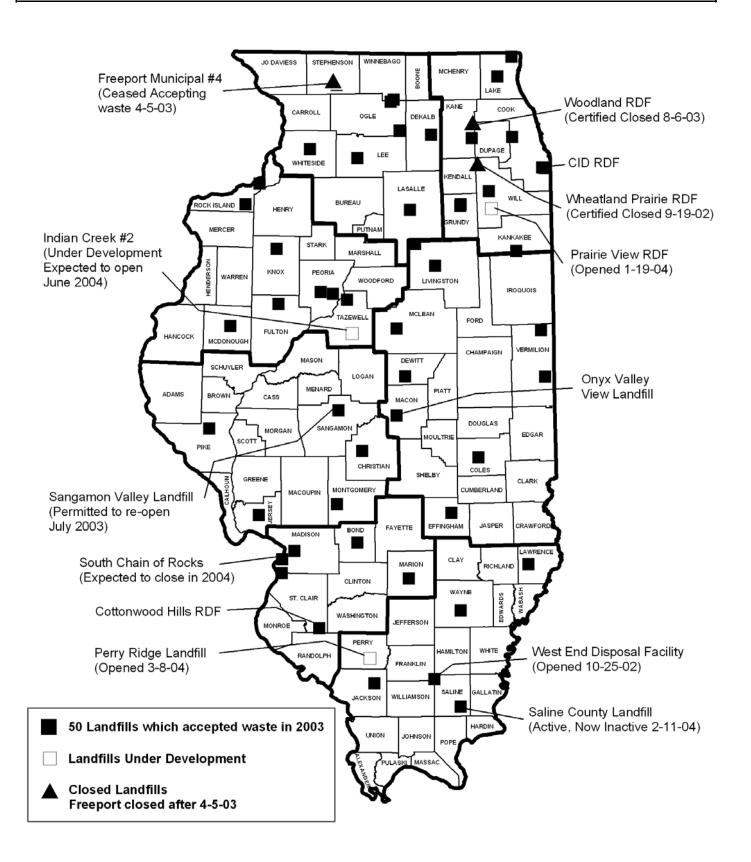
In the 1993, 1997, and 1998 investigations conducted by the Illinois EPA, it was discovered that some of the waste disposed of in these sites were solid waste, special waste, sewage, industrial sludge, asbestos-containing material, used paint, used ink, and soil mixed with diesel fuel. Steep slopes, subsided cover, inadequate vegetation, erosion gullies and exposed trash were concerns, along with leachate seeps entering an adjacent stream. Leachate became a concern since there are no groundwater leachate systems or liners at either site.

In the spring of 2002, corrective actions at the site were initiated. During the winter months, construction activities were halted. Activities resumed in the spring of 2003 and the environmental issues addressed included: regrading the landfills to create stable slopes and improve drainage, constructing a final cap consisting of 24 inches of compacted clay, a six-inch drainage layer and 12 inches of topsoil followed by a native prairie vegetation cover. Also, a passive gas collection and venting system was installed to safely vent landfill gas. Construction at Prior-Blackwell and Prior 1,2,3,4 was completed during the fall of 2003. ♦

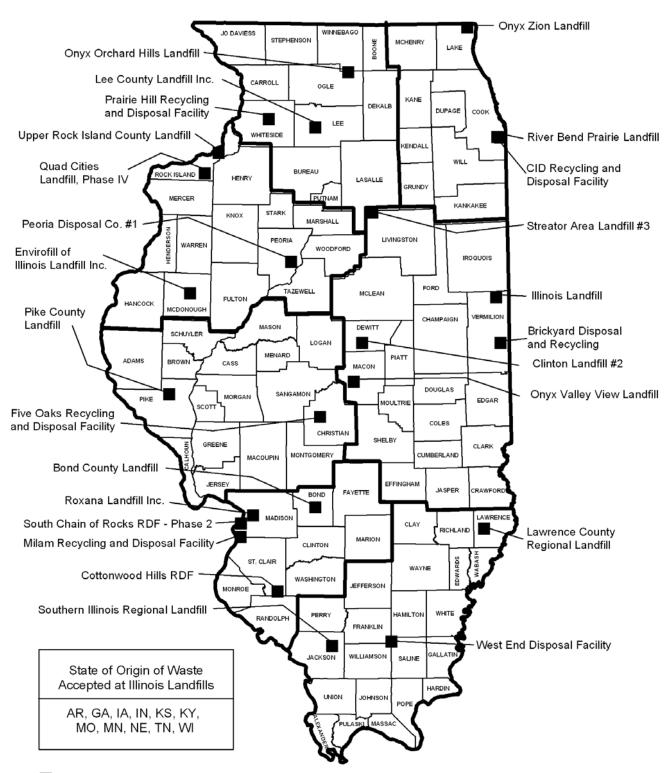




#### Landfills: Active, Closed, Under Development in 2003



#### Landfills Receiving Waste from Other States in 2003



Twenty-five (25) landfills receiving waste from eleven (11) other states, besides Illinois in 2003

#### Illinois Environmental Protection Agency Administrative Regions



Regional offices are located in Rockford, Des Plaines, Peoria, Champaign, Springfield, Collinsville and Marion

### **Region One: Northwestern Illinois**

# Landfills Transfer Stations Compost Facilities

#### Waste on Earth

There is a lot of waste on our planet. There are piles and piles of waste all over the world. One thing you could do to help save your world is recycle things: like paper, plastic and aluminum. To recycle, you can collect those items and take them to your nearby facility. When you take those items to the facility, they crush them and make them into new ones. My family saves aluminum cans and takes them to a facility, but on the way, I see a lot of piles of waste that are from people just throwing away instead of recycling and reusing. Another thing you can do is to reuse some items. For example, you can cut off the top of a 2-liter soda bottle and plant a flower or a plant in it with dirt. You could also take some pieces of old glass and put them together in a cool design and make a window ornament. There are a lot of things you can do to reduce the amount of waste on our planet. After you read my essay, you can see that you can make a difference in our world.

Kim Whitfield - Oak Grove East School, Bartonville

2003-2004 Winner of Illinois EPA's School Poetry, Prose and Poster Contest for 5th and 6th graders


WO LANDFILLS IN REGION ONE SHOW UP IN THE TOP FOUR rankings of all the State's landfills in terms of waste receipts for 2003. Onyx Orchard Hills Landfill, Davis Junction, ranks second in the state by accepting 4.9 million gate cubic yards; Lee County Landfill, Dixon, is fourth with 4.3 million gate cubic yards received.

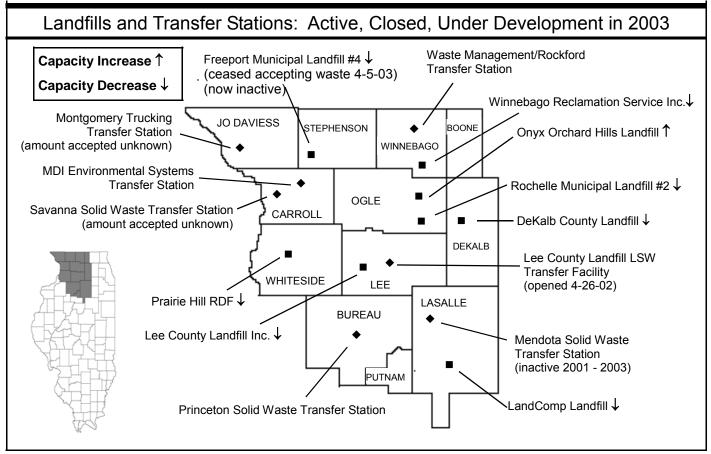
Region One's eight active facilities received more than 12.6 million gate cubic yards of waste in 2003 — or 1.4 million gate cubic yards more than in 2002, a 12.6 percent increase.

#### Newer facilities accept some out-of-state waste

For 2003, Prairie Hill Recycling & Disposal Facility, Morrison, reports accepting six percent of its waste from Iowa. Lee County Landfill accepted one percent from Iowa. Onyx Orchard Hills Landfill accepted one percent of its waste from Wisconsin.

Most importing states share borders with the State of Illinois. Iowa sent Illinois 14 percent of the more than 6.2 million gate cubic yards received from other states in 2003. Wisconsin only sent Illinois landfills three percent of their waste. Waste imports from Missouri totaled 80 percent of all. Other states sending their waste to Illinois include Arkansas, Georgia, Indiana, Kansas, Kentucky, Minnesota, Nebraska and Tennessee.





# Region One Solid Waste Statistics

Counties 12
Area (square miles) 7,371
Population (est.) 807,640

Landfill life expectancy
Years remaining 12 \*

Landfills
Active in 2003 8
Open into 2004 7

Transfer Stations
Active in 2003 6
Inactive in 2003 1

Compost facilities
Active in 2003 5
Inactive in 2003 1

\*Total remaining capacity (from table below) divided by total waste accepted. Tells how long the region may be served by local landfills at current disposal rates, barring capacity adjustments, until capacity is depleted.

Future Expansions 1

Airspace

Winnebago Rec. Svs.

1.8 million

<sup>1</sup> Approved 4-27-04.

#### Capacity dipped just under 5.6 percent as of Jan. 1, 2004

This region is second in the state, behind Peoria/Quad Cities in remaining capacity, with a 22.2 capacity share. Onyx Orchard Hills Landfill reported almost 57.1 million gate cubic yards of space available as of Jan. 1, 2004, making it third in the state in capacity ranking on that date and second in waste receipts. Close behind is Prairie Hill RDF with 45.5 million gate cubic yards, which ranks fourth, in capacity remaining.

Total capacity for the Region's eight landfills, reporting on Jan. 1, 2004, was almost 150 million gate cubic yards, which is nine million gate cubic yards less than the amount reported on Jan. 1, 2003, only a 5.6 percent decline.

## Three landfills help boost the State's capacity; one landfill closed in April 2003

The State's waste disposal capacity is boosted by the rankings of Onyx Orchard Hills Landfill (third), Prairie Hill Recycling and Disposal Facility, Morrison (fourth), and LandComp Landfill, Ottawa (tenth).

Onyx Orchard Hills opened Phase IV Module 1 (18 acres), in January 2003. Lee County Landfill opened Cells 11 and 12 in October and November 2003.

Winnebago Reclamation Services, Rockford, received a permit to expand in April, 2004, but approval came after its remaining capacity was reported on Jan. 1, 2004. This expansion will add 1.8 million cu. yds. of airspace for waste disposal.

#### Landfills: Waste Accepted 2003; Remaining Capacities Jan. 1, 2004

			Waste	es S	Capaci	ity	Disp. Area	Close
	Municipality	County	Cu. Yds.	Rank 1	Cu. Yds.	Rank <sup>2</sup>	Acres	Year
DeKalb County Landfill	DeKalb	DeKalb	274,838	37	3,982,000	30	88	2017
Freeport Municipal Landfill #4 3	Freeport	Stephenson	17,048	48	0	N/A	17	2003
LandComp Landfill Inc.	Ottawa	LaSalle	740,227	20	20,407,000	10	101.5	2031
Lee County Landfill * 4	Dixon	Lee	4,337,507	4	17,133,000	13	142	2014
Onyx Orchard Hills Landfill * <sup>5</sup>	Davis Junction	Ogle	4,928,362	2	57,054,000	3	175	2015
Prairie Hill RDF *	Morrison	Whiteside	900,600	18	45,581,000	4	226	2038
Rochelle Municipal Landfill #2	Rochelle	Ogle	327,000	33	1,139,000	37	80.6	2007
Winnebago Reclamation Service <sup>6</sup>	Rockford	Winnebago	1,106,058	12	4,723,000	27	70.2	2007
Totals			12,631,640		150,019,000			

<sup>\*</sup> Three landfills accepted out-of-state waste from Iowa and Wisconsin during 2003 totaling 118,582 gate cu. yds. or < 1% of the region's total.

<sup>&</sup>lt;sup>1</sup> Standing among 50 landfills that accepted waste during 2003.

<sup>&</sup>lt;sup>2</sup> Standing among 49 landfills that reported capacity as of Jan. 1, 2004.

<sup>&</sup>lt;sup>3</sup> Ceased accepting waste on 4-5-03, now inactive; actually reported accepting 5,166 tons, which we converted to 17,048 cu. yds.

<sup>&</sup>lt;sup>4</sup> Cells #11 and #12 opened on 10-29-03 and 11-21-03.

<sup>&</sup>lt;sup>5</sup> Phase IV, Module 1 (18 ac.) opened 1-3-03.

<sup>&</sup>lt;sup>6</sup> Additional 1.8 million cu. yds. capacity permitted 4-27-04.

#### Closure of Freeport's landfill

Freeport Municipal Landfill #4 actually did not cease accepting waste until April 5, 2003. The site is not yet certified closed. Seven landfills in the Northwestern Illinois region remained open past 2003.

#### Delegated inspections in LaSalle and Ogle counties

The Illinois EPA delegated inspection authority to the LaSalle County Department of Environmental Services and Development and to the Ogle County Solid Waste Management Department. Delegation agreements authorize these agencies to conduct many of the duties that would otherwise have to be performed by the Illinois EPA field office: investigating and enforcing suspected violations of land pollution laws and reports of open dumping, also inspecting landfills, transfer stations and compost facilities permitted through the Agency's Bureau of Land. (Inspections also include industrial landfills, or monofills, and landfills that closed prior to 2001; these facilities are not included in this report.)

#### Rockford dominated regional transfer station activity

An Agency survey determined Region One's transfer stations handled more than 146,000 gate tons of municipal waste in 2003, an amount equivalent to one percent of the waste landfilled in the region. Of those voluntarily reporting, Waste Management/ Rockford processed 52 percent of the regional total. Two of the transfer stations did not voluntarily report to the Agency.

Mendota, Illinois plans to temporarily close their transfer station sometime during 2004.

Transfer Stations: Waste Handled 2003					
	Municipality	County	Tons		
Lee Co. LF LSW TF	Dixon	Lee	1,073		
MDI Env. Systems TS	Lanark	Carroll	49,000		
Montgomery Trucking <sup>1</sup>	Elizabeth	JoDaviess	0		
Princeton Solid Waste	Princeton	Bureau	19,781		
Savanna Solid Waste 1	Savanna	Carroll	0		
Waste Mgt./Rockford	Roscoe	Winnebago	76,362		
Total			146,216		

1 Accepted an unknown amount of waste in 2003

#### **Questions and Complaints**

Illinois EPA Region One field office personnel investigate reports of suspected illegal waste disposal, and inspect the region's landfills, transfer stations and compost facilities, except in **LaSalle and Ogle** counties, where some responsibility has been delegated to local authorities.

Questions or complaints concerning pollution control facilities, open dumping or other incidents should be directed to the office having jurisdiction over the site:

Illinois EPA 4302 N. Main St. Rockford, IL 61103 Phone: 815-987-7760 Fax: 815-987-7005

LaSalle County Department of Environmental Services and Development LaSalle County Courthouse 119 W. Madison, Room 400 Ottawa. IL 61350

Phone: 815-434-8666 Fax: 815-433-9303

Ogle County Solid Waste Management Department 909 W. Pines Road Oregon, IL 61061 Phone: 815-732-4020

Fax: 815-732-3709

#### Municipal Waste Management Plans

The Solid Waste Planning and Recycling Act requires all Illinois counties and the city of Chicago to develop, adopt and implement 20-year municipal waste management plans.

Plans include programs and recommendations to achieve solid waste management goals, which typically include waste reduction, recycling, incineration and landfilling as program options.

The law requires each plan to include a program designed to recycle 15 percent of municipal waste by the end of the third year of the program and 25 percent of municipal waste by the end of the fifth year (1996), depending upon the availability of markets.

Every five years, each plan must identify changes in planning areas, evaluate progress in plan implementation and, if necessary, revise plan recommendations and goals. The county also has the option of updating its solid waste generation rate. The plan is then submitted to the Illinois EPA for review and comment.

Five year plan updates have been adopted by all counties in Region One.

Ten year plan updates have also been adopted by LaSalle, Lee, Ogle, Whiteside and Winnebago counties.

Questions concerning these plans and their availability should be directed to the appropriate local administrators listed in Appendix K of this report.

Details concerning Region One landfills, transfer stations and compost facilities follow on pages R1.5 through R1.26.

#### Rockford Composting/Cherry Valley leads in composting

Region One's five active compost facilities reported processing more than 47,000 gate tons of landscape waste in 2003. The two sites, DeKalb County Landfill, DeKalb, and Rockford Composting, Cherry Valley, processed 87 percent of the region's total. Lee County Landfill, Dixon, was issued a permit in April, 2002 to operate a landscape waste transfer station. Freeport Municipal Landfill #4 Compost Facility certified closed on Jan. 9, 2004.

Compost Facilitie	es: Waste	Accepted 2	003	
	Municipality	County	Tons	
DeKalb County Landfill	DeKalb	DeKalb	18,410	
Peru Municipal Landfill #2 1	Peru	LaSalle	1,279	
Rockford Composting	Cherry Valley	Winnebago	22,630	
Rockford Composting	Rockford	Winnebago	3,226	
States Land Improve. 1	Ottawa	LaSalle	1,580	
Total			47,125	
<sup>1</sup> Permit renewed in 2003 or 2004				

#### Average regional recycling rate remains healthy

The Agency does not regulate recycling nor is it required to obtain statistics. Nevertheless, as a public service, the Agency sought this information from county recycling coordinators, who reported recycling rates ranging from 3.0 to 49.2 percent.

Region One's overall recycling rate of 23.3 percent is a multi-year average because five counties did not report new data in 2003 (see Appendix M for more details). ◆

Municipal Waste Recycled					
County	Estimated Population	Waste Ge Tons	nerated PCD	Waste F	Recycled Percent
Boone	41,786	32,029	4.2	8,802	27.5
Bureau	35,503	22,030	3.4	2,678	12.2
Carroll <sup>1</sup>	16,941	10,231	3.3	2,194	21.4
DeKalb	91,561	92,855	5.6	45,692	49.2
JoDaviess <sup>1</sup>	21,678	12,697	3.2	1,425	11.2
LaSalle	110,000	147,626	7.4	36,446	24.7
Lee	36,062	32,906	5.0	8,029	24.4
Ogle	52,858	40,516	4.2	11,335	28.0
Putnam <sup>1</sup>	6,086	4,332	3.9	552	12.7
Stephenson	48,979	49,163	5.5	2,190	4.5
Whiteside	60,186	42,763	3.9	1,303	3.0
Winnebago	286,000	333,000	6.4	70,249	21.1
Totals	807,640	820,148	5.6	190,895	23.3 <sup>2</sup>
1 Has residential recycling ordinance					

<sup>&#</sup>x27; Has residential recycling ordinance.

<sup>&</sup>lt;sup>2</sup> Regional average

#### **DeKalb County Landfill** County DeKalb Municipality DeKalb Location 18370 Somonauk Road Location **2** 815-758-6906 Mon.-Fri.: 6:30 a.m. - 5 p.m.; Sat.: 6:30 a.m. - noon Hours of operation Waste accepted Municipal, nonhazardous special\* Tipping fee \$42.15 per ton Waste Management of Illinois Inc.\*\* Owner Waste Management of Illinois Inc.\*\* Operator \*Generated within county; does not accept out-of-county waste. **Facility Facts** 0378020001 **Identification number** 2,302,851 Design capacity, airspace cu.yds. Total permitted landfill area, acres 245 Permitted disposal area, acres 88 945 Highest permitted elevation, feet (msl) Leachate monitoring stations 5 **Groundwater monitoring wells** 28 Methane collection system Yes Years remaining, estimated by landfill 14.5 1974 - 2017 Date/year to open -- Date/year to close Waste Received: 2001, 2002, 2003 TOTAL WASTE ACCEPTED OUT-OF-STATE WASTE ACCEPTED gate cu. yds tons/day gate cu/yds. % of total tons tons 253,989 76,966 296 0 2001 265,839 80,557 310 0 0 0 2002 274.838 83.284 0 2003 2001 State of Origin: Illinois only 2002 State of Origin: Illinois only 2003 State of Origin: Illinois only Remaining Capacities: Jan. 1, 2003 and Jan. 1, 2004 2003 certified gate cu. yds. (tons) 4,327,000 (1,311,000)3,982,000 (1,207,000)2004 certified gate cu. yds. (tons) **Audits and Inspections** \$119,660 Solid Waste Mgt. Fees paid in 2003 DeKalb LF Paid Local SW Fees to County/City Facility inspected by Illinois EPA, Rockford Regional Office **Contacts** Owner **Operator**

Waste Management of Illinois Inc.\*\*

18370 Somonauk Road DeKalb, IL 60115-8738 Contact: Dale Hoekstra **2** 815-758-6906

Waste Management of Illinois Inc.\*\* 18370 Somonauk Road DeKalb, IL 60115-8738 Contact: Dale Hoekstra **2** 815-758-6906

\*\*A subsidiary of Waste Management of IL & Waste Management Inc. Midwest, 1001 Fannin, Suite 4000, Houston, TX 77002, 713-512-6200. Regional Office: Waste Management of Illinois Inc., 1411 Opus Place, Suite 400, Downers Grove, IL 60515, 630-724-8400.

#### Freeport Municipal Landfill #4 (Active, Now Inactive) County Stephenson Municipality Freeport 2133 S. Walnut Road Location Location **2** N/A N/A Hours of operation Waste accepted N/A\* N/A Tipping fee Owner City of Freeport Operator City of Freeport \*Ceased accepting waste 4-5-03. **Facility Facts** 1770200015 **Identification number** Design capacity, airspace cu.yds. 1,300,000 Total permitted landfill area, acres 33 Permitted disposal area, acres 17 **Highest permitted elevation, feet (msl)** 855 **Leachate monitoring stations** 2 **Groundwater monitoring wells** 9 Methane collection system None

1995-281-LFM #9 approved 6-28-02 allowed 25,000 additional cu. yds. of trash to be landfilled.

Years remaining, estimated by landfill

Date/year to open -- Date/year to close

#### Waste Received: 2001, 2002, 2003

0

1987 - 4-5-03

	TOTAL WASTE ACCEPTED			OUT-OF-STATE WASTE ACCEPTED		
	gate cu. yds	tons	tons/day	gate cu/yds.	tons	% of total
2001	128,993	39,089	150	0	0	0
2002	122,232	37,040	142	0	0	0
2003	17,048	5,166	20	0	0	0
2001 State	of Origin: Illinois only	2002 State of	f Origin: Illinois only	2003 State of C	Origin: Illinois only	

# Remaining Capacities: Jan. 1, 2003 and Jan. 1, 2004 2003 certified gate cu. yds. (tons) 20,000 (6,000) 2004 certified gate cu. yds. (tons) 0 (0)

Capacity depleted as of April 5, 2003.

#### **Audits and Inspections**

Solid Waste Mgt. Fees paid in 2003 \$6,250

LF Paid Local SW Fees to County/City False

Facility inspected by Illinois EPA, Rockford Regional Office

#### **Contacts**

#### Owner

City of Freeport 230 W. Stephenson St. Freeport, IL 61032 Contact: Reggie A. Taylor

**2** 815-235-8221

#### **Operator**

City of Freeport 230 W. Stephenson St. Freeport, IL 61032 Contact: Reggie A. Taylor

**2** 815-235-8221

LandComp Landfill				
County	LaSalle			
Municipality	Ottawa			
Location	2840 E. 13th Road			
Location <b>2</b>	815-434-1808			
Hours of operation	MonFri.: 6 a.m 4 p.m.; Sat.: 6 a.m 11:30 a.m.			
Waste accepted	Municipal, nonhazardous special			
<b>Tipping fee</b> \$33 per ton				
Owner	LandComp Corp.**			
Operator LandComp Corp.				
Facil	ity Facts			

Identification number0990808103Design capacity, airspace cu.yds.13,398,000Total permitted landfill area, acres188Permitted disposal area, acres101.5Highest permitted elevation, feet (msl)680Leachate monitoring stations13Groundwater monitoring wells38	Facility Facts				
Total permitted landfill area, acres 188  Permitted disposal area, acres 101.5  Highest permitted elevation, feet (msl) 680  Leachate monitoring stations 13	Identification number	0990808103			
Permitted disposal area, acres 101.5 Highest permitted elevation, feet (msl) 680 Leachate monitoring stations 13	Design capacity, airspace cu.yds.	13,398,000			
Highest permitted elevation, feet (msl) 680  Leachate monitoring stations 13	Total permitted landfill area, acres	188			
Leachate monitoring stations 13	Permitted disposal area, acres	101.5			
0	Highest permitted elevation, feet (msl)	680			
Groundwater monitoring wells 38	Leachate monitoring stations	13			
	Groundwater monitoring wells	38			
Methane collection system Gas-to-energy (planned)	Methane collection system	Gas-to-energy (planned)			
Years remaining, estimated by landfill 27	Years remaining, estimated by landfill	27			
Date/year to open Date/year to close 11-6-98 - 2031	Date/year to open Date/year to close	11-6-98 - 2031			

#### Waste Received: 2001, 2002, 2003

	TOTAL WASTE ACCEPTED		TED	OUT-OF-ST	EPTED	
	gate cu. yds	tons	tons/day	gate cu/yds.	tons	% of total
2001	633,336	191,920	738	0	0	0
2002	629,947	190,893	734	0	0	0
2003	740,227	224,311	863	0	0	0
2001 State of	of Origin: Illinois only	2002 State of	f Origin: Illinois only	2003 State of C	rigin: Illinois only	

Remaining Capacities: J	Jan. 1, 2003 and Jan. 1, 200	04
2003 certified gate cu. yds. (tons)	21,002,000	(6,364,000)
2004 certified gate cu. yds. (tons)	20,407,000	(6,184,000)

Audits and Inspections				
Solid Waste Mgt. Fees paid in 2003	\$273,176			
LF Paid Local SW Fees to County/City	False			
Facility inspected by	Illinois EPA, Rockford Regional Office & LaSalle Co. Dept. of			
	Environmental Services & Development			

#### **Contacts**

Owner
LandComp Corp.\*\*
13832 S. Kostner Ave.
Crestwood, IL 60445
Contact: Brian Holcomb

**2** 708-824-3060

Operator
LandComp Corp.
P.O. Box 520
Ottawa, IL 61350
Contact: Mark Dykema

☎ 815-434-1808

\*\*A subsidiary of Allied Waste Industries Inc., 15880 N. Greenway-Hayden Loop, Suite 100, Scottsdale, AZ 85260, 480-627-2700.

#### Lee County Landfill Inc.

County	Lee
Municipality	Dixon
Location	1214 S. Bataan Road
Location <b>2</b>	815-288-4607
Hours of operation	MonSat.: 6 a.m 6 p.m.
Waste accepted	Municipal, nonhazardous special
Tipping fee	\$36 per ton
Owner	Lee County Landfill Inc.**
Operator	Lee County Landfill Inc.**

#### **Facility Facts**

T a CIII	ty Facts
Identification number	1030205110
Design capacity, airspace cu.yds.	17,000,000
Total permitted landfill area, acres	223
Permitted disposal area, acres	142
Highest permitted elevation, feet (msl)	869
Leachate monitoring stations	4
Groundwater monitoring wells	40
Methane collection system	Active System
Years remaining, estimated by landfill	4
Date/year to open Date/year to close	11-11-98 - 2014*
SEA TO THE TOTAL THE RESERVE THE TOTAL THE TOT	711 1 1 1 1 1 1 1 1 1 1 1 1 1 1 1 1 1 1

<sup>\*</sup>As site capacity decreases, it is anticipated that the "gate" volume will also decrease, extending life of site by 11 years. Cell #11 and #12 opened on 10-29-03 and 11-21-03. Permit now expires on 6-15-08.

#### Waste Received: 2001, 2002, 2003

	TOTAL WASTE ACCEPTED			OUT-OF-STATE WASTE ACCEPTED		
	gate cu. yds	tons	tons/day	gate cu/yds.	tons	% of total
2001	3,440,363	1,042,534	4,010	102,024	30,916	3
2002	3,444,057	1,043,654	4,014	91,022	27,582	3
2003	4,337,507	1,314,396	5,055	60,908	18,457	1

<sup>2001</sup> State of Origin: Illinois, Iowa, Wisconsin 2002 State of Origin: Illinois, Iowa, Wisconsin 2003 State of Origin: Illinois, Iowa

#### Remaining Capacities: Jan. 1, 2003 and Jan. 1, 2004

2003 certified gate cu. yds. (tons)	20,361,000	(6,170,000)
2004 certified gate cu. yds. (tons)	17,133,000	(5,192,000)

#### **Audits and Inspections**

Solid Waste Mgt. Fees paid in 2003	\$1,955,078
LF Paid Local SW Fees to County/City	False
Facility inspected by	Illinois EPA, Rockford Regional Office

#### **Contacts**

#### Owner

Lee County Landfill Inc.\*\*
13832 S. Kostner
Crestwood, IL 60445
Contact: Brian Holcomb
708-824-3060

#### **Operator**

Lee County Landfill Inc.\*\*
1214 S. Bataan Road
Dixon, IL 61021
Contact: Dave Geier

\$\mathbb{R}\$ 815-288-4607

<sup>\*\*</sup>A subsidiary of Allied Waste Industries Inc., 15880 N. Greenway-Hayden Loop, Suite 100, Scottsdale, AZ 85260, 480-627-2700.

#### **Onyx Orchard Hills Landfill**

County	Ogle
Municipality	Davis Junction
Location	8290 Highway 251
Location <b>2</b>	815-874-9000
Hours of operation	MonFri.: 4:30 a.m 7 p.m.; Sat.: 4:30 a.m 1 p.m.
Waste accepted	Municipal, nonhazardous special
Tipping fee	\$45 per ton
Owner	Onyx Orchard Hills Landfill Inc.**
Operator	Onyx Orchard Hills Landfill Inc.**

#### **Facility Facts**

1 den	ity Tucus
Identification number	1410175005
Design capacity, airspace cu.yds.	25,740,745
Total permitted landfill area, acres	333
Permitted disposal area, acres	175*
Highest permitted elevation, feet (msl)	881.5
Leachate monitoring stations	9
Groundwater monitoring wells	42
Methane collection system	Active
Years remaining, estimated by landfill	11.5
Date/year to open Date/year to close	1-13-98 - 2015
*Panding parmit application (Log #2002 046) for an additional	21 126 567 au vds oir space (vertical and herizontal expansion)

<sup>\*</sup>Pending permit application (Log #2002-046) for an additional 21,136,567 cu. yds. air space (vertical and horizontal expansion). Phase IV, Module 1 (18 acres) opened 1-31-03.

#### Waste Received: 2001, 2002, 2003

	TOTAL WASTE ACCEPTED			OUT-OF-STATE WASTE ACCEPTED		
	gate cu. yds	tons	tons/day	gate cu/yds.	tons	% of total
2001	3,515,139	1,065,194	4,097	15,138	4,587	0
2002	4,413,427	1,337,402	5,144	25,663	7,777	1
2003	4,928,362	1,493,443	5,744	3,294	998	0

2001 State of Origin: Illinois, Wisconsin 2002 State of Origin: Illinois, Wisconsin (Tons per day and year reported differently by operator)

2003 State of Origin: Illinois, Wisconsin (Tons per day and year reported differently by operator)

#### Remaining Capacities: Jan. 1, 2003 and Jan. 1, 2004

2003 certified gate cu. yds. (tons)	56,197,000	(17,029,000)
2004 certified gate cu. yds. (tons)	57,054,000	(17,289,000)

#### **Audits and Inspections**

So	lid Waste	Mgt. Fees	paid in 2003	\$1,635,561

#### LF Paid Local SW Fees to County/City

Facility inspected by Illinois EPA, Rockford Regional Office & Ogle County Solid Waste Management Department

#### **Contacts**

#### Owner

Onyx Orchard Hills Landfill Inc.\*\*
8290 Highway 251 South
Davis Junction, IL 61020
Contact: Chris Peters
815-874-9000

#### **Operator**

Onyx Orchard Hills Landfill Inc.\*\*
8290 Highway 251 South
Davis Junction, IL 61020
Contact: Chris Peters
815-874-9000

\*\*An affiliate of Onyx North America, 125 S. 84th St., Suite 200, Milwaukee, WI 53214 and a subsidiary of Vivendi Environment, France, 414-479-7800. Regional office: 1525 Kautz Road, Suite 1000, West Chicago, IL 60185, 630-762-8000.

Prairie Hill Recycling and Disposal Facility						
County	Whiteside					
Municipality	Morrison					
Location	18762 Lincoln Road					
Location <b>2</b>	815-772-7308					
Hours of operation	MonFri.: 7 a.m 4 p.m.; Sat.: 7 a.m noon					
Waste accepted	Municipal only					
Tipping fee	\$19 per ton					
Owner	Whiteside County					
Operator	Waste Management of Illinois Inc.**					
Facil	ity Facts					
Identification number	1950350014					
Design conseity singues or yels	28 200 000					

Identification number 1950350014  Design capacity, airspace cu.yds. 28,300,000  Total permitted landfill area, acres 423	Facility Facts					
Total permitted landfill area, acres 423	1950350014	Identification number				
	28,300,000	Design capacity, airspace cu.yds.				
Down:44-4 4: 226	423	Total permitted landfill area, acres				
rermitted disposal area, acres 226	226	Permitted disposal area, acres				
Highest permitted elevation, feet (msl) 877	877	Highest permitted elevation, feet (msl)				
Leachate monitoring stations 12	12	Leachate monitoring stations				
Groundwater monitoring wells 41	41	Groundwater monitoring wells				
Methane collection system None	None	Methane collection system				
Years remaining, estimated by landfill 35-40	35-40	Years remaining, estimated by landfill				
Date/year to open Date/year to close 8-26-96 - 2038	8-26-96 - 2038	Date/year to open Date/year to close				

#### Waste Received: 2001, 2002, 2003

	TOTAL WASTE ACCEPTED			OUT-OF-STATE WASTE ACCEPTED		
	gate cu. yds	tons	tons/day	gate cu/yds.	tons	% of total
2001	704,830	213,585	821	61,444	18,619	9
2002	648,129	196,403	755	59,014	17,883	9
2003	900,600	272,909	1,050	54,380	16,479	6
2001 State (	of Origin: Illinois, Io	wa 2002 State	of Origin: Illinois, Io	wa 2003 State o	f Origin: Illinois,	Iowa

 		ũ	•		
	Remaining Capac	ities: Jan.	. 1, 2003 and Jan. 1, 2	2004	
	2003 certified gate cu. yds.	(tons)	50,005,000	(15,153,000)	
	2004 certified gate cu. vds.	(tons)	45.581.000	(13.812.000)	

Audits and Inspections		
Solid Waste Mgt. Fees paid in 2003	\$353,331	
LF Paid Local SW Fees to County/City	False	
Facility inspected by	Illinois EPA Rockford Regional Office	

#### **Contacts**

OwnerOperatorWhiteside CountyWaste Mana

Whiteside County Courthouse, 200 E. Knox St.

Morrison, IL 61270 Contact: Peter Petrowsky ☎ 815-772-7651 Waste Management of Illinois Inc.\*\*
18762 Lincoln Road
Morrison, IL 61270
Contact: Ian Johnson

☎ 630-232-7664

\*\*A subsidiary of Waste Management of IL & Waste Management Inc. Midwest, 1001 Fannin, Suite 4000, Houston, TX 77002, 713-512-6200. Regional Office: Waste Management of Illinois Inc., 1411 Opus Place, Suite 400, Downers Grove, IL 60515, 630-724-8400.

Rochell	le Municipal	Landfill No		0.1			
		Mur	•	Ogle Rochelle			
			Location		lford Road		
				815-384-			
Waste accepted		MonSa	t.: 6 a.m 6 p.m.				
			al, nonhazardous s	special			
		Tip		\$45 per t			
				City of R		I.C.	
			Operator	Rochelle	Waste Disposal I	LC	
			Facility	y Facts			
		Identification		1418030	020		
		capacity, airspac		1,827,90	0		
		nitted landfill ar	,	N/A			
		itted disposal ar		80.6			
		itted elevation, f		876			
		chate monitoring ndwater monitori		6 14			
		Tethane collection		Flares			
		ing, estimated by		3.5			
		open Date/year	•	6-30-72	- 2007		
ermit rene	wed 2-28-03.	•					
		Waste	Received:	2001, 2	2002, 2003		
	TOTAL V	VASTE ACCEP			•	TE WASTE AC	CEPTED
	gate cu. yds	tons	tons/day	y	gate cu/yds.	tons	% of total
2001	318,000	96,364	371		0	0	0
2002	328,000	99,394	382		0	0	0
2003	327,000	99,091	381		0	0	0
001 State o	of Origin: Illinois only	y 2002 State of	f Origin: Illino	ois only	2003 State of O	rigin: Illinois onl	у
	Re	emaining Cap	acities: Ja	n. 1, 20	03 and Jan. 1,	2004	
	2003 ce	rtified gate cu. yo	ds. (tons)		1,270,000	(38	85,000)
	2004 ce	rtified gate cu. yo	ds. (tons)		1,139,000	( 34	45,000)
			Audits and	Inspect	ions		
	Solid Was	ste Mgt. Fees pai		\$38,815			
L	F Paid Local SW			Ogle (Ci	ty of Rochelle)		
		Facility insp	· · ·		EPA, Rockford Re	gional Office & C	gle County Sol

Contacts
----------

#### Owner

City of Rochelle 420 N. 6th St. (6th St. & 5th Ave.) Rochelle, IL 61068 Contact: Joe Salitros

**2** 815-561-2000

#### **Operator**

Rochelle Waste Disposal LLC 5450 Wansford Way, Ste. 201B Rockford, IL 61109 Contact: Clyde Gelderloos

Waste Management Department

**2** 815-562-6718

#### Winnebago Reclamation Service Inc.

County	Winnebago
Municipality	Rockford
Location	8403 Lindenwood Road
Location <b>2</b>	815-874-4806
Hours of operation	MonFri.: 6 a.m 7 p.m.; Sat.: 7 a.m 5 p.m.
Waste accepted	Municipal, nonhazardous special
Tipping fee	\$58 per ton
Owner	Winnebago Reclamation Service Inc.
Operator	Winnebago Reclamation Service Inc.

#### **Facility Facts**

2 0011	100 1000
Identification number	2018080001
Design capacity, airspace cu.yds.	21,012,300*
Total permitted landfill area, acres	235
Permitted disposal area, acres	42.7 (northern); 27.5 (southern) = 70.2
Highest permitted elevation, feet (msl)	865 (northern); 856 (southern)
Leachate monitoring stations	6
Groundwater monitoring wells	45
Methane collection system	Gas-to-energy
Years remaining, estimated by landfill	4
Date/year to open Date/year to close	4-30-72 - 2007
Additional	4 27 04 - 11: f: (2012)

Additional capacity of 1,798,840 in-place cu. yds. permitted on 4-27-04 adding five more years of site life (2012).

#### Waste Received: 2001, 2002, 2003

	TOTAL WASTE ACCEPTED		OUT-OF-STATE WASTE ACCEPTED		EPTED	
	gate cu. yds	tons	tons/day	gate cu/yds.	tons	% of total
2001	1,517,488	459,845	1,769	0	0	0
2002	1,369,926	415,129	1,597	0	0	0
2003	1,106,058	335,169	1,289	0	0	0
2001 State	of Origin: Illinois only	2002 State o	f Origin: Illinois only	2003 State of C	rigin: Illinois only	

#### Remaining Capacities: Jan. 1, 2003 and Jan. 1, 2004

<u> </u>	,		
2003 certified gate cu. yds. (tons)	5,816,000	(1,762,000)	
2004 certified gate cu. yds. (tons)	4,723,000	(1,431,000)	

#### **Audits and Inspections**

Solid Waste Mgt. Fees paid in 2003	\$339,551
aid Local SW Fees to County/City	False

Facility inspected by Illinois EPA, Rockford Regional Office

#### **Contacts**

#### Owner

Winnebago Reclamation Service Inc. 4920 Forest Hill Road Loves Park, IL 61103 Contact: Gary L. Marzorati

**2** 815-654-4779

#### **Operator**

Winnebago Reclamation Service Inc. 8403 Lindenwood Road

Rockford, IL 61109 Contact: John Lichty

**2** 815-874-4806

#### Lee Co. Landfill LSW Transfer Facility (Active)

County	Lee
Municipality	Dixon
Location	1214 S. Bataan Road
Location <b>2</b>	815-288-4607
Hours of operation	Mon Sat. 24 hours per day
Waste accepted	Landscape waste only
Tipping fee	\$24/ton
Owner	Lee County Landfill Inc.**
Operator	Lee County Landfill Inc.**

Replaced Dixon/GROP #2 Compost Site (see p. R1.21).

#### **Facility Facts**

Identification number	1030205110
Opened, year	2002
Facility acreage	N/A

Opened on 4-26-02.

#### Waste Received: 2001, 2002, 2003

	Tons per year	Tons per day (average)
2001	0	0
2002	0	0
2003	1,073	4

Waste Receipts unknown for 2002.

#### **Inspections**

Facility inspected by Illinois EPA, Rockford Regional Office

#### **Contacts**

#### **Owner** Operator

Lee County Landfill Inc.\*\* Steve Smith

13832 S. Kostner Crestwood, IL 60445 **708-824-3060**  Lee County Landfill Inc.\*\*

Dave Geier

1214 S. Bataan Road Dixon, IL 61021

**2** 815-288-4607

<sup>\*\*</sup>A subsidiary of Allied Waste Industries Inc., 15880 N. Greenway-Hayden Loop, Suite 100, Scottsdale, AZ 85260, 480-627-2700.

	County	Carroll		
	Municipality	Lanark		
	Location	Route 64 & Shannon Road		
	Location <b>2</b>	815-938-3602		
	Hours of operation	Mon Fri.: 7 a.m 3:30 p.m.		
	Waste accepted	Municipal, recyclables		
	Tipping fee	\$46.50/ton		
	Owner Operator	Moring Disposal Inc. MDI Environmental Systems		
	Operator	WDI ERVIROIMERCAI SYSTEMS		
	Facil	ity Facts		
	Identification number	0150100001		
	Opened, year	1994		
	Facility acreage	N/A		
	Waste Received	: 2001, 2002, 2003		
	Tons per year	Tons per day (average)		
2001	36,400	140		
2002	41,280	160		
2002	49,000	190		
2005	,			
	Insp	ections		
	Facility inspected by	Illinois EPA, Rockford Regional Office		
	Co	ntacts		
Owner		Operator		
Moring Disposal Inc.		MDI Environmental Systems		
Dennis R. Pate		Dennis R. Pate		
306 E. Main		P.O. Box 158		
		Forreston, IL 61030		
Forreston, IL 61030		<b>2</b> 815-493-6331		

<b>Mendota Solid Waste Transfer Station (In</b>	nactive)*
---	-----------

County	LaSalle
Municipality	Mendota
Location	First Avenue, behind fairgrounds
Location <b>T</b>	815-539-7459
Hours of operation	Mon Sat.: 6 a.m 4:30 p.m.
Waste accepted	Municipal from City only
Tipping fee	N/A
Owner	City of Mendota
Operator	Waste Management of Illinois Inc.
17 1 1 1 2 2004 T 110004 15	11 11 11

\*Plan to temporarily close late summer 2004 per Log #2004-156 (permit application)

#### **Facility Facts**

Identification number	0990550013
Opened, year	1991
Facility acreage	5

#### Waste Received: 2001, 2002, 2003

	Tons per year	Tons per day (average)
2001	0	0
2002	0	0
2003	0	0
Inactive 2001-2	003	

#### Inspections

Facility inspected by

Illinois EPA, Rockford Regional Office & LaSalle Co. Dept. of Environmental Services & Development

#### **Contacts**

#### Owner

City of Mendota 607 Eighth Ave. Mendota, IL 61342

**2** 815-539-7459

#### **Operator**

Waste Management of Illinois Inc. Dean Van der Baan 1411 Opus Place, Suite 400 Downers Grove, IL 60525

**2** 630-724-8400

	County	JoDaviess
	Municipality	Elizabeth
	Location	Route 20 West
	Location <b>2</b>	815-777-0672
	Hours of operation	MonFri.: 8 a.m 3 p.m.; Sat.: 8 a.m11 a.m.
	Waste accepted	Municipal, recyclables
	Tipping fee	N/A
	Owner	Montgomery Trucking
	Operator	Montgomery Trucking
	Facil	ity Facts
	Identification number	0850155009
	Opened, year	1997
	Facility acreage	1.32
	Waste Received	1: 2001, 2002, 2003
	Tons per year	Tons per day (average)
2001	0	0
2002	0	0
	0	0
2003 active, but waste receip	ots unknown for 2001, 2002, and 2003.	0
•		pections
	Facility inspected by	Illinois EPA, Rockford Regional Office
	-	
Owner	Co	Onerator
Owner	Со	Operator
Montgomery Trucking	Со	Operator  Montgomery Trucking
Montgomery Trucking 29 Fulton St.	Co	Operator  Montgomery Trucking 929 Fulton St.
Iontgomery Trucking	Co	Operator  Montgomery Trucking

## **Princeton Solid Waste Transfer Station (Active)**

County	Bureau
Municipality	Princeton
Location	101 Peggy Lane
Location <b>2</b>	815-875-1682
Hours of operation	Mon Fri.: 7 a.m 4 p.m.; Sat.: 7 a.m noon
Waste accepted	Municipal, recyclables
Tipping fee	\$40/ton
Owner	City of Princeton
Operator	City of Princeton

#### **Facility Facts**

Identification number	0110850012
Opened, year	1993
Facility acreage	5

#### Waste Received: 2001, 2002, 2003

	Tons per year	Tons per day (average)
2001	0	0
2002	16,072	59
2003	19,781	72

Waste receipts unknown for 2001.

**2** 815-875-2631

#### Inspections

Facility inspected by Illinois EPA, Rockford Regional Office

**2** 815-875-2631

#### **Contacts**

#### **Owner** Operator

City of Princeton
Steve Wright
Steve Wright
2 S. Main St.
Princeton, IL 61356

City of Princeton
Steve Wright
2 S. Main St.
Princeton, IL 61356

\*\*New operator as of 12-22-03. Deans Transfer Service Inc., John Holmstrom III, 4920 Forest Hills Rd., Loves Park, IL 61111, 815-654-4779.

	County	Carroll	
	Municipality	Savanna	
	Location	Chamber of Commerce Industrial Park, Portland Avenue	
	Location <b>2</b>	815-273-2251	
	Hours of operation	Tue Wed.: 8 a.m 11:30 a.m.; Sat.: 8 a.m noon	
	Waste accepted	Municipal, landscape waste, recyclables	
	Tipping fee Owner	N/A City of Savanna	
	Operator	City of Savanna	
	Орстани	City of Savaina	
	Facil	ity Facts	
	Identification number	0150250005	
	Opened, year	1990	
	Facility acreage	1	
	Waste Received	l: 2001, 2002, 2003	
	Tons per year	Tons per day (average)	
2001	0	0	
2002	0	0	
2003	0	0	
	pts unknown for 2001, 2002, and 2003.		
	Insp	ections	
	Facility inspected by	Illinois EPA, Rockford Regional Office	
	Co	ntacts	
Owner		Operator	
City of Savanna		City of Savanna	
01 Main C4		101 Main St.	
01 Main St.		Savanna, IL 61074	
Savanna, IL 61074 8 815-273-2251		<b>☎</b> 815-273-2251	

#### Waste Management/Rockford Transfer Station (Active) County Winnebago Municipality Roscoe 13125 N. Second St. Location 815-389-6180 Location **2** Mon. - Sat.: 4:30 a.m. - 6 p.m. **Hours of operation** Waste accepted Municipal, landscape waste Tipping fee Owner Waste Management of Wisconsin Inc.\*\* Waste Management of Wisconsin Inc.\*\* Operator **Facility Facts** 2010400008 **Identification number** 1984 Opened, year

#### Waste Received: 2001, 2002, 2003

N/A

Facility acreage

	Tons per year	Tons per day (average)
2001	85,049	300
2002	70,887	272
2003	76,362	294

#### **Inspections**

Facility inspected by Illinois EPA, Rockford Regional Office

#### **Contacts**

#### **Owner** Operator

Waste Management of Wisconsin Inc.\*\*
West 124 North, 8925 Boundary Road
Menomonee Falls, WI 53051

**2** 262-251-4000

Waste Management of Wisconsin Inc.\*\*

Carol Casey Kubley 13125 N. 2nd St. Roscoe, IL 61073 8 815-389-6180

\*\*A subsidiary of Waste Management Inc. Midwest, 1001 Fannin, Suite 4000, Houston, TX 77002, 713-512-6200.

	Coun	tv DeKalb		
	Municipali	- J		
	Locatio			
	Location			
	Hours of operation			
	Waste accepte Own			
	Operate			
Maximum amour	ats accepted 80,000 cu. yds. per year.			
	F	acility Facts		
	Identification numb	er 0378020001		
	Date/Year Open - Date/Year Close	ed 2-8-90 -		
	Permit Expir	res 1-15-06		
	Facility Inspected I	By Illinois EPA, Rockford Re	egional Office	
Permit renewed or	1-26-01 for five more years.			
	Landscape Waste Rece	ived (cu. yds): 2001, 2002	& 2003	
	Grass	Leaves	Brush	
	cu. yds.	cu. yds.	cu. yds.	
2001	0	0	0	
2002	0	0	0	
2003	0	0	0	
Records did not i	temize landscape waste components.			
	Total Landscape Waste l	<b>Received (tons): 2001, 200</b>	2 & 2003	
	2001 tons per ye	ar 13,5	85	
	2002 tons per ye		81	
	2003 tons per ye	ar 18,4	10	
	2003 Amounts	Used/Sold (cubic yards)		
	2005 Amounts	Composted	Chipped/Shredded	
	Land Reclamation	0	0	
	Daily Landfill Cover	0	0	
	Final Landfill Cover	0	0	
	Landscaping	10,651	0	
Land Applicati	ion at Agronomic Rates	0	0	
<del></del>	Other	0	0	
	TOTAL	10,651	0	

**Owner Operator** 

Waste Management of Illinois Inc.\*\* Dale Hoekstra 18370 Somonauk Road

DeKalb, IL 60115-8738 **☎** 815-758-6906

Waste Management of Illinois Inc.\*\* Dale Hoekstra 18370 Somonauk Road DeKalb, IL 60115-8738

**2** 815-758-6906

<sup>\*\*</sup>A subsidiary of Waste Management Inc. Midwest, 1001 Fannin, Suite 4000, Houston, TX 77002, 713-512-6200. Regional Office: Waste Management of Illinois Inc., 1411 Opus Place, Suite 400, Downers Grove, IL 60515, 630-724-8400.

#### Dixon/GROP Landfill #2 Compost Facility (Inactive, Now Closed) County Lee Municipality Dixon Location 1279 N. Bataan Road Location **2** 815-288-4607 N/A Hours of operation N/A Waste accepted City of Dixon Owner Operator Allied Waste Industries of Illinois\*\* Closed during 2001-2003. **Facility Facts Identification number** 1038010002 Date/Year Open - Date/Year Closed 12-20-89 - 2000\* **Permit Expires** N/A **Facility Inspected By** Illinois EPA, Rockford Regional Office \*Certificate of Closure approved 4-22-03. Landscape Waste Received (cu. yds): 2001, 2002 & 2003 Grass Leaves **Brush** cu. yds. cu. yds. cu. yds. 2001 0 0 0 2002 0 0 0 2003 0 0 0 Total Landscape Waste Received (tons): 2001, 2002 & 2003 2001 tons per year 0 2002 tons per year 0 2003 tons per year 2003 Amounts Used/Sold (cubic yards) Composted Chipped/Shredded **Land Reclamation** 0 0 0 **Daily Landfill Cover Final Landfill Cover** 0 0 Landscaping 0 0 0 **Land Application at Agronomic Rates** 0 Other 0 0 **TOTAL** 0 0 **Contacts**

**Owner Operator** 

City of Dixon Roy Bridgeman 121 W. Second St. Dixon, IL 61021 \$\mathbb{T}\$ 815-288-1485 Allied Waste Industries of Illinois\*\*
Steve Smith
13832 Kostner Ave.
Crestwood, IL 60445

708-824-3060

<sup>\*\*</sup>A subsidiary of Allied Waste Industries Inc., 15880 N. Greenway-Hayden Loop, Suite 100, Scottsdale, AZ 85260, 480-627-2700.

County Ster	ohenson			
Municipality Free	eport			
Location <b>2</b> 815	815-232-3821			
urs of operation Mor	n Fri.: 7 a.m 3 p.m.			
<b>Operator</b> City	of Freeport			
Facility Fa	 acts			
ication number 177	0200015			
ate/Year Closed 3-23	3-90 - 12-31-02*			
Permit Expires 11-2	28-03			
ty Inspected By Illir	nois EPA, Rockford Region	nal Office		
Waste Received (cu.	vds): 2001, 2002 & 3	2003		
,	<u> </u>	Brush		
c	u. yds.	cu. yds.		
	226	71		
	3,530 2,372			
	0	0		
**	2,829 1.868			
	0			
3 Amounts Used/Sc	ald (cubic yards)			
		Chipped/Shredded		
Compo		0		
	0	0		
	0	0		
	0	0		
	0	0		
	0	0		
	0	0		
Оре	erator			
_		City of Freeport		
Regg	gie Taylor			
Regg 230				
	County Step Municipality Free Location 213 Location 815 urs of operation Mon Waste accepted Gra Owner City Operator City  Facility Fa fication number 177 ate/Year Closed 3-23 Permit Expires 11-2 aty Inspected By Illin er 2003, issued 1-9-04. Waste Received (cu.  I Co  ape Waste Received Of tons per year Compo	Municipality Freeport  Location 2133 S. Walnut Road  Location 815-232-3821  urs of operation Mon Fri.: 7 a.m 3 p.m.  Waste accepted Grass, Leaves, Brush  Owner City of Freeport  Operator City of Freeport  Facility Facts  fication number 1770200015  ate/Year Closed 3-23-90 - 12-31-02*  Permit Expires 11-28-03  Itlinois EPA, Rockford Region er 2003, issued 1-9-04.  Waste Received (cu. yds): 2001, 2002 & 2001, 200		

815-235-8221

815-235-8221

	nicipal Landfill #2 Compost 1	LaSalle	
	Municipality	Peru	
	Location	Route 251 & Ben Samek Ro	pad
	Location 🖀	N/A	
	Hours of operation	Mon Fri.: 7 a.m 4 p.m.	
	Waste accepted	Grass, Leaves, Brush	
	Owner	City of Peru	
	Operator	City of Peru	
	Facil	lity Facts	
	Identification number	0990850002	
	Date/Year Open - Date/Year Closed	6-1-90 -	
	Permit Expires	4-1-08*	
	Facility Inspected By	Illinois EPA, Rockford Regi Environmental Services & D	ional Office & LaSalle Co. Dept.
*Permit renewe	ed for additional five years on 5-12-03.	Environmental Services & E	эсчеюртен
	Landscape Waste Received	d (cu. yds): 2001, 2002 &	£ 2003
	Grass	Leaves	Brush
	cu. yds.	cu. yds.	cu. yds.
2001	1,992	1,612	472
2002	1 904	2,068	379
	1,894	2,000	319
2003	2,015	1,880	388
2003		1,880	
2003	2,015	1,880 cu. yd.	388
2003	2,015 f wood chips were converted at 500 pounds per  Total Landscape Waste Rec  2001 tons per year	1,880 cu. yd. eived (tons): 2001, 2002	388 <b>&amp; 2003</b>
2003	2,015 f wood chips were converted at 500 pounds per  Total Landscape Waste Rec  2001 tons per year  2002 tons per year	1,880 cu. yd. eived (tons): 2001, 2002 1,237 1,266	388 <b>&amp; 2003</b>
2003	2,015 f wood chips were converted at 500 pounds per  Total Landscape Waste Rec  2001 tons per year	1,880 cu. yd. eived (tons): 2001, 2002	388 & 2003
2003	2,015 f wood chips were converted at 500 pounds per  Total Landscape Waste Rec  2001 tons per year  2002 tons per year  2003 tons per year	1,880 cu. yd. eived (tons): 2001, 2002 1,237 1,266	388 <b>&amp; 2003</b>
2003	2,015 f wood chips were converted at 500 pounds per  Total Landscape Waste Rec  2001 tons per year 2002 tons per year 2003 tons per year	1,880 cu. yd. eived (tons): 2001, 2002 1,237 1,266 1,279	388 <b>&amp; 2003</b>
2003	2,015 f wood chips were converted at 500 pounds per  Total Landscape Waste Rec  2001 tons per year  2002 tons per year  2003 tons per year  2003 Amounts Us  Land Reclamation	1,880 cu. yd. eived (tons): 2001, 2002  1,237 1,266 1,279  sed/Sold (cubic yards)	388 & 2003
2003	2,015 f wood chips were converted at 500 pounds per  Total Landscape Waste Rec  2001 tons per year  2002 tons per year  2003 tons per year  2003 Amounts Us	1,880 cu. yd. eived (tons): 2001, 2002  1,237 1,266 1,279  ced/Sold (cubic yards)  Composted	388 & 2003  Chipped/Shredded
2003	2,015 f wood chips were converted at 500 pounds per  Total Landscape Waste Rec  2001 tons per year  2002 tons per year  2003 tons per year  2003 Amounts Us  Land Reclamation	1,880 cu. yd. eived (tons): 2001, 2002 1,237 1,266 1,279 sed/Sold (cubic yards) Composted 0	388 & 2003 Chipped/Shredded 0
2003	2,015 f wood chips were converted at 500 pounds per  Total Landscape Waste Rec  2001 tons per year 2002 tons per year 2003 tons per year  2003 Amounts Us  Land Reclamation  Daily Landfill Cover	1,880 cu. yd. eived (tons): 2001, 2002  1,237 1,266 1,279  sed/Sold (cubic yards)  Composted 0 0	388 & 2003 Chipped/Shredded 0 0
2003 *388 cu. yds. o.	2,015 f wood chips were converted at 500 pounds per  Total Landscape Waste Rec  2001 tons per year  2002 tons per year  2003 tons per year  2003 Amounts Us  Land Reclamation  Daily Landfill Cover  Final Landfill Cover  Landscaping	1,880 cu. yd. eived (tons): 2001, 2002  1,237 1,266 1,279  sed/Sold (cubic yards)  Composted 0 0 200 1,200	388  & 2003  Chipped/Shredded  0 0 0
2003 *388 cu. yds. o.	2,015 f wood chips were converted at 500 pounds per  Total Landscape Waste Rec  2001 tons per year 2002 tons per year 2003 tons per year  2003 Amounts Us  Land Reclamation Daily Landfill Cover Final Landfill Cover Landscaping cation at Agronomic Rates	1,880 cu. yd. eived (tons): 2001, 2002  1,237 1,266 1,279  ced/Sold (cubic yards)  Composted  0 0 200 1,200 0	388  & 2003  Chipped/Shredded  0 0 0 300 0
2003 *388 cu. yds. o.	2,015 f wood chips were converted at 500 pounds per  Total Landscape Waste Rec  2001 tons per year 2002 tons per year 2003 tons per year 2003 Amounts Us  Land Reclamation Daily Landfill Cover Final Landfill Cover Landscaping cation at Agronomic Rates Other	1,880 cu. yd. eived (tons): 2001, 2002  1,237 1,266 1,279  sed/Sold (cubic yards)  Composted 0 0 200 1,200 0 0	388  & 2003  Chipped/Shredded  0 0 0 300 0 0
2003 *388 cu. yds. o.	2,015 f wood chips were converted at 500 pounds per  Total Landscape Waste Rec  2001 tons per year 2002 tons per year 2003 tons per year  2003 Amounts Us  Land Reclamation Daily Landfill Cover Final Landfill Cover Landscaping cation at Agronomic Rates	1,880 cu. yd. eived (tons): 2001, 2002  1,237 1,266 1,279  ced/Sold (cubic yards)  Composted  0 0 200 1,200 0	388  & 2003  Chipped/Shredded  0 0 0 300 0
2003 *388 cu. yds. o.	2,015 f wood chips were converted at 500 pounds per  Total Landscape Waste Rec  2001 tons per year 2002 tons per year 2003 tons per year  2003 Amounts Us  Land Reclamation Daily Landfill Cover Final Landfill Cover Landscaping cation at Agronomic Rates Other TOTAL	1,880 cu. yd. eived (tons): 2001, 2002  1,237 1,266 1,279  sed/Sold (cubic yards)  Composted 0 0 200 1,200 0 0	388  & 2003  Chipped/Shredded  0 0 0 300 0 0 0
2003 *388 cu. yds. o.	2,015 f wood chips were converted at 500 pounds per  Total Landscape Waste Rec  2001 tons per year 2002 tons per year 2003 tons per year  2003 Amounts Us  Land Reclamation Daily Landfill Cover Final Landfill Cover Landscaping cation at Agronomic Rates Other TOTAL	1,880 cu. yd. eived (tons): 2001, 2002  1,237 1,266 1,279  ced/Sold (cubic yards)  Composted  0 0 200 1,200 0 0 1,400	388  & 2003  Chipped/Shredded  0 0 0 300 0 0 0
2003 *388 cu. yds. o  Land Applie  Owner  City of Peru	2,015 f wood chips were converted at 500 pounds per  Total Landscape Waste Rec  2001 tons per year 2002 tons per year 2003 tons per year 2003 Amounts Us  Land Reclamation Daily Landfill Cover Final Landfill Cover Landscaping cation at Agronomic Rates Other TOTAL	1,880 cu. yd. eived (tons): 2001, 2002  1,237 1,266 1,279  ced/Sold (cubic yards)  Composted 0 0 200 1,200 0 1,400  ontacts Operator City of Peru	388  & 2003  Chipped/Shredded  0 0 0 300 0 0
2003 *388 cu. yds. o  Land Applie  Owner  City of Peru Stephen L. Kov	2,015 f wood chips were converted at 500 pounds per  Total Landscape Waste Rec  2001 tons per year 2002 tons per year 2003 tons per year 2003 Amounts Us  Land Reclamation Daily Landfill Cover Final Landfill Cover Landscaping cation at Agronomic Rates Other TOTAL  Co	1,880 cu. yd. eived (tons): 2001, 2002  1,237 1,266 1,279  ced/Sold (cubic yards)  Composted 0 0 200 1,200 0 1,400  Ontacts  Operator  City of Peru Stephen L. Kowalczyk	388  & 2003  Chipped/Shredded  0 0 0 300 0 0
2003 *388 cu. yds. o	2,015 f wood chips were converted at 500 pounds per  Total Landscape Waste Rec  2001 tons per year  2002 tons per year  2003 tons per year  2003 Amounts Us  Land Reclamation  Daily Landfill Cover  Final Landfill Cover  Landscaping cation at Agronomic Rates  Other  TOTAL  Co	1,880 cu. yd. eived (tons): 2001, 2002  1,237 1,266 1,279  ced/Sold (cubic yards)  Composted 0 0 200 1,200 0 1,400  ontacts Operator City of Peru	388  & 2003  Chipped/Shredded  0 0 0 300 0 0

	County	Winnebago	
	Municipality	Cherry Valley	
	Location	6200 Baxter Road	
	Location 2	N/A	
	Hours of operation	Mon Sat.: 8 a.m 3 p.m.	
	Waste accepted Owner	Grass, Leaves, Brush City of Rockford, Public Wor	ks Dent
	Operator	Rock River Disposal Services	
	•	•	
		ility Facts	
	Identification number	2010301128	
	Date/Year Open - Date/Year Closed	10-26-89 -	
	Permit Expires	10-15-04	
	Facility Inspected By	Illinois EPA, Rockford Regio	nal Office
	I andscana Wasta Racaiya	ed (cu. yds): 2001, 2002 &	2003
	Grass	Leaves	Brush
	cu. yds.	cu. yds.	cu. yds.
2001	30,250	35,860	8,827
2002	28,832	32,305	8,280
	22.540	24.470	15 467
2003	Total Landscape Waste Re		\$ 2003
2003	Total Landscape Waste Re 2001 tons per year 2002 tons per year	ceived (tons): 2001, 2002 & 20,597 19,266	
2003	Total Landscape Waste Re 2001 tons per year	ceived (tons): 2001, 2002 a	
2003	Total Landscape Waste Re  2001 tons per year  2002 tons per year  2003 tons per year	ceived (tons): 2001, 2002 & 20,597 19,266	
2003	Total Landscape Waste Re  2001 tons per year  2002 tons per year  2003 tons per year	20,597 19,266 22,630	
2003	Total Landscape Waste Re  2001 tons per year  2002 tons per year  2003 tons per year	20,597 19,266 22,630 2sed/Sold (cubic yards)	& 2003
2003	Total Landscape Waste Re  2001 tons per year 2002 tons per year 2003 tons per year  2003 Amounts U	20,597 19,266 22,630 sed/Sold (cubic yards)	& 2003  Chipped/Shredded
2003	Total Landscape Waste Re  2001 tons per year 2002 tons per year 2003 tons per year  2003 Amounts U  Land Reclamation	20,597 19,266 22,630 Sed/Sold (cubic yards) Composted	& 2003  Chipped/Shredded 0
2003	Total Landscape Waste Re  2001 tons per year 2002 tons per year 2003 tons per year  2003 Amounts U  Land Reclamation Daily Landfill Cover Final Landfill Cover	20,597 19,266 22,630 sed/Sold (cubic yards) Composted 0	& 2003  Chipped/Shredded  0 0
	Total Landscape Waste Re  2001 tons per year  2002 tons per year  2003 tons per year  2003 Amounts U  Land Reclamation  Daily Landfill Cover  Final Landfill Cover  Landscaping	20,597 19,266 22,630  Seed/Sold (cubic yards)  Composted 0 0 0	Chipped/Shredded  0 0 0
	Total Landscape Waste Re  2001 tons per year  2002 tons per year  2003 tons per year  2003 Amounts U  Land Reclamation  Daily Landfill Cover  Final Landfill Cover  Landscaping  blication at Agronomic Rates	20,597 19,266 22,630  sed/Sold (cubic yards)  Composted 0 0 0 0 0	* 2003  Chipped/Shredded  0 0 0 0
	Total Landscape Waste Received 2001 tons per year 2002 tons per year 2003 tons per year 2003 Amounts U  Land Reclamation Daily Landfill Cover Final Landfill Cover Landscaping Dication at Agronomic Rates Other	20,597 19,266 22,630 Sed/Sold (cubic yards) Composted 0 0 0	Chipped/Shredded 0 0 0 0 0
Land App	Total Landscape Waste Re  2001 tons per year  2002 tons per year  2003 tons per year  2003 Amounts U  Land Reclamation  Daily Landfill Cover  Final Landfill Cover  Landscaping  blication at Agronomic Rates	20,597 19,266 22,630  Sed/Sold (cubic yards)  Composted  0 0 0 0 0 0 0 0	Chipped/Shredded  0 0 0 0 0 0 0
Land App	Total Landscape Waste Re  2001 tons per year  2002 tons per year  2003 tons per year  2003 Amounts U  Land Reclamation  Daily Landfill Cover  Final Landfill Cover  Landscaping  Dication at Agronomic Rates  Other  TOTAL	20,597 19,266 22,630  Seed/Sold (cubic yards)  Composted  0 0 0 0 0 0 0 s, not cu. yds. (1,600 tons)	Chipped/Shredded  0 0 0 0 0 0 0
Land App	Total Landscape Waste Re  2001 tons per year  2002 tons per year  2003 tons per year  2003 Amounts U  Land Reclamation  Daily Landfill Cover  Final Landfill Cover  Landscaping  Dication at Agronomic Rates  Other  TOTAL  Vsold for landscaping purposes was given in tons  C	20,597 19,266 22,630  Sed/Sold (cubic yards)  Composted  0 0 0 0 0 0 0 0 0 0 0 0 0 0 0 0 0 0	Chipped/Shredded  0 0 0 0 0 0 0
Land App  Amount used  Dwner  City of Rock	Total Landscape Waste Received 2001 tons per year 2002 tons per year 2003 tons per year 2003 tons per year 2003 Amounts U  Land Reclamation Daily Landfill Cover Final Landfill Cover Landscaping Dication at Agronomic Rates Other TOTAL  Voold for landscaping purposes was given in tons C	20,597 19,266 22,630  Sed/Sold (cubic yards)  Composted 0 0 0 0 0 0 0 0 0 0 0 O O O O O O O O	Chipped/Shredded  0 0 0 0 0 0 0 0
Land App  Amount used  Dwner  City of Rock  Douglas P. So	Total Landscape Waste Re  2001 tons per year  2002 tons per year  2003 tons per year  2003 Amounts U  Land Reclamation  Daily Landfill Cover  Final Landfill Cover  Landscaping  Dication at Agronomic Rates  Other  TOTAL  Vsold for landscaping purposes was given in tons  Control  Con	20,597 19,266 22,630  Seed/Sold (cubic yards)  Composted 0 0 0 0 0 0 0 0 0 O O O O O O O O O O	© Chipped/Shredded  0 0 0 0 0 0 0 0 0 0 0 0 0 0 0 0
Land App  Amount used  Dwner  City of Rock	Total Landscape Waste Re  2001 tons per year  2002 tons per year  2003 tons per year  2003 Amounts U  Land Reclamation  Daily Landfill Cover  Final Landfill Cover  Landscaping  Dication at Agronomic Rates  Other  TOTAL  Vsold for landscaping purposes was given in tons  Cofford  cott  St.	20,597 19,266 22,630  Sed/Sold (cubic yards)  Composted 0 0 0 0 0 0 0 0 0 0 0 O O O O O O O O	© Chipped/Shredded  0 0 0 0 0 0 0 0 0 0 0 0 0 0 0 0

	County	Winnebago	
	Municipality	Rockford	
	Location	1800 S. Meridian Roa	d
	Location <b>2</b>	563-322-1783	
	Hours of operation		p.m.; Sat. 6 a.m 2 p.m.
	Waste accepted Owner	Grass, Leaves, Brush*	a Rockford Composting Inc.
	Operator		a Rockford Composting Inc.
lew owner and	operator in 2003; new name in 2003.	,	Y S
	Facil	ity Facts	
	Identification number	2010300109	
	Date/Year Open - Date/Year Closed	10-28-92 -	
	Permit Expires	1-1-08*	
	Facility Inspected By	Illinois EPA, Rockford	d Regional Office
Permit renewed	on Jan. 23, 2003 for five more years.		
	Landscape Waste Received	d (cu. yds): 2001, 20	002 & 2003
	Grass	Leaves	Brush
2001	cu. yds.	cu. yds.	cu. yds.
2001	5,815	29,075	23,260
2002	4,194	7,786	6,827
2003	2,683	4,975	4,402
	Total Landscape Waste Rec	eived (tons): 2001,	2002 & 2003
	2001 tons per year		14,537
	2002 tons per year		5,037
	2003 tons per year		3,226
	2003 Amounta Ua	ed/Sold (cubic yard	a)
		Composted	Chipped/Shredded
	Land Reclamation	0	0
	Daily Landfill Cover	0	0
	Final Landfill Cover	0	0
	Landscaping	9,082	0
Land Applica	ntion at Agronomic Rates	0	0
**	Other	0	0

Owner **Operator** 

Woodcycle Inc. IL dba Rockford Composting Inc. Robert Markam 111 E. 3rd St., Ste. 515

Davenport, IA 52801 **5** 563-322-1783

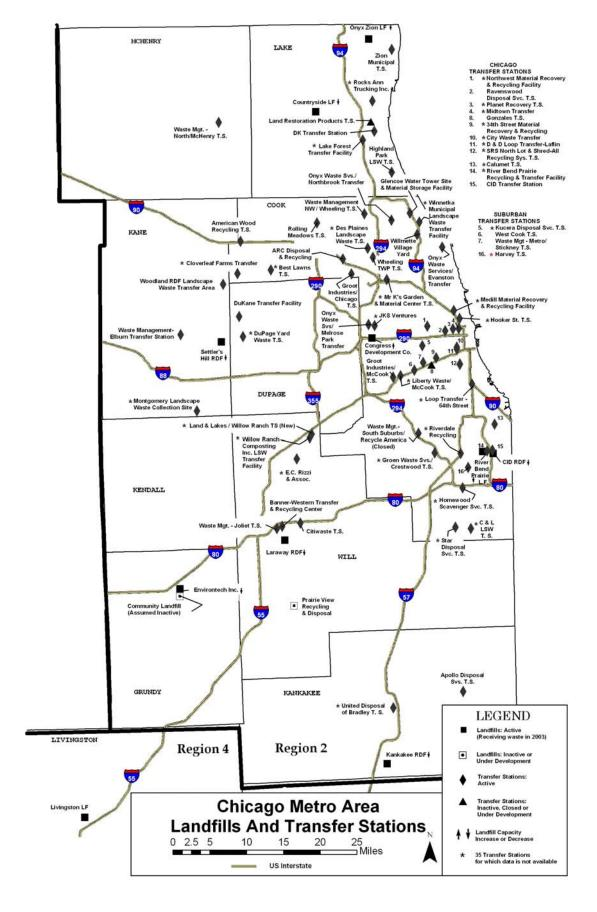
Woodcycle Inc. IL dba Rockford Composting Inc. Robert Markman 111 E. 3rd St., Ste. 515 Davenport, IA 52801 **2** 563-322-1783

### Region Two: Chicago Metropolitan

# Landfills Transfer Stations Compost Facilities



Workers sorting out recyclables from the waste stream at Hooker Street Transfer Station in Chicago. Transfer stations in Chicago are open 24 hours.



HE VOLUME OF SOLID WASTE BURIED IN REGION TWO IN 2003 declined 11.2 percent from the previous year. The region's landfills received almost 12.4 million gate cubic yards of waste (about 3.8 million gate tons) — which amounted to 21.7 percent of all waste landfilled in Illinois that year.

Significantly, 85.2 percent (almost 10.6 million cubic yards) of waste accepted locally was deposited in four landfills in Region Two: Settler's Hill RDF, Batavia, ranked third; Onyx Zion Landfill, Zion, ranked seventh; Countryside Landfill, Grayslake, ranked eighth; and EnvironTech Landfill, Morris, ranked ninth. These landfills each accepted between 1.3 and 4.8 million gate cubic yards of waste for disposal in 2003.

One of the four landfills mentioned above: Countryside Landfill, Grayslake, had a 72.9 acre lateral expansion approved by Illinois EPA on May 23, 2003.

Local siting for new landfill, Prairie View Recycling and Disposal Facility, Wilmington, was approved on March 4, 1999, and the site was under development in 2003. It has been approved to operate on Jan. 16, 2004, when Phase 1A South (8.06 ac.) opened. On March 3, 2004, Phase 1 B South (5.76 ac.) opened.

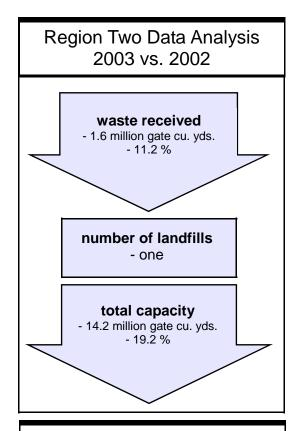
Accurate reflections of available capacity occur only once a year, when landfills take their Illinois EPA required "capacity snapshot" each New Year's Day.

On Jan. 1, 2003, Region Two had 74.2 million gate cubic yards of available landfill space. By Jan. 1, 2004, that capacity had dipped 19.2 percent to 59.7 million gate cubic yards. Thirty-six percent of the capacity available is located at Countryside Landfill, Grayslake, ranked eighth.

Closure of two landfills and an inactive site, Wheatland Prairie RDF, Plainfield, ceased accepting waste on June 18, 2001, and received its certificate of closure on Sept. 19, 2002. Woodland RDF, Elgin ceased accepting waste Nov. 5, 2002. A certificate of closure for this site was issued on Aug. 6, 2003. Part of a landfill closed in 2003, CID RDF Area 3, ceased accepting municipal waste on Dec. 31, 2003. CID RDF Area 4 remains open into 2004 and is one of two landfills in Illinois that accepts hazardous wastes for disposal. Community Landfill, Morris, was inactive when inspected. The landfill operator did not report waste receipts or capacity remaining. Last year it reported seven years of landfill life.

The region will operate with fewer landfills in the years ahead. It appears that ten landfills will remain open after 2003, eleven if Prairie View RDF, a new landfill that opened in 2004, is included. Five more landfills will close before 2006.

A garbage hauling strike lasted nine days in October, 2003, and affected Chicago's commercial and residential sectors.



#### Garbage Haulers on Strike

In October, 2003, national newspapers and on-line internet news services reported daily on a 9 day strike by personnel employed by private waste companies regarding wages and benefits. The strike affected approximately 8 million people in the Chicago metropolitan area.

Commercial businesses reported overflowing trash bins. Transfer station operators reported over-flowing staging areas; and some of the landfills as far away as Pontiac, Illinois, reportedly closed for a short period of time.

Local solid waste coordinators answered many calls from citizens about garbage pick-up schedules. Inspectors at Chicago Department of Environment and Illinois EPA's Des Plaines Regional Office were available to provide guidance to ensure that problems were minimized.

Most transfer stations within Chicago's city limits are open 24 hours per day, and resumed multi-shift operations at 6 pm on the ninth day after an agreement was reached.

# Illinois EPA issues operating permit for Will County Landfill -- Feb. 3, 2004

Facility is located within the former Joliet Army Ammunition Plant property

Illinois EPA Director Renee Cipriano announced that the Agency has issued a landfill operating permit to Prairie View Recycling and Disposal Facility, which is owned by Will County and will be operated by Waste Management of Illinois Inc.

The landfill is situated on an approximately 455-acre parcel within the former Joliet Army Ammunition Plant property, near Wilmington. The approved plans will allow the landfill to accept municipal waste and nonhazardous special waste for disposal and will have a waste "footprint" of approximately 223 acres, with a total waste volume of over 30 million cubic yards.

"The economic benefit of constructing and operating this facility will be important to the community," said Cipriano. "In addition to the over 100 construction jobs it will provide, and ultimately up to a dozen employees, the county and communities will reap the benefits from their share of the tipping fees paid to the facility for disposal.

Specifically, this permit will allow waste disposal in an eight-acre cell. Additional cells are expected to be added, as disposal needs mandate. The design of this facility should allow it to operate for 23 years. Proper closure and long-term monitoring requirements are also incorporated into the permit conditions. The Illinois EPA DesPlaines Regional Office inspected construction activities to ensure compliance with the development permit issued by the Illinois EPA in Nov. 24, 2003.

The Joliet Arsenal produced explosives and munitions for the Army, and was a major employer in the area during World War II and the Korean and Vietnam conflicts.

#### **Chicago's Solid Waste Management Plan and Updates**

The city of Chicago adopted a solid waste management plan in 1992 that established a four point waste management strategy including: source reduction; recycling, reuse and composting; combustion with energy recovery; and disposal in landfill facilities. They recognize that not all waste can be eliminated; recycling and composting have environmental impacts; combustion has attractive features but its resultant ash may require special disposal. In its five year plan update, the City had eliminated combustion as a preferred method of waste disposal.

In 1995, the city implemented a bold program for recycling by co-collection of recyclables with waste and processing at three Material Recovery and Recycling Facilities (MRRF's) (pp. R2.22, R2.57, R2.61).

The city conducts two household hazardous waste and tire collection days along with an electronic collection day. The Mayor's Office for Green Technologies investigates additional energy saving and recycling initiatives. Other departments involved in waste management are the Department of Environment; Department of Purchases and Contracts that oversees vendor use of recycled products; Department of Transportation uses re-ground asphalt in road beds; and General Services installs energy-saving light fixtures in city buildings.

The City Council committee on Energy, Environmental Protection and Public Utilities monitors programs and produces legislative initiatives to accomplish the goals of the City's plan.

The city is examining new initiatives including brightly colored stickers on garbage bags containing recyclables, blue shopping bags provided by Dominicks and Walgreens, neighborhood recycling grants, and equipment and procedures that could improve both the blue bag recycling program and assist the city in the event of another strike by commercial waste haulers, such as the one that occurred in Oct., 2003 (see side bar on p. R2.1).

Citizens are encouraged to phone the city of Chicago's recycling hot line with questions or comments about all areas of waste disposal and recycling. In 2003, the city received and responded to over 2,300 public inquiries.

The City's ten year plan update is in process and will have more initiatives that reduce, reuse and recycle waste. These initiatives will be aimed at improving and expanding current programs, such as, establishing a permanent household hazardous waste collection site, electronics recycling drop-off program, that help create skilled jobs promoting the City's local economy.

For more information contact Christopher Sauve, Recycling Coordinator, at 312-744-4616.◆

Landfills: Waste Accepted 2003; Remaining Capacities Jan. 1, 2004									
	Municipali	ty County	Wası Cu. Yds.	te Rank <sup>1</sup>	<u>Capa</u> Cu. Yds.	city Rank <sup>2</sup>	Disp. Area Acres	Close Year	
CID RDF <sup>3</sup> *	Calumet City	Cook	380,256	29	102,000	47	202	2005	
Congress Development Company	Hillside	Cook	387,266	28	896,000	38	55	2006	
Countryside Landfill Inc.	Grayslake	Lake	1,796,279	8	21,830,000	8	153	2016	
Environtech Inc.	Morris	Grundy	1,346,988	9	3,550,000	33	75	2014	
Kankakee RDF	Chebanse	Kankakee	380,117	30	718,000	40	57	2005	
Laraway Recyc. and Disp. Facility	Elwood	Will	19,688	47	23,000	49	43	2005	
Onyx Zion Landfill *	Zion	Lake	2,661,210	7	17,222,000	12	131.2	2010	
UD Prairie View RDF	Wilmington	Will	0	NA	0	NA	223	2027	
River Bend Prairie Landfill *	Dolton	Cook	663,684	21	7,399,000	24	55	2015	
Settler's Hill RDF	Batavia	Kane	4,766,833	3	8,015,000	22	197	2006	
Totals	5		12,402,321		59,755,000				

<sup>\*</sup> Three landfills accepted out-of-state waste from Indiana and Wisconsin during 2003 totaling 115,872 gate cubic yards, or only one percent of the region's total.

Note: Community Landfill, Morris, did not report.

#### **Region Two Solid Waste Statistics**

Counties 9
Area (square miles) 5,109

Population (est.) 8,576,656 Population (projected 2005)

Percent of Total Illinois Population 62.4\* 8,294,338\*

 Landfill life expectancy
 Transfer Stations

 Years remaining 5\*\*
 Active in 2003 62

 New in 2001 3

 Landfills
 New in 2002 5

 Active in 2003 9
 New in 2003 3

 Closed in 2001 1
 New in 2003 3

Closed in 2002 1 Compost facilities
Inactive, now closed in 2003 1 Active in 2003 17
Open after 2004 10 plus one in 2004 Closed in 2002 1

Expect to close before 2006 5 Closed in 2003 1

\* Sources: Chicago Convention and Tourism Bureau, Municipal Reference Library found on www. chicago.il.org and Northeastern Illinois Regional Planning Commission, Chicago.

<sup>&</sup>lt;sup>1</sup> Standing among 50 landfills that accepted waste during 2003.

<sup>&</sup>lt;sup>2</sup> Standing among 49 landfills that reported capacity as of Jan. 1, 2004.

<sup>&</sup>lt;sup>3</sup> Area 3 ceased accepting waste 12-31-03; Area 4 remains open for hazardous waste.

UD = Under Development in 2003, opened 1-19-04.

<sup>\*\*</sup> Total remaining capacity (from table on this page) divided by total waste accepted. Tells how long the region may be served by local landfills at current disposal rates, barring capacity adjustments, until capacity is depleted.

#### **Questions and Complaints**

Illinois EPA Region Two field office personnel investigate reports of suspected illegal waste disposal, and inspect the region's landfills, transfer stations and compost facilities, except in **DuPage**, **Kankakee**, **Lake**, **McHenry and Will counties and the city of Chicago**, where joint responsibility has been delegated to local authorities.

Questions or complaints concerning pollution control facilities, open dumping or other incidents should be directed to the office having jurisdiction over the site:

Illinois EPA 9511 W. Harrison DesPlaines, IL 60016 Phone: 847-294-4000 Fax: 847-294-4058

Chicago Department of Environment Permitting & Enforcement Division 30 N. LaSalle Blvd., 25th Floor Chicago, IL 60602-2575 Phone: 312-744-7235

Fax: 312-744-5272 or 312-744-1534

DuPage County Dept. of Economic Development and Planning 421 N. County Farm Road Wheaton, IL 60187 Phone: 630-407-6753

Fax: 630-407-6702

Kankakee County Health Dept. 2390 W. Station St. Kankakee, IL 60901 Phone: 815-937-7860

Fax: 815-937-3568 or 815-937-7862

Lake County Health Department and Community Health Center Engineering Section/SW Unit 3010 Grand Ave.

Waukegan, IL 60085-2399

Phone: 847-377-8016/847-377-8030 Fax: 847-249-4972 or 847-782-6280

Continued on page R2.6

#### Solid waste transfer stations vital to Region Two

Region Two is home to 62 of the state's 92 active transfer stations (see Table on p. R2.6). Of this total, Cook County has 44 (that includes 13 in the City of Chicago); Will and Lake County have six and four respectively; Kane, Kankakee and DuPage counties have two each and McHenry County has one.

Transfer stations consolidate locally collected waste for efficient shipment to distant landfills. Some transfer stations separate and remove recyclables from the municipal waste stream. Transfer stations handling only landscape waste, with transfer in less than 24 hours, are included.

The region's transfer stations are noted in the map on page R2.0, and in the table on pages R2.5 and R2.6. Some of Region Two's transfer stations handled more waste than the state's busiest landfills. Therefore 4.8 million tons transferred is an estimate, because not all of them voluntarily reported. We know they are active because inspectors inspect their operations regularly.

#### New transfer stations open in Chicago area

Cloverleaf Farms, Elgin; Winnetka LSW Transfer Facility, Winnetka; and Zion Municipal, Zion, were permitted to transfer landscape waste on April 24, 2001, April 30, 2001 and August 27, 2001, respectively. Harvey Transfer Station, Harvey, opened in March 2002. Highland Park Transfer, Highland Park, opened in Oct. 2002. DK Transfer Station, Lake Bluff, opened on Oct. 1, 2002. A transfer station also opened in Glencoe in Sept. 2002.

Rocks Ann Trucking, Waukegan, opened a transfer station in Lake County in 2003. Will County had two new landscape waste and transfer stations in Romeoville (Land & Lakes/Willow Ranch and Willow Ranch Composting Inc.) which both opened in May, 2003.

#### Inactive transfer stations' permits do not expire

Skyline Disposal Co., Chicago Heights, ceased accepting waste for transfer in 2001. Woodland RDF Landscape Waste Transfer Facility also closed Dec. 11, 2001, in South Elgin. EMCO special waste transfer station closed Oct. 1, 2002. Waste Mgt./South Suburbs/Recycle America was active until July 15, 2003, when it certified closed.

Permits to develop and operate transfer stations do not "expire," and it is difficult to tell whether sites are still actively accepting waste or not. The ones placed on the map are believed to be active and accurately located.

Illinois EPA depends upon its regional inspectors and the delegated agencies who inspect the sites periodically, to be our best source of information related to the activity at these sites. (See pgs. R2.4, R2.5 and R2.6)

	Transfer Stations:	ions: Waste Handled 2003				
		Municipality	County	Tons		
	34th Street Mat'l. Recov. & Recyc.	Chicago	Cook	0		
	American Wood Recycling TS	Hoffman Estates	Cook	18,692		
	Apollo Disposal Service TS	Momence	Kankakee	23,220		
	ARC Disposal & Recycling	Mt. Prospect	Cook	331,741		
	Banner-Western Trans. & Recyc.  Best Lawns Trans. Stn.	Rockdale Streamwood	Will Cook	153,238 0		
	C & L LSW Trans. Stn.	Chicago Heights	Cook	0		
	Calumet Transfer Station	Chicago	Cook	0		
	CID Transfer Station	Chicago	Cook	22,462		
	Citiwaste Transfer Station	Joliet	Will	46,244		
	City Waste Transfer	Chicago	Cook	0		
	Cloverleaf Farms Transfer 1	Elgin	Cook	0		
	D & D Loop Transfer-Laflin	Chicago	Cook	0		
	Des Plaines LSW Trans. Stn.	Des Plaines	Cook	0		
	DK Transfer Station <sup>1</sup>	Lake Bluff	Lake	11,189		
	DuKane Transfer Facility <sup>2</sup>	West Chicago	DuPage	518,053		
	DuPage Yard Waste Trans. Stn.	West Chicago	DuPage	0		
	E.C. Rizzi & Assoc.	Bolingbrook	Will	0		
	Glencoe Water Tower Site 1	Glencoe	Cook	1,909		
	UD Gonzales Transfer Station	Chicago	Cook	0		
G	roen Waste Services/Crestwood TS	Crestwood	Cook	0		
	Groot Industries/Chicago TS	Chicago	Cook	502,161		
	Groot Industries/McCook TS	McCook	Cook	195,411		
	Harvey Transfer Station 1	Harvey	Cook	12,500		
	Highland Park Trans. Stn. <sup>1</sup>	Highland Park	Lake	50		
	Homewood Scavenger Service TS	East Hazel Crest	Cook	0		
	Hooker Street TS	Chicago	Cook	0		
	JKS Ventures	Melrose Park	Cook	0		
	Kucera Disposal Company Lake Forest Transfer Facility	Cicero Lake Forest	Cook Lake	0		
	Land & Lakes/Willow Ranch TS 3	Romeoville	Will	0		
	Liberty Waste/McCook Trans. Stn.	McCook	Cook	0		
	Loop Transfer-64th Street	Chicago	Cook	0		
	Medill Mat'l. Recov. & Recyc.	Chicago	Cook	0		
	Midtown Transfer	Chicago	Cook	0		
	Montgomery Landscape Wst. Coll.	Montgomery	Kane	0		
	Mr. K's Garden & Mat'l. Center TS	Park Ridge	Cook	0		
	Northwest Mat'l. Recov. & Recyc.	Chicago	Cook	0		
	Onyx Wst. Svs./Evanston Trans.	Evanston	Cook	5,000		
	Onyx Wst. Svs./Melrose Park Trans.	Melrose Park	Cook	505,000		
,	Onyx Wst. Svs./Northbrook Transfer Planet Recovery Transfer Station	Northbrook Chicago	Cook Cook	130,000 0		
	Ravenswood Disposal Service TS	Chicago	Cook	355,430		
	River Bend Prairie Recyc. & Trans.	Chicago	Cook	0		
	Riverdale Recycling	Riverdale	Cook	0		
	Rocks-Ann Trucking Inc. 3	Waukegan	Lake	0		
	Rolling Meadows Trans. Stn.	Rolling Meadows	Cook	254,320		
	Shred-All Recycling Systems TS	Chicago	Cook	0		
	SRS North Lot	Chicago	Cook	0		
	Star Disposal Service TS	Park Forest	Cook	0		
	United Disposal of Bradley TS	Bradley	Kankakee	0		
	Waste Management Leliet TS	Elburn	Kane	107,572		
	Waste Management-Joliet TS Waste MgtMetro/Stickney TS	Joliet Stickney	Will Cook	188,748 315,477		
	Waste MgtMetro/Stickriey 13	Stickney	COOK	313,411		
1	New in 2002.	<sup>3</sup> New in 2003				
	Data submitted by DuPage County	UD = Under De	velopment			
	Tall Justimiou by Dur ago County	OD - Olidoi Do	. Siopinoni			
se	ee also pg. R2.6					
L						

# Six agencies hold delegation agreements

The Illinois EPA has delegated inspection authority to the following agencies in Region Two:

- Chicago Department of Environment
- DuPage County Dept. of Dvpt. and Environmental Concerns
- Kankakee County Health Department
- Lake County Health Department and Community Health Center
- McHenry County Health Department
- Will County Land Use Dept., Waste Services Division

Delegation agreements authorize these agencies to conduct many of the duties that would otherwise have to be performed by the Illinois EPA field office: investigating and enforcing suspected violations of land pollution laws and regulations and reports of open dumping, and inspecting landfills, transfer stations and compost facilities permitted through the Agency's Bureau of Land. (Inspections also include industrial landfills, or monofills, and landfills that closed prior to 2001; these facilities are not included in this report.)

DuPage County contains no active landfills and two transfer stations. Kankakee County has one active landfill, two transfer stations and three compost facilities.

Lake County has two active landfills, four transfer stations, and five compost facilities. McHenry County contains no active landfills, one transfer station, and two active compost facilities. Will County has one active landfill, six active transfer stations, and three compost facilities. Chicago Department of Environment is responsible for inspecting several closed landfills and 13 transfer stations. The Agency's DesPlaines office inspects the hazardous waste landfill, CID RDF #4, Calumet City/Chicago and landfills, transfer stations, and compost sites in the rest of Cook, Grundy, Kane and Kendall counties.

#### **Questions and Complaints**

Continued from page R2.4

McHenry County Health Department 2200 N. Seminary Ave., Route 47 N. Woodstock, IL 60098

Phone: 815-334-4585 Fax: 815-338-7661

Will County Land Use Dept. Waste Services Division 58 E. Clinton St., Suite 500 Joliet, IL 60432

Phone: 815-727-8834 Fax: 815-722-3410

#### New Compost Sites in 2003

Van Drunen Farms	Momence
Waukegan LSW Compost	Waukegan

#### Region 2's Inactive or Closed Compost Sites

Chicago Botanic Garden <sup>1</sup>	Glencoe
CID RDF #4 Compost Facility <sup>2</sup>	Chicago
DesPlaines <sup>3</sup>	DesPlaines
Elgin Compost Faciilty <sup>4</sup>	Elgin
Land & Lakes #1 & #2 <sup>5</sup>	Chicago
LDK Compost <sup>6</sup>	Lake Bluff
River Bend Prairie <sup>7</sup>	Dolton
Winnetka Municipal Compost <sup>5</sup>	Winnetka

<sup>&</sup>lt;sup>1</sup> Site certified closed 7-7-03.

Waste MgtNorth/McHenry TS	McHenry	McHenry	160
Waste MgtNorthwest/Wheeling TS	Wheeling	Cook	344,813
Waste MgtSo. Suburbs/Rec. Am.	Alsip	Cook	169,566
West Cook Transfer Station	Forest View	Cook	275,000
Wheeling Township Transfer Stn.	Glenview	Cook	302,504
Willow Ranch Composting Inc. 3	Romeoville	Will	0
Wilmette Village Yard	Wilmette	Cook	9,800
Winnetka Municipal LSW Trans. 4	Winnetka	Cook	0
Zion Municipal Trans. Stn. <sup>4</sup>	Zion	Lake	1,289
Total			4,801,549

Transfer Stations with zero tons were active, accepted some waste

# More than 226 thousand tons of landscape waste composted

Seventeen composting facilities handled 226,863 gate tons of landscape waste in 2003 (see Table below). This tonnage is equivalent to 61.9 percent of total landscape waste composted in the State at agency-permitted facilities.

Five of the Region's compost sites show up in the top 10 list for all of the State's compost facilities. Thelen Sand and Gravel #1, Antioch, was number one with 44,616 tons accepted; Joyce Farms Recycling Inc., Essex, was a close second with 43,109 tons accepted.

#### Compost Facilities: Waste Accepted 2003

	Municipality	County	Tons
CDT Landfill Corp.	Joliet	Will	29,035
Crystal Lake Composting	Crystal Lake	McHenry	3,122
DK-Lake Bluff	Lake Bluff	Lake	801
Green Organics Inc. 1	Bristol	Kendall	31,533
Hazel Crest Composting	Hazel Crest	Cook	3
James Park Leaf Compost <sup>2</sup>	Evanston	Cook	2,211
Joyce Farms Recycling Inc.	Essex	Kankakee	43,109
Lake Bluff Municipal #2 <sup>1</sup>	Lake Bluff	Lake	701
Lake Forest Recycling Center 1	Lake Forest	Lake	4,405
Land & Lakes #1 & #2 <sup>2</sup>	Chicago	Cook	4,157
Land & Lakes/Wheeling <sup>1</sup>	Deerfield	Lake	28,562
Land & Lakes/Willow Ranch 1	Romeoville	Will	19,799
Starlight Drive-in Compost 2	Kankakee	Kankakee	2,278
Thelen Sand & Gravel #1	Antioch	McHenry	44,616
Van Drunen Farms <sup>3</sup>	Momence	Kankakee	3,200
Waukegan LSW Compost 3	Waukegan	Lake	2,731
Willow Ranch Composting <sup>1</sup>	Romeoville	Will	6,600
Total			226,863

Note: Chicago Botanic Garden & DesPlaines closed sometime in 2003

<sup>&</sup>lt;sup>2</sup>Certified closed as of 5-11-01.

<sup>&</sup>lt;sup>3</sup> Certified closed on 4-9-03.

<sup>&</sup>lt;sup>4</sup> Certified closed on 11-7-01.

<sup>&</sup>lt;sup>5</sup> Permit renewed in 2003.

<sup>&</sup>lt;sup>6</sup> Certified closed on 1-31-03.

<sup>&</sup>lt;sup>7</sup> Certified closed on 3-10-03.

<sup>&</sup>lt;sup>4</sup> New in 2001

<sup>&</sup>lt;sup>1</sup> Permit renewed in 2002

<sup>&</sup>lt;sup>2</sup> Permit renewed in 2003

<sup>&</sup>lt;sup>3</sup> New in 2003

#### Recycling rates ranged from 10.1 to 57.7 percent

The Agency does not regulate recycling; however, it does survey recycling coordinators statewide. Coordinators in Region Two reported recycling rates ranging from 10.1 to 57.7 percent, giving the region an average recycling rate of 42.1 percent. All counties, except for the rest of Cook County, reported 2003 data. Also, DuPage County's number only included the residential sector's recycling amounts.

Four counties (Grundy, Kane, Kendall, and McHenry) have passed ordinances in support of recycling in residential and/or commercial sectors. In Cook County, Chicago and West Cook County Solid Waste Agency have passed similar ordinances in support of recycling.

Recycling rates are high here, in part, because of accessibility of markets for recyclables in Chicago, an international business community. •

#### Municipal Waste Recycled

	2005*					
County	Projected Population	Estimated Population		nerated PCD	Waste F Tons	Recycled Percent
Cook (subtotal)	5,175,613	5,490,867	7,949,771	;	3,809,031	
Cook	2,404,075	620,000	678,900	6.0	175,400	25.8
(City of Chicago) 182	2,771,538	2,896,010	5,110,974	9.7	2,950,533	57.7
(SSMMA)		637,628	491,382	4.2	109,564	22.3
(SWANCC)		770,281	1,120,392	8.0	403,341	36.0
(WCCSWA) 1 & 3		566,948	548,123	5.3	170,193	31.1
	3,118,725	3,085,789	3,953,817		1,208,298	
DuPage <sup>4</sup>	947,465	904,161	1,138,564	6.9	115,255	10.1
Grundy <sup>1</sup>	39,537	38,000	42,124	6.1	10,550	25.0
Kane <sup>1 &amp; 2</sup>	454,006	450,000	630,193	7.7	268,129	42.5
Kankakee	104,396	104,657	170,686	8.9	60,999	35.7
Kendall <sup>1</sup>	62,856	58,000	61,056	5.8	27,395	44.9
Lake <sup>1</sup>	674,703	685,019	891,364	7.1	384,793	43.2
McHenry <sup>1</sup>	278,539	286,091	316,903	6.1	94,760	29.9
Will <sup>1 &amp; 2</sup>	557,223	559,861	702,927	6.9	246,417	35.1
Totals	8,294,338	8,576,656	11,903,588	7.6	5,017,329	42.1 <sup>5</sup>

<sup>\*</sup> Source: Chicago Convention and Tourism Bureau, Municipal Reference Library found on www.chicago.il.org & Northeastern Illinois Regional Planning Commission, Chicago

#### Municipal Waste Management Plans

The Solid Waste Planning and Recycling Act requires all Illinois counties and the city of Chicago to develop, adopt and implement 20-year municipal waste management plans.

Plans include programs and recommendations to achieve solid waste management goals, which typically include waste reduction, recycling, incineration and landfilling as program options.

The law requires each plan to include a program designed to recycle 15 percent of municipal waste by the end of the third year of the program and 25 percent of municipal waste by the end of the fifth year, depending upon the availability of markets.

Every five years each plan must identify changes in planning areas, evaluate progress in plan implementation and, if necessary, revise plan recommendations and goals. The county also has the option of updating its solid waste generation rate. The plan is then submitted to the Illinois EPA for review and comment.

Five year plan updates have been adopted by Chicago, Cook County (SSMMA and SWANCC), West Cook County Solid Waste Agency, DuPage, Grundy, Kane, Kankakee, Kendall, Lake, McHenry and Will counties. DuPage, Grundy, Kane, Kankakee, Lake, McHenry and Will Counties have also completed ten year plan updates.

Questions concerning these plans and their availability should be directed to the appropriate local administrators listed in Appendix K of this report.

Details concerning Region Two landfills, transfer stations, and compost facilities follow on pages R2.9 through R2.114.

<sup>&</sup>lt;sup>1</sup> Has residential recycling ordinance.

<sup>&</sup>lt;sup>2</sup> Has commercial recycling ordinance.

<sup>&</sup>lt;sup>3</sup> Doesn't include multi-family data

<sup>&</sup>lt;sup>4</sup> Reported only residential recycling.

<sup>&</sup>lt;sup>5</sup> Regional average.

This page left blank intentionally.

# **CID Recycling and Disposal Facility**

County	Cook
Municipality	Calumet City
Location	138th St. and I-94
Location <b>2</b>	773-646-3099
Hours of operation	MonFri.: 8:30 a.m 3 p.m.
Waste accepted	Municipal, nonhazardous special, inert (#3) and nonhazardous
wasie accepted	special (non-putrecible), hazardous, inert (#4*)
Tipping fee	\$20 per cubic yard
Owner	Waste Management of Illinois Inc.**
Operator	Waste Management of Illinois Inc.**
* ^ #4 1-11	: 2004

<sup>\*</sup>Area #4 holds permit to accept hazardous waste and remains open into 2004. Area #3 closed 12-31-03.

#### **Facility Facts**

	· ·
Identification number	0310390001
Design capacity, airspace cu.yds.	N/A
Total permitted landfill area, acres	#3: 175 and #4: 115
Permitted disposal area, acres	#3: 173 and #4: 29
Highest permitted elevation, feet (msl)	#3: 746 and #4: 629
Leachate monitoring stations	#3: 13 and #4: 11
Groundwater monitoring wells	#3: 38 and #4: 23
Methane collection system	Gas-to-energy #3 and None #4
Years remaining, estimated by landfill	#3: 0 and #4: 2
Date/year to open Date/year to close	#3: 12-31-67 - 12-31-03 and #4: 1974 - 2005*
\$3.5 · · · · · · · · · · · · · · · · · · ·	1:

<sup>\*</sup>Material received in #3 included a combination of material placed in remaining airspace plus significant amounts of regrading airspace.

### Waste Received: 2001, 2002, 2003

	TOTAL WASTE ACCEPTED			OUT-OF-ST	ATE WASTE A	CCEPTED
	gate cu. yds	tons	tons/day	gate cu/yds.	tons	% of total
2001	893,309	270,700	1,041	7,664	2,322	1
2002	1,038,830	314,797	1,211	5,653	1,713	1
2003	380,256	115,229	443	3,683	1,116	1

2001 State of Origin: Illinois, Indiana, Minnesota 2002 State of Origin: Illinois, Indiana (Tons per day and tons per year different than reported by operator)

## Remaining Capacities: Jan. 1, 2003 and Jan. 1, 2004

2003 certified gate cu. yds. (tons)	303,000	( 92,000)
2004 certified gate cu. yds. (tons)	102,000	( 31,000)

Available capacity as of Jan. 1, 2004, entirely in Area #4. Operator also changed the amount for 2003.

#### **Audits and Inspections**

Solid Waste Mgt. Fees paid in 2003	#3: \$183,223; #4: \$199,780 (haz waste fee)
------------------------------------	--

# LF Paid Local SW Fees to County/City Cook (City of Chicago)

Facility inspected by

Illinois EPA, Des Plaines Regional Office & Chicago Dept. of
Environment (3) & Illinois EPA, Des Plaines Regional Office

#### **Contacts**

#### Owner

Waste Management of Illinois Inc.\*\*
138th and Interstate 94, P.O. Box 1309
Calumet City, IL 60409-1309
Contact: Scott Combis

**2** 773-646-3099 Ext. 109

#### **Operator**

Waste Management of Illinois Inc.\*\*
138th and Interstate 94, P.O. Box 1309
Calumet City, IL 60409-1309
Contact: Scott Combis

**2** 773-646-3099 Ext. 109

<sup>\*\*</sup>A subsidiary of Waste Management Inc. Midwest, 1001 Fannin, Suite 4000, Houston, TX 77002, 713-512-6200. Regional Office: Waste Management of Illinois Inc., 1411 Opus Place, Suite 400, Downers Grove, IL 60515, 630-724-8400.

# **Community Landfill (Assumed Inactive)**

County	Grundy
Municipality	Morris
Location	1501 Ashley Road
Location <b>2</b>	815-942-3941
Hours of operation	N/A
Waste accepted	N/A
Tipping fee	N/A
Owner	City of Morris
Operator	Community Landfill Co.

## **Facility Facts**

racinty racis				
Identification number	0630600001			
Design capacity, airspace cu.yds.	2,000,000			
Total permitted landfill area, acres	119			
Permitted disposal area, acres	95			
Highest permitted elevation, feet (msl)	584			
Leachate monitoring stations	N/A			
Groundwater monitoring wells	9			
Methane collection system	Gas-to-energy			
Years remaining, estimated by landfill	7			
Date/year to open Date/year to close	1976 - 2010			

The landfill operator did not report any waste receipts or capacity remaining. Inspector reported site inactive.

# Waste Received: 2001, 2002, 2003

	TOTAL WASTE ACCEPTED			OUT-OF-STATE WASTE ACCEPTED		
	gate cu. yds	tons	tons/day	gate cu/yds.	tons	% of total
2001	167,619	50,794	195	0	0	0
2002	87,426	26,493	102	0	0	0
2003	0	0	0	0	0	0

2001 State of Origin: Illinois only 2002 State of Origin: Illinois only 2003 State of Origin: Illinois only

# Remaining Capacities: Jan. 1, 2003 and Jan. 1, 2004

2003 certified gate cu. yds. (tons)	589,000	( 178,000)	
2004 certified gate cu. yds. (tons)	0	(0)	

The landfill operator did not report any waste receipts or capacity remaining. Inspector reported site inactive.

# **Audits and Inspections**

Solid Waste Mgt. Fees paid in 2003 \$0

LF Paid Local SW Fees to County/City Grundy (City of Morris)

Facility inspected by Illinois EPA, Des Plaines Regional Office

# **Contacts**

#### **Owner**

City of Morris 320 Wauponsee St. Morris, IL 60450

Contact: Mayor Richard Kopczick

**2** 815-942-0103

#### **Operator**

Community Landfill Co. 13903 S. Ashland Ave. Riverdale, IL 60827 Contact: Robert J. Pruim

**2** 708-489-1900

	ess Developmen		J				
			County	Cook			
			nicipality	Hillside			
			Location		Frontage Road		
			cation 2	708-544-		9	
Hours of operation				MonFri.: 6 a.m 6 p.m.; Sat.: 6 a.m 3:30 p.m.  Municipal, construction & demolition debris			
			accepted			demolition debris	
		11]	pping fee Owner	\$45.50 p			
			Owner Operator		S Development Control Sand & Grave		
*Also knov	wn as Sexton #2	<b>'</b>	Орегатог	Joini Sex	ton Sand & Grave	л согр.	
THIS ILLO			Facility	v Facts			
		Identification	•	0318170	002		
	Design ca	pacity, airspac		1,595,41			
		tted landfill ar		72			
	Permit	ted disposal ar	ea, acres	55			
	Highest permit	ted elevation, f	feet (msl)	700			
	Leach	ate monitoring	g stations	25			
	Ground	water monitor	ing wells	9			
Methane collection system Years remaining, estimated by landfill				Gas-to-energy (under construction)			
			2				
	Date/year to op			12-31-80	) - 2006		
		en Date/yea	r to close	12-31-80			
	Date/year to op	waste	r to close Received:	12-31-80	2002, 2003	TE WASTE A CO	VEDELD.
	Date/year to op	waste  Waste	r to close Received:	12-31-80 2001, 2	2002, 2003 OUT-OF-STA	TE WASTE ACC	
	Date/year to op  TOTAL War	Waste ASTE ACCEPtons	r to close Received: TED tons/day	12-31-80 2001, 2	2002, 2003 OUT-OF-STA gate cu/yds.	tons	% of total
2001	Date/year to op	waste  Waste	r to close Received:	12-31-80 2001, 2	2002, 2003 OUT-OF-STA		
2001 2002	Date/year to op  TOTAL War	Waste ASTE ACCEPtons	r to close Received: TED tons/day	12-31-80 2001, 2	2002, 2003 OUT-OF-STA gate cu/yds.	tons	% of total
2002	TOTAL W/gate cu. yds 513,520	Waste ASTE ACCEP tons 155,612	Received: TED tons/day	12-31-80 2001, 2	2002, 2003 OUT-OF-STA gate cu/yds.	<b>tons</b> 0	% of total
2002 2003	TOTAL Wagate cu. yds 513,520 452,925	Waste ASTE ACCEP tons 155,612 137,250 117,353	Received: TED tons/day 599 528	12-31-80 2001, 2	2002, 2003 OUT-OF-STA gate cu/yds. 0 0	0 0	% of total 0 0
2002 2003	TOTAL Wagate cu. yds  513,520  452,925  387,266 of Origin: Illinois only	Waste ASTE ACCEP tons 155,612 137,250 117,353 2002 State o	r to close  Received: TED tons/day 599 528 451 f Origin: Illin	12-31-80  2001, 2	2002, 2003 OUT-OF-STA gate cu/yds. 0 0	tons 0 0 0 rigin: Illinois only	% of total 0 0
2002 2003	TOTAL WAR gate cu. yds  513,520  452,925  387,266  of Origin: Illinois only  Ren	Waste ASTE ACCEP tons 155,612 137,250 117,353 2002 State o	Received: TED tons/day 599 528 451 f Origin: Illin	12-31-80  2001, 2	2002, 2003  OUT-OF-STA gate cu/yds.  0  0  0  2003 State of O	tons 0 0 0 rigin: Illinois only 2004	% of total 0 0
2002 2003	TOTAL Wagate cu. yds 513,520 452,925 387,266 of Origin: Illinois only Ren 2003 certi	Waste ASTE ACCEP tons 155,612 137,250 117,353 2002 State o	Received: TED tons/day 599 528 451 f Origin: Illin pacities: Ja ds. (tons)	12-31-80  2001, 2	0 0 0 0 0 2003 State of O	tons  0 0 0 rigin: Illinois only  2004	% of total 0 0 0
2002 2003	TOTAL Wagate cu. yds 513,520 452,925 387,266 of Origin: Illinois only Ren 2003 certi	Waste ASTE ACCEP tons 155,612 137,250 117,353 2002 State of maining Cap dified gate cu. year	r to close  Received: TED tons/day 599 528 451 f Origin: Illin pacities: Ja ds. (tons) ds. (tons)	2001, 2 2001, 2 ois only n. 1, 20	0 0 0 0 0 2003 State of O 0 3 and Jan. 1, 715,000 896,000	tons  0 0 0 rigin: Illinois only  2004	% of total 0 0 0 7,000)
2002 2003	TOTAL WAR gate cu. yds 513,520 452,925 387,266 of Origin: Illinois only Ren 2003 certi	Waste ASTE ACCEP tons 155,612 137,250 117,353 2002 State o maining Cap ified gate cu. ye ified gate cu. ye	r to close  Received: TED  tons/day  599  528  451 f Origin: Illin pacities: Ja ds. (tons) ds. (tons)	12-31-80 2001, 2 2001, 2 ois only n. 1, 20	002, 2003 OUT-OF-STA gate cu/yds.  0 0 0 2003 State of O 03 and Jan. 1, 715,000 896,000	tons  0 0 0 rigin: Illinois only  2004	% of total 0 0 0 7,000)
2002 2003 2001 State	TOTAL WAR gate cu. yds 513,520 452,925 387,266 of Origin: Illinois only Ren 2003 certi	Waste ASTE ACCEP tons 155,612 137,250 117,353 2002 State o maining Cap ified gate cu. ye fied gate cu. ye e Mgt. Fees pai	r to close  Received: TED tons/day 599 528 451 f Origin: Illin pacities: Ja ds. (tons) ds. (tons)  Audits and id in 2003	12-31-80 2001, 2 2001, 2 ois only n. 1, 20 Inspect \$156,42	002, 2003 OUT-OF-STA gate cu/yds.  0 0 0 2003 State of O 03 and Jan. 1, 715,000 896,000	tons  0 0 0 rigin: Illinois only  2004	% of total 0 0 0 7,000)

# **Contacts**

# Owner

Congress Development Co. 4415 W. Harrison Street, Suite 535 Hillside, IL 60162-1900 Contact: James Butler

**2** 708-547-3703

# Operator

John Sexton Sand & Gravel Corp. 4415 W. Harrison Street, Suite 535 Hillside, IL 60162-1900

# **Countryside Landfill Inc.**

County	Lake
Municipality	Grayslake
Location	31725 N. Route 83
Location <b>2</b>	847-223-2722
House of angustion	MonFri.: 6 a.m 4 p.m.; Sat.: 7 a.m noon; Sat.: 7 a.m 2
Hours of operation	p.m. if a holiday week
Waste accepted	Municipal, nonhazardous special
Tipping fee	\$42.15 per ton
Owner	Countryside Landfill Inc.**
Operator	Countryside Landfill Inc.**

# **Facility Facts**

racinty racis				
Identification number	0970250003			
Design capacity, airspace cu.yds.	14,400,000			
Total permitted landfill area, acres	201			
Permitted disposal area, acres	153*			
Highest permitted elevation, feet (msl)	930			
Leachate monitoring stations	7			
Groundwater monitoring wells	25			
Methane collection system	Operational; enclosed flare and gas-to-energy			
Years remaining, estimated by landfill	12			
Date/year to open Date/year to close	12-7-76 - 2016			
*I . 1	1) N II II II I C 7.02.02 M I			

<sup>\*</sup>Lateral expansion is 72.9 ac.: (26.7 ac. (North) plus 46.2 (South)). New cell commenced disposal operations on 5-23-03. Mod. #51 on 7-31-03 approved the operation of a landfill gas/leachate extraction system.

## Waste Received: 2001, 2002, 2003

	TOTAL WASTE ACCEPTED			OUT-OF-STATE WASTE ACCEPTED		
	gate cu. yds	tons	tons/day	gate cu/yds.	tons	% of total
2001	1,717,380	520,418	2,002	0	0	0
2002	1,803,372	546,476	2,102	0	0	0
2003	1,796,279	544,327	2,094	0	0	0
2001 State of	of Origin: Illinois only	2002 State o	of Origin: Illinois only	2003 State of C	rigin: Illinois only	

#### Remaining Capacities: Jan. 1, 2003 and Jan. 1, 2004

Tremum g cupucius	3 min 1, 2000 min 3 min 1, 2001	
2003 certified gate cu. yds. (tons)	23,711,000	(7,185,000)
2004 certified gate cu. yds. (tons)	21,830,000	(6,615,000)

#### **Audits and Inspections**

Solid Waste Mgt. Fees paid in 2003	\$698,958
LF Paid Local SW Fees to County/City	Lake
Facility inspected by	Illinois EPA, Des Plaines Regional Office & Lake County

#### **Contacts**

Owner

Countryside Landfill Inc.\*\* 31725 N. Route 83 Grayslake, IL 60030 Contact: Chris Rubak **2** 847-223-2722

### **Operator**

Countryside Landfill Inc.\*\* 31725 N. Route 83 Grayslake, IL 60030 Contact: Chris Rubak **2** 847-223-2722

\*\*A subsidiary of Waste Management of IL & Waste Management Inc. Midwest, 1001 Fannin, Suite 4000, Houston, TX 77002, 713-512-6200. Regional Office: Waste Management of Illinois Inc., 1411 Opus Place, Suite 400, Downers Grove, IL 60515, 630-724-8400.

#### **Environtech Inc. County** Grundy Municipality Morris Location 1800 N. Ashley Road **Location** 815-942-1800 Mon.-Sat.: 5 a.m. - 6 p.m. Hours of operation Waste accepted Municipal, nonhazardous special Tipping fee \$35 per ton Owner Environtech Inc.\*\* Environtech Inc.\*\* Operator

Facility Facts				
Identification number	0638140002			
Design capacity, airspace cu.yds.	13,304,485			
Total permitted landfill area, acres	169			
Permitted disposal area, acres	75			
Highest permitted elevation, feet (msl)	592			
Leachate monitoring stations	2			
Groundwater monitoring wells	13			
Methane collection system	Active (gas-to-energy plant operating)			
Years remaining, estimated by landfill	10*			
Date/year to open Date/year to close	9-5-87 - 2014			

<sup>\*</sup>It is anticipated that as site capacity decreases, gate volume will decrease extending site life until 2014. Renewed permit on 2-11-04.

# Waste Received: 2001, 2002, 2003

	TOTAL WASTE ACCEPTED		TED	OUT-OF-STATE WASTE ACCEPTED		
	gate cu. yds	tons	tons/day	gate cu/yds.	tons	% of total
2001	1,657,071	502,143	1,931	0	0	0
2002	1,835,948	556,348	2,140	0	0	0
2003	1,346,988	408,178	1,570	0	0	0
2001 State	of Origin: Illinois only	2002 State o	f Origin: Illinois only	2003 State of C	rigin: Illinois only	

Remaining Capacities:	Jan. 1, 2003 and Jan. 1, 2004	1
2003 certified gate cu. yds. (tons)	5,266,000	(1,596,000)
2004 certified gate cu. yds. (tons)	3,550,000	(1,076,000)

<b>Audits and Inspections</b>

Solid Waste Mgt. Fees paid in 2003	\$442,887
LF Paid Local SW Fees to County/City	Grundy (City of Morris)

Facility inspected by Illinois EPA, Des Plaines Regional Office

#### **Contacts**

Owner **Operator** 

Environtech Inc.\*\* 13832 S. Kostner Ave. Crestwood, IL 60445 Contact: Beau Harp

**2** 708-824-3060

Environtech Inc.\*\* 1800 N. Ashley Road Morris, IL 60450 Contact: Mark Dykema **2** 815-942-1800

\*\*A subsidiary of Allied Waste Industries Inc., 15880 N. Greenway-Hayden Loop, Suite 100, Scottsdale, AZ 85260, 480-627-2700.

#### Kankakee Recycling and Disposal Facility County Kankakee Municipality Chebanse Location 6259 S. Route 45 & 52 **Location** 815-937-5539 Mon.-Sat.: 6 a.m. - 6 p.m. Hours of operation Waste accepted Municipal, nonhazardous special\* Tipping fee \$14.05 per cubic yard (loose) Owner Waste Management of Illinois Inc.\*\* Waste Management of Illinois Inc.\*\* Operator \*County waste only. **Facility Facts** 0910550006 **Identification number** Design capacity, airspace cu.yds. 4,200,000 Total permitted landfill area, acres 80 Permitted disposal area, acres 57\* 708 Highest permitted elevation, feet (msl) **Leachate monitoring stations** 13 **Groundwater monitoring wells** 15 Methane collection system Gas-to-energy Years remaining, estimated by landfill Date/year to open -- Date/year to close 12-31-74 - 2005 \*Includes vertical sideseal expansion (Phase 4) of 14 ac. Waste Received: 2001, 2002, 2003

	TOTAL WASTE ACCEPTED			OUT-OF-STATE WASTE ACCEPTED		
	gate cu. yds	tons	tons/day	gate cu/yds.	tons	% of total
2001	378,794	114,786	441	0	0	0
2002	373,956	113,320	436	0	0	0
2003	380,117	115,187	443	0	0	0
2001 State	of Origin: Illinois only	2002 State of	f Origin: Illinois only	2003 State of C	rigin: Illinois only	

Remaining Capacities:	Jan. 1, 2003 and Jan. 1, 200	)4
2003 certified gate cu. yds. (tons)	1,063,000	( 322,000)
2004 certified gate cu. yds. (tons)	718,000	( 218,000)

Audits and Inspections				
Solid Waste Mgt. Fees paid in 2003	\$174,016			
LF Paid Local SW Fees to County/City	Kankakee			
Facility inspected by	Illinois EPA, Des Plaines Regional Office & Kankakee County			
	Health Dept.			

#### **Contacts**

#### Owner

Waste Management of Illinois Inc.\*\* 6259 S. Route 45 & 52 Chebanse, IL 60922 Contact: Mark Batherson **815-937-5539** 

#### **Operator**

Waste Management of Illinois Inc.\*\* 6259 S. Route 45 & 52 Chebanse, IL 60922 Contact: Mark Batherson **815-937-5539** 

\*\*A subsidiary of Waste Management of IL & Waste Management Inc. Midwest, 1001 Fannin, Suite 4000, Houston, TX 77002, 713-512-6200. Regional Office: Waste Management of Illinois Inc., 1411 Opus Place, Suite 400, Downers Grove, IL 60515, 630-724-8400.

#### Laraway Recycling and Disposal Facility Will County Elwood Municipality Location 21101 W. Laraway Road **Location** 815-727-6148 Mon.-Sat.: 6 a.m. - 6 p.m. Hours of operation Waste accepted Nonhazardous special, chemical, inert, asbestos, liquids Tipping fee \$23.50 per cubic yard Owner Waste Management of Illinois Inc.\*\* Operator Waste Management of Illinois Inc.\*\* **Facility Facts**

Identification number	1970450002		
Design capacity, airspace cu.yds.	1,185,414		
Total permitted landfill area, acres	43		
Permitted disposal area, acres	43		
Highest permitted elevation, feet (msl)	665-672		
Leachate monitoring stations	5		
Groundwater monitoring wells	11		
Methane collection system	None		
Years remaining, estimated by landfill	2*		
Date/year to open Date/year to close	1972 - 2005		
*Waste received will be limited to result in a two year site life.	Permit renewed on 9-9-03		

#### Waste Received: 2001, 2002, 2003

	TOTAL WASTE ACCEPTED		OUT-OF-STATE WASTE ACCEPTED			
	gate cu. yds	tons	tons/day	gate cu/yds.	tons	% of total
2001	115,889	35,118	135	0	0	0
2002	65,819	19,945	77	0	0	0
2003	19,688	5,966	23	0	0	0
2001 State of Origin: Illinois only		2002 State of	f Origin: Illinois only	2003 State of C	rigin: Illinois only	

Remaining Capacities: Jan. 1, 2003 and Jan. 1, 2004				
2003 certified gate cu. yds. (tons)	45,000	( 14,000)		
2004 certified gate cu. yds. (tons)	23,000	( 7,000)		

Audits and Inspections				
Solid Waste Mgt. Fees paid in 2003 \$9,862*				
LF Paid Local SW Fees to County/City	Will			
Facility inspected by  Illinois EPA, Des Plaines Regional Office & Will County Land Use Department, Waste Services Division				
Use Department, Waste Services Division				

Includes a fee credit previously paid.\*

#### **Contacts**

Owner
Waste Management of Illinois Inc.\*\*

**2** 815-727-6148

21101 W. Laraway Road
Elwood, IL 60421
Contact: Scott Combis

**Operator** 

Waste Management of Illinois Inc.\*\* 21101 W. Laraway Road Elwood, IL 60421 Contact: Scott Combis

**8** 815-727-6148

\*\*A subsidiary of Waste Management of IL & Waste Management Inc. Midwest, 1001 Fannin, Suite 4000, Houston, TX 77002, 713-512-6200. Regional Office: Waste Management of Illinois Inc., 1411 Opus Place, Suite 400, Downers Grove, IL 60515, 630-724-8400.

# **Onyx Zion Landfill**

County	Lake
Municipality	Zion
Location	701 N. Green Bay Road
Location <b>2</b>	847-599-5910
Hours of operation	MonFri.: 6:00 a.m 4:00 p.m.; Sat.: 6 a.m 1 p.m.
Waste accepted	Municipal, nonhazardous special
Tipping fee	\$45 per ton
Owner	Onyx Zion Landfill Inc.**
Operator	Onyx Zion Landfill Inc.**

## **Facility Facts**

racinty racis				
Identification number	0978020002			
Design capacity, airspace cu.yds.	10,970,000			
Total permitted landfill area, acres	191.7			
Permitted disposal area, acres	131.2*			
Highest permitted elevation, feet (msl)	850			
Leachate monitoring stations	8			
Groundwater monitoring wells	43			
Methane collection system	Gas-to-energy (active 4-1-02)			
Years remaining, estimated by landfill	6.5			
Date/year to open Date/year to close	5-26-98 - 2010			
17.1.1				

<sup>\*</sup>Includes vertical expansion of 35 ac. above and a 71.4 acres for lateral expansion east and adjacent to the original facility. Mod. #21 approved Site 2 expansion - Cell 5A (9.2 ac.) on 2-15-02. Renewal permit 3-26-02. Mod. #26 approved Site 2 expansion - Cell 5B (4.7 ac.) on 10-1-02.

# Waste Received: 2001, 2002, 2003

	TOTAL WASTE ACCEPTED			OUT-OF-STATE WASTE ACCEPTED		
	gate cu. yds	tons	tons/day	gate cu/yds.	tons	% of total
2001	2,359,617	715,035	2,750	77,039	23,345	3
2002	2,463,544	746,528	2,871	91,440	27,709	4
2003	2,661,210	806,427	3,102	84,000	25,455	3

2001 State of Origin: Illinois, Wisconsin 2002 State of Origin: Illinois, Wisconsin 2003 State of Origin: Illinois, Wisconsin

# Remaining Capacities: Jan. 1, 2003 and Jan. 1, 2004

2003 certified gate cu. yds. (tons)	22,337,000	(6,769,000)
2004 certified gate cu. yds. (tons)	17,222,000	(5,219,000)

#### **Audits and Inspections**

Solid Waste Mgt. Fees paid in 2003	\$928,961
LF Paid Local SW Fees to County/City	Lake

**Facility inspected by** Illinois EPA, Des Plaines Regional Office & Lake County Health Dept.

#### **Contacts**

# Owner

Onyx Zion Landfill Inc.\*\*
701 N. Green Bay Road
Zion, IL 60099
Contact: James A. Lewis

**2** 847-599-5910

### Operator

Onyx Zion Landfill Inc.\*\*
701 N. Green Bay Road
Zion, IL 60099
Contact: James A. Lewis
847-599-5910

\*\*An affiliate of Onyx Waste Services, 125 S. 84th St., Suite 200, Milwaukee, WI 53214, 414-479-7800 and a subsidiary of Onyx North America, 1605 Main St., Ste. 904, Sarasota, FL 34236, 941-953-9111 and Veolia Environnement, France.

#### Prairie View Recycling and Disposal Facility (Under Development) Will County Municipality Wilmington Location 29755 S. Prairie View Dr. **Location** 815-423-5120 Mon.-Fri.: 6 a.m. - 5 p.m.; Sat.: 6 a.m. - noon Hours of operation Municipal, nonhazardous special Waste accepted Tipping fee \$33 per ton Will County Land Use Department, Waste Services Div. Owner Operator Waste Management of Illinois Inc.\*\* **Facility Facts** 1971105050 **Identification number** Design capacity, airspace cu.yds. 30,196,438 Total permitted landfill area, acres 408 Permitted disposal area, acres 223

<sup>\*</sup>Development permit application issued on 9-24-03. Phase 1A south (8.06 ac.) opened and operating permit issued 1-16-04. Started accepting waste 1-19-04. Phase 1B south (5.76 ac.) opened 3-3-04.

	TOTAL WASTE ACCEPTED			OUT-OF-STATE WASTE ACCEPTED		
	gate cu. yds	tons	tons/day	gate cu/yds.	tons	% of total
2001	0	0	0	0	0	0
2002	0	0	0	0	0	0
2003	0	0	0	0	0	0
2001 State of	of Origin: N/A	2002 State of Origin: N	V/A 2003 Sta	te of Origin: N/A		

Remaining Capacities: Jan. 1	, 2003 and Jan. 1, 2004	
2003 certified gate cu. yds. (tons)	0	(0)
2004 certified gate cu. yds. (tons)	0	(0)

Site was not asked to submit a landfill capacity certification form as of 1-1-04.

Audits and Inspections		
Solid Waste Mgt. Fees paid in 2003	\$0	
LF Paid Local SW Fees to County/City	False	

Facility inspected by

Illinois EPA, Des Plaines Regional Office & Will County Land
Use Department, Waste Services Division

## **Contacts**

#### Owner

Will County Land Use Department, Waste Services Div. 58 E. Clinton St., Suite 500

Joliet, IL 60432 Contact: Dean Olson

**2** 815-774-7891

#### Operator

Waste Management of Illinois Inc.\*\* 29755 S. Prairie View Dr.

Wilmington, IL 60481 Contact: Ian Johnson

**2** 630-232-7664

<sup>\*\*</sup>A subsidiary of Waste Management of IL & Waste Management Inc. Midwest, 1001 Fannin, Suite 4000, Houston, TX 77002, 713-512-6200. Regional Office: Waste Management of Illinois Inc., 1411 Opus Place, Suite 400, Downers Grove, IL 60515, 630-724-8400.

River Bend I	Prairie Landfill
--------------	------------------

County	Cook
Municipality	Dolton
Location	801 E. 138th St.
Location <b>2</b>	773-264-8508
Hours of operation	MonSat.: 5:30 a.m 7 p.m.
Waste accepted	Municipal, nonhazardous special
Tipping fee	\$11.50 per cubic yard
Owner	Land & Lakes Co.
Operator	Land & Lakes Co.

Facil	ity	<b>Facts</b>
1.	-	210600

Tuchity Lucus		
Identification number	0310690003	
Design capacity, airspace cu.yds.	10,800,000	
Total permitted landfill area, acres	68	
Permitted disposal area, acres	55	
Highest permitted elevation, feet (msl)	690	
Leachate monitoring stations	12	
Groundwater monitoring wells	29	
Methane collection system	Gas-to-energy	
Years remaining, estimated by landfill	11	
Date/year to open Date/year to close	12-31-77 - 2015	

# Waste Received: 2001, 2002, 2003

	TOTAL	WASTE ACCEP	TED	OUT-OF-ST	ATE WASTE A	CCEPTED
	gate cu. yds	tons	tons/day	gate cu/yds.	tons	% of total
2001	607,781	184,176	708	7,268	2,202	1
2002	620,753	188,107	723	31,138	9,436	5
2003	663,684	201,116	774	28,189	8,542	4

2001 State of Origin: Illinois, Indiana 2002 State of Origin: Illinois, Indiana 2003 State of Origin: Illinois, Indiana

# Remaining Capacities: Jan. 1, 2003 and Jan. 1, 2004

2003 certified gate cu. yds. (tons)	7,517,000	(2,278,000)	
2004 certified gate cu. yds. (tons)	7,399,000	(2,242,000)	

# **Audits and Inspections**

Solid Waste Mgt. F	Sees paid in 2003	\$224,784
--------------------	-------------------	-----------

Cook (Village of Dolton) LF Paid Local SW Fees to County/City

> Illinois EPA, Des Plaines Regional Office Facility inspected by

# **Contacts**

#### Owner

Land & Lakes Co. 123 N. Northwest Highway, P.O. Box 778 Park Ridge, IL 60068

Contact: James J. Cowhey, Jr.

**2** 847-825-5000

# **Operator**

Land & Lakes Co.

123 N. Northwest Highway, P.O. Box 778

Park Ridge, IL 60068

Contact: James J. Cowhey, Jr.

**2** 847-825-5000

County	Kane
Municipality	Batavia
Location	1031 E. Fabyan Parkway
Location <b>2</b>	630-232-7664
Hours of operation	MonSat.: 6 a.m 6 p.m.
Waste accepted	Municipal, nonhazardous special
Tipping fee	\$45 per ton
Owner	Kane County Dept. of Environmental Management
Operator	Waste Management of Illinois Inc.**

Facility Facts		
Identification number	0890100009	
Design capacity, airspace cu.yds.	10,600,000	
Total permitted landfill area, acres	291	
Permitted disposal area, acres	197	
Highest permitted elevation, feet (msl)	903	
Leachate monitoring stations	9	
Groundwater monitoring wells	20	
Methane collection system	Gas-to-energy & flares	
Years remaining, estimated by landfill	3	
Date/year to open Date/year to close	1982 - 2006*	
*Per local agreement site must close on or before 12-31-06		

<sup>\*</sup>Per local agreement, site must close on or before 12-31-06.

# Waste Received: 2001, 2002, 2003

TOTAL	WASTE ACCEP	TED	OUT-OF-STA	TE WASTE AC	CCEPTED
gate cu. yds	tons	tons/day	gate cu/yds.	tons	% of total
3,919,894	1,187,847	4,569	0	0	0
4,299,246	1,302,802	5,011	0	0	0
4,766,833	1,444,495	5,556	0	0	0
	gate cu. yds 3,919,894 4,299,246	gate cu. yds         tons           3,919,894         1,187,847           4,299,246         1,302,802	3,919,894 1,187,847 4,569 4,299,246 1,302,802 5,011	gate cu. yds         tons         tons/day         gate cu/yds.           3,919,894         1,187,847         4,569         0           4,299,246         1,302,802         5,011         0	gate cu. yds         tons         tons/day         gate cu/yds.         tons           3,919,894         1,187,847         4,569         0         0           4,299,246         1,302,802         5,011         0         0

	2001 State of Origin: Illinois only	2002 State of Origin: Illinois only	2003 State of Origin: Illinois only
--	-------------------------------------	-------------------------------------	-------------------------------------

Remaining Capacities: Jan. 1, 2003 and Jan. 1, 2004				
2003 certified gate cu. yds. (tons)	12,448,000	(3,772,000)		
2004 certified gate cu. yds. (tons)	8,015,000	(2,429,000)		

Audits and Inspections	
Solid Waste Mgt. Fees paid in 2003	\$1,403,762
LF Paid Local SW Fees to County/City	Kane
Facility inspected by	Illinois EPA Des Plaines Regional Office

# **Contacts**

#### Owner

Kane County Dept. of Environmental Management 719 S. Batavia Ave.

Geneva, IL 60134 Contact: Tim Harbaugh

**☎** 630-208-5173

#### **Operator**

Waste Management of Illinois Inc.\*\* 1031 E. Fabyan Parkway

Batavia, IL 60510

Contact: Ian Johnson or Dale Hoekstra

**2** 630-232-7664

<sup>\*\*</sup>A subsidiary of Waste Management of IL & Waste Management Inc. Midwest, 1001 Fannin, Suite 4000, Houston, TX 77002, 713-512-6200. Regional Office: Waste Management of Illinois Inc., 1411 Opus Place, Suite 400, Downers Grove, IL 60515, 630-724-8400.

#### Wheatland Prairie Recycling and Disposal Facility (Closed) Will County Municipality Plainfield Location 25244 W. 111th St. **Location** N/A Hours of operation N/A Waste accepted N/A Tipping fee N/A Owner Waste Management of Illinois Inc.\*\* Operator Waste Management of Illinois Inc.\*\* **Facility Facts** 1978200004 **Identification number** 3,447,306 Design capacity, airspace cu.yds. Total permitted landfill area, acres 145 Permitted disposal area, acres 122.4 728 (Phase I) & 713 (Phase II) Highest permitted elevation, feet (msl) **Leachate monitoring stations Groundwater monitoring wells** 30 Methane collection system Yes 0 Years remaining, estimated by landfill 12-31-87 - 6-18-01\* Date/year to open -- Date/year to close \*Ceased accepting waste in June 2001; certificate of closure issued 9-19-02. 30-year post-closure care period began 12-10-01. Waste Received: 2001, 2002, 2003 TOTAL WASTE ACCEPTED OUT-OF-STATE WASTE ACCEPTED % of total tons/day gate cu. yds tons gate cu/yds. tons 192,208 58,245 224 0 0 0 2001 0 0 0 2002 0 0 0 0 0 0 2003 2001 State of Origin: Illinois only 2002 State of Origin: N/A 2003 State of Origin: N/A Remaining Capacities: Jan. 1, 2003 and Jan. 1, 2004 2003 certified gate cu. yds. (tons) (0)2004 certified gate cu. yds. (tons) 0 (0)

Audits and	d Inspections
Solid Waste Mgt. Fees paid in 2003	\$0
LF Paid Local SW Fees to County/City	False
Facility inspected by	Illinois EPA, Des Plaines Regional Office & Will County Land Use Department, Waste Services Division

#### **Contacts**

Owner

Waste Management of Illinois Inc.\*\* N 96 W 13600 County Line Rd. Germantown, WI 53022 Contact: Michael Peterson 262-253-8626 Ext. 115

#### **Operator**

Waste Management of Illinois Inc.\*\* N 96 W 13600 County Line Rd. Germantown, WI 53022 Contact: Michael Peterson ☎ 262-253-8626 Ext. 115

<sup>\*\*</sup>A subsidiary of Waste Management Inc. Midwest, 1001 Fannin, Suite 4000, Houston, TX 77002, 713-512-6200.

# **Woodland Recycling and Disposal Facility (Closed)**

County	Kane
Municipality	South Elgin
Location	7 N. 500 Route 25
Location <b>2</b>	N/A
Hours of operation	N/A
Waste accepted	N/A
Tipping fee	N/A
Owner	Waste Management of Illinois Inc.**
Operator	Waste Management of Illinois Inc.**

# **Facility Facts**

T uch	ity I tiets
Identification number	0894830005
Design capacity, airspace cu.yds.	13,000,000
Total permitted landfill area, acres	213
Permitted disposal area, acres	103
Highest permitted elevation, feet (msl)	852
Leachate monitoring stations	4
Groundwater monitoring wells	24
Methane collection system	Gas-to-energy
Years remaining, estimated by landfill	0
Date/year to open Date/year to close	12-31-76 - 11-5-02*
*Considerating wests November 5, 2002, Closure started 11	20.02 Cartificate of Closure issued on 9.6.02 Ownership

<sup>\*</sup>Ceased accepting waste November 5, 2002. Closure started 11-20-02. Certificate of Closure issued on 8-6-03. Ownership transferred to Waste Management of IL Inc.

# Waste Received: 2001, 2002, 2003

	TOTAL	TOTAL WASTE ACCEPTED		OUT-OF-STATE WASTE ACCEPTED		
	gate cu. yds	tons	tons/day	gate cu/yds.	tons	% of total
2001	1,317,117	399,126	1,535	1,096	332	0
2002	928,610	281,397	1,082	180	55	0
2003	0	0	0	0	0	0
2001 State (	of Origin: Illinois, In	diana Wisconsin	2002 State of Or	igin: Illinois Wisconsin	2003 State	of Origin: N/A

Remaining Capacities: Jan. 1, 20	003 and Jan. 1, 2004	
2003 certified gate cu. yds. (tons)	0	(0)
2004 certified gate cu. vds. (tons)	0	(0)

		_
Audits a	nd Inc	nactions

Solid Waste Mgt. Fees paid in 2003	\$0
LF Paid Local SW Fees to County/City	False

Facility inspected by Illinois EPA, Des Plaines Regional Office

#### **Contacts**

#### Owner

Waste Management of Illinois Inc.\*\*
N 96 W 13600 County Line Rd.
Germantown, WI 53022
Contact: Michael Peterson

☎ 262-253-8626 Ext. 115

#### **Operator**

Waste Management of Illinois Inc.\*\*
N 96 W 13600 County Line Rd.
Germantown, WI 53022
Contact: Michael Peterson

☎ 262-253-8626 Ext. 115

<sup>\*\*</sup>A subsidiary of Waste Management Inc. Midwest, 1001 Fannin, Suite 4000, Houston, TX 77002, 713-512-6200.

# 34th Street Material Recovery & Recycling Facility (Active)

County	Cook
Municipality	Chicago
Location	3757 W. 34th St.
Location <b>2</b>	773-843-3341
Hours of operation	Continuous from 5 a.m. Mon 5 p.m. Sat.
Waste accepted	Municipal, recyclables*
Tipping fee	N/A
Owner	Chicago Department of Streets & Sanitation
Operator	Allied Waste Transportation Inc.**

<sup>\*</sup>Blue Bag recycling participant. Overnight storage of waste permitted 1-31-03. New operator on 2-15-03. AKA Chicago Sorting Center - 34th Street.

# **Facility Facts**

Identification number	0316300004
Opened, year	1995
Facility acreage	8.3
-	

# Waste Received: 2001, 2002, 2003

	Tons per year	Tons per day (average)
2001	241,870	968
2002	221,921	854
2003	0	0

Tons per year and average tons per day are unknown for 2003.

#### **Inspections**

**Facility inspected by** Illinois EPA, Des Plaines Regional Office & Chicago

Department of Environment

#### **Contacts**

#### **Owner** Operator

Chicago Department of Streets & Sanitation Al Sanchez 121 N. LaSalle St., Room 704

Chicago, IL 60602

**2** 312-744-4611

Allied Waste Transportation Inc.\*\*

James Lanenga 2400 S. Loomis St. Chicago, IL 60608

**2** 312-492-0014

<sup>\*\*</sup>A subsidiary of Allied Waste Industries Inc., 15880 N. Greenway-Hayden Loop, Suite 100, Scottsdale, AZ 85260, 480-627-2700. Regional Office: 13832 S. Kostner, Crestwood, IL 60445, 708-824-3060.

	County	Cook	
	Municipality	Hoffman Estates	
	Location	1601 Beverly Road & Prairie Stone	
	Location <b>2</b>	N/A	
	Hours of operation	Mon Fri.: 7 a.m 4 p.m.; Sat.: 7 a.m 3 p.m.*	
	Waste accepted	Landscape waste only	
	Tipping fee		
	Owner	American Wood Recycling Inc.	
Open nine months	Operator	American Wood Recycling Inc.	
open mne monus		ility Facts	
	Identification number Opened, year	0314490002 1996	
	Facility acreage	5.01	
	Tuemej uereuge	3.01	
	Waste Receive	ed: 2001, 2002, 2003	
	Tons per year	Tons per day (average)	
2001	0	0	
2002	19,734	92	
2002	18,692	87	
	eceipts unknown for 2001.	-	
15th 10, but waste I		spections	
		F	
	Facility inspected by	Illinois EPA, Des Plaines Regional Office	
	C	ontacts	
		Operator	
Owner		American Wood Recycling Inc.	
	ecycling Inc.		
American Wood R	ecycling Inc.		
American Wood Ro 2560 Beverly Rd.	-	16077 Depot Place Prairie View, IL 60069	
American Wood Ro 560 Beverly Rd. Joffman Estates, II	-	16077 Depot Place	
American Wood Ro 560 Beverly Rd. Joffman Estates, II	-	16077 Depot Place Prairie View, IL 60069	
American Wood Ro 2560 Beverly Rd. Hoffman Estates, I	-	16077 Depot Place Prairie View, IL 60069	
American Wood Ro 2560 Beverly Rd. Hoffman Estates, I	-	16077 Depot Place Prairie View, IL 60069	
American Wood Ro 2560 Beverly Rd. Hoffman Estates, I	-	16077 Depot Place Prairie View, IL 60069	
American Wood Ro 2560 Beverly Rd. Hoffman Estates, Il	-	16077 Depot Place Prairie View, IL 60069	
American Wood Ro 2560 Beverly Rd. Hoffman Estates, Il	-	16077 Depot Place Prairie View, IL 60069	
Owner  American Wood Ro 2560 Beverly Rd.  Hoffman Estates, II   847-426-6354	-	16077 Depot Place Prairie View, IL 60069	
American Wood Ro 2560 Beverly Rd. Hoffman Estates, I	-	16077 Depot Place Prairie View, IL 60069	
American Wood Ro 2560 Beverly Rd. Hoffman Estates, II	-	16077 Depot Place Prairie View, IL 60069	
American Wood Ro 2560 Beverly Rd. Hoffman Estates, I	-	16077 Depot Place Prairie View, IL 60069	
American Wood Ro 560 Beverly Rd. Joffman Estates, II	-	16077 Depot Place Prairie View, IL 60069	
nerican Wood Ro 60 Beverly Rd. offman Estates, I	-	16077 Depot Place Prairie View, IL 60069	

Apollo Disposal Service Transfer Station (Active)		
County	Kankakee	
Municipality	Momence	
Location	120 E. Industrial Drive	
Location <b>2</b>	815-472-3332	
Hours of operation	Mon Fri.: 7 a.m 4:30 p.m.; Sat.: 7 a.m 11 a.m.	
Waste accepted	Municipal	
Tipping fee	\$12.75/cu. yd.	

Owner

Operator

# **Facility Facts**

Identification number	0910650003
Opened, year	1997
Facility acreage	<1
racinty acreage	<u> </u>

# Waste Received: 2001, 2002, 2003

	Tons per year	Tons per day (average)
2001	19,900	75
2002	20,640	80
2003	23,220	90

# **Inspections**

Facility inspected by Illinois EPA, Des Plaines Regional Office & Kankakee County

Allied Waste Transportation Inc.\*\*
Allied Waste Transportation Inc.\*\*

Health Department

# **Contacts**

**Owner** Operator

Allied Waste Transportation Inc.\*\*
Steven Smith

120 E. Industrial Dr. Momence, IL 60954 ☎ 815-472-3332 Allied Waste Transportation Inc.\*\*

Scott Evenhouse 120 E. Industrial Dr. Momence, IL 60954 \$\mathbb{T}\$ 815-472-3332

<sup>\*\*</sup>A subsidiary of Allied Waste Industries Inc., 15880 N. Greenway-Hayden Loop, Suite 100, Scottsdale, AZ 85260, 480-627-2700. Regional Office: 13832 S. Kostner, Crestwood, IL 60445, 708-824-3060.

# **ARC Disposal & Recycling (Active)**

County	Cook
Municipality Mt. Prospect	
Location 2101 S. Busse Road	
Location <b>2</b>	847-981-0091
Hours of operation	Mon Fri.: 6 a.m 9 p.m.; Sat.: 6 a.m 6 p.m.
Waste accepted	Municipal, industrial, commercial
Tipping fee	\$47/ton
Owner	ARC Disposal & Recycling**
Operator	ARC Disposal & Recycling**

# **Facility Facts**

Identification number	0318040001
Opened, year	1984
Facility acreage	3.28*
1.01	

\*Site consists of two buildings to accommodate separate waste and recyclables and operation of a LSW transfer area.

# Waste Received: 2001, 2002, 2003

	Tons per year	Tons per day (average)
2001	315,171	1,010
2002	328,416	1,070
2003	331,741	1,084

# **Inspections**

Facility inspected by Illinois EPA, Des Plaines Regional Office

# **Contacts**

#### **Owner**

# Operator

ARC Disposal & Recycling\*\*
Dan Bulthuis, Operations Manager
2101 S. Busse Road
Mt. Prospect, IL 60056
8 847-981-0091

ARC Disposal & Recycling\*\*
Dan Bulthuis, Operations Manager
2101 S. Busse Road
Mt. Prospect, IL 60056
8 847-981-0091

<sup>\*\*</sup>A subsidiary of Republic Services Inc., 110 SE 6th St., Suite 2800, Ft. Lauderdale, FL 33301, 954-769-2400.

Banner -	Western	Transfer	& ]	Recycling	Center	(Active)

County	Will
Municipality Rockdale	
Location 2100 Moen Ave.	
<b>Location </b> 815-725-4200	
Hours of operation	Mon Fri.: 6 a.m 5 p.m.
Waste accepted	Municipal, landscape waste (limited), recyclables*
Tipping fee	N/A
Owner	Waste Management of Illinois Inc.
Operator	Waste Management of Illinois Inc.**
sh.A	

<sup>\*</sup>Accepts inter-company waste only.

# **Facility Facts**

Identification number	1970850012
Opened, year	1993
Facility acreage	4.62

# Waste Received: 2001, 2002, 2003

	Tons per year	Tons per day (average)
2001	0	0
2002	152,954	460
2003	153,238	563

Active, but waste receipts unknown for 2001.

# **Inspections**

Facility inspected by

Illinois EPA, Des Plaines Regional Office & Will County Land Use Department, Waste Services Division

# **Contacts**

# **Owner** Operator

Waste Management of Illinois Inc.

Dean Van der Baan

Pat McDowell

1411 Opus Place, Suite 400

2100 Moen Ave.

 1411 Opus Place, Suite 400
 2100 Moen Ave.

 Downers Grove, IL 60515
 Rockdale, IL 60436

 ☎ 630-724-8400
 ☎ 815-773-1166

<sup>\*\*</sup>A subsidiary of Waste Management Inc. Midwest, 1001 Fannin, Suite 4000, Houston, TX 77002, 713-512-6200.

#### **Best Lawns Transfer Station (Active)** County Cook Municipality Streamwood Location 1435 Yorkshire Drive 630-213-7900 Location **2** Mon. - Fri.: 6:30 a.m. - 5 p.m.; Sat.: 7 a.m. - noon **Hours of operation** Waste accepted Landscape waste only Tipping fee N/A Owner Best Lawns Inc.\*\* Operator Best Lawns Inc.

# **Facility Facts**

Identification number	0313065042
Opened, year	1995
Facility acreage	2.98

#### Waste Received: 2001, 2002, 2003

	Tons per year	Tons per day (average)
2001	0	0
2002	0	0
2003	0	0

Tons per year and average tons per day are unknown.

# **Inspections**

Illinois EPA, Des Plaines Regional Office Facility inspected by

# **Contacts**

#### Owner **Operator**

Best Lawns Inc.\*\* 1435 Yorkshire Drive Streamwood, IL 60137 **2** 630-213-7900

Best Lawns Inc. 1435 Yorkshire Drive Streamwood, IL 60107 **2** 630-213-7900

<sup>\*\*</sup>Trust #8822, West Suburban Bank, 711 S. Westmore Ave., Lombard, IL 60148, 630-916-1195.

County	Cook
Municipality	Chicago Heights
Location	56 E. 25th St.
Location <b>2</b>	630-879-3006
Hours of operation	Mon Fri.: 7 a.m 5 p.m.; Sat.: 7 a.m 12 noon
Waste accepted	Landscape waste only
Tipping fee	N/A
Owner	C & L LLC
Operator	Skyline Disposal Co. Inc.

# **Facility Facts**

Identification number	0310455101
Opened, year	2000
Facility acreage	3

# Waste Received: 2001, 2002, 2003

	Tons per year	Tons per day (average)
2001	0	0
2002	0	0
2003	0	0

Tons per year and average tons per day are unknown.

# **Inspections**

Facility inspected by Illinois EPA, Des Plaines Regional Office

# **Contacts**

# **Owner Operator**

C & L LLC Clem DeLuca 66 E. 24th St.

Chicago Heights, IL 60411

**2** 630-879-3006

Skyline Disposal Co. Inc.

Gary Blue 66 E. 24th St.

Chicago Heights, IL 60411

**2** 708-754-5460

# **Calumet Transfer Station\* (Active)**

County	Cook
Municipality	Chicago
Location	2040 E. 106th St.
Location <b>2</b>	312-284-5201
Hours of operation	24 hours per day
Waste accepted	Municipal
Tipping fee	N/A
Owner	Liberty Waste Services of Illinois LLC**
Operator	Liberty Waste Services of Illinois LLC**

\*Also known as Liberty Waste.

# **Facility Facts**

<b>Identification number</b>	0316005603
Opened, year	1998
Facility acreage	28

# Waste Received: 2001, 2002, 2003

	Tons per year	Tons per day (average)
2001	0	0
2002	0	0
2003	0	0

Tons per year and average tons per day are unknown.

# **Inspections**

Facility inspected by Illinois EPA, Des Plaines Regional Office & Chicago

Department of Environment

# **Contacts**

# **Owner** Operator

Liberty Waste Services of Illinois LLC\*\*

James Lanenga 2400 S. Loomis Street Chicago, IL 60608 ☎ 312-492-0014 Liberty Waste Services of Illinois LLC\*\*

James Lanenga 2400 S. Loomis St. Chicago, IL 60608 ■ 312-492-0014

\*\*A subsidiary of Allied Waste Industries Inc., 15880 N. Greenway-Hayden Loop, Suite 100, Scottsdale, AZ 85260, 480-627-2700. Regional Office: 13832 S. Kostner, Crestwood, IL 60445, 708-824-3060.

# **CID Transfer Station\* (Active)**

County	Cook
Municipality	Chicago
Location	13707 S. Jeffrey Ave.
Location <b>T</b>	773-646-3099
Hours of operation	Mon Sat.: 5 a.m 5 p.m.
Waste accepted	Municipal, recyclables
Tipping fee	N/A
Owner	Waste Management of Illinois Inc.**
Operator	Waste Management of Illinois Inc.**

\*Formerly known as CID Material Recovery & Recycling Facility.

# **Facility Facts**

Identification number	0310395011
Opened, year	1995
Facility acreage	13.6

# Waste Received: 2001, 2002, 2003

	Tons per year	Tons per day (average)
2001	309,385	1,238
2002	237,622	914
2003	22,462	46

# **Inspections**

Illinois EPA, Des Plaines Regional Office & Chicago Facility inspected by

Department of Environment

# **Contacts**

#### **Owner Operator**

Waste Management of Illinois Inc.\*\* Waste Management of Illinois Inc.\*\* Scott Combis Scott Combis 13707 S. Jeffrey 13707 S. Jeffrey Chicago, IL 60633 Chicago, IL 60633 **2** 773-646-3099 **2** 773-646-3099

\*\*A subsidiary of Waste Management of IL & Waste Management Inc. Midwest, 1001 Fannin, Suite 4000, Houston, TX 77002, 713-512-6200. Regional Office: Waste Management of Illinois Inc., 1411 Opus Place, Suite 400, Downers Grove, IL 60515, 630-724-8400.

County	Will
Municipality	Joliet
Location	808 S. Joliet St.
Location <b>2</b>	815-723-3200
Hours of operation	Mon Fri.: 6:30 a.m 4 p.m.; Sat.: 6:30 a.m noon
Waste accepted	C & D debris, landscape waste, recyclables (no garbage)
Tipping fee	N/A
Owner	Citiwaste Inc.**
Operator	Citiwaste Inc.**

# Facility Facts

Identification number	1978093002
Opened, year	1994
Facility acreage	4.91

# Waste Received: 2001, 2002, 2003

	Tons per year	Tons per day (average)
2001	0	0
2002	47,626	0
2003	46,244	178

Active, but waste receipts unknown for 2001.

# Inspections

Facility inspected by Illinois EPA, Des Plaines Regional Office & Will County Land

Use Department, Waste Services Division

# **Contacts**

Operator	
Citiwaste Inc.**	
808 S. Joliet St.	
Joliet, IL 60436	
<b>8</b> 15-723-3200	
	Citiwaste Inc.** 808 S. Joliet St. Joliet, IL 60436

<sup>\*\*</sup>A subsidiary of Allied Waste Industries Inc., 15880 N. Greenway-Hayden Loop, Suite 100, Scottsdale, AZ 85260, 480-627-2700. Regional Office: 13832 S. Kostner, Crestwood, IL 60445, 708-824-3060.

County	Cook
Municipality	Chicago
Location	2464 S. Laflin St.
Location <b>2</b>	312-491-1154
Hours of operation	Mon Fri.: 5 a.m 8 p.m.; Sat.: 5 a.m 2 p.m.
Waste accepted	Municipal, recyclables
Tipping fee	N/A
Owner	American Disposal Transfer Services**
Operator	United Transfer Inc.
A United Transfer	
Facil	ity Facts
Identification number	0316310003
Opened, year	1984
Facility acreage	1.25

	Tons per year	Tons per day (average)
2001	0	0
2002	32,600	163
2003	0	0

Tons per year and average tons per day are unknown for 2001 and 2003.

**Owner** 

# **Inspections**

Facility inspected by Illinois EPA, Des Plaines Regional Office & Chicago

Department of Environment

# **Contacts**

**Operator** 

American Disposal Transfer Services\*\*

James Lanenga
Javier d'Escoto
2400 S. Loomis Street
2464 S. Laflin
Chicago, IL 60608

312-492-0014

Chicago, IL 60608

312-491-1154

<sup>\*\*</sup>A subsidiary of Allied Waste Industries Inc., 15880 N. Greenway-Hayden Loop, Suite 100, Scottsdale, AZ 85260, 480-627-2700. Regional Office: 13832 S. Kostner, Crestwood, IL 60445, 708-824-3060.

#### **Cloverleaf Farms Transfer (Active) County** Cook Municipality Elgin 1320 Spaulding Road Location 847-931-2900 Location **2** Mon. - Fri.: 7 a.m. - 5 p.m. **Hours of operation** Waste accepted Landscape waste only Tipping fee N/A Midwest Compost LLC Owner Midwest Compost LLC Operator **Facility Facts** 0314385091 **Identification number** Opened, year 2001\* Facility acreage 5.1 \*Permitted to operate 4-24-01. Waste Received: 2001, 2002, 2003 Tons per year Tons per day (average) 0 0 2001 0 0 2002 0 0 2003 Tons per year and average tons per day are unknown. **Inspections** Illinois EPA, Des Plaines Regional Office Facility inspected by **Contacts** Owner **Operator** Midwest Compost LLC Midwest Compost LLC Charles J. Murphy Charles J. Murphy 1320 Spaulding Road 1320 Spaulding Road Elgin, IL 60120 Elgin, IL 60120 **2** 847-931-2900 **2** 847-931-2900

# **D & D Loop Transfer-Laflin\*** (Active)

County	Cook
Municipality	Chicago
Location	2251 S. Laflin St.
Location <b>T</b>	312-225-6774
Hours of operation	24 hours per day
Waste accepted	Municipal, C & D debris
Tipping fee	N/A
Owner	Allied Waste North America Inc.**
Operator	Allied Waste Transportation Inc.**

\*AKA Loop Transfer - Laflin

# **Facility Facts**

Identification number	0316310014
Opened, year	1989
Facility acreage	5.6

# Waste Received: 2001, 2002, 2003

	Tons per year	Tons per day (average)
2001	0	0
2002	396,000	1,500
2003	0	0

Tons per year and average tons per day are unknown for 2001 and 2003.

## **Inspections**

Facility inspected by Illinois EPA, Des Plaines Regional Office & Chicago

Department of Environment

# **Contacts**

**Owner** Operator

Allied Waste North America Inc.\*\*
James Lanenga
2400 S. Loomis St.

Chicago, IL 60608 **☎** 312-492-0014 Allied Waste Transportation Inc.\*\*

James Lanenga 2400 S. Loomis St. Chicago, IL 60608 ☎ 312-492-0014

\*\*A subsidiary of Allied Waste Industries Inc., 15880 N. Greenway-Hayden Loop, Suite 100, Scottsdale, AZ 85260, 480-627-2700. Regional Office: 13832 S. Kostner, Crestwood, IL 60445, 708-824-3060.

# **Des Plaines Landscape Waste Trans. Stn. (Active)**

County	Cook
Municipality	Des Plaines
Location	1111 Joseph J. Schwab Rd.
Location <b>T</b>	847-391-5300
Hours of operation	Mon Fri.: 7 a.m 5 p.m.
Waste accepted	Leaves, woodchips, clean construction or demolition debris*
Tipping fee	N/A
Owner	City of Des Plaines, City Hall
Operator	City of Des Plaines, Public Works
13.5 1	

\*Maximum amounts 2,000 cu. yds. concrete & clean asphalt; 6,000 cu. yds. of dirt/sand; 10,000 cu. yds. leaves.

# **Facility Facts**

Identification number	0310630073
Opened, year	1994
Facility acreage	<1

# Waste Received: 2001, 2002, 2003

	Tons per year	Tons per day (average)
2001	3,303	120
2002	3,461	0
2003	0	0

2003 amounts reported differently: 642 yds. of woodchips (Apr.-Dec.); 334 yds. of concrete; 301 yds. of asphalt; 1,505 yds. of dirt/sand 16,236 yds. of leaves (Oct.-Dec.)

# **Inspections**

Facility inspected by Illinois EPA, Des Plaines Regional Office

### **Contacts**

## Owner

City of Des Plaines, City Hall 1420 Miner St. Des Plaines, IL 60016

**2** 847-391-5300

#### **Operator**

City of Des Plaines, Public Works Christine W. Bajor 1111 Joseph Schwab Road Des Plaines, IL 60016 8847-391-5464

# **DK Transfer Station (Active)**

County	Lake
Municipality	Lake Bluff
Location	30088 N. Skokie Hwy.
Location <b>2</b>	847-689-0266
Hours of operation	Mon Fri.: 7:45 a.m 4 p.m.; Sat.: 7:45 a.m 1 p.m.
Waste accepted	Landscape waste only*
Tipping fee	\$16/cu. yd.
Owner	Scott Byron & Co.
Operator	DK Organics LLC**

<sup>\*</sup>Amount accepted not to exceed 1,200 cu yds per day.

# **Facility Facts**

Identification number	0970750009
Opened, year	2002*
Facility acreage	1.51

<sup>\*</sup>Permitted to operate 10-1-02.

# Waste Received: 2001, 2002, 2003

	Tons per year	Tons per day (average)
2001	0	0
2002	0	0
2003	11,189	0

Average tons per day is unknown for 2003. Amounts not known for 2001 and 2003.

# **Inspections**

Facility inspected by

Illinois EPA, Des Plaines Regional Office and Lake County Health Dept.

# **Contacts**

# Owner

Scott Byron & Co. Scott Byron 30088 N. Skokie Hwy. Lake Bluff, IL 60044 \$\mathref{8}\) 847-689-0266

### Operator

DK Organics LLC\*\*
David Gorter
725 N. Skokie Highway, P.O. Box 412
Lake Bluff, IL 60044

☎ 847-234-5499

<sup>\*\*</sup>New operator as of 8-18-03.

# **DuKane Transfer Facility (Active)**

County	DuPage
Municipality	West Chicago
Location	East of Powis Road, South of North Ave.
Location <b>2</b>	630-587-5672
Hours of operation	Mon Fri.: 5 a.m 5 p.m.
Waste accepted	Municipal
Tipping fee	N/A
Owner	Groot Industries Inc.
Operator	Crown Recycling & Waste Services Inc.

# **Facility Facts**

Identification number	0430905819
Opened, year	1999
Facility acreage	6.3
D '44 ' 41 1 44 2 0004 1 1	2.7.02

Permit to increase throughput to 3,000 tons per day approved on 3-7-02.

# Waste Received: 2001, 2002, 2003

	Tons per year	Tons per day (average)
2001	0	0
2002	0	0
2003	518,053	1,733

Tons per year and average tons per day reported by DuPage County, rather than the facility.

# **Inspections**

Illinois EPA, Des Plaines Regional Office & DuPage County Facility inspected by

Dept. of Dvpt. and Environmental Concerns

# **Contacts**

#### Owner **Operator**

Groot Industries Inc. Neil Andersen 2500 Landmeier Road Elk Grove Village, IL 60007

**2** 847-734-6400

Crown Recycling & Waste Services Inc. Neil Andersen

2500 Landmeier Road Elk Grove Village, IL 60007

**2** 847-734-6400

County	DuPage
Municipality	West Chicago
Location	1195 W. Washington St.
Location <b>2</b>	630-876-8900
Hours of operation	Mon Fri.: 7 a.m 4 p.m.
Waste accepted	Landscape waste only
Tipping fee	N/A
Owner	Midwest Compost LLC**
Operator	Midwest Compost LLC**

# **Facility Facts**

Identification number	0430905794
Opened, year	1996
Facility acreage	1

# Waste Received: 2001, 2002, 2003

	Tons per year	Tons per day (average)
2001	0	0
2002	0	0
2003	0	0

Tons per year and average tons per day are unknown.

# **Inspections**

**Facility inspected by**Illinois EPA, Des Plaines Regional Office & DuPage County
Dept. of Dvpt. and Environmental Concerns

# **Contacts**

# Owner

Midwest Compost LLC\*\*
Charles J. Murphy
1195 W. Washington St.
West Chicago, IL 60185
☎ 630-876-8900

\*\*New owner and operator effective Nov. 2001.

### **Operator**

Midwest Compost LLC\*\*
Charles Murphy
1195 W. Washington St.
West Chicago, IL 60185
☎ 630-876-8900

	County	Will
	Municipality	Bolingbrook
	Location	449 Murphy Road
	Location 🖀	630-898-3333
	Hours of operation	Mon Sat.: 7:30 a.m 4:30 p.m.
	Waste accepted	Landscape waste only
	Tipping fee	N/A Joan Tameling
	Owner Operator	E.C. Rizzi & Assoc. Inc.
	Орегаю	E.C. KIZZI & ASSOC. IIIC.
	Facil	ity Facts
	Identification number	1974155082
	Opened, year	1997
	Facility acreage	3.3
	Waste Received	l: 2001, 2002, 2003
	Tons per year	Tons per day (average)
2001	0	0
2002	0	0
2003	0	0
	e tons per day are unknown.	
	Insp	ections
	Facility inspected by	Illinois EPA, Des Plaines Regional Office & Will County Land Use Department, Waste Services Division
	Co	ntacts
Owner		Operator
Joan Tameling 7500 S. Madison St. Willowbrook, IL 60521 630-323-7171		E.C. Rizzi & Assoc. Inc. 31 W. 310 Schoger Drive Naperville, IL 60564  ☎ 630-898-3333

Lake
North Chicago
N/A
N/A
N/A
Special Waste (liquids) & non-special waste
N/A
EMCO Chemical Distributors Inc.
EMCO Chemical Distributors Inc.

\*Certified closed 10-1-02.

# **Facility Facts**

Identification number	0971255088
Opened, year	1998
Facility acreage	N/A

# Waste Received: 2001, 2002, 2003

	Tons per year	Tons per day (average)
2001	12,000	0
2002	7,000	0
2003	0	0

2001 and 2002 data was reported in 2003. Average tons per day is unknown.

# **Inspections**

Facility inspected by Illinois EPA, Des Plaines Regional Office & Lake County

Health Dept.

# **Contacts**

**Owner** Operator

EMCO Chemical Distributors Inc. Jerry Fabian

9114 58th Place, Ste. 900 Kenosha, WI 53144 ☎ 262-658-4000 EMCO Chemical Distributors Inc.

Jerry Fabian

9114 58th Place, Ste. 900 Kenosha, WI 53144 **2** 262-658-4000

# **Glencoe Water Tower Site & Material Storage Facility (Active)**

County	Cook
Municipality	Glencoe
Location	1900 Frontage Rd.
Location <b>2</b>	847-835-4111
Hours of operation	Mon Sat.: 6 a.m - 6 p.m. (seasonal)
Waste accepted	Landscape waste only
Tipping fee	N/A
Owner	Village of Glencoe, Public Works Dept.
Operator	Village of Glencoe, Public Works Dept.

# **Facility Facts**

Identification number	0310995024
Opened, year	2002*
Facility acreage	2.5
177 1 1	

\*Permitted to operate on 9-26-02.

# Waste Received: 2001, 2002, 2003

	Tons per year	Tons per day (average)
2001	0	0
2002	1,606	0
2003	1,909	0

2002 data reported in 2003 as 5,300 cu. yds. 2003 data reported as 6,300 cu. yds. Both were converted to tons by dividing by 3.3 cu. yds./ton. Average tons per day is unknown.

# **Inspections**

Facility inspected by Illinois EPA, Des Plaines Regional Office

### **Contacts**

# Owner

#### Operator

Village of Glencoe, Public Works Dept.
David C. Mau
675 Village Court
Glencoe, IL 60022

☎ 847-835-4111

Village of Glencoe, Public Works Dept.
David C. Mau
675 Village Court
Glencoe, IL 60022-1369

☎ 847-835-4111

# **Gonzales Transfer Station (Under Development)**

County	Cook
Municipality	Chicago
Location	4626 W. 42nd St.
Location <b>2</b>	N/A
Hours of operation	N/A
Waste accepted	N/A
Tipping fee	N/A
Owner	LaSalle National Trust, North America**
Operator	Gonzales Construction Co.

# **Facility Facts**

Identification number	0316585166
Opened, year	UD*
Facility acreage	2.24
*D 1 112 20 00 11 11 11	. 1 1

\*Development permit issued 12-30-99, permit application to operate has not been received.

# Waste Received: 2001, 2002, 2003

	Tons per year	Tons per day (average)
2001	0	0
2002	0	0
2003	0	0

**Facility inspected by** Illinois EPA, Des Plaines Regional Office & Chicago Department of Environment

# **Contacts**

### Owner

LaSalle National Trust, North America\*\*
Nancy A. Stack
135 S. LaSalle St., Suite 1840
Chicago, IL 60603

☎ 312-904-2000

\*\*Trust #'s 10-36658-09 and 26-8457-00.

### **Operator**

Gonzales Construction Co. Alphonse Gonzales 3725 S. Maplewood Chicago, IL 60632 ☎ N/A

# **Great Lakes Disposal Services Transfer Station\* (Inactive)**

County	Cook
Municipality	Blue Island
Location	13546 S. Western Ave.
Location <b>2</b>	708-388-9999
Hours of operation	Mon Sat.: 6 a.m 6 p.m.
Waste accepted	Municipal, recyclables
Tipping fee	N/A
Owner	Great Lakes Disposal Inc.**
Operator	Great Lakes Disposal Inc.**

<sup>\*</sup>Inactive in 2001, 2002 and 2003.

#### **Facility Facts**

Identification number	0310240023
Opened, year	1991
Facility acreage	N/A

Temporarily closed indefinitely.

# Waste Received: 2001, 2002, 2003

	Tons per year	Tons per day (average)
2001	0	0
2002	0	0
2003	0	0

Tons per year and average tons per day are unknown for 2003.

# Inspections

Facility inspected by Illinois EPA, Des Plaines Regional Office

# **Contacts**

# Owner

## **Operator**

Great Lakes Disposal Inc.\*\*
Brian Holcomb
13832 S. Kostner Ave.
Crestwood, IL 60445

₹ 708-824-3060

Great Lakes Disposal Inc.\*\*
Brian Holcomb
13832 S. Kostner Ave.
Crestwood, IL 60445

₹ 708-824-3060

<sup>\*\*</sup>A subsidiary of Allied Waste Industries Inc., 15880 N. Greenway-Hayden Loop, Suite 100, Scottsdale, AZ 85260, 480-627-2700. Regional Office: 13832 S. Kostner, Crestwood, IL 60445, 708-824-3060.

County	Cook
Municipality	Crestwood
Location	4330 W. 137th Place
Location 🖀	708-389-6389
Hours of operation	Mon Fri.: 5 a.m 10 p.m.; Sat.: 5 a.m 3 p.m.
Waste accepted	Municipal, landscape waste, recyclables
Tipping fee	N/A
Owner	Allied Waste Transportation Inc.**
Operator	Groen Waste Services

# Waste Received: 2001, 2002, 2003

Identification number Opened, year

Facility acreage

0310600001

1981

3.04

	Tons per year	Tons per day (average)
2001	368,561	1,445
2002	343,774	1,307
2003	0	0

# **Inspections**

Facility inspected by Illinois EPA, Des Plaines Regional Office

# **Contacts**

## **Owner Operator**

Allied Waste Transportation Inc.\*\*

Brian Holcomb

Zaied Aballah

13832 S. Kostner Ave.

Crestwood, IL 60445

₹ 708-824-3060

Groen Waste Services

Zaied Aballah

13701 S. Kostner Ave.

Crestwood, IL 60445

₹ 708-385-8252

<sup>\*\*</sup>A subsidiary of Allied Waste Industries Inc., 15880 N. Greenway-Hayden Loop, Suite 100, Scottsdale, AZ 85260, 480-627-2700. Regional Office: 13832 S. Kostner, Crestwood, IL 60445, 708-824-3060.

Groot Industries/Chicago Transfer Station (Active)		
County	Cook	
Municipality	Chicago	
Location	6747 N. Elmhurst Road	
Location <b>2</b>	773-242-1977	
Hours of operation	Mon.: 12:00 a.m Sun: 12:00 a.m.	
Waste accepted	Municipal, C & D debris	
Tipping fee	N/A	
Owner	Groot Industries Inc.	

Facility Facts		
Identification number	0316760001	
Opened, year	1983	
Facility acreage	6	

Operator

Groot Industries Inc.

# Waste Received: 2001, 2002, 2003 Tons per year Tons per day (average) 2001 458,888 1,765 2002 484,217 1,862 2003 502,161 1,931

# **Inspections**

**Facility inspected by** Illinois EPA, Des Plaines Regional Office & Chicago Department of Environment

# **Contacts**

Owner Operator

Groot Industries Inc.
Bob Cordell

2500 Landmeier Road

Elk Grove Village, IL 60007

**8** 847-734-6400

Groot Industries Inc.
Bob Cordell
2500 Landmeier Road

Elk Grove Village, IL 60007

**2** 847-734-6400

<b>Groot Industries/McCook</b>	Transfer	Station	(Active)
--------------------------------	----------	---------	----------

Cook
McCook
8475 W. 53rd St.
708-485-0900
Mon Sat.: 24 hours/day (with 1 hour for cleanup)
Municipal, landscape waste, recyclables
N/A
Groot Industries Inc.
Groot Industries Inc.

# Facility Facts

<b>Identification number</b>	0311740016
Opened, year	1988
Facility acreage	4.9

# Waste Received: 2001, 2002, 2003

	Tons per year	Tons per day (average)
2001	0	0
2002	0	0
2003	195,411	752

Data for 2001 and 2002 not voluntarily reported.

# Inspections

Facility inspected by Illinois EPA, Des Plaines Regional Office

# Contacts

# **Owner Operator**

Groot Industries Inc.
Neil Andersen
2500 Landmeier Road
Elk Grove Village, IL 60007

**2** 847-734-6400

Groot Industries Inc.
Neil Andersen
2500 Landmeier Road
Elk Grove Village, IL 60007

**2** 847-734-6400

# **Harvey Transfer Station (Active)**

County	Cook
Municipality	Harvey
Location	298 E. 152nd St.
Location <b>2</b>	708-331-6066
Hours of operation	Mon Fri. 6 a.m 9 p.m.; Sat. 6 a.m - 4 p.m.
Waste accepted	C & D debris & landscape waste
Tipping fee	N/A
Owner	J & L Enterprises
Operator	Contractors Recycling Service

# **Facility Facts**

Identification number	0311110039
Opened, year	2002*
Facility acreage	1/2

\*Permitted to operate 3-26-02.

# Waste Received: 2001, 2002, 2003

	Tons per year	Tons per day (average)
2001	0	0
2002	0	0
2003	12,500	50

Tons per year and average tons per day are unknown for 2002.

# **Inspections**

Illinois EPA, Des Plaines Regional Office Facility inspected by

# **Contacts**

#### **Operator** Owner

J & L Enterprises Louis Meneghin 298 E. 152nd St.; P. O. Box 2308

Harvey, IL 60426

N/A

Contractors Recycling Service

Don Stienstra P.O. Box 1426

South Holland, IL 60473

**2** 708-331-6066

County	Lake
Municipality	Highland Park
Location	1150 Half Day Road
Location <b>2</b>	847-432-0807
Hours of operation	Mon Fri.: 7 a.m 5 p.m.
Waste accepted	Landscape waste only*
Tipping fee	N/A
Owner	City of Highland Park, Public Services Center
Operator	City of Highland Park, Public Services Center
***************************************	

\*Services only Highland Park.

# **Facility Facts**

Identification number	0970500007
Opened, year	2001*
Facility acreage	5

\*Permitted to operate 12-13-01.

# Waste Received: 2001, 2002, 2003

	Tons per year	Tons per day (average)
2001	0	0
2002	0	0
2003	50	1

Data for 2001 and 2002 was not available.

# **Inspections**

Illinois EPA, Des Plaines Regional Office and Lake County Facility inspected by

Health Dept.

# **Contacts**

#### **Owner**

# City of Highland Park, Public Services Center Bob McCraren, Facilities Manager 1150 Half Day Road Highland Park, IL 60035

**2** 847-432-0807

# **Operator**

City of Highland Park, Public Services Center Bob McCraren 1150 Half Day Road Highland Park, IL 60035

**2** 847-432-0807

## **Homewood Scavenger Service Transfer Station (Active)** County Cook East Hazel Crest Municipality Location 17415 S. Ashland Ave. Location **2** 708-798-1004 Mon. - Fri.: 5 a.m. - 4 p.m. Hours of operation Waste accepted Municipal Tipping fee N/A Owner Homewood Scavenger Service Inc. Operator Homewood Scavenger Service Inc. **Facility Facts** 0310750002 **Identification number** Opened, year 1983 Facility acreage Waste Received: 2001, 2002, 2003 Tons per year Tons per day (average) 0 0 2001 0 0 2002 0 0 2003 Tons per year and average tons per day are unknown. **Inspections** Illinois EPA, Des Plaines Regional Office Facility inspected by **Contacts** Owner **Operator** Homewood Scavenger Service Inc. Homewood Scavenger Service Inc. 17415 S. Ashland Ave. 17415 S. Ashland Ave. East Hazel Crest, IL 60429 East Hazel Crest, IL 60429 **2** 708-798-1004 **2** 708-798-1004

# **Hooker Street Transfer Station\* (Active)**

County	Cook
Municipality	Chicago
Location	1500 N. Hooker St.
Location <b>T</b>	312-994-6031
Hours of operation	Mon Sun.: 24 hours daily
Waste accepted	Municipal
Tipping fee	N/A
Owner	Waste Management of Illinois Inc.
Operator	Waste Management of Illinois Inc.**
177 11 177 15	0.00

\*Formerly known as Waste Management-Metro/Chicago Transfer Station

#### **Facility Facts**

Identification number	0316000052
Opened, year	1981
Facility acreage	7.95

# Waste Received: 2001, 2002, 2003

	Tons per year	Tons per day (average)
2001	576,000	1,800
2002	0	0
2003	0	0

Tons per year and average tons per day are unknown for 2002 and 2003.

#### Inspections

Facility inspected by Illinois EPA, Des Plaines Regional Office & Chicago

Department of Environment

#### **Contacts**

# **Owner** Operator

Waste Management of Illinois Inc.

Dean Van der Baan

Henry Parker

1411 Opus Place, Suite 400

Waste Management of Illinois Inc.\*\*

Henry Parker

1500 N. Hooker St.

Downers Grove, IL 60515 Chicago, IL 60622 312-915-4780

<sup>\*\*</sup>A subsidiary of Waste Management of IL & Waste Management Inc. Midwest, 1001 Fannin, Suite 4000, Houston, TX 77002, 713-512-6200. Regional Office: Waste Management of Illinois Inc., 1411 Opus Place, Suite 400, Downers Grove, IL 60515, 630-724-8400.

# **JKS Ventures Inc. (Active)**

County	Cook
Municipality	Melrose Park
Location	3800 W. Lake Avenue - A
Location <b>2</b>	708-338-3408
Hours of operation	Mon Sat.: 6 a.m. to 6 p.m.
Waste accepted	Landscape waste only*
Tipping fee	N/A
Owner	LaSalle National Trust, North America**
Operator	JKS Ventures Inc.***
-	

<sup>\*</sup>Landscape waste may be stored for a maximum of three days or 300 tons, whichever occurs first, before transfer.

#### **Facility Facts**

Identification number	0311860039
Opened, year	1994
Facility acreage	<1

# Waste Received: 2001, 2002, 2003

	Tons per year	Tons per day (average)
2001	0	0
2002	0	0
2003	0	0

Site was not asked to volutarily report data for 2001, 2002 or 2003.

# Inspections

Facility inspected by Illinois EPA, Des Plaines Regional Office

#### **Contacts**

#### Owner

LaSalle National Trust, North America\*\*
Nancy A. Stack
135 S. LaSalle St., Suite 1840
Chicago, IL 60603

☎ 312-904-2000

\*\*Trust #117478.

JKS Ventures Inc.\*\*\*
Josephine DiFronzo
8601 W. Bryn Mawr, Suite 116
Chicago, IL 60631

773-714-9330

Operator

<sup>\*\*\*</sup>New operator address, phone, and contact person as of 5-27-03.

Tacility inspected by Illinois EPA, Des Plaines Regional Office  Contacts  Owner  Operator  Frank F. Kucera Co.  800 S. Laramie Ave. Cicero, IL 60850  Cicero, IL 60850		County	Cook
Location			Cicero
Hours of operation   Mon Sat.: 5 a.m 6 p.m.		Location	1800 S. Laramie Ave.
Waste accepted   Municipal, recyclables, C & D debris		Location <b>2</b>	708-652-0025
Tipping fee   \$50/ton   Owner   Frank F. Kucera Co.			
None   Frank F. Kucera Co.			
Tacility Facts   Identification number   0310510004			
Hentification number   0310510004			
Identification number   0310510004   Opened, year   1984     Facility acreage   2.35     Waste Received: 2001, 2002, 2003     Tons per vear   Tons per day (average)     2001		Operator	Frank F. Kucera Co.
Opened, year   1984     Facility acreage   2.35			ity Facts
Opened, year   1984     Facility acreage   2.35		Identification number	0310510004
Facility acreage   2.35			
Tons per vear  Tons per day (average)  2001 0 0 2002 0 0 2003 0 Tons per year and average tons per day are unknown.  Inspections  Facility inspected by Illinois EPA, Des Plaines Regional Office  Contacts  Trank F. Kucera Co. 800 S. Laramie Ave. Cicero, IL 60850 Cicero, IL 60850  Tons per day (average)  Operator  Tons per day (average)  Operator  Tons per day (average)  Operator  Tank F. Kucera Co. 1800 S. Laramie Ave. Cicero, IL 60850			
Tons per vear  Tons per day (average)  2001 0 0 2002 0 0 2003 0 Tons per year and average tons per day are unknown.  Inspections  Facility inspected by Illinois EPA, Des Plaines Regional Office  Contacts  Trank F. Kucera Co. 800 S. Laramie Ave. Cicero, IL 60850 Cicero, IL 60850  Tons per day (average)  Operator  Tons per day (average)  Operator  Tons per day (average)  Operator  Tank F. Kucera Co. 1800 S. Laramie Ave. Cicero, IL 60850			
2001 0 0 2002 0 0 2003 0 0 Cons per year and average tons per day are unknown.    Inspections	т		
2002 0 0  2003 0 0  Tons per year and average tons per day are unknown.    Inspections	1	ons per year	Tons per day (average)
2003 0 0  Cons per year and average tons per day are unknown.  Inspections  Facility inspected by Illinois EPA, Des Plaines Regional Office  Contacts  Owner Operator  Frank F. Kucera Co. 800 S. Laramie Ave. Cicero, IL 60850  Cicero, IL 60850			
Tons per year and average tons per day are unknown.  Inspections  Facility inspected by Illinois EPA, Des Plaines Regional Office  Contacts  Owner  Operator  Frank F. Kucera Co.  1800 S. Laramie Ave. Cicero, IL 60850  Cicero, IL 60850	2002	0	0
Facility inspected by Illinois EPA, Des Plaines Regional Office  Contacts  Owner  Frank F. Kucera Co.  1800 S. Laramie Ave. Cicero, IL 60850  Cicero, IL 60850  Inspections  Illinois EPA, Des Plaines Regional Office  Contacts  Operator  Frank F. Kucera Co.  1800 S. Laramie Ave. Cicero, IL 60850	2003	0	0
Contacts  Owner Operator  Frank F. Kucera Co. 800 S. Laramie Ave. Cicero, IL 60850 Cicero, IL 60850 Cicero, IL 60850		Insp	ections
Owner Operator  Frank F. Kucera Co.  800 S. Laramie Ave.  Sicero, IL 60850 Cicero, IL 60850  Operator  Frank F. Kucera Co.  1800 S. Laramie Ave.  Cicero, IL 60850		Facility inspected by	Illinois EPA, Des Plaines Regional Office
Frank F. Kucera Co.  800 S. Laramie Ave.  Cicero, IL 60850  Frank F. Kucera Co. 1800 S. Laramie Ave. Cicero, IL 60850		Со	
800 S. Laramie Ave.       1800 S. Laramie Ave.         Cicero, IL 60850       Cicero, IL 60850	Owner		Operator
Cicero, IL 60850 Cicero, IL 60850	Frank F. Kucera Co.		Frank F. Kucera Co.
	800 S. Laramie Ave.		1800 S. Laramie Ave.
₹ 708-652-0025 ₹ 708-652-0025	Cicero, IL 60850		Cicero, IL 60850
	<b>№</b> 708-652-0025		<b>2</b> 708-652-0025
	<b>*</b> /08-652-0025		<b>☎</b> 708-652-0025

# **Lake Forest Transfer Facility (Active)**

County	Lake
Municipality	Lake Forest
Location	1381 W. Kennedy Road-B
Location <b>T</b>	847-234-5499
Hours of operation	Daily: 7 a.m 7 p.m.
Waste accepted	Landscape waste for Lake Forest only*
Tipping fee	Free to residents
Owner	City of Lake Forest
Operator	DK Organics LLC**

<sup>\*</sup>Active mainly on weekends. Under contract with city, for city residents only.

#### **Facility Facts**

0970805082
1998
<1

# Waste Received: 2001, 2002, 2003

	Tons per year	Tons per day (average)
2001	0	0
2002	0	0
2003	0	0

Tons per year and average tons per day are unknown.

# **Inspections**

**Facility inspected by** Illinois EPA, Des Plaines Regional Office & Lake County Health Department

# **Contacts**

# Owner

City of Lake Forest 220 E. Deer Path Lake Forest, IL 60045

**2** 847-615-4218

## Operator

DK Organics LLC\*\*
David Gorter

725 N. Skokie Highway, P.O. Box 412

Lake Bluff, IL 60044 **☎** 847-234-5499

<sup>\*\*</sup>New operator as of 8-18-03.

County	Will
Municipality	Romeoville
Location	1371 N. Joliet Road*
Location <b>T</b>	708-720-5100
Hours of operation	Mon Fri.: 5 a.m 5 p.m.; Sat.: 5 a.m 3:30 p.m.
Waste accepted	Landscape waste only
Tipping fee	N/A
Owner	LaSalle Bank National Association
Operator	Land and Lakes Yard Waste Reclamation Inc.

\*See pg. 85 for site at same location. Maximum volume shall not exceed 3,000 cu. yds. per day.

#### **Facility Facts**

Identification numbe	r 1978030003
Opened, yea	r 2003*
Facility acreag	e <1
1.000.00	

\*Opened 5-22-03.

# Waste Received: 2001, 2002, 2003

	Tons per year	Tons per day (average)
2001	0	0
2002	0	0
2003	0	0

Tons per year and average tons per day are unknown.

# **Inspections**

Facility inspected by Illinois EPA, Des Plaines Regional Office & Will County Land

Use Department, Waste Services Division

# Contacts

## Owner

LaSalle Bank National Association Dorothy Denning 2355 S. Arlington Heights Road Arlington Heights, IL 60005

Arlingto

#### **Operator**

Land and Lakes Yard Waste Reclamation Inc. James J. Cowhey, Jr. 123 N. Northwest Hwy., P.O. Box 778 Park Ridge, IL 60068 ☎ 847-825-5000

# **Land Restoration Products Transfer Station\* (Active, Now Closed)**

County	Lake
Municipality	Lake Bluff
Location	30120 N. Skokie Highway
Location <b>2</b>	847-234-5499
Hours of operation	N/A
Waste accepted	Landscape waste only
Tipping fee	N/A
Owner	MBL Development
Operator	DK Recycling Systems Inc.**

\*Closed 1-15-03. Certificate of Closure has not been issued.

# **Facility Facts**

Identification number	0970750013
Opened, year	1995
Facility acreage	1.55

# Waste Received: 2001, 2002, 2003

	Tons per year	Tons per day (average)
2001	860	57
2002	195	0
2003	0	0

# **Inspections**

Facility inspected by

Illinois EPA, Des Plaines Regional Office & Lake County Health Department

# **Contacts**

#### Owner

MBL Development Robert Lenzini 1950 Beverly Highland Park, IL 60035

9 947 624 0561

**2** 847-634-9561

# Operator

DK Recycling Systems Inc.\*\*
Thomas Scheidt

P.O. Box 412

Lake Bluff, IL 60044 **☎** 847-234-5499

\*\*Company no longer exists.

Liberty Waste/McCook Transfer Station (Active)		
County	Cook	
Municipality	McCook	
Location	5100 S. Lawndale Ave.	
Location <b>2</b>	N/A	
Hours of operation	Mon Fri.: 6 a.m 6 p.m.; Sat.: 6 a.m noon	
Waste accepted	Municipal, landscape, used tires, recyclables, C & D debris	
Tipping fee	N/A	
Owner	Liberty Waste Services of Illinois LLC**	
Operator	Liberty Waste Services of McCook LLC**	

Facili	ty Facts
Identification number	0311745027
Opened, year	1997
Facility acreage	11.7

# Waste Received: 2001, 2002, 2003

	Tons per year	Tons per day (average)
2001	0	0
2002	0	0
2003	0	0

Tons per year and average tons per day are unknown.

# **Inspections**

Facility inspected by Illinois EPA, Des Plaines Regional Office

# **Contacts**

#### **Owner** Operator

Liberty Waste Services of Illinois LLC\*\*
James Lanenga

2400 S. Loomis Street Chicago, IL 60608 

■ 312-492-0014

Liberty Waste Services of McCook LLC\*\*

James Lanenga 2400 S. Loomis St. Chicago, IL 60608 ☎ 312-492-0014

\*\*A subsidiary of Allied Waste Industries Inc., 15880 N. Greenway-Hayden Loop, Suite 100, Scottsdale, AZ 85260, 480-627-2700. Regional Office: 13832 S. Kostner, Crestwood, IL 60445, 708-824-3060.

#### **Loop Transfer - 64th Street (Active)** County Cook Municipality Chicago Location 16 W. 64th St. 773-994-6031 Location **2** Mon. - Sun.: 24 hours per day Hours of operation Waste accepted Municipal\* Tipping fee N/A Owner Allied Waste North America Inc.\*\* Operator Loop Transfer Inc. \*Not to exceed 1,200 cu. yds./day or 100 garbage trucks. **Facility Facts Identification number** 0316680003 Opened, year 1986 Facility acreage 5.9 Waste Received: 2001, 2002, 2003

	Tons per year	Tons per day (average)
2001	0	0
2002	264,000	1,000

**2002** 264,000 1,000 **2003** 0

Tons per year and average tons per day are unknown for 2001 and 2003.

**Owner** 

#### Inspections

Facility inspected by Illinois EPA, Des Plaines Regional Office & Chicago

**Operator** 

Department of Environment

#### **Contacts**

Allied Waste North America Inc.\*\*

James Lanenga
2400 S. Loomis St.

Chicago, IL 60608

Loop Transfer Inc.

James Lanenga
2400 S. Loomis St.

Chicago, IL 60608

**☎** 312-492-0014 **☎** 312-492-0014

<sup>\*\*</sup>A subsidiary of Allied Waste Industries Inc., 15880 N. Greenway-Hayden Loop, Suite 100, Scottsdale, AZ 85260, 480-627-2700. Regional Office: 13832 S. Kostner, Crestwood, IL 60445, 708-824-3060.

# **Medill Material Recovery & Recycling Facility (Active)**

County	Cook
Municipality	Chicago
Location	1633 W. Medill Ave.
Location <b>2</b>	773-843-3341
Hours of operation	Mon Sat. 24 hours
Waste accepted	Municipal, recyclables*
Tipping fee	N/A
Owner	Chicago Department of Streets & Sanitation
Operator	Allied Waste Transportation Inc.**
151 5 11 11 6 11 1 11 1	1 11 1 21 02 17

\*Blue Bag recycling participant. Overnight storage is allowed experimentally on 1-31-03. New operator as of 5-22-03.

# **Facility Facts**

<b>Identification number</b>	0316075074
Opened, year	1995
Facility acreage	5.4

#### Waste Received: 2001, 2002, 2003

	Tons per year	Tons per day (average)
2001	245,335	982
2002	232,130	893
2003	0	0

Tons per year and average tons per day are unknown for 2003.

# **Inspections**

Facility inspected by Illinois EPA, Des Plaines Regional Office & Chicago

Department of Environment

#### **Contacts**

# **Owner Operator**

Chicago Department of Streets & Sanitation Al Sanchez

121 N. LaSalle St., Room 704 Chicago, IL 60602

**2** 312-744-4611

Allied Waste Transportation Inc.\*\*

James Lanenga 2400 S. Loomis St. Chicago, IL 60608 312-492-0014

\*\*A subsidiary of Allied Waste Industries Inc., 15880 N. Greenway-Hayden Loop, Suite 100, Scottsdale, AZ 85260, 480-627-2700. Regional Office: 13832 S. Kostner, Crestwood, IL 60445, 708-824-3060.

# Midtown Transfer\* (Active)

Municipality	
winicipanty	Chicago
Location	1220 W. Carroll Ave.
Location 🖀	312-492-0014
Hours of operation	Mon Fri.: 5 a.m 7 p.m.
Waste accepted	Municipal
Tipping fee	N/A
Owner	BFI Waste Systems of North America Inc.**
Operator	BFI Waste Systems of North America Inc.**

\*Formerly known as BFI-Midtown Transfer.

# **Facility Facts**

Identification number	0316280008
Opened, year	1982
Facility acreage	1.09
•	

# Waste Received: 2001, 2002, 2003

	Tons per year	Tons per day (average)
2001	0	0
2002	237,600	900
2003	0	0

Tons per year and average tons per day are unknown for 2001 and 2003.

## **Inspections**

Facility inspected by Illinois EPA, Des Plaines Regional Office & Chicago

Department of Environment

# **Contacts**

# **Owner Operator**

BFI Waste Systems of North America Inc.\*\*
James Lanenga

1220 W. Carroll Ave. Chicago, IL 60607

**3**12-492-0014

BFI Waste Systems of North America Inc.\*\*

James Lanenga 1220 W. Carroll Ave. Chicago, IL 60607 ☎ 312-492-0014

\*\*A subsidiary of Allied Waste Industries Inc., 15880 N. Greenway-Hayden Loop, Suite 100, Scottsdale, AZ 85260, 480-627-2700. Regional Office: 13832 S. Kostner, Crestwood, IL 60445, 708-824-3060.

# **Montgomery Landscape Waste Collection Site (Active)**

County	Kane
Municipality	Montgomery
Location	891 Knell Road
Location <b>T</b>	630-896-9241
Hours of operation	Mon Fri.: 7 a.m 3 p.m.
Waste accepted	Leaves*
Tipping fee	N/A
Owner	Village of Montgomery, Public Works Dept.
Operator	Village of Montgomery, Public Works Dept.

<sup>\*</sup>Leaves are collected in the Fall from the Village only.

# **Facility Facts**

# Waste Received: 2001, 2002, 2003

	Tons per year	Tons per day (average)
2001	0	0
2002	0	0
2003	0	0

Tons per year and average tons per day are unknown.

# Inspections

Facility inspected by Illinois EPA, Des Plaines Regional Office

# **Contacts**

#### **Owner** Operator

Village of Montgomery, Public Works Dept. Mike Pubentz

1300 S. Broadway Montgomery, IL 60538

**2** 630-896-1354

Village of Montgomery, Public Works Dept.

Mike Pubentz 1300 S. Broadway Montgomery, IL 60538

**2** 630-896-1354

Cook
Park Ridge
1440 W. Higgins Road
847-692-2118
Mon Fri.: 8 a.m 7 p.m.
Landscape waste only
N/A
Mr. K's Garden & Material Center
Mr. K's Garden & Material Center

# **Facility Facts**

Identification number	0312460019
Opened, year	1996
Facility acreage	2.19

# Waste Received: 2001, 2002, 2003

	Tons per year	Tons per day (average)
2001	0	0
2002	0	0
2003	0	0

Tons per year and average tons per day are unknown.

# **Inspections**

Facility inspected by Illinois EPA, Des Plaines Regional Office

# **Contacts**

#### Owner

Mr. K's Garden & Material Center Mark Kowalski 1440 W. Higgins Road Park Ridge, IL 60068

**2** 847-692-2118

# **Operator**

Mr. K's Garden & Material Center Mark Kowalski 1440 W. Higgins Road Park Ridge, IL 60068

**2** 847-692-2118

# **Northwest Material Recovery & Recycling Facility (Active)**

County	Cook
Municipality	Chicago
Location	750 N. Kilbourn Ave.
Location <b>T</b>	773-473-6801
Hours of operation	Continuous from 5 a.m. Mon 5 p.m. Sat.
Waste accepted	Municipal, landscape waste, recyclables*
Tipping fee	N/A
Owner	Chicago Department of Streets & Sanitation
Operator	Allied Waste Transportation Inc.**
*DI D II III C III C	' 1 N

\*Blue Bag recycling participant. Overnight storage of waste is permitted. New operator on 2-15-03.

#### **Facility Facts**

Identification number	0316265018
Opened, year	1995
Facility acreage	10

# Waste Received: 2001, 2002, 2003

	Tons per year	Tons per day (average)
2001	394,758	1,580
2002	373,136	1,435
2003	0	0

Tons per year and average tons per day are unknown for 2003.

# **Inspections**

Facility inspected by Illinois EPA, Des Plaines Regional Office & Chicago

Department of Environment

#### **Contacts**

# **Owner Operator**

Chicago Department of Streets & Sanitation Al Sanchez 121 N. LaSalle St., Room 704

Chicago, IL 60602 **312-744-4611** 

Allied Waste Transportation Inc.\*\*

James Lanenga 2400 S. Loomis St. Chicago, IL 60608 ☎ 312-492-0014

\*\*A subsidiary of Allied Waste Industries Inc., 15880 N. Greenway-Hayden Loop, Suite 100, Scottsdale, AZ 85260, 480-627-2700. Regional Office: 13832 S. Kostner, Crestwood, IL 60445, 708-824-3060.

# **Onyx Waste Services/Evanston Transfer (Active)**

County	Cook
Municipality	Evanston
Location	1711 Church St.
Location <b>2</b>	847-328-5100
Hours of operation	Mon Sat.: 6 a.m 6 p.m.
Waste accepted	Municipal*
Tipping fee	\$67/ton
Owner	Onyx Waste Services Inc.**
Operator	Onyx Waste Services Inc.**

\*Only accepts waste hauled by their own company.

#### **Facility Facts**

Identification number	0310810003
Opened, year	1984
Facility acreage	1.69

# Waste Received: 2001, 2002, 2003

	Tons per year	Tons per day (average)
2001	0	0
2002	0	0
2003	5,000	750

Tons per year and average tons per day are unknown for 2001 and 2002.

#### **Inspections**

Illinois EPA, Des Plaines Regional Office Facility inspected by

# **Contacts**

# Owner

Onyx Waste Services Inc.\*\* Jeff Hayes

2800 Shermer Road Northbrook, IL 60062

**2** 847-272-4145

#### **Operator**

Onyx Waste Services Inc.\*\*

Jeff Hayes 1712 Church St. Evanston, IL 60201 **2** 847-328-5100

\*\*An affiliate of Onyx Waste Services, 125 S. 84th St., Suite 200, Milwaukee, WI 53214, 414-479-7800 and a subsidiary of Onyx North America, 1605 Main St., Ste. 904, Sarasota, FL 34236, 941-953-9111 and Veolia Environnement, France.

# Onyx Waste Services/Melrose Park Transfer (Active)

Cook
Melrose Park
4700 W. Lake St.
708-345-7735
24 hours per day
Municipal
N/A
Onyx Waste Services Inc.**
Onyx Waste Services Inc.**

### **Facility Facts**

Identification number	0311865053
Opened, year	1998
Facility acreage	4

# Waste Received: 2001, 2002, 2003

	Tons per year	Tons per day (average)
2001	0	0
2002	500,900	1,926
2003	505,000	1,942

Tons per year and average tons per day are unknown for 2001. Data for 2002 reported in 2003.

#### Inspections

Facility inspected by Illinois EPA, Des Plaines Regional Office

# **Contacts**

#### **Owner** Operator

Onyx Waste Services Inc.\*\* Mike Fenwick

4700 W. Lake St. Melrose Park, IL 60160

**2** 708-345-7735

Onyx Waste Services Inc.\*\*

Mike Fenwick 4700 W. Lake St.

Melrose Park, IL 60160

**2** 708-345-7735

<sup>\*\*</sup>An affiliate of Onyx Waste Services, 125 S. 84th St., Suite 200, Milwaukee, WI 53214, 414-479-7800 and a subsidiary of Onyx North America, 1605 Main St., Ste. 904, Sarasota, FL 34236, 941-953-9111 and Veolia Environnement, France.

# **Onyx Waste Services/Northbrook Transfer (Active)**

Cook
Northbrook
2750 Shermer Road
847-272-4145
Mon Fri.: 6 a.m 3:30 p.m.
Municipal
\$55/ton
Onyx Waste Services Inc.**
Onyx Waste Services Inc.**

# **Facility Facts**

Identification number	0312073004
Opened, year	1983
Facility acreage	1

# Waste Received: 2001, 2002, 2003

	Tons per year	Tons per day (average)
2001	117,000	450
2002	117,000	450
2003	130,000	500

# **Inspections**

Facility inspected by Illinois EPA, Des Plaines Regional Office

# Contacts

#### **Owner** Operator

Onyx Waste Services Inc.\*\* Jeff Hayes 2800 Shermer Road

Northbrook, IL 60062

**2** 847-272-4145

Onyx Waste Services Inc.\*\*

Jeff Hayes

2750 Shermer Road Northbrook, IL 60062

**2** 847-272-4145

\*\*An affiliate of Onyx Waste Services, 125 S. 84th St., Suite 200, Milwaukee, WI 53214, 414-479-7800 and a subsidiary of Onyx North America, 1605 Main St., Ste. 904, Sarasota, FL 34236, 941-953-9111 and Veolia Environnement, France.

County	Cook
Municipality	Chicago
Location	1750-1850 W. Carroll Ave.
Location 🖀	312-226-0092
Hours of operation	Mon Sun.: 24 hours
Waste accepted	Municipal, recyclables
Tipping fee	N/A
Owner	Allied Waste North America Inc.**
Operator	Allied Waste Transportation Inc.**
Construction of a new transfer building was approved on 8-7-0	1 & operation approved on 11-13-02.
Facil	ity Facts

Identification number	0316280012
Opened, year	1985
Facility acreage	1.7

# Waste Received: 2001, 2002, 2003

	Tons per year	Tons per day (average)
2001	0	0
2002	290,400	1,100
2003	0	0

Tons per year and average tons per day are unknown for 2001 and 2003.

#### **Inspections**

Illinois EPA, Des Plaines Regional Office & Chicago Facility inspected by

Department of Environment

# **Contacts**

#### Owner **Operator**

Allied Waste North America Inc.\*\* James Lanenga 2400 S. Loomis St.

Chicago, IL 60608 **2** 312-492-0014

Allied Waste Transportation Inc.\*\*

James Lanenga 2400 S. Loomis St. Chicago, IL 60608 **2** 312-492-0014

<sup>\*</sup>Transfer of ownership/operation/site name on 8-7-01.

<sup>\*\*</sup>A subsidiary of Allied Waste Industries Inc., 15880 N. Greenway-Hayden Loop, Suite 100, Scottsdale, AZ 85260, 480-627-2700. Regional Office: 13832 S. Kostner, Crestwood, IL 60445, 708-824-3060.

	Cour	nty Cook
	Municipal	· ·
	Locat	
	Location	<b>2</b> 773-638-7676
	Hours of operat	
	Waste accep	
	Tipping	
	Own	<u>.</u>
	Opera	tor Ravenswood Disposal Service Inc.
	I	Facility Facts
	Identification num	<b>ber</b> 0316270011
	Opened, y	ear 1994
	Facility acre	<b>age</b> 1.6
	Waste Reco	eived: 2001, 2002, 2003
_	Tons per year	Tons per day (average)
2001	34,500	1,200
2002	34,500	1,200
2003	355,430	0
	day information for 2003 was presented	as 1,400 yards rather than tons.
		Inspections
	Facility inspected	Illinois EPA, Des Plaines Regional Office & Chicago Department of Environment
		Contacts
Owner		Operator
Ravenswood Disp	oosal Service Inc.	Ravenswood Disposal Service Inc.
Branko Vardijan		Branko Vardijan
221 N. Washtenay	N .	200 N. Talman Ave.
221 11. Washicha		Chicago, IL 60612
Chicago, IL 606	12	<b>☎</b> 773-638-7676

# **River Bend Prairie Recycling & Transfer Facility\* (Active)**

Municipality Chicago  Location 1258 E. 138th St.  Location 773-995-7631  Hours of operation Mon Sun : 24 hours daily if necessary	County	Cook
<b>Location </b> 773-995-7631	Municipality	Chicago
	Location	1258 E. 138th St.
Hours of operation Mon - Sun : 24 hours daily if necessary	Location <b>2</b>	773-995-7631
riours of operation with the sum of the sum	Hours of operation	Mon Sun.: 24 hours daily if necessary
Waste accepted MSW, non-special bulk waste, landscape waste, recyclables	Waste accepted	MSW, non-special bulk waste, landscape waste, recyclables
Tipping fee N/A	Tipping fee	N/A
Owner Marina Developments Inc.**	Owner	Marina Developments Inc.**
Operator Land & Lakes Co.	Operator	Land & Lakes Co.

\*Also known as Land & Lakes Transfer Station. Maximum volume shall not exceed 1,000 tons per day.

#### **Facility Facts**

<b>Identification number</b>	0316550016
Opened, year	1999
Facility acreage	6.76

# Waste Received: 2001, 2002, 2003

	Tons per year	Tons per day (average)
2001	0	0
2002	0	0
2003	0	0

Tons per year and average tons per day are unknown.

# **Inspections**

Facility inspected by Illinois EPA, Des Plaines Regional Office & Chicago

Department of Environment

# **Contacts**

#### **Owner**

Marina Developments Inc.\*\*

James J. Cowhey, Jr.

123 N. Northwest Highway; P.O. Box 778

Park Ridge, IL 60068

**2** 847-825-5000

\*\*A subsidiary of Land and Lakes Company.

# **Operator**

Land & Lakes Co.
James J. Cowhey, Jr.
123 N. Northwest Hwy., P.O. Box 778
Park Ridge, IL 60068

■ 847-825-5000

Municipality   Riverdale     Location   13903 S. Ashland Ave.     Riverdale Recycling Inc.     Tipping fee   N/A     Owner   Operator     Tri-State Disposal Inc.     Tons per vear   1997     Facility acreage   11.5     Tons per vear   2001, 2002, 2003     Tons per vear   Tons per day (average)     2001		County	Cook
Location			Riverdale
Hours of operation   Sun Sat.: 24 hours daily   Municipal, recyclables   Tipping fee   N/A			
Waste accepted   Municipal, recyclables   N/A			
Tipping fee			
Owner Operator			
Tri-State Disposal Inc.			
Facility Facts   Identification number   0312580014     Opened, year   1997     Facility acreage   11.5			
Identification number   0312580014     Opened, year   1997     Facility acreage   11.5		Operator	111-State Disposai Inc.
Opened, year   1997		Facil	ity Facts
Facility acreage		<b>Identification number</b>	0312580014
Waste Received: 2001, 2002, 2003  Tons per year Tons per day (average)  2001 0 0 2002 171,600 550 2003 0 0 Tons per year and average tons per day are unknown for 2001 and 2003.  Inspections  Facility inspected by Illinois EPA, Des Plaines Regional Office  Contacts  Owner Operator  Riverdale Recycling Inc.  Kristi Vorderer Sheryl Germany 13901 S. Ashland Ave. Riverdale, IL 60827 Riverdale, IL 60827			
Tons per year  Tons per day (average)  2001 0 2002 171,600 550 2003 0 Tons per year and average tons per day are unknown for 2001 and 2003.  Inspections  Facility inspected by Illinois EPA, Des Plaines Regional Office  Contacts  Owner  Riverdale Recycling Inc.  Kristi Vorderer 13901 S. Ashland Ave. Riverdale, IL 60827  Riverdale, IL 60827		Facility acreage	11.5
2001 0 2002 171,600 550 2003 0 Tons per year and average tons per day are unknown for 2001 and 2003.  Inspections  Facility inspected by Illinois EPA, Des Plaines Regional Office  Contacts  Owner  Riverdale Recycling Inc.  Kristi Vorderer 13901 S. Ashland Ave. Riverdale, IL 60827  Riverdale, IL 60827		Waste Received	1: 2001, 2002, 2003
2002 171,600 550  2003 0 0  Tons per year and average tons per day are unknown for 2001 and 2003.  Inspections  Facility inspected by Illinois EPA, Des Plaines Regional Office  Contacts  Owner Operator  Riverdale Recycling Inc.  Kristi Vorderer Sheryl Germany 13901 S. Ashland Ave. Riverdale, IL 60827  Riverdale, IL 60827		Tons per year	Tons per day (average)
2002 171,600 550 2003 0 0  Tons per year and average tons per day are unknown for 2001 and 2003.  Inspections  Facility inspected by Illinois EPA, Des Plaines Regional Office  Contacts  Owner Operator  Riverdale Recycling Inc.  Kristi Vorderer Sheryl Germany 13901 S. Ashland Ave. Riverdale, IL 60827  Riverdale, IL 60827	2001	0	0
2003 0  Tons per year and average tons per day are unknown for 2001 and 2003.  Inspections  Facility inspected by Illinois EPA, Des Plaines Regional Office  Contacts  Owner Operator  Riverdale Recycling Inc.  Kristi Vorderer Sheryl Germany 13901 S. Ashland Ave. Riverdale, IL 60827  Riverdale, IL 60827		171.600	550
Tons per year and average tons per day are unknown for 2001 and 2003.  Inspections  Facility inspected by Illinois EPA, Des Plaines Regional Office  Contacts  Owner Operator  Riverdale Recycling Inc.  Kristi Vorderer Sheryl Germany 13901 S. Ashland Ave. Riverdale, IL 60827  Riverdale, IL 60827			
Inspections  Facility inspected by Illinois EPA, Des Plaines Regional Office  Contacts Owner Operator Riverdale Recycling Inc. Kristi Vorderer Sheryl Germany 13901 S. Ashland Ave. Riverdale, IL 60827 Riverdale, IL 60827		*	
Contacts Owner Operator Riverdale Recycling Inc. Kristi Vorderer Sheryl Germany 13901 S. Ashland Ave. Riverdale, IL 60827 Riverdale, IL 60827	tons per year and averag		
Contacts Owner Operator Riverdale Recycling Inc. Kristi Vorderer Sheryl Germany 13901 S. Ashland Ave. Riverdale, IL 60827 Riverdale, IL 60827		-	
Owner Operator  Riverdale Recycling Inc. Tri-State Disposal Inc.  Kristi Vorderer Sheryl Germany 13901 S. Ashland Ave. 13903 S. Ashland Ave.  Riverdale, IL 60827 Riverdale, IL 60827		Facility inspected by	Illinois EPA, Des Plaines Regional Office
Riverdale Recycling Inc.  Kristi Vorderer  Sheryl Germany 13901 S. Ashland Ave. Riverdale, IL 60827  Riverdale, IL 60827		Co	ntacts
Kristi Vorderer Sheryl Germany 13901 S. Ashland Ave. Riverdale, IL 60827 Riverdale, IL 60827	Owner		Operator
Kristi Vorderer Sheryl Germany 13901 S. Ashland Ave. Riverdale, IL 60827 Riverdale, IL 60827	Riverdale Recycling Inc.		Tri-State Disposal Inc.
Riverdale, IL 60827 Riverdale, IL 60827			
			13903 S. Ashland Ave.
<b>☎</b> 708_489_1900 <b>☎</b> 708_388_9910			
<b>1</b> 700-100-1000	<b>2</b> 708-489-1900		<b>2</b> 708-388-9910

# **Rocks-Ann Trucking Inc. (New)**

County	Lake
Municipality	Waukegan
Location	3030 10th St.
Location <b>T</b>	847-249-9120
Hours of operation	Mon Fri.: 7 a.m 4 p.m.; Sat.: 7 a.m noon
Waste accepted	Landscape waste only
Tipping fee	N/A
Owner	State Bank of the Lakes**
Operator	Rocks-Ann Trucking Inc.

# **Facility Facts**

Identification number	0971900053
Opened, year	2003*
Facility acreage	1.1

\*Permitted to operate 6-30-03.

# Waste Received: 2001, 2002, 2003

	Tons per year	Tons per day (average)
2001	0	0
2002	0	0
2003	0	0

Site was not asked to volutarily report data for 2003.

# Inspections

**Facility inspected by** Illinois EPA, Des Plaines Regional Office & Lake County Health Department

# **Contacts**

# Owner

State Bank of the Lakes\*\*
Carolyn J. Blanchette
400 Lake Street
Antioch, IL 60002-1406
630-223-0414

\*\*Trust 97-108.

#### **Operator**

Rocks-Ann Trucking Inc. Ann Slayton 3030 10th St. Waukegan, IL 60085 847-249-9120

# **Rolling Meadows Transfer Station (Active)**

County	Cook
Municipality	Rolling Meadows
Location	3851 Berdnick St.
Location <b>2</b>	847-776-7529
Hours of operation	Mon Fri.: 6 a.m 4 p.m.; Sat.: 6 a.m 11 a.m.
Waste accepted	Municipal
Tipping fee	\$45/ton (2 ton minimum)
Owner	City of Rolling Meadows
Operator	Onyx Waste Services Inc.**

# **Facility Facts**

Identification number	0312730009
Opened, year	1991
Facility acreage	2.5

# Waste Received: 2001, 2002, 2003

	Tons per year	Tons per day (average)
2001	249,266	799
2002	245,364	873
2003	254,320	850

# **Inspections**

Facility inspected by Illinois EPA, Des Plaines Regional Office

# **Contacts**

#### **Owner** Operator

City of Rolling Meadows 3900 Berdnick St. Rolling Meadows, IL 60008

**2** 847-963-0500

Onyx Waste Services Inc.\*\*

Marc Moxon 3851 Berdnick St.

Rolling Meadows, IL 60008

**2** 847-776-7529

<sup>\*\*</sup>An affiliate of Onyx Waste Services, 125 S. 84th St., Suite 200, Milwaukee, WI 53214, 414-479-7800 and a subsidiary of Onyx North America, 1605 Main St., Ste. 904, Sarasota, FL 34236, 941-953-9111 and Veolia Environnement, France.

# **Shred-All Recycling Systems Transfer Station\* (Active)**

County	Cook
Municipality	Chicago
Location	1231 W. 42nd St.
Location <b>2</b>	773-523-6900
Hours of operation	Mon Sat.: 23 hours daily - 3 a.m 2 a.m.
Waste accepted	Municipal, recyclables
Tipping fee	N/A
Owner	American Disposal Services of Illinois Inc.**
Operator	Shred-All Recycling Systems Inc.**
10 1 00011 11	

\*See also SRS North Lot on pg. R2.74

# **Facility Facts**

Identification number	0316610042
Opened, year	1993
Facility acreage	2.89
Facility acreage	2.89

# Waste Received: 2001, 2002, 2003

	Tons per year	Tons per day (average)
2001	0	0
2002	211,200	800
2003	0	0

Tons per year and average tons per day are unknown for 2001 and 2003.

#### Inspections

Facility inspected by Illinois EPA, Des Plaines Regional Office & Chicago

Department of Environment

# **Contacts**

**Owner** Operator

American Disposal Services of Illinois Inc.\*\*
James Lanenga

2400 S. Loomis St. Chicago, IL 60608 **☎** 312-492-0014 Shred-All Recycling Systems Inc.\*\*

James Lanenga 2400 S. Loomis St. Chicago, IL 60608 ☎ 312-492-0014

\*\*A subsidiary of Allied Waste Industries Inc., 15880 N. Greenway-Hayden Loop, Suite 100, Scottsdale, AZ 85260, 480-627-2700. Regional Office: 13832 S. Kostner, Crestwood, IL 60445, 708-824-3060.

ine Disposal Co. Inc.* (Closed)	
County	Cook
Municipality	Chicago Heights
Location	66 E. 24th St.
Location 🖀	708-754-5460
Hours of operation	Mon Fri.: 7 a.m 5 p.m.; Sat.: 7 a.m noon
Waste accepted	Landscape waste only
Tipping fee	N/A
Owner	Skyline Disposal Co. Inc.
Operator	Skyline Disposal Co. Inc.
active 2001-2003.	•

# **Facility Facts**

Identification number	0310453006
Opened, year	1999*
Facility acreage	1.03
·	

\*Certificate of Closure filed on 1-11-01.

# Waste Received: 2001, 2002, 2003

	Tons per year	Tons per day (average)
2001	900	0
2002	0	0
2003	0	0

# Inspections

Facility inspected by Illinois EPA, Des Plaines Regional Office

# **Contacts**

# **Owner Operator**

Skyline Disposal Co. Inc.

Gary Blue 66 E. 24th St.

Chicago Heights, IL 60411

**2** 708-754-5460

Skyline Disposal Co. Inc.

Gary Blue 66 E. 24th St.

Chicago Heights, IL 60411

**2** 708-754-5460

SRS North Lot* (Active)	
SKS North Lot (Netive)	
County	Cook
Municipality	Chicago
Location	1230 W. 42nd St.
Location <b>2</b>	312-492-0014
Hours of operation	Mon Sun. 3 a.m 2 a.m.
Waste accepted	C & D debris
Tipping fee	N/A
Owner	E.L.K. Corporation
Operator	Shred-All Recycling Systems Inc.**
*Designed to function in conjunction with Shred-All Recycling Systems facility to the south.	
Facility Facts	
Identification number	0316595045
Opened, year	1996
Facility acreage	1.03

# Waste Received: 2001, 2002, 2003

	Tons per year	Tons per day (average)
2001	0	0
2002	211,200	800
2003	0	0

Tons per year and average tons per day are unknown for 2001 and 2003.

# **Inspections**

Facility inspected by Illinois EPA, Des Plaines Regional Office & Chicago

Department of Environment

#### **Contacts**

Owner	Operator
E.L.K. Corporation	Shred-All Recycling Systems

Eugene Kohn 4230 S. Racine Ave. Chicago, IL 60609 773-523-1566 Shred-All Recycling Systems Inc.\*\*
James Lanenga
2400 S. Loomis St.
Chicago, IL 60608

■ 312-492-0014

<sup>\*\*</sup>A subsidiary of Allied Waste Industries Inc., 15880 N. Greenway-Hayden Loop, Suite 100, Scottsdale, AZ 85260, 480-627-2700. Regional Office: 13832 S. Kostner, Crestwood, IL 60445, 708-824-3060.

	County	Cook
	Municipality	Park Forest
	Location	25 South St.
	Location <b>2</b>	708-748-8381
	Hours of operation	Mon Fri.: 6 a.m 4 p.m.
	Waste accepted	Municipal
	Tipping fee	N/A
	Owner	Homewood Scavenger Service Inc.
	Operator	Homewood Scavenger Service Inc.
	Facili	ity Facts
	Identification number	0314740001
	Opened, year	1981
	Facility acreage	3.84
	Wasta Racaiyad	: 2001, 2002, 2003
Tons	per year	
2001	0	0
2002	0	0
2003	0	0
ons per year and average tons	per day are unknown.	
	Insp	ections
	Facility inspected by	Illinois EPA, Des Plaines Regional Office
	Co	ntacts
wner		Operator Operator
omewood Scavenger Service	Inc	Homewood Scavenger Service Inc.
415 S. Ashland Ave.		17415 S. Ashland Ave.
ast Hazel Crest, IL 60429		East Hazel Crest, IL 60429
708-798-1004		<b>2</b> 708-798-1004

# **United Disposal of Bradley Transfer Station (Active)**

Kankakee
Bradley
1000 E. Liberty, P. O. Box 179
815-933-0081
Mon Sat.: 6 a.m 5 p.m.
Municipal
N/A
United Disposal of Bradley Inc.**
United Disposal of Bradley Inc.**

# **Facility Facts**

# Waste Received: 2001, 2002, 2003

	Tons per year	Tons per day (average)
2001	0	0
2002	0	0
2003	0	0

Tons per year and average tons per day are unknown.

# **Inspections**

Facility inspected by Illinois EPA, Des Plaines Regional Office & Kankakee County

Health Department

# **Contacts**

# **Owner** Operator

United Disposal of Bradley Inc.\*\* Mike Watson 1000 E. Liberty, P.O. Box 179

Bradley, IL 60915 **≅** 815-933-0081

United Disposal of Bradley Inc.\*\* Mike Watson 1000 E. Liberty, P.O. Box 179 Bradley, IL 60915

**2** 815-933-0017

<sup>\*\*</sup>Trust #0799, Municipal Trust & Savings Bank, Box 146, Bourbonnais, IL 60914, 815-226-9803.

# **Waste Management-Elburn Transfer\* (Active)**

County	Kane
Municipality	Elburn
Location	1 N. 138th Linlar St.
Location <b>2</b>	630-232-4390
Hours of operation	Mon Fri.: 6 a.m 5 p.m.; Sat.: 8 a.m noon
Waste accepted	Non-special waste, municipal
Tipping fee	\$45/ton
Owner	Waste Management of Illinois Inc.**
Operator	Waste Management of Illinois Inc.**
15 1 6 1 51 1 15 11	_

\*Formerly Speedway Disposal and Recycling.

#### **Facility Facts**

Identification number	0898030004
Opened, year	1992
Facility acreage	4.7
	,

# Waste Received: 2001, 2002, 2003

	Tons per year	Tons per day (average)
2001	0	0
2002	0	0
2003	107,572	0

Average tons per day is unknown.

# **Inspections**

Facility inspected by Illinois EPA, Des Plaines Regional Office

#### **Contacts**

#### **Owner** Operator

Waste Management of Illinois Inc.\*\*

Doug Hopkins

1 N. 138 Linlar Dr.

Waste Management of Illinois Inc.\*\*

Doug Hopkins

1 N. 138 Linlar Dr.

<sup>\*\*</sup>A subsidiary of Waste Management Inc. Midwest, 1001 Fannin, Suite 4000, Houston, TX 77002, 713-512-6200. Regional Office: Waste Management of Illinois Inc., 1411 Opus Place, Suite 400, Downers Grove, IL 60515, 630-724-8400.

# **Waste Management-Joliet Transfer Station\* (Active)**

County	Will
Municipality	Joliet
Location	2850 Mound Road
Location <b>T</b>	815-729-4105
Hours of operation	Mon Sat.: 4 a.m 8 p.m.
Waste accepted	Municipal, C & D debris
Tipping fee	\$48.25/ton
Owner	Waste Management of Illinois Inc.**
Operator	Waste Management of Illinois Inc.**
	·

\*Formerly CDT Transfer Material Recovery Facility; new name in 2002.

# **Facility Facts**

Identification number	1970450096
Opened, year	1996
Facility acreage	8.73

# Waste Received: 2001, 2002, 2003

	Tons per year	Tons per day (average)
2001	0	0
2002	171,041	546
2003	188,748	640

Tons per year and average tons per day are unknown for 2001.

# **Inspections**

Facility inspected by Illinois EPA, Des Plaines Regional Office & Will County Land

Use Department, Waste Services Division

# **Contacts**

# **Owner** Operator

Waste Management of Illinois Inc.\*\*
Pat McDowell

2100 Moen Ave. Rockdale, IL 60634 ☎ 815-773-1166 Waste Management of Illinois Inc.\*\*

Pat McDowell 2100 Moen Ave. Rockdale, IL 60436 815-773-1166

\*\*A subsidiary of Waste Management Inc. Midwest, 1001 Fannin, Suite 4000, Houston, TX 77002, 713-512-6200. Regional Office: Waste Management of Illinois Inc., 1411 Opus Place, Suite 400, Downers Grove, IL 60515, 630-724-8400.

# Waste Mgt.-Metro/Stickney Transfer Station (Active)

County	Cook
Municipality	Stickney
Location	3815 S. Laramie Ave.
Location <b>2</b>	708-656-5350
Hours of operation	Mon Sat.: 12 a.m 4 p.m.
Waste accepted	Municipal, PIMW*
Tipping fee	\$52/ton
Owner	Waste Management of Illinois Inc.
Operator	Waste Management of Illinois Inc.**

\*PIMW at site collected by another owner/operator.

#### **Facility Facts**

Identification number	0313000001
Opened, year	1980
Facility acreage	9.27
·	

# Waste Received: 2001, 2002, 2003

	Tons per year	Tons per day (average)
2001	450,000	1,500
2002	255,231	819
2003	315,477	1,008

Reported 2002 data in 2003.

# Inspections

Facility inspected by Illinois EPA, Des Plaines Regional Office

# **Contacts**

#### **Owner** Operator

Waste Management of Illinois Inc.

Dean Van der Baan

Tim Kuerschner

1411 Onus Place, Suite 400

3815 S. Laramia Ava.

1411 Opus Place, Suite 400

Downers Grove, IL 60515

3815 S. Laramie Ave.
Stickney, IL 60650

**☎** 630-724-8400 **☎** 708-656-5350 or 217-222-5031

<sup>\*\*</sup>A subsidiary of Waste Management Inc. Midwest, 1001 Fannin, Suite 4000, Houston, TX 77002, 713-512-6200. Regional Office: Waste Management of Illinois Inc., 1411 Opus Place, Suite 400, Downers Grove, IL 60515, 630-724-8400.

# Waste Mgt.-North/McHenry Transfer Station (Active)

County	McHenry
Municipality	McHenry
Location	1713 S. Route 31
Location <b>2</b>	815-385-2863
Hours of operation	Mon Fri.: 6 a.m 7 p.m.; Sat.: 6 a.m 4 p.m.
Waste accepted	Landscape waste only
Tipping fee	N/A
Owner	Waste Management of Illinois Inc.**
Operator	Waste Management - North/McHenry**

## **Facility Facts**

Identification number	1110605043
Opened, year	1998
Facility acreage	4.74

## Waste Received: 2001, 2002, 2003

	Tons per year	Tons per day (average)
2001	429	0
2002	869	0
2003	160	0

Tons per year and average tons per day are unknown.

## **Inspections**

Facility inspected by Illinois EPA, Des Plaines Regional Office & McHenry County

Health Department

## **Contacts**

## **Owner** Operator

Waste Management of Illinois Inc.\*\*

Norm Lewis

2233 W. Highway 173

Waste Management - North/McHenry\*\*
Norm Lewis
1713 S. Route 31

Antioch, IL 60002 McHenry, IL 60050 **2** 847-395-2020 **2** 847-395-2020

<sup>\*\*</sup>A subsidiary of Waste Management Inc. Midwest, 1001 Fannin, Suite 4000, Houston, TX 77002, 713-512-6200. Regional Office: Waste Management of Illinois Inc., 1411 Opus Place, Suite 400, Downers Grove, IL 60515, 630-724-8400.

# **Waste Mgt.-Northwest/Wheeling Transfer Station (Active)**

Cook
Wheeling
350 Sumac Road
847-520-0059 x 16
Mon Fri.: 5 a.m 6:30 p.m.; Sat.: 6 a.m noon
Municipal, recyclables
\$47/ton
Waste Management of Illinois Inc.
Waste Management of Illinois Inc.**

## **Facility Facts**

Identification number	0313240004
Opened, year	1984
Facility acreage	1.32

## Waste Received: 2001, 2002, 2003

	Tons per year	Tons per day (average)
2001	338,763	1,323
2002	349,276	1,369
2003	344,813	1,326

## **Inspections**

Facility inspected by Illinois EPA, Des Plaines Regional Office

## **Contacts**

## **Owner** Operator

Waste Management of Illinois Inc.

Dean Van der Baan

John Gerger

1411 Opus Place, Suite 400

Downers Grove, IL 60515

Waste Management of Illinois Inc.\*\*

John Gerger

1021 E. Green St., P.O. Box 278

Franklin Park, IL 60131

<sup>\*\*</sup>A subsidiary of Waste Management Inc. Midwest, 1001 Fannin, Suite 4000, Houston, TX 77002, 713-512-6200. Regional Office: Waste Management of Illinois Inc., 1411 Opus Place, Suite 400, Downers Grove, IL 60515, 630-724-8400.

## Waste Mgt.-South Suburbs/Recycle America\* (Active, Now Closed)

County	Cook
Municipality	Alsip
Location	11601 S. Austin Ave.
Location <b>2</b>	708-388-8855
Hours of operation	Mon Fri.: 4 a.m 8 p.m.
Waste accepted	Municipal
Tipping fee	N/A
Owner	Waste Management of Illinois Inc.
Operator	Waste Management - Alsip Transfer**

## **Facility Facts**

Identification number	0310030003
Opened, year	1982
Facility acreage	2 1.8
10 10 1 1 1 1 1 1 1 0 0	

\*Certified closed 7-15-03.

## Waste Received: 2001, 2002, 2003

	Tons per year	Tons per day (average)
2001	157,330	605
2002	136,704	526
2003	169,566	652

2002 data reported differently in 2003.

## **Inspections**

Facility inspected by Illinois EPA, Des Plaines Regional Office

## **Contacts**

## **Owner** Operator

Waste Management of Illinois Inc.

Waste Management - Alsip Transfer\*\*

Dean Van der Baan Jeff Mack

 1411 Opus Place, Suite 400
 11601 S. Austin Ave.

 Downers Grove, IL 60515
 Alsip, IL 60803

 ☎ 630-724-8400
 ☎ 708-388-8855

<sup>\*\*</sup>A subsidiary of Waste Management Inc. Midwest, 1001 Fannin, Suite 4000, Houston, TX 77002, 713-512-6200. Regional Office: Waste Management of Illinois Inc., 1411 Opus Place, Suite 400, Downers Grove, IL 60515, 630-724-8400.

	Cou	unty Cook
	Municipa	· · · · · · ·
	Locat	
	Location	
	Hours of operat	tion Mon Sun.: 24 hours daily
	Waste accep	oted Municipal
	Tipping	
	Ow	<u> </u>
	Opera	ator Heartland Recycling LLC
	]	Facility Facts
	Identification num	
	Opened, y	
	Facility acre	eage 4.96
	Waste Reco	reived: 2001, 2002, 2003
-	Tons per year	Tons per day (average)
2001	250,000	1,000
2002	275,000	1,100
2003	275,000	1,100
		Inspections
	Facility inspected	d by Illinois EPA, Des Plaines Regional Office
		Contacts
Owner		Operator
Town and Countr	ry Transfer LLC	Heartland Recycling LLC
Loretta F. Volini		Loretta F. Volini
6201 W. Canal B	ank Road	6201 W. Canal Bank Road
Forest View, IL		Forest View, IL 60402
<b>2</b> 708-458-9800		<b>1</b> 708-458-9800

Cook
Glenview
3 Providence Drive
847-390-6820
Mon Fri.: 6 a.m 9 p.m.; Sat.: 6 a.m noon
Municipal, landscape waste
N/A
Solid Waste Agency of Northern Cook Co.
Groot Industries Inc.

## **Facility Facts**

Identification number	0310630059
Opened, year	1994
Facility acreage	7

## Waste Received: 2001, 2002, 2003

	Tons per year	Tons per day (average)
2001	298,757	1,150
2002	299,994	1,154
2003	302,504	1,164

## Inspections

Facility inspected by Illinois EPA, Des Plaines Regional Office

## **Contacts**

## **Owner Operator**

Solid Waste Agency of Northern Cook Co. C. Brooke Beal 2700 Patriot Blvd., Ste. 110

Glenview, IL 60026

**2** 847-724-9205

Groot Industries Inc.
Fred Folkerts
2500 Landmeier Road
Elk Grove Village, IL 60007

**8**47-734-6400

## Willow Ranch Composting Inc. Landscape Waste Transfer Facility (New)

Will
Romeoville
1371-A N. Joliet Rd.
708-720-5100
Mon Fri.: 5 a.m 5 p.m.; Sat.: 5 a.m 3:30 p.m.
Landscape waste only*
N/A
LaSalle Bank National Association
Land and Lakes Yard Waste Reclamation Inc.

\*May not accept more than 3,000 cu. yds. per day. See pg. R2.54 for site at same location.

## **Facility Facts**

Identification number	1970100001
Opened, year	2003*
Facility acreage	4.04

\*Opened 5-23-03

## Waste Received: 2001, 2002, 2003

	Tons per year	Tons per day (average)
2001	0	0
2002	0	0
2003	0	0

Tons per year and average tons per day are unknown.

## **Inspections**

**Facility inspected by** Illinois EPA, Des Plaines Regional Office & Will County Land

Use Department, Waste Services Division

## **Contacts**

#### Owner

LaSalle Bank National Association
Dorothy Denning
2355 S. Arlington Heights Road
Arlington Heights, IL 60005

N/A

## **Operator**

Land and Lakes Yard Waste Reclamation Inc. James J. Cowhey, Jr. 123 N. Northwest Hwy., P.O. Box 778 Park Ridge, IL 60068 ☎ 847-825-5000

	County	Cook
	Municipality	Wilmette
	Location	711 Laramie Ave.
	Location 🖀	N/A
	Hours of operation	Mon Fri.: 7 a.m 7 p.m.; Sat.: 8 a.m 5 p.m.
	Waste accepted	Landscape waste (leaves)
	Tipping fee	N/A
	Owner	Village of Wilmette
	Operator	Village of Wilmette
	Facili	ity Facts
	Identification number	0313305030
	Opened, year	1998
	Facility acreage	0.2
	Waste Received	1: 2001, 2002, 2003
T	ons per year	Tons per day (average)
2001	0	0
2002	8,000	200
2002	9,800	245
	ons per day are unknown for 2001.	
1 7		oections
	Facility inspected by	Illinois EPA, Des Plaines Regional Office
	Tuemey hispected by	minos 2211, Des 1 mines regional errice
<b></b>	Co	ontacts
Owner		Operator
Village of Wilmette		Village of Wilmette
		Ken Kennedy
		1200 Wilmette Ave.
200 Wilmette Ave.		
Xen Kennedy 1200 Wilmette Ave. Wilmette, IL 60091-0400 ■ 847-251-2700		Wilmette, IL 60091-0400 ☎ 847-251-2700

#### Winnetka Municipal Landscape Waste Transfer Facility (New) County Cook Municipality Winnetka Location 501 Green Bay Road Location **2** N/A Mon. - Fri. 7 a.m. - 5:30 p.m.; Sat. 7 a.m. - 3:30 p.m. **Hours of operation** Waste accepted Landscape waste only\* Tipping fee Village of Winnetka, Public Works Owner Village of Winnetka, Public Works Operator

\*Can be stored for up to 72 hours as of 9-30-02.

## **Facility Facts**

Identification number	0313330001
Opened, year	2001*
Facility acreage	N/A

\*Permitted to operate on 4-30-01.

#### Waste Received: 2001, 2002, 2003

	Tons per year	Tons per day (average)
2001	0	0
2002	0	0
2003	0	0

Tons per year and average tons per day are unknown.

## Inspections

Facility inspected by Illinois EPA, Des Plaines Regional Office

## **Contacts**

## Owner Operator

Village of Winnetka, Public Works Steven Saunders 510 Green Bay Road Winnetka, IL 60093 ■ 847-501-6051 Village of Winnetka, Public Works Steven Saunders 510 Green Bay Road Winnetka, IL 60093 ☎ 847-501-6051

## **Woodland RDF Landscape Waste Transfer Area (Active)**

County	Kane
Municipality	South Elgin
Location	Area 4 of Woodland II, 7 N. 500 Route 25*
Location <b>2</b>	847-741-0219
Hours of operation	N/A
Waste accepted	Landscape waste only
Tipping fee	N/A
Owner	Oak Brook Bank, Trust #8-1735
Operator	Waste Management of Illinois Inc.**

## **Facility Facts**

Identification number	0894830005
Opened, year	1995
Facility acreage	<1
*C .'C . CCl 10.11.01.C 11.': N. ': 1 .'	1 5.00.00

\*Certificate of Closure 12-11-01 for old site. New site location re-permitted on 5-22-02.

## Waste Received: 2001, 2002, 2003

	Tons per year	Tons per day (average)
2001	0	0
2002	0	0
2003	0	0

## **Inspections**

Facility inspected by Illinois EPA, Des Plaines Regional Office

## **Contacts**

#### **Owner**

## Operator

Oak Brook Bank, Trust #8-1735 Kathy Blumenthal or Adriana Rodek 1400 W. 16th St. Oak Brook, IL 60521 630-571-1050 Waste Management of Illinois Inc.\*\*
Ian Johnson or Michael J. Wiersema
7 N. 500 Route 25, P.O. Box 364
South Elgin, IL 60177

☎ 630-232-7664

\*\*A subsidiary of Waste Management Inc. Midwest, 1001 Fannin, Suite 4000, Houston, TX 77002, 713-512-6200. Regional Office: Waste Management of Illinois Inc., 1411 Opus Place, Suite 400, Downers Grove, IL 60515, 630-724-8400.

## **Zion Municipal Transfer Station (Active)**

Lake
Zion
29th Street & Damascus
None
Mon Fri.: 7 a.m 3:30 p.m.
Street sweepings, leaves, & wood chips*
N/A
City of Zion, Public Works Dept.
City of Zion, Public Works Dept.

\*Maximum volume of waste stored shall be less than 400 cu. yds. Services only Zion.

## **Facility Facts**

Identification number	0972005048
Opened, year	2001*
Facility acreage	1

\*Permitted to operate 8-27-01.

## Waste Received: 2001, 2002, 2003

	Tons per year	Tons per day (average)
2001	209	0
2002	960	0
2003	1,289	0

Average tons per day varies.

## **Inspections**

Facility inspected by Illinois EPA, Des Plaines Regional Office & Lake County

Health Department

## **Contacts**

## **Owner** Operator

City of Zion, Public Works Dept. Ron Colangelo or Charlie Fisher 2828 Sheridan Road Zion, IL 60099 8 847-746-4054 City of Zion, Public Works Dept. Ron Colangelo or Charlie Fisher 2828 Sheridan Road Zion, IL 60099 847-746-4054

County Will	
3	
	und Road
	ri.: 6 a.m 4 p.m., Sat. 6 a.m noon*
	rubbery cuttings, leaves, tree limbs, wood chips
	dfill Corp.
	dfill Corp.
Facility Facts	
ntion number 19781700	005
<b>Year Closed</b> 7-31-95 -	
ermit Expires 7-15-05	
Inspected By Illinois E	PA, Des Plaines Regional Office & Will County
	artment, Waste Services Division
aste Received (cu. vds)	: 2001, 2002 & 2003
	·
-	
45,415	5 8,688
,	
a Wasta Racaivad (tan	s). 2001-2002-8; 2003
	9,785
	21,323
tons per year	29,035
Amounts Used/Sold (d	ubic yards)
Composted	Chipped/Shredded
Composted 0	Chipped/Shredded 0
	7 7
0	0
0 0 0	0 0 0
0 0 0 12,363	0 0 0 5,170
0 0 0 12,363 0	0 0 0 5,170
0 0 0 12,363 0	0 0 0 5,170 0
0 0 0 12,363 0	0 0 0 5,170
0 0 0 12,363 0 0 12,363	0 0 0 5,170 0
0 0 0 12,363 0	0 0 0 5,170 0
0 0 0 12,363 0 0 12,363	0 0 0 5,170 0 0 5,170
0 0 0 12,363 0 0 12,363 Contacts	0 0 0 5,170 0 0 5,170
0 0 0 12,363 0 0 12,363 Contacts Operato	0 0 0 5,170 0 0 5,170
0 0 0 12,363 0 0 12,363 Contacts	0 0 5,170 0 0 5,170
	Gof operation Mon From the sate accepted Grass, ship Owner CDT Landam 4 p.m.  Facility Facts 19781700 7-31-95 - 17-15-05 111 11 11 11 11 11 11 11 11 11 11 11 1

	County	Cook	
	Municipality	Glencoe	
	Location	1000 Lake Cook Rd.	
	Location 🖀	847-835-5500	
	Hours of operation	N/A	
	Waste accepted	N/A	
	Owner	Cook County Forest Pres	
	Operator	Chicago Botanic Garden	
	Facil	lity Facts	
	Identification number	0310990003	
	Date/Year Open - Date/Year Closed	6-5-90 - 7-7-03*	
	Permit Expires	3-1-03	
	Facility Inspected By	Illinois EPA, Des Plaines	s Regional Office
Certificate of C	Closure issued 7-7-03.	,	
	Landscape Waste Received	d (cu. yds): 2001, 2002	2 & 2003
	Grass	Leaves	Brush
	cu. yds.	cu. yds.	cu. yds.
2001	1,057	1,618	2,330
2002	193	499	991
2003	0	0	0
	Total Landscape Waste Rec	eived (tons): 2001, 20	002 & 2003
	2001 tons per year	<u> </u>	212
	2002 tons per year		375
	2003 tons per year		0
	2003 Amounts Us	sed/Sold (cubic yards)	
		Composted	Chipped/Shredded
	Land Reclamation	0	0
	Daily Landfill Cover	0	0
	Final Landfill Cover	0	0
	Landscaping	0	0
Land Applica	ation at Agronomic Rates	0	0
	Other	0	0
	TOTAL	0	0
	Co	ontacts	
Owner		Operator	
	orest Preserve Dist.	Operator Chicago Botanic Garden	
Cook County Fo	orest Preserve Dist. Ave.	Chicago Botanic Garden Tom Nissly	
Cook County Fo	orest Preserve Dist. Ave. 60305	Chicago Botanic Garden	

**2** 847-835-8300

#### **CID RDF #4 Compost Facility (Closed)** County Cook Municipality Chicago Location 138th Street & I-94 Location **2** 773-646-3099 N/A Hours of operation N/A Waste accepted Waste Management of Illinois Inc.\*\* Owner Operator Waste Management of Illinois Inc.\*\* **Facility Facts Identification number** 0310390001 7-21-98 - 2-1-00\* Date/Year Open - Date/Year Closed **Permit Expires** N/A **Facility Inspected By** Illinois EPA, Des Plaines Regional Office & Chicago Dept. of Environment \*Site #3 was certified closed on 5-11-01. Certification of Closure still needed on #1 and #2. Landscape Waste Received (cu. yds): 2001, 2002 & 2003 Grass Leaves **Brush** cu. yds. cu. yds. cu. yds. 2001 0 0 0 2002 0 0 0 0 0 0 2003 Total Landscape Waste Received (tons): 2001, 2002 & 2003 2001 tons per year 2002 tons per year 0 0 2003 tons per year 2003 Amounts Used/Sold (cubic yards) Composted Chipped/Shredded **Land Reclamation** 0 **Daily Landfill Cover** 0 0 **Final Landfill Cover** 0 0 0 0 Landscaping **Land Application at Agronomic Rates** 0 0 Other 0 0 **TOTAL** 0 0 **Contacts Owner Operator**

Waste Management of Illinois Inc.\*\* Scott Combis 138th & Interstate St. Calumet City, IL 60409

**2** 773-646-3099

Waste Management of Illinois Inc.\*\* Scott Combis

P.O. Box 1309 Calumet City, IL 60409 **773-646-3099** 

\*\*A subsidiary of Waste Management Inc. Midwest, 1001 Fannin, Suite 4000, Houston, TX 77002, 713-512-6200. Regional Office: Waste Management of Illinois Inc., 1411 Opus Place, Suite 400, Downers Grove, IL 60515, 630-724-8400.

Crystal Lake Composting (Active)		
Coun		
Municipali		
Location		
Location 9  Hours of operation		- An m. March Nov
Waste accepte		
Own		
Operate		
*Total volume of leaves, woodchips and finished compost	on site shall not exceed 28,000	0 cu yds.
F	acility Facts	
Identification numb	er 1110150034	
Date/Year Open - Date/Year Close		
Permit Expir		
		as Danianal Office & Mallange County
Facility Inspected I	Health Dept.	es Regional Office & McHenry County
	псии Вери	
Landscape Waste Rece	ivod (ou. vdg): 2001-20	02 & 2003
Grass	Leaves	Brush
cu. yds.	cu. yds.	cu. yds.
<b>2001</b> 0	11,119	8,140
<b>2002</b> 0	11,543	· · · · · · · · · · · · · · · · · · ·
		n 91 /
<b>2003</b> 0	8,383	6,917 9,636
	·	
	8,383	9,636
2003 0  Total Landscape Waste I	8,383 Received (tons): 2001, 2	9,636
<b>2003</b> 0	8,383  Received (tons): 2001, 2	9,636 2002 & 2003
Total Landscape Waste I 2001 tons per year	8,383  Received (tons): 2001, 2  ar  ar	9,636 2002 & 2003 3,445
Total Landscape Waste I  2001 tons per yes 2002 tons per yes	8,383  Received (tons): 2001, 2  ar  ar	9,636 2002 & 2003 3,445 3,346
Total Landscape Waste I  2001 tons per yes 2002 tons per yes 2003 tons per yes	8,383  Received (tons): 2001, 2  ar  ar	9,636 2002 & 2003 3,445 3,346 3,122
Total Landscape Waste I  2001 tons per yes 2002 tons per yes 2003 tons per yes	8,383  Received (tons): 2001, 2  ar  ar  ar	9,636 2002 & 2003 3,445 3,346 3,122
Total Landscape Waste I  2001 tons per yes 2002 tons per yes 2003 tons per yes	8,383  Received (tons): 2001, 2  ar  ar  ar  ar  au  Used/Sold (cubic yards	9,636 2002 & 2003 3,445 3,346 3,122
Total Landscape Waste I  2001 tons per yes 2002 tons per yes 2003 tons per yes 2003 Amounts	8,383  Received (tons): 2001, 2  ar  ar  ar  S Used/Sold (cubic yards)  Composted	9,636  2002 & 2003  3,445  3,346  3,122  S)  Chipped/Shredded
Total Landscape Waste I  2001 tons per yes 2002 tons per yes 2003 tons per yes 2003 Amounts  Land Reclamation	8,383  Received (tons): 2001, 2  ar  ar  ar  ar  ar  Composted  0	9,636  2002 & 2003  3,445  3,346  3,122  S)  Chipped/Shredded  0
Total Landscape Waste I  2001 tons per yes 2002 tons per yes 2003 tons per yes 2003 Amounts  Land Reclamation Daily Landfill Cover Final Landfill Cover	8,383  Received (tons): 2001, 2  ar  ar  ar  S Used/Sold (cubic yards)  Composted  0  0  0	9,636  2002 & 2003  3,445  3,346  3,122  S)  Chipped/Shredded  0  0  0
Total Landscape Waste I  2001 tons per yes 2002 tons per yes 2003 tons per yes 2003 Amounts  Land Reclamation Daily Landfill Cover Final Landfill Cover Landscaping	8,383  Received (tons): 2001, 2  ar  ar  ar  ar  Composted  0  0  0  630	9,636  2002 & 2003  3,445  3,346  3,122  Chipped/Shredded  0 0 0 1,627
Total Landscape Waste I  2001 tons per yes 2002 tons per yes 2003 tons per yes 2003 Amounts  Land Reclamation Daily Landfill Cover Final Landfill Cover Landscaping Land Application at Agronomic Rates	8,383  Received (tons): 2001, 2  ar  ar  ar  S Used/Sold (cubic yards)  Composted  0  0  0  630  0	9,636  2002 & 2003  3,445  3,346  3,122  S)  Chipped/Shredded  0  0  1,627  0
Total Landscape Waste I  2001 tons per yes 2002 tons per yes 2003 tons per yes 2003 Amounts  Land Reclamation Daily Landfill Cover Final Landfill Cover Landscaping Land Application at Agronomic Rates Other	8,383  Received (tons): 2001, 2  ar  ar  ar  ar  Composted  0 0 0 630 0 0	9,636  2002 & 2003  3,445  3,346  3,122  S)  Chipped/Shredded  0  0  1,627  0  0
Total Landscape Waste I  2001 tons per yes 2002 tons per yes 2003 tons per yes 2003 Amounts  Land Reclamation Daily Landfill Cover Final Landfill Cover Landscaping Land Application at Agronomic Rates	8,383  Received (tons): 2001, 2  ar  ar  ar  S Used/Sold (cubic yards)  Composted  0  0  0  630  0	9,636  2002 & 2003  3,445  3,346  3,122  S)  Chipped/Shredded  0  0  1,627  0
Total Landscape Waste I  2001 tons per yes 2002 tons per yes 2003 tons per yes 2003 Amounts  Land Reclamation Daily Landfill Cover Final Landfill Cover Landscaping Land Application at Agronomic Rates Other	8,383  Received (tons): 2001, 2  ar  ar  ar  Composted  0 0 0 630 0 0 630 0 630	9,636  2002 & 2003  3,445  3,346  3,122  S)  Chipped/Shredded  0  0  1,627  0  0
Total Landscape Waste I  2001 tons per yes 2002 tons per yes 2003 tons per yes 2003 Amounts  Land Reclamation  Daily Landfill Cover  Final Landfill Cover  Landscaping  Land Application at Agronomic Rates  Other  TOTAL	8,383  Received (tons): 2001, 2  ar  ar  ar  S Used/Sold (cubic yards)  Composted  0  0  630  0  630  0  630  Contacts	9,636  2002 & 2003  3,445  3,346  3,122  S)  Chipped/Shredded  0  0  1,627  0  0
Total Landscape Waste I  2001 tons per yes 2002 tons per yes 2003 tons per yes 2003 Amounts  Land Reclamation Daily Landfill Cover Final Landfill Cover Landscaping Land Application at Agronomic Rates Other TOTAL	8,383  Received (tons): 2001, 2  ar  ar  ar  Composted  0 0 0 630 0 0 630 0 630	9,636  2002 & 2003  3,445  3,346  3,122  S)  Chipped/Shredded  0  0  1,627  0  0
Total Landscape Waste I  2001 tons per yes 2002 tons per yes 2003 tons per yes 2003 Amounts  Land Reclamation Daily Landfill Cover Final Landfill Cover Landscaping Land Application at Agronomic Rates Other TOTAL  Owner  City of Crystal Lake, Engineering Dept.	8,383  Received (tons): 2001, 2 ar ar ar ar  S Used/Sold (cubic yards) Composted  0 0 0 630 0 630 Contacts Operator City of Crystal Lake, En	9,636  2002 & 2003  3,445  3,346  3,122  Chipped/Shredded  0  0  1,627  0  1,627
Total Landscape Waste I  2001 tons per yes 2002 tons per yes 2003 tons per yes 2003 Amounts  Land Reclamation Daily Landfill Cover Final Landfill Cover Landscaping Land Application at Agronomic Rates Other TOTAL  Owner  City of Crystal Lake, Engineering Dept. Clyde F. Wakefield	8,383  Received (tons): 2001, 2 ar ar ar ar  S Used/Sold (cubic yards) Composted  0 0 0 630 0 630 Contacts Operator City of Crystal Lake, Er Clyde F. Wakefield	9,636  2002 & 2003  3,445  3,346  3,122  Chipped/Shredded  0  0  1,627  0  1,627
Total Landscape Waste I  2001 tons per yes 2002 tons per yes 2003 tons per yes 2003 Amounts  Land Reclamation Daily Landfill Cover Final Landfill Cover Landscaping Land Application at Agronomic Rates Other	8,383  Received (tons): 2001, 2 ar ar ar ar  S Used/Sold (cubic yards) Composted  0 0 0 630 0 630 Contacts Operator City of Crystal Lake, En	9,636  2002 & 2003  3,445  3,346  3,122  S)  Chipped/Shredded  0  0  1,627  0  1,627  o  1,627

County	Cook	
Municipality	Des Plaines	
Location	1111 Joseph J. Schwab	Road
Location <b>2</b>	847-391-5650	
Hours of operation	N/A	
Waste accepted	N/A	
Owner	City of Des Plaines	11 177 1
Operator	City of DesPlaines, Pub	lic Works
Facil	ity Facts	
Identification number	0310630003	
Date/Year Open - Date/Year Closed	2-15-91 - 4-9-03*	
Permit Expires	N/A	
Facility Inspected By	Illinois EPA, Des Plaine	es Regional Office
*Certified closed as of 4-9-03.		
Landscape Waste Received		
Grass cu. yds.	Leaves cu. yds.	Brush cu. vds.
<b>2001</b> 0	()	0
	0	0
<b>2002</b> 0	U	
<b>2003</b> 0	0	0
2003 0  Total Landscape Waste Reco	•	0
	•	0
Total Landscape Waste Reco 2001 tons per year 2002 tons per year	•	002 & 2003
Total Landscape Waste Reco	•	0 002 & 2003
Total Landscape Waste Reco 2001 tons per year 2002 tons per year 2003 tons per year	eived (tons): 2001, 20	0 002 & 2003 0 0
Total Landscape Waste Reco 2001 tons per year 2002 tons per year 2003 tons per year 2003 Amounts Us	eived (tons): 2001, 20 ed/Sold (cubic yards)	0 002 & 2003 0 0
Total Landscape Waste Reco 2001 tons per year 2002 tons per year 2003 tons per year 2003 Amounts Us	eived (tons): 2001, 20 ed/Sold (cubic yards) Composted	0 002 & 2003 0 0 0 Chipped/Shredded
Total Landscape Waste Reco 2001 tons per year 2002 tons per year 2003 tons per year 2003 Amounts Us Land Reclamation	eived (tons): 2001, 20 ed/Sold (cubic yards) Composted 0	0 002 & 2003 0 0 0 Chipped/Shredded 0
Total Landscape Waste Reco	eived (tons): 2001, 20 ed/Sold (cubic yards) Composted 0 0	0 002 & 2003 0 0 0 Chipped/Shredded 0 0
Total Landscape Waste Reco	eived (tons): 2001, 20  ed/Sold (cubic yards)  Composted  0  0  0	0 002 & 2003 0 0 0 Chipped/Shredded 0 0 0
Total Landscape Waste Reco	eived (tons): 2001, 20  ed/Sold (cubic yards)  Composted  0  0  0	0 002 & 2003 0 0 0 Chipped/Shredded 0 0 0 0
Total Landscape Waste Reco	eived (tons): 2001, 20  ed/Sold (cubic yards)  Composted  0  0  0  0	0 002 & 2003 0 0 0 Chipped/Shredded 0 0 0 0 0
Total Landscape Waste Reco	eived (tons): 2001, 20  ed/Sold (cubic yards)  Composted  0  0  0  0  0	0 002 & 2003 0 0 0 Chipped/Shredded 0 0 0 0 0 0 0 0
Total Landscape Waste Reco	eived (tons): 2001, 20  ed/Sold (cubic yards)  Composted  0  0  0  0	0 002 & 2003 0 0 0 Chipped/Shredded 0 0 0 0 0
Total Landscape Waste Reco	eived (tons): 2001, 20  ed/Sold (cubic yards)  Composted  0  0  0  0  0  ontacts	0 002 & 2003 0 0 0 Chipped/Shredded 0 0 0 0 0 0 0
Total Landscape Waste Reco	ed/Sold (cubic yards)  Composted  0  0  0  0  0  0	0 002 & 2003 0 0 0 Chipped/Shredded 0 0 0 0 0 0 0
Total Landscape Waste Reco	eived (tons): 2001, 20  ed/Sold (cubic yards)  Composted  0  0  0  0  0  ontacts	0 002 & 2003 0 0 0 0 0 Chipped/Shredded 0 0 0 0 0 0 0 0 0 0
Total Landscape Waste Reco	ed/Sold (cubic yards)  Composted  0  0  0  0  0  0  totacts  Operator  City of Des Plaines, Publ Matt Dusckett	0 002 & 2003 0 0 0 0 Chipped/Shredded 0 0 0 0 0 0 0 0 0 0 0 0 0 0 0 0
Total Landscape Waste Reco	ed/Sold (cubic yards)  Composted  0  0  0  0  0  0  O  O  Contacts  Operator  City of Des Plaines, Publ	0 002 & 2003 0 0 0 0 Chipped/Shredded 0 0 0 0 0 0 0 0 0 0 0 0 0 0 0 0

DK-Lak	` ,		
	County	Lake	
	Municipality	Lake Bluff	
	Location	664 Rockland Road	
	Location <b>T</b> Hours of operation	847-234-0774 Mon Fri.: 7 a.m 5 p.m.	· Sat · 7 a m noon
	Waste accepted	Grass, leaves, brush*	, Sat 7 a.m noon
	Owner	Village of Lake Bluff	
	Operator	DK Organics LLC	
For City of I	ake Bluff residents only. New operator as of 5-	-1-03.	
	Faci	ility Facts	
	Identification number	0970750012	
	Date/Year Open - Date/Year Closed	8-2-95 -	
	Permit Expires	7-15-05	
	=		. 1000 0110
	Facility Inspected By	Health Dept.	egional Office & Lake County
		псани вери.	
	Landscape Waste Receive	od (en. vds)+ 2001-2002-8	& 2003
	Grass	Leaves	Brush
	cu. yds.	cu. yds.	cu. yds.
2001	2,137	2,193	1,335
2002			
	2 573	3 330	1 885
	2,573	3,330	1,885
	2,573 769	3,330 2,015	1,885 606
	769  Total Landscape Waste Rec 2001 tons per year	2,015  ceived (tons): 2001, 2002  1,49	606 2 & 2003 4
	769  Total Landscape Waste Rec	2,015  ceived (tons): 2001, 2002  1,49 1,97	606 2 & 2003 4 8
2003	769  Total Landscape Waste Rec 2001 tons per year	2,015  ceived (tons): 2001, 2002  1,49	606 2 & 2003 4 8
	Total Landscape Waste Rec 2001 tons per year 2002 tons per year 2003 tons per year	2,015  ceived (tons): 2001, 2002  1,49  1,97  80	606 2 & 2003 4 8
	Total Landscape Waste Rec 2001 tons per year 2002 tons per year 2003 tons per year	2,015  ceived (tons): 2001, 2002  1,49  1,97  80  sed/Sold (cubic yards)	606 2 & 2003 4 8
	Total Landscape Waste Rec  2001 tons per year  2002 tons per year  2003 tons per year  2003 Amounts U	2,015  ceived (tons): 2001, 2002  1,49  1,97  80	606 2 & 2003 4 8
	Total Landscape Waste Rec 2001 tons per year 2002 tons per year 2003 tons per year 2003 Amounts U Land Reclamation	2,015  ceived (tons): 2001, 2002  1,49  1,97  80  sed/Sold (cubic yards)  Composted  0	606  2 & 2003  4  8  1  Chipped/Shredded  0
	Total Landscape Waste Rec 2001 tons per year 2002 tons per year 2003 tons per year 2003 Amounts U  Land Reclamation Daily Landfill Cover	2,015  ceived (tons): 2001, 2002  1,49  1,97  80  sed/Sold (cubic yards)  Composted  0  0	606  2 & 2003  4 8 1  Chipped/Shredded  0 0
	Total Landscape Waste Rec 2001 tons per year 2002 tons per year 2003 tons per year 2003 Amounts U  Land Reclamation Daily Landfill Cover Final Landfill Cover	2,015  ceived (tons): 2001, 2002  1,49 1,97 80  sed/Sold (cubic yards)  Composted  0 0 0	606  2 & 2003  4  8  1  Chipped/Shredded  0 0 0
2003	Total Landscape Waste Rec 2001 tons per year 2002 tons per year 2003 tons per year 2003 Amounts U  Land Reclamation Daily Landfill Cover Final Landfill Cover Landscaping	2,015  ceived (tons): 2001, 2002  1,49  1,97  80  ced/Sold (cubic yards)  Composted  0 0 0 2,319	606  2 & 2003  4 8 1  Chipped/Shredded  0 0 0 0
2003	Total Landscape Waste Rec 2001 tons per year 2002 tons per year 2003 tons per year 2003 Amounts U  Land Reclamation Daily Landfill Cover Final Landfill Cover	2,015  ceived (tons): 2001, 2002  1,49 1,97 80  sed/Sold (cubic yards)  Composted  0 0 0	606  2 & 2003  4  8  1  Chipped/Shredded  0 0 0
2003	Total Landscape Waste Rec 2001 tons per year 2002 tons per year 2003 tons per year 2003 Amounts U  Land Reclamation Daily Landfill Cover Final Landfill Cover Landscaping	2,015  ceived (tons): 2001, 2002  1,49  1,97  80  ced/Sold (cubic yards)  Composted  0 0 0 2,319	606  2 & 2003  4 8 1  Chipped/Shredded  0 0 0 0
2003	Total Landscape Waste Rec  2001 tons per year  2002 tons per year  2003 tons per year  2003 Amounts U  Land Reclamation  Daily Landfill Cover  Final Landfill Cover  Landscaping  lication at Agronomic Rates	2,015  ceived (tons): 2001, 2002  1,49  1,97  80  sed/Sold (cubic yards)  Composted  0 0 0 2,319 0	606  2 & 2003  4 8 1  Chipped/Shredded  0 0 0 0 0
2003	Total Landscape Waste Rec  2001 tons per year  2002 tons per year  2003 tons per year  2003 Amounts U  Land Reclamation  Daily Landfill Cover  Final Landfill Cover  Landscaping  dication at Agronomic Rates  Other	2,015  ceived (tons): 2001, 2002  1,49  1,97  80  sed/Sold (cubic yards)  Composted  0 0 0 2,319 0 0	606  2 & 2003  4 8 1  Chipped/Shredded  0 0 0 0 0 0 0
Land Appl	Total Landscape Waste Rec 2001 tons per year 2002 tons per year 2003 tons per year 2003 Amounts U  Land Reclamation Daily Landfill Cover Final Landfill Cover Landscaping lication at Agronomic Rates Other TOTAL	2,015  ceived (tons): 2001, 2002  1,49  1,97  80  ceived (cubic yards)  Composted  0 0 0 2,319 0 2,319 ontacts	606  2 & 2003  4 8 1  Chipped/Shredded  0 0 0 0 0 0 0
2003	Total Landscape Waste Rec 2001 tons per year 2002 tons per year 2003 tons per year 2003 Amounts U  Land Reclamation Daily Landfill Cover Final Landfill Cover Landscaping lication at Agronomic Rates Other TOTAL	2,015  ceived (tons): 2001, 2002  1,49 1,97 80  sed/Sold (cubic yards)  Composted 0 0 0 2,319 0 0 2,319	606  2 & 2003  4 8 1  Chipped/Shredded  0 0 0 0 0 0 0
Land App	Total Landscape Waste Rec  2001 tons per year  2002 tons per year  2003 tons per year  2003 Amounts U  Land Reclamation  Daily Landfill Cover  Final Landfill Cover  Landscaping dication at Agronomic Rates  Other  TOTAL	2,015  ceived (tons): 2001, 2002  1,49 1,97 80  sed/Sold (cubic yards)  Composted 0 0 2,319 0 2,319 0 2,319 ontacts Operator	606  2 & 2003  4 8 1  Chipped/Shredded  0 0 0 0 0 0 0
Land Appl	Total Landscape Waste Rec  2001 tons per year  2002 tons per year  2003 tons per year  2003 Amounts U  Land Reclamation  Daily Landfill Cover  Final Landfill Cover  Landscaping  dication at Agronomic Rates  Other  TOTAL  C	2,015  ceived (tons): 2001, 2002  1,49  1,97  80  ceived (cubic yards)  Composted  0 0 0 2,319 0 2,319 ontacts	606  2 & 2003  4 8 1  Chipped/Shredded  0 0 0 0 0 0 0
Land App	Total Landscape Waste Rec  2001 tons per year  2002 tons per year  2003 tons per year  2003 Amounts U  Land Reclamation  Daily Landfill Cover  Final Landfill Cover  Landscaping  lication at Agronomic Rates  Other  TOTAL  C	2,015  ceived (tons): 2001, 2002  1,49 1,97 80  sed/Sold (cubic yards)  Composted 0 0 2,319 0 2,319 0 2,319  ontacts Operator  DK Organics LLC	606  2 & 2003  4 8 1  Chipped/Shredded  0 0 0 0 0 0 0
Land Appl  Dwner  Village of Lak  Kent S. Street	Total Landscape Waste Rec  2001 tons per year  2002 tons per year  2003 tons per year  2003 Amounts U  Land Reclamation  Daily Landfill Cover  Final Landfill Cover  Landscaping lication at Agronomic Rates  Other  TOTAL  C  Ave.  60044	2,015  ceived (tons): 2001, 2002  1,49 1,97 80  sed/Sold (cubic yards)  Composted 0 0 2,319 0 2,319 0 2,319  ontacts Operator  DK Organics LLC Tom Scheidt	606  2 & 2003  4  8  1  Chipped/Shredded  0  0  0  0  0  0  0

McLean Blvd., South of Route 20 1-5980
1-5980
El.
Elgin Elgin
Ligin
S
0047
- 11-7-01*
EPA, Des Plaines Regional Office
,
s): 2001, 2002 & 2003
ves Brush
ds. cu. yds.
0 0
0 0
0 0
0
(cubic yards)
(**************************************
d Chipped/Shredded
d Chipped/Shredded 0
0
0
0 0 0
0 0 0 0
0 0 0 0 0
0 0 0 0
0 0 0 0 0
0 0 0 0 0
0 0 0 0 0 0 0
0 0 0 0 0 0 0
0 0 0 0 0 0 0 0

Green Or	ganics Inc.		
	County	Kendall	
	Municipality	Bristol	
	Location	1270 E. Beecher	
	Location 2	630-588-0993	g g
	Hours of operation	Mon Fri.: 7 a.m 4 p.m.;	Sat.: 7 a.m noon
	Waste accepted Owner	Grass, leaves, brush Aurora Blacktop Inc.**	
	Operator	Green Organics Inc.	
	Орегани	Green Organies me.	
	Facil	ity Facts	
	Identification number	0938010005	
	Date/Year Open - Date/Year Closed	1993 -	
	Permit Expires	1-1-07*	
	Facility Inspected By	Illinois EPA, Des Plaines Re	gional Office
*Permit modifie	ed and renewed on 2-22-02 for five more years.		-
	Landscape Waste Received	d (cu. yds): 2001, 2002 &	2003
	Grass	Leaves	Brush
	cu. yds.	cu. yds.	cu. yds.
2001	4,417	20,840	20,316
2002	24,273	54,655	80,719
2003	19,104	54,674	87,577
	Total Landscape Waste Rec	oived (tons): 2001 2002	8, 2003
	2001 tons per year	11,090	& 2003
	2001 tons per year 2002 tons per year	38,748	
	2002 tons per year	31,533	
	2003 tons per year	31,333	
	2003 Amounts Us	ed/Sold (cubic yards)	
	(	Composted	Chipped/Shredded
	Land Reclamation	0	0
	Daily Landfill Cover	0	0
	Final Landfill Cover	0	0
	Landscaping	51,107	0
Land Applic	ation at Agronomic Rates	0	0
	Other	0	0
	TOTAL	51,107	0

## **Contacts**

 Owner
 Operator

 Aurora Blacktop Inc.\*\*
 Green Organics

David Leifheit
1065 Sand Ave.

Montgomery, IL 60538

**2** 630-892-9389

Green Organics Inc.
Joe Mazza
290 S. Main Place
Carol Stream, IL 60188-2476

☎ 630-588-0993

\*\*Co-owner with Undesser Corporation, Richard Undesser, 10318 Galena Road, Bristol, IL 60512, 630-553-5841.

#### Harbor View Compost Facility #1 & #2\* (Inactive) County Cook Municipality Chicago Location 2000 E. 122nd St. Location **2** N/A N/A Hours of operation N/A Waste accepted Stony Island Reclamation Company Owner Operator Land and Lakes Yard Waste Reclamation, Inc.\*\* \*AKA Land and Lakes #3/Stony Northeast Facility. **Facility Facts Identification number** 0316000034 3-16-90 -Date/Year Open - Date/Year Closed **Permit Expires** 1-1-08\* **Facility Inspected By** Illinois EPA, Des Plaines Regional Office & Chicago Dept. of Environment \*Permit renewed for five more years on 1-29-03. Landscape Waste Received (cu. yds): 2001, 2002 & 2003 Grass Leaves **Brush** cu. yds. cu. yds. cu. yds. 2001 0 0 0 2002 0 0 0 0 0 0 2003 Total Landscape Waste Received (tons): 2001, 2002 & 2003 2001 tons per year 0 2002 tons per year 0 2003 tons per year 2003 Amounts Used/Sold (cubic yards) Composted Chipped/Shredded **Land Reclamation** 0 0 **Daily Landfill Cover** 0 **Final Landfill Cover** 0 0 0 0 Landscaping **Land Application at Agronomic Rates** 0 0 Other 0 0 **TOTAL** 0 0

## **Contacts**

## Owner Operator

Stony Island Reclamation Company James Cowhey Jr. 123 N. Northwest Highway, P.O. Box 778 Park Ridge, IL 60068

**2** 847-825-5000

Land and Lakes Yard Waste Reclamation, Inc.\*\*
James J. Cowhey, Jr.
123 N. Northwest Highway, P.O. Box 778
Park Ridge, IL 60068-0778

**2** 847-825-5000

<sup>\*\*</sup>A subsidiary of Land and Lakes Company.

	t Composting (Active)	G 1	
	County Municipality		
	Location		
	Location <b>1</b>		
	Hours of operation	MonFri.: 7:30 a.m 4	p.m.; Wed. extended to 7 p.m.; Sat
		Sun.: 10 a.m 4 p.m.	
	Waste accepted		
	Owner Operator		
*No longer accent	ts yard waste from other companies. Max		00 cu vds per vear
Tto longer decept	•	cility Facts	vo ed. yes. per year.
	Identification numbe	•	
	Date/Year Open - Date/Year Closed		
	Permit Expire		
			as Pagional Office
Dermit renewed	<b>Facility Inspected B</b> 5-11-04 for five more years	y Illinois EPA, Des Plaine	es Regional Office
1 chint renewed :	•	J (J-)- 2001 200	2 8 2002
	Landscape Waste Receiv	vea (cu. yas): 2001, 200 Leaves	Brush
	cu. yds.	cu. yds.	cu. yds.
2001	3,309	4,352	1,200
2002	2,677	3,427	1,200
2003	4,464	6,938	0
	<b>Total Landscape Waste R</b>		
	Total Landscape Waste R  2001 tons per year 2002 tons per year	r 2	<b>002 &amp; 2003</b> 2,374 ,936
	2001 tons per year	r 2 r 1	2,374
	2001 tons per yea 2002 tons per yea	r 2 r 1	.,374 ,936
	2001 tons per year 2002 tons per year 2003 tons per year	r 2 r 1	2,374 ,936 3
	2001 tons per year 2002 tons per year 2003 tons per year	r 2 r 1 r	2,374 ,936 3
	2001 tons per year 2002 tons per year 2003 tons per year	r 2 r 1 r Used/Sold (cubic yards)	3,374 ,936 3
	2001 tons per year 2002 tons per year 2003 tons per year 2003 Amounts	r 2 r 1 r Used/Sold (cubic yards) Composted	2,374 ,936 3 Chipped/Shredded
	2001 tons per year 2002 tons per year 2003 tons per year 2003 Amounts	r 2 r 1 r Used/Sold (cubic yards) Composted 0	2,374 ,936 3 Chipped/Shredded
	2001 tons per year 2002 tons per year 2003 tons per year 2003 Amounts  Land Reclamation Daily Landfill Cover Final Landfill Cover	Composted	2,374 ,936 3 Chipped/Shredded 0
Land Applicat	2001 tons per year 2002 tons per year 2003 tons per year 2003 tons per year 2003 Amounts  Land Reclamation Daily Landfill Cover Final Landfill Cover Landscaping	2 r 2 r 1 r 1 r 1 r 1 r 1 r 1 r 1 r 1 r	Chipped/Shredded  Chipped/Shredded  0 0 0 0
Land Applicat	2001 tons per year 2002 tons per year 2003 tons per year 2003 Amounts  Land Reclamation Daily Landfill Cover Final Landfill Cover Landscaping tion at Agronomic Rates	r 2 r 1 r Used/Sold (cubic yards) Composted 0 1,500 0 2,500 0	Chipped/Shredded  Chipped/Shredded  0  0  0  0  0
Land Applicat	2001 tons per year 2002 tons per year 2003 tons per year 2003 Amounts  Land Reclamation Daily Landfill Cover Final Landfill Cover Landscaping tion at Agronomic Rates Other	Composted   0   0   0   0   0   0   0   0   0	Chipped/Shredded  0 0 0 0 0 0 0 0
Land Applicat	2001 tons per year 2002 tons per year 2003 tons per year 2003 Amounts  Land Reclamation Daily Landfill Cover Final Landfill Cover Landscaping tion at Agronomic Rates	r 2 r 1 r Used/Sold (cubic yards) Composted 0 1,500 0 2,500 0	Chipped/Shredded  Chipped/Shredded  0  0  0  0  0
Land Applicat	2001 tons per year 2002 tons per year 2003 tons per year 2003 Amounts  Land Reclamation Daily Landfill Cover Final Landfill Cover Landscaping tion at Agronomic Rates Other TOTAL	Composted	Chipped/Shredded  Chipped/Shredded  0  0  0  0  0  0  0
	2001 tons per year 2002 tons per year 2003 tons per year 2003 Amounts  Land Reclamation Daily Landfill Cover Final Landfill Cover Landscaping tion at Agronomic Rates Other TOTAL	r 2 r 1 r  Used/Sold (cubic yards)  Composted  0 1,500  0 2,500  0 4,000	Chipped/Shredded  Chipped/Shredded  0  0  0  0  0  0  0
Owner	2001 tons per year 2002 tons per year 2003 tons per year 2003 Amounts  Land Reclamation Daily Landfill Cover Final Landfill Cover Landscaping tion at Agronomic Rates Other TOTAL	Contacts   Operator   Cortacts   Operator   Cortacts   Operator   Operator	Chipped/Shredded  Chipped/Shredded  0  0  0  0  0  0  0
<b>Owner</b> Village of Hazel (	2001 tons per year 2002 tons per year 2003 tons per year 2003 Amounts  Land Reclamation Daily Landfill Cover Final Landfill Cover Landscaping tion at Agronomic Rates Other TOTAL	Used/Sold (cubic yards) Composted  0 1,500 0 2,500 0 4,000  Contacts Operator Village of Hazel Crest	Chipped/Shredded  0 0 0 0 0 0 0 0
Owner	2001 tons per year 2002 tons per year 2003 tons per year 2003 Amounts  Land Reclamation Daily Landfill Cover Final Landfill Cover Landscaping tion at Agronomic Rates Other TOTAL	Contacts   Operator   Cortacts   Operator   Cortacts   Operator   Operator	Chipped/Shredded  0 0 0 0 0 0 0 0
<b>Owner</b> Village of Hazel ( Robert L. Palmer	2001 tons per year 2002 tons per year 2003 tons per year 2003 Amounts  Land Reclamation Daily Landfill Cover Final Landfill Cover Landscaping tion at Agronomic Rates Other TOTAL	Used/Sold (cubic yards) Composted  0 1,500 0 2,500 0 4,000  Contacts Operator Village of Hazel Crest Timothy G. Fassnacht	Chipped/Shredded  0 0 0 0 0 0 0 0

Count	ty Cook	
Municipalit	- <u>J</u>	
Locatio		
Location 1	847-866-2966	
Hours of operatio		1.
Waste accepte		
Owne		
Operato  Maximum amounts accepted 10,000 cu. yds. per year.	or City of Evanston	
	acility Facts	
	•	
Identification number		
Date/Year Open - Date/Year Close		
Permit Expire	es 11-1-08*	
Facility Inspected B		Regional Office
Permit renewal approved on 11-20-03 for another five year	ars.	
Landscape Waste Recei	ived (cu. yds): 2001, 2002	& 2003
Grass	Leaves	Brush
cu. yds.	cu. yds.	cu. yds.
<b>2001</b> 1,107	6,000	0
<b>2002</b> 476	4,158	0
<b>2003</b> 1,371	6,000	0
2001 tons per yea		32
	2,1: ar 2,1:	32 90
2001 tons per yea 2002 tons per yea 2003 tons per yea	2,1: ar 2,1:	32 90
2001 tons per yea 2002 tons per yea 2003 tons per yea	2,1: nr 1,3: nr 2,2	32 90 11
2001 tons per yea 2002 tons per yea 2003 tons per yea	2,13	32 90 11
2001 tons per yea 2002 tons per yea 2003 tons per yea 2003 Amounts	Used/Sold (cubic yards) Composted	32 90 11 Chipped/Shredded
2001 tons per yea 2002 tons per yea 2003 tons per yea 2003 Amounts  Land Reclamation	Used/Sold (cubic yards)  Composted  0	32 90 11 Chipped/Shredded 0
2001 tons per yea 2002 tons per yea 2003 tons per yea 2003 Amounts  Land Reclamation Daily Landfill Cover Final Landfill Cover	Used/Sold (cubic yards) Composted 0 0 0	32 90 11 Chipped/Shredded 0 0
2001 tons per yea 2002 tons per yea 2003 tons per yea 2003 Amounts  Land Reclamation Daily Landfill Cover Final Landfill Cover Landscaping	Used/Sold (cubic yards)  Composted  0 0 7,371	32 90 11 Chipped/Shredded 0 0 0
2001 tons per year 2002 tons per year 2003 tons per year 2003 tons per year 2003 Amounts  Land Reclamation Daily Landfill Cover Final Landfill Cover Landscaping Land Application at Agronomic Rates	Used/Sold (cubic yards)  Composted  0  0  7,371  0	32 90 11 Chipped/Shredded 0 0 0
2001 tons per yea 2002 tons per yea 2003 tons per yea 2003 Amounts  Land Reclamation  Daily Landfill Cover  Final Landfill Cover  Landscaping  Land Application at Agronomic Rates  Other	Used/Sold (cubic yards)  Composted  0  0  7,371  0  0	32 90 11 Chipped/Shredded 0 0 0 0
2001 tons per yea 2002 tons per yea 2003 tons per yea 2003 Amounts  Land Reclamation Daily Landfill Cover Final Landfill Cover Landscaping Land Application at Agronomic Rates Other TOTAL	Used/Sold (cubic yards)  Composted  0 0 7,371 0 7,371	32 90 11 Chipped/Shredded 0 0 0
2001 tons per yea 2002 tons per yea 2003 tons per yea 2003 Amounts  Land Reclamation  Daily Landfill Cover  Final Landfill Cover  Landscaping  Land Application at Agronomic Rates  Other  TOTAL  Other is woodchips/firewood/wood logs given as 76,800 be	Used/Sold (cubic yards)  Composted  0  0  7,371  0  7,371  oard feet.	32 90 11 Chipped/Shredded 0 0 0 0
2001 tons per yea 2002 tons per yea 2003 tons per yea 2003 Amounts  Land Reclamation Daily Landfill Cover Final Landfill Cover Landscaping Land Application at Agronomic Rates Other TOTAL Other is woodchips/firewood/wood logs given as 76,800 bo	Used/Sold (cubic yards)  Composted  0 0 0 7,371 0 7,371 board feet.  Contacts	32 90 11 Chipped/Shredded 0 0 0 0
2001 tons per yea 2002 tons per yea 2003 tons per yea 2003 Amounts  Land Reclamation  Daily Landfill Cover  Final Landfill Cover  Landscaping  Land Application at Agronomic Rates  Other  TOTAL  Other is woodchips/firewood/wood logs given as 76,800 be	Used/Sold (cubic yards)  Composted  0  0  7,371  0  7,371  oard feet.	32 90 11 Chipped/Shredded 0 0 0 0
2001 tons per yea 2002 tons per yea 2003 tons per yea 2003 Amounts  Land Reclamation  Daily Landfill Cover Final Landfill Cover Landscaping  Land Application at Agronomic Rates  Other  TOTAL  Other is woodchips/firewood/wood logs given as 76,800 bother  Dwner  Eity of Evanston	Used/Sold (cubic yards)  Composted  0  0  7,371  0  7,371  pard feet.  Contacts  Operator  City of Evanston	32 90 11 Chipped/Shredded 0 0 0 0
2001 tons per yea 2002 tons per yea 2003 tons per yea 2003 Amounts  Land Reclamation  Daily Landfill Cover Final Landfill Cover Landscaping Land Application at Agronomic Rates  Other  TOTAL  Other is woodchips/firewood/wood logs given as 76,800 becomes  Dwner  City of Evanston David Jennings	Used/Sold (cubic yards)  Composted  0  0  7,371  0  7,371  bard feet.  Contacts  Operator  City of Evanston David Jennings	32 90 11 Chipped/Shredded 0 0 0 0
2001 tons per yea 2002 tons per yea 2003 tons per yea 2003 Amounts  Land Reclamation  Daily Landfill Cover  Final Landfill Cover  Landscaping  Land Application at Agronomic Rates  Other  TOTAL  Other is woodchips/firewood/wood logs given as 76,800 bother  Dwner  City of Evanston	Used/Sold (cubic yards)  Composted  0  0  7,371  0  7,371  pard feet.  Contacts  Operator  City of Evanston	32 90 11 Chipped/Shredded 0 0 0 0

<b>Joyce Farms Recycling Inc. (Activ</b>		
	unty Kankakee	
Municip	·	
Loca Locatio		
Hours of opera		.m.: Sat.: 6 a.m noon
Waste acce		
	wner Home Star Bank, Land	
Oper		Inc.
Maximum amounts accepted 170,000 cu. yds. per year		
	<b>Facility Facts</b>	
Identification nur	<b>nber</b> 0910355001	
Date/Year Open - Date/Year Cl	osed 9-12-00 -	
Permit Ex		
Facility Inspecte		es Regional Office & Kankakee County
Facility Inspecte	Health Dept.	es Regional Office & Rankakee County
	Tiourui Bept.	
I I W4- D-		2 8 2002
	ceived (cu. yds): 2001, 200	
Grass cu. yds.	Leaves cu. yds.	Brush cu. yds.
<b>2001</b> 22,700	48,900	30,400
2002 66,825	54,075	25,575
2002 00,823	34,073	43.373
2002 61.066	52 622	,
2003 61,966	53,632	50,648
		50,648
	53,632 e Received (tons): 2001, 20	50,648
	e Received (tons): 2001, 20	50,648
Total Landscape Wast	e Received (tons): 2001, 20 year 23	50,648 002 & 2003
Total Landscape Wast	e Received (tons): 2001, 20 year 23 year 41	50,648 002 & 2003 3,400
Total Landscape Wast 2001 tons per 2002 tons per	e Received (tons): 2001, 20 year 23 year 41	50,648 <b>002 &amp; 2003</b> 3,400 .,381
Total Landscape Waste 2001 tons per 2002 tons per 2003 tons per	e Received (tons): 2001, 20 year 23 year 41 year 43	50,648 <b>002 &amp; 2003</b> 3,400 ,381 3,109
Total Landscape Waste 2001 tons per 2002 tons per 2003 tons per	e Received (tons): 2001, 20 year 23 year 41 year 43 nts Used/Sold (cubic yards)	50,648 <b>002 &amp; 2003</b> 3,400 ,381 3,109
Total Landscape Waste 2001 tons per 2002 tons per 2003 tons per 2003 Amour	e Received (tons): 2001, 20 year 23 year 41 year 43 nts Used/Sold (cubic yards) Composted	50,648  002 & 2003  3,400  ,381  3,109  Chipped/Shredded
Total Landscape Waste  2001 tons per 2002 tons per 2003 tons per  2003 Amour  Land Reclamation	e Received (tons): 2001, 20 year 23 year 41 year 43 nts Used/Sold (cubic yards) Composted 0	50,648  002 & 2003  3,400 .,381 3,109  Chipped/Shredded  0
Total Landscape Waste  2001 tons per 2002 tons per 2003 tons per  2003 Amount  Land Reclamation  Daily Landfill Cover	e Received (tons): 2001, 20 year 23 year 41 year 43  tts Used/Sold (cubic yards) Composted 0 0	50,648  002 & 2003  3,400  3,381  3,109  Chipped/Shredded  0 0
Total Landscape Waste  2001 tons per 2002 tons per 2003 tons per  2003 Amour  Land Reclamation  Daily Landfill Cover  Final Landfill Cover	year 23 year 41 year 43  ts Used/Sold (cubic yards)  Composted  0 0 0	50,648  002 & 2003  3,400  ,381  3,109  Chipped/Shredded  0  0  0
Total Landscape Waste  2001 tons per 2002 tons per 2003 tons per  2003 Amount  Land Reclamation  Daily Landfill Cover	e Received (tons): 2001, 20 year 23 year 41 year 43  tts Used/Sold (cubic yards) Composted 0 0	50,648  002 & 2003  3,400  3,381  3,109  Chipped/Shredded  0 0
Total Landscape Waste  2001 tons per 2002 tons per 2003 tons per  2003 Amour  Land Reclamation  Daily Landfill Cover  Final Landfill Cover	year 23 year 41 year 43  ts Used/Sold (cubic yards)  Composted  0 0 0	50,648  002 & 2003  3,400  ,381  3,109  Chipped/Shredded  0  0  0
Total Landscape Waste  2001 tons per 2002 tons per 2003 tons per  2003 Amour  Land Reclamation Daily Landfill Cover Final Landfill Cover Landscaping	e Received (tons): 2001, 20 year 23 year 41 year 43  tts Used/Sold (cubic yards)  Composted  0 0 0 17,800	50,648  002 & 2003  3,400 .,381 3,109  Chipped/Shredded  0 0 0 0
Total Landscape Waste  2001 tons per 2002 tons per 2003 tons per  2003 Amount  Land Reclamation  Daily Landfill Cover  Final Landfill Cover  Landscaping  Land Application at Agronomic Rates	e Received (tons): 2001, 20 year 23 year 41 year 43  tts Used/Sold (cubic yards) Composted 0 0 17,800 5,200	50,648  50,648  50,648  6,381  8,109  Chipped/Shredded  0  0  0  0  0
Total Landscape Waste  2001 tons per 2002 tons per 2003 tons per  2003 Amour  Land Reclamation  Daily Landfill Cover  Final Landfill Cover  Landscaping  Land Application at Agronomic Rates  Other	e Received (tons): 2001, 20 year 23 year 41 year 43  tts Used/Sold (cubic yards)  Composted  0 0 0 17,800 5,200 0	50,648  002 & 2003  3,400 .,381 3,109  Chipped/Shredded  0 0 0 0 0 0 0
Total Landscape Waste  2001 tons per 2002 tons per 2003 tons per  2003 Amour  Land Reclamation  Daily Landfill Cover  Final Landfill Cover  Landscaping  Land Application at Agronomic Rates  Other	e Received (tons): 2001, 20 year 23 year 41 year 43  hts Used/Sold (cubic yards) Composted 0 0 17,800 5,200 0 23,000	50,648  002 & 2003  3,400 .,381 3,109  Chipped/Shredded  0 0 0 0 0 0 0
Total Landscape Waste  2001 tons per 2002 tons per 2003 tons per  2003 Amour  Land Reclamation Daily Landfill Cover Final Landfill Cover Landscaping Land Application at Agronomic Rates Other TOTAL	e Received (tons): 2001, 20 year 23 year 41 year 43  tts Used/Sold (cubic yards)  Composted  0 0 0 17,800 5,200 0	50,648  002 & 2003  3,400 .,381 3,109  Chipped/Shredded  0 0 0 0 0 0 0
Total Landscape Waste  2001 tons per 2002 tons per 2003 tons per  2003 Amour  Land Reclamation  Daily Landfill Cover  Final Landfill Cover  Landscaping  Land Application at Agronomic Rates  Other  TOTAL	e Received (tons): 2001, 20 year 23 year 41 year 43  tts Used/Sold (cubic yards)  Composted 0 0 0 17,800 5,200 0 23,000  Contacts Operator	50,648  002 & 2003  3,400  ,381  3,109  Chipped/Shredded  0  0  0  0  0  0  0  0
Total Landscape Waste  2001 tons per 2002 tons per 2003 tons per  2003 Amour  Land Reclamation  Daily Landfill Cover  Final Landfill Cover  Landscaping  Land Application at Agronomic Rates  Other  TOTAL  Owner  Home Star Bank, Land Trust #883	e Received (tons): 2001, 20 year	50,648  002 & 2003  3,400  ,381  3,109  Chipped/Shredded  0  0  0  0  0  0  0  0
Total Landscape Waste  2001 tons per 2002 tons per 2003 tons per  2003 Amour  Land Reclamation  Daily Landfill Cover  Final Landfill Cover  Landscaping  Land Application at Agronomic Rates  Other  TOTAL  Owner  Home Star Bank, Land Trust #883  Kathryn Fritz	e Received (tons): 2001, 20 year 23 year 41 year 43  tts Used/Sold (cubic yards)  Composted 0 0 0 17,800 5,200 0 23,000  Contacts Operator	50,648  002 & 2003  3,400  ,381  3,109  Chipped/Shredded  0  0  0  0  0  0  0  0
Total Landscape Waste  2001 tons per 2002 tons per 2003 tons per  2003 Amour  Land Reclamation  Daily Landfill Cover  Final Landfill Cover  Landscaping  Land Application at Agronomic Rates  Other	e Received (tons): 2001, 20 year	50,648  002 & 2003  3,400  ,381  3,109  Chipped/Shredded  0  0  0  0  0  0  0  0

#### Lake Bluff Municipal #2 Compost Facility (Active) County Lake Municipality Lake Bluff Location 664 Rockland Road Location **2** 847-234-5499 Mon. - Fri.: 7 a.m. - 5 p.m.; Sat.: 7 a.m. - noon Hours of operation Grass, leaves, brush\* Waste accepted Village of Lake Bluff Owner Operator DK Organics LLC \*For City of Lake Bluff residents only. New operator as of 5-1-03. Maximum amounts accepted 6,800 cu. yds. per year. **Facility Facts Identification number** 0970750002 Date/Year Open - Date/Year Closed 4-2-90 -**Permit Expires** 6-1-07\* **Facility Inspected By** Illinois EPA, Des Plaines Regional Office & Lake County Health Dept. \*Permit renewal approved 6-25-02 for five more years. Landscape Waste Received (cu. yds): 2001, 2002 & 2003 Leaves Grass **Brush** cu. yds. cu. yds. cu. yds. 2001 619 150 206 444 2002 1,331 0 694 1,945 231 2003 Total Landscape Waste Received (tons): 2001, 2002 & 2003 2001 tons per year 309 2002 tons per year 599 701 2003 tons per year 2003 Amounts Used/Sold (cubic yards) Composted Chipped/Shredded **Land Reclamation** 0 0 **Daily Landfill Cover** 0 **Final Landfill Cover** 0 0 400 0 Landscaping **Land Application at Agronomic Rates** 0 0 Other 0 0 **TOTAL** 400 0 **Contacts** Owner **Operator** Village of Lake Bluff **DK Organics LLC** Kent S. Street Tom Scheidt

725 N. Skokie Highway

Lake Bluff, IL 60044

**2** 847-234-5499

40 E. Center Ave.

**2** 847-234-0774

Lake Bluff, IL 60044

# **Lake Forest Recycling & Compost Center (Active)**

County	Lake
Municipality	Lake Forest
Location	Route 60; 1381 W. Kennedy Road
Location <b>2</b>	N/A
Hours of operation	Sun Sat.: 7 a.m 7 p.m.
Waste accepted	Grass, leaves, brush*
Owner	City of Lake Forest
Operator	DK Organics LLC

<sup>\*</sup>Maximum amounts accepted 20,000 cu. yds. per year. For City of Lake Forest residents only. New operator as of 5-1-03. Joint operation with the City.

Facility Facts		
Identification number	0970800005	
Date/Year Open - Date/Year Closed	1993 -	
Permit Expires	8-01-07*	
Facility Inspected By	Illinois EPA, Des Plaines Regional Office & Lake County	
	Health Dept.	

<sup>\*</sup>Permit renewed on 8-26-02 for five more years.

Landscape Waste Received (cu. yds): 2001, 2002 & 2003			
	Grass cu. vds.	Leaves cu. vds.	Brush cu. vds.
2001	3,862	6,401	2,991
2002	4,649	6,166	2,981
2003	6,434	6,226	3,911

Total Landscape Waste Received (tons): 2001, 2002 & 2003		
3,274		
3,540		
4,405		
	3,274 3,540	

2003 Amounts Used/Sold (cubic yards)			
Composted Chipped/Shredded			
Land Reclamation	0	0	
Daily Landfill Cover	0	0	
Final Landfill Cover	0	0	
Landscaping	5,184	0	
<b>Land Application at Agronomic Rates</b>	0	0	
Other	0	0	
TOTAL	5 184	0	

## **Contacts**

**Owner Operator** 

City of Lake Forest Tom Naatz 220 E. Deer Path Lake Forest, IL 60045 8 847-615-4218 DK Organics LLC Tom Scheidt 725 N. Skokie Highway Lake Bluff, IL 60044 8 847-234-5499

Cook	
Chicago	
1220 E. 138th St.	
708-720-5100	
	5:30 p.m.
	Vaste Reclamation. Inc.**
Dana and Bakes Tara W	aste rectamation, me.
ity Facts	
0316000005	
2-23-90 - IA*	
2-15-08	
Illinois EPA, Des Plaine	es Regional Office & Chicago Dept. of
Environment	
7-18-03 for five more year	s.
d (cu. yds): 2001, 200	2 & 2003
Leaves	Brush
cu. yds.	cu. yds.
0	0
0	0
0	0
eived (tons): 2001, 20	002 & 2003
· · · · ·	0
	0
4	,157
ed/Sold (cubic yards)	
Composted	Chipped/Shredded
Composted 0	Chipped/Shredded 0
0	0
0	0
0 0 0 0	0 0 0 0
0 0 0 0 0	0 0 0 0 0
0 0 0 0 0	0 0 0 0 0
0 0 0 0 0	0 0 0 0 0
0 0 0 0 0 0	0 0 0 0 0
0 0 0 0 0	0 0 0 0 0
0 0 0 0 0 0 0 0 ontacts	0 0 0 0 0 0 0
0 0 0 0 0 0 0 0 ontacts Operator Land and Lakes Yard Wa	0 0 0 0 0 0 0
0 0 0 0 0 0 0 0 ontacts	0 0 0 0 0 0 0 0
	Chicago 1220 E. 138th St. 708-720-5100  Mon Sat.: 5:30 a.m Grass, leaves, brush* MCM Land Co.** Land and Lakes Yard W  ity Facts 0316000005 2-23-90 - IA* 2-15-08 Illinois EPA, Des Plaine Environment 7-18-03 for five more year d (cu. yds): 2001, 200 Leaves cu. yds. 0 0 0 eived (tons): 2001, 200 4  ed/Sold (cubic yards)

R2.104 ❖ Nonhazardous Solid Waste Management and Landfill Capacity in Illinois: 2003

\*\*A subsidiary of Land and Lakes Company.

	County Lake	
	Municipality Deerfield	
	<b>Location</b> 21488 N. Milwa	ukee
	Location <b>2</b> 708-720-5100	
		0 a.m 5:30 p.m. rush, tree limbs***
W		onal Development Inc.
		Yard Waste Reclamation, Inc.**
*AKA Land and Lakes #5 Compost Facility.	***Maximum amounts accepted 384	4,000 cu. yds. per year.
	<b>Facility Facts</b>	
Identific	ation number 0978120004	
Date/Year Open - Date	e/Year Closed 4-2-90 -	
Pe	ermit Expires 11-1-07*	
Facility	Inspected By Illinois EPA, De Health Dept.	s Plaines Regional Office & Lake County
*Permit renewed on 12-16-02 for five more ye	ars.	
Landscape W	aste Received (cu. yds): 200	01, 2002 & 2003
Grass	Leaves	Brush
cu. yds.	cu. yds.	cu. yds.
<b>2001</b> 0	0	0
<b>2002</b> 0	0	0
2003 0	0	0
Components of waste stream were not itemize		
Total Landscap	e Waste Received (tons): 20	001, 2002 & 2003
	tons per year	32,145
	tons per year	27,662
	tons per year	28,562
Landscape waste components not itemized; us		
2003	Amounts Used/Sold (cubic	yards)
	Composted	Chipped/Shredded
Land Reclamation	0	0
Daily Landfill Cover	0	0
Final Landfill Cover	0	0
Landscaping	26,342	0
Land Application at Agronomic Rates	0	0
Other	0	728
TOTAL	26,342	728
Other classified as Woodchips.	,	
· · · · · · · · · · · · · · · · · · ·	Contacts	
Owner	Operator	

123 N. Northwest Highway, P.O. Box 778 Park Ridge, IL 60068

847-825-5000

\*\*A subsidiary of Land and Lakes Company.

123 N. Northwest Highway, P.O. Box 778

Park Ridge, IL 60068-0778

**2** 847-825-5000

	County	Will	
	Municipality		
	Location		
	Location <b>2</b>	708-720-5100	
	Hours of operation		
	Waste accepted		
	Owner Operator		sociation, Trust #2624-EG
*Maximum an	nounts accepted 256,000 cu. yds. per year.	Land and Lakes Tard was	the Reciamation, me.
		cility Facts	
	Identification number		
	Date/Year Open - Date/Year Closed		
	Permit Expires		
	Facility Inspected By		Regional Office & Will County Land
*Parmit rangy	ed on 12-16-02 for five more years.	Use Department, Waste Se	ervices Division
T CHINE TONG W		J ( J-) - 2001 2002	9 2002
	Landscape Waste Receiv	· · · · · · · · · · · · · · · · · · ·	
	Grass cu. yds.	Leaves cu. yds.	Brush cu. yds.
2001	0	()	()
2001	0	0	0
2002	0	0	0
	ste components not itemized.	<u> </u>	0
Landscape was	ste components not itemized.		
	Total Landscape Waste Re	eceived (tons): 2001, 200	2 & 2003
	Total Landscape Waste Ro 2001 tons per year	eceived (tons): 2001, 200	
		14,9	17
	2001 tons per year	14,9 15,9	17 59
	2001 tons per year 2002 tons per year	14,9 15,9	17 59
	2001 tons per year 2002 tons per year 2003 tons per year	14,9 15,9	17 59
	2001 tons per year 2002 tons per year 2003 tons per year	14,9 15,9 19,7	17 59
	2001 tons per year 2002 tons per year 2003 tons per year	14,9 15,9 19,7 Used/Sold (cubic yards)	17 59 99
	2001 tons per year 2002 tons per year 2003 tons per year 2003 Amounts U	14,9 15,9 19,7 Used/Sold (cubic yards) Composted	17 59 99 Chipped/Shredded
	2001 tons per year 2002 tons per year 2003 tons per year 2003 Amounts U  Land Reclamation Daily Landfill Cover	14,9 15,9 19,7 Used/Sold (cubic yards) Composted 0	17 59 99 Chipped/Shredded
	2001 tons per year 2002 tons per year 2003 tons per year 2003 Amounts U  Land Reclamation Daily Landfill Cover Final Landfill Cover	14,9 15,9 19,7  Used/Sold (cubic yards)  Composted 0 0 0	17 59 99  Chipped/Shredded  0 0 0
Land Apple	2001 tons per year 2002 tons per year 2003 tons per year 2003 Amounts U  Land Reclamation Daily Landfill Cover Final Landfill Cover Landscaping	14,9 15,9 19,7  Used/Sold (cubic yards)  Composted  0 0 0 18,695	Chipped/Shredded  0 0 0 0
Land Appl	2001 tons per year 2002 tons per year 2003 tons per year 2003 Amounts U  Land Reclamation Daily Landfill Cover Final Landfill Cover Landscaping ication at Agronomic Rates	14,9 15,9 19,7  Used/Sold (cubic yards)  Composted 0 0 0 18,695 0	17 59 99  Chipped/Shredded  0 0 0 0 0 0
Land Appl	2001 tons per year 2002 tons per year 2003 tons per year 2003 Amounts U  Land Reclamation Daily Landfill Cover Final Landfill Cover Landscaping ication at Agronomic Rates Other	14,9 15,9 19,7  Used/Sold (cubic yards)  Composted 0 0 0 18,695 0 0	Chipped/Shredded  0 0 0 0 0 0 0
Land Appl	2001 tons per year 2002 tons per year 2003 tons per year 2003 Amounts U  Land Reclamation Daily Landfill Cover Final Landfill Cover Landscaping ication at Agronomic Rates	14,9 15,9 19,7  Used/Sold (cubic yards)  Composted 0 0 0 18,695 0	17 59 99  Chipped/Shredded  0 0 0 0 0
Land Appl	2001 tons per year 2002 tons per year 2003 tons per year 2003 Amounts U  Land Reclamation Daily Landfill Cover Final Landfill Cover Landscaping fication at Agronomic Rates Other TOTAL	14,9 15,9 19,7  Used/Sold (cubic yards)  Composted 0 0 18,695 0 18,695	Chipped/Shredded  0 0 0 0 0 0 0
	2001 tons per year 2002 tons per year 2003 tons per year 2003 Amounts U  Land Reclamation Daily Landfill Cover Final Landfill Cover Landscaping fication at Agronomic Rates Other TOTAL	14,9 15,9 19,7  Used/Sold (cubic yards)  Composted 0 0 0 18,695 0 18,695  Contacts	Chipped/Shredded  0 0 0 0 0 0 0
Owner	2001 tons per year 2002 tons per year 2003 tons per year 2003 Amounts U  Land Reclamation Daily Landfill Cover Final Landfill Cover Landscaping fication at Agronomic Rates Other TOTAL	14,9 15,9 19,7  Used/Sold (cubic yards)  Composted 0 0 18,695 0 18,695  Contacts Operator	Chipped/Shredded  0 0 0 0 0 0 0 0 0
<b>Owner</b> LaSalle Bank 1	2001 tons per year 2002 tons per year 2003 tons per year 2003 Amounts U  Land Reclamation Daily Landfill Cover Final Landfill Cover Landscaping ication at Agronomic Rates Other TOTAL	14,9 15,9 19,7  Used/Sold (cubic yards)  Composted 0 0 18,695 0 18,695  Contacts Operator Land and Lakes Yard Wast	Chipped/Shredded  O  O  O  O  O  O  O  O  O  O  O  O  O
Owner  LaSalle Bank 1  Dorothy Denn	2001 tons per year 2002 tons per year 2003 tons per year 2003 Amounts U  Land Reclamation Daily Landfill Cover Final Landfill Cover Landscaping ication at Agronomic Rates Other TOTAL	14,9 15,9 19,7  Used/Sold (cubic yards)  Composted 0 0 18,695 0 18,695  Contacts Operator Land and Lakes Yard Wast James J. Cowhey, Jr.	Chipped/Shredded
Owner  LaSalle Bank 1  Dorothy Denn  2355 S. Arling	2001 tons per year 2002 tons per year 2003 tons per year 2003 Amounts U  Land Reclamation Daily Landfill Cover Final Landfill Cover Landscaping ication at Agronomic Rates Other TOTAL	14,9 15,9 19,7  Used/Sold (cubic yards)  Composted 0 0 18,695 0 18,695  Contacts Operator Land and Lakes Yard Wast	Chipped/Shredded  Chipped/Shredded  O  O  O  O  O  O  O  O  O  O  O  O  O

## \*\*A subsidiary of Land and Lakes Company.

Owner		Operator	
	Co	ontacts	
	TOTAL	0	0
	Other	0	0
Land Appli	cation at Agronomic Rates	0	0
	Landscaping	0	0
	Final Landfill Cover	0	0
	Daily Landfill Cover	0	0
	Land Reclamation	0	0
		Composted	Chipped/Shredded
	2003 Amounts Us	ed/Sold (cubic yards	s)
	2003 tons per year		U
	2002 tons per year		9,728
	2001 tons per year		7,964
	Total Landscape Waste Rec		
2003	0	0	0
2002	17,872	4,814	10,772
2001	25,612	27,733	14,482
	Grass cu. yds.	Leaves cu. yds.	Brush cu. vds.
	Landscape Waste Received		02 & 2003 Brush
zite coused de	•		n2 & 2002
Site ceased ac	cepting waste in Oct. 2002; Certificate of Closu	Health Dept.	
	Facility Inspected By		nes Regional Office & Lake County
	Permit Expires	N/A	
	Date/Year Open - Date/Year Closed	7-26-89 - 1-31-03*	
	Identification number	0971250014	
	Facil	ity Facts	
Also known a	s DK-Lenzini Compost Site.		
	Operator	DK Recycling Systems	s Inc.**
	Waste accepted Owner	Grass, leaves, brush MBL Development	
	Hours of operation	N/A	
	Location <b>T</b>	N/A	
	Location	30120 N. Skokie Hwy.	
	County Municipality	Lake Lake Bluff	

MBL Development L. Robert Lenzini 200 Industrial Drive Lincolnshire, IL 60069

**2** 847-634-9561

DK Recycling Systems Inc.\*\*
Thomas R. Scheidt
21 N. Skokie Hwy. 105
Lake Bluff, IL 60044
8847-234-5499

<sup>\*\*</sup>Company no longer exists.

County	Cook	
County  Municipality		
Location		
Location <b>2</b>	773-264-8508	
Hours of operation		
Waste accepted		
Owner		ste Reclamation Inc.**
Operator  AKA Land and Lakes/Dolton.	Land & Lakes Co.	
	cility Facts	
Identification number	·	
Date/Year Open - Date/Year Closed		k
Permit Expires		
Facility Inspected By	Illinois EPA, Des Plaine	s Regional Office
*Certificate of Closure issued 3-10-03.		
Landscape Waste Receiv	ved (cu. yds): 2001, 200	2 & 2003
Grass	Leaves	Brush
cu. yds.	cu. yds.	cu. yds.
<b>2001</b> 0	0	0
<b>2002</b> 0	0	0
<b>2003</b> 0	0	0
	0	0
	0	0
	· · · · · · · · · · · · · · · · · · ·	· · · · · · · · · · · · · · · · · · ·
fnactive in 2003.	eceived (tons): 2001, 20	· · · · · · · · · · · · · · · · · · ·
nactive in 2003.  Total Landscape Waste R	eceived (tons): 2001, 20	002 & 2003
Total Landscape Waste R  2001 tons per year	eceived (tons): 2001, 20	<b>002 &amp; 2003</b>
Total Landscape Waste R  2001 tons per year  2002 tons per year  2003 tons per year	eceived (tons): 2001, 20	002 & 2003
Total Landscape Waste R  2001 tons per year  2002 tons per year  2003 tons per year	eceived (tons): 2001, 20	002 & 2003
Total Landscape Waste R  2001 tons per year  2002 tons per year  2003 tons per year  2003 Amounts	eceived (tons): 2001, 20	002 & 2003 0 0 0 Chipped/Shredded
Total Landscape Waste R  2001 tons per year 2002 tons per year 2003 tons per year 2003 Amounts C  Land Reclamation	eceived (tons): 2001, 20  Used/Sold (cubic yards)  Composted	002 & 2003 0 0 0 Chipped/Shredded 0
Total Landscape Waste R  2001 tons per year  2002 tons per year  2003 tons per year  2003 Amounts b	eceived (tons): 2001, 20	002 & 2003 0 0 0 Chipped/Shredded
Total Landscape Waste R  2001 tons per year 2002 tons per year 2003 tons per year 2003 Amounts C  Land Reclamation	eceived (tons): 2001, 20  Used/Sold (cubic yards)  Composted	002 & 2003 0 0 0 Chipped/Shredded 0
Total Landscape Waste R  2001 tons per year 2002 tons per year 2003 tons per year 2003 Amounts to  Land Reclamation Daily Landfill Cover	ceceived (tons): 2001, 2001.  Used/Sold (cubic yards)  Composted  0 0	002 & 2003  0 0 0 Chipped/Shredded 0 0
Total Landscape Waste R  2001 tons per year 2002 tons per year 2003 tons per year 2003 Amounts  Land Reclamation Daily Landfill Cover Final Landfill Cover	ceceived (tons): 2001, 2	002 & 2003  0 0 0 Chipped/Shredded 0 0 0
Total Landscape Waste R  2001 tons per year 2002 tons per year 2003 tons per year 2003 Amounts  Land Reclamation Daily Landfill Cover Final Landfill Cover Landscaping	cecived (tons): 2001, 2001.  Used/Sold (cubic yards)  Composted  0 0 0 0	002 & 2003  0 0 0 Chipped/Shredded 0 0 0 0
Total Landscape Waste R  2001 tons per year  2002 tons per year  2003 tons per year  2003 Amounts l  Land Reclamation  Daily Landfill Cover  Final Landfill Cover  Landscaping  Land Application at Agronomic Rates  Other	Composted  0  0  0  0  0  0	002 & 2003  0 0 0 0 Chipped/Shredded 0 0 0 0
Total Landscape Waste R  2001 tons per year 2002 tons per year 2003 tons per year 2003 Amounts  Land Reclamation Daily Landfill Cover Final Landfill Cover Landscaping Land Application at Agronomic Rates	Composted  0 0 0 0 0 0 0 0	002 & 2003  0 0 0 Chipped/Shredded 0 0 0 0 0 0 0
Total Landscape Waste R  2001 tons per year 2002 tons per year 2003 tons per year 2003 Amounts  Land Reclamation Daily Landfill Cover Final Landfill Cover Landscaping Land Application at Agronomic Rates Other TOTAL	Composted  0 0 0 0 0 0 0 0	002 & 2003  0 0 0 Chipped/Shredded 0 0 0 0 0 0 0
Total Landscape Waste R  2001 tons per year 2002 tons per year 2003 tons per year 2003 Amounts  Land Reclamation Daily Landfill Cover Final Landfill Cover Landscaping Land Application at Agronomic Rates Other TOTAL	ceceived (tons): 2001, 2001.  Used/Sold (cubic yards)  Composted  0  0  0  0  0  0  0	002 & 2003  0 0 0 Chipped/Shredded 0 0 0 0 0 0 0
Total Landscape Waste R  2001 tons per year  2002 tons per year  2003 tons per year  2003 Amounts  Land Reclamation  Daily Landfill Cover  Final Landfill Cover  Landscaping  Land Application at Agronomic Rates  Other  TOTAL	ceceived (tons): 2001, 2001.  Used/Sold (cubic yards)  Composted  0  0  0  0  0  0  Contacts	002 & 2003  0 0 0 Chipped/Shredded 0 0 0 0 0 0 0
Total Landscape Waste R  2001 tons per year  2002 tons per year  2003 tons per year  2003 Amounts I  Land Reclamation  Daily Landfill Cover  Final Landfill Cover  Landscaping  Land Application at Agronomic Rates  Other  TOTAL	Contacts Operator	002 & 2003  0 0 0 Chipped/Shredded 0 0 0 0 0 0 0
Total Landscape Waste R  2001 tons per year  2002 tons per year  2003 tons per year  2003 Amounts I  Land Reclamation  Daily Landfill Cover  Final Landfill Cover  Landscaping  Land Application at Agronomic Rates  Other  TOTAL  Owner  Land & Lakes Yard Waste Reclamation Inc.**	Contacts Operator Land & Lakes Co.	002 & 2003  0 0 0 Chipped/Shredded 0 0 0 0 0 0 0 0

Junigiil	Drive-in Compost Facility		
	County	Kankakee	
	Municipality	Kankakee	
	Location Location	3200 E. Court Street 815-933-0472	
	Hours of operation	Mon Fri.: 7 a.m 3 p.m.	
	Waste accepted	Brush	
	Owner	City of Kankakee, Public Work	XS .
	Operator	City of Kankakee, Public Work	XS .
	Faci	lity Facts	
	Identification number	0918045001	
	Date/Year Open - Date/Year Closed	3-18-98 -	
	Permit Expires	3-01-08*	
	Facility Inspected By	Illinois EPA, Des Plaines Region Health Dept.	onal Office & Kankakee Coun
Permit was rei	newed on 4-29-03 for five more years.	Псин Верг.	
	·	ed (cu. yds): 2001, 2002 & 2	2003
	Grass	Leaves	Brush
•••	cu. yds.	cu. yds.	cu. yds.
2001	0	0	8,976
2002	0	0	14,334
2002	0	0	14,334 15,188
		0	15,188
	0	0	15,188
	Total Landscape Waste Re	ceived (tons): 2001, 2002 &	15,188
	Total Landscape Waste Rec 2001 tons per year	ceived (tons): 2001, 2002 &	15,188
	Total Landscape Waste Rec 2001 tons per year 2002 tons per year 2003 tons per year	ceived (tons): 2001, 2002 & 30 2,150 2,278	15,188
	Total Landscape Waste Rec 2001 tons per year 2002 tons per year 2003 tons per year	0 ceived (tons): 2001, 2002 & 30 2,150	15,188
	Total Landscape Waste Rec 2001 tons per year 2002 tons per year 2003 tons per year	0 ceived (tons): 2001, 2002 & 30 2,150 2,278 sed/Sold (cubic yards)	15,188
	Total Landscape Waste Rec 2001 tons per year 2002 tons per year 2003 tons per year 2003 Amounts U	0 ceived (tons): 2001, 2002 & 30 2,150 2,278 sed/Sold (cubic yards) Composted	15,188  2003  Chipped/Shredded
	Total Landscape Waste Rec 2001 tons per year 2002 tons per year 2003 tons per year 2003 Amounts U Land Reclamation	0 ceived (tons): 2001, 2002 & 30	15,188  2003  Chipped/Shredded 0
	Total Landscape Waste Rec 2001 tons per year 2002 tons per year 2003 tons per year 2003 Amounts U  Land Reclamation Daily Landfill Cover Final Landfill Cover	0 ceived (tons): 2001, 2002 & 30 2,150 2,278 sed/Sold (cubic yards) Composted 0 0	15,188  2003  Chipped/Shredded  0 0
2003	Total Landscape Waste Rec 2001 tons per year 2002 tons per year 2003 tons per year 2003 Amounts U  Land Reclamation Daily Landfill Cover Final Landfill Cover Landscaping	0  ceived (tons): 2001, 2002 & 30	15,188  2003  Chipped/Shredded  0 0 0
2003	Total Landscape Waste Rec 2001 tons per year 2002 tons per year 2003 tons per year 2003 Amounts U  Land Reclamation Daily Landfill Cover Final Landfill Cover Landscaping cation at Agronomic Rates	0  ceived (tons): 2001, 2002 & 30	15,188  2003  Chipped/Shredded  0 0 0 3,997 0
2003	Total Landscape Waste Rec 2001 tons per year 2002 tons per year 2003 tons per year 2003 Amounts U  Land Reclamation Daily Landfill Cover Final Landfill Cover Landscaping cation at Agronomic Rates Other	0  ceived (tons): 2001, 2002 & 30	15,188  Chipped/Shredded  0 0 0 3,997 0 0
2003	Total Landscape Waste Rec 2001 tons per year 2002 tons per year 2003 tons per year 2003 Amounts U  Land Reclamation Daily Landfill Cover Final Landfill Cover Landscaping cation at Agronomic Rates	0  ceived (tons): 2001, 2002 & 30	15,188  2003  Chipped/Shredded  0 0 0 3,997 0
Land Applie	Total Landscape Waste Rec 2001 tons per year 2002 tons per year 2003 tons per year 2003 Amounts U  Land Reclamation Daily Landfill Cover Final Landfill Cover Landscaping cation at Agronomic Rates Other TOTAL	0  ceived (tons): 2001, 2002 & 30	15,188  Chipped/Shredded  0 0 0 3,997 0 0
2003	Total Landscape Waste Rec 2001 tons per year 2002 tons per year 2003 tons per year 2003 Amounts U  Land Reclamation Daily Landfill Cover Final Landfill Cover Landscaping cation at Agronomic Rates Other TOTAL	0 ceived (tons): 2001, 2002 & 30 2,150 2,278 sed/Sold (cubic yards) Composted 0 0 0 0 0 0 0	15,188  Chipped/Shredded  0 0 0 3,997 0 0
Land Applie	Total Landscape Waste Rec 2001 tons per year 2002 tons per year 2003 tons per year 2003 Amounts U  Land Reclamation Daily Landfill Cover Final Landfill Cover Landscaping cation at Agronomic Rates Other TOTAL	ceived (tons): 2001, 2002 & 30 2,150 2,278  sed/Sold (cubic yards)  Composted 0 0 0 0 0 0 0 0 Contacts Operator City of Kankakee, Public Works	15,188  Chipped/Shredded  0 0 0 3,997 0 0 3,997
Land Applic  Owner  City of Kankak Leroy Smith	Total Landscape Waste Rec  2001 tons per year  2002 tons per year  2003 tons per year  2003 Amounts U  Land Reclamation  Daily Landfill Cover  Final Landfill Cover  Landscaping cation at Agronomic Rates  Other  TOTAL  C	ceived (tons): 2001, 2002 & 30 2,150 2,278  sed/Sold (cubic yards)  Composted 0 0 0 0 0 0 0 Contacts Operator City of Kankakee, Public Works Leroy Smith	15,188  Chipped/Shredded  0 0 0 3,997 0 0 3,997
Land Applic  Owner  City of Kankak	Total Landscape Waste Rec  2001 tons per year  2002 tons per year  2003 tons per year  2003 Amounts U  Land Reclamation  Daily Landfill Cover  Final Landfill Cover  Landscaping cation at Agronomic Rates  Other  TOTAL  C	ceived (tons): 2001, 2002 & 30 2,150 2,278  sed/Sold (cubic yards)  Composted 0 0 0 0 0 0 0 0 Contacts Operator City of Kankakee, Public Works	15,188  Chipped/Shredded  0 0 0 3,997 0 0 3,997

## **Thelen Sand & Gravel #1**

County	McHenry
Municipality	Antioch
Location	28955 W. Route 173-B
Location <b>2</b>	847-395-3313
Hours of operation	Mon Sat.: 6 a.m 6 p.m.
Waste accepted	Grass, leaves, brush, organics
Owner	Thelen Sand & Gravel
Operator	Thelen Sand & Gravel

Facili	ty Facts
Identification number	1114200001
Date/Year Open - Date/Year Closed	8-2-96 -
Permit Expires	4-1-05
Facility Inspected By	Illinois EPA, Des Plaines Regional Office & McHenry County Health Dept. &

Information on this fact sheet is for Site #1 only. Site #2, permit number 1997-055-DE/OP, issued 6-4-97, renewed 5-18-00, is inactive.

	Landscape Waste Received (cu. yds): 2001, 2002 & 2003			
	Grass cu. yds.	Leaves cu. yds.	Brush cu. yds.	
2001	75,807	50,093	11,845	
2002	61,730	68,900	10,485	
2003	84,179	48,116	8,807	

Total Landscape Waste Received (	tons): 2001, 2002 & 2003
2001 tons per year	43,778
2002 tons per year	40,045
2003 tons per year	44,616

## 2003 Amounts Used/Sold (cubic yards)

2003 Am	Junto Oscarbola (cubic yan	13)
	Composted	Chipped/Shredded
Land Reclamation	0	0
Daily Landfill Cover	0	0
Final Landfill Cover	0	0
Landscaping	35,730	0
Land Application at Agronomic Rates	0	0
Other	0	0
TOTAL	35,730	0

## **Contacts**

## **Owner Operator**

Thelen Sand & Gravel Steve Thelen 28955 W. Route 173-B Antioch, IL 60002 ☎ 847-395-3313 Thelen Sand & Gravel Steve Thelen 28955 W. Route 173-B Antioch, IL 60002 ☎ 847-395-3313

Van Drun			
	Count		
	Municipalit		
	Locatio		
	<b>Location</b>		
	Hours of operation		
	Waste accepte		
	Owne		
Maximum ame	Operato Operat	or Edward Van Drunen	
iviaxiiiiuiii aiiic		acility Facts	
		*	
	Identification number		
	Date/Year Open - Date/Year Close		
	Permit Expire	es 9-1-08*	
	Facility Inspected B	By Illinois EPA, Des Plaines Ro Health Dept.	egional Office & Kankakee Count
Permitted as a	compost facility on 9-29-03.		
	Landscape Waste Recei	ived (cu. yds): 2001, 2002 &	& 2003
	Grass	Leaves	Brush
	cu. yds.	cu. yds.	cu. yds.
2001	0	0	0
	U	U	U
	0	0	0
2002	0 0		0
2002	0 0	0 16,000 Received (tons): 2001, 2002 ar (ar (	0 0 0 8 & 2003
2002	0 0 Total Landscape Waste F 2001 tons per yea	0 16,000 Received (tons): 2001, 2002 ar (ar (	0 0 0 8 & 2003
2002	Total Landscape Waste I  2001 tons per yea 2002 tons per yea 2003 tons per yea	0 16,000 Received (tons): 2001, 2002 ar (ar (	0 0 0 8 & 2003
2002	Total Landscape Waste I  2001 tons per yea 2002 tons per yea 2003 tons per yea	0 16,000 Received (tons): 2001, 2002 ar (ar (ar 3,200	0 0 0 8 & 2003
2002	Total Landscape Waste I  2001 tons per yea 2002 tons per yea 2003 tons per yea	0 16,000  Received (tons): 2001, 2002  ar (ar (ar 3,200  Used/Sold (cubic yards)	0 0 0 8 & 2003
2002	Total Landscape Waste I  2001 tons per yea 2002 tons per yea 2003 tons per yea 2003 Amounts  Land Reclamation	0 16,000  Received (tons): 2001, 2002 ar (ar (ar 3,200  Used/Sold (cubic yards)  Composted	0 0 0 8 & 2003
2002	Total Landscape Waste F  2001 tons per yea 2002 tons per yea 2003 tons per yea 2003 Amounts  Land Reclamation Daily Landfill Cover	0 16,000  Received (tons): 2001, 2002 ar (ar 3,200  Used/Sold (cubic yards)  Composted 0	0 0 0 8 & 2003
2002	Total Landscape Waste F 2001 tons per yea 2002 tons per yea 2003 tons per yea 2003 Amounts  Land Reclamation Daily Landfill Cover Final Landfill Cover	0 16,000  Received (tons): 2001, 2002 ar (ar 3,200  Used/Sold (cubic yards)  Composted  0 0 0	0 0 0 8 & 2003
2002 2003	Total Landscape Waste F 2001 tons per yea 2002 tons per yea 2003 tons per yea 2003 Amounts  Land Reclamation Daily Landfill Cover Final Landfill Cover Landscaping	0 16,000  Received (tons): 2001, 2002  ar (ar 3,200  Used/Sold (cubic yards)  Composted  0 0 0 0	0 0 0 8 & 2003 0 0 Chipped/Shredded 0 0
2002 2003	Total Landscape Waste F 2001 tons per yea 2002 tons per yea 2003 tons per yea 2003 Amounts  Land Reclamation Daily Landfill Cover Final Landfill Cover Landscaping cation at Agronomic Rates	0 16,000  Received (tons): 2001, 2002  ar (ar 3,200  Used/Sold (cubic yards)  Composted  0 0 0 0 7,700	0 0 0 8 & 2003
2002 2003	Total Landscape Waste F 2001 tons per yea 2002 tons per yea 2003 tons per yea 2003 Amounts  Land Reclamation Daily Landfill Cover Final Landfill Cover Landscaping eation at Agronomic Rates Other	0 16,000  Received (tons): 2001, 2002 ar (ar 3,200  Used/Sold (cubic yards)  Composted  0 0 0 7,700 0	0 0 0 8 & 2003 0 0 Chipped/Shredded 0 0
2002 2003	Total Landscape Waste F 2001 tons per yea 2002 tons per yea 2003 tons per yea 2003 Amounts  Land Reclamation Daily Landfill Cover Final Landfill Cover Landscaping cation at Agronomic Rates	0 16,000  Received (tons): 2001, 2002  ar (ar 3,200  Used/Sold (cubic yards)  Composted  0 0 0 0 7,700	0 0 0 8 & 2003 0 0 Chipped/Shredded 0 0 0
2002 2003	Total Landscape Waste F 2001 tons per yea 2002 tons per yea 2003 tons per yea 2003 Amounts  Land Reclamation Daily Landfill Cover Final Landfill Cover Landscaping eation at Agronomic Rates Other	0 16,000  Received (tons): 2001, 2002 ar (ar 3,200  Used/Sold (cubic yards)  Composted  0 0 0 7,700 0	0 0 0 8 & 2003 0 0 Chipped/Shredded 0 0 0 0
2002 2003 Land Applic	Total Landscape Waste F 2001 tons per yea 2002 tons per yea 2003 tons per yea 2003 Amounts  Land Reclamation Daily Landfill Cover Final Landfill Cover Landscaping eation at Agronomic Rates Other	0 16,000  Received (tons): 2001, 2002  ar (ar 3,200  Used/Sold (cubic yards)  Composted  0 0 0 7,700 0 7,700	0 0 0 8 & 2003 0 0 Chipped/Shredded 0 0 0 0
2002 2003 Land Applic	Total Landscape Waste F  2001 tons per yea 2002 tons per yea 2003 tons per yea 2003 Amounts  Land Reclamation Daily Landfill Cover Final Landfill Cover Landscaping eation at Agronomic Rates Other TOTAL	0 16,000  Received (tons): 2001, 2002 ar (ar 3,200  Used/Sold (cubic yards)  Composted  0 0 0 7,700 0 7,700  Contacts Operator	0 0 0 8 & 2003 0 0 Chipped/Shredded 0 0 0 0
2002 2003  Land Applic  Dwner  Edward Van Dr	Total Landscape Waste F  2001 tons per yea 2002 tons per yea 2003 tons per yea 2003 Amounts  Land Reclamation Daily Landfill Cover Final Landfill Cover Landscaping eation at Agronomic Rates Other TOTAL	0 16,000  Received (tons): 2001, 2002 ar (ar 3,200  Used/Sold (cubic yards)  Composted  0 0 0 7,700 0 7,700  Contacts Operator Edward Van Drunen	0 0 0 8 & 2003 0 0 Chipped/Shredded 0 0 0 0
2002 2003	Total Landscape Waste F  2001 tons per yea 2002 tons per yea 2003 tons per yea 2003 Amounts  Land Reclamation Daily Landfill Cover Final Landfill Cover Landscaping eation at Agronomic Rates Other TOTAL	0 16,000  Received (tons): 2001, 2002 ar (ar 3,200  Used/Sold (cubic yards)  Composted  0 0 0 7,700 0 7,700  Contacts Operator	0 0 0 8 & 2003 0 0 Chipped/Shredded 0 0 0 0

Waukegan Landscape Waste Comp		
Cour		
Municipal		
Location Location		
Hours of operati		n m
Waste accept		7.III.
Owi	• • •	t. of Public Works
Opera	tor City of Waukegan, Dep	t. of Public Works
*Maximum amounts accepted 28,000 cu. yds. per year.		
I	Facility Facts	
Identification number	ber 0971905407	
Date/Year Open - Date/Year Clos	sed 4-28-03* -	
Permit Expi	res 4-1-08	
Facility Inspected	By Illinois EPA, Des Plaine	es Regional Office & Lake County
	Health Dept.	<u> </u>
*Permitted to open 4-28-03		
Landscape Waste Reco	eived (cu. yds): 2001, 200	02 & 2003
Grass	Leaves	Brush
cu. yds.	cu. yds.	cu. yds.
<b>2001</b> 0	0	0
<b>2002</b> 0	0	0
2002	U	0
2003 0  Total Landscape Waste	13,657  Received (tons): 2001, 2	002 & 2003
Total Landscape Waste  2001 tons per year 2002 tons per year	13,657  Received (tons): 2001, 2	002 & 2003 0
2003 0  Total Landscape Waste 2001 tons per year	13,657  Received (tons): 2001, 2	0 002 & 2003
Total Landscape Waste  2001 tons per ye 2002 tons per ye 2003 tons per ye	13,657  Received (tons): 2001, 2 ear ear	0 002 & 2003 0 0 2,731
Total Landscape Waste  2001 tons per ye 2002 tons per ye 2003 tons per ye	Received (tons): 2001, 2 ear ear ear  S Used/Sold (cubic yards)	0 002 & 2003 0 0 2,731
Total Landscape Waste  2001 tons per ye 2002 tons per ye 2003 tons per ye 2003 Amount	Received (tons): 2001, 2 ear ear ear  S Used/Sold (cubic yards) Composted	002 & 2003 0 0 0,731 Chipped/Shredded
Total Landscape Waste  2001 tons per ye 2002 tons per ye 2003 tons per ye 2003 Amount  Land Reclamation	Received (tons): 2001, 2	0 002 & 2003 0 0 2,731 Chipped/Shredded
Total Landscape Waste  2001 tons per ye 2002 tons per ye 2003 tons per ye 2003 Amount  Land Reclamation Daily Landfill Cover	Received (tons): 2001, 2 ear ear ear  S Used/Sold (cubic yards) Composted 0 0	0002 & 2003 0 0 0 0 0 0 0 0 0 0 0 0 0 0 0 0 0 0
Total Landscape Waste  2001 tons per ye 2002 tons per ye 2003 tons per ye 2003 Amount  Land Reclamation Daily Landfill Cover Final Landfill Cover	Received (tons): 2001, 2 ear ear ear  S Used/Sold (cubic yards)  Composted  0 0 0	0002 & 2003  0 0 0,731  Chipped/Shredded  0 0 0
Total Landscape Waste  2001 tons per ye 2002 tons per ye 2003 tons per ye 2003 Amount  Land Reclamation Daily Landfill Cover	Received (tons): 2001, 2 ear ear ear  S Used/Sold (cubic yards) Composted 0 0	0002 & 2003 0 0 0 0 0 0 0 0 0 0 0 0 0 0 0 0 0 0 0
Total Landscape Waste  2001 tons per ye 2002 tons per ye 2003 tons per ye 2003 Amount  Land Reclamation Daily Landfill Cover Final Landfill Cover	Received (tons): 2001, 2 ear ear ear  S Used/Sold (cubic yards)  Composted  0 0 0	0002 & 2003  0 0 0,731  Chipped/Shredded  0 0 0
Total Landscape Waste  2001 tons per ye 2002 tons per ye 2003 tons per ye 2003 Amount  Land Reclamation Daily Landfill Cover Final Landfill Cover Landscaping	Received (tons): 2001, 2	0 002 & 2003 0 0 0 2,731  Chipped/Shredded 0 0 0 0
Total Landscape Waste  2001 tons per ye 2002 tons per ye 2003 tons per ye 2003 Amount  Land Reclamation Daily Landfill Cover Final Landfill Cover Landscaping Land Application at Agronomic Rates	Received (tons): 2001, 2 ear ear ear  S Used/Sold (cubic yards)  Composted  0  0  4,380  0	0 002 & 2003 0 0 2,731  Chipped/Shredded 0 0 0 0 0
Total Landscape Waste  2001 tons per ye 2002 tons per ye 2003 tons per ye 2003 Amount  Land Reclamation Daily Landfill Cover Final Landfill Cover Landscaping Land Application at Agronomic Rates Other	Received (tons): 2001, 2 ear ear  S Used/Sold (cubic yards)  Composted  0  0  4,380  0  0	0 002 & 2003 0 0 0 0 0 0 0 0 0 Chipped/Shredded 0 0 0 0 0 0 0 0 0
Total Landscape Waste  2001 tons per ye 2002 tons per ye 2003 tons per ye 2003 Amount  Land Reclamation Daily Landfill Cover Final Landfill Cover Landscaping Land Application at Agronomic Rates Other	Received (tons): 2001, 2 ear ear  S Used/Sold (cubic yards)  Composted  0  0  4,380  0  0	0 002 & 2003 0 0 0 0 0 0 0 0 0 Chipped/Shredded 0 0 0 0 0 0 0 0 0
Total Landscape Waste  2001 tons per ye 2002 tons per ye 2003 tons per ye 2003 Amount  Land Reclamation Daily Landfill Cover Final Landfill Cover Landscaping Land Application at Agronomic Rates Other	13,657  Received (tons): 2001, 2 ear ear  S Used/Sold (cubic yards)  Composted  0 0 0 4,380 0 4,380	0 002 & 2003 0 0 0 0 0 0 0 0 0 0 Chipped/Shredded 0 0 0 0 0 0 0 0
Total Landscape Waste  2001 tons per ye 2002 tons per ye 2003 tons per ye 2003 Amount  Land Reclamation Daily Landfill Cover Final Landfill Cover Landscaping Land Application at Agronomic Rates Other TOTAL  Owner	Received (tons): 2001, 2 ear ear ear  S Used/Sold (cubic yards)  Composted  0  0  4,380  0  4,380  Contacts  Operator	0 002 & 2003 0 0 0 0 0 0 0 0 0 0 0 0 0 0 0 0 0 0
Total Landscape Waste  2001 tons per ye 2002 tons per ye 2003 tons per ye 2003 Amount  Land Reclamation Daily Landfill Cover Final Landfill Cover Landscaping Land Application at Agronomic Rates Other TOTAL  Owner  City of Waukegan, Dept. of Public Works	Received (tons): 2001, 2 ear ear ear  S Used/Sold (cubic yards)  Composted  0  0  4,380  0  4,380  Contacts  Operator  City of Waukegan, Dept.	0 002 & 2003 0 0 0 0 0 0 0 0 0 0 0 0 0 0 0 0 0 0
Total Landscape Waste  2001 tons per ye 2002 tons per ye 2003 tons per ye 2003 Amount  Land Reclamation Daily Landfill Cover Final Landfill Cover Landscaping Land Application at Agronomic Rates Other TOTAL  Owner  City of Waukegan, Dept. of Public Works Thomas Hagerty	Received (tons): 2001, 2 ear ear ear  S Used/Sold (cubic yards)  Composted  0  0  4,380  0  4,380  Contacts  Operator	0 002 & 2003 0 0 0 0 0 0 0 0 0 0 0 0 0 0 0 0 0 0
Total Landscape Waste  2001 tons per ye 2002 tons per ye 2003 tons per ye 2003 Amount  Land Reclamation Daily Landfill Cover Final Landfill Cover Landscaping Land Application at Agronomic Rates Other TOTAL	Received (tons): 2001, 2 ear ear ear  S Used/Sold (cubic yards)  Composted  0  0  4,380  0  4,380  Contacts  Operator  City of Waukegan, Dept. Thomas Hagerty	0 002 & 2003 0 0 0 0 0 0 0 0 0 0 0 0 0 0 0 0 0 0

	nch Composting Facility	227,11	
	County	Will	
	Municipality Location	Romeoville 1371 N. Joliet Road	
	Location 2	708-720-5100	
	Hours of operation	Mon Sat.: 5:30 a.m.	- 5:30 n m
	Waste accepted	Grass, leaves, brush, tre	
	Owner		Association, Trust #2624-EG
	Operator		Vaste Reclamation, Inc.**
Maximum amo	unts accepted 480,000 cu. yds. per year.		
	Faci	ility Facts	
	Identification number	1970100001	
	Date/Year Open - Date/Year Closed	7-28-89 -	
	Permit Expires	11-1-07*	
	Facility Inspected By	Illinois EPA, Des Plain Use Department, Waste	es Regional Office & Will County Land Services Division
Permit renewed	on 12-16-02 for five more years.	•	
	Landscape Waste Receive	ed (cu. yds): 2001, 20	02 & 2003
	Grass	Leaves	Brush
	cu. yds.	cu. yds.	cu. yds.
2001	0	0	0
2002	0	0	0
2003	0	0	0
Landscape waste	components not itemized.		
	Total Landscape Waste Re	ceived (tons): 2001, 2	002 & 2003
	2001 tons per year	14	4,917
	2002 tons per year	10	0,639
	2003 tons per year		6,600
	<b>T</b> V		
	2003 Amounts U	sed/Sold (cubic yards	)
		Composted	Chipped/Shredded
	Land Reclamation	0	0
	Daily Landfill Cover	0	0
	Final Landfill Cover	0	0
	Landscaping	6,232	0
	ation at Agronomic Rates	0	0
Land Applica			0
Land Applica	Other	0	U
Land Applica	Other TOTAL	6,232	0

Owner **Operator** 

LaSalle Bank National Association, Trust #2624-EG Dorothy Denning 2355 S. Arlington Heights Road

Arlington Heights, IL 60005 **2** 847-545-5480

\*\*A subsidiary of Land and Lakes Company.

Land and Lakes Yard Waste Reclamation, Inc.\*\* James J. Cowhey, Jr. 123 N. Northwest Highway, P.O. Box 778

Park Ridge, IL 60068-0778

**2** 847-825-5000

	County	Cook	
	Municipality	Winnetka	
	Location	1390 Willow Road	
	Location 🖀	847-234-5499	
Hou	rs of operation	Mon Fri.: 7 a.m 3:30	p.m.
, and the second	Waste accepted	Grass, leaves, brush ***	
	Owner	Village of Winnetka Publ	
Inactive 4-1-01 and throughout 2002 to 200	Operator Operator	Village of Winnetka Publ	
mactive 4-1-01 and unroughout 2002 to 200		ty Facts	s. per year.
Identifi	cation number	0313330001	
Date/Year Open - Da		2-26-90 - 4-1-01	
<del>-</del>	Permit Expires	4-1-08*	
	y Inspected By	Illinois EPA, Des Plaines	Regional Office
Permit renewed on 7-22-03	у шэрссса 25		8
Landscape V	Vaste Received	(cu. yds): 2001, 2002	& 2003
Grass		Leaves	Brush
cu. yds.		cu. yds.	cu. yds.
<b>2001</b> 0		154	154
<b>2002</b> 0		0	0
<b>2003</b> 0		0	0
/D / 17 1	117 4 D	. 1.4 ) 2001 204	2 2 202
200	pe Waste Rece 1 tons per year 2 tons per year	eived (tons): 2001, 200	02 & 2003 54 0
200 200	1 tons per year	eived (tons): 2001, 200	54
200 200 200	1 tons per year 2 tons per year 3 tons per year		54
200 200 200	1 tons per year 2 tons per year 3 tons per year  3 Amounts Use	ed/Sold (cubic yards)	54
200 200 200	1 tons per year 2 tons per year 3 tons per year  3 Amounts Use	ed/Sold (cubic yards)	54 0 0
200 200 200 200	1 tons per year 2 tons per year 3 tons per year 3 Amounts Use	ed/Sold (cubic yards)	54 0 0 Chipped/Shredded
200 200 200 200 Land Reclamation	1 tons per year 2 tons per year 3 tons per year 3 Amounts Use	ed/Sold (cubic yards) Composted 0	54 0 0 Chipped/Shredded 0
200 200 200 200 200  Land Reclamation Daily Landfill Cover Final Landfill Cover	1 tons per year 2 tons per year 3 tons per year 3 Amounts Use	ed/Sold (cubic yards) Composted 0 0	54 0 0 Chipped/Shredded 0 0
200 200 200 200 200  Land Reclamation Daily Landfill Cover Final Landfill Cover Landscaping	1 tons per year 2 tons per year 3 tons per year 3 Amounts Use	ed/Sold (cubic yards) Composted 0 0 0	54 0 0 0 Chipped/Shredded 0 0
200 200 200 200 200 200 200 200 Land Reclamation Daily Landfill Cover Final Landfill Cover Landscaping Land Application at Agronomic Rates	1 tons per year 2 tons per year 3 tons per year 3 Amounts Use	ed/Sold (cubic yards)  composted  0  0  0	54 0 0 0 Chipped/Shredded 0 0 0
200 200 200 200 200  Land Reclamation Daily Landfill Cover Final Landfill Cover Landscaping	1 tons per year 2 tons per year 3 tons per year 3 Amounts Use	ed/Sold (cubic yards)  composted  0 0 0 0	54 0 0 Chipped/Shredded 0 0 0 0
200 200 200 200 200 200 200  Land Reclamation Daily Landfill Cover Final Landfill Cover Landscaping Land Application at Agronomic Rates Other	1 tons per year 2 tons per year 3 tons per year 3 Amounts Use	ed/Sold (cubic yards) Composted  0 0 0 0 0 0	54 0 0 0 Chipped/Shredded 0 0 0 0
200 200 200 200 200 200  Land Reclamation Daily Landfill Cover Final Landfill Cover Landscaping Land Application at Agronomic Rates Other TOTAL	1 tons per year 2 tons per year 3 tons per year  3 Amounts Use	ed/Sold (cubic yards)  composted  0  0  0  0  0  0  0  on  ntacts	54 0 0 0 Chipped/Shredded 0 0 0 0
200 200 200 200 200 200 200  Land Reclamation Daily Landfill Cover Final Landfill Cover Landscaping Land Application at Agronomic Rates Other	1 tons per year 2 tons per year 3 tons per year  3 Amounts Use	ed/Sold (cubic yards)  composted  0  0  0  0  0  0  0	54 0 0 0 Chipped/Shredded 0 0 0 0
200 200 200 200 200 200 200 200  Land Reclamation Daily Landfill Cover Final Landfill Cover Landscaping Land Application at Agronomic Rates Other TOTAL  Owner  Village of Winnetka Public Works	1 tons per year 2 tons per year 3 tons per year  3 Amounts Use	ed/Sold (cubic yards)  Composted  0  0  0  0  0  0  0  variates  Operator  Village of Winnetka Public	54 0 0 0 Chipped/Shredded 0 0 0 0 0 0 0 0
200 200 200 200 200 200 200 200 200 200	1 tons per year 2 tons per year 3 tons per year  3 Amounts Use	ed/Sold (cubic yards)  Composted  0  0  0  0  0  0  0  village of Winnetka Public Steven M. Saunders	54 0 0 0 Chipped/Shredded 0 0 0 0 0 0 0 0
200 200 200 200 200 200 200 200 200 200	1 tons per year 2 tons per year 3 tons per year  3 Amounts Use	ed/Sold (cubic yards)  Composted  0  0  0  0  0  0  0  village of Winnetka Public Steven M. Saunders 510 Green Bay Road	54 0 0 0 Chipped/Shredded 0 0 0 0 0 0 0 0
200 200 200 200 200 200 200 200  Land Reclamation Daily Landfill Cover Final Landfill Cover Landscaping Land Application at Agronomic Rates Other TOTAL  Owner  Village of Winnetka Public Works teven M. Saunders	1 tons per year 2 tons per year 3 tons per year  3 Amounts Use	ed/Sold (cubic yards)  Composted  0  0  0  0  0  0  0  village of Winnetka Public Steven M. Saunders	54 0 0 0 Chipped/Shredded 0 0 0 0 0 0 0 0 0 0 0 0 0 0 0

**2** 847-501-6000 Ext. 3534

**☎** 847-501-6000 Ext. 3534

# **Region Three: Peoria/Quad Cities**

# Landfills Transfer Stations Compost Facilities

## **Put Waste in its Place**

Put waste in its place, So our world won't be a disgrace If we don't put it where it should be, No one could disagree, That our earth would be the worst place to be, There would be so many landfills, You would have to go to Dr. Phil's When there would be billions of dumps, You would break out in goose bumps, The smell would be so bad. You would absolutely turn mad, We would be living like a rat, But if you want to change all that, Start by reusing, recycling, and do reduce, There is no excuse, Not to try to use the three R's, And be one of the earth's saviors!!!

Kora Bestold - Oak Grove East School, Bartonville

2003-2004 Winner of Illinois EPA's School Poetry, Prose and Poster Contest for 5th and 6th graders

ANDFILLS IN REGION THREE ACCOUNTED FOR 26.7 PERCENT OF the more than 674.6 million gate cubic yards of capacity statewide on Jan. 1, 2004, the highest in the state.

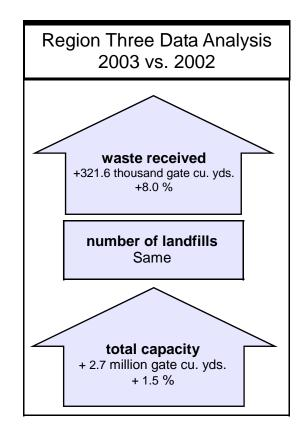
The State's largest landfill, Spoon Ridge Landfill, Fairview, housed 72.5 percent of the capacity in the region, translating to 19.3 percent of the capacity in the State. This landfill received a development permit for an expansion in December of 1997, yet reduced drastically the amount of waste accepted for the past six years. It ranked 50th in terms of wastes received in 2003, yet number one in the State in terms of remaining capacity since 1997. Solid waste planners say access by rail would be necessary to increase waste receipts at this site.

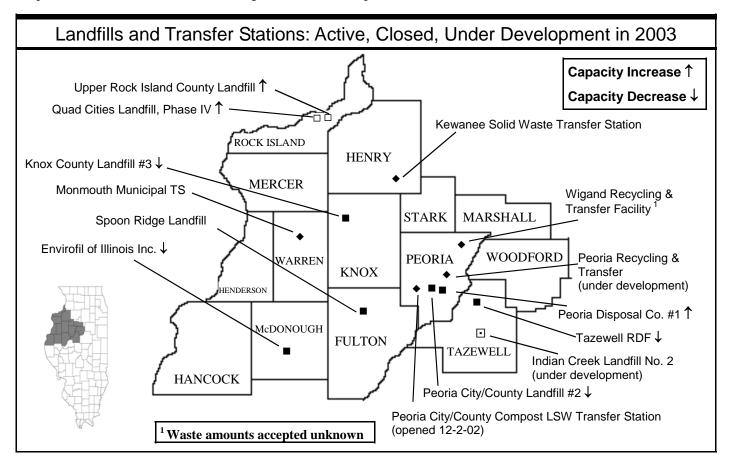
### Waste disposed increased eight percent

The Region's landfills reported accepting 4.3 million gate cubic yards of waste for disposal during 2003.

In Region Three, the amount of waste received in 2003 by eight landfills was up 321.6 thousand gate cubic yards from that received a year earlier, an 8.0 percent increase.

Upper Rock Island Co. Landfill and Tazewell Recycling Disposal Facility ranked 13th and 14th respectively in terms of waste disposed in 2003. No landfills in this region were on the top ten list.





# Region Three Solid Waste Statistics

Counties 14
Area (square miles) 8,170
Population (est.) 760,144

Landfill life expectancy
Years remaining 41 \*

Landfills
Active in 2003 8
Expansion in 2001 1
Open after 2002 8
Under Development
in 2003 1

Transfer Stations
Active in 2003 4
New in 2002 1
Under Development
in 2003 1

Compost facilities
Active in 2003 5

### **Indian Creek Landfill #2 under construction**

In Tazewell County, a landfill is under construction. Indian Creek Landfill #2 received a significant modification to its permit, in order to develop areas 2 and 3. This permit was approved on Nov. 26, 2003. Permit to operate granted on June 30, 2004.

Active landfills in the Region expect to remain open until the end of 2004, with the exception of Tazewell Recycling and Disposal, that proposes an August, 2004, closure.

Henry County Landfill #2, Atkinson, also received a significant modification permit on Jan. 16, 2004 to develop; this process includes a new liner and waste excavation along with a vertical and horizontal expansion. This site will have a specification page in the 18th annual report analyzing 2004 data.

### Permit application pending for expansion

A permit application received Illinois EPA approval to expand Envirofil of Illinois Landfill, Macomb, on April 20, 2004, but in 2003, this application was still under review.

### One hazardous waste landfill

Peoria Disposal Company's (PDC's) 74-acre facility in Peoria is unique. It was one of the state's two active, commercial hazardous waste landfills in 2003. CID Recycling and Disposal Facility #4, in Chicago, also holds a permit to accept hazardous waste. PDC #1 accepted waste from nine states other than Illinois in 2003.

### Landfills: Waste Accepted 2003; Remaining Capacities Jan. 1, 2004

			Wast	e	Capac	ity	Disp. Area	Close
	Municipality	County	Cu. Yds.	Rank	Cu. Yds.	Rank <sup>2</sup>	Acres	Year
Envirofil of Illinois Landfill Inc. *	Macomb	McDonough	291,823	36	582,000	42	53.08	2006
UD Indian Creek Landfill No. 2	Hopedale	Tazewell	0	N/A	0	N/A	36.27	2014
Knox County Landfill #3	Oneida	Knox	518,000	25	5,780,000	26	42	2015
Peoria City/County Landfill #2	Brimfield	Peoria	624,804	22	9,738,000	16	60	2019
Peoria Disposal Co. #1 *	Peoria	Peoria	141,584	44	744,000	39	74	2009
Quad Cities Landfill, Phase IV *	Milan	Rock Island	917,857	15	16,669,000	14	67.76	2020
Spoon Ridge Landfill	Fairview	Fulton	10	50	130,465,000	1	372	2047
Tazewell Recyc. and Disp. Facility <sup>3</sup>	East Peoria	Tazewell	921,317	14	530,000	43	84	2004
Upper Rock Island County Landfill *	East Moline	Rock Island	942,310	13	15,367,000	15	107.56	2019
Total			4,357,705		179,875,000			

<sup>\*</sup> Four landfills accepted out-of-state waste during 2003 totaling 858,732 gate cubic yards, or 19.7% of the region's total, from nine other states.

UD = Under Development

<sup>\*</sup>Total remaining capacity (from table below) divided by total waste accepted. Tells how long the region may be served by local landfills at current disposal rates, barring capacity adjustments, until capacity is depleted.

<sup>&</sup>lt;sup>1</sup> Standing among 50 landfills that accepted waste during 2003.

<sup>&</sup>lt;sup>2</sup> Standing among 49 landfills that reported capacity as of Jan. 1, 2004.

<sup>&</sup>lt;sup>3</sup> Site expects to close in August 2004.

### Spoon Ridge Landfill's capacity not readily accessible

The Agency granted Spoon Ridge Landfill, near Fairview, a permit in December, 1997, that allowed the facility's owner and operator to expand the disposal area from 80 to 372 acres, the total landfill area changed from 995 to 1,038 acres, and raise peak elevation from 813.5 to 915 feet. With a design capacity of 84.6 million airspace cubic yards, the facility has been the state's largest landfill for the past seven years.

Six months after December, 1997, the owners announced a change to temporarily close Spoon Ridge on June 30, 1998, as part of a nationwide effort to cut costs. The landfill owners said, in published reports, they would use the time to continue developing transfer stations and securing waste contracts that will eventually allow waste from greater Chicago area and southeastern Wisconsin to be transported to Spoon Ridge.

### **Delegated inspections performed in Tazewell County**

The Illinois EPA has delegated inspection authority to Tazewell County Health Department for duties usually performed by the Agency's field office, such as investigating all reports of open dumping and other land pollution incidents, and for inspecting the county's one active landfill; another proposed landfill and one compost facility.

### Transfer station activity up 55 percent with new opening

One that didn't voluntarily report in 2002, reported for 2003. One municipally owned and operated transfer station handled a little more than 10,000 gate tons of waste, a negligible amount compared to the municipal solid wastes landfilled in the Region during 2003. Amounts are underrepresented because another transfer station did not voluntarily report. A landscape waste transfer station, Peoria City/County Compost LSW Transfer Station, Brimfield, opened in December, 2002. Peoria Recycling and Transfer is under development in Peoria at the present time, and can now take recyclables but not waste.

Transfer Stations:	Waste Hai	ndled 20	003
	Municipality	County	Tons
Kewanee Solid Waste	Kewanee	Henry	10,050
Monmouth Municipal	Monmouth	Warren	2,175
Peoria City/Co. Comp. LSW TS	Brimfield	Peoria	3,400
UD Peoria Recycl. & Trans.	Peoria	Peoria	0
Wigand Recycl. & Trans. 1	Chillicothe	Peoria	0
Total			15,625
<sup>1</sup> Active, but waste amounts accepte UD = Under Development	ed unknown		

### **Questions and Complaints**

Illinois EPA Region Three personnel investigate reports of suspected illegal waste disposal, and inspect the Region's landfills, transfer stations and compost facilities, except in **Tazewell County**, where joint responsibility has been delegated to a local authority.

Questions or complaints concerning pollution control facilities, open dumping or other incidents should be directed to the office having jurisdiction over the site:

Illinois EPA

7620 N. University, Suite 201

Peoria, IL 61614 Phone: 309-693-5462 Fax: 309-693-5324

Tazewell County Health Department

21306 Illinois Route 9 Tremont, IL 61568-9252 Phone: 309-925-5511 Fax: 309-925-4381

# Peoria/Quad Cities Area takes in waste from nine other states in 2003

State	Aggented Dy
State	Accepted By
Arkansas	PDC #1
Indiana	PDC #1
Iowa	Three landfills
	(Envirofil of Illinois Inc.
	PDC #1
	Quad Cities LF, Phase IV)
Kentucky	PDC #1
Minnesota	PDC #1
Missouri	PDC #1
Nebraska	PDC #1
Tennessee	PDC #1
Wisconsin	Quad Cities LF, Phase IV

### Municipal Waste Management Plans

The Solid Waste Planning and Recycling Act requires all Illinois counties and the city of Chicago to develop, adopt and implement 20-year municipal waste management plans.

Plans include programs and recommendations to achieve solid waste management goals, which typically include waste reduction, recycling, incineration and landfilling as program options.

The law requires each plan to include a program designed to recycle 15 percent of municipal waste by the end of the third year of the program and 25 percent of municipal waste by the end of the fifth year, depending upon the availability of markets.

Every five years each plan must identify changes in planning areas, evaluate progress in plan implementation and, if necessary, revise plan recommendations and goals. The county also has the option of updating its solid waste generation rate. The plan is then submitted to the Illinois EPA for review and comment.

Five year plan updates have been adopted by all counties except for Hancock County. Ten year plan updates have been adopted by Henry, Peoria, Rock Island and Tazewell counties.

Questions concerning these plans and their availability should be directed to the appropriate local administrators listed in Appendix K of this report.

Details concerning Region Three landfills, transfer stations, and compost facilities follow on pages R3.5 through R3.26.

### Fifty-five percent of landscape waste handled at one site

The Peoria/Quad Cities region's compost facilities processed more than 23,407 gate tons of landscape wastes during 2003, just 1,000 less than the previous year. About 55 percent of the landscape waste handled in 2003, was managed at the compost facility located at Peoria City/County Landfill #1.

Compost Faciliti	es: Waste	Accepted 2	003
	Municipality	County	Tons
Knox County Landfill 1	Wataga	Knox	3,555
Monmouth Municipal <sup>1</sup>	Monmouth	Warren	2,810
Pekin Composting Facility <sup>2</sup>	Pekin	Tazewell	1,854
Peoria City/Co. LF #1 1	Brimfield	Peoria	12,761
Upper Rock Island County	East Moline	Rock Island	2,427
Total			23,407
<sup>1</sup> Permit renewed in 2003 or 20	04.		
<sup>2</sup> Permit renewal still under rev	iew.		

### Recycling rates range from 1.8 to 34.8 percent

While the Agency does not regulate recycling, it does survey recycling coordinators statewide. Those in Region Three reported recycling rates ranging from 1.8 to 34.8 percent. The regional recycling rate of 26.2 percent is viewed as the average rate for 2003. Only four counties did not report new data for 2003. ◆

Municipal Waste Recycled							
County	Estimated <u>Waste General</u> County Population Tons P						
Fulton	38,250	29,537	4.2	4,116	13.9		
Hancock	21,146	15,602	4.0	280	1.8		
Henderson 1 & 2	8,213	7,494	5.0	2,101	28.0		
Henry 1 & 2	51,020	32,589	3.5	3,842	11.8		
Knox <sup>1 &amp; 2</sup>	56,100	47,100	4.6	13,400	28.5		
Marshall 1	13,180	9,621	4.0	2,028	21.1		
McDonough <sup>1</sup>	32,913	8,429	1.4	2,934	34.8		
Mercer <sup>1</sup>	16,957	2,743	.9	663	24.2		
Peoria <sup>2</sup>	183,443	344,535	10.3	111,681	32.4		
Rock Island	149,374	228,990	8.4	59,224	25.9		
Stark <sup>1</sup>	6,332	3,467	3.0	347	10.0		
Tazewell	128,521	148,936	6.3	39,332	26.4		
Warren <sup>1</sup>	18,735	7,145	2.1	1,995	27.9		
Woodford	35,960	40,032	6.1	1,065	2.7		
Totals	760,144	926,220	6.7	243,008	26.2% <sup>3</sup>		

<sup>&</sup>lt;sup>1</sup> Has residential recycling ordinance.

<sup>&</sup>lt;sup>2</sup> Has commercial recycling ordinance.

<sup>&</sup>lt;sup>3</sup> Regional average.

Envirofil of Illinois Inc.	
County	McDonough
Municipality	Macomb
Location	13998 E. 1400th St., P.O. Box 375
Location <b>2</b>	309-836-2728
Hours of operation	MonSun.: 6 a.m 6 p.m.
Waste accepted	Municipal, nonhazardous special

\$30 per ton

Waste Management of Illinois Inc.\*\*
Waste Management of Illinois Inc.\*\*

Tipping fee

Owner

Operator

Identification number 1098100003  Design capacity, airspace cu.yds. 1,751,040  Total permitted landfill area, acres 156.1  Permitted disposal area, acres 53.08*  Highest permitted elevation, feet (msl) 744  Leachate monitoring stations 10  Groundwater monitoring wells 24	Facility Facts				
Total permitted landfill area, acres 156.1  Permitted disposal area, acres 53.08*  Highest permitted elevation, feet (msl) 744  Leachate monitoring stations 10	Identification number	1098100003			
Permitted disposal area, acres 53.08* Highest permitted elevation, feet (msl) 744  Leachate monitoring stations 10	Design capacity, airspace cu.yds.	1,751,040			
Highest permitted elevation, feet (msl) 744  Leachate monitoring stations 10	Total permitted landfill area, acres	156.1			
Leachate monitoring stations 10	Permitted disposal area, acres	53.08*			
	Highest permitted elevation, feet (msl)	744			
Groundwater monitoring wells 24	Leachate monitoring stations	10			
	Groundwater monitoring wells	24			
Methane collection system Utility landfill gas flare	Methane collection system	Utility landfill gas flare			
Years remaining, estimated by landfill 2	Years remaining, estimated by landfill	2			
Date/year to open Date/year to close 1974 - 2006	Date/year to open Date/year to close	1974 - 2006			

<sup>\*</sup>Permit approved on 4-20-04 for a 57 ac. horizontal expansion and a 19 ac. vertical expansion, adding 9.25 million cu. yds. of airspace.

### Waste Received: 2001, 2002, 2003

	TOTAL WASTE ACCEPTED O			OUT-OF-ST	ATE WASTE AC	CEPTED
	gate cu. yds	tons		gate cu/yds.	tons	% of total
2001	319,198	96,727	372	1,434	435	0
2002	285,788	86,602	333	1,252	379	0
2003	291,823	88,431	340	6	2	0
2001 State of	of Origin: Illinois, Iow	a 2002 State	of Origin: Illinois, India	na 2003 State	of Origin: Illino	is. Iowa

Remaining Capacities:	Jan. 1, 2003 and Jan. 1, 2004	

	,		
2003 certified gate cu. yds. (tons)	775,000	( 235,000)	
2004 certified gate cu. yds. (tons)	582,000	(176,000)	

Permit approved on 4-20-04 not included in certified capacity as of 1-1-04.

### **Audits and Inspections**

Solid Waste Mgt. Fees paid in 2003	\$110,880
LF Paid Local SW Fees to County/City	McDonough

Facility inspected by Illinois EPA, Peoria Regional Office

### **Contacts**

### **Owner**

Waste Management of Illinois Inc.\*\* 13998 E. 1400th St., P.O. Box 375

Macomb, IL 61455 Contact: Steve Harenberg

**2** 309-694-0295

### **Operator**

Waste Management of Illinois Inc.\*\* 13998 E. 1400th St., P.O. Box 375

\*\*A subsidiary of Waste Management of IL & Waste Management Inc. Midwest, 1001 Fannin, Suite 4000, Houston, TX 77002, 713-512-6200. Regional Office: Waste Management of Illinois Inc., 1411 Opus Place, Suite 400, Downers Grove, IL 60515, 630-724-8400.

### Indian Creek Landfill No. 2 (Under Development) County Tazewell Municipality Hopedale Location 24501 McMullen Rd. Location **2** 309-449-6864 Mon.-Sat.: 7 a.m. - 4 p.m. Hours of operation Waste accepted Municipal and nonhazardous special waste Tipping fee \$35 per ton Owner Tazewell County Landfill Inc.\*\* Tazewell County Landfill Inc.\*\* Operator \*\*New owner and operator as of 11-26-03 **Facility Facts** 1790305011 **Identification number** Design capacity, airspace cu.yds. 2,661,136 Total permitted landfill area, acres 216 36.27 Permitted disposal area, acres Highest permitted elevation, feet (msl) 656 (final cover) Leachate monitoring stations 3 **Groundwater monitoring wells** 13 Methane collection system No 10 Years remaining, estimated by landfill 7-1-04 - 2014\* Date/year to open -- Date/year to close \*Sig. Mod. to develop Area 2 and 3 approved 11-26-03. Permit to operate Phase A1 issued 6-30-04. Waste Received: 2001, 2002, 2003 TOTAL WASTE ACCEPTED OUT-OF-STATE WASTE ACCEPTED % of total tons/day gate cu. yds tons gate cu/yds. tons 0 0 0 0 0 2001 0 0 0 0 0 0 2002 0 0 0 0 0 0 2003 2001 State of Origin: N/A 2002 State of Origin: N/A 2003 State of Origin: N/A Remaining Capacities: Jan. 1, 2003 and Jan. 1, 2004 2003 certified gate cu. yds. (tons) (0)2004 certified gate cu. yds. (tons) 0 (0)Site was not asked to submit a landfill capacity certification form as of 1-1-04. **Audits and Inspections** Solid Waste Mgt. Fees paid in 2003 \$0

Tazewell LF Paid Local SW Fees to County/City

> Facility inspected by Illinois EPA, Peoria Regional Office & Tazewell County

Health Department

### **Contacts**

### Owner

Tazewell County Landfill Inc.\*\* 4700 W. Sterling Ave., P.O. Box 9071 Peoria, IL 61612-9071

Contact: Ron L. Edwards **2** 309-676-4893 Ext. 204

### **Operator**

Tazewell County Landfill Inc.\*\* 4700 W. Sterling Ave., P.O. Box 9071 Peoria, IL 61612-9071

Contact: Ron L. Edwards **2** 309-676-4893 Ext. 204

<sup>\*\*</sup>A separately incorporated affiliate of Peoria Disposal Company, 4700 N. Sterling Ave., P.O. Box 9071, Peoria, IL 61614, 309-676-4893.

	County Landfill		<u> </u>	***			
			County	Knox			
			nicipality	Oneida	) 1 0150 N1	. D.O. D 407	
			Location ation	309-375-67	Road 2150 North	1, P.O. BOX 407	
		Hours of o			5 a.m 6 p.m.		
			accepted			pecial, C & D de	hris
			pping fee	\$22.50 per		pecial, e & D de	0113
			Owner		ty Landfill Con	mittee	
			Operator		ty Landfill #3		
			- F		<u> </u>		
			Facility	y Facts			
		Identification	number	095816000	3		
	Design car	pacity, airspac	e cu.yds.	1,800,000			
		tted landfill ar		139.7			
		ted disposal ar		42*			
	Highest permitt			845			
		ate monitoring		1			
		water monitori		8			
		thane collection		Under deve	lopment		
	Years remainin			11	<u> </u>		
2.5 million	Date/year to op n in-place cu. yds. expans			1982 - 2013	)		
3.3 IIIIII0I	i iii-piace cu. yus. expans		Received:	2001 20	02 2003		
	TOTAL WA	ASTE ACCEPT		2001, 20	,	TE WASTE AC	CEDTED
	gate cu. yds	tons	tons/day	- <u>-</u>	te cu/yds.	tons	% of total
2001	403,940	122,406	471	8	656	199	0
2002	435,720	132,036	508		555	168	0
2003	518,000	156,970	604		0	0	0
	of Origin: Illinois, Iowa		of Origin: Illi	nois, Iowa		Origin: Illinois	
	Ren	naining Cap	acities: Ja	n. 1, 2003	and Jan. 1,	2004	_
	2003 certi	fied gate cu. yo	ds. (tons)	(	5,349,000	(1,9	24,000)
	2004 certi	fied gate cu. yo	ds. (tons)	4	5,780,000	(1,7	(52,000)
	C.19.1 XX		Audits and		ns		
	Solid Waste LF Paid Local SW F	Mgt. Fees paid		\$208,070 Knox			
T	The call is the second of the call is the second of the call is the second of the call is						
I	r raiu Locai Sw i	Facility insp		Illinois ED	A, Peoria Regio	nal Office	

### Contacts

### Owner

Knox County Landfill Committee Knox County Courthouse Galesburg, IL 61401 Contact: Larry Larson ☎ 309-341-0901

### **Operator**

Knox County Landfill #3 P.O. Box 407 Wataga, IL 61448 Contact: Greg Ingle ☎ 309-375-6795

### Peoria City/County Landfill #2 County Peoria Municipality Brimfield Location 11501 W. Cottonwood Road **Location** 309-565-4281 Mon.-Sat.: 5 a.m. - 6 p.m.; Holidays: 5 a.m. - 9 a.m. Hours of operation Waste accepted Municipal, nonhazardous special Tipping fee \$31 per ton Joint City and County of Peoria, Solid Waste Disposal Board Owner **Operator** Waste Management of Illinois Inc.\*\*

Facility Facts			
Identification number	1438165003		
Design capacity, airspace cu.yds.	7,477,800		
Total permitted landfill area, acres	99.6		
Permitted disposal area, acres	60		
Highest permitted elevation, feet (msl)	782		
Leachate monitoring stations	2		
Groundwater monitoring wells	9		
Methane collection system	Under construction		
Years remaining, estimated by landfill	16		
Date/year to open Date/year to close	3-9-98 - 2019		

### Waste Received: 2001, 2002, 2003

	TOTAL WASTE ACCEPTED		TED	OUT-OF-STATE WASTE ACCEPTED		EPTED
	gate cu. yds	tons	tons/day	gate cu/yds.	tons	% of total
2001	596,710	180,821	695	0	0	0
2002	596,422	180,734	695	0	0	0
2003	624,804	189,335	728	0	0	0
2001 State (	of Origin: Illinois only	2002 State o	f Origin: Illinois only	2003 State of C	rigin: Illinois only	

Remaining Capacities: .	Jan. 1, 2003 and Jan. 1, 20	04
2003 certified gate cu. yds. (tons)	10,135,000	(3,071,000)
2004 certified gate cu. yds. (tons)	9,738,000	(2,951,000)

Audits and	Audits and Inspections			
Solid Waste Mgt. Fees paid in 2003	\$351,728			
LF Paid Local SW Fees to County/City	Peoria			
Facility inspected by	Illinois EPA, Peoria Regional Office			

### **Contacts**

### Owner

Joint City and County of Peoria, Solid Waste Disposal Board 419 Fulton St., Room 307 Peoria, IL 61602

Contact: Stephen Van Winkle

**2** 309-494-8800

### **Operator**

Waste Management of Illinois Inc.\*\*
11501 W. Cottonwood Road
Brimfield, IL 61517
Contact: Steve Harenberg

☎ 309-565-4282

\*\*A subsidiary of Waste Management Inc. Midwest, 1001 Fannin, Suite 4000, Houston, TX 77002, 713-512-6200. Regional Office: Waste Management of Illinois Inc., 1411 Opus Place, Suite 400, Downers Grove, IL 60515, 630-724-8400.

### Peoria Disposal Co. Inc.

County	Peoria
Municipality	Peoria
Location	4349 W. Southport Road
Location <b>2</b>	309-676-4893 Ext. 204
Hours of operation	MonFri.: 7 a.m 3:30 p.m.
Waste accepted	Nonhazardous special, hazardous*
Tipping fee	\$100 per ton
Owner	Peoria Disposal Co.
Operator	Peoria Disposal Co.

\*Holds permit to accept hazardous waste.

### **Facility Facts**

	· ·
Identification number	1438120003
Design capacity, airspace cu.yds.	1,847,000
Total permitted landfill area, acres	90
Permitted disposal area, acres	74
Highest permitted elevation, feet (msl)	670
Leachate monitoring stations	9
Groundwater monitoring wells	26
Methane collection system	None
Years remaining, estimated by landfill	5
Date/year to open Date/year to close	1979 - 2009

### Waste Received: 2001, 2002, 2003

	TOTAL	WASTE ACCEP	TED	OUT-OF-ST	ATE WASTE A	CCEPTED
	gate cu. yds	tons	tons/day	gate cu/yds.	tons	% of total
2001	122,579	37,145	143	53,930	16,342	44
2002	139,075	42,144	162	64,549	19,560	46
2003	141,584	42,904	165	67,199	20,363	47

2001 State of Origin: Arkansas, Illinois, Indiana, Iowa, Kentucky, Minnesota, Missouri, Nebraska, Tennessee, Wisconsin 2002 State of Origin: Arkansas, Illinois, Indiana, Iowa, Kentucky, Minnesota, Missouri, Nebraska, Tennessee, Wisconsin 2003 State of Origin: Arkansas, Illinois, Indiana, Iowa, Kentucky, Minnesota, Missouri, Nebraska, Tennessee, Wisconsin

### Remaining Capacities: Jan. 1, 2003 and Jan. 1, 2004

2003 certified gate cu. yds. (tons)	724,000	( 219,000)
2004 certified gate cu. yds. (tons)	744,000	( 225,000)

### **Audits and Inspections**

Solid Waste Wigt. Fees paid in 2003 \$3,333	Solid	Waste Mgt.	Fees paid in 2003	\$5,355*
---	-------	------------	-------------------	----------

### LF Paid Local SW Fees to County/City Peoria

Facility inspected by Illinois EPA, Peoria Regional Office

### **Contacts**

### Owner

Peoria Disposal Co. 4700 N. Sterling Ave., P.O. Box 9071 Peoria, IL 61614

Contact: Ron L. Edwards 309-676-4893 Ext. 204

### **Operator**

Peoria Disposal Co.

4700 N. Sterling Ave., P.O. Box 9071

Peoria, IL 61614 Contact: Ron L. Edwards

<sup>\*</sup>Only 26 percent of the waste accepted was subject to the state surcharge.

### **Quad Cities Landfill, Phase IV**

County	Rock Island
Municipality	Milan
Location	13606 Knoxville Road
Location <b>2</b>	309-787-2303
Hours of operation	MonSat.: 5 a.m 6 p.m.
Waste accepted	Municipal, nonhazardous special
Tipping fee	\$11 per cubic yard
Owner	Millennium Waste Inc.
Operator	Millennium Waste Inc.

### **Facility Facts**

racin	ty Facts
Identification number	1610400018
Design capacity, airspace cu.yds.	7,544,900
Total permitted landfill area, acres	142.21
Permitted disposal area, acres	67.76
Highest permitted elevation, feet (msl)	825
Leachate monitoring stations	3
Groundwater monitoring wells	20
Methane collection system	Gas-to-energy
Years remaining, estimated by landfill	18*
Date/year to open Date/year to close	1983 - 2020
10 11 10 11 11	

<sup>\*</sup>Compaction ratio improved significantly and better engineering of the waste boundary has been documented. Permit renewed on 6-24-04.

### Waste Received: 2001, 2002, 2003

	TOTAL WASTE ACCEPTED		OUT-OF-STATE WASTE ACCEPTE		CCEPTED	
	gate cu. yds	tons	tons/day	gate cu/yds.	tons	% of total
2001	856,695	259,605	998	493,370	149,506	58
2002	877,625	265,947	1,023	434,075	131,538	49
2003	917,857	278,138	1,070	515,723	156,280	56

2001 State of Origin: Illinois, Iowa, Wisconsin 2002 State of Origin: Illinois, Iowa, Wisconsin 2003 State of Origin: Illinois, Iowa, Wisconsin

### Remaining Capacities: Jan. 1, 2003 and Jan. 1, 2004

2003 certified gate cu. yds. (tons)	11,986,000	(3,632,000)
2004 certified gate cu. vds. (tons)	16,669,000	(5,051,000)

### **Audits and Inspections**

Solid Waste Mgt. Fees paid in 2003	\$299,311
Paid Local SW Fees to County/City	Rock Island

Facility inspected by Illinois EPA, Peoria Regional Office

### **Contacts**

### Owner

Millennium Waste Inc. 13606 Knoxville Road Milan, IL 61264

 $\mathbf{LF}$ 

Contact: Dominic J. Remmes

**2** 309-787-2303

### **Operator**

Millennium Waste Inc. 13606 Knoxville Road Milan, IL 61264

Contact: Dominic J. Remmes

**2** 309-787-2303

### **Spoon Ridge Landfill** County Fulton Municipality Fairview Location Route 1, Highway 97 North **Location** 309-778-2787 Mon.-Sun.: 24 hours a day Hours of operation Municipal, nonhazardous special Waste accepted Tipping fee N/A

BFI Waste Systems of North America Inc.\*\*

BFI Waste Systems of North America Inc.\*\*

Owner

Operator

Identification number     0578080002       Design capacity, airspace cu.yds.     84,620,000       Total permitted landfill area, acres     1,038       Permitted disposal area, acres     372       Highest permitted elevation, feet (msl)     915       Leachate monitoring stations     19	Facil	ity Facts
Total permitted landfill area, acres 1,038  Permitted disposal area, acres 372  Highest permitted elevation, feet (msl) 915	Identification number	0578080002
Permitted disposal area, acres 372 Highest permitted elevation, feet (msl) 915	Design capacity, airspace cu.yds.	84,620,000
Highest permitted elevation, feet (msl) 915	Total permitted landfill area, acres	1,038
	Permitted disposal area, acres	372
Leachate monitoring stations 19	Highest permitted elevation, feet (msl)	915
	Leachate monitoring stations	19
Groundwater monitoring wells 32	Groundwater monitoring wells	32
Methane collection system None	Methane collection system	None
Years remaining, estimated by landfill 43*	Years remaining, estimated by landfill	43*
Date/year to open Date/year to close 5-31-93 - 2047	Date/year to open Date/year to close	5-31-93 - 2047

<sup>\*</sup>The site is operating in a diminished capacity, in response to unfavorable market conditions. Under fully operating conditions, the waste volume could be three million cu. yds. per year.

Waste Received: 2001, 2002, 2003
----------------------------------

				, ,		
	TOTAL WASTE ACCEPTED		ED	OUT-OF-STATE WASTE ACCEPTED		CEPTED
	gate cu. yds	tons	tons/day	gate cu/yds.	tons	% of total
2001	19	6		19	6	100
2002	13	4		13	4	100
2003	10	3		0	0	0
2001 0	CO : . TII! . T	2002 0	CO : . TII: . T	2002 0	. O	•

2001 State of Origin: Illinois, Iowa 2002 State of Origin: Illinois, Iowa 2003 State of Origin: Illinois only

### Remaining Capacities: Jan. 1, 2003 and Jan. 1, 2004

2003 certified gate cu. yds. (tons)	130,465,000	(39,535,000)
2004 certified gate cu. yds. (tons)	130,465,000	(39,535,000)

### **Audits and Inspections**

50	na waste M	gt. rees paid	1 In 2005	20
	al CW Eac	a to Coun	4/C:4	False

LF Paid Local SW Fees to County/City

Facility inspected by Illinois EPA, Peoria Regional Office

### **Contacts**

### Owner **Operator**

BFI Waste Systems of North America Inc.\*\* Route 1, Highway 97 North

Contact: Beau Harp **3**309-778-2787

BFI Waste Systems of North America Inc.\*\* Route 1, Highway 97 North Fairview, IL 61432 Fairview, IL 61432

> Contact: Beau Harp **3**309-778-2787

<sup>\*\*</sup>A subsidiary of Allied Waste Industries Inc., 15880 N. Greenway-Hayden Loop, Suite 100, Scottsdale, AZ 85260, 480-627-2700. Regional Office: 13832 S. Kostner, Crestwood, IL 60445, 708-824-3060.

### **Tazewell Recycling and Disposal Facility** County Tazewell Municipality East Peoria 3550 E. Washington St. Location **Location** 309-694-0295 Mon.-Sat.: 6 a.m. - 6 p.m. Hours of operation Waste accepted Municipal, nonhazardous special, liquids for solidification \$32.50 per ton Tipping fee Owner Waste Management of Illinois Inc.\*\* Operator Waste Management of Illinois Inc.\*\*

Facil	ity Facts
Identification number	1798060004
Design capacity, airspace cu.yds.	4,806,709
Total permitted landfill area, acres	154
Permitted disposal area, acres	84
Highest permitted elevation, feet (msl)	764.8
Leachate monitoring stations	2
Groundwater monitoring wells	20
Methane collection system	Gas-to-energy
Years remaining, estimated by landfill	<1
Date/year to open Date/year to close	1975 - 2004*
*Site expects to alone in August 2004	<del>-</del>

<sup>\*</sup>Site expects to close in August 2004.

### Waste Received: 2001, 2002, 2003

	TOTAL V	TOTAL WASTE ACCEPTED		OUT-OF-STATE WASTE ACCEPTED		
	gate cu. yds	tons	tons/day	gate cu/yds.	tons	% of total
2001	1,117,858	338,745	1,303	0	0	0
2002	774,567	234,717	903	0	0	0
2003	921,317	279,187	1,074	0	0	0
2001 State	of Origin: Illinois only	2002 State o	f Origin: Illinois only	2003 State of C	rigin: Illinois only	

Remaining Capacities: J	an. 1, 2003 and Jan. 1, 200	)4
2003 certified gate cu. yds. (tons)	1,395,000	( 423,000)
2004 contified gots on add (tons)	530,000	( 161 000)

Audits and Inspections			
Solid Waste Mgt. Fees paid in 2003	\$383,736		
LF Paid Local SW Fees to County/City	False		
Facility inspected by	Illinois EPA, Peoria Regional Office & Tazewell County		
	Health Department		

### **Contacts**

### Owner

### **Operator**

Waste Management of Illinois Inc.\*\*
3550 E. Washington St.
East Peoria, IL 61611
Contact: Steve Harenberg

309-694-0295

\*\*A subsidiary of Waste Management of IL & Waste Management Inc. Midwest, 1001 Fannin, Suite 4000, Houston, TX 77002, 713-512-6200. Regional Office: Waste Management of Illinois Inc., 1411 Opus Place, Suite 400, Downers Grove, IL 60515, 630-724-8400.

County	Rock Island
Municipality	East Moline
Location	17201 20th Ave. North
Location <b>2</b>	309-496-2396
Hours of operation	MonSat.: 6 a.m 6 p.m.
Waste accepted	Municipal, nonhazardous special
Tipping fee	\$34 per ton
Owner	Upper Rock Island County Landfill Inc.**
Operator	Upper Rock Island County Landfill Inc.**

Facility Facts	
Identification number	1618100014
Design capacity, airspace cu.yds.	11,079,400
Total permitted landfill area, acres	195*
Permitted disposal area, acres	107.56
Highest permitted elevation, feet (msl)	742
Leachate monitoring stations	10
Groundwater monitoring wells	15
Methane collection system	Gas-to-energy
Years remaining, estimated by landfill	16
Date/year to open Date/year to close	12-31-81 - 2019
*Permit Mod #34 approved operation of fill area for a 5.87 ac	cell on 2-9-04

<sup>\*</sup>Permit Mod. #34 approved operation of fill area for a 5.87 ac. cell on 2-9-04

### Waste Received: 2001, 2002, 2003

	TOTAL	WASTE ACCEP	TED	OUT-OF-ST	TATE WASTE A	CCEPTED
	gate cu. yds	tons	tons/day	gate cu/yds.	tons	% of total
2001	940,298	284,939	1,096	363,982	110,298	39
2002	926,911	280,882	1,080	337,082	102,146	36
2003	942,310	285,548	1,098	275,804	83,577	29

	2001 State of Origin: Illinois.	. Iowa 2002 State	of Origin: Illinois.	Iowa 2003 State	of Origin: Illinois, Iov	wa
--	---------------------------------	-------------------	----------------------	-----------------	--------------------------	----

# Remaining Capacities: Jan. 1, 2003 and Jan. 1, 2004 2003 certified gate cu. yds. (tons) 15,366,000 (4,656,000) 2004 certified gate cu. yds. (tons) 15,367,000 (4,657,000)

Audits and Inspections		
Solid Waste Mgt. Fees paid in 2003	\$396,423	
LF Paid Local SW Fees to County/City	Rock Island	
Facility inspected by	Illinois EPA, Peoria Regional Office	

### **Contacts**

### Owner

Upper Rock Island County Landfill Inc.\*\* 17201 20th Avenue North, P.O. Box 159 East Moline, IL 61244

### **Operator**

Upper Rock Island County Landfill Inc.\*\* 17201 20th Avenue North, P.O. Box 159

East Moline, IL 61244 Contact: Dave Geier ■ 309-496-2396

<sup>\*\*</sup>A subsidiary of Allied Waste Industries Inc., 15880 N. Greenway-Hayden Loop, Suite 100, Scottsdale, AZ 85260, 480-627-2700. Regional Office: 13832 S. Kostner, Crestwood, IL 60445, 708-824-3060.

	County	Henry
	Municipality	Kewanee
	Location	Fisher Avenue
	Location <b>2</b>	309-852-5286
	Hours of operation	Mon Sat.: 8 a.m 2 p.m.
	Waste accepted	Municipal, C & D debris
	Tipping fee	\$35.12/ton Jan June; \$36.27/ton July - Dec.
	Owner	City of Kewanee
	Operator	City of Kewanee
	Facili	ity Facts
	Identification number	0730650023
	Opened, year	1993
	Facility acreage	2.1
	Waste Received	: 2001, 2002, 2003
	Tons per year	Tons per day (average)
2001	8,500	34
2002	8,300	34
2003	10,050	41
2003	10,030	71
	Insp	ections
	Facility inspected by	Illinois EPA, Peoria Regional Office
	Co	ntacts
wner		Operator
City of Kewanee		City of Kewanee
Zin Cnoor		Kip Spear
rip Spear		401 E. Third St.
Kip Spear 101 E. Third St.		
		Kewanee, IL 61443  ☎ 309-852-2611

	County	Warren
	Municipality	Monmouth
	Location	836 186th Ave.
	Location 🖀	309-734-2515
	Hours of operation	Mon Fri.: 8 a.m 4 p.m.; Sat.: 8 a.m noon
	Waste accepted	Municipal
	Tipping fee	\$17.50/yd.(compacted), \$8.50/yd. (loose)
	Owner	City of Monmouth
	Operator	City of Monmouth
	Facili	ity Facts
	Identification number	1878080001
	Opened, year	1983
	Facility acreage	3.5
	Waste Received	1: 2001, 2002, 2003
	Tons per year	Tons per day (average)
2001	0	0
	1,755	7
2002	<u> </u>	9
2003	2,175	9
	Insp	pections
	Facility inspected by	Illinois EPA, Peoria Regional Office
	Со	ntacts
Owner		Operator
City of Monmouth		City of Monmouth
Andrew Jackson		Andrew Jackson
		100 E. Broadway
100 E. Broadway		M 4 H 61460
00 E. Broadway  Monmouth, IL 61462  ■ 309-734-2141		Monmouth, IL 61462   ☎ 309-734-2141

## Peoria City/County Compost LSW Transfer Station (New)

County	Peoria
Municipality	Brimfield
Location	Peoria City/County Landfill #2
Location <b>2</b>	N/A
Hours of operation	Mon Sat.: 6 a.m 7 p.m.
Waste accepted	Landscape waste only
Tipping fee	N/A
Owner	Joint City and County of Peoria Solid Waste Disposal Board
Operator	Waste Management of Illinois Inc.**

### **Facility Facts**

Identification number	1438165005
Opened, year	2002*
Facility acreage	1.4

\*Opened 12-2-02.

### Waste Received: 2001, 2002, 2003

	Tons per year	Tons per day (average)
2001	0	0
2002	0	0
2003	3,400	12

Tons per year and average tons per day not available for 2001 and 2002.

### Inspections

Facility inspected by Illinois EPA, Peoria Regional Office

### **Contacts**

### **Owner** Operator

Joint City and County of Peoria Solid Waste Disposal Board Steve Van Winkle

419 Fulton Peoria, IL 61602 **2** 309-494-8800 Waste Management of Illinois Inc.\*\*

Steve Harenberg 11501 W. Cottonwood Brimfield, IL 61517 **2** 309-565-4281

<sup>\*\*</sup>A subsidiary of Waste Management of IL & Waste Management Inc. Midwest, 1001 Fannin, Suite 4000, Houston, TX 77002, 713-512-6200. Regional Office: Waste Management of Illinois Inc., 1411 Opus Place, Suite 400, Downers Grove, IL 60515, 630-724-8400.

### **Peoria Recycling and Transfer (Under Development)**

County	Peoria	
Municipality	Peoria	
Location	4349 1/2 W. Southport Road B	
Location <b>2</b>	309-676-4893	
Hours of operation	Mon Fri.: 5 a.m 9 p.m., Sat.: 5 a.m 2 p.m.	
Waste accepted	Municipal, recyclables, landscape waste*	
Tipping fee	N/A	
Owner	Peoria Disposal Co.	
Operator	Peoria Disposal Co.	

<sup>\*</sup>Formerly Peoria Recycling & Transfer Facility Inc. before 11-17-03. \*\*\*Maximum volume = 1,200 tons MW; 300 tons recyclables; two tons LSW stored at any time.

### **Facility Facts**

Identification number	1438075007
Opened, year	UD*
Facility acreage	2.029
*D D '.' 17.26.00 G.'II	

<sup>\*</sup>Dev. Permit issued 7-26-00. Still not open as of June 2004.

### Waste Received: 2001, 2002, 2003

	Tons per year	Tons per day (average)
2001	0	0
2002	0	0
2003	0	0

### **Inspections**

Facility inspected by	Illinois EPA, Peoria Regional Office
-----------------------	--------------------------------------

### **Contacts**

### **Owner** Operator

Peoria Disposal Co. Ron Edwards 4700 N. Sterling Ave. Peoria, IL 61615 ☎ 309-676-4893 Peoria Disposal Co. Ron Edwards 4700 N. Sterling Ave. Peoria, IL 61615 309-676-4893

County	Peoria
Municipality	Chillicothe
Location	19908 N. Route 29
Location <b>2</b>	309-274-4589
Hours of operation	Mon Fri.: 5:30 a.m 6 p.m.; Sat. 7a.m 2p.m.
Waste accepted	Municipal, recyclables, landscape waste
Tipping fee	N/A
Owner	Wigand Disposal Co.**
Operator	Wigand Disposal Co.

Identification number	1430205031
Opened, year	1998
Facility acreage	2.1

### Waste Received: 2001, 2002, 2003

	Tons per year	Tons per day (average)
2001	0	0
2002	0	0
2003	0	0

Tons per year and average tons per day not available.

### **Inspections**

Illinois EPA, Peoria Regional Office Facility inspected by

### **Contacts**

### Owner

Wigand Disposal Co.\*\* Ron Edwards P.O. Box 9071

Peoria, IL 61612-9071

**2** 309-676-4893

Operator

Wigand Disposal Co. Ron Edwards P.O. Box 9071

Peoria, IL 61612-9071 **2** 309-676-4893

<sup>\*\*</sup>A subsidiary of Coulter Companies, P.O. Box 9071, Peoria, IL 61612-9071, 309-676-4893.

Envirofil Compost Facility* (Inactive	2)	
County	McDonough	
Municipality	Macomb	
Location	13998 E. 1400th StA	
Location <b>2</b>	309-833-4779 N/A	
Hours of operation Waste accepted	N/A	
Owner	Environfil Inc.	
Operator	Environfil Inc.	
*Inactive , 2001-2003		
Fac	ility Facts	
Identification number	1098100003	
Date/Year Open - Date/Year Closed	3-19-90 -	
Permit Expires	7-23-03	
Facility Inspected By	Illinois EPA, Peoria Regi	ional Office
Permit expired.		
Landscape Waste Receive	ed (cu. yds): 2001, 2002	2 & 2003
Grass	Leaves	Brush
cu. yds.	cu. yds.	cu. yds.
<b>2001</b> 0	0	0
<b>2002</b> 0	0	0
<b>2003</b> 0	0	
2003	U	0
2003	0	0
Total Landscape Waste Re		<u> </u>
Total Landscape Waste Re		· · · · · · · · · · · · · · · · · · ·
		02 & 2003
Total Landscape Waste Re 2001 tons per year		<b>02 &amp; 2003</b>
Total Landscape Waste Re 2001 tons per year 2002 tons per year		02 & 2003 0 0
Total Landscape Waste Re  2001 tons per year  2002 tons per year  2003 tons per year		02 & 2003 0 0
Total Landscape Waste Re  2001 tons per year  2002 tons per year  2003 tons per year	ceived (tons): 2001, 20	02 & 2003 0 0
Total Landscape Waste Re  2001 tons per year  2002 tons per year  2003 tons per year	ceived (tons): 2001, 20	02 & 2003 0 0
Total Landscape Waste Re  2001 tons per year 2002 tons per year 2003 tons per year  2003 Amounts U  Land Reclamation	ceived (tons): 2001, 20  Sed/Sold (cubic yards)  Composted  0	02 & 2003 0 0 0 Chipped/Shredded
Total Landscape Waste Re  2001 tons per year 2002 tons per year 2003 tons per year  2003 Amounts U  Land Reclamation Daily Landfill Cover	ceived (tons): 2001, 20  Sed/Sold (cubic yards)  Composted  0 0	02 & 2003  0 0 0 Chipped/Shredded 0 0
Total Landscape Waste Re  2001 tons per year 2002 tons per year 2003 tons per year  2003 Amounts U  Land Reclamation  Daily Landfill Cover  Final Landfill Cover	ceived (tons): 2001, 20  [sed/Sold (cubic yards)  Composted  0 0 0	02 & 2003  0 0 0 Chipped/Shredded 0 0 0
Total Landscape Waste Re  2001 tons per year 2002 tons per year 2003 tons per year  2003 Amounts U  Land Reclamation Daily Landfill Cover Final Landfill Cover Landscaping	ceived (tons): 2001, 20  Seed/Sold (cubic yards)  Composted  0  0  0	02 & 2003  0 0 0 Chipped/Shredded 0 0 0 0
Total Landscape Waste Re  2001 tons per year 2002 tons per year 2003 tons per year  2003 Amounts U  Land Reclamation Daily Landfill Cover Final Landfill Cover Landscaping Land Application at Agronomic Rates	ceived (tons): 2001, 20  Sed/Sold (cubic yards)  Composted  0 0 0 0	02 & 2003  0 0 0 0 Chipped/Shredded 0 0 0 0 0
Total Landscape Waste Re  2001 tons per year 2002 tons per year 2003 tons per year  2003 Amounts U  Land Reclamation  Daily Landfill Cover  Final Landfill Cover  Landscaping  Land Application at Agronomic Rates  Other	Ceived (tons): 2001, 20  Sed/Sold (cubic yards)  Composted  0  0  0  0  0	02 & 2003  0 0 0 0 Chipped/Shredded 0 0 0 0 0 0 0 0
Total Landscape Waste Re  2001 tons per year 2002 tons per year 2003 tons per year  2003 Amounts U  Land Reclamation Daily Landfill Cover Final Landfill Cover Landscaping Land Application at Agronomic Rates	ceived (tons): 2001, 20  Sed/Sold (cubic yards)  Composted  0 0 0 0	02 & 2003  0 0 0 0 Chipped/Shredded 0 0 0 0 0
Total Landscape Waste Re  2001 tons per year 2002 tons per year 2003 tons per year  2003 Amounts U  Land Reclamation Daily Landfill Cover Final Landfill Cover Landscaping Land Application at Agronomic Rates  Other TOTAL	ceived (tons): 2001, 20  Sed/Sold (cubic yards)  Composted  0  0  0  0  0  0	02 & 2003  0 0 0 Chipped/Shredded 0 0 0 0 0 0 0 0 0 0 0
Total Landscape Waste Re  2001 tons per year 2002 tons per year 2003 tons per year  2003 Amounts U  Land Reclamation Daily Landfill Cover Final Landfill Cover Landscaping Land Application at Agronomic Rates  Other TOTAL	ceived (tons): 2001, 20  Seed/Sold (cubic yards)  Composted  0  0  0  0  0  0  0  contacts	02 & 2003  0 0 0 Chipped/Shredded 0 0 0 0 0 0 0 0 0 0 0
Total Landscape Waste Re  2001 tons per year 2002 tons per year 2003 tons per year  2003 Amounts U  Land Reclamation Daily Landfill Cover Final Landfill Cover Landscaping Land Application at Agronomic Rates  Other TOTAL	ceived (tons): 2001, 20  Sed/Sold (cubic yards)  Composted  0  0  0  0  0  0	02 & 2003  0 0 0 Chipped/Shredded 0 0 0 0 0 0 0 0 0 0 0 0
Total Landscape Waste Re  2001 tons per year 2002 tons per year 2003 tons per year  2003 Amounts U  Land Reclamation Daily Landfill Cover Final Landfill Cover Landscaping Land Application at Agronomic Rates  Other TOTAL	ceived (tons): 2001, 20  Seed/Sold (cubic yards)  Composted  0  0  0  0  0  0  0  contacts	02 & 2003  0 0 0 Chipped/Shredded 0 0 0 0 0 0 0 0 0 0 0 0
Total Landscape Waste Re  2001 tons per year 2002 tons per year 2003 tons per year  2003 Amounts U  Land Reclamation  Daily Landfill Cover  Final Landfill Cover  Landscaping  Land Application at Agronomic Rates  Other  TOTAL  CO  Owner  Environfil Inc. Steve Harenberg	Composted  O  O  O  O  O  O  O  O  O  O  O  Stortacts  Operator  Environfil Inc. Steve Harenberg	02 & 2003  0 0 0 Chipped/Shredded 0 0 0 0 0 0 0 0 0 0 0 0
Total Landscape Waste Re  2001 tons per year 2002 tons per year 2003 tons per year  2003 Amounts U  Land Reclamation  Daily Landfill Cover  Final Landfill Cover  Landscaping  Land Application at Agronomic Rates  Other  TOTAL  CO  Owner  Environfil Inc. Steve Harenberg 13998 E. 1400th StA	Ceived (tons): 2001, 20  Seed/Sold (cubic yards)  Composted  0  0  0  0  0  contacts  Operator  Environfil Inc. Steve Harenberg 13998 E. 1400th StA	02 & 2003  0 0 0 Chipped/Shredded 0 0 0 0 0 0 0 0 0 0 0 0
Total Landscape Waste Re  2001 tons per year 2002 tons per year 2003 tons per year  2003 Amounts U  Land Reclamation  Daily Landfill Cover Final Landfill Cover Landscaping  Land Application at Agronomic Rates  Other  TOTAL  CO  Owner  Environfil Inc. Steve Harenberg	Composted  O  O  O  O  O  O  O  O  O  O  O  Stortacts  Operator  Environfil Inc. Steve Harenberg	02 & 2003  0 0 0 Chipped/Shredded 0 0 0 0 0 0 0 0 0 0 0 0

	Co	ounty Fulton	
	Municip		
		ation Route 97 & 95 B	
	Locatio	on 🖀 N/A	
	Hours of operation		
	Waste acce		
		wner Fulton County	V-d-D-nt
Inactive, 2001-20		rator Fulton County, Public	works Dept.
mactive, 2001-20	03.	<b>Facility Facts</b>	
	Identification nu		
	Date/Year Open - Date/Year C		
	Permit Ex		
	Facility Inspecte	ed By Illinois EPA, Peoria Re	gional Office
Certificate of Clos	sure issued 8-4-03.		<u> </u>
	Landscape Waste Re	eceived (cu. yds): 2001, 20	02 & 2003
	Grass	Leaves	Brush
2004	cu. yds.	cu. yds.	cu. yds.
2001	0	0	0
2002 2003	0	0	0
	Total I andscana Wast	te Received (tons): 2001, 2	002 & 2003
	_		0
	2001 tons per 2002 tons per		0
	2002 tons per 2003 tons per		0
	2005 tons per	<del>Jeur</del>	0
	2003 Amour	nts Used/Sold (cubic yards	)
		Composted	Chipped/Shredded
	Land Reclamation	0	0
	Daily Landfill Cover	0	0
	Final Landfill Cover	0	0
	Landscaping	0	0
Land Application	on at Agronomic Rates	0	0
	Other	0	0
	TOTAL	0	0
		Contacts	
Owner		Operator	
			. l D .
Fulton County		Fulton County, Public W	orks Dept.
•		Fulton County, Public W Samuel C. Swickard	orks Dept.
Fulton County 100 N. Main St. Lewistown, IL 61 <b>2</b> 309-647-0351	542		·

**2** 309-647-0351

Canton, IL 61520-3155 **2** 309-785-5123

<b>Enox County Landfill Compost Site</b> County	Knox	
<u>County</u> Municipality	Wataga	
Location	996 Knox Rd. 2150E	
Location 2	309-375-6795	
Hours of operation	Mon Fri.: 8 a.m 4 p.	.m.; Sat.: 8 a.m noon
Waste accepted	Landscape waste*	
Owner	Knox County Landfill C	
Operator Maximum amounts accepted 50,000 cu. yds. per year.	Knox County Landfill C	ommittee Dept.
	ility Facts	
Identification number	0950600001	
Date/Year Open - Date/Year Closed	4-10-90 -	
Permit Expires	10-1-08*	
Facility Inspected By	Illinois EPA, Peoria Reg	ional Office
Permit renewed on 11-26-03 for another five years.	-	
Landscape Waste Receive	ed (cu. yds): 2001, 200	2 & 2003
Grass	Leaves	Brush
cu. yds.	cu. yds.	cu. yds.
<b>2001</b> 0	0	0
<b>2002</b> 0	0	0
<b>2003</b> 0	0	0
andscape waste components not itemized.		
Total Landscape Waste Re	eceived (tons): 2001, 20	002 & 2003
2001 tons per year	3,	287
2002 tons per year		298
2003 tons per year	3,	.555
2003 Amounts I	Jsed/Sold (cubic yards)	
2003 Amounts C	Composted	Chipped/Shredded
Land Reclamation	0	0
	O .	0
Daily Landfill Cover	0	
<u> </u>	0	
Final Landfill Cover		0
Final Landfill Cover Landscaping	0 210 0	0
Final Landfill Cover  Landscaping  Land Application at Agronomic Rates	0 210 0 0	0 0 0
Final Landfill Cover  Landscaping  Land Application at Agronomic Rates  Other	0 210 0 0	0 0 0 0
Final Landfill Cover  Landscaping  Land Application at Agronomic Rates	0 210 0 0	0 0 0
Final Landfill Cover  Landscaping  Land Application at Agronomic Rates  Other  TOTAL	0 210 0 0	0 0 0 0
Final Landfill Cover  Landscaping  Land Application at Agronomic Rates  Other  TOTAL	0 210 0 0 0 0 210	0 0 0 0
Final Landfill Cover  Landscaping  Land Application at Agronomic Rates  Other  TOTAL	0 210 0 0 0 210 Contacts Operator	0 0 0 0 0
Final Landfill Cover  Landscaping  Land Application at Agronomic Rates  Other  TOTAL	0 210 0 0 0 0 210	0 0 0 0 0
Final Landfill Cover  Landscaping  Land Application at Agronomic Rates  Other  TOTAL  Owner  Cnox County Landfill Committee Dept.	0 210 0 0 0 210 210 Contacts Operator Knox County Landfill Co	0 0 0 0 0

	56-6818
pality Peoria ation 8412 W. Middle Road on 309-697-0963 or 309-25 ation N/A epted Grass, leaves, brush* wner Anna L. Pille rator LHF Compost Inc Now permitted as an organic was	56-6818
pality Peoria ation 8412 W. Middle Road on 309-697-0963 or 309-25 ation N/A epted Grass, leaves, brush* wner Anna L. Pille rator LHF Compost Inc Now permitted as an organic was	56-6818
ation N/A epted Grass, leaves, brush* wner Anna L. Pille rator LHF Compost Inc. Now permitted as an organic was	56-6818
ation N/A epted Grass, leaves, brush* wner Anna L. Pille rator LHF Compost Inc. Now permitted as an organic was	56-6818
wner Anna L. Pille rator LHF Compost Inc. Now permitted as an organic was	
wner Anna L. Pille rator LHF Compost Inc. Now permitted as an organic was	
rator LHF Compost Inc.  Now permitted as an organic was	
. Now permitted as an organic was	
	te compost facility
	to compose memory.
v	
losed 6-4-02 -	
pires 12-15-06*	
ed By Illinois EPA, Peoria Res	gional Office
	<del>-</del>
eceived (cu. vds): 2001, 200	2 & 2003
Leaves	Brush
cu. yds.	cu. yds.
0	0
5,075	465
0	0
te Received (tons): 2001, 20	002 & 2003
year	0
	,453
year	0
nts Used/Sold (cubic yards)	
Composted	Chipped/Shredded
0	0
0	0
0	0
0	0
0	0
0	0
0	0
Contacts	
Operator	
LHF Compost Inc.	
Paul Rosenbohm	
8412 W. Middle Rd.	
Peoria, IL 61547	
1	closed 6-4-02 - cpires 12-15-06* ed By Illinois EPA, Peoria Reg 03 to an organic compost facility. eccived (cu. yds): 2001, 200  Leaves cu. yds.  0 5,075  0  te Received (tons): 2001, 20  r year r year  1 r year  1 o  0  0  0  0  0  Composted  0  0  0  0  Contacts  Operator  LHF Compost Inc. Paul Rosenbohm 8412 W. Middle Rd.

**2** 309-697-0963

Monmout	th Municipal		
	County	Warren	
	Municipality		
	Location	836 186th Ave.	
	Location 🖀	309-734-4026	
	Hours of operation		30 p.m.; Sat.: 7:30 a.m 11:30 p.m
	Waste accepted		* *** 1
	Owner Operator		
Maximum am	ounts accepted 20,000 cu. yds. per year.	City of Moninouti, I uon	ic works
		cility Facts	
	Identification number	•	
	Date/Year Open - Date/Year Closed		
	Permit Expires	1-1-09*	
	Facility Inspected By	Illinois EPA, Peoria Reg	ional Office
Permit renewe	d 1-27-04.		
	Landscape Waste Receiv	red (cu. yds): 2001, 2002	2 & 2003
	Grass	Leaves	Brush
•••	cu. yds.	cu. yds.	cu. yds.
2001	2,780	2,998	4,073
2002	3,238	4,528	2,168
2003	4,111	4,070	2,342
2003	·		
2003	4,111  Total Landscape Waste Re	eceived (tons): 2001, 20	02 & 2003
2003	Total Landscape Waste Ro 2001 tons per year	eceived (tons): 2001, 20	<b>02 &amp; 2003</b> 323
2003	Total Landscape Waste Re 2001 tons per year 2002 tons per year	eceived (tons): 2001, 20 2, 2,	<b>02 &amp; 2003</b> 323 526
2003	Total Landscape Waste Ro 2001 tons per year	eceived (tons): 2001, 20 2, 2,	<b>02 &amp; 2003</b> 323
2003	Total Landscape Waste Ro 2001 tons per year 2002 tons per year 2003 tons per year	eceived (tons): 2001, 20 2, 2, 2, 2,	<b>02 &amp; 2003</b> 323 526
2003	Total Landscape Waste Ro 2001 tons per year 2002 tons per year 2003 tons per year	2, 2, 2, 2, Used/Sold (cubic yards)	<b>02 &amp; 2003</b> 323 526 810
2003	Total Landscape Waste Ro 2001 tons per year 2002 tons per year 2003 tons per year 2003 Amounts U	eceived (tons): 2001, 20  2, 2, 2, 2, Used/Sold (cubic yards) Composted	02 & 2003 323 526 810 Chipped/Shredded
2003	Total Landscape Waste Re 2001 tons per year 2002 tons per year 2003 tons per year 2003 Amounts U Land Reclamation	eceived (tons): 2001, 20  2, 2, 2, 2, Used/Sold (cubic yards) Composted 0	02 & 2003 323 526 810 Chipped/Shredded 0
2003	Total Landscape Waste Re 2001 tons per year 2002 tons per year 2003 tons per year 2003 Amounts U  Land Reclamation Daily Landfill Cover	eceived (tons): 2001, 20  2, 2, 2, 2, Used/Sold (cubic yards) Composted 0 0	02 & 2003 323 526 810  Chipped/Shredded 0 0
2003	Total Landscape Waste Re 2001 tons per year 2002 tons per year 2003 tons per year 2003 Amounts U Land Reclamation	2, 2, 2, 2, 2, 2, 2, 2, 2, 2, 2, 2, 2, 2	02 & 2003 323 526 810  Chipped/Shredded 0 0 0
	Total Landscape Waste Re 2001 tons per year 2002 tons per year 2003 tons per year 2003 Amounts U  Land Reclamation Daily Landfill Cover Final Landfill Cover Landscaping	eceived (tons): 2001, 20  2, 2, 2, 2, Used/Sold (cubic yards) Composted 0 0	02 & 2003 323 526 810  Chipped/Shredded 0 0
	Total Landscape Waste Re 2001 tons per year 2002 tons per year 2003 tons per year 2003 Amounts U  Land Reclamation Daily Landfill Cover Final Landfill Cover	2, 2, 2, 2, 2, 2, 2, 2, 2, 2, 2, 2, 2, 2	02 & 2003 323 526 810  Chipped/Shredded 0 0 0
	Total Landscape Waste Re 2001 tons per year 2002 tons per year 2003 tons per year 2003 Amounts U  Land Reclamation Daily Landfill Cover Final Landfill Cover Landscaping	2, 2, 2, 2, 2, 2, 2, 2, 2, 2, 2, 2, 2, 2	02 & 2003 323 526 810  Chipped/Shredded  0 0 0 140
	Total Landscape Waste Ro 2001 tons per year 2002 tons per year 2003 tons per year 2003 Amounts U  Land Reclamation Daily Landfill Cover Final Landfill Cover Landscaping cation at Agronomic Rates	2, 2, 2, 2, Used/Sold (cubic yards) Composted 0 0 289	02 & 2003 323 526 810  Chipped/Shredded 0 0 140 0
	Total Landscape Waste Re 2001 tons per year 2002 tons per year 2003 tons per year 2003 Amounts U  Land Reclamation Daily Landfill Cover Final Landfill Cover Landscaping cation at Agronomic Rates Other	2, 2, 2, 2, 2, 2, 2, 2, 2, 2, 2, 2, 2, 2	02 & 2003 323 526 810  Chipped/Shredded  0 0 140 0 0
Land Applic	Total Landscape Waste Re 2001 tons per year 2002 tons per year 2003 tons per year 2003 Amounts U  Land Reclamation Daily Landfill Cover Final Landfill Cover Landscaping cation at Agronomic Rates Other TOTAL	2, 2, 2, 2, 2, 2, 2, 2, 2, 2, 2, 2, 2, 2	02 & 2003 323 526 810  Chipped/Shredded  0 0 140 0 0
Land Applic	Total Landscape Waste Re 2001 tons per year 2002 tons per year 2003 tons per year 2003 Amounts U  Land Reclamation Daily Landfill Cover Final Landfill Cover Landscaping cation at Agronomic Rates Other TOTAL	2, 2, 2, 2, 2, 2, 2, 2, 2, 2, 2, 2, 2, 2	02 & 2003 323 526 810  Chipped/Shredded  0 0 140 0 0
Land Applic	Total Landscape Waste Re 2001 tons per year 2002 tons per year 2003 tons per year 2003 Amounts U  Land Reclamation Daily Landfill Cover Final Landfill Cover Landscaping cation at Agronomic Rates Other TOTAL	2, 2, 2, 2, 2, 2, 2, 2, 2, 2, 2, 2, 2, 2	02 & 2003 323 526 810  Chipped/Shredded  0 0 140 0 140
Land Application  Owner  City of Monmo Andrew Jackson	Total Landscape Waste Re  2001 tons per year  2002 tons per year  2003 tons per year  2003 Amounts U  Land Reclamation  Daily Landfill Cover  Final Landfill Cover  Landscaping  cation at Agronomic Rates  Other  TOTAL	2, 2, 2, 2, 2, 2, 2, 2, 2, 2, 2, 2, 2, 2	02 & 2003 323 526 810  Chipped/Shredded  0 0 140 0 140
Land Applic	Total Landscape Waste Received 2001 tons per year 2002 tons per year 2003 tons per year 2003 tons per year 2003 Amounts Understand Provided Head Reclamation  Daily Landfill Cover Final Landfill Cover Landscaping Contact Agronomic Rates  Other TOTAL	Composted  0  289  0 289  Contacts  Operator  City of Monmouth, Public	02 & 2003 323 526 810  Chipped/Shredded  0 0 140 0 140

	County	Tazewell	
	Municipality	Pekin	
	Location	14379 Illinois Route 29	
	Location <b>2</b>	309-347-7166	
	Hours of operation	Mon Fri. 7:30 a.m 4 p	o.m.
	Waste accepted	Grass, leaves, brush	
	Owner	D. J. Mahoney Inc.	
	Operator	City of Pekin	
	Faci	lity Facts	
	Identification number	1790600019	
	Date/Year Open - Date/Year Closed	9-20-90 -	
	Permit Expires	4-12-04*	
	Facility Inspected By		onal Office & Tazewell County Healt
*Permit renewa	ll under review (Log #2004-060)	Department	
T CHINE TONG WA	Landscape Waste Receive	d (en. vds)+ 2001-2002	- <del>2, 2003</del>
	Grass	Leaves	Brush
	cu. yds.	cu. yds.	cu. yds.
2001	3,181	2,753	2,753
	*	•	,
2002	2,351	3.200	2.830
2002 2003	2,351 2,150 Total Landscape Waste Rec		
	2,150  Total Landscape Waste Rec  2001 tons per year  2002 tons per year	3,050	2,560 <b>02 &amp; 2003</b> 246 060
	2,150  Total Landscape Waste Rec 2001 tons per year 2002 tons per year 2003 tons per year	3,050  ceived (tons): 2001, 200  2,2  1,9  1,8	2,560 <b>02 &amp; 2003</b> 246 060
	2,150  Total Landscape Waste Rec 2001 tons per year 2002 tons per year 2003 tons per year	3,050  ceived (tons): 2001, 200  2,2  1,9  1,8  sed/Sold (cubic yards)	2,560 02 & 2003 046 060 054
	2,150  Total Landscape Waste Rec 2001 tons per year 2002 tons per year 2003 tons per year	3,050  ceived (tons): 2001, 200  2,2  1,9  1,8	2,560 <b>02 &amp; 2003</b> 246 060
	2,150  Total Landscape Waste Rec 2001 tons per year 2002 tons per year 2003 tons per year 2003 Amounts Us	3,050  ceived (tons): 2001, 200  2,2  1,9  1,8  sed/Sold (cubic yards)  Composted  0	2,560  2,560  2,560  2,560  Chipped/Shredded  0
	2,150  Total Landscape Waste Rec 2001 tons per year 2002 tons per year 2003 tons per year 2003 Amounts Use Land Reclamation Daily Landfill Cover	3,050  ceived (tons): 2001, 200  2,2  1,9  1,8  sed/Sold (cubic yards)  Composted  0  0	2,560  2,560  2,560  Chipped/Shredded  0 0
	2,150  Total Landscape Waste Rec 2001 tons per year 2002 tons per year 2003 tons per year 2003 Amounts Use Land Reclamation Daily Landfill Cover Final Landfill Cover	3,050  ceived (tons): 2001, 200  2,2  1,9  1,8  sed/Sold (cubic yards)  Composted  0  0  0	2,560  2,560  2,560  Chipped/Shredded  0 0 0
2003	2,150  Total Landscape Waste Rec 2001 tons per year 2002 tons per year 2003 tons per year 2003 Amounts Us  Land Reclamation Daily Landfill Cover Final Landfill Cover Landscaping	3,050  ceived (tons): 2001, 200  2,2  1,9  1,8  sed/Sold (cubic yards)  Composted  0  0  0  1,550	2,560  2,560  2,560  2,560  Chipped/Shredded  0 0 0 0
2003	2,150  Total Landscape Waste Rec 2001 tons per year 2002 tons per year 2003 tons per year 2003 Amounts Use  Land Reclamation Daily Landfill Cover Final Landfill Cover Landscaping cation at Agronomic Rates	3,050  ceived (tons): 2001, 200  2,2  1,9  1,8  sed/Sold (cubic yards)  Composted  0  0  1,550  4,210	2,560  2,560  2,560  Chipped/Shredded  0 0 0 0 0 0
2003	2,150  Total Landscape Waste Rec  2001 tons per year  2002 tons per year  2003 tons per year  2003 Amounts Use  Land Reclamation  Daily Landfill Cover  Final Landfill Cover  Landscaping cation at Agronomic Rates  Other	3,050  ceived (tons): 2001, 200  2,2  1,9  1,8  sed/Sold (cubic yards)  Composted  0  0  0  1,550  4,210  2,000	2,560  2,560  2,560  Chipped/Shredded  0 0 0 0 0 0 0 0
Land Applic	2,150  Total Landscape Waste Rec 2001 tons per year 2002 tons per year 2003 tons per year 2003 Amounts Us  Land Reclamation Daily Landfill Cover Final Landfill Cover Landscaping cation at Agronomic Rates Other TOTAL	3,050  ceived (tons): 2001, 200  2,2  1,9  1,8  sed/Sold (cubic yards)  Composted  0  0  1,550  4,210	2,560  2,560  2,560  Chipped/Shredded  0 0 0 0 0 0
2003	Total Landscape Waste Rec  2001 tons per year 2002 tons per year 2003 tons per year 2003 Amounts Us  Land Reclamation Daily Landfill Cover Final Landfill Cover Landscaping cation at Agronomic Rates Other TOTAL	3,050  ceived (tons): 2001, 200  2,2 1,9 1,8  sed/Sold (cubic yards)  Composted 0 0 0 1,550 4,210 2,000 7,760	2,560  2,560  2,560  Chipped/Shredded  0 0 0 0 0 0 0 0
Land Applic	Total Landscape Waste Rec  2001 tons per year 2002 tons per year 2003 tons per year 2003 Amounts Us  Land Reclamation Daily Landfill Cover Final Landfill Cover Landscaping cation at Agronomic Rates Other TOTAL	3,050  ceived (tons): 2001, 200  2,2  1,9  1,8  sed/Sold (cubic yards)  Composted  0  0  1,550  4,210  2,000  7,760  ontacts	2,560  2,560  2,560  Chipped/Shredded  0 0 0 0 0 0 0 0
Land Applic	Total Landscape Waste Rec  2001 tons per year 2002 tons per year 2003 tons per year 2003 Amounts Us  Land Reclamation Daily Landfill Cover Final Landfill Cover Landscaping cation at Agronomic Rates Other TOTAL	3,050  ceived (tons): 2001, 200  2,2 1,9 1,8  sed/Sold (cubic yards)  Composted 0 0 0 1,550 4,210 2,000 7,760	2,560  2,560  2,560  2,560  Chipped/Shredded  0 0 0 0 0 0 0
Land Applic	Total Landscape Waste Rec  2001 tons per year 2002 tons per year 2003 tons per year 2003 Amounts Us  Land Reclamation Daily Landfill Cover Final Landfill Cover Landscaping cation at Agronomic Rates Other TOTAL  till compost."	3,050  ceived (tons): 2001, 200  2,2  1,9  1,8  sed/Sold (cubic yards)  Composted  0  0  1,550  4,210  2,000  7,760  ontacts	2,560  2,560  2,560  2,560  Chipped/Shredded  0 0 0 0 0 0 0
Land Applic  Other means "so  Owner  D. J. Mahoney Jerry Mahoney	2,150  Total Landscape Waste Rec  2001 tons per year 2002 tons per year 2003 tons per year 2003 Amounts Use  Land Reclamation Daily Landfill Cover Final Landfill Cover Landscaping cation at Agronomic Rates Other TOTAL  till compost."	3,050  ceived (tons): 2001, 200  2,2  1,9  1,8  sed/Sold (cubic yards)  Composted  0  0  1,550  4,210  2,000  7,760  city of Pekin Lyn Howard	2,560  2,560  2,560  2,560  Chipped/Shredded  0 0 0 0 0 0 0
Land Applic  Other means "so  Owner  D. J. Mahoney	Total Landscape Waste Rec  2001 tons per year 2002 tons per year 2003 tons per year 2003 Amounts Us  Land Reclamation Daily Landfill Cover Final Landfill Cover Landscaping cation at Agronomic Rates Other TOTAL till compost."	3,050  ceived (tons): 2001, 200  2,2  1,9  1,8  sed/Sold (cubic yards)  Composted  0  0  1,550  4,210  2,000  7,760  city of Pekin	2,560  2,560  2,560  Chipped/Shredded  0 0 0 0 0 0 0 0

### Peoria City/County Landfill #1 Compost Site County Peoria Municipality Brimfield Location 11501 W. Cottonwood Road Location **2** 309-694-8772 Hours of operation Mon. - Sat. 6 a.m. - 7 p.m. Grass, leaves, brush\* Waste accepted City of Peoria/County of Peoria Joint Solid Waste Disposal Owner Facility Board Waste Management of Illinois Inc.\*\* Operator \*New operator in 2001. Maximum amounts accepted 60,000 cu. yds. per year. **Facility Facts Identification number** 1438165005 Date/Year Open - Date/Year Closed 6-1-90 -**Permit Expires** 10-1-08\* **Facility Inspected By** Illinois EPA, Peoria Regional Office \*Permit renewed for five more years on 11-7-03. Landscape Waste Received (cu. yds): 2001, 2002 & 2003 Grass Leaves **Brush** cu. yds. cu. yds. cu. yds. 2001 1,933 7,732 36,083 2002 11,308 52,769 2,827 3,190 12,760 59,553 2003 Total Landscape Waste Received (tons): 2001, 2002 & 2003 7,732 2001 tons per year 2002 tons per year 11,308 12,761 2003 tons per year

Composted Chipped/Shredded				
Land Reclamation 0 0				
Daily Landfill Cover 0 6,860				
Final Landfill Cover	0	0		
Landscaping 38 0				
Land Application at Agronomic Rates 0 0				
<b>Other</b> 0 0				
TOTAL	38	6,860		

### **Contacts**

### **Owner Operator**

City of Peoria/County of Peoria Joint Solid Waste Disposal Facility Board Stephen VanWinkle 419 Fulton St., Room 307 Peoria, IL 61602

**☎** 309-494-8800

Waste Management of Illinois Inc.\*\*
Steven R. Harenberg
11501 W. Cottonwood Road
Brimfield, IL 61517
309-694-8772

Upper R	ock Island County Landfill C	Compost Site #2		
	County	Rock Island		
	Municipality	East Moline		
	Location	17201 20th Ave. North	h	
	Location <b>2</b>	309-496-2396		
	Hours of operation	Mon Sat.: 6 a.m 6	δ p.m.	
	Waste accepted	Grass, leaves, brush*		
		Owner Upper Rock Island County Landfill**		
Operator Upper Rock Island County Landfill**			unty Landfill**	
*Maximum an	nounts accepted 10,000 cu. yds. per year.	1'4 E 4		
		lity Facts		
	Identification number	1618100014		
	Date/Year Open - Date/Year Closed	8-16-93 & 12-13-01 -	Site 1 - 2002	
	Permit Expires	Site 1 - 9-1-06; Site 2	10-1-07*	
	Facility Inspected By Illinois EPA, Peoria Regional Office			
*New permit is	ssued 11-1-02. Site 1 ceased accepting waste in	2002, Letter of Closure n	needed for Site 1.	
	Landscape Waste Receive	d (cu. yds): 2001, 20	002 & 2003	
	Grass	Leaves	Brush	
	cu. yds.	cu. yds.	cu. yds.	
2001	4,395	0	605	
2002	2,718	2,718	1,629	
2003	3,553	3,648	1,758	
	Total Landscape Waste Rec	eived (tons): 2001,	2002 & 2003	
	2001 tons per year		1,923	
	2002 tons per year		1,876	
	2003 tons per year		2,427	
	2003 Amounts Us	sed/Sold (cubic yard	s)	
		Composted	Chipped/Shredded	
	Land Reclamation	0	0	
	Daily Landfill Cover	6,752	1,758	
	Final Landfill Cover	0	0	
	Landscaping	0	0	
Land Appli	ication at Agronomic Rates	0	0	
	Other	0	0	
	TOTAL	6,752	1,758	

$\boldsymbol{\alpha}$	4	4
Ca	าการ	ıcts

**Owner Operator** 

Upper Rock Island County Landfill\*\*
David Geier
17201 20th Ave., P.O. Box 159
East Moline, IL 61244

☎ 309-496-2396

Upper Rock Island County Landfill\*\*
David Geier
17201 20th Ave., P.O. Box 159
East Moline, IL 61244

309-496-2396

<sup>\*\*</sup>A subsidiary of Allied Waste Industries Inc., 15880 N. Greenway-Hayden Loop, Suite 100, Scottsdale, AZ 85260, 480-627-2700. Regional Office: 13832 S. Kostner, Crestwood, IL 60445, 708-824-3060.

# **Region Four: East Central Illinois**

# Landfills Transfer Stations Compost Facilities



Aerial photo of Livingston Landfill, Pontiac shows how enormous this landfill is. It received for waste disposal 10.5 million cubic yards (3.2 million tons) of waste in 2003, taking first place in Illinois.

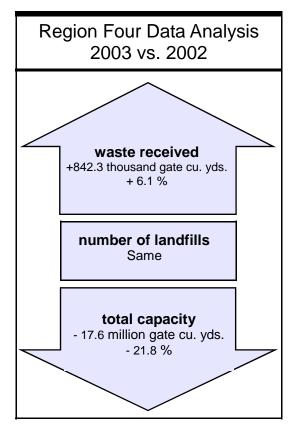
IVINGSTON LANDFILL HELPED ITS REGION REPORT THE highest waste disposal share because more than 14.6 million gate cubic yards of waste was accepted in East Central Illinois during 2003. This figure is up just 6.1 percent from the previous year, a change of about 842,000 cubic yards.

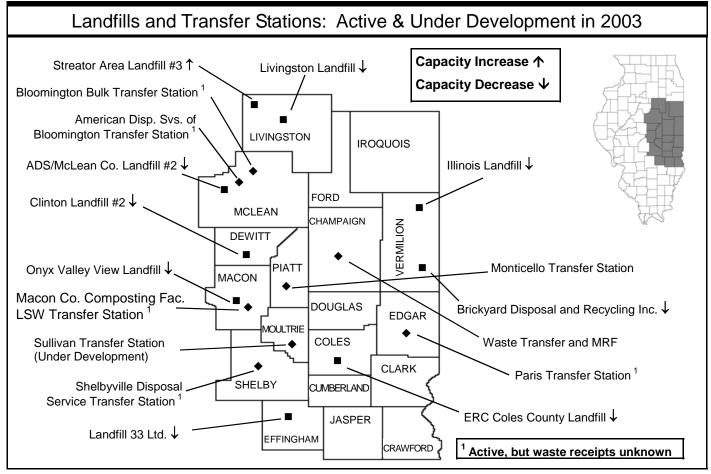
Livingston Landfill, Pontiac, accepted more waste than any other landfill in the State, a total of more than 10.5 million gate cubic yards, which is more than double that of the next largest recipient. Onyx/Orchard Hills Landfill, Davis Junction, took the number two slot, having accepted 4.9 million gate cubic yards of waste in 2003.

### Illinois EPA approves landfill expansions and cells

As of Jan. 1, 2004, 63.1 million gate cubic yards of landfill capacity was available in Region Three. Now included in the Jan. 1, 2004 capacity figure: Streator Area Landfill's vertical expansion approved June 4, 2003; and new cells which opened at Brickyard Disposal and Recycling, Danville, on Feb. 7, 2003 and Dec. 11, 2003, and at Livingston Landfill on Dec. 30, 2003.

For 2002, an expansion of almost 1.2 million in-place cubic yards was approved for Landfill 33, Effingham, on June 28th. Two lateral expansions totaling 1.6 million in-place cubic yards at ERC Coles County Landfill, Charleston, were approved on May 13th and September 10th also in 2002.





# Region Four Solid Waste Statistics

Counties 19
Area (square miles) 12,096
Population (est.) 858,790

Landfill life expectancy
Years remaining 4 \*

Landfills
Active in 2003 9

Transfer Stations
Active in 2003 6
Under development
New in 2003 1

Compost facilities
Active in 2003 4
Became inactive in 2003 2
New in 2003 1

\*Total remaining capacity (from table below) divided by total waste accepted. Tells how long the region may be served by local landfills at current disposal rates, barring capacity adjustments, until capacity is depleted.

### Illinois Landfill ranked 7th for capacity remaining

Illinois Landfill, Hoopeston, made the top 10 list for capacity remaining at landfills in Illinois. It ranked 7th in capacity as of Jan. 1, 2004.

### New expansion proposed by Livingston Landfill

A permit application is under review by Illinois EPA for horizontal and vertical expansions to increase permitted capacity by 50.5 million cubic yards at Livingston Landfill.

Clinton Landfill #2 received an Illinois EPA permit to open Phase 5B on March 25, 2004. This was not added to its capacity as of Jan. 1st

# Ambraw Valley, Macon and Vermilion counties have delegated duties

The Illinois EPA has delegated inspection authority to Ambraw Valley Solid Waste Agency, the Macon County Solid Waste Management Department and the Vermilion County Health Department.

### Landfills: Waste Accepted 2003; Remaining Capacities Jan. 1, 2004

			Was	Waste		city	Disp. Area	Close
	Municipality	County	Cu. Yds.	Rank <sup>1</sup>	Cu. Yds.	Rank <sup>2</sup>	Acres	Year
ADS/McLean County Landfill #2	Bloomington	McLean	546,582	24	347,000	45	31	2005
Brickyard Disp. and Recyc. <sup>3</sup> *	Danville	Vermilion	917,086	16	19,699,000	11	152	2025
Clinton Landfill #2 4 *	Clinton	DeWitt	907,068	17	4,429,000	28	63.9	2008
ERC Coles County Landfill 5	Charleston	Coles	322,086	34	1,496,000	36	43	2008
Illinois Landfill *	Hoopeston	Vermilion	224,563	39	21,952,000	7	120.5	2102
Landfill 33 Ltd. <sup>6</sup>	Effingham	Effingham	225,000	38	3,426,000	34	40.6	2019
Livingston Landfill <sup>7</sup>	Pontiac	Livingston	10,550,336	1	7,301,000	25	254	2004
Onyx Valley View Landfill *	Decatur	Macon	591,235	23	3,765,000	31	64.1	2010
Streator Area Landfill #3 8 *	Streator	Livingston	369,803	31	713,000	41	20.4	2005
Totals			14,653,759		63,128,000			

<sup>\*</sup> Five landfills accepted out-of-state waste during 2003 totaling 87,176 gate cubic yards, or <1% of the region's total.

Standing among 50 landfills that accepted waste during 2003.

<sup>&</sup>lt;sup>2</sup> Standing among 49 landfills that reported capacity as of Jan. 1, 2004.

<sup>&</sup>lt;sup>3</sup> Operation of Unit II, Cell 4B on 9-6-01; Cell 4C approved on 2-7-03; and Cell 5A approved on 12-11-03.

<sup>&</sup>lt;sup>4</sup> Mod. #35 approved operation of Phase 5B on 3-25-04.

<sup>&</sup>lt;sup>5</sup> Permit for vertical expansion approved on 6-14-01; permits for lateral expansions of one million and 600,000 in-place cubic yards approved on 5-13-02 and 9-10-02.

<sup>&</sup>lt;sup>6</sup> Permit for a vertical expansion of 1.2 million in-place cubic yards approved on 6-28-02.

<sup>&</sup>lt;sup>7</sup> Operation of Cell D-6 permitted on 12-30-03.

<sup>&</sup>lt;sup>8</sup> Vertical expansion approved by Illinois EPA on 6-4-03.

Delegation agreements authorize these agencies to conduct many of the duties that would otherwise have to be performed by the Illinois EPA field office: investigations into complaints about open dumping, inspecting pollution control facilities, investigating and enforcing suspected violations of land pollution laws.

Ambraw Valley inspects one active landfill and several closed sites. Macon County has one active landfill. Macon County also inspects two compost facilities and one landscape waste transfer station. Vermilion County has two active landfills and one compost facility within its borders.

### **Transfer Station reporting is voluntary**

Only two of the Region's seven transfer stations voluntarily reported solid waste accepted in 2003. A proposed transfer station in Sullivan has not received its operating permit. The 9,400 ton figure of waste receipts underrepresents what is actually happening in the region due to the data being voluntarily reported.

Transfer Stations: Waste Handled 2003						
Municipality County Ton						
American Disp. Serv. TS <sup>1</sup>	Bloomington	McLean	0			
Bloomington Bulk Transfer 1	Bloomington	McLean	0			
Macon County Composting <sup>1 &amp; 2</sup>	Decatur	Macon	0			
Monticello Transfer Station	Monticello	Piatt	1,400			
Paris Transfer Station <sup>1</sup>	Paris	Edgar	0			
Shelbyville Disposal Service <sup>1</sup>	Shelbyville	Shelby	0			
UD Sullivan Transfer Station 1	Sullivan	Moultrie	0			
Waste Transfer & MRF	Champaign	Champaign	8,000			
Total			9,400			
<sup>1</sup> Active, but waste receipts unkr	nown.					
<sup>2</sup> LSW Transfer Station opened 12-12-03.						
UD = Under Development						

### Composting activity reported to Illinois EPA

More than 21,830 gate tons of landscape waste were processed at three compost facilities in Region Four. Macon County Composting, Decatur, opened under a new operator in 2003.

Compost Facilities: Waste Accepted 2003					
	Municipality	County	Tons		
Brickyard Disp. & Recy. Compost	Danville	Vermilion	1,565		
Macon County Composting <sup>1</sup>	Decatur	Macon	9,280		
Urbana Municipal Landscape	Urbana	Champaign	10,985		
Total			21,830		
<sup>1</sup> New operator in 2003					

### **Questions and Complaints**

Illinois EPA Region Four personnel investigate reports of suspected illegal waste disposal, and inspect the region's landfills, transfer stations and compost facilities, except in **Crawford, Macon and Vermilion counties**, where joint responsibility has been delegated to local authorities.

Questions or complaints concerning pollution control facilities, open dumping or other incidents should be directed to the office having jurisdiction over the site:

Illinois EPA 2125 S. 1st St. Champaign, IL 61820 Phone: 217-278-5800 Fax: 217-278-5808

Ambraw Valley Solid Waste Agency (Crawford County)
P.O. Box 83, 1630 S. Eaton St.

Robinson, IL 62454 Phone: 217-544-7045 Fax: 618-544-5027

Macon County Solid Waste Management Department Room 212 141 S. Main

Decatur, IL 62523 Phone: 217-425-4505 Fax: 217-424-1459

Vermilion County Health Department

200 S. College St., Suite A Danville, IL 61832

Phone: 217-431-2662 Fax: 217-431-7483

### **Region 4's Inactive Compost Sites**

Coles County Landfill <sup>1</sup> Charleston
Onyx Valley View Landfill <sup>2</sup> Decatur

No longer operating after spring 2002

No longer operating as of Sept. 2002, permit now expired

### **Municipal Waste Management Plans**

The Solid Waste Planning and Recycling Act requires all Illinois counties and the city of Chicago to develop, adopt and implement 20-year municipal waste management plans.

Plans include programs and recommendations to achieve solid waste management goals, which typically include waste reduction, recycling, incineration and landfilling as program options.

The law requires each plan to include a program designed to recycle 15 percent of municipal waste by the end of the third year of the program and 25 percent of municipal waste by the end of the fifth year, depending upon the availability of markets.

Every five years each plan must identify changes in planning areas, evaluate progress in plan implementation and, if necessary, revise plan recommendations and goals. The county also has the option of updating its solid waste generation rate. The plan is then submitted to the Illinois EPA for review and comment.

Five year plan updates were submitted by Champaign, Clark, Crawford, DeWitt, Douglas, Effingham, Iroquois, Jasper, Livingston, Macon, McLean, Piatt, Shelby and Vermilion Counties. Champaign, Iroquois, Jasper and McLean Counties completed ten year plan updates.

Questions concerning these plans and their availability should be directed to the appropriate local administrators listed in Appendix K in this report.

**Details concerning Region Four** landfills, transfer stations, and compost facilities follow on pages R4.5 through R4.27.

### Old data affects region's recycling rate

The Agency does not regulate recycling nor does it possess any mechanism to compel county recycling coordinators to respond to Agency surveys seeking current waste generation and recycling information. Recycling rates in this region range from 4.6 percent to 38.7 percent.

In Region Four, 14 of 19 county recycling coordinators offered data for 2003, a 73.7 percent response rate. Therefore, 26.3 percent of the data is from before 2003.

The Region's multi-year average recycling rate is 22.1 percent. ◆

### Municipal Waste Recycled Estimated **Waste Generated** Waste Recycled PCD County **Population** Tons Tons Percent Champaign 168,473 194,569 6.3 43,948 22.6 Clark 19,121 6.0 1,544 8.1 17,572 Coles 53.196 70.870 7.3 7.500 10.6 15.9 Crawford 20,251 17,000 4.6 2,700 Cumberland 12,860 1,035 8.0 11,172 6.3 DeWitt 16,516 11,303 3.7 999 8.8 Douglas 19.922 13.200 3.6 905 6.9 Edgar 19.905 22.339 6.1 1.091 4.9 Effingham 33,700 18,451 3.0 4,925 26.7 Ford 5.9 14,049 7,948 3.1 468 30,787 28,093 5.0 Iroquois 3,669 13.1 Jasper 10.117 3.323 1.8 227 6.8 Livingston 39,678 46,344 6.4 8,800 19.0 Macon 114,706 119,323 5.7 45,786 38.4 McLean 151,878 217,735 7.9 68,616 31.5 Moultrie 14,287 16,426 6.3 1,351 8.2 Piatt 16.369 8.595 2.9 397 4.6 8.3 Shelby 22,893 25,903 6.2 2,159 Vermilion 83,319 98,837 6.5 14,418 14.6 **Totals** 858,790 952,240 6.1 210,538 22.1%<sup>1</sup> Regional average

### ADS/McLean County Landfill #2 County McLean Municipality Bloomington 2105 W. Oakland Ave.\* Location Location **2** 309-827-8631 Mon.-Sat.: 5 a.m. - 9 p.m. Hours of operation Waste accepted Municipal, nonhazardous special Tipping fee \$8.35 per cubic yard Owner American Disposal Services of Illinois Inc.\*\* Operator American Disposal Services of Illinois Inc. \*Interstate Route 55 at Oakland Avenue #2. **Facility Facts** 1130200042 **Identification number** 1,900,000 Design capacity, airspace cu.yds. Total permitted landfill area, acres 55 Permitted disposal area, acres 31 790 Highest permitted elevation, feet (msl) **Leachate monitoring stations** 4 19 **Groundwater monitoring wells** Methane collection system None Years remaining, estimated by landfill < 1 4-30-90 - 2005 Date/year to open -- Date/year to close Waste Received: 2001, 2002, 2003 TOTAL WASTE ACCEPTED OUT-OF-STATE WASTE ACCEPTED % of total tons/day gate cu. yds tons gate cu/yds. tons 492,500 149,242 574 0 0 0 2001 517,121 156,703 603 0 0 0 2002 546,582 165,631 637 0 0 0 2003 2001 State of Origin: Illinois only 2002 State of Origin: Illinois only 2003 State of Origin: Illinois only Remaining Capacities: Jan. 1, 2003 and Jan. 1, 2004 2003 certified gate cu. yds. (tons) 836,000 (253,000)2004 certified gate cu. yds. (tons) 347,000 (105,000)

Audits and Inspections				
Solid Waste Mgt. Fees paid in 2003 \$210,713				
LF Paid Local SW Fees to County/City	McLean			
Facility inspected by	Illinois EPA, Champaign Regional Office			

### **Contacts**

### Owner

**2**17-787-6079

American Disposal Services of Illinois Inc.\*\*
4340 Acer Grove Dr., Suite B
Springfield, IL 62707
Contact: Randy Salmich

### **Operator**

American Disposal Services of Illinois Inc. Rural Route 3, P.O. Box 145
Bloomington, IL 61704
Contact: Dan Winters
309-827-8631

\*\*A subsidiary of Allied Waste Industries Inc., 15880 N. Greenway-Hayden Loop, Suite 100, Scottsdale, AZ 85260, 480-627-2700. Regional Office: 4340 Acer Grove Dr., Suite B, Springfield, IL 62707, 217-787-6079.

### Brickyard Disposal and Recycling Inc.

County	Vermilion
Municipality	Danville
Location	601 E. Brickyard Road
Location <b>2</b>	217-443-3128
Hours of operation	MonSat.: 2 a.m 10 p.m.
Waste accepted	Municipal, nonhazardous special
Tipping fee	\$25 per ton
Owner	Brickyard Disposal and Recycling Inc.**
Operator	Brickyard Disposal and Recycling Inc.**

### **Facility Facts**

racinty racis					
Identification number	1838040029				
Design capacity, airspace cu.yds.	14,200,000				
Total permitted landfill area, acres	293				
Permitted disposal area, acres	152*				
Highest permitted elevation, feet (msl)	716				
Leachate monitoring stations	6				
Groundwater monitoring wells	31				
Methane collection system	None				
Years remaining, estimated by landfill	21.5				
Date/year to open Date/year to close	12-31-72 - 2025				
11C 11C 12C 12C 12C 12C 12C 12C 12C 12C	CHI THE CHAP OF COLD TO A LOCAL DESCRIPTION OF THE CHAPTER OF THE				

<sup>\*</sup>Permit modification #32 grants operation authorization in 3.5 acres of Unit II, Cell 4B on 9-6-01. Permit Mod. #37 granted on 2-7-03 the operation of Cell 4C. Permit Mod. #41 granted on 12-11-03 the operation of Cell 5A.

### Waste Received: 2001, 2002, 2003

	TOTAL WASTE ACCEPTED			OUT-OF-STATE WASTE ACCEPTED		
	gate cu. yds	tons	tons/day	gate cu/yds.	tons	% of total
2001	1,010,950	306,348	1,178	77,842	23,588	8
2002	995,895	301,786	1,161	40,202	12,182	4
2003	917,086	277,905	1,069	77,246	23,408	8

2001 State of Origin: Illinois, Indiana 2002 State of Origin: Illinois, Indiana 2003 State of Origin: Illinois, Indiana

### Remaining Capacities: Jan. 1, 2003 and Jan. 1, 2004

2003 certified gate cu. yds. (tons)	20,524,000	(6,219,000)	
2004 certified gate cu. yds. (tons)	19,699,000	(5,969,000)	

### **Audits and Inspections**

Solid Waste Mgt. Fees paid in 2003	\$372,818
LF Paid Local SW Fees to County/City	Vermilion

**Facility inspected by** Illinois EPA, Champaign Regional Office & Vermilion County Health Department

### **Contacts**

### Owner

Brickyard Disposal and Recycling Inc.\*\* 601 E. Brickyard Road, P.O. Box 985 Danville, IL 61834-0985

Contact: Randy Salmich **2**17-443-3128

### **Operator**

Brickyard Disposal and Recycling Inc.\*\* 601 E. Brickyard Road, P.O. Box 985

Danville, IL 61834-0985 Contact: Randy Salmich 217-431-3272

\*\*A subsidiary of Allied Waste Industries Inc., 15880 N. Greenway-Hayden Loop, Suite 100, Scottsdale, AZ 85260, 480-627-2700. Regional Office: 4340 Acer Grove Dr., Suite B, Springfield, IL 62707, 217-787-6079.

### **Clinton Landfill #2 County** DeWitt Municipality Clinton Route 51 South, RR 2, Box 216L Location **Location** 217-935-8028 Hours of operation Mon.-Fri.: 6 a.m. - 6 p.m.; Sat.: 7 a.m. - noon Waste accepted Municipal, nonhazardous special Tipping fee \$36 per ton Clinton Landfill Inc.\*\* Owner

Operator

Clinton Landfill Inc.\*\*

Facility Facts			
Identification number	0398080007		
Design capacity, airspace cu.yds.	4,700,000		
Total permitted landfill area, acres	153		
Permitted disposal area, acres	63.9*		
Highest permitted elevation, feet (msl)	758		
Leachate monitoring stations	7		
Groundwater monitoring wells	16		
Methane collection system	Yes		
Years remaining, estimated by landfill	4		
Date/year to open Date/year to close	1990 - 2008		
*Mod. #35 approved the operation of Phase 5B on 3-25-04.			

### Waste Received: 2001, 2002, 2003

	TOTAL WASTE ACCEPTED		OUT-OF-STATE WASTE ACCEPTED		CCEPTED	
	gate cu. yds	tons	tons/day	gate cu/yds.	tons	% of total
2001	882,859	267,533	1,029	2,311	700	0
2002	881,215	267,035	1,027	1,839	557	0
2003	907,068	274,869	1,057	2,602	788	0

2001 State of Origin: Arkansas, Illinois, Indiana, Iowa, Missouri 2002 State of Origin: Illinois, Indiana, Iowa, Missouri, Wisconsin

### Remaining Capacities: Jan. 1, 2003 and Jan. 1, 2004

2003 certified gate cu. yds. (tons)	5,270,000	(1,597,000)
2004 certified gate cu. yds. (tons)	4,429,000	(1,342,000)

### **Audits and Inspections**

Solid Waste Mgt. Fees paid in 2003	\$382,488
LF Paid Local SW Fees to County/City	DeWitt
Facility inspected by	Illinois EPA Champaign Regional Office

### **Contacts**

### **Owner**

Clinton Landfill Inc.\*\*
4700 N. Sterling Ave., P.O. Box 9071
Peoria, IL 61612-9071

Contact: Ron L. Edwards 309-676-4893 Ext. 204

### **Operator**

Clinton Landfill Inc.\*\* 4700 N. Sterling Ave., P.O. Box 9071 Peoria, IL 61612-9071

<sup>\*\*</sup>A separately incorporated affiliate of Peoria Disposal Co.

### **ERC Coles County Landfill\***

County	Coles
Municipality	Charleston
Location	6351 W. State St.
Location <b>2</b>	217-345-7404
Hours of operation	MonSat.: 6 a.m 5 p.m.
Waste accepted	Municipal, nonhazardous special
Tipping fee	\$10.05 per cubic yard
Owner	Environmental Reclamation Co.**
Operator	Environmental Reclamation Co.**

\*New name in 2002.

### **Facility Facts**

I delity I dets		
Identification number	0298050007	
Design capacity, airspace cu.yds.	2,291,000	
Total permitted landfill area, acres	80	
Permitted disposal area, acres	43	
Highest permitted elevation, feet (msl)	735	
Leachate monitoring stations	2	
Groundwater monitoring wells	19	
Methane collection system	Flares	
Years remaining, estimated by landfill	4	
Date/year to open Date/year to close	1979 - 2008*	
	_	

<sup>\*</sup>Permit (1994-524-LFM Mod. #14) for vertical expansion totaling 140,000 in-place cu. yds. approved 6-14-01; Permit 2001-152-LF approved on 5-13-02 a lateral expansion of one million in-place cu. yds.; on 9-10-02, a lateral expansion of 600,000 in-place cu. yds. was approved.

### Waste Received: 2001, 2002, 2003

	TOTAL W	ASTE ACCEP	TED	OUT-OF-ST	ATE WASTE ACCE	EPTED
	gate cu. yds	tons	tons/day	gate cu/yds.	tons	% of total
2001	298,678	90,508	348	0	0	0
2002	298,080	90,327	347	0	0	0
2003	322,086	97,602	375	0	0	0
2001 State	of Origin: Illinois only	2002 State of	f Origin: Illinois only	2003 State of C	Origin: Illinois only	

### Remaining Capacities: Jan. 1, 2003 and Jan. 1, 2004

Tremming cupacions	, , , , , , , , , , , , , , , , , , ,		
2003 certified gate cu. yds. (tons)	1,814,000	(550,000)	
2004 certified gate cu. yds. (tons)	1,496,000	(453,000)	

### **Audits and Inspections**

Solid Waste Mgt. Fees paid in 2003	\$102,046			
LF Paid Local SW Fees to County/City	Coles			
Facility inspected by	Illinois EPA, Champaign Regional Office			

### **Contacts**

Environmental Reclamation Co.\*\* 6351 W. State St., P.O. Box 137 Charleston, IL 61920 Contact: Rich Galloway

**2**17-345-7404

### **Operator**

Environmental Reclamation Co.\*\* 6351 W. State St., P.O. Box 137 Charleston, IL 61920 Contact: Rich Galloway

**2**17-345-7404

<sup>\*\*</sup>A subsidiary of Allied Waste Industries Inc., 15880 N. Greenway-Hayden Loop, Suite 100, Scottsdale, AZ 85260, 480-627-2700. Regional Office: 4340 Acer Grove Dr., Suite B, Springfield, IL 62707, 217-787-6079.

Illinois Landfill		
	County	Vermilion
	Municipality	Hoopeston
	Location	16310 E. 4000 North RdA
	Location 🖀	217-283-5968
	Hours of operation	MonSat.: 5 a.m 4 p.m.
	Waste accepted	Municipal, nonhazardous special
	Tipping fee	\$9 per cubic yard
	Owner	Illinois Landfill Inc.**

Operator

Illinois Landfill Inc.\*\*

Facility Facts		
Identification number	1830450009	
Design capacity, airspace cu.yds.	11,400,000	
Total permitted landfill area, acres	120.5	
Permitted disposal area, acres	120.5	
Highest permitted elevation, feet (msl)	807	
Leachate monitoring stations	N/A	
Groundwater monitoring wells	N/A	
Methane collection system	Gas-to-energy (planned)	
Years remaining, estimated by landfill	97	
Date/year to open Date/year to close	12-31-91 – 2102*	
*Permit Mod. #16, on 2-28-03, approved the renewal of the permit for five more years. Permit now expires on 1-15-08.		

### Waste Received: 2001, 2002, 2003

	TOTAL	WASTE ACCEP	TED	OUT-OF-ST	ATE WASTE AG	CCEPTED
	gate cu. yds	tons	tons/day	gate cu/yds.	tons	% of total
2001	233,929	70,888	273	2,623	795	1
2002	281,469	85,294	328	3,087	935	1
2003	224,563	68,049	262	1,926	584	1

2001 State of Origin: Illinois, Indiana 2002 State of Origin: Illinois, Indiana 2003 State of Origin: Illinois, Indiana Of the 281,469 gate cu. yds., 93,208 cu. yds. comes from on-site relocation of Tweedy Estate Landfill

Remaining Capacities: J	Jan. 1, 2003 and Jan. 1, 2004	4
2003 certified gate cu. yds. (tons)	22,154,000	(6,713,000)
2004 certified gate cu. yds. (tons)	21,952,000	(6,652,000)

Audits and Inspections			
Solid Waste Mgt. Fees paid in 2003	\$89,669		
LF Paid Local SW Fees to County/City	Vermilion		
Facility inspected by	Illinois EPA, Champaign Regional Office & Vermilion County		
	Health Department		

### **Contacts**

### Owner

Illinois Landfill Inc.\*\* 16310 E. 4000 North Road, P.O. Box 29

Hoopeston, IL 60942 Contact: Kenny Samet

Contact: Kenny Samet 217-283-5968

### **Operator**

Illinois Landfill Inc.\*\*

16310 E. 4000 North Road, P.O. Box 29

<sup>\*\*</sup>A subsidiary of Allied Waste Industries Inc., 15880 N. Greenway-Hayden Loop, Suite 100, Scottsdale, AZ 85260, 480-627-2700. Regional Office: 4340 Acer Grove Dr., Suite B, Springfield, IL 62707, 217-787-6079.

Landfill 33 Ltd.	
County	Effingham
Municipality	Effingham
Location	1713 S. Willow St.
Location <b>2</b>	217-342-3747
Hours of operation	MonSat.: 5 a.m 7 p.m.
Waste accepted	Municipal, nonhazardous special
Tipping fee	\$10.50 per cubic yard
Owner	Wendt Family Trust, Landfill 33 Ltd., R. Deibel**
Operator	Landfill 33 Ltd.

Facility Facts				
Identification number	0498100007			
Design capacity, airspace cu.yds.	1,392,000			
Total permitted landfill area, acres	96.31			
Permitted disposal area, acres	40.6*			
Highest permitted elevation, feet (msl)	644			
Leachate monitoring stations	5			
Groundwater monitoring wells	21			
Methane collection system	None			
Years remaining, estimated by landfill	15			
Date/year to open Date/year to close	12-1981 - 2019			
*Downit 2001 249 LE mod #0 approved a vertical expansion of 1.175 000 in place as yield on 6.29 02				

<sup>\*</sup>Permit 2001-248-LF mod. #9 approved a vertical expansion of 1,175,000 in-place cu. yds. on 6-28-02.

#### Waste Received: 2001, 2002, 2003

	TOTAL WASTE ACCEPTED		OUT-OF-STATE WASTE ACCEPTED			
	gate cu. yds	tons	tons/day	gate cu/yds.	tons	% of total
2001	169,784	51,450	198	0	0	0
2002	174,887	52,996	204	0	0	0
2003	225,000	68,182	262	0	0	0
2001 State (	of Origin: Illinois only	2002 State of	f Origin: Illinois only	2003 State of C	Origin: Illinois only	

Remaining Capacities: J	an. 1, 2003 and Jan. 1, 200	)4
2003 certified gate cu. yds. (tons)	3,607,000	(1,093,000)
2004 certified gate cu. yds. (tons)	3,426,000	(1,038,000)

Audits and Inspections				
Solid Waste Mgt. Fees paid in 2003 \$102,640				
LF Paid Local SW Fees to County/City False				
Facility inspected by Illinois EPA, Champaign Regional Office				

#### **Contacts**

#### Owner

Wendt Family Trust, Landfill 33 Ltd., R. Deibel\*\* 1713 S. Willow St., P.O. Box 703

Effingham, IL 62401

Contact: Brian Hayes and Richard Deibel

**2**17-342-3747

#### **Operator**

Landfill 33 Ltd.

1713 S. Willow St., P.O. Box 703

Effingham, IL 62401 Contact: Brian Hayes **2**17-342-3747

<sup>\*\*</sup>Mildred Wendt Estate, Landfill 33 Ltd., and Richard Deibel co-owners.

## Livingston LandfillCountyLivingstonMunicipalityPontiacLocation14206 East 2100 North RoadLocation815-844-3054Hours of operationMon.-Sat.: 5:30 a.m. - 6:30 p.m.Waste acceptedMunicipal, nonhazardous special

\$33 per ton

American Disposal Services of Illinois Inc.\*\*

American Disposal Services of Illinois Inc.

Tipping fee

Owner

Operator

Facility Facts				
Identification number	1058210002			
Design capacity, airspace cu.yds.	25,585,145			
Total permitted landfill area, acres	550			
Permitted disposal area, acres	254			
Highest permitted elevation, feet (msl)	785			
Leachate monitoring stations	36			
Groundwater monitoring wells	44			
Methane collection system	Gas-to-energy operating			
Years remaining, estimated by landfill	<1			
Date/year to open Date/year to close	1978 - 2004*			

<sup>\*</sup>Pending permit application Log #2003-344 for horizontal and vertical expansions to increase permitted capacity by 50.5 million cu. yds. Operation of Cell D-6 is permitted on 12-30-03 per Mod. #42.

#### Waste Received: 2001, 2002, 2003

, ,						
	TOTAL WASTE ACCEPTED		OUT-OF-STATE WASTE ACCEPTED			
	gate cu. yds	tons	tons/day	gate cu/yds.	tons	% of total
2001	9,747,743	2,953,862	11,361	654	198	0
2002	9,630,512	2,918,337	11,224	0	0	0
2003	10,550,336	3,197,072	12,296	0	0	0
2001 State	of Origin: Illinois, I	ndiana 2002 Stat	te of Origin: Illino	is, Indiana 2003 Sta	ate of Origin: Illi	nois only

Remaining Capacities:	Jan. 1, 2003 and Jan. 1, 2004	
2003 certified gate cu. yds. (tons)	19,351,000	(5,864,000)
2004 certified gate cu. yds. (tons)	7,301,000	(2,212,000)

Audits and Inspections				
Solid Waste Mgt. Fees paid in 2003 \$5,038,292				
LF Paid Local SW Fees to County/City	Livingston			
Facility inspected by	Illinois EPA, Champaign Regional Office			

#### **Contacts**

#### Owner

American Disposal Services of Illinois Inc.\*\*
13832 S. Kostner Ave.
Crestwood, IL 60445
Contact: Brian Holcomb

**2** 708-824-3060

#### **Operator**

American Disposal Services of Illinois Inc. 14206 East 2100 North Road, P.O. Box 646

Pontiac, IL 61764 Contact: Dave Bryant 815-844-3054

<sup>\*\*</sup>A subsidiary of Allied Waste Industries Inc., 15880 N. Greenway-Hayden Loop, Suite 100, Scottsdale, AZ 85260, 480-627-2700. Regional Office: 13832 S. Kostner, Crestwood, IL 60445, 708-824-3060.

#### **Onyx Valley View Landfill Inc.\***

County	Macon
Municipality	Decatur
Location	1363 Bear Road
Location <b>2</b>	217-963-2976
Hours of operation	MonSat.: 6 a.m 6 p.m.
Waste accepted	Municipal, nonhazardous special
Tipping fee	\$33.34 per ton
Owner	Onyx Valley View Landfill Inc.**
Operator	Onyx Valley View Landfill Inc.**

\*Formerly Macon County Landfill; new owners & operators in 2003.

#### **Facility Facts**

	·
Identification number	1158040008
Design capacity, airspace cu.yds.	3,491,540
Total permitted landfill area, acres	234
Permitted disposal area, acres	64.1
Highest permitted elevation, feet (msl)	705
Leachate monitoring stations	8
Groundwater monitoring wells	45
Methane collection system	Gas-to-energy*
Years remaining, estimated by landfill	6
Date/year to open Date/year to close	1978 - 2010
11 010 10 01 1 1 1 1 1 1 1 1 1 1 1 1 1	35 1 1/20 1 10 20 00

<sup>\*</sup>As of 12-10-01, under permit Mod. #22, Area 4, Sect. IV may operate. Mod. #28, issued 8-28-03 approves the expansion of the landfill gas extraction system and installation of the initial portion of a leachate recirculation system.

#### Waste Received: 2001, 2002, 2003

	TOTAL WASTE ACCEPTED			OUT-OF-STATE WASTE ACCEPTED		
	gate cu. yds	tons	tons/day	gate cu/yds.	tons	% of total
2001	906,383	274,662	1,056	0	0	0
2002	859,173	260,355	1,001	90	27	0
2003	591,235	179,162	689	9	3	0

2001 State of Origin: Illinois only 2002 State of Origin: Illinois, Indiana, Missouri 2003 State of Origin: Illinois, Indiana

Remaining Capacities: Jan. 1, 2003 and Jan. 1, 2004			
2003 certified gate cu. yds. (tons)	7,070,000	(2,142,000)	
2004 certified gate cu. yds. (tons)	3,765,000	(1,141,000)	

Audits and Inspections			
Solid Waste Mgt. Fees paid in 2003 \$221,156			
LF Paid Local SW Fees to County/City Macon			
Facility inspected by	Illinois EPA, Champaign Regional Office & Macon County		

#### **Contacts**

Owner

Onyx Valley View Landfill Inc.\*\*
1363 Bear Road
Decatur, IL 62522
Contact: Chris Peters

217-963-2976

#### **Operator**

Onyx Valley View Landfill Inc.\*\*
1363 Bear Road
Decatur, IL 62522
Contact: Chris Peters
217-963-2976

<sup>\*\*</sup>An affiliate of Onyx Waste Services, 125 S. 84th St., Suite 200, Milwaukee, WI 53214, 414-479-7800 and a subsidiary of Onyx North America, 1605 Main St., Ste. 904, Sarasota, FL 34236, 941-953-9111 and Veolia Environnement, France.

#### **Streator Area Landfill #3**

County	Livingston
Municipality	Streator
Location	2111 Coalville Road
Location <b>T</b>	815-672-0097
Hours of operation	MonSat.: 6 a.m 5 p.m.
Waste accepted	Municipal, nonhazardous special
Tipping fee	\$37.50 per ton
Owner	Streator Area Landfill Inc.**
Operator	Streator Area Landfill Inc.**

#### Facility Facts

racinty racis		
Identification number	1054900003	
Design capacity, airspace cu.yds.	2,352,723	
Total permitted landfill area, acres	42.3	
Permitted disposal area, acres	20.4	
Highest permitted elevation, feet (msl)	657	
Leachate monitoring stations	7	
Groundwater monitoring wells	20	
Methane collection system	Gas-to-energy	
Years remaining, estimated by landfill	2	
Date/year to open Date/year to close	1995 – 2005*	
WD '.C .: 1 II C .I I' I C	11 1400,000 1 1 1 1 1 1 1 1 1 1 1	

<sup>\*</sup>Permit for a vertical expansion to allow for the disposal of an additional 480,000 in-place cu. yds. and permit renewal for another five years approved 6-4-03 with Mod. #28. Additionally, a horizontal expansion received local siting approval on 3-14-02, however an Agency permit application has not yet been submitted as of 10-1-04.

#### Waste Received: 2001, 2002, 2003

	TOTAL	WASTE ACCEP	TED	OUT-OF-ST	ATE WASTE A	CCEPTED
	gate cu. yds	tons	tons/day	gate cu/yds.	tons	% of total
2001	216,229	65,524	252	640	194	0
2002	173,077	52,448	202	1,403	425	1
2003	369,803	112,062	431	5,393	1,634	1

2001 State of Origin: Illinois, Indiana 2002 State of Origin: Illinois, Indiana 2003 State of Origin: Illinois, Indiana, Minnesota

#### Remaining Capacities: Jan. 1, 2003 and Jan. 1, 2004

2003 certified gate cu. yds. (tons)	86,000	( 26,000)
2004 certified gate cu. yds. (tons)	713,000	( 216,000)

#### **Audits and Inspections**

Solid Waste Mgt. Fees paid in 2003	\$126,469
LF Paid Local SW Fees to County/City	Livingston
Facility inspected by	Illinois EDA Champaign Pagional Office

Facility inspected by Illinois EPA, Champaign Regional Office

**2** 815-672-0097

#### **Contacts**

#### Owner

Streator Area Landfill Inc.\*\*
13832 S. Kostner Avenue
Crestwood, IL 60445
Contact: Brian Holcomb
708-824-3060

#### **Operator**

Streator Area Landfill Inc.\*\*
2111 Coalville Road, P.O. Box 755
Streator, IL 61364
Contact: Dave Bryant

\*\*A subsidiary of Allied Waste Industries Inc., 15880 N. Greenway-Hayden Loop, Suite 100, Scottsdale, AZ 85260, 480-627-2700. Regional Office: 13832 S. Kostner, Crestwood, IL 60445, 708-824-3060.

## American Disposal Services of Bloomington Transfer Stn. (Active)

County	McLean
Municipality	Bloomington
Location	Rural Route 9 West
Location <b>T</b>	309-828-4214
Hours of operation	Mon Fri.: 7:30 a.m 3:30 p.m.; Sat.: 7:30 a.m 11:30 p.m.
Waste accepted	Municipal, recyclables, medical waste
Tipping fee	N/A
Owner	American Disposal Services of Illinois Inc.**
Operator	American Disposal Services of Illinois Inc.
<del>_</del>	·

#### **Facility Facts**

Identification number	1138040002
Opened, year	1978
Facility acreage	7

#### Waste Received: 2001, 2002, 2003

	Tons per year	Tons per day (average)
2001	0	0
2002	0	0
2003	0	0

Tons per year and average tons per day not available.

#### **Inspections**

Facility inspected by Illinois EPA, Champaign Regional Office

#### **Contacts**

#### **Owner** Operator

American Disposal Services of Illinois Inc.\*\*

Randy Salmich

4340 Acer Grove Dr., Suite B Springfield, IL 62707

**2**17-787-6079

American Disposal Services of Illinois Inc.

Dan Winters

Rural Route #3, Box 145 Bloomington, IL 61704

**2** 309-827-8631

<sup>\*\*</sup>A subsidiary of Allied Waste Industries Inc., 15880 N. Greenway-Hayden Loop, Suite 100, Scottsdale, AZ 85260, 480-627-2700. Regional Office: 4340 Acer Grove Dr., Suite B, Springfield, IL 62707, 217-787-6079.

	County	McLean
	Municipality	Bloomington
	Location	401 S. East St.
	Location 🖀	309-434-4220
	Hours of operation	Mon Fri.: 7 a.m 3 p.m.
	Waste accepted	White goods, scrap metal, furniture, C & D debris and landscape waste
	Tipping fee	N/A
	Owner	City of Bloomington, Public Service Department
	Operator	City of Bloomington, Public Service Department
	Facili	ity Facts
	Identification number	1130200073
	Opened, year	1997
	Facility acreage	<1
	Waste Received	: 2001, 2002, 2003
	Tons per year	Tons per day (average)
2001	0	0
2002	0	0
2003	0	0
ons per year and a	average tons per day unknown.	
	Insp	ections
	Facility inspected by	Illinois EPA, Champaign Regional Office
	Co	ntacts
Owner		Operator
City of Bloomingto 09 E. Olive St., P. Bloomington, IL ( 309-434-2220		City of Bloomington, Public Service Department 109 E. Olive St., P.O. Box 3157 Bloomington, IL 61701 309-434-2220

Clinton Transfer Station (Inactive)		
County	DeWitt	
Municipality	Clinton	
Location	Route 51 South	
Location <b>2</b>	309-676-4893	
Hours of operation	N/A	
Waste accepted	N/A	
Tipping fee	N/A	
Owner	Clinton Landfill Inc.**	
Operator	Clinton Landfill Inc.	
E all	the Easts	

#### **Facility Facts**

Identificat	ion number 0398080006
0	pened, year 1982*
Faci	lity acreage N/A

\*Inactive 2001 - 2003.

#### Waste Received: 2001, 2002, 2003

	Tons per year	Tons per day (average)
2001	0	0
2002	0	0
2003	0	0

#### **Inspections**

Facility inspected by Illinois EPA, Champaign Regional Office

#### **Contacts**

#### Owner Operator

Clinton Landfill Inc.\*\*

Ron Edwards
P.O. Box 9071
Peoria, IL 61612-9071

Clinton Landfill Inc.
Ron Edwards
P.O. Box 9071
Peoria, IL 61612-9071

Peoria, IL 61612-9071

**☎** 309-676-4893 **☎** 309-676-4893

<sup>\*\*</sup>A subsidiary of Coulter Companies, P.O. Box 9071, Peoria, IL 61612-9071, 309-676-4893.

#### **Macon County Composting Facility (LSW Transfer Station) (New)**

County	Macon
Municipality	Decatur
Location	4225 N. Bearsdale Road
Location <b>2</b>	N/A
Hours of operation	N/A
Waste accepted	Landscape waste only
Tipping fee	N/A
Owner	Edward Larry Garver, Jr.
Operator	Evans Recycling Inc.

#### **Facility Facts**

Identification number	1150150066
Opened, year	2003*
Facility acreage	2

\*Permit to operate issued 12-12-03.

#### Waste Received: 2001, 2002, 2003

	Tons per year	Tons per day (average)
2001	0	0
2002	0	0
2003	0	0

Tons per year and average tons per day not available.

#### **Inspections**

Facility inspected by Illinois EPA, Champaign Regional Office & Macon County

Solid Waste Management Dept.

#### **Contacts**

#### Owner

Edward Larry Garver, Jr. 3455 N. Bearsdale Road Decatur, IL 62526 217-428-1039

#### **Operator**

Evans Recycling Inc.
Rex D. Evans
1868 Midway Road
Murrayville, IL 62668
217-882-2081

Monticello
904 Allerton Road
N/A
Limited*
Municipal
\$0
City of Monticello
City of Monticello

\*Open two weeks each year for clean-up days: one week in the fall and one week in the spring.

#### **Facility Facts**

Identification number	1478040003
Opened, year	1984
Facility acreage	1.8

#### Waste Received: 2001, 2002, 2003

	Tons per year	Tons per day (average)
2001	1,400	0
2002	1,400	0
2003	1,400	0

Average tons per day is unknown.

#### Inspections

Facility inspected by Illinois EPA, Champaign Regional Office

#### Contacts

#### Owner

City of Monticello Floyd L. Allsop 210 N. Hamilton, P.O. Box 437 Monticello, IL 61856

**2**17-762-2583

#### Operator

City of Monticello Floyd L. Allsop 210 N. Hamilton, P.O. Box 437 Monticello, IL 61856 217-762-2583

#### **Paris Transfer Station (Active)**

Edgar
Paris
Two miles west on Springfield Road
217-463-9220
Mon Fri.: 9 a.m 4 p.m.
Municipal
N/A
City of Paris
Ingrum Waste Disposal**

#### **Facility Facts**

Identification number	0458080003
Opened, year	1979
Facility acreage	2
Facility acreage	2

#### Waste Received: 2001, 2002, 2003

	Tons per year	Tons per day (average)
2001	16,900	65
2002	0	0
2003	0	0

Tons per year and average tons per day not available for 2002 and 2003.

#### Inspections

Facility inspected by Illinois EPA, Champaign Regional Office

#### **Contacts**

#### **Owner** Operator

City of Paris City Building Paris, IL 61944

**2**17-465-7601

Ingrum Waste Disposal\*\*

Scott Ingrum

501 Grandview Ave., P.O. Box 1088

Paris, IL 61944

**2**17-465-3335

<sup>\*\*</sup>A subsidiary of Allied Waste Industries Inc., 15880 N. Greenway-Hayden Loop, Suite 100, Scottsdale, AZ 85260, 480-627-2700. Regional Office: 4340 Acer Grove Dr., Suite B, Springfield, IL 62707, 217-787-6079.

Shelbyville Dis	posal Service	Transfer	Station	(Active)

County	Shelby
Municipality	Shelbyville
Location	West Route 16
Location <b>2</b>	217-744-5625
Hours of operation	Mon Fri.: 5:30 a.m 3 p.m.; Sat.: 5:30 a.m noon
Waste accepted	Municipal
Tipping fee	N/A
Owner	Shelbyville Disposal Service Inc.
Operator	Shelbyville Disposal Service Inc.

#### **Facility Facts**

<b>Identification number</b>	1738170003
Opened, year	1984
Facility acreage	1

#### Waste Received: 2001, 2002, 2003

	Tons per year	Tons per day (average)
2001	6,000	17
2002	0	0
2003	0	0

Tons per year and average tons per day not available for 2002 and 2003.

#### **Inspections**

Facility inspected by Illinois EPA, Champaign Regional Office

#### Contacts

#### Owner

Shelbyville Disposal Service Inc. Marsha L. Grubb West Route 16, P.O. Box 143 Shelbyville, IL 62565 ☎ 217-774-5625

#### Operator

Shelbyville Disposal Service Inc. Marsha L. Grubb West Route 16, P.O. Box 143 Shelbyville, IL 62565 ☎ 217-774-5625

#### **Sullivan Transfer Station (Under Development)**

County	Moultrie
Municipality	Sullivan
Location	N/A
Location <b>2</b>	N/A
Hours of operation	Mon Sat.: 6 a.m 6 p.m.
Waste accepted	Municipal
Tipping fee	N/A
Owner	Allied Waste Transportation Inc.**
Operator	Allied Waste Transportation Inc.

#### **Facility Facts**

Identification number	1390300009
Opened, year	UD*
Facility acreage	3.66
*B :: 1 1 : 14.00.00 B :::	. 1

\*Permit to develop issued 4-22-99, Permit to operate not yet granted.

#### Waste Received: 2001, 2002, 2003

	Tons per year	Tons per day (average)
2001	0	0
2002	0	0
2003	0	0

Not open, not operating.

#### **Inspections**

Facility inspected by Illinois EPA, Champaign Regional Office

#### **Contacts**

#### **Owner** Operator

Allied Waste Transportation Inc.\*\* Allied Waste Transportation Inc.

Rich Galloway Rich Galloway

P.O. Box 137

Charleston, IL 61920

217-345-7404

P.O. Box 137

Charleston, IL 61920

217-345-7404

<sup>\*\*</sup>A subsidiary of Allied Waste Industries Inc., 15880 N. Greenway-Hayden Loop, Suite 100, Scottsdale, AZ 85260, 480-627-2700. Regional Office: 4340 Acer Grove Dr., Suite B, Springfield, IL 62707, 217-787-6079.

County	Champaign
Municipality	Champaign
Location	10 E. St. Mary's Road
Location <b>2</b>	217-244-7283
Hours of operation	Mon Fri.: 7 a.m 3:30 p.m.
Waste accepted	Recyclables & waste from University only
Tipping fee	\$7.56/cu. yd.
Owner	University of Illinois; Physical Plant Services Bldg.
Operator	University of Illinois; Waste Transfer & MRF

#### **Facility Facts**

<b>Identification number</b>	0190105219
Opened, year	1996
Facility acreage	2.2

#### Waste Received: 2001, 2002, 2003

	Tons per year	Tons per day (average)
2001	8,800	35
2002	0	0
2003	8,000	31

Tons per year and average tons per day not available for 2002.

#### **Inspections**

Facility inspected by Illinois EPA, Champaign Regional Office

#### **Contacts**

#### **Owner Operator**

University of Illinois; Physical Plant Services Bldg. Tim Hoss

1501 S. Oak St. Champaign, IL 61820

**2**17-244-7283

University of Illinois; Waste Transfer & MRF

Tim Hoss 1501 S. Oak St. Champaign, IL 61820 ☎ 217-244-7283

	d Disposal & Recycling Comp	Vermilion	
	Municipality	Danville	
	Location	601 E. Brickyard Road	
	Location <b>2</b>	217-443-3128	
	Hours of operation	Mon Fri. : 7 a.m 6 p	o.m.; Sat.: 7 a.m noon
	Waste accepted	Grass, leaves, brush	
	Owner	Brickyard Disposal & Recycling Inc.**	
*C: CD ::	Operator (1) ICII	City of Danville	
*City of Danvi	lle leases this property from the landfill.	*4 TP 4	
		ity Facts	
	Identification number	1838040029	
	Date/Year Open - Date/Year Closed	6-1-90 -	
	Permit Expires	4-1-06*	
	Facility Inspected By	Illinois EPA, Champaign Regional Office & Vermilion County Health Dept.	
*Renewal of pe	ermit issued 4-9-01.		
	Landscape Waste Received	l (cu. yds): 2001, 200	02 & 2003
	Grass	Leaves	Brush
	cu. yds.	cu. yds.	cu. yds.
2001	2,494	1,681	1,687
2002	2,795	1,523	1,690
2003	2,170	2,659	1,100
	Total Landscape Waste Rec	eived (tons): 2001, 20	002 & 2003
	2001 tons per year	1	,587
	2002 tons per year	6	5,008
	2003 tons per year	1	,565
	2003 Amounts Us	ed/Sold (cubic yards)	)
		ed/Sold (cubic yards) Composted	) Chipped/Shredded
		•	
		Composted	Chipped/Shredded
	Land Reclamation	Composted 0	Chipped/Shredded 0
	Land Reclamation Daily Landfill Cover	Composted 0 0	Chipped/Shredded 0 0
Land Appli	Land Reclamation Daily Landfill Cover Final Landfill Cover	Composted 0 0 0	Chipped/Shredded  0  0  0
Land Applic	Land Reclamation Daily Landfill Cover Final Landfill Cover Landscaping	0 0 0 0 0 970	Chipped/Shredded  0  0  0  260

Co	nta	cts

Operator

Brickyard Disposal & Recycling Inc.\*\* City of Danville Larry Shilling Timothy R. Smiley P.O. Box 985 17 W. Main St. Danville, IL 61834-0985 Danville, IL 61832 **2**17-442-8139 **2**17-431-2287

Owner

<sup>\*\*</sup>A subsidiary of Allied Waste Industries Inc., 15880 N. Greenway-Hayden Loop, Suite 100, Scottsdale, AZ 85260, 480-627-2700. Regional Office: 4340 Acer Grove Dr., Suite B, Springfield, IL 62707, 217-787-6079.

<b>Coles Cou</b>	nty Landfill Compost Facili	ty (Closed)				
	County	Coles				
	Municipality	Charleston				
	Location	6351 W. State St.				
	Location <b>2</b>	217-345-7404				
	Hours of operation					
	Waste accepted	N/A				
	Owner	Environmental Reclamat				
	Operator	Environmental Reclama	tion Co.**			
	Facil	ity Facts				
	Identification number	0298050007				
	Date/Year Open - Date/Year Closed	8-25-89 - 2002				
	Permit Expires	N/A				
	Facility Inspected By	Illinois EPA, Champaign	n Regional Office			
	Landscape Waste Received					
	Grass	Leaves	Brush			
	cu. yds.	cu. yds.	cu. yds.			
2001	485	728	3,882			
2002	5	5	10			
2003	0	0	0			
	Total Landscape Waste Rec	eived (tons): 2001, 20	002 & 2003			
	2001 tons per year		863			
	2002 tons per year		4			
	2003 tons per year		0			
Discontinued acc	cepting waste in 2002					
	2003 Amounts Us	ed/Sold (cubic yards)				
		Composted	Chipped/Shredded			
	Land Reclamation	0	0			
	Daily Landfill Cover	0	0			
	Final Landfill Cover	0	0			
	Landscaping	0	0			
Land Applica	ation at Agronomic Rates	0	0			
·	041	0	0			
	Other	U	O .			

#### **Contacts**

**Owner Operator** 

Environmental Reclamation Co.\*\*
Randy Salmich
P.O. Box 137
Charleston, IL 61920
217-345-7404

Environmental Reclamation Co.\*\*
Rich Galloway
P.O. Box 137
Charleston, IL 61920
217-345-7404

<sup>\*\*</sup>A subsidiary of Allied Waste Industries Inc., 15880 N. Greenway-Hayden Loop, Suite 100, Scottsdale, AZ 85260, 480-627-2700. Regional Office: 4340 Acer Grove Dr., Suite B, Springfield, IL 62707, 217-787-6079.

County	Macon	
Municipality	Decatur	
Location	3520 N. Bearsdale Road	
Location <b>2</b>	N/A	
Hours of operation	Mon Sat. : 7:30 a.m 4:3	0 p.m.
Waste accepted Owner		
Operator	Evans Recycling Inc.	
Maximum amounts accepted 55,300 cu. yds. per year. Site		on 12-12-03.
	cility Facts	
Identification number	·	
Date/Year Open - Date/Year Closed	6-15-90 -	
Permit Expires		
Facility Inspected By		egional Office & Macon County
Facility Inspected by	Solid Waste Mgt. Dept.	egional office & Macon County
Permit renewed for five more years on 12-12-03.		
Landscape Waste Receiv	ed (cu. yds): 2001, 2002 &	& 2003
Grass	Leaves	Brush
cu. yds.	cu. yds.	cu. yds.
<b>2001</b> 2,100	9,600	20,000
<b>2002</b> 0	0	0
<b>2003</b> 11,295	15,050	9,783
Voodchips also were counted as 1,897 cu. yds.		
Total Landscape Waste Re	eceived (tons): 2001, 2002	& 2003
2001 tons per year	5,760	)
2002 tons per year	(	)
2003 tons per year	9,280	)
ite inactive in 2002.		
	Jsed/Sold (cubic yards)	
	Used/Sold (cubic yards)  Composted	Chipped/Shredded
2003 Amounts U	Used/Sold (cubic yards) Composted	Chipped/Shredded
2003 Amounts U	Composted 0	0
2003 Amounts U  Land Reclamation Daily Landfill Cover	Composted 0 0	0 621
Land Reclamation Daily Landfill Cover Final Landfill Cover	Composted 0 0 0	0 621 0
Land Reclamation Daily Landfill Cover Final Landfill Cover Landscaping	Composted  0  0  0  260	0 621 0 0
Land Reclamation Daily Landfill Cover Final Landfill Cover Landscaping Land Application at Agronomic Rates	Composted  0 0 0 260 0	0 621 0 0
Land Reclamation Daily Landfill Cover Final Landfill Cover Landscaping Land Application at Agronomic Rates Other	Composted  0 0 0 260 0 0	0 621 0 0 0 798
Land Reclamation Daily Landfill Cover Final Landfill Cover Landscaping Land Application at Agronomic Rates	Composted  0 0 0 260 0	0 621 0 0
Land Reclamation Daily Landfill Cover Final Landfill Cover Landscaping Land Application at Agronomic Rates Other TOTAL	Composted  0 0 0 260 0 0	0 621 0 0 0 798
Land Reclamation Daily Landfill Cover Final Landfill Cover Landscaping Land Application at Agronomic Rates Other TOTAL Other: chipped/shredded is livestock bedding	Composted  0 0 0 260 0 0	0 621 0 0 0 798
Land Reclamation Daily Landfill Cover Final Landfill Cover Landscaping Land Application at Agronomic Rates Other TOTAL Other: chipped/shredded is livestock bedding	Composted  0 0 0 260 0 260 0 260	0 621 0 0 0 798
Land Reclamation  Daily Landfill Cover  Final Landfill Cover  Landscaping  Land Application at Agronomic Rates  Other  TOTAL  Other: chipped/shredded is livestock bedding  Owner	Composted  0 0 0 260 0 260 0 260 Contacts Operator	0 621 0 0 0 798
Land Reclamation Daily Landfill Cover Final Landfill Cover Landscaping Land Application at Agronomic Rates Other TOTAL Other: chipped/shredded is livestock bedding	Composted  0 0 0 260 0 260 0 260 Contacts	0 621 0 0 0 798
Land Reclamation  Daily Landfill Cover  Final Landfill Cover  Landscaping  Land Application at Agronomic Rates  Other  TOTAL  Other: chipped/shredded is livestock bedding  Owner  Edward Larry Garver, Jr.	Composted  0 0 0 260 0 260 0 260 Contacts Operator Evans Recycling Inc.	0 621 0 0 0 798

#### Onyx Valley View Landfill Compost Facility (Inactive, Expired Permit) County Macon Municipality Decatur Location 1363 Bear Road 217-963-2976 **Location** N/A\* Hours of operation Waste accepted Grass, leaves, brush Onyx Valley View Landfill Inc. Owner Operator Onyx Valley View Landfill Inc. \*No longer accepts yard waste as of June 2001. **Facility Facts Identification number** 1158040008 Date/Year Open - Date/Year Closed 3-26-90 - 9-02 **Permit Expires** 3-26-03\* **Facility Inspected By** Illinois EPA, Champaign Regional Office & Macon County Solid Waste Mgt. Dept. \*Site ceased accepting waste Sept. 2002; Permit now expired. Landscape Waste Received (cu. yds): 2001, 2002 & 2003 Grass Leaves **Brush** cu. yds. cu. yds. cu. yds. 0 0 0 2001 2002 0 0 0 0 0 0 2003 Total Landscape Waste Received (tons): 2001, 2002 & 2003 729 2001 tons per year 2002 tons per year 0 0 2003 tons per year 2003 Amounts Used/Sold (cubic yards) Composted Chipped/Shredded **Land Reclamation** 0 **Daily Landfill Cover** 0 0 **Final Landfill Cover** 0 0 0 0 Landscaping **Land Application at Agronomic Rates** 0 0 Other 0 0 **TOTAL** 0 0

#### **Contacts**

**Owner Operator** 

Onyx Valley View Landfill Inc. Chris Peters 1363 Bear Road Decatur, IL 62522

**217-963-2976** 

Onyx Valley View Landfill Inc. Chris Peters 1363 Bear Road

Decatur, IL 62522 **217-963-2976** 

<sup>\*\*</sup>An affiliate of Onyx North America, 125 S. 84th St., Suite 200, Milwaukee, WI 53214 and a subsidiary of Vivendi Environment, France, 414-479-7800, Regional office: 1525 Kautz Road, Suite 1000, West Chicago, IL 60185, 630-762-8000.

Со	ounty Champaign	
Municip	oality Urbana	
	ation 1210 E. University Av	e.
Locatio		
Hours of opera		
Waste acce	epted Grass, leaves, mixed by Winer City of Urbana, Public	
Oper	•	
Maximum amounts accepted 100,000 cu. yds. per year	·	Works Dept.
	<b>Facility Facts</b>	
Identification nur		
Date/Year Open - Date/Year Cl		
Permit Ex		
Facility Inspecte		an Regional Office
racinty inspecte	u by minois Et A, Champar	gii Regional Office
Landscane Waste Re	ceived (cu. yds): 2001, 20	02 & 2003
Grass	Leaves	Brush
cu. yds.	cu. yds.	cu. yds.
<b>2001</b> 442	38,827	1,964
<b>2002</b> 796	38,769	1,513
<b>2003</b> 1,180	37,160	10,267
Clean brush & 50% mixed material is processed into wo	<u> </u>	10,207
	e Received (tons): 2001, 2	2002 & 2003
2001 tons per	· · · · · · · · · · · · · · · · · · ·	2,054
2002 tons per	J · · ·	1,754
2003 tons per	•	0,985
	<u>, , , , , , , , , , , , , , , , , , , </u>	
2003 Amour	nts Used/Sold (cubic yards	s)
	Composted	Chipped/Shredded
	Composicu	**
Land Reclamation	0	0
		300
Land Reclamation  Daily Landfill Cover  Final Landfill Cover	0	
Daily Landfill Cover Final Landfill Cover	0 800 0	300
Daily Landfill Cover Final Landfill Cover Landscaping	0 800 0 1,263	300 0 4,165
Daily Landfill Cover Final Landfill Cover Landscaping Land Application at Agronomic Rates	0 800 0 1,263 0	300 0 4,165 0
Daily Landfill Cover Final Landfill Cover Landscaping Land Application at Agronomic Rates Other	0 800 0 1,263 0 1,000	300 0 4,165 0
Daily Landfill Cover Final Landfill Cover Landscaping Land Application at Agronomic Rates Other TOTAL	0 800 0 1,263 0	300 0 4,165 0
Daily Landfill Cover Final Landfill Cover Landscaping Land Application at Agronomic Rates Other TOTAL	0 800 0 1,263 0 1,000 3,063	300 0 4,165 0
Daily Landfill Cover Final Landfill Cover Landscaping Land Application at Agronomic Rates Other TOTAL Other: on-site revegetation efforts at landfill.	0 800 0 1,263 0 1,000 3,063	300 0 4,165 0
Daily Landfill Cover Final Landfill Cover Landscaping Land Application at Agronomic Rates Other	0 800 0 1,263 0 1,000 3,063	300 0 4,165 0
Daily Landfill Cover Final Landfill Cover Landscaping Land Application at Agronomic Rates Other TOTAL Other: on-site revegetation efforts at landfill.  Dwner City of Urbana, Public Works Dept.	0 800 0 1,263 0 1,000 3,063  Contacts Operator City of Urbana, Public V	300 0 4,165 0 0 4,465
Daily Landfill Cover Final Landfill Cover Landscaping Land Application at Agronomic Rates Other TOTAL Other: on-site revegetation efforts at landfill.  Owner City of Urbana, Public Works Dept. Michael J. Brunk	0 800 0 1,263 0 1,000 3,063  Contacts Operator City of Urbana, Public Michael J. Brunk	300 0 4,165 0 0 4,465
Daily Landfill Cover Final Landfill Cover Landscaping Land Application at Agronomic Rates Other TOTAL Other: on-site revegetation efforts at landfill.  Dwner City of Urbana, Public Works Dept.	0 800 0 1,263 0 1,000 3,063  Contacts Operator City of Urbana, Public V	300 0 4,165 0 0 4,465 Works Dept.

### **Region Five: West Central Illinois**

# Landfills Transfer Stations Compost Facilities



Sangamon Valley Landfill, Springfield re-opened in July 2003 after remedial efforts were accomplished by its new owner/operator.

ASTE LANDFILLED IN WEST CENTRAL ILLINOIS (REGION Five) during 2003 amounted to only 3.2 percent of the state's total, the lowest in the State.

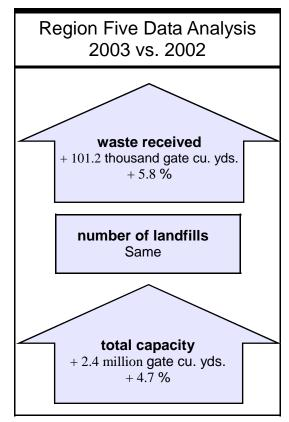
Region Five's four active landfills accepted less than 1.8 million gate cubic yards of waste during 2003. This volume differed slightly from 2002's total waste landfilled by 5.8 percent, or an increase of just more than 101 thousand gate cubic yards.

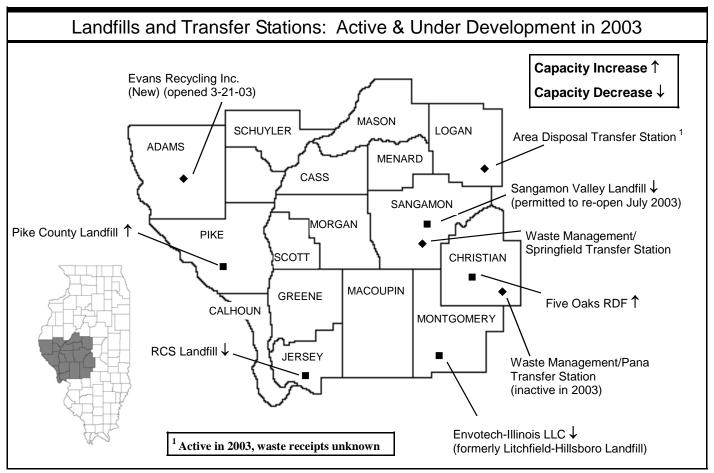
#### Landfill life exceeds statewide average

As a region, West Central Illinois has the second most landfill life remaining: 29 years; Region Three (Peoria/Quad Cities) has more landfill life at 41 years. On the low end, East Central Illinois (Region 4) has four years remaining and Region Four (Chicago Metropolitan Area) has five.

Thirty miles from Springfield, in nearby Christian County, Five Oaks Recycling and Disposal Facility, Taylorville, is ranked fifth in terms of capacity remaining at Illinois landfills as of Jan. 1, 2004.

New cells opened in three landfills in the region during 2003 and early 2004.





## Region Five Solid Waste Statistics

Counties 17
Area (square miles) 9,408
Population (est.) 561,925

Landfill life expectancy
Years remaining 29\*

Landfills
Active in 2003 5
Open past 2003 5

Transfer Stations
Active in 2003 3

Compost facilities
Active in 2003 2

\*Total remaining capacity (from table below) divided by total waste accepted. Tells how long the region may be served by local landfills at current disposal rates, barring capacity adjustments, until capacity is depleted.

## Region Five Landfill Capacity

Increases

Pike County LF New 5.2 ac. Phase 10 and 11A opened

on 1-16-04

Envotech-Illinois LLC New 4.1 ac. Cell 7,

Phase 2B, opened 12-22-03

#### Inactive landfill re-opens in July 2003

As of Jan. 1, 2004, the Region's landfills reported a total landfill capacity of 53.9 million gate cubic yards, an increase of about 4.7 percent from the year before.

Sangamon Valley Landfill has reported capacity since the site was deactivated in 1995. Still considered to be inactive during the first half of 2003, new owners reported a certified capacity of 9.1 million gate cubic yards as of Jan. 1, 2004, after re-opening in July.

Sangamon Valley Landfill's owners re-activated the site with Illinois EPA's approval on July 7, 2003. That was the date the operators opened Cell 1A, Area II. Average receipts might meet 500,000 gate cubic yards of waste per year upon re-opening, according to the site's owner and operator.

#### New cells open at other landfills

A new 4.1 acre cell opened at Envotech-Illinois LLC, Litchfield, and its capacity was added to the regional total reported on Jan. 1, 2004. This is in addition to the 4.5 acre cell that opened on May 22, 2002, at this landfill. On Jan. 16, 2004, Pike County Landfill received a permit to operate Phase 10 and 11A, adding 5.2 acres to their permitted disposal area.

#### Three counties have delegation agreements

The Illinois EPA has delegated inspection authority to the Christian County Solid Waste Management Department, Montgomery County Coordinated Services Office and Sangamon County Department of Public Health.

Delegation agreements authorize these agencies to conduct many of the duties that would otherwise have to be performed by the Illinois EPA field office: investigating and enforcing suspected violations of

#### Landfills: Waste Accepted 2003; Remaining Capacities Jan. 1, 2004

			Was	stes	Capa	city	Disp. Area	Close
	Municipality	County	Cu. Yds.	Rank <sup>1</sup>	Cu. Yds.	Rank <sup>2</sup>	Acres	Year
Envotech-Illinois, L.L.C.	Litchfield	Montgomery	405,365	27	4,023,000	29	62	2014
Five Oaks RDF *	Taylorville	Christian	765,270	19	29,729,000	5	175	2042
Pike County Landfill 3 *	Baylis	Pike	340,583	32	8,171,000	21	69	2028
RCS Landfill	Jerseyville	Jersey	144,513	43	2,919,000	35	23.6	2024
Sangamon Valley Landfill 4	Springfield	Sangamon	193,379	40	9,082,000	18	74.42	2024
Totals			1,849,110		53,924,000			

<sup>\*</sup> Two landfills accepted out-of-state waste during 2003 from six states totaling 48,238 gate cubic yards, or 2.6% of the region's total.

<sup>&</sup>lt;sup>1</sup> Standing among 50 landfills that accepted waste during 2003.

<sup>&</sup>lt;sup>2</sup> Standing among 49 landfills that reported capacity as of Jan. 1, 2004.

<sup>&</sup>lt;sup>3</sup> Phase 10 and 11A opened on 1-16-04.

<sup>&</sup>lt;sup>4</sup> Cell 1A, Area II became active during second half of 2003.

land pollution laws and reports of open dumping, and inspecting landfills, transfer stations and compost facilities permitted through the Agency's Bureau of Land.

(Inspections also include industrial landfills, or monofills, and landfills that closed prior to 2001; these facilities are not included in this report.)

Christian and Montgomery counties each have an active landfill, whereas Sangamon County's sole landfill was re-activated in 2003.

Sangamon County has an active transfer station; Montgomery County and Christian County do not. Sangamon County has a compost facility.

## Transfer station's activity in 2003 is largely Springfield's waste

Only one of Region Five's three transfer stations voluntarily reported accepting municipal waste during 2003. So 165,000 tons of waste reported being transferred is only part of the picture.

Evans Recycling Inc. operates a new landscape waste transfer operation in Quincy. It opened on March 21, 2003.

Transfer Stations: Waste Handled 2003				
	Municipality	County	Tons	
Area Disposal 1	Lincoln	Logan	0	
NEW Evans Recycling Inc. 1	Quincy	Adams	0	
Waste Mgt./Springfield	Springfield	Sangamon	165,000	
Total			165,000	
<sup>1</sup> Active in 2003, waste receipts unknown.				

#### Compost facility in Quincy closes in 2003

More than 15 gate tons of landscape wastes (an amount less than one percent of regional wastes landfilled) were processed through the region's only compost site active in 2003. It accepts landscape waste from the State Capitol complex in downtown Springfield.

Quincy Compost Facility certified closed on July 30, 2003. The City of Quincy is now managing their landscape waste through a municipal contract with a private hauler.

Compost Facilities: Waste Accepted 2003			
	Municipality	County	Tons
Dirksen Parkway Compost	Springfield	Sangamon	15
Total			15

#### **Questions and Complaints**

Illinois EPA Region Five personnel investigate reports of suspected illegal waste disposal, and inspect the region's landfills, transfer stations and compost facilities, except in **Christian**, **Montgomery and Sangamon counties**, where joint responsibility has been delegated to local authorities.

Questions or complaints concerning pollution control facilities, open dumping or other incidents should be directed to the office having jurisdiction over the site:

Illinois EPA 4500 South Sixth Street Road Springfield, IL 62706 Phone: 217-786-6892 Fax: 217-786-6357

Christian County Solid Waste Management Department 214 W. Market St. Taylorville, IL 62568 Phone: 217-287-2334

Fax: 217-287-7755

Montgomery County Coordinated Services

#1 Courthouse Square P.O. Box 122 Hillsboro, IL 62049 Phone: 217-532-9577

Fax: 217-532-9585

Sangamon County Department of Public Health 2501 N. Dirksen Parkway

Phone: 217-535-3100 Fax: 217-535-3104

Springfield, IL 62702-1405

#### Municipal Waste Management Plans

The Solid Waste Planning and Recycling Act requires all Illinois counties and the city of Chicago to develop, adopt and implement 20-year municipal waste management plans.

Plans include programs and recommendations to achieve solid waste management goals, which typically include waste reduction, recycling, incineration and landfilling as program options.

The law requires each plan to include a program designed to recycle 15 percent of municipal waste by the end of the third year of the program and 25 percent of municipal waste by the end of the fifth year, depending upon the availability of markets.

Every five years each plan must identify changes in planning areas, evaluate progress in plan implementation and, if necessary, revise plan recommendations and goals. The county also has the option of updating its solid waste generation rate. The plan is then submitted to the Illinois EPA for review and comment.

Five year plan updates have been adopted by Brown, Calhoun, Cass, Christian, Greene, Logan, Macoupin, Mason, Menard, Montgomery, Morgan, Pike, Sangamon, Schuyler, and Scott Counties.

Additionally, Sangamon County completed its ten year plan update.

Questions concerning these plans and their availability should be directed to the appropriate local administrators listed in Appendix K of this report.

Details concerning Region Five landfills, transfer stations and compost facilities follow on pages R5.5 through R5.16.

## Recycling rates range from more than 1.3 to 43.8 percent, for an average rate of 15.2 percent

The Illinois EPA encourages but does not regulate recycling, and is not obligated to collect and report recycling data; it does, however, as a public service, seek this information from county recycling coordinators.

Six recycling coordinators (out of 17 counties) in Region Five provided new data for 2003.

The multi-year average for the full region, which includes recycling data reaching back to 1992, is 15.2 percent. ◆

#### Municipal Waste Recycled **Waste Generated** Waste Recycled Estimated **Population** PCD Tons County Tons Percent Adams 68,277 74,763 6.0 19,438 26.0 Brown 1 6,345 2.6 90 3.0 2,965 Calhoun 4,960 2,879 3.2 36 1.3 Cass 1 13,223 7.245 3.0 1.6 117 Christian 35,372 23,994 3.7 43.8 10,498 Greene 14,573 10,904 4.1 1.3 146 5.3 Jersey 23,018 21,003 5.0 1,120 Logan 1 & 2 31.183 20.500 3.6 5.000 24.4 Macoupin 49.019 18.786 2.1 3.243 17.3 Mason 1 16.885 9.193 3.0 242 2.6 Menard 12,345 6,485 2.9 103 1.6 Montgomery 17.341 3.1 4.258 24.6 30.652 Morgan 28.2 36,616 28,734 4.3 8,103 Pike 1 17,287 9,709 3.1 293 3.0 Sangamon 188,951 276,135 8.0 28,848 10.4 Schuyler 1 7,625 4,217 3.0 112 2.7 Scott 1 2.7 5.591 3.192 3.1 85

538.045

5.2

81.732

15.2%<sup>3</sup>

561,922

**Totals** 

<sup>&</sup>lt;sup>1</sup> Has residential recycling ordinance.

<sup>&</sup>lt;sup>2</sup> Has commercial recycling ordinance.

<sup>&</sup>lt;sup>3</sup> Regional average.

#### **Envotech-Illinois LLC\* County** Montgomery Municipality Litchfield Location Route 16 East **Location** 217-324-2811 Mon.-Sat.: 6 a.m. - 6 p.m. Hours of operation Waste accepted Municipal, nonhazardous special Tipping fee \$18.34 per ton Envotech-Illinois LLC\*\* Owner Envotech-Illinois LLC\*\* Operator \*Also known as Litchfield-Hillsboro Landfill **Facility Facts**

Tachi	ty racis
Identification number	1358150007
Design capacity, airspace cu.yds.	5,546,400
Total permitted landfill area, acres	4.5
Permitted disposal area, acres	62
Highest permitted elevation, feet (msl)	723
Leachate monitoring stations	3
Groundwater monitoring wells	13
Methane collection system	Gas-to-energy (Active)*
Years remaining, estimated by landfill	10
Date/year to open Date/year to close	1976 - 2014
*Mod #25 approved on 5-22-02 the operation for Cell 7 Phase	a 2A (4.5 ac.) and Mod. #30 approved on 12-22-03, the operation

<sup>\*</sup>Mod. #25 approved on 5-22-02, the operation for Cell 7, Phase 2A (4.5 ac.) and Mod. #30 approved on 12-22-03, the operation of Cell 7, Phase 2B (4.1 ac.). Permit Mod. #27 approved the active landfill gas collection and disposal system on 7-1-03.

#### Waste Received: 2001, 2002, 2003

	TOTAL WASTE ACCEPTED			OUT-OF-ST	TE WASTE AC	CCEPTED
	gate cu. yds	tons	tons/day	gate cu/yds.	tons	% of total
2001	399,935	121,192	466	564	171	0
2002	468,325	141,917	546	0	0	0
2003	405,365	122,838	472	0	0	0

2001 State of Origin: Illinois, Missouri 2002 State	of Origin: Illinois only 20	303 State of Origin: Illinois only
---	-----------------------------	------------------------------------

Remaining Capacities: Jan. 1, 2003 and Jan. 1, 2004				
2003 certified gate cu. yds. (tons)	4,258,000	(1,290,000)		
2004 certified gate cu. yds. (tons)	4,023,000	(1,219,000)		

Audits and Inspections			
Solid Waste Mgt. Fees paid in 2003	\$135,374		
LF Paid Local SW Fees to County/City	False		
Facility inspected by	Illinois EPA, Springfield Regional Office & Montgomery		
	County Health Department		

#### Contacts

Owner

Envotech-Illinois LLC\*\*
2782 Landfill Trail, P.O. Box 97
Litchfield, IL 62056
Contact: Tim Johnson

217-324-2811

#### Operator

Envotech-Illinois LLC\*\*
2782 Landfill Trail, P.O. Box 97
Litchfield, IL 62056
Contact: Tim Johnson

217-324-2811

\*\*A subsidiary of Allied Waste Industries Inc., 15880 N. Greenway-Hayden Loop, Suite 100, Scottsdale, AZ 85260, 480-627-

#### Five Oaks Recycling and Disposal Facility

County	Christian		
Municipality	Taylorville		
Location	890 E. 1500 North Road		
Location <b>2</b>	217-824-3942 Ext. 115		
Hours of operation	Hours of operation MonSat.: 4 a.m 6 p.m.; Sun.: 8 a.m 1 p.m.		
Waste accepted	Municipal, nonhazardous special, liquids for solidification		
Tipping fee	\$32 per ton		
Owner	Waste Management of Illinois Inc.**		
Operator	Waste Management of Illinois Inc.**		

#### **Facility Facts**

racinty racis					
Identification number	0218160006				
Design capacity, airspace cu.yds.	13,887,700				
Total permitted landfill area, acres	213				
Permitted disposal area, acres	175				
Highest permitted elevation, feet (msl)	685				
Leachate monitoring stations	3				
Groundwater monitoring wells	18				
Methane collection system	Active extraction with flare*				
Years remaining, estimated by landfill	39				
Date/year to open Date/year to close	12-31-78 - 2042				
13.5 1 1/04					

<sup>\*</sup>Mod. #31 to permit on 2-13-03, approves operation of active gas management system in Unit 6, Ph. III, Units 7-I and 7-II.

#### Waste Received: 2001, 2002, 2003

	TOTAL WASTE ACCEPTED			OUT-OF-STATE WASTE ACCEPTED		
	gate cu. yds	tons	tons/day	gate cu/yds.	tons	% of total
2001	976,615	295,944	1,138	11,605	3,517	1
2002	841,367	254,960	981	12,580	3,812	1
2003	765,270	231,900	892	3,508	1,063	0

2001 State of Origin: Georgia, Illinois, Indiana, Kansas, Kentucky, Missouri, Wisconsin 2002 State of Origin: Georgia, Illinois, Indiana, Kansas, Kentucky, Missouri, Wisconsin 2003 State of Origin: Georgia, Illinois, Indiana, Kansas, Missouri, Wisconsin

#### Remaining Capacities: Jan. 1, 2003 and Jan. 1, 2004

2003 certified gate cu. yds. (tons)	29,188,000	(8,845,000)
2004 certified gate cu. yds. (tons)	29,729,000	(9,009,000)

#### **Audits and Inspections**

Solid Waste Mgt. Fees paid in 2003	\$309,759
LF Paid Local SW Fees to County/City	Christian
Facility inspected by	Illinois EPA, Springfield Regional Office & Christian County

Solid Waste Management Department

#### **Contacts**

#### Owner

Waste Management of Illinois Inc.\*\*
890 East 1500 North Road
Taylorville, IL 62568
Contact: Mark Baccadutre

217-824-3942

#### **Operator**

Waste Management of Illinois Inc.\*\*
890 East 1500 North Road
Taylorville, IL 62568
Contact: Mark Baccadutre

**2**17-824-3942

<sup>\*\*</sup>A subsidiary of Waste Management of IL & Waste Management Inc. Midwest, 1001 Fannin, Suite 4000, Houston, TX 77002, 713-512-6200. Regional Office: Waste Management of Illinois Inc., 1411 Opus Place, Suite 400, Downers Grove, IL 60515, 630-724-8400.

## Pike County Landfill County Pike Municipality Baylis Location Rural Route 1, Box 60 Location 217-833-2732 Hours of operation Mon.-Sat.: 6 a.m. - 6 p.m. Waste accepted Municipal, nonhazardous special Tipping fee \$37 per cubic yard

Pike County Landfill Inc.\*\*

Pike County Landfill Inc.\*\*

Identification number1498160001Design capacity, airspace cu.yds.4,700,000Total permitted landfill area, acres77Permitted disposal area, acres69*Highest permitted elevation, feet (msl)836	Facility Facts			
Total permitted landfill area, acres 77  Permitted disposal area, acres 69*	Identification number	1498160001		
Permitted disposal area, acres 69*	Design capacity, airspace cu.yds.	4,700,000		
• • • • • • • • • • • • • • • • • • • •	Total permitted landfill area, acres	77		
Highest permitted elevation, feet (msl) 836	Permitted disposal area, acres	69*		
	Highest permitted elevation, feet (msl)	836		
Leachate monitoring stations 5	Leachate monitoring stations	5		
Groundwater monitoring wells 11	Groundwater monitoring wells	11		
Methane collection system Yes	Methane collection system	Yes		
Years remaining, estimated by landfill 24	Years remaining, estimated by landfill	24		
Date/year to open Date/year to close 12-31-75 - 2028	Date/year to open Date/year to close	12-31-75 - 2028		

<sup>\*</sup>Permit modification #36 approved on 1-16-04, Phases 10 and 11A (5.2 ac.).

Owner

Operator

Waste Received: 2001, 2002, 2003						
	TOTAL	WASTE ACCEPTE	<b>D</b>	OUT-OF-STATE WASTE ACCEPTED		
	gate cu. yds	tons	tons/day	gate cu/yds.	tons	% of total
2001	319,498	96,818	372	18,628	5,645	6
2002	329,660	99,897	384	43,456	13,168	13
2003	340,583	103,207	397	44,730	13,555	13
2001 64-4-	-f O-i-i III:i- I-	M:: N-1	1 2002 64-4	f O.: -: III::. 1	M:: N-	l1 2002

2001 State of Origin: Illinois, Iowa, Missouri, Nebraska 2002 State of Origin: Illinois, Iowa, Missouri, Nebraska 2003 State of Origin: Illinois, Iowa, Missouri

Remaining Capacities: Jan. 1, 2003 and Jan. 1, 2004				
2003 certified gate cu. yds. (tons)	5,736,000	(1,738,000)		
2004 certified gate cu. yds. (tons)	8,171,000	(2,476,000)		

Audits and Inspections					
Solid Waste Mgt. Fees paid in 2003 \$163,931					
LF Paid Local SW Fees to County/City	False				
Facility inspected by Illinois EPA, Springfield Regional Office					

#### **Contacts**

#### Owner

Pike County Landfill Inc.\*\*
4700 Sterling Ave., P.O. Box 9071
Peoria, IL 61612-9071
Contact: Ron L. Edwards

☎ 309-676-4893 Ext. 204

#### Operator

Pike County Landfill Inc.\*\*
4700 Sterling Ave., P.O. Box 9071
Peoria, IL 61612-9071
Contact: Ron L. Edwards
309-676-4893 Ext. 204

<sup>\*\*</sup>A separately incorporated affiliate of Peoria Disposal Co.

RCS Inc. Landfill	
County	Jersey
Municipality	Jerseyville
Location	23407 W. Crystal Lake Road
Location <b>2</b>	618-498-2024
Hours of operation	MonSat.: 6 a.m 6 p.m.
Waste accepted	Municipal, nonhazardous special
Tipping fee	\$35 per ton
Owner	RCS Inc. Landfill**
Operator	RCS Inc. Landfill**

Facility Facts					
<b>Identification number</b> 0830250012					
Design capacity, airspace cu.yds.	2,526,239				
Total permitted landfill area, acres	190.6				
Permitted disposal area, acres	23.6				
Highest permitted elevation, feet (msl)	662				
Leachate monitoring stations	2				
Groundwater monitoring wells	9				
Methane collection system	None				
Years remaining, estimated by landfill	20				
Date/year to open Date/year to close	1-31-95 - 2024				

#### Waste Received: 2001, 2002, 2003

	TOTAL WASTE ACCEPTED		OUT-OF-STATE WASTE ACCEPTED			
	gate cu. yds	tons	tons/day	gate cu/yds.	tons	% of total
2001	82,331	24,949	96	0	0	0
2002	108,522	32,885	126	0	0	0
2003	144,513	43,792	168	0	0	0
2001 State	of Origin: Illinois only	2002 State of	f Origin: Illinois only	2003 State of C	rigin: Illinois only	

Remaining Capacities: Jan. 1, 2003 and Jan. 1, 2004			
2003 certified gate cu. yds. (tons)	3,073,000	(931,000)	
2004 certified gate cu. vds. (tons)	2,919,000	(885,000)	

Audits and Inspections		
Solid Waste Mgt. Fees paid in 2003 \$45,090		
LF Paid Local SW Fees to County/City	False	
Facility inspected by	Illinois EPA, Springfield Regional Office	

#### **Contacts**

**Operator** 

Owner

RCS Inc. Landfill\*\*
23407 W. Crystal Lake Road
Jerseyville, IL 62052
Contact: Jay Ross
\$\mathbb{\alpha}\$ 618-498-2024

RCS Inc. Landfill\*\*
23407 W. Crystal Lake Road
Jerseyville, IL 62052
Contact: Jay Ross
\$\mathbb{\alpha}\$ 618-498-2024

\*\*A subsidiary of Allied Waste Industries Inc., 15880 N. Greenway-Hayden Loop, Suite 100, Scottsdale, AZ 85260, 480-627-2700. Regional Office: 12976 St. Charles Rock Road, Bridgeton, MO 63044, 314-739-5099.

## Sangamon Valley Landfill (Inactive, Now Active)\* County Sangamon

County	Sangamon
<u>Municipality</u>	Springfield
Location	2565 Sand Hill Road
Location <b>2</b>	217-528-9256
Hours of operation	Mon Fri.: 6 a.m 6 p.m.; Sat.: 6 a.m noon
Waste accepted	Municipal, nonhazardous special
Tipping fee	N/A
Owner	Sangamon Valley Landfill Inc.**
Operator	Sangamon Valley Landfill Inc.**

<sup>\*</sup>Permitted to re-open July 7, 2003.

#### **Facility Facts**

	•
Identification number	1678220037
Design capacity, airspace cu.yds.	1,405,222 (Area I) + 5,135,625 (Area II)
Total permitted landfill area, acres	198.24
Permitted disposal area, acres	24.11 (Area I) + 50.31 (Area II) = 74.42*
Highest permitted elevation, feet (msl)	668 (Area I); 654 (Area II)
Leachate monitoring stations	4
Groundwater monitoring wells	34
Methane collection system	Gas-to-energy
Years remaining, estimated by landfill	20
Date/year to open Date/year to close	3-12-81 - 2024
17 1 2000 101 777 110 2102 1 1	1.1 0.0 1991

<sup>\*</sup>Permit 2000-131-LFM approved 10-24-02 reduced capacity remaining to 9.2 million gate cu. yds. Permit Mod. #4 issued 7-7-03 allowed Cell 1A, Area II to operate. Active only second half of 2003.

#### Waste Received: 2001, 2002, 2003

				, ,		
	TOTAL WASTE ACCEPTED		OUT-OF-STATE WASTE ACCEPTED			
	gate cu. yds	tons	tons/day	gate cu/yds.	tons	% of total
2001	0	0	0	0	0	0
2002	0	0	0	0	0	0
2003	193,379	58,600	225	0	0	0
2001 State of	of Origin: N/A	2002 State of Origin: N/	A 2003 Sta	te of Origin: Illinois o	nlv	

#### Remaining Capacities: Jan. 1, 2003 and Jan. 1, 2004

2003 certified gate cu. yds. (tons)	9,244,000	(2,801,000)	
2004 certified gate cu. yds. (tons)	9,082,000	(2,752,000)	

#### **Audits and Inspections**

Solid Waste Mgt. Fees paid in 2003	\$96,129
LF Paid Local SW Fees to County/City	False
Facility inspected by	Illinois EPA, Springfield Regional Office & Sangamon County

spected by Illinois EPA, Springfield Regional Office & Sangamon County
Department of Public Health

#### **Contacts**

#### Owner

Sangamon Valley Landfill Inc.\*\*
4340 Acer Grove Dr., Suite B
Springfield, IL 62707
Contact: Randy Salmich

217-787-6079

#### **Operator**

Sangamon Valley Landfill Inc.\*\* 2565 Sand Hill Road Springfield, IL 62707 Contact: Tim Johnson ■ 217-528-9256

<sup>\*\*</sup>A subsidiary of Allied Waste Industries Inc., 15880 N. Greenway-Hayden Loop, Suite 100, Scottsdale, AZ 85260, 480-627-2700. Regional Office: 4340 Acer Grove Dr., Suite B, Springfield, IL 62707, 217-787-6079.

#### **Area Disposal Transfer Station (Active)**

Logan
Lincoln
835 1575th St.
217-735-5881
Mon Fri.: 8 a.m 5 p.m.
Municipal, recyclables
N/A
Area Disposal Co.**
Area Disposal Co.**

#### **Facility Facts**

Identification number	1078160001
Opened, year	1982
Facility acreage	15-20

#### Waste Received: 2001, 2002, 2003

	Tons per year	Tons per day (average)
2001	0	0
2002	0	0
2003	0	0

Tons per year and average tons per day not available.

#### **Inspections**

Facility inspected by Illinois EPA, Springfield Regional Office

#### **Contacts**

#### **Owner**

#### Operator

Area Disposal Co.\*\*
Ron Edwards
P.O. Box 9071
Peoria, IL 61612-9071

309-676-4893

Area Disposal Co.\*\*
Ron Edwards
P.O. Box 9071
Peoria, IL 61612-9071

309-676-4893

<sup>\*\*</sup>A subsidiary of Coulter Companies, P.O. Box 9071, Peoria, IL 61612-9071, 309-676-4893.

#### **Evans Recycling Inc. (New)** County Adams Municipality Quincy Location 711 W. Radio Rd. Location **2** N/A **Hours of operation** Mon. - Sun. 6 a.m. - 6 p.m. Waste accepted Landscape waste only\* Tipping fee N/A Owner Evans Recycling Inc. Operator Evans Recycling Inc. \*Maximum amounts accepted 15,000 cu. yds. per year. **Facility Facts** 0010655258 **Identification number** Opened, year 2003\* Facility acreage 26.69 \*Permitted to develop and operate on 3-21-03. Waste Received: 2001, 2002, 2003 Tons per year Tons per day (average) 0 0 2001 0 0 2002 0 0 2003 Tons per year and average tons per day not available. **Inspections** Illinois EPA, Springfield Regional Office Facility inspected by **Contacts** Owner **Operator** Evans Recycling Inc. Evans Recycling Inc. Rex D. Evans Rex D. Evans 1868 Midway Road 1868 Midway Road Murrayville, IL 62688 Murrayville, IL 62668 **2**17-882-2081 **2**17-882-2081

Waste Management/Pana	<b>Transfer Station</b>	(Inactive)*
,, 00000 1,1001100 801110110, 1 001100		(,

County	Christian
Municipality	Pana
Location	500 N. Hickory
Location <b>2</b>	217-562-4011
Hours of operation	N/A
Waste accepted	Municipal
Tipping fee	N/A
Owner	Waste Management of Illinois Inc.**
Operator	Waste Management of Illinois Inc.**
*I :	

\*Inactive as of April 2002 and in 2003.

#### **Facility Facts**

Identification number	0218100002
Opened, year	1978
Facility acreage	2
1 / 1	1978 2

#### Waste Received: 2001, 2002, 2003

	Tons per year	Tons per day (average)
2001	1,102	18
2002	179	14
2003	0	0

#### **Inspections**

Facility inspected by

Illinois EPA, Springfield Regional Office & Christian County Solid Waste Management Department

#### **Contacts**

#### **Owner** Operator

Waste Management of Illinois Inc.\*\*
Mark Baccadutre
890 E. 1500 N. Road
Taylorville, IL 62568

**2**17-824-3942 Ext. 115

Waste Management of Illinois Inc.\*\*

Mark Baccadutre 890 E. 1500 N. Road Taylorville, IL 62658 ☎ 217-824-3942 Ext. 115

\*\*A subsidiary of Waste Management Inc. Midwest, 1001 Fannin, Suite 4000, Houston, TX 77002, 713-512-6200. Address given for owner/operator is for Five Oaks Recycling & Disposal Facility.

## Waste Management/Springfield Transfer Station (Active)

County	Sangamon
Municipality	Springfield
Location	3000 E. Ash St.
Location 🖀	217-523-5497
Hours of operation	Mon Fri.: 7 a.m 3 p.m.; Sat.: 8 a.m 11 a.m.
Waste accepted	Municipal, recyclables, solid waste
Tipping fee	\$42/ton
Owner	Waste Management of Illinois Inc.**
Operator	Waste Management of Illinois Inc.**

#### **Facility Facts**

Identification number	1671200127
Opened, year	1980
Facility acreage	3.6

#### Waste Received: 2001, 2002, 2003

	Tons per year	Tons per day (average)
2001	0	0
2002	167,517	500
2003	165,000	500

Tons per year and average tons per day not available for 2001.

#### Inspections

**Facility inspected by** Illinois EPA, Springfield Regional Office & Sangamon County Department of Public Health

#### **Contacts**

#### **Owner** Operator

Waste Management of Illinois Inc.\*\* Roy Whittinghill 3000 E. Ash St. Springfield, IL 62703

**2**17-523-5498 Ext. 102

Waste Management of Illinois Inc.\*\*
Roy Whittinghill

3000 E. Ash St. Springfield, IL 62703 ☎ 217-523-5498 Ext. 102

\*\*A subsidiary of Waste Management of IL & Waste Management Inc. Midwest, 1001 Fannin, Suite 4000, Houston, TX 77002, 713-512-6200. Regional Office: Waste Management of Illinois Inc., 1411 Opus Place, Suite 400, Downers Grove, IL 60515, 630-724-8400.

	County	Sangamon	
	Municipality	Springfield	
	Location	2901 S. Dirksen Parkv	vay
	Location 🖀	N/A	
	Hours of operation	N/A	
	Waste accepted	Grass, leaves, brush	. 10
	Owner Operator	Secretary of State, Phy Secretary of State, Phy	
	Орегани	Secretary of State, 1 hy	ysicai Scivices
	Facil	ity Facts	
	Identification number	1671200110	
	Date/Year Open - Date/Year Closed	6-22-90 -	
	Permit Expires	1-11-04*	
	Facility Inspected By	Illinois EPA, Springfie Department of Public	eld Regional Office & Sangamon Count Health
Permit renewal	under review (Log 2003-428).		
	Landscape Waste Received	d (cu. yds): 2001, 20	002 & 2003
	Grass	Leaves	Brush
•	cu. yds.	cu. yds.	cu. yds.
2001	15	20	9
2002	14	21	10
2003	15	35	10
	Total Landscape Waste Rec	eived (tons): 2001. (	2002 & 2003
	2001 tons per year	cived (tolis): 2001, 2	11
	2002 tons per year		11
	2003 tons per year		15
		ed/Sold (cubic yard	·
		Composted	Chipped/Shredded
	Land Reclamation	0	0
	Daily Landfill Cover Final Landfill Cover	0	0
	Landscaping	30	0
Land Annlie	ation at Agronomic Rates	0	0
Zana Applica	Other	0	0
	TOTAL	30	0
	Co	ontacts	
Owner		Operator	

Secretary of State, Physical Services Dave Rusciolelli Room 189, Howlett Building Springfield, IL 62756 217-782-6530 Secretary of State, Physical Services Dave Rusciolelli 107 1/2 E. Monroe Springfield, IL 62756 217-782-6530

	County	Adams	
	Municipality	Quincy	
	Location	200 E. Lock & Dam Road	
	Location <b>2</b>	217-228-4555	
	Hours of operation	N/A	
	Waste accepted Owner	Grass, leaves, brush City of Quincy	
	Operator	City of Quincy	
	орогиног	and the Country	
	Facil	lity Facts	
	Identification number	0010650038	
	Date/Year Open - Date/Year Closed	2-27-90 - 7-30-03	
	Permit Expires	9-24-03*	
	Facility Inspected By	llinois EPA, Springfield F	Regional Office
Certificate of Clo	osure issued on 7-30-03.		
	Landscape Waste Receive		
	Grass	Leaves	Brush
2001	cu. yds.	cu. yds.	cu. yds.
2001	2,485	6,867	70,000
2002	2,873	6,656	70,000
2003	0	0	0
	Total Landscape Waste Rec	eived (tons): 2001, 200	02 & 2003
	2001 tons per year	13,0	
	2002 tons per year	12,9	80
	2003 tons per year		0
		sed/Sold (cubic yards)	
		Composted	Chipped/Shredded
	Land Reclamation	0	0
	Daily Landfill Cover	-	
	Final Landfill Cover	0	0
I and Annlicat	Landscaping ion at Agronomic Rates		
Land Applicat		0	0
	Other	0	0
	TOTAL	0	0
		ontacts	

City of Quincy Rod Davis 730 Maine St., Suite 215 Quincy, IL 62301

**2**17-430-9535

#### Operator

City of Quincy Rod Davis 730 Maine St., Suite 215 Quincy, IL 62301

Sangamo			
	County	Sangamon	
	Municipality	Springfield	
	Location	Rural Route 4, Recreation Dr	rive
	Location 2	N/A	
	Hours of operation Waste accepted	N/A	mit magninad)
	Owner	Brush chipping only (no pern City of Springfield	int required)
	Operator	City of Springfield	
	•		
		lity Facts	
	Identification number	1671200134	
	Date/Year Open - Date/Year Closed	8-7-91 - 8-22-01*	
	Permit Expires	N/A	
	Facility Inspected By	Illinois EPA, Springfield Reg Department of Public Health	gional Office & Sangamon Count
*Certificate of	Closure issued 8-22-01.		
	Landscape Waste Receive		
	Grass	Leaves	Brush
2001	<b>cu. yds.</b> 0	cu. yds.	cu. yds.
2001		0	0
	· · · · · · · · · · · · · · · · · · ·		
2002	0	0	0
	· · · · · · · · · · · · · · · · · · ·		
2002	0	0	0
2002	0	0	0 0 8. 2003
2002	0 0 Total Landscape Waste Rec	0 0 ceived (tons): 2001, 2002	0 0 8. 2003
2002	0 0 Total Landscape Waste Rec 2001 tons per year	0 0 ceived (tons): 2001, 2002	0 0 8 2003
2002	Total Landscape Waste Rec 2001 tons per year 2002 tons per year 2003 tons per year	0 0 0 ceived (tons): 2001, 2002	0 0 8 2003
2002	Total Landscape Waste Rec 2001 tons per year 2002 tons per year 2003 tons per year	0 0 ceived (tons): 2001, 2002	0 0 8 2003
2002	Total Landscape Waste Rec 2001 tons per year 2002 tons per year 2003 tons per year	0 0 ceived (tons): 2001, 2002 0 0 0 sed/Sold (cubic yards)	0 0 8 2003
2002	Total Landscape Waste Rec  2001 tons per year  2002 tons per year  2003 tons per year	0 0 ceived (tons): 2001, 2002 0 0 sed/Sold (cubic yards) Composted	0 0 & 2003 Chipped/Shredded
2002	Total Landscape Waste Rec 2001 tons per year 2002 tons per year 2003 tons per year 2003 Amounts U	0 0 0 ceived (tons): 2001, 2002 0 0 0 sed/Sold (cubic yards) Composted 0	0 0 8. 2003 Chipped/Shredded 0
2002	Total Landscape Waste Rec 2001 tons per year 2002 tons per year 2003 tons per year 2003 Amounts Use Land Reclamation Daily Landfill Cover Final Landfill Cover	0 0 ceived (tons): 2001, 2002 0 0 sed/Sold (cubic yards) Composted 0 0 0	0 0 8 <b>&amp; 2003</b> Chipped/Shredded 0 0
2002 2003	Total Landscape Waste Rec 2001 tons per year 2002 tons per year 2003 tons per year 2003 Amounts Use Land Reclamation Daily Landfill Cover Final Landfill Cover Landscaping	0 0 0 ceived (tons): 2001, 2002 0 0 sed/Sold (cubic yards) Composted 0 0 0 0	0 0 8 <b>&amp; 2003</b> Chipped/Shredded 0 0 0
2002 2003	Total Landscape Waste Rec  2001 tons per year  2002 tons per year  2003 tons per year  2003 Amounts Use  Land Reclamation  Daily Landfill Cover  Final Landfill Cover  Landscaping  cation at Agronomic Rates	0 0 0 ceived (tons): 2001, 2002 0 0 0 sed/Sold (cubic yards) Composted 0 0 0 0 0	0 0 0 <b>&amp; 2003</b> Chipped/Shredded 0 0 0
2002 2003	Total Landscape Waste Rec  2001 tons per year  2002 tons per year  2003 tons per year  2003 Amounts Use  Land Reclamation  Daily Landfill Cover  Final Landfill Cover  Landscaping  cation at Agronomic Rates  Other	0 0 ceived (tons): 2001, 2002  0 0 0 sed/Sold (cubic yards)  Composted 0 0 0 0 0 0 0	0 0 0 & 2003 Chipped/Shredded 0 0 0 0
2002 2003	Total Landscape Waste Rec  2001 tons per year  2002 tons per year  2003 tons per year  2003 Amounts Use  Land Reclamation  Daily Landfill Cover  Final Landfill Cover  Landscaping  cation at Agronomic Rates	0 0 0 ceived (tons): 2001, 2002 0 0 0 sed/Sold (cubic yards) Composted 0 0 0 0 0	0 0 0 <b>&amp; 2003</b> Chipped/Shredded 0 0 0
2002 2003	Total Landscape Waste Rec  2001 tons per year  2002 tons per year  2003 tons per year  2003 Amounts Use  Land Reclamation  Daily Landfill Cover  Final Landfill Cover  Landscaping  cation at Agronomic Rates  Other  TOTAL	0 0 ceived (tons): 2001, 2002  0 0 0 sed/Sold (cubic yards)  Composted 0 0 0 0 0 0 0	0 0 0 & 2003 Chipped/Shredded 0 0 0 0
2002 2003 Land Appli	Total Landscape Waste Rec  2001 tons per year  2002 tons per year  2003 tons per year  2003 Amounts Use  Land Reclamation  Daily Landfill Cover  Final Landfill Cover  Landscaping  cation at Agronomic Rates  Other  TOTAL	0 0 ceived (tons): 2001, 2002  0 0 0 sed/Sold (cubic yards)  Composted 0 0 0 0 0 0 0 0	0 0 0 & 2003 Chipped/Shredded 0 0 0 0
2002 2003  Land Appli  Owner  City of Springf	Total Landscape Waste Rec  2001 tons per year  2002 tons per year  2003 tons per year  2003 Amounts Use  Land Reclamation  Daily Landfill Cover  Final Landfill Cover  Landscaping cation at Agronomic Rates  Other  TOTAL	ceived (tons): 2001, 2002  ceived (tons): 2001, 2002  0  0  sed/Sold (cubic yards)  Composted  0  0  0  0  0  0  contacts  Operator  City of Springfield	0 0 0 & 2003 Chipped/Shredded 0 0 0 0
2002 2003  Land Appli  City of Springf Jim Reinhart	Total Landscape Waste Rec  2001 tons per year  2002 tons per year  2003 tons per year  2003 Amounts Use  Land Reclamation  Daily Landfill Cover  Final Landfill Cover  Landscaping cation at Agronomic Rates  Other  TOTAL	ceived (tons): 2001, 2002  ceived (tons): 2001, 2002  0  0  sed/Sold (cubic yards)  Composted  0  0  0  0  0  0  contacts  Operator  City of Springfield Jim Reinhart	0 0 0 & 2003 Chipped/Shredded 0 0 0 0
2002 2003	Total Landscape Waste Rec  2001 tons per year  2002 tons per year  2003 Amounts Use  Land Reclamation  Daily Landfill Cover  Final Landfill Cover  Landscaping  cation at Agronomic Rates  Other  TOTAL  Committed  Committe	ceived (tons): 2001, 2002  ceived (tons): 2001, 2002  0  0  sed/Sold (cubic yards)  Composted  0  0  0  0  0  0  contacts  Operator  City of Springfield	0 0 0 & 2003 Chipped/Shredded 0 0 0 0

### Region Six: Metropolitan East St. Louis

# Landfills Transfer Stations Compost Facilities



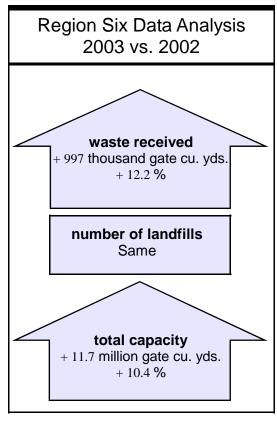
Roxana Landfill, Roxana has a gas-to-energy generator on location. The methane produced in cells in older parts of the landfill is then used beneficially.

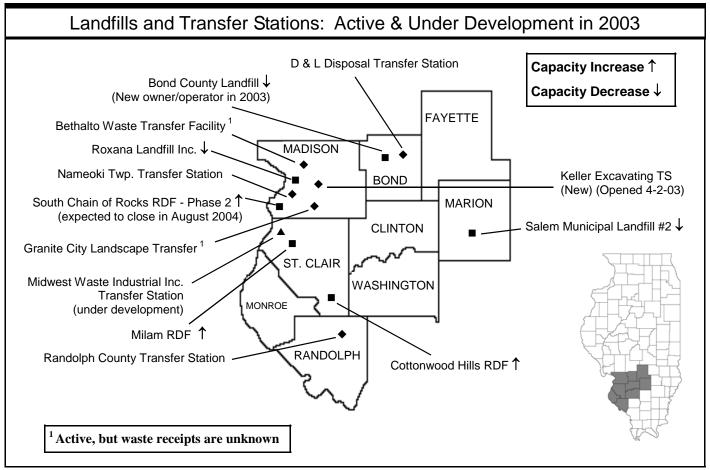
HERE A LANDFILL IS LOCATED CERTAINLY DOES matter. Region 6 is the closest region to St. Louis, Missouri, and almost half of its waste came from Missouri and four other states.

During 2003, the six Metropolitan East St. Louis facilities received 16.1 percent of solid wastes landfilled statewide, but the amount disposed in 2003 increased 12.2 percent from the previous year. Almost 9.2 million gate cubic yards of wastes were landfilled in the Metropolitan East St. Louis area in 2003. Figures differed by almost one million gate cubic yards year to year.

On Jan. 1, 2004, the capacity increased 10.4 percent, in the amount of 11.7 million gate cubic yards from the previous year.

The 86.4 million gate cubic yards reported on Jan. 1, 2004, by Cottonwood Hills RDF, Marissa, is 69.6 percent of the landfill capacity available in the Region. On the lower end, South Chain of Rocks RDF-Phase 2, is nearing closure, but is not closed yet.





# Region Six Solid Waste Statistics

Counties 9
Area (square miles) 5,061
Population (est.) 708,732

Landfill life expectancy
Years remaining 14 \*

Landfills
Active in 2003 6
Open past 2003 6

Transfer Stations
Active in 2003 5
New in 2003 1
Under Devlpmt. in 2003 1

Compost facilities
Active in 2003 7
Open Past 2003 5
Under Devlpmt. in 2003 1

# Construction of new cells permitted

Several landfills applied for and received permits to construct new cells or areas. They were Cottonwood Hills, Milam RDF, Roxana Landfill Inc. and Salem Municipal Landfill #2. More details about these developments are found on the landfill specification pages that follow this overview.

# **Expansion permits are reviewed by Illinois EPA**

Roxana Landfill Authority, Roxana, has also submitted in February 2003 a permit application for horizontal and vertical expansion (39 million in-place cubic yards). This effort is still under Agency review.

Owners of Milam RDF, East St. Louis, report an additional 4.75 million cubic yards expansion proposal, receiving Illinois EPA approval on Oct. 16, 2003.

# Almost half of wastes came from out of state

Salem Municipal Landfill #2 was the only active facility in the region that did not accept out-of-state waste. This and Knox County Landfill #3 are the only publicly owned and operated landfills in the State. Of the total waste accepted in Region Six, 4.5 million cubic yards, or 49.1 percent, originated elsewhere.

# Landfills: Waste Accepted 2003; Remaining Capacities Jan. 1, 2004

			Was	stes	Сара	city	Disp. Area	Close
	Municipality	County	Cu. Yds.	Rank	Cu. Yds.	Rank <sup>2</sup>	Acres	Year
Bond County Landfill *	Greenville	Bond	314,357	35	8,296,000	19	63	2030
Cottonwood Hills RDF 3 *	Marissa	St. Clair	1,269,306	10	86,368,000	2	206	2071
Milam Recyc. and Disp. Facility 4 *	East St. Louis	St. Clair	4,205,148	5	20,663,000	9	176	2009
Roxana Landfill <sup>5</sup> *	Roxana	Madison	3,120,712	6	8,220,000	20	72.4	2007
Salem Municipal Landfill #2 6	Salem	Marion	77,047	46	475,000	44	22	2010
So. Chain of Rocks RDF-Phase 2 <sup>7</sup> *	Granite City	Madison	178,496	42	127,000	46	64	2004
Totals			9,165,066		124,149,000			

<sup>\*</sup> Five landfills accepted out-of-state waste from five states during 2003 totaling 4,502,727 gate cubic yards, or 49.1% of the region's total.

<sup>\*</sup>Total remaining capacity (from table below) divided by total waste accepted. Tells how long the region may be served by local landfills at current disposal rates, barring capacity adjustments, until capacity is depleted.

<sup>&</sup>lt;sup>1</sup> Standing among 50 landfills that accepted waste during 2003.

<sup>&</sup>lt;sup>2</sup> Standing among 49 landfills that reported capacity as of Jan. 1, 2004.

<sup>&</sup>lt;sup>3</sup> Permit Mod. #9 approved Phase 1A South on 8-26-02; Phase 1A North on 5-8-03 and Phase I East Slope/SW corner on 3-8-04.

<sup>&</sup>lt;sup>4</sup> Mod. #26 approved on 2-25-03 Phase IV Northwest expansion. Vertical expansion (4.75 million cu. yds.) on 10-16-03 and on 1-26-04 Phase IV NE expansion.

<sup>&</sup>lt;sup>5</sup> Permit Modifications 29, 31, 32 and 34 approved new cells in 2002 and 2003. Vertical and horizontal expansion of 39 million inplace cu. yds. is pending Illinois EPA approval.

<sup>&</sup>lt;sup>6</sup> Mod. #16 approved operation of East half of Phase 2 on 9-24-03.

<sup>&</sup>lt;sup>7</sup> Still expects to close in August 2004.

Importing states for this region include: Arkansas, Georgia, Iowa, Kansas, Kentucky, and Missouri. South Chain of Rocks, nearing closure, accepted 92 percent of its waste stream from Missouri in 2003. Cottonwood Hills was a close second, as 75 percent comes from three of the six states.

Other landfills and their percentage accepted from other states include: Bond County Landfill (2%); Milam RDF (58%); and Roxana Landfill Inc. (31%).

Milam RDF had the distinction of ranking 5th in the state in quantities of waste disposed during 2003, and Roxana Landfill Inc., Roxana, ranked 6th. Cottonwood Hills RDF ranked number 10 of 50 landfills in terms of waste accepted.

# Madison and St. Clair counties conduct inspections

The Illinois EPA has delegated inspection authority to the Madison County Planning and Development Department and the St. Clair County Health Department.

Delegation agreements authorize these agencies to conduct many of the duties that would otherwise be performed by the Illinois EPA field office: investigating and enforcing suspected violations of land pollution laws and reports of open dumping, and inspecting landfills, transfer stations and compost facilities permitted through the Agency's Bureau of Land.

(Inspections also include industrial landfills, or monofills, and landfills that closed prior to 2001; these facilities are not included in this report.)

Both Madison and St. Clair Counties have two active landfills each. Both counties also have compost facilities, but only Madison County has transfer stations (four).

# Six transfer stations were open for business, and four voluntarily reported

Four of the six transfer stations in Region Six voluntarily reported that 60,209 tons were transferred during 2003. The amount of waste transferred by these facilities is underrepresented.

Transfer Stations: Waste Handled 2003				
	Municipality	County	Tons	
Bethalto Waste Transfer 1	Bethalto	Madison	0	
D & L Disposal	Greenville	Bond	30,471	
Granite City Landscape 1	Granite City	Madison	0	
NEW Keller Excavating TS	Edwardsville	Madison	104	
UD Midwest Waste Ind. Inc.	Cahokia	St. Clair	0	
Nameoki Township	Granite City	Madison	20	
Randolph County	Sparta	Randolph	29,614	
Total 60,209				
<sup>1</sup> Active, but waste receipts unknown				
<sup>2</sup> New on 4-2-03.				

JD = Under development

# **Questions and Complaints**

Illinois EPA Region Six field office personnel investigate reports of suspected illegal waste disposal, and inspect the region's landfills, transfer stations and compost facilities, except in **Madison and St. Clair counties**, where joint responsibility has been delegated to local authorities.

Questions or complaints concerning pollution control facilities, open dumping or other incidents should be directed to the office having jurisdiction over the site:

Illinois EPA 2009 Mall St. Collinsville, IL 62234 Phone: 618-346-5120 Fax: 618-346-5155

Madison County Planning & Development Dept.
157 N. Main, Suite 254
Edwardsville, IL 62025

Phone: 618-692-7040 Ext. 4663

Fax: 618-692-8982

St. Clair County Health Department 19 Public Square, Suite 150 Belleville, IL 62220 Phone: 618-233-7769

Fax: 618-236-0676 or 618-233-7713

# Expansions Pending as of Jan. 1, 2004

Landfill	Details
Roxana Landfill Authority	39 million cu. yds. (Horizontal & Vertical)
Milam RDF	Phase IV NE Expansion

# **Municipal Waste Management Plans**

The Solid Waste Planning and Recycling Act requires all Illinois counties and the city of Chicago to develop, adopt and implement 20-year municipal waste management plans.

Plans include programs and recommendations to achieve solid waste management goals, which typically include waste reduction, recycling, incineration and landfilling as program options.

The law requires each plan to include a program designed to recycle 15 percent of municipal waste by the end of the third year of the program and 25 percent of municipal waste by the end of the fifth year, depending upon the availability of markets.

Every five years each plan must identify changes in planning areas, evaluate progress in plan implementation and, if necessary, revise plan recommendations and goals. The county also has the option of updating its solid waste generation rate. The plan is then submitted to the Illinois EPA for review and comment.

Five year plan updates have been adopted by all the Region Six counties.

Additionally, Madison, Monroe and St. Clair counties have also completed ten year plan updates.

Questions concerning these plans and their availability should be directed to the appropriate local administrators listed in Appendix K of this report.

**Details concerning Region Six** landfills, transfer stations and compost facilities follow on pages R6.5 through R6.26.

# Milan RDF leads composting efforts of the region

Six active compost facilities processed more than 45,774 gate tons of landscape waste, an amount equal to about 1.6 percent of all waste landfilled in Region Six.

Milan RDF Compost Site accepted the most landscape waste in the region, 58.3 percent of the total.

Cottonwood Hills Compost Facility expects to open in fall 2004.

Compost Facilities: Waste Accepte		Accepted	2003	
	Municipality	County	Tons	
BFI Modern Landfill	Belleville	St. Clair	8,346	
Centralia Landscape 1	Centralia	Marion	1,278	
Milam RDF	East St. Louis	St. Clair	26,690	
Nashville Municipal	Nashville	Washington	355	
Roxana Landfill Compost 2	Roxana	Madison	8,368	
Salem Municipal Landfill #2	Salem	Marion	737	
Total			45,774	
<sup>1</sup> Closure pending as of 7-26-04.				
<sup>2</sup> Compost site expansion approved 3-8-04.				

# Recycling rates varied from less than one to 43.6 percent

The Illinois EPA encourages but does not regulate recycling, and is not obligated to collect and report recycling data; it does, however, as a public service, seek this information from county recycling coordinators. Seven counties of nine voluntarily responded to the recycling survey in 2003.

Recycling rates in Region Six ranged from a low of less than one percent to a high of 43.6 percent. The regional average recycling rate was 28.9 percent.

Municipal Waste Recycled					
County	Estimated Population	Waste Ge Tons	nerated PCD	Waste I Tons	Recycled Percent
Bond	17,070	21,807	7.0	1,789	8.2
Clinton	34,777	17,215	2.7	3,000	17.4
Fayette	21,629	19,736	5.0	1,796	9.1
Madison <sup>1</sup>	258,941	340,354	7.2	103,354	30.4
Marion	41,691	41,086	5.4	6,840	16.6
Monroe	29,500	18,894	3.5	2,194	11.6
Randolph	33,893	25,979	4.2	2,698	10.4
St. Clair	256,082	140,205	3.0	61,142	43.6
Washington	15,149	6,912	2.5	60	0.9
Totals	708,732	632,188	4.9	182,873	28.9% <sup>2</sup>
<sup>1</sup> Has residential recycling ordinance.					

Regional average.

# **Bond County Landfill Inc.\*** County Bond Municipality Greenville Location 825 Willard Street, RR 3 **Location** 618-664-2587 Mon.-Sat.: 5 a.m. - 8 p.m. (5-1 to 8-31)/Mon.-Sat.: 6 a.m. - 6 Hours of operation p.m. (9-1 to 4-30) Waste accepted Municipal, nonhazardous special \$26 per ton Tipping fee Bond County Landfill Inc.\*\* Owner Operator Bond County Landfill Inc.\*\* \*New owner as of 2-11-04. **Facility Facts**

Facility Facts		
Identification number	0050055055*	
Design capacity, airspace cu.yds.	4,500,000	
Total permitted landfill area, acres	217	
Permitted disposal area, acres	63	
Highest permitted elevation, feet (msl)	605	
Leachate monitoring stations	1	
Groundwater monitoring wells	26	
Methane collection system	None	
Years remaining, estimated by landfill	26	
Date/year to open Date/year to close	2-7-95 - 2030	
*N	D 0- I I df:II D d : l d D d I I df:II C:d	

<sup>\*</sup>New identification number for Subtitle D site formerly known as D & L Landfill. Does not include D and L Landfill - Site #0050050001 (closed Part 807 site).

# Waste Received: 2001, 2002, 2003

	TOTAL WASTE ACCEPTED		OUT-OF-ST	OUT-OF-STATE WASTE ACCEPTED		
	gate cu. yds	tons	tons/day	gate cu/yds.	tons	% of total
2001	202,122	61,249	236	4,372	1,325	2
2002	227,549	68,954	265	3,863	1,171	2
2003	314,357	95,260	366	7,852	2,379	2
2001 State	of Origin: Illinois M	issouri 2002 St	ate of Origin: Illin	oie Missouri 200	3 State of Origin: 1	Illinoie Miccouri

2001 State of Origin: Illinois, Missouri	2002 State of Origin: Illinois, Missour	n 2003 State of Origin: Illinois, Missouri
Remainir	ng Capacities: Jan. 1, 2003 and	d Jan. 1, 2004

	zioniming oupuonist	Juli 1, 2000 tille Juli 1, 2001	
2	2003 certified gate cu. yds. (tons)	8,451,000	(2,561,000)
	2004 certified gate cu. yds. (tons)	8,296,000	(2,514,000)

# **Audits and Inspections**

Solid Waste Mgt. Fees paid in 2003	\$89,702
LF Paid Local SW Fees to County/City	False
Facility inspected by	Illinois EPA Collinsville Regional Office

# Contacts

Owner

Bond County Landfill Inc.\*\*
825 Willard St.
Greenville, IL 62246
Contact: Tim Johnson

☎ 618-664-2587

# **Operator**

Bond County Landfill Inc.\*\*
825 Willard St.
Greenville, IL 62246
Contact: Tim Johnson

☎ 618-664-2587

\*\*A subsidiary of Allied Waste Industries Inc., 15880 N. Greenway-Hayden Loop, Suite 100, Scottsdale, AZ 85260, 480-627-2700. Regional Office: 12976 St. Charles Rock Road, Bridgeton, MO 63044, 314-739-5099.

# **Cottonwood Hills RDF**

County	St. Clair
Municipality	Marissa
Location	10400 Hillstown Road
Location <b>2</b>	618-295-2809
Hours of operation	SunSat.: 3 a.m midnight
Waste accepted	Municipal, nonhazardous special
Tipping fee	\$27.50 per ton
Owner	Waste Management of Illinois Inc.**
Operator	Waste Management of Illinois Inc.**

# **Facility Facts**

racinty racis			
Identification number	1630755017		
Design capacity, airspace cu.yds.	39,336,000		
Total permitted landfill area, acres	437		
Permitted disposal area, acres	206		
Highest permitted elevation, feet (msl)	575		
Leachate monitoring stations	10		
Groundwater monitoring wells	10		
Methane collection system	67 extraction wells		
Years remaining, estimated by landfill	68		
Date/year to open Date/year to close	11-1-00 - 2071*		
#D 135 1 10 1 0 0 0 0 1 1 0 0 1	14.6 4 11.00.00 4 2 65 14.37 4 1 0		

<sup>\*</sup>Permit Mod. #9 approved, on 8-26-02, the operation of Phase 1A South; on 11-20-03, the operation of Phase 1A North and on 3-8-04 Phase 1 East Slope/Southwest corner opened.

# Waste Received: 2001, 2002, 2003

	TOTAL WASTE ACCEPTED			OUT-OF-STATE WASTE ACCEPTED		
	gate cu. yds	tons	tons/day	gate cu/yds.	tons	% of total
2001	940,191	284,906	1,096	613,782	185,995	65
2002	1,035,802	313,879	1,207	694,809	210,548	67
2003	1,269,306	384,638	1,479	949,515	287,732	75

2001 State of Origin: Illinois, Missouri 2002 State of Origin: Arkansas, Illinois, Kentucky, Missouri 2003 State of Origin: Arkansas, Illinois, Kentucky, Missouri

# Remaining Capacities: Jan. 1, 2003 and Jan. 1, 2004

2003 certified gate cu. yds. (tons)	82,877,000	(25,114,000)
2004 certified gate cu. yds. (tons)	86,368,000	(26,172,000)

Capacity increase based upon using more alternative daily covers and less conventional soil daily/intermediate cover.

# **Audits and Inspections**

Solid Waste Mgt. Fees paid in 2003	\$555,733
LF Paid Local SW Fees to County/City	St. Clair

Facility inspected by Illinois EPA, Collinsville Regional Office & St. Clair County Health Department

# **Contacts**

# Owner

Waste Management of Illinois Inc.\*\*
601 Madison Road
East St. Louis, IL 62201
Contact: Ernest H. Dennison

☎ 618-271-6788 Ext. 122

# **Operator**

Waste Management of Illinois Inc.\*\*
601 Madison Road
East St. Louis, IL 62201
Contact: Ernest H. Dennison

☎ 618-271-6788 Ext. 122

<sup>\*\*</sup>A subsidiary of Waste Management of IL & Waste Management Inc. Midwest, 1001 Fannin, Suite 4000, Houston, TX 77002, 713-512-6200. Regional Office: Waste Management of Illinois Inc., 1411 Opus Place, Suite 400, Downers Grove, IL 60515, 630-724-8400.

# Milam Recycling and Disposal Facility

County	St. Clair
Municipality	East St. Louis
Location	601 Madison Road
Location <b>2</b>	618-271-6788 Ext. 122
Hours of operation	SunSat.: 3 a.m midnight
Waste accepted	Municipal, nonhazardous special
Tipping fee	\$30.33 per ton
Owner	Waste Management of Illinois Inc.**
Operator	Waste Management of Illinois Inc.**

# **Facility Facts**

racinty racis				
Identification number	1630450001			
Design capacity, airspace cu.yds.	19,450,000			
Total permitted landfill area, acres	208			
Permitted disposal area, acres	176			
Highest permitted elevation, feet (msl)	630			
Leachate monitoring stations	1			
Groundwater monitoring wells	26			
Methane collection system	Gas-to-energy			
Years remaining, estimated by landfill	5			
Date/year to open Date/year to close	1974 - 2009*			
#D 1:35 1 #05 1 0.05 00.4 2 CDI	77.77			

<sup>\*</sup>Permit Mod. #26, approved on 2-25-03 the operation of Phase IV Northwest expansion. Permit #2002-095-SM27 allowed a 4.75 million cu. yd. vertical expanison to be permitted on 10-16-03, that changed design capacity and elevation. Permit Mod. #28, approved on 01-26-04 the operation of Phase IV Northeast expansion.

# Waste Received: 2001, 2002, 2003

	TOTAL WASTE ACCEPTED		OUT-OF-STATE WASTE ACCEPTED			
	gate cu. yds	tons	tons/day	gate cu/yds.	tons	% of total
2001	2,742,205	830,971	3,196	1,577,620	478,067	58
2002	3,975,535	1,204,708	4,633	2,389,397	724,060	60
2003	4,205,148	1,274,287	4,901	2,418,457	732,866	58

2001 State of Origin: Illinois, Indiana, Missouri 2002 State of Origin: Illinois, Indiana, Missouri, Tennessee 2003 State of Origin: Georgia, Illinois, Iowa, Kansas, Missouri

# Remaining Capacities: Jan. 1, 2003 and Jan. 1, 2004

200	03 certified gate cu. yds. (tons)	11,867,000	(3,596,000)	
200	04 certified gate cu. yds. (tons)	20,663,000	(6,262,000)	

# **Audits and Inspections**

Solid Waste Mgt. Fees paid in 2003	\$1,440,167
LF Paid Local SW Fees to County/City	St. Clair

Facility inspected by Illinois EPA, Collinsville Regional Office & St. Clair County Health Department

# **Contacts**

# Owner

Waste Management of Illinois Inc.\*\*
601 Madison Road
East St. Louis, IL 62201
Contact: Ernest H. Dennison

**2** 618-271-6788 Ext. 122

# **Operator**

Waste Management of Illinois Inc.\*\* 601 Madison Road East St. Louis, IL 62201 Contact: Ernest H. Dennison

**☎** 618-271-6788 Ext. 122

<sup>\*\*</sup>A subsidiary of Waste Management of IL & Waste Management Inc. Midwest, 1001 Fannin, Suite 4000, Houston, TX 77002, 713-512-6200. Regional Office: Waste Management of Illinois Inc., 1411 Opus Place, Suite 400, Downers Grove, IL 60515, 630-724-8400.

# Roxana Landfill Inc.

County	Madison
Municipality	Roxana
Location	4600 Cahokia Road, P.O. Box 97
Location <b>2</b>	618-656-6912
Hours of operation	MonSat.: 3 a.m midnight
Waste accepted	Municipal, nonhazardous special, C & D debris
Tipping fee	\$35.35 per ton
Owner	Roxana Landfill Authority Inc.**
Operator	Roxana Landfill Authority Inc.**

# **Facility Facts**

Tachty Lacts			
Identification number	1190900002		
Design capacity, airspace cu.yds.	9,790,000		
Total permitted landfill area, acres	104		
Permitted disposal area, acres	72.4		
Highest permitted elevation, feet (msl)	592		
Leachate monitoring stations	1		
Groundwater monitoring wells	14		
Methane collection system	Flares & gas-to-energy		
Years remaining, estimated by landfill	3		
Date/year to open Date/year to close 1975 - 2007			

Module 6A (4.5 ac.) approved on 4-8-02; Module 5A-South approved on 9-25-02; Module 5A-North; southern half of Module 3B approved on 11-18-02; Module 8A (4.8 ac.) approved on 9-8-03; Module 9A (5 ac.) & Module 10A (1.8 ac) approved 1-21-04; southern half of Module 10A approved 6-24-04. Vertical and horizontal expansion application of 39 million in-place cu. yds. pending as of 6-30-04, Log #2002-341. (Available airspace would be approximately 20 million cu. yds.)

# Waste Received: 2001, 2002, 2003

	TOTAL WASTE ACCEPTED			OUT-OF-STATE WASTE ACCEPTED		
	gate cu. yds	tons	tons/day	gate cu/yds.	tons	% of total
2001	1,068,491	323,785	1,245	26,099	7,909	2
2002	2,477,125	750,644	2,887	761,646	230,802	31
2003	3,120,712	945,670	3,637	963,461	291,958	31

2001 State of Origin: Illinois, Missouri 2002 State of Origin: Illinois, Missouri 2003 State of Origin: Illinois, Missouri

# Remaining Capacities: Jan. 1, 2003 and Jan. 1, 2004

2003 certified gate cu. yds. (tons)	8,651,000	(2,622,000)
2004 certified gate cu. yds. (tons)	8,220,000	(2,491,000)

# **Audits and Inspections**

Solid Waste Mgt. Fees paid in 2003	\$1,053,726
LF Paid Local SW Fees to County/City	Madison
Facility inspected by	Illinois EPA, Collinsville Regional Office & Madison County

Facility inspected by Illinois EPA, Collinsville Regional Office & Madison County Planning & Development

# Contacts

#### **Owner**

Roxana Landfill Authority Inc.\*\* 4600 Cahokia Creek Road, P. O. Box 97 Roxana, IL 62084-0097 Contact: Jay Ross

**☎** 618-656-6912

#### Operator

Roxana Landfill Authority Inc.\*\* 4600 Cahokia Creek Road, P.O. Box 97 Roxana, IL 62084-0097 Contact: Jay Ross

Contact: Jay Ross **2** 618-656-6912

\*\*A subsidiary of Allied Waste Industries Inc., 15880 N. Greenway-Hayden Loop, Suite 100, Scottsdale, AZ 85260, 480-627-2700. Regional Office: 12976 St. Charles Rock Road, Bridgeton, MO 63044, 314-739-5099.

# Salem Municipal Landfill #2

County	Marion
Municipality	Salem
Location	900 E. Lake St.
Location <b>2</b>	618-548-2222
Hours of operation	MonFri.: 7:30 a.m 4 p.m.
Waste accepted	Municipal
Tipping fee	\$7.50 per cubic yard
Owner	City of Salem, Mayor's Office
Operator	City of Salem, Public Works Office

# **Facility Facts**

racinty racis			
Identification number	1218130007		
Design capacity, airspace cu.yds.	457,000		
Total permitted landfill area, acres	49		
Permitted disposal area, acres	22		
Highest permitted elevation, feet (msl)	574		
Leachate monitoring stations	2		
Groundwater monitoring wells	12		
Methane collection system	None		
Years remaining, estimated by landfill	6		
Date/year to open Date/year to close	1977 – 2010*		
#D 1.35.1.845	1.0.0		

<sup>\*</sup>Permit Mod. #15, approved on 8-22-03 the renewal of the permit for five more years. Mod. #16 approved operation of east half of Phase 2 on 9-24-03. South Unit certified closed on 5-10-04.

# Waste Received: 2001, 2002, 2003

	TOTAL WASTE ACCEPTED		TED	OUT-OF-STATE WASTE ACCEPTED		EPTED
	gate cu. yds	tons	tons/day	gate cu/yds.	tons	% of total
2001	64,858	19,654	76	0	0	0
2002	73,819	22,369	86	0	0	0
2003	77,047	23,348	90	0	0	0
2001 State of	of Origin: Illinois only	2002 State of	Origin: Illinois only	2003 State of C	Origin: Illinois only	

# Remaining Capacities: Jan. 1, 2003 and Jan. 1, 2004

***************************************		( 1 = 000)	
2003 certified gate cu. yds. (tons)	551,000	( 167,000)	
2004 certified gate cu. yds. (tons)	475,000	( 144,000)	

# **Audits and Inspections**

Solid Waste Mgt. Fees paid in 2003	\$17,545
LF Paid Local SW Fees to County/City	False

Facility inspected by Illinois EPA, Collinsville Regional Office

# **Contacts**

# Owner

City of Salem, Mayor's Office 101 S. Broadway Salem, IL 62881 Contact: Roger D. Kinney ☎ 618-548-2222

# Operator

City of Salem, Public Works Office 101 S. Broadway Salem, IL 62881 Contact: John Pruden

**2** 618-548-2222

# South Chain of Rocks RDF-Phase II County Madison Municipality Granite City Location 3399 W. Chain of Rocks Road **Location** 618-797-0405 Sun.-Sat.: 3 a.m. - 12 p.m. Hours of operation Waste accepted Municipal, nonhazardous special Tipping fee \$30.33 per ton Owner Waste Management of Illinois Inc.\*\* Waste Management of Illinois Inc.\*\* Operator

Facility Facts		
Identification number	1198010002	
Design capacity, airspace cu.yds.	2,767,100	
Total permitted landfill area, acres	102	
Permitted disposal area, acres	64	
Highest permitted elevation, feet (msl)	500	
Leachate monitoring stations	2	
Groundwater monitoring wells	16	
Methane collection system	Active	
Years remaining, estimated by landfill	<1	
Date/year to open Date/year to close	1978 - 8-2004*	
*Site ayments to along in Aymyst 2004		

<sup>\*</sup>Site expects to close in August 2004.

# Waste Received: 2001, 2002, 2003

TOTAL WASTE ACCEPTED		OUT-OF-ST	ATE WASTE A	CCEPTED		
	gate cu. yds	tons	tons/day	gate cu/yds.	tons	% of total
2001	1,194,946	362,105	1,393	808,360	244,958	68
2002	378,319	114,642	441	301,888	91,481	80
2003	178,496	54,090	208	163,442	49,528	92

# Remaining Capacities: Jan. 1, 2003 and Jan. 1, 2004

2003 certified gate cu. yds. (tons)	73,000	( 22,000)
2004 certified gate cu. yds. (tons)	127,000	( 38,000)

Slight increase is due to settlement of the landfill.

# **Audits and Inspections**

Solid Waste Mgt. Fees paid in 2003	\$49,263
LF Paid Local SW Fees to County/City	Madison
ATA A	TH: ' FD: G H: 'H D ' 1000' 0 M H G

Facility inspected by Illinois EPA, Collinsville Regional Office & Madison County Planning & Development

# **Contacts**

# Owner

Waste Management of Illinois Inc.\*\*
601 Madison Road
East St. Louis, IL 62201
Contact: Ernest H. Dennison

☎ 618-271-6788 Ext. 122

# **Operator**

Waste Management of Illinois Inc.\*\*
601 Madison Road
East St. Louis, IL 62201
Contact: Ernest H. Dennison
618-271-6788 Ext. 122

\*\*A subsidiary of Waste Management of IL & Waste Management Inc. Midwest, 1001 Fannin, Suite 4000, Houston, TX 77002, 713-512-6200. Regional Office: Waste Management of Illinois Inc., 1411 Opus Place, Suite 400, Downers Grove, IL 60515, 630-724-8400.

	County	Madison
	Municipality	Bethalto
	Location	Albers Lane & Culp Lane
	Location <b>2</b>	608-377-8013
	Hours of operation	By appointment
	Waste accepted	Bulk municipal
	Tipping fee	N/A
	Owner	Village of Bethalto, Public Works
	Operator	Village of Bethalto, Public Works
	Facil	ity Facts
	Identification number	1190150006
	Opened, year	1991
	Facility acreage	16
	Waste Received	: 2001, 2002, 2003
	Tons per year	Tons per day (average)
2001	0	0
2002	0	0
2003	0	0
Tons per year and avera	ge tons per day not available.	
	Insp	ections
	Facility inspected by	Illinois EPA, Collinsville Regional Office & Madison County Planning & Development
	Со	ntacts
Owner		Operator
Village of Bethalto, Pub 213 N. Prairie Bethalto, IL 62010 ☎ 618-377-8013	olic Works	Village of Bethalto, Public Works 213 N. Prairie Bethalto, IL 62010  ☎ 618-377-8013

# D & L Disposal Transfer Station (Active)

Municipality Greenville  Location 815 Willard St.  Location 8 618-664-3185	County	Bond
	Municipality	Greenville
Location <b>3</b> 618-664-3185	Location	815 Willard St.
2000001 = 010 00 1 0100	Location <b>T</b>	618-664-3185
Hours of operation Mon Sat.: 5 a.m 8 p.m.	Hours of operation	Mon Sat.: 5 a.m 8 p.m.
Waste accepted Municipal	Waste accepted	Municipal
Tipping fee N/A	Tipping fee	N/A
Owner D & L Disposal LLC**	Owner	D & L Disposal LLC**
Operator D & L Disposal LLC**	Operator	D & L Disposal LLC**

# **Facility Facts**

Identification number	0050055049
Opened, year	1994
Facility acreage	<1

# Waste Received: 2001, 2002, 2003

	Tons per year	Tons per day (average)
2001	0	0
2002	44,872	157
2003	30,471	117

Tons per year and average tons per day not available for 2001.

# **Inspections**

Facility inspected by Illinois EPA, Collinsville Regional Office

# **Contacts**

# **Owner** Operator

D & L Disposal LLC\*\*
Scott Fennewald
900 Willard St.; P.O. Box 405
Granville, H. 62231

**2** 618-664-3185 Ext. 106

Greenville, IL 62231

Scott Fennewald 900 Willard St.; P.O. Box 405

Greenville, IL 62231 **☎** 618-664-3185 Ext. 106

D & L Disposal LLC\*\*

<sup>\*\*</sup>A subsidiary of Allied Waste Industries Inc., 15880 N. Greenway-Hayden Loop, Suite 100, Scottsdale, AZ 85260, 480-627-2700. Regional Office: 12976 St. Charles Rock Road, Bridgeton, MO 63044, 314-739-5099.

County	Madison
Municipality	Granite City
Location	800 25th St.
<b>Location </b> 618-452-6222	
<b>Hours of operation</b> Mon.: 8:15 a.m3:30 p.m.; TuesFri: 8:15 a.m8:30	
1 p.m8:30 p.m.; Sun: noon-6 p.m.	
Waste accepted Landscape waste only	
Tipping fee N/A	
Owner City of Granite City, City Hall	
Operator	City of Granite City, Street Department
Winter (January 1 to March 31) hours MonFri.: 8 a.m 4 p.n	n.
Facili	ity Facts
Identification number	1190405136
Opened, year	1997
Facility acreage	5.2

<b>Waste Received:</b>	2001,	2002,	2003
------------------------	-------	-------	------

	Tons per year	Tons per day (average)
2001	8,320	40
2002	0	0
2003	0	0

Tons per year and average tons per day not available for 2002 and 2003.

# **Inspections**

**Facility inspected by** Illinois EPA, Collinsville Regional Office & Madison County

Planning & Development

# **Contacts**

Owner	Operator

City of Granite City, City Hall Rick Fancher 2000 Edison Ave. Granite City, IL 62040

**2** 618-452-6214

City of Granite City, Street Department Rick Fancher 2301 Adams St.
Granite City, IL 62040

618-452-6222

# **Keller Excavating Transfer Station (New)**

County	Madison
Municipality	Edwardsville
Location	6507 Centergrove Road
Location <b>T</b>	N/A
Hours of operation	Mon Fri. 8 a.m 5 p.m.
Waste accepted	C & D Debris*
Tipping fee	\$0
Owner	Keller Construction Company Inc.
Operator	Keller Construction Company Inc.

\*Waste accepted from their own company only.

# **Facility Facts**

Identification number	1190255081
Opened, year	2003*
Facility acreage	11.54

\*Permitted to develop and operate on 4-2-03.

# Waste Received: 2001, 2002, 2003

	Tons per year	Tons per day (average)
2001	0	0
2002	0	0
2003	104	0

Average tons per day is less than one for 2003.

# **Inspections**

Facility inspected by Illinois EPA, Collinsville Regional Office & Madison County

Planning & Devel. Dept.

# **Contacts**

# **Owner** Operator

Keller Construction Company Inc. Tom Lavelle/Dale V. Keller

13 Cougar Dr.

Glen Carbon, IL 62034

**2** 618-656-0033

Keller Construction Company Inc. Tom Lavelle/Dale V. Keller

13 Cougar Dr.

Glen Carbon, IL 62034 **2** 618-656-0033

# Midwest Waste Industrial Inc. (Under Development)\*

County	St. Clair
Municipality	Cahokia
Location	3950 Mississippi Ave.
Location <b>2</b>	618-337-6455
Hours of operation	Mon Sat.: 24 hours/day
Waste accepted	N/A
Tipping fee	N/A
Owner	Midwest Land Development Corp.**
Operator	Midwest Waste RDF Inc.

<sup>\*</sup>Under development during 2001, 2002, and 2003.

# **Facility Facts**

Identification number	1630200019
Opened, year	UD
Facility acreage	N/A
P 1 1/1001 001 PP 1 1 1 1 1001 P 1	

Permit #1994-224-DE to develop was issued in 1994. Permit application to operate not yet received.

# Waste Received: 2001, 2002, 2003

	Tons per year	Tons per day (average)
2001	0	0
2002	0	0
2003	0	0

# **Inspections**

Facility inspected by Illinois EPA, Collin

Illinois EPA, Collinsville Regional Office & St. Clair Co. Health Dept.

# **Contacts**

# **Owner** Operator

Midwest Land Development Corp.\*\*Midwest Waste RDF Inc.Patrick HeratyPatrick Heraty3950 Mississippi Ave.3950 Mississippi Ave.Cahokia, IL 62206Cahokia, IL 62206☎ 618-337-6455☎ 618-337-6455

<sup>\*\*</sup>A subsidiary of Allied Waste Industries Inc., 15880 N. Greenway-Hayden Loop, Suite 100, Scottsdale, AZ 85260, 480-627-2700. Regional Office: 12976 St. Charles Rock Road, Bridgeton, MO 63044, 314-739-5099.

Nameoki Township Tra	nsfer Station (Active)

County	Madison
Municipality	Granite City
Location	4250 Highway 162
Location <b>2</b>	618-931-1290
Hours of operation	First Monday of the month, twice per year
Waste accepted	Bulk Municipal
Tipping fee	N/A
Owner	Nameoki Township Highway Department
Operator	Nameoki Township Highway Department
	·

# **Facility Facts**

Identification number	1198130023
Opened, year	1992
Facility acreage	N/A

# Waste Received: 2001, 2002, 2003

	Tons per year	Tons per day (average)
2001	0	0
2002	0	0
2003	20	0

Average tons per day is unknown for 2003.

# Inspections

Facility inspected by Illinois EPA, Collinsville Regional Office & Madison County

Planning & Development

# **Contacts**

**Owner** Operator

Nameoki Township Highway Department Otis O'Brien 4250 Highway 162 Granite City, IL 62040

**2** 618-931-1290

Nameoki Township Highway Department

Otis O'Brien 4250 Highway 162 Granite City, IL 62040 **2** 618-931-1290

		County	Randolph
	Mun	icipality	Sparta
	]	Location	8384 Valley Steel Road
	Loc	ation 🖀	618-443-2802
	Hours of o	peration	Mon Fri.: 7 a.m 4 p.m.; Sat.: 7 a.m noon
		accepted	Municipal, recyclables
	Tip	pping fee	N/A
		Owner	Larry Henderson
	(	Operator	Continental Waste Industries of Illinois Inc.**
		Facil	ity Facts
	Identification	number	1570600020
		ned, year	1994
		acreage	26.5
	Waste	Received	1: 2001, 2002, 2003
	Tons per year	_	Tons per day (average)
2001	0		0
2002	28,734		95
2003	29,614		103
		Insp	oections
	Facility insp	pected by	Illinois EPA, Collinsville Regional Office
		Co	ntacts
wner			Operator
rry Henderson 2 Patricia Lane			Continental Waste Industries of Illinois Inc.** Gary Pearson
arta, IL 62286			1540 Landfill Road
N/A			DeSoto, IL 62924
			<b>≅</b> 618-867-2356
			<b>1</b> 010-007-2330
subsidiary of R	depublic Services Inc., 110 SE 6	th St., Suite	2800, Ft. Lauderdale, FL 33301, 954-769-2400.

#### **BFI Modern Landfill Compost Facility Site #2 (Inactive, Now Active)** County St. Clair Municipality Belleville Location 3521 Centerville Ave. 618-656-6912 **Location** Mon. - Sat.: 5:30 a.m. - 5:30 p.m. Hours of operation Waste accepted Grass, leaves, brush\* BFI Waste Systems of N. America Inc.\*\* Owner Operator St. Louis Composting Inc. \*Maximum amounts accepted 354,000 cu. yds. per year. **Facility Facts Identification number** 1630100022 Date/Year Open - Date/Year Closed 5-2-96 - Site 1 - 5-2-96 **Permit Expires** Site 1 - 3-22-03; Site 2 - 12-15-07\* **Facility Inspected By** Illinois EPA, Collinsville Regional Office & St. Clair County Health Department \*Permit renewed on 10-20-03, under new operator, St. Louis Composting Inc. Expansion of composting operations to encompass former compost site. Landscape Waste Received (cu. yds): 2001, 2002 & 2003 Grass Leaves Brush cu. yds. cu. yds. cu. yds. 0 0 2001 2002 0 0 0 2003 0 39.173 3,407 Total Landscape Waste Received (tons): 2001, 2002 & 2003 2001 tons per year 7,218 2002 tons per year 0 2003 tons per year 8,346 2003 Amounts Used/Sold (cubic yards) Chipped/Shredded Composted **Land Reclamation** 0 0 0 **Daily Landfill Cover** 0 Final Landfill Cover

Finai Landiiii Cover	U	0
Landscaping	605	4
Land Application at Agronomic Rates	0	0
Other	0	0
TOTAL	605	4
	Contacts	

OwnerOperatorBFI Waste Systems of N. America Inc.\*\*St. Louis Composting Inc.Tim CurryPatrick Geraty, President3521 Centerville Ave.39 Old Elam Ave.Belleville, IL 62223Valley Park, MO 63088☎ 618-656-6912☎ 636-861-3344

<sup>\*\*</sup>A subsidiary of Allied Waste Industries Inc., 15880 N. Greenway-Hayden Loop, Suite 100, Scottsdale, AZ 85260, 480-627-2700. Regional Office: 12976 St. Charles Rock Road, Bridgeton, MO 63044, 314-739-5099.

County	Marion	
Municipality	Centralia	
Location	300 E & 200 N Township Road	d
Location <b>2</b>	N/A	
Hours of operation	N/A	
Waste accepted Owner	Grass, leaves City of Centralia, Public Works	
Operator	City of Centralia, Public Works	
Site plans to close after 8-1-04.	City of Centralia, I ubite Work	3
	ility Facts	
Identification number	1218020012	
Date/Year Open - Date/Year Closed	2-28-90 - *	
Permit Expires	7-14-03	
		anal Office
Facility Inspected By Certificate of Closure pending as of 7-26-04	Illinois EPA, Collinsville Region	onai Office
	ad (ar. arda). 2001 2002 8-2	2002
Grass	ed (cu. yds): 2001, 2002 & 2	Brush
cu. yds.	Leaves cu. vds.	cu. yds.
<b>2001</b> 150	60	0
<b>2002</b> 160	70	0
	7.0	
<b>2003</b> 1.278	3.835	0
<b>2003</b> 1,278	3,835	0
		· · · · · · · · · · · · · · · · · · ·
Total Landscape Waste Rec	ceived (tons): 2001, 2002 &	· · · · · · · · · · · · · · · · · · ·
Total Landscape Waste Rec 2001 tons per year	ceived (tons): 2001, 2002 &	· · · · · · · · · · · · · · · · · · ·
Total Landscape Waste Rec 2001 tons per year 2002 tons per year	ceived (tons): 2001, 2002 & 72 78	· · · · · · · · · · · · · · · · · · ·
Total Landscape Waste Rec 2001 tons per year	ceived (tons): 2001, 2002 &	· · · · · · · · · · · · · · · · · · ·
Total Landscape Waste Rec 2001 tons per year 2002 tons per year 2003 tons per year	ceived (tons): 2001, 2002 & 72 78 1,278	· · · · · · · · · · · · · · · · · · ·
Total Landscape Waste Rec 2001 tons per year 2002 tons per year 2003 tons per year	72 78 1,278 rsed/Sold (cubic yards)	2003
Total Landscape Waste Rec 2001 tons per year 2002 tons per year 2003 tons per year 2003 Amounts U	ceived (tons): 2001, 2002 & 72 78 1,278	· · · · · · · · · · · · · · · · · · ·
Total Landscape Waste Rec 2001 tons per year 2002 tons per year 2003 tons per year	72 78 1,278 rsed/Sold (cubic yards)	2003
Total Landscape Waste Rec 2001 tons per year 2002 tons per year 2003 tons per year 2003 Amounts U	72 78 1,278 sed/Sold (cubic yards) Composted	Chipped/Shredded
Total Landscape Waste Rec 2001 tons per year 2002 tons per year 2003 tons per year 2003 Amounts U Land Reclamation	72 78 1,278 Sed/Sold (cubic yards) Composted 0	Chipped/Shredded
Total Landscape Waste Rec 2001 tons per year 2002 tons per year 2003 tons per year 2003 Amounts U  Land Reclamation Daily Landfill Cover Final Landfill Cover	72 78 1,278  Sed/Sold (cubic yards)  Composted 0 0	Chipped/Shredded  0 0
Total Landscape Waste Rec  2001 tons per year  2002 tons per year  2003 tons per year  2003 Amounts U  Land Reclamation  Daily Landfill Cover  Final Landfill Cover  Landscaping	ceived (tons): 2001, 2002 & 72 78 1,278 Sed/Sold (cubic yards) Composted 0 0 0 18	Chipped/Shredded  0 0 0 0
Total Landscape Waste Rec  2001 tons per year 2002 tons per year 2003 tons per year  2003 Amounts U  Land Reclamation Daily Landfill Cover Final Landfill Cover Landscaping Land Application at Agronomic Rates	ceived (tons): 2001, 2002 & 72 78 1,278  sed/Sold (cubic yards)  Composted 0 0 0 18	Chipped/Shredded 0 0 0 0 0
Total Landscape Waste Rec  2001 tons per year 2002 tons per year 2003 tons per year  2003 Amounts U  Land Reclamation  Daily Landfill Cover  Final Landfill Cover  Landscaping  Land Application at Agronomic Rates  Other	ceived (tons): 2001, 2002 & 72 78 1,278  Seed/Sold (cubic yards)  Composted 0 0 0 18 0 0	Chipped/Shredded  0 0 0 0 0 0 90
Total Landscape Waste Rec  2001 tons per year 2002 tons per year 2003 tons per year  2003 Amounts U  Land Reclamation Daily Landfill Cover Final Landfill Cover Landscaping Land Application at Agronomic Rates Other TOTAL	ceived (tons): 2001, 2002 & 72 78 1,278  Seed/Sold (cubic yards)  Composted 0 0 0 18 0 18	Chipped/Shredded 0 0 0 0 0
Total Landscape Waste Rec  2001 tons per year  2002 tons per year  2003 tons per year  2003 Amounts U  Land Reclamation  Daily Landfill Cover  Final Landfill Cover  Landscaping  Land Application at Agronomic Rates  Other  TOTAL  ther: Mulch is used on city property, none sold to the public	ceived (tons): 2001, 2002 & 72 78 1,278  sed/Sold (cubic yards)  Composted 0 0 0 18 0 18 0 18	Chipped/Shredded  0 0 0 0 0 0 90
Total Landscape Waste Rec  2001 tons per year  2002 tons per year  2003 tons per year  2003 Amounts U  Land Reclamation  Daily Landfill Cover  Final Landfill Cover  Landscaping  Land Application at Agronomic Rates  Other  TOTAL  Other: Mulch is used on city property, none sold to the public C	ceived (tons): 2001, 2002 & 72 78 1,278  Seed/Sold (cubic yards)  Composted 0 0 0 18 0 18 0 0 18 c.	Chipped/Shredded  0 0 0 0 0 0 90
Total Landscape Waste Rec  2001 tons per year  2002 tons per year  2003 tons per year  2003 Amounts U  Land Reclamation  Daily Landfill Cover  Final Landfill Cover  Landscaping  Land Application at Agronomic Rates  Other  TOTAL  Other: Mulch is used on city property, none sold to the public	ceived (tons): 2001, 2002 & 72 78 1,278  sed/Sold (cubic yards)  Composted 0 0 0 18 0 18 0 18	Chipped/Shredded  0 0 0 0 0 0 90
Total Landscape Waste Rec  2001 tons per year 2002 tons per year 2003 tons per year  2003 Amounts U  Land Reclamation  Daily Landfill Cover  Final Landfill Cover  Landscaping  Land Application at Agronomic Rates  Other  TOTAL  Other: Mulch is used on city property, none sold to the public Cover  City of Centralia, Public Works	T2   T8   T2   T8   T2   T8   T3   T3   T3   T3   T3   T3   T3	Chipped/Shredded  0 0 0 0 0 90 90
Total Landscape Waste Rec  2001 tons per year 2002 tons per year 2003 tons per year  2003 Amounts U  Land Reclamation  Daily Landfill Cover  Final Landfill Cover  Landscaping  Land Application at Agronomic Rates  Other  TOTAL  Other: Mulch is used on city property, none sold to the public Commer  City of Centralia, Public Works hirley Jones	T2	Chipped/Shredded  0 0 0 0 0 90 90
Total Landscape Waste Rec  2001 tons per year 2002 tons per year 2003 tons per year  2003 Amounts U  Land Reclamation  Daily Landfill Cover  Final Landfill Cover  Landscaping  Land Application at Agronomic Rates  Other  TOTAL  Other: Mulch is used on city property, none sold to the public Cover  City of Centralia, Public Works	T2   T8   T2   T8   T2   T8   T3   T3   T3   T3   T3   T3   T3	Chipped/Shredded  0 0 0 0 0 90 90

Count	y St. Clair	
Municipalit		
Location		
Location <b>1</b>		2
Hours of operation		
Waste accepte		
Owne		
Operato	r Waste Management of	Illinois Inc.**
*Maximum amounts accepted 36,000 cu. yds. per year.	1114 E. 4	
	cility Facts	
Identification numbe		
Date/Year Open - Date/Year Close		
Permit Expire		
Facility Inspected B		ille Regional Office & St. Clair County
*Permit 2001-244-DE/OP to develop and operate issued 11	Health Department	1 2004
* *		
Landscape Waste Recei Grass	<u>vea (cu. yas):     2001,  20</u>	002 & 2003 Brush
cu. yds.	cu. yds.	cu. yds.
<b>2001</b> 0	0	0
<b>2002</b> 0	0	0
<b>2003</b> 0	0	0
2003	•	<u> </u>
Total Landscape Waste R	eceived (tons): 2001	2002 & 2003
		0
2001 tons per yea 2002 tons per yea		0
2002 tons per yea		0
2003 tolls per year		· ·
2003 Amounts	Used/Sold (cubic yard	s)
	Composted	Chipped/Shredded
Land Reclamation	0	0
Daily Landfill Cover	0	0
Final Landfill Cover	0	0
Landscaping	0	0
Land Application at Agronomic Rates	0	0
	0	0
Other		
TOTAL	0	0
	Contacts	
Owner	Operator	
	Operator	
Waste Management of Illinois Inc.**	Waste Management of	Illinois Inc.**

Ernest Dennison 601 Madison Road

East St. Louis, IL 62201 **2** 618-271-6788 Ext. 122 Ernest H. Dennison

601 Madison Road East St. Louis, IL 62201 ☎ 618-271-6788 Ext. 122

<sup>\*\*</sup>A subsidiary of Waste Management Inc. Midwest, 1001 Fannin, Suite 4000, Houston, TX 77002, 713-512-6200.

County	Bond	
Municipality	Greenville	
Location	825 Willard St., Rural Route 3	
Location 2	618-664-2587	
Hours of operation	N/A	
Waste accepted Owner	N/A D & L Landfill Inc.	
Operator	D & L Landfill Inc.	
Inactive 1994-2003		
Facil	ity Facts	
Identification number	0050050007	
Date/Year Open - Date/Year Closed	N/A - *	
Permit Expires	6-23-03	
		ional Office
Facility Inspected By Letter of closure submitted 4-27-04.	Illinois EPA, Collinsville Regi	ional Office
	1 (av. v.da). 2001 2002 0	2002
Landscape Waste Received	1 (cu. yds): 2001, 2002 & . Leaves	
Grass cu. yds.	cu. yds.	Brush cu. vds.
<b>2001</b> 0	0	0
<b>2002</b> 0	0	0
2002		
2002	0	0
<b>2003</b> 0	0	0
	· · · · · · · · · · · · · · · · · · ·	<u> </u>
Total Landscape Waste Rec	eived (tons): 2001, 2002 &	<u> </u>
Total Landscape Waste Reco	eived (tons): 2001, 2002 &	<u> </u>
Total Landscape Waste Reco 2001 tons per year 2002 tons per year	eived (tons): 2001, 2002 &	<u> </u>
Total Landscape Waste Reco	eived (tons): 2001, 2002 &	<u> </u>
Total Landscape Waste Reco 2001 tons per year 2002 tons per year 2003 tons per year	eived (tons): 2001, 2002 &	<u> </u>
Total Landscape Waste Reco 2001 tons per year 2002 tons per year 2003 tons per year 2003 Amounts Us	eived (tons): 2001, 2002 & 0 0 0 ed/Sold (cubic yards)	ż 2003
Total Landscape Waste Reco	eived (tons): 2001, 2002 &  0 0 0 ed/Sold (cubic yards)	ż 2003 Chipped/Shredded
Total Landscape Waste Reco 2001 tons per year 2002 tons per year 2003 tons per year 2003 Amounts Us	eived (tons): 2001, 2002 & 0 0 0 ed/Sold (cubic yards)	<u> </u>
Total Landscape Waste Reco	eived (tons): 2001, 2002 &  0 0 0 ed/Sold (cubic yards)	ż 2003 Chipped/Shredded
Total Landscape Waste Reco	eived (tons): 2001, 2002 &  0 0 0 ed/Sold (cubic yards)  Composted 0	Chipped/Shredded
Total Landscape Waste Reconstruction 2001 tons per year 2002 tons per year 2003 tons per year 2003 Amounts Us  Land Reclamation Daily Landfill Cover	eived (tons): 2001, 2002 &  0 0 0 ed/Sold (cubic yards)  Composted 0 0	Chipped/Shredded
Total Landscape Waste Reco	eived (tons): 2001, 2002 &  0 0 0 ed/Sold (cubic yards)  Composted 0 0 0	Chipped/Shredded  0 0 0
Total Landscape Waste Reco	eived (tons): 2001, 2002 & 0 0 0 0 ed/Sold (cubic yards)  Composted 0 0 0 0	Chipped/Shredded 0 0 0 0 0
Total Landscape Waste Reco	eived (tons): 2001, 2002 &  0 0 0 ed/Sold (cubic yards)  Composted 0 0 0 0 0 0	Chipped/Shredded  0 0 0 0 0 0 0
Total Landscape Waste Reco	eived (tons): 2001, 2002 & 0 0 0 0 ed/Sold (cubic yards)  Composted 0 0 0 0	Chipped/Shredded 0 0 0 0 0
Total Landscape Waste Reco	eived (tons): 2001, 2002 &  0 0 0 ed/Sold (cubic yards)  Composted 0 0 0 0 0 0 0 0	Chipped/Shredded  0 0 0 0 0 0 0
Total Landscape Waste Reco	eived (tons): 2001, 2002 & 0 0 0 0 ed/Sold (cubic yards)  Composted 0 0 0 0 0 0 0 0 0 0 0 0 0 0 0 0 0 0 0	Chipped/Shredded  0 0 0 0 0 0 0
Total Landscape Waste Reco	eived (tons): 2001, 2002 &  0 0 0 ed/Sold (cubic yards)  Composted 0 0 0 0 0 0 0 0	Chipped/Shredded  0 0 0 0 0 0 0
Total Landscape Waste Reco	eived (tons): 2001, 2002 & 0 0 0 0 ed/Sold (cubic yards)  Composted 0 0 0 0 0 0 0 0 0 0 0 0 0 0 0 0 0 0 0	Chipped/Shredded  0 0 0 0 0 0 0
Total Landscape Waste Reco	eived (tons): 2001, 2002 &  0 0 0 ed/Sold (cubic yards)  Composted 0 0 0 0 0 0 0 0 0 0 0 0 Landfill Inc. Lee Roy McCray	Chipped/Shredded  0 0 0 0 0 0 0
Total Landscape Waste Reco	eived (tons): 2001, 2002 &  0 0 0 ed/Sold (cubic yards)  Composted 0 0 0 0 0 0 0 O O D D D D D D D D D D D	Chipped/Shredded  0 0 0 0 0 0 0

	post Facility Sit		
		ounty St. Clair	
	Munici	<u> </u>	
		cation 601 Madison Road	1
	Locati Hours of open		
	Waste acc		2 mungn
		Owner Waste Management of	Illinois Inc.**
		erator Waste Management of	
*Maximum amounts accepte	d 160,000 cu. yds. per yea	ar.	
		Facility Facts	
	Identification nu	<b>1630450001</b>	
Date/Y	Year Open - Date/Year (	<b>Closed</b> 4-22-96 - Site 1 - 5/94;	Site 2 - 1999*
	Permit E	<b>xpires</b> 4-1-06	
	Facility Inspect	ted By Illinois EPA, Collinsvii Health Department	lle Regional Office & St. Clair County
*The old compost area has b	een completely closed as	of 7-17-02. Cert. closed 7-17-02 a	and 7-18-02.
	Landscape Waste R	eceived (cu. yds): 2001, 20	02 & 2003
G	rass	Leaves	Brush
	. yds.	cu. yds.	cu. yds.
2001	,134	16,067	32,134
	,130	41,130	20,565
=000	,922	47,922	23,960
Estimated to be 40% grass, 4	0% leaves and 20% brush	1.	
To	otal Landscape Was	ste Received (tons): 2001, 2	2002 & 2003
	2001 tons per	·	7,906
	2002 tons per	r year 2	22,394
	2003 tons per	r year 2	26,690
	2003 Amou	ınts Used/Sold (cubic yards	<u> </u>
		Composted	Chipped/Shredded
Land	l Reclamation	0	0
Daily I	andfill Cover	119,804	0
Final I	andfill Cover	0	0
	Landscaping	0	0
Land Application at Agr	onomic Rates	0	0
	Other	0	0

Owner **Operator** 

Waste Management of Illinois Inc.\*\* Ernest Dennison 601 Madison Road

East St. Louis, IL 62201 **2** 618-271-6788 Ext. 122 Waste Management of Illinois Inc.\*\* Ernest H. Dennison 601 Madison Road

East St. Louis, IL 62201 **2** 618-271-6788 Ext. 122

<sup>\*\*</sup>A subsidiary of Waste Management Inc. Midwest, 1001 Fannin, Suite 4000, Houston, TX 77002, 713-512-6200.

	County	Washington	
	Municipality	Nashville	
	Location	9384 N. Washington Road	
	Location <b>2</b>	N/A	
	Hours of operation	WedSat.: 8 a.m 4 p.m.	
	Waste accepted Owner	Grass, leaves City of Nashville	
	Operator	City of Nashville	
Maximum amo	unts accepted 5,300 cu. yds. per year.	City of Ivashvine	
		ity Facts	
	Identification number	1890300009	
		6-11-90 -	
	Date/Year Open - Date/Year Closed		
	Permit Expires	7-1-07*	1.000
Darmit was ran	Facility Inspected By ewed on 8-6-02 for five more years.	Illinois EPA, Collinsville R	Regional Office
r eriiiit was reii		1/ 1) 2001 2002	0.2002
	Landscape Waste Received		
	Grass cu. yds.	Leaves cu. vds.	Brush cu. yds.
2001	368	736	0
2002	306	606	0
	300	000	U
7111172	422	032	0
2003	Total Landscape Waste Rec 2001 tons per year	932 eived (tons): 2001, 2002	
2003		eived (tons): 2001, 2002	2 & 2003 04 14
2003	Total Landscape Waste Rec 2001 tons per year 2002 tons per year 2003 tons per year	eived (tons): 2001, 2002 29 24 35	2 & 2003 04 14
2003	Total Landscape Waste Rec 2001 tons per year 2002 tons per year 2003 tons per year 2003 Amounts Us	eived (tons): 2001, 2002 29 24 35 ed/Sold (cubic yards)	2 & 2003 04 14 55
2003	Total Landscape Waste Rec  2001 tons per year  2002 tons per year  2003 tons per year  2003 Amounts Us	eived (tons): 2001, 2002 29 24 35 ed/Sold (cubic yards) Composted	2 & 2003 04 14 55 Chipped/Shredded
2003	Total Landscape Waste Rec 2001 tons per year 2002 tons per year 2003 tons per year 2003 Amounts Us Land Reclamation	eived (tons): 2001, 2002  29  24  35  ed/Sold (cubic yards)  Composted  0	2 & 2003 04 14 55 Chipped/Shredded 0
2003	Total Landscape Waste Rec  2001 tons per year  2002 tons per year  2003 tons per year  2003 Amounts Us  Land Reclamation  Daily Landfill Cover	eived (tons): 2001, 2002  29  24  35  ed/Sold (cubic yards)  Composted  0  0	2 & 2003 04 14 55 Chipped/Shredded 0 0
2003	Total Landscape Waste Rec  2001 tons per year  2002 tons per year  2003 tons per year  2003 Amounts Us  Land Reclamation  Daily Landfill Cover  Final Landfill Cover	eived (tons): 2001, 2002  29  24  35  ed/Sold (cubic yards)  Composted  0  0  135	2 & 2003 04 14 55 Chipped/Shredded 0 0 0
	Total Landscape Waste Rec  2001 tons per year 2002 tons per year 2003 tons per year  2003 Amounts Us  Land Reclamation  Daily Landfill Cover  Final Landfill Cover  Landscaping	eived (tons): 2001, 2002  29 24 35 ed/Sold (cubic yards)  Composted  0 0 135 120	2 & 2003  04  14  55  Chipped/Shredded  0  0  0  0
	Total Landscape Waste Rec  2001 tons per year  2002 tons per year  2003 tons per year  2003 Amounts Us  Land Reclamation  Daily Landfill Cover  Final Landfill Cover	eived (tons): 2001, 2002  29  24  35  ed/Sold (cubic yards)  Composted  0  0  135	2 & 2003 04 14 55 Chipped/Shredded 0 0 0
	Total Landscape Waste Rec  2001 tons per year 2002 tons per year 2003 tons per year  2003 Amounts Us  Land Reclamation  Daily Landfill Cover  Final Landfill Cover  Landscaping	eived (tons): 2001, 2002  29 24 35 ed/Sold (cubic yards)  Composted  0 0 135 120	2 & 2003  04  14  55  Chipped/Shredded  0  0  0  0
	Total Landscape Waste Rec  2001 tons per year  2002 tons per year  2003 tons per year  2003 Amounts Us  Land Reclamation  Daily Landfill Cover  Final Landfill Cover  Landscaping  ation at Agronomic Rates	eived (tons): 2001, 2002  29  24  35  ed/Sold (cubic yards)  Composted  0  0  135  120  0	2 & 2003  04  14  55  Chipped/Shredded  0 0 0 0 0
Land Applica	Total Landscape Waste Rec  2001 tons per year  2002 tons per year  2003 tons per year  2003 Amounts Us  Land Reclamation  Daily Landfill Cover  Final Landfill Cover  Landscaping  ation at Agronomic Rates  Other	eived (tons): 2001, 2002  29 24 35  ed/Sold (cubic yards)  Composted  0 135 120 0 185	2 & 2003  04  14  55  Chipped/Shredded  0  0  0  0  0  0
Land Applica	Total Landscape Waste Rec  2001 tons per year  2002 tons per year  2003 tons per year  2003 Amounts Us  Land Reclamation  Daily Landfill Cover  Final Landfill Cover  Landscaping  ation at Agronomic Rates  Other  TOTAL  ith dirt for backfill.	eived (tons): 2001, 2002  29 24 35  ed/Sold (cubic yards)  Composted  0 135 120 0 185	2 & 2003  04  14  55  Chipped/Shredded  0  0  0  0  0  0
Land Applica	Total Landscape Waste Rec  2001 tons per year  2002 tons per year  2003 tons per year  2003 Amounts Us  Land Reclamation  Daily Landfill Cover  Final Landfill Cover  Landscaping  ation at Agronomic Rates  Other  TOTAL  ith dirt for backfill.	eived (tons): 2001, 2002  29  24  35  ed/Sold (cubic yards)  Composted  0  135  120  0  185  440	2 & 2003  04  14  55  Chipped/Shredded  0  0  0  0  0  0
Land Application	Total Landscape Waste Rec  2001 tons per year  2002 tons per year  2003 tons per year  2003 Amounts Us  Land Reclamation  Daily Landfill Cover  Final Landfill Cover  Landscaping  ation at Agronomic Rates  Other  TOTAL  ith dirt for backfill.	eived (tons): 2001, 2002  29 24 35  ed/Sold (cubic yards)  Composted  0 0 135 120 0 185 440	2 & 2003  04  14  55  Chipped/Shredded  0  0  0  0  0  0
Land Application Other: mixed w Owner City of Nashville Mayor Raymond	Total Landscape Waste Rec  2001 tons per year 2002 tons per year 2003 tons per year  2003 Amounts Us  Land Reclamation  Daily Landfill Cover  Final Landfill Cover  Landscaping ation at Agronomic Rates  Other  TOTAL  ith dirt for backfill.  Co	eived (tons): 2001, 2002  29 24 35  ed/Sold (cubic yards)  Composted  0 0 135 120 0 185 440  ontacts  Operator  City of Nashville Tom McFeron	2 & 2003  04  14  55  Chipped/Shredded  0  0  0  0  0  0
Land Applica Other: mixed w  Owner City of Nashville Mayor Raymone 90 N. East Cou	Total Landscape Waste Rec  2001 tons per year 2002 tons per year 2003 tons per year  2003 Amounts Us  Land Reclamation  Daily Landfill Cover Final Landfill Cover Landscaping ation at Agronomic Rates  Other  TOTAL  ith dirt for backfill.  Co	eived (tons): 2001, 2002  29  24  35  ed/Sold (cubic yards)  Composted  0  0  135  120  0  185  440  ontacts  Operator  City of Nashville Tom McFeron 190 N. East Court St.	2 & 2003  04  14  55  Chipped/Shredded  0  0  0  0  0  0
Land Applica Other: mixed w  Owner  City of Nashville Mayor Raymond	Total Landscape Waste Rec  2001 tons per year  2002 tons per year  2003 tons per year  2003 Amounts Us  Land Reclamation  Daily Landfill Cover  Final Landfill Cover  Landscaping  ation at Agronomic Rates  Other  TOTAL  ith dirt for backfill.  Co  I Kolweier  rt St.  2263	eived (tons): 2001, 2002  29 24 35  ed/Sold (cubic yards)  Composted  0 0 135 120 0 185 440  ontacts  Operator  City of Nashville Tom McFeron	2 & 2003  04  14  55  Chipped/Shredded  0  0  0  0  0  0

#### Roxana Landfill Compost Site\* County Madison Municipality Roxana Location 4600 Cahokia Creek Road 618-656-6912 **Location** Mon. - Sat.: 5 a.m. - 7 p.m. Hours of operation Grass, leaves, brush Waste accepted Laidlaw Waste Systems Inc.\*\* Owner Operator Laidlaw Waste Systems Inc.\*\* \*AKA Laidlaw Waste Systems Cahokia Road Composting Facility. Maximum amount accepted 42,300 cu. yds. per year. **Facility Facts Identification number** 1190250011 Date/Year Open - Date/Year Closed 5-1-90 -**Permit Expires** 5-1-08\* **Facility Inspected By** Illinois EPA, Collinsville Regional Office & Madison County Planning & Development \*Permit renewed for five more years on 10-2-03. Compost site expansion approved as of 3-8-04. Landscape Waste Received (cu. yds): 2001, 2002 & 2003 Grass Leaves **Brush** cu. yds. cu. yds. cu. yds. 2001 49,043 39,234 9,809 2002 18,859 14,668 8,384 18,740 14,574 2003 8,327 Total Landscape Waste Received (tons): 2001, 2002 & 2003 26,422 2001 tons per year 2002 tons per year 10,531 8,368 2003 tons per year 2003 Amounts Used/Sold (cubic yards) Composted Chipped/Shredded **Land Reclamation** 0 **Daily Landfill Cover** 41,641 0 **Final Landfill Cover** 0 0 0 Landscaping **Land Application at Agronomic Rates** 0 0 Other 0 0 **TOTAL** 41,641 0

# **Contacts**

**Owner Operator** 

Laidlaw Waste Systems Inc.\*\*
Jay Ross
4600 Cahokia Creek Road, P.O. Box 97
Roxana, IL 62084

**2** 618-656-6912

Laidlaw Waste Systems Inc.\*\*
Jay Ross
4600 Cahokia Creek Road, P.O. Box 97
Roxana, IL 62084

**2** 618-656-6912

<sup>\*\*</sup>A subsidiary of Allied Waste Industries Inc., 15880 N. Greenway-Hayden Loop, Suite 100, Scottsdale, AZ 85260, 480-627-2700. Regional Office: 12976 St. Charles Rock Road, Bridgeton, MO 63044, 314-739-5099.

	C	ounty Marion	
	Munici		
	Loc	cation 900 E. Lake St.	
	Locati		
	Hours of open		p.m.
	Waste acc		XX7 1
		Owner City of Salem, Public City of Salem, Public	
Maximum amounts ac	cepted 2,000 cu. yds. per year.	erator City of Salem, Fublic	WOIKS
viaminam amounts ac	copied 2,000 cd. yds. per year.	Facility Facts	
	Identification nu		
Γ	Oate/Year Open - Date/Year (	Closed 5-16-90 -	
	Permit E	xpires 7-30-08*	
	Facility Inspect	ted By Illinois EPA, Collinsv	ille Regional Office
Permit renewed for fiv	ve more years on 6-15-04.	,	
		eceived (cu. yds): 2001, 20	002 & 2003
	Grass	Leaves	Brush
	cu. yds.	cu. yds.	cu. yds.
2001	670	1,282	134
2002	555	2,867	22
2003	621	2,363	107
	/D 4 1 T 1 TT/	4 D 1 1(4 ) 2001	2002 8 2002
	-	ste Received (tons): 2001,	
	2001 tons per 2002 tons per		545 798
	2002 tons per 2003 tons per	-	737
	2003 tons per	ı yeai	131
	2003 Amou	ınts Used/Sold (cubic yard	s)
		Composted	Chipped/Shredded
	Land Reclamation	0	0
Da	aily Landfill Cover	800	0
Fi	nal Landfill Cover	0	0
	Landscaping	0	0
Land Application a		0	0
	Other	0	0
	TOTAL	800	0
		<del>v</del>	<u> </u>
		Contacts	
)wner		Operator	

City of Salem, Public Works John Pruden 101 S. Broadway Salem, IL 62881

**☎** 618-548-2222 Ext. 232

City of Salem, Public Works John Pruden 101 S. Broadway Salem, IL 62881

**☎** 618-548-2222 Ext. 232

#### South Chain of Rocks RDF-Phase 2 Compost Facility (Closed) County Madison Municipality **Granite City** Location 3399 W. Chain of Rocks Road Location **2** 618-797-0405 N/A Hours of operation N/A Waste accepted Waste Management of Illinois Inc.\*\* Owner Operator Waste Management of Illinois Inc.\*\* **Facility Facts Identification number** 1198010002 Date/Year Open - Date/Year Closed 4-17-90 - 1995; Site 2 - 10-01\* **Permit Expires Facility Inspected By** Illinois EPA, Collinsville Regional Office & Madison County Planning & Development \*Certificates of Closure approved on 3-6-02 for Site 2 & on 4-17-02 for Site 1. Landscape Waste Received (cu. yds): 2001, 2002 & 2003 Grass Leaves **Brush** cu. yds. cu. yds. cu. yds. 2001 7,884 3,942 7,884 2002 0 0 0 0 0 0 2003 Total Landscape Waste Received (tons): 2001, 2002 & 2003 4,664 2001 tons per year 2002 tons per year 0 0 2003 tons per year 2003 Amounts Used/Sold (cubic yards) Composted Chipped/Shredded **Land Reclamation** 0 0 **Daily Landfill Cover** 0 **Final Landfill Cover** 0 0 0 0 Landscaping **Land Application at Agronomic Rates** 0 0 Other 0 0 **TOTAL** 0 0 **Contacts** Owner **Operator**

Waste Management of Illinois Inc.\*\* Ernest Dennison 601 Madison Road

East St. Louis, IL 62201 **6**18-271-6788 Ext. 122

Waste Management of Illinois Inc.\*\* Ernest H. Dennison

601 Madison Road East St. Louis, IL 62201

☎ 618-271-6788 Ext. 122

<sup>\*\*</sup>A subsidiary of Waste Management Inc. Midwest, 1001 Fannin, Suite 4000, Houston, TX 77002, 713-512-6200.

# Region Seven: Southern Illinois

# Landfills Transfer Stations Compost Facilities

# Trash Could Ruin Us All!

Dirty roads and messy streets, How will we survive? Air is dirty, Waters black, The trees are going to cry.

The air is filled with gas and oil, There are tires in the streets, And leaks in tanks go washing down, Quickly through the streams.

> Birds are dying, Fish are too. It's time to clean up, So how about you?

Does it seem like a lot?
What can you do?
Recycle clean up,
And there's more you can do.

I don't have time to name them all, But if nobody helps, TRASH COULD RUIN US ALL!

Kelsey Swindle - Lisle Junior High School, Lisle

2003-2004 Winner of Illinois EPA's School Poetry, Prose and Poster Contest for 5th and 6th graders

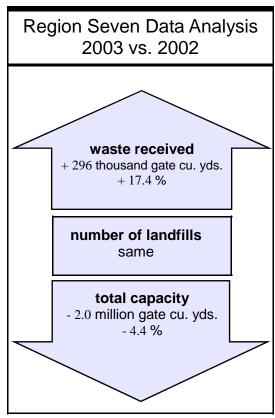
EGION SEVEN'S FIVE ACTIVE LANDFILLS ACCEPTED almost 2.0 million gate cubic yards of waste during 2003. This volume was up 17.4 percent, or about 296 thousand gate cubic yards more than 2002's total.

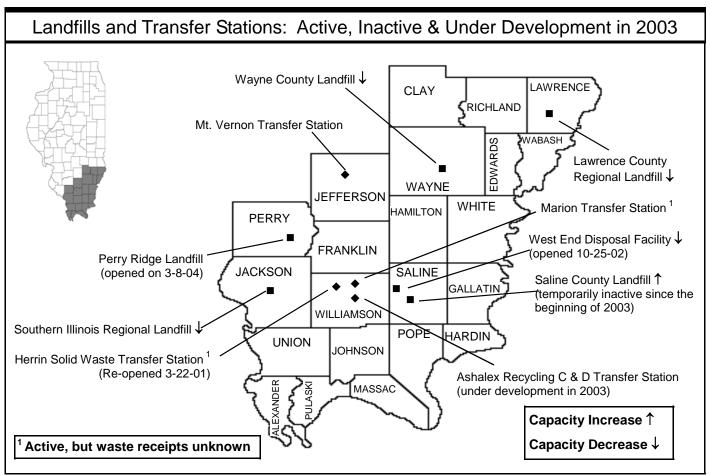
In terms of capacity share statewide, Region Seven had the least: 6.5 percent of 2003's total volume. Region Three (Peoria/Quad Cities) had the most at 26.7 percent.

Southern Illinois Regional Landfill, near DeSoto, stayed at 11th place in waste disposal ranking in 2003, and accounted for nearly 59.8 percent of the waste landfilled in the region during the year.

Of the 1.2 million gate cubic yards of waste received by Southern Illinois Regional Landfill in 2003, 452 thousand gate cubic yards, or 38 percent, came from Kentucky and Missouri. In comparison, Lawrence County Regional Landfill, Sumner, accepted about 11 percent of its waste in 2003 from Indiana. West End Disposal Facility, accepted four percent from Kentucky.

The regional percentage of imported waste is 23.9 percent, considerably less than Region Six (Metropolitan East St. Louis), where out-of-state waste comprised 49.1 percent of total waste landfilled. The state-wide average of imported waste is 11 percent.





# Region Seven Solid Waste Statistics

Counties 22
Area (square miles) 8,421
Population (est.) 434,527

Landfill life expectancy
Years remaining 22 \*

Landfills
Active in 2003 5
Open past 2003 5
New in 2002 1
(plus one in 2004)

Transfer Stations
Active in 2003 3
Re-opened in 2001 1
Under Dvpt. in 2003 1

Compost facilities
Active in 2003

# Half of capacity available is at West End Disposal Facility

As of Jan. 1, 2004, the Region's landfills reported a total capacity of 43.8 million gate cubic yards. The region and State's newest landfill, West End Disposal Facility, contains 52.4 percent of the capacity available in the region for waste disposal. That capacity helps elevate it to number six in the State.

In addition, next year more capacity will be reported at Southern Illinois Regional Landfill because of the proposed expansion of the south unit approved on July 2, 2004.

# **New landfills proposed in Perry and Saline Counties**

The need for more capacity in Region Seven is appeased for the time being by the opening of two landfills: West End Disposal Facility, Galatia, in October 2002 and Perry Ridge Landfill, DuQuoin on March 8, 2004.

West End Disposal Facility expects to operate for 38 years. The landfill has an initial design capacity of 14.5 million airspace cubic yards. The site was permitted to operate on Oct. 24, 2002.

Perry Ridge Landfill expects to operate for 20 years. This landfill has an initial design capacity of 14.9 million airspace cubic yards. It received its operating permit on Dec. 12, 2003, but did not open until Spring 2004 (March 8).

# An expansion was denied as of June 30, 2004

Saline County Landfill has been inactive because its permit to expand vertically and horizontally has been denied by Illinois EPA. The Illinois Pollution Control Board is handling the appeal.

# Landfills: Waste Accepted 2003; Remaining Capacities Jan. 1, 2004

		Was	tes	Capa	city	Disp. Area	Close	
	Municipality	County	Cu. Yds.	Rank <sup>1</sup>	Cu. Yds.	Rank <sup>2</sup>	Acres	Year
Lawrence County Regional LF *	Sumner	Lawrence	180,172	41	9,320,000	17	42	2055
UD Perry Ridge Landfill 4	DuQuoin	Perry	0	N/A	0	N/A	141	2024
Saline County Landfill	Harrisburg	Saline	45	49	85,000	48	20.5	2006
Southern Illinois Regional Landfill <sup>5</sup> *	DeSoto	Jackson	1,190,007	11	3,668,000	32	113.4	2006
Wayne County Regional Landfill	Fairfield	Wayne	496,317	26	7,760,000	23	82.93	2020
West End Disposal Facility 6 *	Thompsonville	Saline	123,651	45	22,958,000	6	125	2042
Totals			1,990,192		43,791,000			

<sup>\*</sup> Three landfills accepted out-of-state waste from Indiana, Kentucky and Missouri during 2003, totaling 475,528 gate cubic yards, or 23.9% of the region's total.

<sup>\*</sup> Total remaining capacity (from table below) divided by total waste accepted. Tells how long the region may be served by local landfills at current disposal rates, barring capacity adjustments, until capacity is depleted.

<sup>&</sup>lt;sup>1</sup> Standing among 50 landfills that accepted waste during 2003.

<sup>&</sup>lt;sup>2</sup> Standing among 49 landfills that reported capacity as of Jan. 1, 2004.

<sup>&</sup>lt;sup>3</sup> Operation of Cell 3 approved 11-26-02.

<sup>&</sup>lt;sup>4</sup> Permit to develop granted 9-28-01; to operate on 12-12-03. Opened for business 3-8-04.

<sup>&</sup>lt;sup>5</sup> Permit to operate Phase II side-slope cell approved as of 11-27-02; south unit expansion approved on 7-2-04.

Permit to develop granted 5-16-01; site opened 10-24-02.

UD = Under Development during all of 2003.

# County agencies inspect facilities; investigate dumping

The Illinois EPA has delegated inspection authority to health departments in Jackson, Perry and Wayne counties. A multiple county delegated agent is Ambraw Valley Solid Waste Agency inspecting Lawrence County Regional Landfill and several closed sites in Crawford, Lawrence and Richland counties.

Delegation agreements authorize these agencies to conduct many of the duties that would otherwise have to be performed by the Illinois EPA field office: investigating and enforcing suspected violations of land pollution laws and reports of open dumping, and inspecting landfills, transfer stations and compost facilities permitted through the Agency's Bureau of Land. (Inspections also include industrial landfills, or monofills, and landfills that closed prior to 2001; none of which are included in this report.)

# Transfer station's activity is underrepresented

In 2003, even though active transfer stations number only three, they nevertheless play an important role in such a large region having only five landfills. During 2003, two of the three facilities voluntarily reported handling 60,256 tons of municipal waste, an amount equal to about 10 percent of waste landfilled in Region Seven that year. But since reporting is voluntary, the actual amount of waste received at one active facility in 2003 is unknown.

Transfer Stations: Waste Handled 2003					
	Municipality	County	Tons		
UD Ashalex Recycling C & D	Marion	Williamson	0		
Herrin Solid Waste <sup>1</sup>	Herrin	Williamson	0		
Marion Transfer Station	Marion	Williamson	32,928		
Mt. Vernon TS	Mt. Vernon	Jefferson	27,328		
Total 60,256					
Active, but waste receipts unknown.					
UD = Under Development					

# **New Earth: Region Seven's only compost site**

The Region's one compost facility reported handling less than 1,557 tons of landscape waste, which is negligible compared to the municipal waste that entered Region Seven's landfills in 2003, and up 47 percent from the amount accepted the year before.

Ashalex Recycling Compost Site is under development as of April 4, 2002, and has not yet been authorized to open.

Compost Faci	ility: Waste	Accepted 2	2003
	Municipality	County	Tons
New Earth	Carterville	Williamson	1,557
Total			1,557
			,

# **Questions and Complaints**

Illinois EPA Region Seven field office personnel investigate reports of suspected illegal waste disposal, and inspect the region's landfills, transfer stations and compost facilities, except in Crawford, Jackson, Perry, Lawrence, Richland and Wayne counties, where joint responsibility has been delegated to local authorities.

Questions or complaints concerning pollution control facilities, open dumping or other incidents should be directed to the office having jurisdiction over the site:

Illinois EPA 2309 W. Main St., Suite 116 Marion, IL 62959 Phone: 618-993-7200

Ambraw Valley Solid Waste Agency for Crawford, Lawrence & Richland counties

777th and State St., P.O. Box 62 Bridgeport, IL 62417

Phone: 618-945-7707 Fax: 618-945-7118

Fax: 618-997-1281

Jackson County Health Department 415 Health Dept. Road

P.O. Box 307

Murphysboro, IL 62966-0307 Phone: 618-684-3143, Ext. 136

Fax: 618-684-6023

Perry County Solid Waste
Perry County Government Bldg.
3764 State Rt. 13/127, Room 103
Pinckneyville, IL 62274-1700

Phone: 618-357-3267 Fax: 618-357-3190

Wayne County Health Department 405 N. Basin Road, P.O. Box 645

Fairfield, IL 62837 Phone: 618-842-5166 Fax: 618-842-3305

# Municipal Waste Management Plans

The Solid Waste Planning and Recycling Act requires all Illinois counties and the city of Chicago to develop, adopt and implement 20-year municipal waste management plans.

Plans include programs and recommendations to achieve solid waste management goals, which typically include waste reduction, recycling, incineration and landfilling as program options.

The law requires each plan to include a program designed to recycle 15 percent of municipal waste by the end of the third year of the program and 25 percent of municipal waste by the end of the fifth year, depending upon the availability of markets.

Every five years, each plan must identify changes in planning areas, evaluate progress in plan implementation and, if necessary, revise plan recommendations and goals. The county also has the option of updating its solid waste generation rate. The plan is then submitted to the Illinois EPA for review and comment.

Five year plan updates have been adopted by Clay, Edwards, Franklin, Gallatin, Hardin, Jackson, Jefferson, Lawrence, Massac, Perry, Pope, Richland, Saline, Union, Wabash, Wayne, and White Counties.

No ten year plan updates have been completed.

Questions concerning these plans and their availability should be directed to the appropriate local administrators listed in Appendix K of this report.

Details concerning Region Seven landfills, transfer stations and compost facilities follow on pages R7.5 through R7.16.

# Average recycling rate is 14.5 percent

The Agency does not regulate recycling nor does it possess any mechanism to compel county recycling coordinators to respond to Agency surveys seeking current recycling rates, or otherwise attest to the viability of local recycling programs.

Recycling rates in Southern Illinois were the lowest of all seven regions, probably because of not being close enough to markets for recyclable materials. Rates ranged from 2.8 to a high of 3.5 percent, yielding a multi-year average of 14.5 percent.

Eight of 22 counties in the region offered data for 2003. ◆

Municipal Waste Recycled					
	Estimated	Waste Ge			Recycled
County	Population	Tons	PCD	Tons	Percent
Alexander	9,590	10,151	5.8	463	4.6
Clay	14,450	12,778	4.8	2,989	23.4
Edwards	6,950	7,823	6.2	2,735	35.0
Franklin	40,679	30,940	4.2	4,700	15.2
Gallatin	6,191	6,666	5.9	800	12.0
Hamilton 1	8,621	N/A	N/A	N/A	N/A
Hardin	5,189	5,487	5.8	226	4.1
Jackson <sup>2</sup>	59,612	62,351	5.7	14,499	23.3
Jefferson	38,966	36,800	5.2	9,680	26.3
Johnson	12,878	12,926	5.5	484	3.7
Lawrence	15,287	12,833	4.6	800	6.2
Massac	15,161	15,218	5.5	642	4.2
Perry	21,368	16,430	4.2	1,847	11.2
Pope	4,681	6,826	8.0	191	2.8
Pulaski	7,348	7,644	5.7	328	4.3
Richland	16,042	13,467	4.6	1,800	13.4
Saline	26,080	23,798	5.0	2,856	12.0
Union	18,293	18,362	5.5	766	4.2
Wabash	12,731	14,518	6.2	2,955	20.4
Wayne	17,151	11,581	3.7	1,479	12.8
White	16,096	15,275	5.2	1,932	12.6
Williamson	61,163	47,595	4.3	4,465	9.4
Totals	434,527	389,469	4.9	56,637	14.5% <sup>3</sup>

<sup>&</sup>lt;sup>1</sup> Hamilton County has not collected any data and has not adopted a plan.

<sup>&</sup>lt;sup>2</sup> Has residential and commercial recycling ordinances.

<sup>&</sup>lt;sup>3</sup> Regional average.

#### Lawrence County Regional Landfill County Lawrence Municipality Sumner Illinois Route 250, Road 550 East, Rte. 3, P.O. Box 892 Location **Location** 618-936-9035 Mon.-Sat.: 6 a.m. - 6 p.m. Hours of operation Waste accepted Municipal, nonhazardous special Tipping fee \$31.50 per ton Waste Management of Illinois Inc.\*\* Owner Operator Waste Management of Illinois Inc.\*\* \*\*Permit modification #9 and #10 shows new owner and operator as of March 28, 2002 and July 9, 2002. **Facility Facts** 1010100002 **Identification number** Design capacity, airspace cu.yds. 4,788,000 Total permitted landfill area, acres 75 42\* Permitted disposal area, acres **Highest permitted elevation, feet (msl)** 620 **Leachate monitoring stations** 1 23 **Groundwater monitoring wells** Methane collection system None Years remaining, estimated by landfill 52 4-1-98 - 2055 Date/year to open -- Date/year to close \*Permit Mod. #11 on 11-26-02, approved the operation of Cell 3. Waste Received: 2001, 2002, 2003 TOTAL WASTE ACCEPTED OUT-OF-STATE WASTE ACCEPTED tons/day % of total gate cu. yds tons gate cu/yds. tons 228,677 69,296 16,964 267 55,981 24 2001 268,977 81,508 313 55,012 16,670 20 2002 180,172 54,598 210 19,336 5,859 11 2003 2001 State of Origin: Illinois, Indiana 2002 State of Origin: Illinois, Indiana 2003 State of Origin: Illinois, Indiana Remaining Capacities: Jan. 1, 2003 and Jan. 1, 2004 2003 certified gate cu. yds. (tons) 9,614,000 (2,913,000)2004 certified gate cu. yds. (tons) 9,320,000 (2,824,000)Gate cubic yards increased due to increased compaction for 2003. Audits and Inspections

Audits and inspections				
\$76,316				
Ambraw Valley Solid Waste Agency				
Illinois EPA, Marion Regional Office & Ambraw Valley Solid Waste Agency				

# **Contacts**

Owner Waste Management of Illinois Inc.\*\*

601 Madison Road East St. Louis, IL 62201 Contact: Ernest H. Dennison

☎ 618-271-6788 Ext. 122

# **Operator**

Waste Management of Illinois Inc.\*\*

601 Madison Road East St. Louis, IL 62201 Contact: Ernest H. Dennison **☎** 618-271-6788 Ext. 122

\*\*A subsidiary of Waste Management of IL & Waste Management Inc. Midwest, 1001 Fannin, Suite 4000, Houston, TX 77002, 713-512-6200. Regional Office: Waste Management of Illinois Inc., 1411 Opus Place, Suite 400, Downers Grove, IL 60515, 630-724-8400.

# Perry Ridge Landfill

County	Perry
Municipality	DuQuoin
Location	6305 Sacred Heart Drive
Location <b>2</b>	618-357-5577
Hours of operation	MonFri.: 7 a.m 5 p.m.; Sat.: 7 a.m noon
Waste accepted	N/A
Tipping fee	N/A
Owner	GERE Properties Inc.
Operator	Perry Ridge Landfill Inc.

# **Facility Facts**

Tachity Tacts				
Identification number	1450105039			
Design capacity, airspace cu.yds.	14,872,900			
Total permitted landfill area, acres	373			
Permitted disposal area, acres	141			
Highest permitted elevation, feet (msl)	516			
Leachate monitoring stations	4			
Groundwater monitoring wells	31			
Methane collection system	Planned			
Years remaining, estimated by landfill	20			
Date/year to open Date/year to close	UD* - 2024			
*Parmit 2000 064 I F Mod #1 issued 12 12 03 to operate site	Started accepting waste 3 8 M			

<sup>\*</sup>Permit 2000-064-LF Mod. #1 issued 12-12-03 to operate site. Started accepting waste 3-8-04.

# Waste Received: 2001, 2002, 2003

	ТОТ	AL WASTE ACCEPT	ED	OUT-OF-ST	ATE WASTE A	CCEPTED
	gate cu. yds	tons	tons/day	gate cu/yds.	tons	% of total
2001	0	0	0	0	0	0
2002	0	0	0	0	0	0
2003	0	0	0	0	0	0
2001 State of	of Origin: N/A	2002 State of Origin:	N/A 2003 Sta	te of Origin: N/A		

# Remaining Capacities: Jan. 1, 2003 and Jan. 1, 2004

<u> </u>		
2003 certified gate cu. yds. (tons)	0	(0)
2004 certified gate cu. yds. (tons)	0	(0)

# **Audits and Inspections**

	Solid	Waste Mgt.	Fees paid	in 2003	\$0
--	-------	------------	-----------	---------	-----

LF Paid Local SW Fees to County/City False

Facility inspected by Illinois EPA, Marion Regional Office & Perry County

# **Contacts**

# **Owner**

GERE Properties Inc. 290 S. Main Place Carol Stream, IL 60188 Contact: Jane G. Witheridge

**2** 630-933-9200

# Operator

Perry Ridge Landfill Inc. 290 S. Main Place Carol Stream, IL 60188 Contact: Jane G. Witheridge

**2** 630-933-9200

# **Saline County Landfill (Active, Now Inactive)**

County	Saline
Municipality	Harrisburg
Location	5000 Whitesville Road
Location <b>2</b>	618-252-0237
Hours of operation	MonFri.: 7 a.m 4 p.m.; Sat.: 8 a.m 11 a.m.*
Waste accepted	Municipal, nonhazardous special
Tipping fee	N/A
Owner	Saline County Landfill IL Inc.**
Operator	Saline County Landfill IL Inc.**

\*Site inactive in 2003, as it appeals denial of permit (see below).

# **Facility Facts**

Identification number	1658080001
Design capacity, airspace cu.yds.	2,115,000
Total permitted landfill area, acres	29.2
Permitted disposal area, acres	20.5
Highest permitted elevation, feet (msl)	478
Leachate monitoring stations	6
Groundwater monitoring wells	35
Methane collection system	In-place active system, 9 wells
Years remaining, estimated by landfill	3
Date/year to open Date/year to close	9-15-83 - 2006*
*Illinois EDA normit nonding non Log #2001 262 for leteral (II	mit 2) and vantical armonaisms. I as #2002 112 was denied by

<sup>\*</sup>Illinois EPA permit pending per Log #2001-362 for lateral (Unit 2) and vertical expansions. Log #2003-113 was denied by Illinois EPA on 12-05-03, and is being appealed to IL Pollution Control Board. Site became inactive 2-11-04.

# Waste Received: 2001, 2002, 2003

	TOTAL WASTE ACCEPTED			OUT-OF-STATE WASTE ACCEPTED		
	gate cu. yds	tons	tons/day	gate cu/yds.	tons	% of total
2001	177,803	53,880	207	22,402	6,788	13
2002	19,593	5,937	23	0	0	0
2003	45	14	0	0	0	0
2001 State (	of Origin: Illinois, Ke	ntucky 2002 S	tate of Origin: Illin	nois only 2003 Stat	e of Origin: Illin	ois only

Remaining Capacities:	Jan. 1, 2003 and Jan. 1, 2004		
003 certified gate cu. yds. (tons)	67,000	( 20,000)	

2003 certified gate cu. yds. (tons)	67,000	( 20,000)	
2004 certified gate cu. yds. (tons)	85,000	( 26,000)	
A 104	17 (*		

# Audits and Inspections Solid Waste Mgt. Fees paid in 2003 \$0 LF Paid Local SW Fees to County/City Saline Facility inspected by Illinois EPA, Marion Regional Office

# **Contacts**

**Owner** 

Saline County Landfill IL Inc.\*\*
5000 Whitesville Road
Harrisburg, IL 62946
Contact: Kenneth Wuehler

☎ 618-842-4294

# **Operator**

Saline County Landfill IL Inc.\*\* 5000 Whitesville Road Harrisburg, IL 62946 Contact: Kenneth Wuehler

**2** 618-842-4294

<sup>\*\*</sup>A subsidiary of Allied Waste Industries Inc., 15880 N. Greenway-Hayden Loop, Suite 100, Scottsdale, AZ 85260, 480-627-2700. Regional Office: 12976 St. Charles Rock Road, Bridgeton, MO 63044, 314-739-5099.

# **Southern Illinois Regional Landfill**

County	Jackson
Municipality	DeSoto
Location	1540 Landfill Road
Location <b>2</b>	618-867-2356
Hours of operation	MonFri.: 6 a.m 6 p.m.; Sat.: 6 a.m 5 p.m.
Waste accepted	Municipal, nonhazardous special
Tipping fee	\$7.50 per cubic yard
Owner	Southern Illinois Regional Landfill Inc.**
Operator	Southern Illinois Regional Landfill Inc.**

# **Facility Facts**

racii	ny racis
Identification number	0770200002
Design capacity, airspace cu.yds.	4,400,000
Total permitted landfill area, acres	147 (290.5 pending)*
Permitted disposal area, acres	113.4
Highest permitted elevation, feet (msl)	520
Leachate monitoring stations	6
Groundwater monitoring wells	51
Methane collection system	Gas-to-energy (planned)
Years remaining, estimated by landfill	3
Date/year to open Date/year to close	1975 - 2006
*I HOOOO OOO (C. d. II. '. '. ) 'II. 1.d. 1.16"	116 1 142 5 1 11 1

<sup>\*</sup>Log #2002-280 (South Unit expansion) will expand the landfill footprint by 143.5 acres and add about 22.9 million cubic yards of airspace, and 29 more years of landfill life. This permit application was approved 7-2-04.

# Waste Received: 2001, 2002, 2003

	TOTAL WASTE ACCEPTED			OUT-OF-STATE WASTE ACCEPTED		
	gate cu. yds	tons	tons/day	gate cu/yds.	tons	% of total
2001	1,135,200	344,000	1,323	346,540	105,012	31
2002	1,117,400	338,606	1,302	356,561	108,049	32
2003	1,190,007	360,608	1,387	451,695	136,877	38

2001 State of Origin: Illinois, Kentucky, Missouri 2002 State of Origin: Illinois, Kentucky, Missouri 2003 State of Origin: Illinois, Kentucky, Missouri

# Remaining Capacities: Jan. 1, 2003 and Jan. 1, 2004

2003 certified gate cu. yds. (tons)	3,793,000	(1,149,000)	
2004 certified gate cu. yds. (tons)	3,668,000	(1,112,000)	

# **Audits and Inspections**

	Solid Waste M	gt. Fees pa	aid in 2003	\$493,880
TED '11	LOWE	4 0	4 100.4	Inalraam

# LF Paid Local SW Fees to County/City Jackso

Facility inspected by Illinois EPA, Marion Regional Office & Jackson County Health Department

# **Contacts**

# **Owner**

Southern Illinois Regional Landfill Inc.\*\* 1540 Landfill Road DeSoto, IL 62924 Contact: Gary Pearson

**2** 618-867-2356

# **Operator**

Southern Illinois Regional Landfill Inc.\*\* 1540 Landfill Road

DeSoto, IL 62924 Contact: Gary Pearson ☎ 618-867-2356

<sup>\*\*</sup>A subsidiary of Republic Services Inc., 110 SE 6th St., Suite 2800, Ft. Lauderdale, FL 33301, 954-769-2400.

County	Wayne
Municipality	Fairfield
Location	State Route 15 West, RR 1, Box 214
Location <b>2</b>	618-842-4294
Hours of operation	MonFri.: 7 a.m 3 p.m.; Sat.: 7 a.m 11 a.m.
Waste accepted	Municipal, nonhazardous special
Tipping fee	\$26 per ton
Owner	Wayne County Regional Landfill**
Operator	Wayne County Regional Landfill**

Facility Facts			
Identification number	1918040003		
Design capacity, airspace cu.yds.	6,239,276.5		
Total permitted landfill area, acres	182.7		
Permitted disposal area, acres	82.93*		
Highest permitted elevation, feet (msl)	530		
Leachate monitoring stations	4		
Groundwater monitoring wells	32		
Methane collection system	Flares (planned)		
Years remaining, estimated by landfill	16		
Date/year to open Date/year to close	1989 - 2020		
*Permit Mod. #16 on 12-12-02 approved Area IIC to operate			

<sup>\*</sup>Permit Mod. #16 on 12-12-02 approved Area IIC to operate.

# Waste Received: 2001, 2002, 2003

	TOTAL WASTE ACCEPTED		OUT-OF-STATE WASTE ACCEPTED			
	gate cu. yds	tons	tons/day	gate cu/yds.	tons	% of total
2001	448,161	135,806	522	0	0	0
2002	278,880	84,509	325	0	0	0
2003	496,317	150,399	578	0	0	0
2001 State of	of Origin: Illinois only	2002 State of	f Origin: Illinois only	2003 State of C	rigin: Illinois only	

Remaining Capacities:	Jan. 1, 2003 and Jan. 1, 2004	
2003 certified gate cu. yds. (tons)	8,031,000	(2,434,000)
2004 certified gate cu. vds. (tons)	7.760.000	(2.352,000)

Audits and Inspections			
Solid Waste Mgt. Fees paid in 2003	\$202,164		
LF Paid Local SW Fees to County/City	Wayne		
Facility inspected by	Illinois EPA, Marion Regional Office & Wayne County Health		
	Department		

# **Contacts**

# Owner

Wayne County Regional Landfill\*\* State Route 15 West, RR #1, Box 214 Fairfield, IL 62837

Contact: Kenneth Wuehler

**2** 618-842-4294

# **Operator**

Wayne County Regional Landfill\*\*
State Route 15 West, RR #1, Box 214
Fairfield II 62837

Fairfield, IL 62837 Contact: Kenneth Wuehler

**2** 618-842-4294

<sup>\*\*</sup>A subsidiary of Allied Waste Industries Inc., 15880 N. Greenway-Hayden Loop, Suite 100, Scottsdale, AZ 85260, 480-627-2700. Regional Office: 13832 S. Kostner, Crestwood, IL 60445, 708-824-3060.

#### **West End Disposal Facility**

County	Saline
Municipality	Thompsonville
Location	1710 McFarland Road
Location <b>2</b>	618-268-9412
Hours of operation	MonFri.: 6 a.m 4 p.m.; Sat.: 7 a.m 3 p.m.
Waste accepted	Municipal, nonhazardous special
Tipping fee	Upon request
Owner	Landfill L.L.C.
Operator	Landfill L.L.C.

#### **Facility Facts**

1 delli	ty 1 acts
Identification number	1650155005
Design capacity, airspace cu.yds.	14,464,000
Total permitted landfill area, acres	252
Permitted disposal area, acres	125
Highest permitted elevation, feet (msl)	505
Leachate monitoring stations	5
Groundwater monitoring wells	33
Methane collection system	None
Years remaining, estimated by landfill	38
Date/year to open Date/year to close	10-25-02 - 2042*
*Permit to develop granted May 16, 2001 and to operate on Oct	25 2002 Phase 2 apaned 2 18 04

<sup>\*</sup>Permit to develop granted May 16, 2001 and to operate on Oct. 25, 2002. Phase 2 opened 2-18-04.

#### Waste Received: 2001, 2002, 2003

	TOTAL	WASTE ACCEP	red	OUT-OF-ST	ATE WASTE A	CCEPTED
	gate cu. yds	tons	tons/day	gate cu/yds.	tons	% of total
2001	0	0	0	0	0	0
2002	9,657	2,926	11	0	0	0
2003	123,651	37,470	144	4,497	1,363	4

2001 State of Origin: N/A 2002 State of Origin: Illinois only 2003 State of Origin: Illinois, Kentucky

#### Remaining Capacities: Jan. 1, 2003 and Jan. 1, 2004

2003 certified gate cu. yds. (tons)	24,289,000	(7,360,000)
2004 certified gate cu. yds. (tons)	22,958,000	(6,957,000)

#### **Audits and Inspections**

Solid Waste Mgt. Fees paid in 2003	\$17,920
LF Paid Local SW Fees to County/City	Saline

Facility inspected by Illinois EPA, Marion Regional Office

#### **Contacts**

#### Owner

Landfill L.L.C. 105 S. Commercial St., P.O. Box 544 Harrisburg, IL 62946

Contact: Robert C. Wilson or Rick Lane

**2** 618-252-5302

#### **Operator**

Landfill L.L.C.

P.O. Box 544, 105 S. Commercial St.

Harrisburg, IL 62946

Contact: Robert C. Wilson or Rick Lane

**2** 618-252-5302

#### **Ashalex Recycling C & D Transfer Station (Under Development)**

Williamson
Marion
Abandoned county road near Skyline Road
N/A
Mon Fri.: 7 a.m 5 p.m.
Waste wood, C & D debris recycling*
N/A
McVicker Farms
McVicker Excavating Inc.

<sup>\*</sup>Maximum volume of C & D debris stored shall not exceed 80 cu. yds. Waste wood storage volume should not exceed 750 cu. yds.

#### **Facility Facts**

Identification number	1990555107
Opened, year	2004*
Facility acreage	2.5

<sup>\*</sup>Permit 2001-136-DE issued on 2-19-02 to develop site; operating permit granted 6-8-04.

#### Waste Received: 2001, 2002, 2003

	Tons per year	Tons per day (average)
2001	0	0
2002	0	0
2003	0	0

#### Site was not open in 2003.

#### **Inspections**

Facility inspected by	Illinois EPA, Marion Regional Office	
-----------------------	--------------------------------------	--

#### **Contacts**

#### **Owner** Operator

McVicker Farms Jim McVicker 111 S. McVicker Dr. Energy, IL 62933 ☎ 618-942-3880 McVicker Excavating Inc. Jim McVicker 111 S. McVicker Dr. Energy, IL 62933 ☎ 618-942-3880

#### **Herrin Solid Waste Transfer Station\* (Active)**

County	Williamson
Municipality	Herrin
Location	Cemetery Road & College Street
Location <b>T</b>	N/A
Hours of operation	Mon Sat.: 5 a.m 8 p.m.
Waste accepted	Municipal
Tipping fee	N/A
Owner	City of Herrin
Operator	Allied Waste Transportation Inc.
45 11 35 1 2001 37	

\*Re-opened in March 2001. New operator as of 4-22-04.

#### **Facility Facts**

					Ide	ntificatio	n number	1990400014
-						Op	ened, year	Re-opened 2001*
						Facili	ty acreage	3.4
	-	. 1	• .	1			2 22 01	

\*Supplemental permit approved waste acceptance on 3-22-01.

#### Waste Received: 2001, 2002, 2003

	Tons per year	Tons per day (average)
2001	0	0
2002	0	0
2003	0	0

Tons per year and average tons per day are unavailable.

#### **Inspections**

Facility inspected by Illinois EPA, Marion Regional Office

#### **Contacts**

#### **Owner** Operator

City of HerrinAllied Waste Transportation Inc.Victor M. Ritter, MayorKen Miller300 N. Park Ave.716 Skyline DriveHerrin, IL 62948Marion, IL 62959☎ 618-942-6166☎ 618-997-9561

<sup>\*\*</sup>A subsidiary of Allied Waste Industries Inc., 15880 N. Greenway-Hayden Loop, Suite 100, Scottsdale, AZ 85260, 480-627-2700. Regional Office: 12976 St. Charles Rock Road, Bridgeton, MO 63044, 314-739-5099.

#### **Marion Transfer Station (Active)** County Williamson Municipality Marion 1410 W. Longstreet Road Location 618-993-8029 Location **2** Mon. - Fri.: 8 a.m. - 4 p.m.; Sat.: 8 a.m. - noon **Hours of operation** Waste accepted Municipal Tipping fee N/A Owner City of Marion Operator Continental Waste Industries of Illinois Inc.\*\*

# Facility Facts Identification number 1998560011 Opened, year 1987

#### Waste Received: 2001, 2002, 2003

2.9

Facility acreage

	Tons per year	Tons per day (average)
2001	0	0
2002	35,783	115
2003	32,928	115

Tons per year and average tons per day not available for 2001.

#### Inspections

Facility inspected by Illinois EPA, Marion Regional Office

#### **Contacts**

#### **Owner Operator**

City of Marion 100 Tower Square Plaza Marion, IL 62959 618-997-2592 Continental Waste Industries of Illinois Inc.\*\*

Gary Pearson 1540 Landfill Road DeSoto, IL 62924 ☎ 618-867-2356

<sup>\*\*</sup>A subsidiary of Republic Services Inc., 110 SE 6th St., Suite 2800, Ft. Lauderdale, FL 33301, 954-769-2400.

Mt. Vernon Transfer Station (Active)	)
--------------------------------------	---

County	Jefferson
Municipality	Mt. Vernon
Location	1106 Rackaway
Location <b>T</b>	618-242-3654
Hours of operation	Mon Fri.: 8 a.m 4 p.m.; Sat.: 8 a.m noon
Waste accepted	Municipal*
Tipping fee	N/A
Owner	Republic Services Inc.
Operator	Continental Waste Industries of Illinois Inc.**
*Destricted to viscted compared within Mt. Vermon's city limits	

\*Restricted to wastes generated within Mt. Vernon's city limits.

#### **Facility Facts**

Identification number	0818100011
Opened, year	1985
Facility acreage	7.8

#### Waste Received: 2001, 2002, 2003

	Tons per year	Tons per day (average)
2001	0	0
2002	22,296	75
2003	27,328	95

#### **Inspections**

Facility inspected by Illinois EPA, Marion Regional Office

#### **Contacts**

#### **Owner Operator**

Republic Services Inc. Will Flower 110 S.E. 6th St., 28th Floor Ft. Lauderdale, FL 33301

**☎** 954-769-2400

Continental Waste Industries of Illinois Inc.\*\*

Gary Pearson 1540 Landfill Road DeSoto, IL 62924

**2** 618-867-2356

<sup>\*\*</sup>A subsidiary of Republic Services Inc., 110 SE 6th St., Suite 2800, Ft. Lauderdale, FL 33301, 954-769-2400.

	Recycling Compost Site (Un	v Williamson	
	Municipalit	J	
	Locatio		
	Location <b>1</b>		
	Hours of operatio		1.
	Waste accepte		
	Owne		
Maximum amo	Operato ounts accepted 1,500 cu. yds. per year.	McVicker Excavating In	ic.
Maximum amo		acility Facts	
	Identification number	•	
	Date/Year Open - Date/Year Close		
	Permit Expire		
<b>D</b> 1	Facility Inspected B		
Development a	nd construction permit 2001-175-DE issue		
	Landscape Waste Recei		
	Grass	Leaves	Brush
2001	<b>cu. yds.</b> 0	<b>cu. yds.</b> 0	<b>cu. yds.</b> 0
2001		-	
2002	0	0	0
2003	0	0	0
	Total I androne Wests I	Descined (term), 2001, 20	002 8 2002
	Total Landscape Waste R	<u> </u>	
	2001 tons per yea	ır	0
	2001 tons per yea 2002 tons per yea	nr nr	0
	2001 tons per yea	nr nr	0
	2001 tons per yea 2002 tons per yea 2003 tons per yea	nr nr nr	0 0 0
	2001 tons per yea 2002 tons per yea 2003 tons per yea	ur or Used/Sold (cubic yards)	0 0 0
	2001 tons per yea 2002 tons per yea 2003 tons per yea 2003 Amounts	Used/Sold (cubic yards)	0 0 0 Chipped/Shredded
	2001 tons per yea 2002 tons per yea 2003 tons per yea 2003 Amounts Land Reclamation	Used/Sold (cubic yards) Composted 0	O O O O Chipped/Shredded O
	2001 tons per yea 2002 tons per yea 2003 tons per yea 2003 Amounts  Land Reclamation Daily Landfill Cover	Used/Sold (cubic yards) Composted 0 0	0 0 0 0 Chipped/Shredded 0 0
	2001 tons per yea 2002 tons per yea 2003 tons per yea 2003 Amounts Land Reclamation	Used/Sold (cubic yards) Composted 0	O O O O Chipped/Shredded O
	2001 tons per yea 2002 tons per yea 2003 tons per yea 2003 Amounts  Land Reclamation Daily Landfill Cover	Used/Sold (cubic yards) Composted 0 0	0 0 0 0 Chipped/Shredded 0 0
Land Applic	2001 tons per yea 2002 tons per yea 2003 tons per yea 2003 Amounts  Land Reclamation Daily Landfill Cover Final Landfill Cover	Used/Sold (cubic yards) Composted 0 0 0	0 0 0 0 Chipped/Shredded 0 0
Land Applic	2001 tons per yea 2002 tons per yea 2003 tons per yea 2003 Amounts  Land Reclamation Daily Landfill Cover Final Landfill Cover Landscaping	Used/Sold (cubic yards) Composted  0 0 0 0	0 0 0 0 Chipped/Shredded 0 0 0
Land Applic	2001 tons per yea 2002 tons per yea 2003 tons per yea 2003 Amounts  Land Reclamation Daily Landfill Cover Final Landfill Cover Landscaping ation at Agronomic Rates	Used/Sold (cubic yards) Composted 0 0 0 0	0 0 0 0 Chipped/Shredded 0 0 0
Land Applic	2001 tons per yea 2002 tons per yea 2003 tons per yea 2003 Amounts  Land Reclamation Daily Landfill Cover Final Landfill Cover Landscaping ation at Agronomic Rates Other	Used/Sold (cubic yards) Composted  0 0 0 0 0 0	0 0 0 0 Chipped/Shredded 0 0 0 0
Land Applic	2001 tons per yea 2002 tons per yea 2003 tons per yea 2003 Amounts  Land Reclamation Daily Landfill Cover Final Landfill Cover Landscaping ation at Agronomic Rates Other TOTAL	Used/Sold (cubic yards) Composted  0 0 0 0 0 0	0 0 0 0 Chipped/Shredded 0 0 0 0
	2001 tons per yea 2002 tons per yea 2003 tons per yea 2003 Amounts  Land Reclamation Daily Landfill Cover Final Landfill Cover Landscaping ation at Agronomic Rates Other TOTAL	Used/Sold (cubic yards)  Composted  0 0 0 0 0 0 0	0 0 0 0 Chipped/Shredded 0 0 0 0
Owner	2001 tons per yea 2002 tons per yea 2003 tons per yea 2003 Amounts  Land Reclamation Daily Landfill Cover Final Landfill Cover Landscaping ation at Agronomic Rates Other TOTAL	Used/Sold (cubic yards)  Composted  0  0  0  0  0  0  Contacts Operator	0 0 0 Chipped/Shredded 0 0 0 0 0
<b>Owner</b> McVicker Farms	2001 tons per yea 2002 tons per yea 2003 tons per yea 2003 Amounts  Land Reclamation Daily Landfill Cover Final Landfill Cover Landscaping ation at Agronomic Rates Other TOTAL	Used/Sold (cubic yards)  Composted  0 0 0 0 0 0 Contacts Operator McVicker Excavating Inc	0 0 0 Chipped/Shredded 0 0 0 0 0
<b>Owner</b> McVicker Farms im McVicker	2001 tons per yea 2002 tons per yea 2003 tons per yea 2003 Amounts  Land Reclamation  Daily Landfill Cover  Final Landfill Cover  Landscaping ation at Agronomic Rates  Other  TOTAL	Used/Sold (cubic yards)  Composted  0  0  0  0  0  0  Contacts Operator	0 0 0 Chipped/Shredded 0 0 0 0 0
Owner	2001 tons per yea 2002 tons per yea 2003 tons per yea 2003 Amounts  Land Reclamation  Daily Landfill Cover  Final Landfill Cover  Landscaping ation at Agronomic Rates  Other  TOTAL	Used/Sold (cubic yards)  Composted  0 0 0 0 0 0 0 Contacts Operator McVicker Excavating Inc. Jim McVicker	0 0 0 Chipped/Shredded 0 0 0 0 0

New Eartl			
		unty Williamson	
	Municipa	·	
	Loca		
	Location Hayra of an are		1 n m : by appointment 9 a m . (
	Hours of opera	seven days a week	4 p.m.; by appointment 8 a.m 6 p.m
	Waste acce		
		vner Joseph Groskind	
	Oper	ator Joseph Groskind	
*Maximum amo	unts accepted 15,000 cu. yds. per year.		
		Facility Facts	
	Identification nun		
	Date/Year Open - Date/Year Clo		
	Permit Exp	oires 4-1-08*	
	Facility Inspected	d By Illinois EPA, Marion Ro	egional Office
*Permit renewed	on 7-30-03 for five more years.		
	Landscape Waste Rec	ceived (cu. yds): 2001, 200	02 & 2003
	Grass	Leaves	Brush
	cu. yds.	cu. yds.	cu. yds.
2001	580	4,427	1,265
2002	300	3,837	1,120
2003	265	5,013	1,276
	Total Landscape Waste	e Received (tons): 2001, 2	002 & 2003
	2001 tons per ;	y · · ·	1,287
	2002 tons per		1,059
	2003 tons per	year	1,557
	2002 Amaun	ts Used/Sold (cubic yards	1
	2005 Aiilouli	Composted	Chipped/Shredded
	Land Reclamation	0	Cmppea/snredded
	Daily Landfill Cover	0	0
	•	0	0
	Final Landfill Cover	255	0
Tand Arrest	Landscaping		
Land Applica	ation at Agronomic Rates	0	0
	Other	0	0
	TOTAL	255	0
		Contoots	
Owner		Contacts Operator	
		-	
Joseph Groskind		Joseph Groskind	
	oad	11189 Samuel Road	
11189 Samuel R Carterville, IL		11189 Samuel Road Carterville, IL 62918	

618-985-5007

618-985-5007

## Solid Waste Landfills

## Appendices A, B, C & D



Re-opening Sangamon Valley Landfill required the efforts of many people with talents in engineering design, development and construction. A new landfill cell is being prepared. The closed portion of the landfill shows erosion that required additional attention.

# Solid Waste Landfill Owners and Operators Alphabetic by Facility

Landfill Name	Municipality	Owner	Operator	Status	Page
ADS/McLean County Landfill #2	Bloomington	American Disposal Services of Illinois <sup>1</sup>	American Disposal Services of Illinois	А	R4.5
Bond County Landfill Inc.	Greenville	Bond County Landfill Inc. 1	Bond County Landfill Inc. <sup>1</sup>	Α	R6.5
Brickyard Disp. and Recyc. Inc.	Danville	Brickyard Disposal and Recycling Inc. 1	Brickyard Disposal and Recycling Inc.	1 A	R4.6
CID RDF	Calumet City	Waste Management of Illinois Inc. <sup>2</sup>	Waste Management of Illinois Inc. <sup>2</sup>	Α	R2.9
Clinton Landfill #2	Clinton	Clinton Landfill Inc. <sup>3</sup>	Clinton Landfill Inc. <sup>3</sup>	Α	R4.7
Community Landfill	Morris	City of Morris	Community Landfill Co.	IA	R2.10
Congress Development Company	Hillside	Congress Development Co.	John Sexton Sand & Gravel Corp.	Α	R2.11
Cottonwood Hills RDF	Marissa	Waste Management of Illinois Inc. 2	Waste Management of Illinois Inc. 2	Α	R6.6
Countryside Landfill Inc.	Grayslake	Countryside Landfill Inc. 2	Countryside Landfill Inc. <sup>2</sup>	Α	R2.12
DeKalb County Landfill	DeKalb	Waste Management of Illinois Inc. 2	Waste Management of Illinois Inc. 2	Α	R1.5
Envirofil of Illinois Inc.	Macomb	Waste Management of Illinois Inc. <sup>2</sup>	Waste Management of Illinois Inc. 2	Α	R3.5
Environtech Inc.	Morris	Environtech Inc. <sup>1</sup>	Environtech Inc. 1	Α	R2.13
Envotech-Illinois LLC	Litchfield	Envotech-Illinois LLC 1	Envotech-Illinois LLC 1	Α	R5.5
ERC Coles County Landfill	Charleston	Environmental Reclamation Co. 1	Environmental Reclamation Co. 1	Α	R4.8
Five Oaks Recyc. and Disp. Facility	Taylorville	Waste Management of Illinois Inc. 2	Waste Management of Illinois Inc. 2	Α	R5.6
Freeport Municipal Landfill #4 <sup>6</sup>	Freeport	City of Freeport	City of Freeport	Α	R1.6
Illinois Landfill	Hoopeston	Illinois Landfill Inc. <sup>1</sup>	Illinois Landfill Inc. 1	Α	R4.9
Indian Creek Landfill No. 2	Hopedale	Tazewell County Landfill Inc. 3	Tazewell County Landfill Inc. 3	UD	R3.6
Kankakee Recyc. and Disp. Facility	Chebanse	Waste Management of Illinois Inc. 2	Waste Management of Illinois Inc. 2	Α	R2.14
Knox County Landfill #3	Oneida	Knox County Landfill Committee	Knox County Landfill #3	Α	R3.7
LandComp Landfill	Ottawa	LandComp Corp. 1	LandComp Corp. 1	Α	R1.7
Landfill 33 Ltd.	Effingham	Wendt Family Trust, Landfill 33 Ltd.	Landfill 33 Ltd.	Α	R4.10
Laraway Recyc. and Disp. Facility	Elwood	Waste Management of Illinois Inc. 2	Waste Management of Illinois Inc. 2	Α	R2.15
Lawrence County Regional LF	Sumner	Waste Management of Illinois Inc. 2	Waste Management of Illinois Inc. 2	Α	R7.5
Lee County Landfill Inc.	Dixon	Lee County Landfill Inc. 1	Lee County Landfill Inc. 1	Α	R1.8
Livingston Landfill	Pontiac	American Disposal Services of Illinois <sup>1</sup>	American Disposal Services of Illinois	Α	R4.11
Milam Recyc. and Disp. Facility	East St. Louis	Waste Management of Illinois Inc. 2	Waste Management of Illinois Inc. 2	Α	R6.7
Onyx Orchard Hills Landfill	Davis Junction	Onyx Orchard Hills Landfill Inc. 4	Onyx Orchard Hills Landfill Inc. 4	Α	R1.9
Onyx Valley View Landfill Inc.	Decatur	Onyx Valley View Landfill Inc. 4	Onyx Valley View Landfill Inc. 4	Α	R4.12
Onyx Zion Landfill	Zion	Onyx Zion Landfill Inc. 4	Onyx Zion Landfill Inc. <sup>4</sup>	Α	R2.16
Peoria City/County Landfill #2	Brimfield	Joint City and County of Peoria	Waste Management of Illinois Inc. 2	Α	R3.8
Peoria Disposal Co. Inc.	Peoria	Peoria Disposal Co.	Peoria Disposal Co.	Α	R3.9
Perry Ridge Landfill	DuQuoin	GERE Properties Inc.	Perry Ridge Landfill Inc.	UD	R7.6
Pike County Landfill	Baylis	Pike County Landfill Inc. 3	Pike County Landfill Inc. 3	Α	R5.7
Prairie Hill Recyc. and Disp. Facility	Morrison	Whiteside County	Waste Management of Illinois Inc. 2	Α	R1.10
Prairie View Recyc. and Disp. Facility	Wilmington	Will County Land Use Department	Waste Management of Illinois Inc. 2	UD	R2.17
Quad Cities Landfill, Phase IV	Milan	Millennium Waste Inc.	Millennium Waste Inc.	Α	R3.10
RCS Inc. Landfill	Jerseyville	RCS Inc. Landfill <sup>1</sup>	RCS Inc. Landfill 1	Α	R5.8
River Bend Prairie Landfill	Dolton	Land & Lakes Co.	Land & Lakes Co.	Α	R2.18
Rochelle Municipal Landfill No. 2	Rochelle	City of Rochelle	Rochelle Waste Disposal LLC	Α	R1.11
Roxana Landfill Inc.	Roxana	Roxana Landfill Authority Inc. 1	Roxana Landfill Authority Inc. 1	Α	R6.8
Salem Municipal Landfill #2	Salem	City of Salem, Mayor's Office	City of Salem, Public Works Office	Α	R6.9
Saline County Landfill	Harrisburg	Saline County Landfill IL Inc. 1	Saline County Landfill IL Inc. 1	Α	R7.7
Sangamon Valley Landfill	Springfield	Sangamon Valley Landfill Inc. 1	Sangamon Valley Landfill Inc. 1	Α	R5.9
Settler's Hill Recyc. and Disp. Facility	Batavia	Kane Co. Dept. of Environmental Mgt.	Waste Management of Illinois Inc. 2	Α	R2.19
South Chain of Rocks RDF-Phase II	Granite City	Waste Management of Illinois Inc. 2	Waste Management of Illinois Inc. 2	Α	R6.10
Southern Illinois Regional Landfill	DeSoto	Southern Illinois Regional Landfill Inc. <sup>5</sup>	Southern Illinois Regional Landfill Inc.	5 A	R7.8
Spoon Ridge Landfill	Fairview	BFI Wst. Stms. of North America Inc. 1	BFI Wst. Stms. of North America Inc. 1	Α	R3.11
Streator Area Landfill #3	Streator	Streator Area Landfill Inc. 1	Streator Area Landfill Inc. 1	Α	R4.13

Landfill Name	Municipality	Owner	Operator	Status	Page
Tazewell Recyc. and Disp. Facility 7	East Peoria	Waste Management of Illinois Inc. 2	Waste Management of Illinois Inc. 2	Α	R3.12
Upper Rock Island County Landfill	East Moline	Upper Rock Island County Landfill Inc.	<sup>1</sup> Upper Rock Island County Landfill Inc.	. <sup>1</sup> A	R3.13
Wayne County Regional Landfill	Fairfield	Wayne County Regional Landfill <sup>1</sup>	Wayne County Regional Landfill <sup>1</sup>	Α	R7.9
West End Disposal Facility 8	Thompsonville		Landfill L.L.C.	Α	R7.10
Wheatland Prairie RDF 9	Plainfield	Waste Management of Illinois Inc. 2	Waste Management of Illinois Inc. 2	С	R2.20
Winnebago Reclamation Service	Rockford	Winnebago Reclamation Service Inc.	Winnebago Reclamation Service Inc.	Α	R1.12
Woodland Recyc. & Disp. Facility <sup>10</sup>	South Elgin	Waste Management of Illinois Inc. 2	Waste Management of Illinois Inc. 2	С	R2.21
A subsidiary of Allied Waste Industr A subsidiary of Waste Management A separately incorporated affiliate of An affiliate of Onyx North America at A subsidiary of Republic Services In Ceased accepting waste 4-5-03 Site expects to close in August 2000 Permit to develop 5-16-01; permit to Closed in June 18, 2001; cert. closed Ceased accepting waste 11-5-02; cert.	t Inc. Midwest  f Peoria Disposa  and a subsidiary onc.  4  o operate 10-25-0  ed 9-19-02	of Veolia Environnement, France 02; Phase 2 opened 2-18-04			
Status: A = Active	C	= Closed IA = Inactive	UD = Under Developme	nt	

# Solid Waste Landfill Owners and Operators Alphabetic by County

County	Facility		
Municipality	Identification No.	Owner	Operator
Bond Greenville	Bond County Landfill Inc. 0050055055 (New owner, 2-11-04)	Bond County Landfill Inc. 825 Willard St. Greenville, IL 62246 Contact: Tim Johnson 618-664-2587	Bond County Landfill Inc. 825 Willard St. Greenville, IL 62246 Contact: Tim Johnson 618-664-2587
<b>Christian</b> Taylorville	Five Oaks Recycling and Disposal Facility 0218160006	Waste Management of Illinois Inc. 890 East 1500 North Road Taylorville, IL 62568 Contact: Mark Baccadutre 217-824-3942	Waste Management of Illinois Inc. 890 East 1500 North Road Taylorville, IL 62568 Contact: Mark Baccadutre 217-824-3942
Coles Charleston	ERC Coles County Landfill 0298050007 (Expansions approved 6- 14-01, 5-13-02, 9-10-02)	Environmental Reclamation Co. 6351 W. State St., P.O. Box 137 Charleston, IL 61920 Contact: Rich Galloway 217-345-7404	Environmental Reclamation Co. 6351 W. State St., P.O. Box 137 Charleston, IL 61920 Contact: Rich Galloway 217-345-7404
Cook Calumet City	CID Recycling and Disposal Facility 0310390001 (Area #3 closed 12-31-03)	Waste Management of Illinois Inc. 138th and Interstate 94, P.O. Box 1309 Calumet City, IL 60409-1309 Contact: Scott Combis 773-646-3099 Ext. 109	Waste Management of Illinois Inc. 138th and Interstate 94, P.O. Box 1309 Calumet City, IL 60409-1309 Contact: Scott Combis 773-646-3099 Ext. 109
<b>Cook</b> Hillside	Congress Development Company 0318170002	Congress Development Co. 4415 W. Harrison Street, Suite 535 Hillside, IL 60162-1900 Contact: James Butler 708-547-3703	John Sexton Sand & Gravel Corp. 4415 W. Harrison Street, Suite 535 Hillside, IL 60162-1900 Contact: James Butler 708-547-3703
<b>Cook</b> Dolton	River Bend Prairie Landfill 0310690003	Land & Lakes Co. 123 N. Northwest Highway, P.O. Box 778 Park Ridge, IL 60068 Contact: James J. Cowhey, Jr. 847-825-5000	Land & Lakes Co. 123 N. Northwest Highway, P.O. Box 778 Park Ridge, IL 60068 Contact: James J. Cowhey, Jr. 847-825-5000
<b>DeKalb</b> DeKalb	<b>DeKalb County Landfill</b> 0378020001 (County wastes only)	Waste Management of Illinois Inc. 18370 Somonauk Road DeKalb, IL 60115-8738 Contact: Dale Hoekstra 815-758-6906	Waste Management of Illinois Inc. 18370 Somonauk Road DeKalb, IL 60115-8738 Contact: Dale Hoekstra 815-758-6906
<b>DeWitt</b> Clinton	Clinton Landfill #2 0398080007 (New cell 3-04)	Clinton Landfill Inc. 4700 N. Sterling Ave., P.O. Box 9071 Peoria, IL 61612-9071 Contact: Ron L. Edwards 309-676-4893 Ext. 204	Clinton Landfill Inc. 4700 N. Sterling Ave., P.O. Box 9071 Peoria, IL 61612-9071 Contact: Ron L. Edwards 309-676-4893 Ext. 204
<b>Effingham</b> Effingham	Landfill 33 Ltd. 0498100007 (Expansion approved 6-28- 02)	Wendt Family Trust, Landfill 33 Ltd., R. Deibel 1713 S. Willow St., P.O. Box 703 Effingham, IL 62401 Contact: Brian Hayes and Richard Deibel 217-342-3747	Landfill 33 Ltd. 1713 S. Willow St., P.O. Box 703 Effingham, IL 62401 Contact: Brian Hayes 217-342-3747
<b>Fulton</b> Fairview	Spoon Ridge Landfill 0578080002	BFI Waste Systems of North America Inc. Route 1, Highway 97 North Fairview, IL 61432 Contact: Beau Harp 309-778-2787	BFI Waste Systems of North America Inc. Route 1, Highway 97 North Fairview, IL 61432 Contact: Beau Harp 309-778-2787
<b>Grundy</b> Morris	Community Landfill (Assumed Inactive) 0630600001	City of Morris 320 Wauponsee St. Morris, IL 60450 Contact: Mayor Richard Kopczick 815-942-0103	Community Landfill Co. 13903 S. Ashland Ave. Riverdale, IL 60827 Contact: Robert J. Pruim 708-489-1900

County Municipality	Facility Identification No.	Owner	Operator
			•
<b>Grundy</b> Morris	Environtech Inc. 0638140002	Environtech Inc. 13832 S. Kostner Ave.	Environtech Inc. 1800 N. Ashley Road
IVIOITIS	(Permit renewed 2-04)	Crestwood, IL 60445	Morris, IL 60450
	(I cillit lenewed 2-04)	Contact: Beau Harp	Contact: Mark Dykema
		708-824-3060	815-942-1800
Jackson	Southern Illinois	Southern Illinois Regional Landfill Inc.	Southern Illinois Regional Landfill Inc.
DeSoto	Regional Landfill	1540 Landfill Road	1540 Landfill Road
	0770200002	DeSoto, IL 62924	DeSoto, IL 62924
	(Expansion permit approved 7-2-04)	Contact: Gary Pearson 618-867-2356	Contact: Gary Pearson 618-867-2356
Jersey	RCS Inc. Landfill	RCS Inc. Landfill	RCS Inc. Landfill
Jerseyville	0830250012	23407 W. Crystal Lake Road	23407 W. Crystal Lake Road
•		Jerseyville, IL 62052	Jerseyville, IL 62052
		Contact: Jay Ross	Contact: Jay Ross
		618-498-2024	618-498-2024
Kane	Settler's Hill Recycling	Kane County Dept. of Environmental	Waste Management of Illinois Inc.
Batavia	and Disposal Facility 0890100009	Management 719 S. Batavia Ave.	1031 E. Fabyan Parkway Batavia, IL 60510
	0890100009	Geneva, IL 60134	Contact: Ian Johnson or Dale Hoekstra
		Contact: Tim Harbaugh	630-232-7664
		630-208-5173	000 202 700 7
Kane	Woodland Recycling and	Waste Management of Illinois Inc.	Waste Management of Illinois Inc.
South Elgin	Disposal Facility	N 96 W 13600 County Line Rd.	N 96 W 13600 County Line Rd.
	(Closed)	Germantown, WI 53022	Germantown, WI 53022
	0894830005	Contact: Michael Peterson	Contact: Michael Peterson
	(Closed 10-5-02 & certified	262-253-8626 Ext. 115	262-253-8626 Ext. 115
	closed 8-6-03)		
Kankakee	Kankakee Recycling and	Waste Management of Illinois Inc.	Waste Management of Illinois Inc.
Chebanse	Disposal Facility	6259 S. Route 45 & 52	6259 S. Route 45 & 52
	0910550006	Chebanse, IL 60922	Chebanse, IL 60922
	(County wastes only)	Contact: Mark Batherson	Contact: Mark Batherson
		815-937-5539	815-937-5539
Knox	Knox County Landfill #3	Knox County Landfill Committee	Knox County Landfill #3
Oneida	0958160003	Knox County Courthouse	P.O. Box 407
	(LF expansion 11-21-01)	Galesburg, IL 61401	Wataga, IL 61448
		Contact: Larry Larson 309-341-0901	Contact: Greg Ingle 309-375-6795
Lake	Countryside Landfill Inc.	Countryside Landfill Inc.	Countryside Landfill Inc.
Grayslake	0970250003	31725 N. Route 83	31725 N. Route 83
,	(New cell 5-03)	Grayslake, IL 60030	Grayslake, IL 60030
		Contact: Chris Rubak	Contact: Chris Rubak
		847-223-2722	847-223-2722
Lake	Onyx Zion Landfill	Onyx Zion Landfill Inc.	Onyx Zion Landfill Inc.
Zion	0978020002	701 N. Green Bay Road	701 N. Green Bay Road
		Zion, IL 60099	Zion, IL 60099
		Contact: James A. Lewis	Contact: James A. Lewis
		847-599-5910	847-599-5910
LaSalle	LandComp Landfill	LandComp Corp.	LandComp Corp.
Ottawa	0990808103	13832 S. Kostner Ave. Crestwood, IL 60445	P.O. Box 520 Ottawa, IL 61350
		Contact: Brian Holcomb	Contact: Mark Dykema
		708-824-3060	815-434-1808
Lawrence	Lawrence County	Waste Management of Illinois Inc.	Waste Management of Illinois Inc.
Sumner	Regional Landfill	601 Madison Road	601 Madison Road
	1010100002	East St. Louis, IL 62201	East St. Louis, IL 62201
	(New owner & operator,	Contact: Ernest H. Dennison	Contact: Ernest H. Dennison
	2002; new cell 11-26-02)	618-271-6788 Ext. 122	618-271-6788 Ext. 122

County Municipality	Facility Identification No.	Owner	Operator
Lee	Lee County Landfill Inc.	Lee County Landfill Inc.	Lee County Landfill Inc.
Dixon	1030205110	13832 S. Kostner Ave.	1214 S. Bataan Road
	(New cells opened 10-03 &	Crestwood, IL 60445	Dixon, IL 61021
	11-03)	Contact: Brian Holcomb	Contact: Dave Geier
		708-824-3060	815-288-4607
Livingston	Livingston Landfill	American Disposal Services of Illinois	American Disposal Services of Illinois
Pontiac	1058210002	Inc.	Inc.
	(New cell 12-30-03;	13832 S. Kostner Ave.	14206 East 2100 North Road, P.O. Box 646
	pending expansion)	Crestwood, IL 60445	Pontiac, IL 61764
		Contact: Brian Holcomb	Contact: Dave Bryant
		708-824-3060	815-844-3054
Livingston	Streator Area Landfill #3	Streator Area Landfill Inc.	Streator Area Landfill Inc.
Streator	1054900003	13832 S. Kostner Avenue	2111 Coalville Road, P.O. Box 755
	(Expansion approved 6-4-	Crestwood, IL 60445	Streator, IL 61364
	03)	Contact: Brian Holcomb	Contact: Dave Bryant
		708-824-3060	815-672-0097
Macon	Onyx Valley View Landfill	Onyx Valley View Landfill Inc.	Onyx Valley View Landfill Inc.
Decatur	Inc.	1363 Bear Road	1363 Bear Road
	1158040008	Decatur, IL 62522	Decatur, IL 62522
	(New owners & operators)	Contact: Chris Peters	Contact: Chris Peters
		217-963-2976	217-963-2976
Madison	Roxana Landfill Inc.	Roxana Landfill Authority Inc.	Roxana Landfill Authority Inc.
Roxana	1190900002	4600 Cahokia Creek Road, P. O. Box 97	4600 Cahokia Creek Road, P.O. Box 97
	(New cells opened in 2002,	Roxana, IL 62084-0097	Roxana, IL 62084-0097
	2003 & 2004)	Contact: Jay Ross	Contact: Jay Ross
		618-656-6912	618-656-6912
Madison	South Chain of Rocks	Waste Management of Illinois Inc.	Waste Management of Illinois Inc.
Granite City	RDF-Phase II	601 Madison Road	601 Madison Road
	1198010002	East St. Louis, IL 62201	East St. Louis, IL 62201
	(Expects to close 8-04)	Contact: Ernest H. Dennison	Contact: Ernest H. Dennison
		618-271-6788 Ext. 122	618-271-6788 Ext. 122
Marion	Salem Municipal Landfill	City of Salem, Mayor's Office	City of Salem, Public Works Office
Salem	#2	101 S. Broadway	101 S. Broadway
	1218130007	Salem, IL 62881	Salem, IL 62881
	(Permit renewed 8-22-03;	Contact: Roger D. Kinney	Contact: John Pruden
	new cell 9-24-03)	618-548-2222	618-548-2222
McDonough	Envirofil of Illinois Inc.	Waste Management of Illinois Inc.	Waste Management of Illinois Inc.
Macomb	1098100003	13998 E. 1400th St., P.O. Box 375	13998 E. 1400th St., P.O. Box 375
	(Permit application for	Macomb, IL 61455	Macomb, IL 61455
	expansion approved 4-20-	Contact: Steve Harenberg	Contact: Steve Harenberg
	04)	309-694-0295	309-694-0295
McLean	ADS/McLean County	American Disposal Services of Illinois	American Disposal Services of Illinois
Bloomington	Landfill #2	Inc.	Inc.
	1130200042	4340 Acer Grove Dr., Suite B	Rural Route 3, P.O. Box 145
		Springfield, IL 62707	Bloomington, IL 61704
		Contact: Randy Salmich	Contact: Dan Winters
		217-787-6079	309-827-8631
Montgomery	Envotech-Illinois LLC	Envotech-Illinois LLC	Envotech-Illinois LLC
Litchfield	1358150007	2782 Landfill Trail, P.O. Box 97	2782 Landfill Trail, P.O. Box 97
	(New cells opened 5-22-02	Litchfield, IL 62056	Litchfield, IL 62056
	& 12-22-03)	Contact: Tim Johnson 217-324-2811	Contact: Tim Johnson 217-324-2811
Ogle Davis Junction	Onyx Orchard Hills Landfill	Onyx Orchard Hills Landfill Inc. 8290 Highway 251 South	Onyx Orchard Hills Landfill Inc. 8290 Highway 251 South
Davis Juliculli	1410175005	Davis Junction, IL 61020	Davis Junction, IL 61020
	(Permit application under	Contact: Chris Peters	Contact: Chris Peters
	review for expansion)	815-874-9000	815-874-9000

0	F996.		
County Municipality	Facility Identification No.	Owner	Operator
<b>Ogle</b> Rochelle	Rochelle Municipal Landfill No. 2 1418030020 (Permit renewed 2-03)	City of Rochelle 420 N. 6th St. (6th St. & 5th Ave.) Rochelle, IL 61068 Contact: Joe Salitros 815-561-2000	Rochelle Waste Disposal LLC 5450 Wansford Way, Ste. 201B Rockford, IL 61109 Contact: Clyde Gelderloos 815-562-6718
<b>Peoria</b> Brimfield	Peoria City/County Landfill #2 1438165003	Joint City and County of Peoria, Solid Waste Disposal Board 419 Fulton St., Room 307 Peoria, IL 61602 Contact: Stephen Van Winkle 309-494-8800	Waste Management of Illinois Inc. 11501 W. Cottonwood Road Brimfield, IL 61517 Contact: Steve Harenberg 309-565-4282
<b>Peoria</b> Peoria	Peoria Disposal Co. Inc. 1438120003 (Hazardous wastes also)	Peoria Disposal Co. 4700 N. Sterling Ave., P.O. Box 9071 Peoria, IL 61614 Contact: Ron L. Edwards 309-676-4893 Ext. 204	Peoria Disposal Co. 4700 N. Sterling Ave., P.O. Box 9071 Peoria, IL 61614 Contact: Ron L. Edwards 309-676-4893 Ext. 204
<b>Perry</b> DuQuoin	Perry Ridge Landfill (Under Development) 1450105039 (Opened 3-8-04)	GERE Properties Inc. 290 S. Main Place Carol Stream, IL 60188 Contact: Jane G. Witheridge 630-933-9200	Perry Ridge Landfill Inc. 290 S. Main Place Carol Stream, IL 60188 Contact: Jane G. Witheridge 630-933-9200
<b>Pike</b> Baylis	Pike County Landfill 1498160001 (New cells on 1-16-04)	Pike County Landfill Inc. 4700 Sterling Ave., P.O. Box 9071 Peoria, IL 61612-9071 Contact: Ron L. Edwards 309-676-4893 Ext. 204	Pike County Landfill Inc. 4700 Sterling Ave., P.O. Box 9071 Peoria, IL 61612-9071 Contact: Ron L. Edwards 309-676-4893 Ext. 204
Rock Island Milan	Quad Cities Landfill, Phase IV 1610400018 (56% out-of-state waste)	Millennium Waste Inc. 13606 Knoxville Road Milan, IL 61264 Contact: Dominic J. Remmes 309-787-2303	Millennium Waste Inc. 13606 Knoxville Road Milan, IL 61264 Contact: Dominic J. Remmes 309-787-2303
Rock Island East Moline	Upper Rock Island County Landfill 1618100014 (New cell 2-9-04)	Upper Rock Island County Landfill Inc. 17201 20th Avenue North, P.O. Box 159 East Moline, IL 61244 Contact: Dave Geier 309-496-2396	Upper Rock Island County Landfill Inc. 17201 20th Avenue North, P.O. Box 159 East Moline, IL 61244 Contact: Dave Geier 309-496-2396
<b>Saline</b> Harrisburg	Saline County Landfill (Active, Now Inactive) 1658080001 (Expansion denied)	Saline County Landfill IL Inc. 5000 Whitesville Road Harrisburg, IL 62946 Contact: Kenneth Wuehler 618-842-4294	Saline County Landfill IL Inc. 5000 Whitesville Road Harrisburg, IL 62946 Contact: Kenneth Wuehler 618-842-4294
Saline Thompsonville	West End Disposal Facility 1650155005 (Opened 10-25-02)	Landfill L.L.C. 105 S. Commercial St., P.O. Box 544 Harrisburg, IL 62946 Contact: Robert C. Wilson or Rick Lane 618-252-5302	Landfill L.L.C. P.O. Box 544, 105 S. Commercial St. Harrisburg, IL 62946 Contact: Robert C. Wilson or Rick Lane 618-252-5302
<b>Sangamon</b> Springfield	Sangamon Valley Landfill (Inactive, Now Active) 1678220037 (Permitted to re-open 7-7- 03)	Sangamon Valley Landfill Inc. 4340 Acer Grove Dr., Suite B Springfield, IL 62707 Contact: Randy Salmich 217-787-6079	Sangamon Valley Landfill Inc. 2565 Sand Hill Road Springfield, IL 62707 Contact: Tim Johnson 217-528-9256
<b>St. Clair</b> Marissa	Cottonwood Hills RDF 1630755017 (75% out-of-state waste; new cells in 8-26-02, 11- 20-03 & 3-8-04)	Waste Management of Illinois Inc. 601 Madison Road East St. Louis, IL 62201 Contact: Ernest H. Dennison 618-271-6788 Ext. 122	Waste Management of Illinois Inc. 601 Madison Road East St. Louis, IL 62201 Contact: Ernest H. Dennison 618-271-6788 Ext. 122

County	Facility		
Municipality	Identification No.	Owner	Operator
St. Clair East St. Louis	Milam Recycling and Disposal Facility 1630450001 (58% out-of-state waste, expansion approved 2-25- 03, 10-16-03 & 1-26-04)	Waste Management of Illinois Inc. 601 Madison Road East St. Louis, IL 62201 Contact: Ernest H. Dennison 618-271-6788 Ext. 122	Waste Management of Illinois Inc. 601 Madison Road East St. Louis, IL 62201 Contact: Ernest H. Dennison 618-271-6788 Ext. 122
Stephenson Freeport	Freeport Municipal Landfill #4 (Active, Now Inactive) 1770200015 (Ceased accepting waste 4-5-03)	City of Freeport 230 W. Steeport, IL 61032 Contact: Reggie A. Taylor 815-235-8221	City of Freeport 230 W. Steephenson St. Freeport, IL 61032 Contact: Reggie A. Taylor 815-235-8221
<b>Tazewell</b> Hopedale	Indian Creek Landfill No. 2 (Under Development) 1790305011 (Permit to operate 6-30-04)	Tazewell County Landfill Inc. 4700 W. Sterling Ave., P.O. Box 9071 Peoria, IL 61612-9071 Contact: Ron L. Edwards 309-676-4893 Ext. 204	<b>Tazewell County Landfill Inc.</b> 4700 W. Sterling Ave., P.O. Box 9071 Peoria, IL 61612-9071 Contact: Ron L. Edwards 309-676-4893 Ext. 204
<b>Tazewell</b> East Peoria	Tazewell Recycling and Disposal Facility 1798060004 (Expects to close 8-04)	Waste Management of Illinois Inc. 3550 E. Washington St. East Peoria, IL 61611 Contact: Steve Harenberg 309-694-0295	Waste Management of Illinois Inc. 3550 E. Washington St. East Peoria, IL 61611 Contact: Steve Harenberg 309-694-0295
<b>Vermilion</b> Danville	Brickyard Disposal and Recycling Inc. 1838040029 (New cells in 2001 & 2003)	Brickyard Disposal and Recycling Inc. 601 E. Brickyard Road, P.O. Box 985 Danville, IL 61834-0985 Contact: Randy Salmich 217-443-3128	Brickyard Disposal and Recycling Inc. 601 E. Brickyard Road, P.O. Box 985 Danville, IL 61834-0985 Contact: Randy Salmich 217-431-3272
<b>Vermilion</b> Hoopeston	Illinois Landfill 1830450009 (Permit renewed)	Illinois Landfill Inc. 16310 E. 4000 North Road, P.O. Box 29 Hoopeston, IL 60942 Contact: Kenny Samet 217-283-5968	Illinois Landfill Inc. 16310 E. 4000 North Road, P.O. Box 29 Hoopeston, IL 60942 Contact: Kenny Samet 217-283-5968
<b>Wayne</b> Fairfield	Wayne County Regional Landfill 1918040003 (New cell in 12-02)	Wayne County Regional Landfill State Route 15 West, RR #1, Box 214 Fairfield, IL 62837 Contact: Kenneth Wuehler 618-842-4294	Wayne County Regional Landfill State Route 15 West, RR #1, Box 214 Fairfield, IL 62837 Contact: Kenneth Wuehler 618-842-4294
<b>Whiteside</b> Morrison	Prairie Hill Recycling and Disposal Facility 1950350014	Whiteside County Whiteside County Courthouse, 200 E. Knox St. Morrison, IL 61270 Contact: Peter Petrowsky 815-772-7651	Waste Management of Illinois Inc. 18762 Lincoln Road Morrison, IL 61270 Contact: Ian Johnson 630-232-7664
<b>Will</b> Elwood	Laraway Recycling and Disposal Facility 1970450002 (Permit renewed 9-03)	Waste Management of Illinois Inc. 21101 W. Laraway Road Elwood, IL 60421 Contact: Scott Combis 815-727-6148	Waste Management of Illinois Inc. 21101 W. Laraway Road Elwood, IL 60421 Contact: Scott Combis 815-727-6148
<b>Will</b> Wilmington	Prairie View Recycling and Disposal Facility (Under Development) 1971105050 (Opened 1-19-04)	Will County Land Use Department, Waste Services Div. 58 E. Clinton St., Suite 500 Joliet, IL 60432 Contact: Dean Olson 815-774-7891	Waste Management of Illinois Inc. 29755 S. Prairie View Dr. Wilmington, IL 60481 Contact: Ian Johnson 630-232-7664

County Iunicipality	Facility Identification No.	Owner	Operator
Will	Wheatland Prairie	Waste Management of Illinois Inc.	Waste Management of Illinois Inc.
Plainfield	Recycling and Disposal	N 96 W 13600 County Line Rd.	N 96 W 13600 County Line Rd.
	Facility (Closed)	Germantown, WI 53022	Germantown, WI 53022
	1978200004	Contact: Michael Peterson	Contact: Michael Peterson
	(Closed 6-18-01; Cert. of Closure 9-19-02)	262-253-8626 Ext. 115	262-253-8626 Ext. 115
Winnebago Rockford	Winnebago Reclamation Service Inc.	Winnebago Reclamation Service Inc. 4920 Forest Hill Road	Winnebago Reclamation Service Inc. 8403 Lindenwood Road
Nockiola	2018080001	Loves Park, IL 61103	Rockford, IL 61109
	(Expansion not permitted	Contact: Gary L. Marzorati	Contact: John Lichty
	until 4-04)	815-654-4779	815-874-4806

### Appendix C

## Solid Waste Landfills Ranked by Waste Received

2003

Landfill Name	Municipality	County	Gate Cu. Yds.	Calculated Tons	Rank	Remarks	Page
Livingston Landfill	Pontiac	Livingston	10,550,336	3,197,072	1	Pending expansion	R4.11
Onyx Orchard Hills Landfill	Davis Junction	Ogle	4,928,362	1,493,443	2	Expansion under review	R1.9
Settler's Hill Recyc. and Disp. Facility	Batavia	Kane	4,766,833	1,444,495	3		R2.9
Lee County Landfill Inc.	Dixon	Lee	4,337,507	1,314,396	4	Cells opened 10-03 & 11-03	R1.8
Milam Recyc. and Disp. Facility	East St. Louis	St. Clair	4,205,148	1,274,287	5	58% out-of-state waste	R6.7
Roxana Landfill Inc.	Roxana	Madison	3,120,712	945,670	6	Cells opened 2002/2003/200	4 R6.8
Onyx Zion Landfill	Zion	Lake	2,661,210	806,427	7		R2.16
Countryside Landfill Inc.	Grayslake	Lake	1,796,279	544,327	8	New cell 5-03	R2.12
Environtech Inc.	Morris	Grundy	1,346,988	408,178	9	Permit renewed 2-04	R2.13
Cottonwood Hills RDF	Marissa	St. Clair	1,269,306	384,638	10	75% out-of-state waste	R6.6
Southern Illinois Regional Landfill	DeSoto	Jackson	1,190,007	360,608	11	Expn. permit aprv. 7-2-04	R7.8
Winnebago Reclamation Service	Rockford	Winnebago	1,106,058	335,169	12	Expn. permit aprv. 4-04	R1.12
Upper Rock Island County Landfill	East Moline	Rock Island	942,310	285,548	13	New cell 2-9-04	R3.13
Tazewell Recyc. and Disp. Facility	East Peoria	Tazewell	921,317	279,187	14	Expects to close 8-04	R3.12
Quad Cities Landfill, Phase IV	Milan	Rock Island	917,857	278,138	15	56% out-of-state waste	R3.10
Brickyard Disp. and Recyc. Inc.	Danville	Vermilion	917,086	277,905	16	New cells in 2001 & 2003	R4.6
Clinton Landfill #2	Clinton	DeWitt	907,068	274,869	17	New cell 3-04	R4.7
Prairie Hill Recyc. and Disp. Facility	Morrison	Whiteside	900,600	272,909	18		R1.10
Five Oaks Recyc. and Disp. Facility	Taylorville	Christian	765,270	231,900	19		R5.6
LandComp Landfill	Ottawa	LaSalle	740,227	224,311	20		R1.7
River Bend Prairie Landfill	Dolton	Cook	663,684	201,116	21		R2.8
Peoria City/County Landfill #2	Brimfield	Peoria	624,804	189,335	22		R3.8
Onyx Valley View Landfill Inc.	Decatur	Macon	591,235	179,162	23	New owners & operators	R4.12
ADS/McLean County Landfill #2	Bloomington	McLean	546,582	165,631	24		R4.5
Knox County Landfill #3	Oneida	Knox	518,000	156,970	25	LF expansion 11-21-01	R3.7
Wayne County Regional Landfill	Fairfield	Wayne	496,317	150,399	26	New cell in 12-02	R7.9
Envotech-Illinois LLC	Litchfield	Montgomery	405,365	122,838	27	New cells 5-22-02/12-22-03	R5.5
Congress Development Company	Hillside	Cook	387,266	117,353	28		R2.11
CID RDF	Calumet City	Cook	380,256	115,229	29	Area #3 closed 12-31-03	R2.9
Kankakee Recyc. and Disp. Facility	Chebanse	Kankakee	380,117	115,187	30	County wastes only	R2.14
Streator Area Landfill #3	Streator	Livingston	369,803	112,062	31	Expansion approved 6-4-03	R4.13
Pike County Landfill	Baylis	Pike	340,583	103,207	32	New cells on 1-16-04	R5.5
Rochelle Municipal Landfill No. 2	Rochelle	Ogle	327,000	99,091	33	Permit renewed 2-03	R1.11
ERC Coles County Landfill	Charleston	Coles	322,086	97,602	34	Expansions approved 2002	R4.8
Bond County Landfill Inc.	Greenville	Bond	314,357	95,260	35	New owner, 2-11-04	R6.5
Envirofil of Illinois Inc.	Macomb	McDonough	291,823	88,431	36	Expn. approved 4-20-04	R3.5
DeKalb County Landfill	DeKalb	DeKalb	274,838	83,284	37	County wastes only	R1.5
Landfill 33 Ltd.	Effingham	Effingham	225,000	68,182	38	Expn. approved 6-28-02	R4.10
Illinois Landfill	Hoopeston	Vermilion	224,563	68,049	39	Permit renewed	R4.9
Sangamon Valley Landfill	Springfield	Sangamon	193,379	58,600	40	Permitted to re-open 7-7-03	R5.9
Lawrence County Regional LF	Sumner	Lawrence	180,172	54,598	41	New cell 11-26-02	R7.5
South Chain of Rocks RDF-Phase II	Granite City	Madison	178,496	54,090	42	Expects to close 8-04	R6.10
RCS Landfill	Jerseyville	Jersey	144,513	43,792	43		R5.8
Peoria Disposal Co. Inc.	Peoria	Peoria	141,584	42,904	44	Hazardous wastes also	R3.9
West End Disposal Facility	Thompsonville	Saline	123,651	37,470	45	Opened 10-25-02	R7.10
Salem Municipal Landfill #2	Salem	Marion	77,047	23,348	46	New cell 9-24-03	R6.9
Laraway Recyc. and Disp. Facility	Elwood	Will	19,688	5,966	47	Permit renewed 9-03	R2.15
Freeport Municipal Landfill #4	Freeport	Stephenson	17,048	5,166	48	Closed 4-5-03	R1.6
Saline County Landfill	Harrisburg	Saline	45	14	49	Expansion denied	R7.7
Spoon Ridge Landfill	Fairview	Fulton	10	3	50		R3.11
Totals			57,049,793	17,287,813			
Averages			1,140,996	345,756			


# Solid Waste Landfills Ranked by Remaining Capacities

as of Jan. 1, 2004

			Gate	Calculated			
Landfill Name	Municipality	County	Cu. Yds.	Tons	Rank	Remarks	Page
Spoon Ridge Landfill	Fairview	Fulton	130,465,000	39,535,000	1		R3.11
Cottonwood Hills RDF	Marissa	St. Clair	86,368,000	26,172,000	2	75% out-of-state waste	R6.6
Onyx Orchard Hills Landfill	Davis Junction	Ogle	57,054,000	17,289,000	3	Expansion under review	R1.9
Prairie Hill Recyc. and Disp. Facility	Morrison	Whiteside	45,581,000	13,812,000	4		R1.10
Five Oaks Recyc. and Disp. Facility	Taylorville	Christian	29,729,000	9,009,000	5		R5.6
West End Disposal Facility	Thompsonville	Saline	22,958,000	6,957,000	6	Opened 10-25-02	R7.10
Illinois Landfill	Hoopeston	Vermilion	21,952,000	6,652,000	7	Permit renewed	R4.9
Countryside Landfill Inc.	Grayslake	Lake	21,830,000	6,615,000	8	New cell 5-03	R2.12
Milam Recyc. and Disp. Facility	East St. Louis	St. Clair	20,663,000	6,262,000	9	58% out-of-state waste	R6.7
LandComp Landfill	Ottawa	LaSalle	20,407,000	6,184,000	10		R1.7
Brickyard Disp. and Recyc. Inc.	Danville	Vermilion	19,699,000	5,969,000	11	New cells in 2001 & 2003	R4.6
Onyx Zion Landfill	Zion	Lake	17,222,000	5,219,000	12		R2.16
Lee County Landfill Inc.	Dixon	Lee	17,133,000	5,192,000	13	Cells opened 10-03 & 11-03	R1.8
Quad Cities Landfill, Phase IV	Milan	Rock Island	16,669,000	5,051,000	14	56% out-of-state waste	R3.10
Upper Rock Island County Landfill	East Moline	Rock Island	15,367,000	4,657,000	15	New cell 2-9-04	R3.13
Peoria City/County Landfill #2	Brimfield	Peoria	9,738,000	2,951,000	16		R3.8
Lawrence County Regional LF	Sumner	Lawrence	9,320,000	2,824,000	17	New cell 11-26-02	R7.5
Sangamon Valley Landfill	Springfield	Sangamon	9,082,000	2,752,000	18	Permitted to re-open 7-7-03	R5.9
Bond County Landfill Inc.	Greenville	Bond	8,296,000	2,514,000	19	New owner, 2-11-04	R6.5
Roxana Landfill Inc.	Roxana	Madison	8,220,000	2,491,000	20	Cells opened 2002/2003/2004	R6.8
Pike County Landfill	Baylis	Pike	8,171,000	2,476,000	21	New cells on 1-16-04	R5.7
Settler's Hill Recyc. and Disp. Facility	Batavia	Kane	8,015,000	2,429,000	22	New cells off 1-10-04	R2.19
Wayne County Regional Landfill	Fairfield	Wayne	7,760,000	2,352,000	23	New cell in 12-02	R7.9
River Bend Prairie Landfill	Dolton	Cook	7,700,000	2,332,000	24	New Cell III 12-02	R2.18
Livingston Landfill	Pontiac	Livingston	7,399,000	2,242,000	25	Pending expansion	R4.11
•	Oneida	Knox		1,752,000	26	LF expansion 11-21-01	R3.7
Knox County Landfill #3			5,780,000			•	
Winnebago Reclamation Service	Rockford	Winnebago	4,723,000	1,431,000	27	Expn. permit aprv. 4-04	R1.12
Clinton Landfill #2	Clinton	DeWitt	4,429,000	1,342,000	28	New cell 3-04	R4.7
Envotech-Illinois LLC	Litchfield	Montgomery	4,023,000	1,219,000	29	New cells 5-22-02/12-22-03	R5.5
DeKalb County Landfill	DeKalb	DeKalb	3,982,000	1,207,000	30	County wastes only	R1.5
Onyx Valley View Landfill Inc.	Decatur	Macon	3,765,000	1,141,000	31	New owners & operators	R4.12
Southern Illinois Regional Landfill	DeSoto	Jackson	3,668,000	1,112,000	32	Expn. permit aprv. 7-2-04	R7.8
Environtech Inc.	Morris	Grundy	3,550,000	1,076,000	33	Permit renewed 2-04	R2.13
Landfill 33 Ltd.	Effingham	Effingham	3,426,000	1,038,000	34	Expn. approved 6-28-02	R4.10
RCS Landfill	Jerseyville	Jersey	2,919,000	885,000	35		R5.8
ERC Coles County Landfill	Charleston	Coles	1,496,000	453,000	36	Expansions approved 2002	R4.8
Rochelle Municipal Landfill No. 2	Rochelle	Ogle	1,139,000	345,000	37	Permit renewed 2-03	R1.11
Congress Development Company	Hillside	Cook	896,000	272,000	38		R2.11
Peoria Disposal Co. Inc.	Peoria	Peoria	744,000	225,000	39	Hazardous wastes also	R3.9
Kankakee Recyc. and Disp. Facility	Chebanse	Kankakee	718,000	218,000	40	County wastes only	R2.14
Streator Area Landfill #3	Streator	Livingston	713,000	216,000	41	Expansion approved 6-4-03	R4.13
Envirofil of Illinois Inc.	Macomb	McDonough	582,000	176,000	42	Expn. approved 4-20-04	R3.5
Tazewell Recyc. and Disp. Facility	East Peoria	Tazewell	530,000	161,000	43	Expects to close 8-04	R3.12
Salem Municipal Landfill #2	Salem	Marion	475,000	144,000	44	New cell 9-24-03	R6.9
ADS/McLean County Landfill #2	Bloomington	McLean	347,000	105,000	45		R4.5
South Chain of Rocks RDF-Phase II	Granite City	Madison	127,000	38,000	46	Expects to close 8-04	R6.10
CID RDF	Calumet City	Cook	102,000	31,000	47	Area #3 closed 12-31-03	R2.9
Saline County Landfill	Harrisburg	Saline	85,000	26,000	48	Expansion denied	R7.7
Laraway Recyc. and Disp. Facility	Elwood	Will	23,000	7,000	49	Permit renewed 9-03	R2.15
Totals			674,641,000	204,438,000			
Averages			13,768,184	4,172,204			

## Solid Waste Transfer Stations

## Appendices E, F, & G



At Waste Management/Springfield Transfer Station recyclable waste is separated from the rest of the waste stream. Waste is taken to a landfill and processing of recyclables occurs.

## **Appendix E**

## Solid Waste Transfer Station Owners and Operators

Alphabetic by Facility

Transfer Station Name	Municipality	Owner	Operator	Status	Page
34th Street Mat'l. Recov. & Recyc. a	Chicago	Chicago Department of Sts. & San.	Allied Waste Transportation Inc. 1	А	R2.22
American Disp. Serv. TS	Bloomington	American Disposal Services of Illinois <sup>1</sup>	American Disposal Services of Illinois	1 A	R4.14
American Wood Recycling TS	Hoffman Estates	American Wood Recycling Inc.	American Wood Recycling Inc.	Α	R2.23
Apollo Disposal Service TS	Momence	Allied Waste Transportation Inc. 1	Allied Waste Transportation Inc. 1	Α	R2.24
ARC Disposal & Recycling	Mt. Prospect	ARC Disposal & Recycling <sup>2</sup>	ARC Disposal & Recycling <sup>2</sup>	Α	R2.25
Area Disposal Transfer Station	Lincoln	Area Disposal Co. <sup>3</sup>	Area Disposal Co. 3	Α	R5.10
Ashalex Recycling C & D TS b	Marion	McVicker Farms	McVicker Excavating Inc.	UD	R7.11
Banner-Western Trans. & Recyc.	Rockdale	Waste Management of Illinois Inc. 4	Waste Management of Illinois Inc. 4	Α	R2.26
Best Lawns Trans. Stn.	Streamwood	Best Lawns Inc.	Best Lawns Inc.	Α	R2.27
Bethalto Waste Transfer Facility	Bethalto	Village of Bethalto, Public Works	Village of Bethalto, Public Works	Α	R6.11
Bloomington Bulk Transfer Station	Bloomington	City of Bloomington, Public Service	City of Bloomington, Public Service	Α	R4.15
C & L LSW Trans. Stn.	Chicago Heights	C & L LLC	Skyline Disposal Co. Inc.	Α	R2.28
Calumet Transfer Station	Chicago	Liberty Waste Services of Illinois LLC <sup>1</sup>	Liberty Waste Services of Illinois LLC	<sup>1</sup> A	R2.29
CID Transfer Station	Chicago	Waste Management of Illinois Inc. 4	Waste Management of Illinois Inc. 4	Α	R2.30
Citiwaste Transfer Station	Joliet	Citiwaste Inc. <sup>1</sup>	Citiwaste Inc. 1	Α	R2.31
City Waste Transfer <sup>c</sup>	Chicago	American Disposal Transfer Services <sup>1</sup>	United Transfer Inc.	Α	R2.32
Clinton Transfer Station	Clinton	Clinton Landfill Inc. <sup>3</sup>	Clinton Landfill Inc. 3	IA	R4.16
Cloverleaf Farms Transfer	Elgin	Midwest Compost LLC	Midwest Compost LLC	Α	R2.33
D & D Loop Transfer-Laflin d	Chicago	Allied Waste North America Inc. <sup>1</sup>	Allied Waste Transportation Inc. 1	Α	R2.34
D & L Disposal Trans. Stn.	Greenville	D & L Disposal LLC <sup>1</sup>	D & L Disposal LLC <sup>1</sup>	Α	R6.12
Des Plaines LSW Trans. Stn.	Des Plaines	City of Des Plaines, City Hall	City of Des Plaines, Public Works	Α	R2.35
DK Transfer Station	Lake Bluff	Scott Byron & Co.	DK Organics LLC	Α	R2.36
DuKane Transfer Facility	West Chicago	Groot Industries Inc.	Crown Recycling & Waste Services Inc	c. A	R2.37
DuPage Yard Waste Trans. Stn.	West Chicago	Midwest Compost LLC	Midwest Compost LLC	Α	R2.38
E.C. Rizzi & Assoc.	Bolingbrook	Joan Tameling	E.C. Rizzi & Assoc. Inc.	Α	R2.39
EMCO Spec. Waste T.S.	North Chicago	EMCO Chemical Distributors Inc.	EMCO Chemical Distributors Inc.	С	R2.40
Evans Recycling Inc.	Quincy	Evans Recycling Inc.	Evans Recycling Inc.	Α	R5.11
Glencoe Water Tower Site	Glencoe	Village of Glencoe, Public Works Dept.	Village of Glencoe, Public Works Dept	. А	R2.41
Gonzales Transfer Station	Chicago	LaSalle National Bank	Gonzales Construction Co.	UD	R2.42
Granite City Landscape Transfer	Granite City	City of Granite City, City Hall	City of Granite City, Street Department	t A	R6.13
Great Lakes Disposal Svs. TS	Blue Island	Great Lakes Disposal Inc. 1	Great Lakes Disposal Inc. 1	IA	R2.43
Groen Waste Services/Crestwood	Crestwood	Allied Waste Transportation Inc. <sup>1</sup>	Groen Waste Services	Α	R2.44
Groot Industries/Chicago TS	Chicago	Groot Industries Inc.	Groot Industries Inc.	Α	R2.45
Groot Industries/McCook TS	McCook	Groot Industries Inc.	Groot Industries Inc.	Α	R2.46
Harvey Transfer Station	Harvey	J & L Enterprises	Contractors Recycling Service	Α	R2.47
Herrin Solid Waste Trans. Stn.	Herrin	City of Herrin	Allied Waste Transportation Inc. 1	Α	R7.12
Highland Park Trans. Stn.	Highland Park	City of Highland Park, Public Services	City of Highland Park, Public Services	Α	R2.48
Homewood Scavenger Service TS	East Hazel Crest	Homewood Scavenger Service Inc.	Homewood Scavenger Service Inc.	Α	R2.49
Hooker Street TS	Chicago	Waste Management of Illinois Inc. 4	Waste Management of Illinois Inc. 4	Α	R2.50
JKS Ventures	Melrose Park	LaSalle National Trust, Trust #117478	JKS Ventures, Inc.	Α	R2.51
Keller Excavating TS <sup>e</sup>	Edwardsville	Keller Construction Company Inc.	Keller Construction Company Inc.	Α	R6.14
Kewanee Solid Waste Trans. Stn.	Kewanee	City of Kewanee	City of Kewanee	Α	R3.14
Kucera Disposal Company	Cicero	Frank F. Kucera Co.	Frank F. Kucera Co.	Α	R2.52

Transfer Station Name	Municipality	Owner	Operator Sta	itus	Page
Lake Forest Transfer Facility	Lake Forest	City of Lake Forest	DK Organics LLC	Α	R2.53
Land & Lakes/Willow Ranch TS	Romeoville	LaSalle Bank National Association	Land and Lakes Yard Waste Reclamation	ıΑ	R2.54
Land Restoration Products TS	Lake Bluff	MBL Development	DK Recycling Systems Inc.	С	R2.55
Lee Co. LF LSW TF	Dixon	Lee County Landfill Inc. 1	Lee County Landfill Inc. 1	Α	R1.13
Liberty Waste/McCook Trans. Stn.	McCook	Liberty Waste Services of Illinois LLC <sup>1</sup>	Liberty Waste Services of McCook LLC <sup>1</sup>	Α	R2.56
Loop Transfer-64th Street	Chicago	Allied Waste North America Inc. 1	Loop Transfer Inc.	Α	R2.57
Macon County Composting Facility	Decatur	Edward Larry Garver, Jr.	Evans Recycling Inc.	Ν	R4.17
Marion Transfer Station	Marion	City of Marion	Continental Waste Industries of Illinois $^{2}$	Α	R7.13
MDI Environmental Systems TS	Lanark	Moring Disposal Inc.	MDI Environmental Systems	Α	R1.14
Medill Mat'l. Recov. & Recyc. a	Chicago	Chicago Department of Sts. & San.	Allied Waste Transportation Inc. <sup>1</sup>	Α	R2.58
Mendota Solid Waste Trans. Stn.	Mendota	City of Mendota	Waste Management of Illinois Inc. 4	IA	R1.15
Midtown Transfer	Chicago	BFI Wst. Stms. of North America Inc. <sup>1</sup>	BFI Wst. Stms. of North America Inc. <sup>1</sup>	Α	R2.59
Midwest Waste Ind. Inc.	Cahokia	Midwest Land Development Corp. <sup>1</sup>	Midwest Waste RDF Inc.	UD	R6.15
Monmouth Municipal Trans. Stn.	Monmouth	City of Monmouth	City of Monmouth	Α	R3.15
Montgomery Landscape Wst. Coll.	Montgomery	Village of Montgomery, Public Works	Village of Montgomery, Public Works	Α	R2.60
Montgomery Trucking	Elizabeth	Montgomery Trucking	Montgomery Trucking	Α	R1.16
Monticello Transfer Station	Monticello	City of Monticello	City of Monticello	Α	R4.18
Mr. K's Garden & Mat'l. Center TS	Park Ridge	Mr. K's Garden & Material Center	Mr. K's Garden & Material Center	Α	R2.61
Mt. Vernon Transfer Station	Mt. Vernon	Republic Services Inc.	Continental Waste Industries of Illinois <sup>2</sup>	Α	R7.14
Nameoki Township Transfer Station	Granite City	Nameoki Township Highway Dept.	Nameoki Township Highway Dept.	Α	R6.16
Northwest Mat'l. Recov. & Recyc. a	Chicago	Chicago Department of Sts. & San.	Allied Waste Transportation Inc. 1	Α	R2.62
Onyx Wst. Svs./Evanston Trans.	Evanston	Onyx Waste Services Inc. 6	Onyx Waste Services Inc. 6	Α	R2.63
Onyx Wst. Svs./Melrose Park Trans.	Melrose Park	Onyx Waste Services Inc. 6	Onyx Waste Services Inc. 6	Α	R2.64
Onyx Wst. Svs./Northbrook Transfer	Northbrook	Onyx Waste Services Inc. 6	Onyx Waste Services Inc. 6	Α	R2.65
Paris Transfer Station	Paris	City of Paris	Ingrum Waste Disposal <sup>1</sup>	Α	R4.19
Peoria City/Co. Comp. LSW TS f	Brimfield	Joint City and County of Peoria	Waste Management of Illinois Inc. 4	Α	R3.16
Peoria Recycl. & Trans. Facility <sup>g</sup>	Peoria	Peoria Disposal Co.	Peoria Disposal Co.	UD	R3.17
Planet Recovery Transfer Station	Chicago	Allied Waste North America Inc. 1	Allied Waste Transportation Inc. 1	Α	R2.66
Princeton Solid Waste Trans. Stn.	Princeton	City of Princeton	City of Princeton	Α	R1.17
Randolph County Trans. Stn.	Sparta	Larry Henderson	Continental Waste Industries of Illinois <sup>2</sup>	Α	R6.17
Ravenswood Disposal Service TS	Chicago	Ravenswood Disposal Service Inc.	Ravenswood Disposal Service Inc.	Α	R2.67
River Bend Prairie Recyc. & Trans.	Chicago	Marina Developments Inc. <sup>7</sup>	Land & Lakes Co.	Α	R2.68
Riverdale Recycling	Riverdale	Riverdale Recycling Inc.	Tri-State Disposal Inc.	Α	R2.69
Rocks-Ann Trucking Inc.	Waukegan	State Bank of the Lakes	Rocks-Ann Trucking Inc.	Α	R2.70
Rolling Meadows Trans. Stn.	Rolling Meadows	City of Rolling Meadows	Onyx Waste Services Inc. <sup>6</sup>	Α	R2.71
Savanna Solid Waste Trans. Stn.	Savanna	City of Savanna	City of Savanna	Α	R1.18
Shelbyville Disposal Service TS	Shelbyville	Shelbyville Disposal Service Inc.	Shelbyville Disposal Service Inc.	Α	R4.20
Shred-All Recycling Systems TS	Chicago	Allied Waste North America Inc. 1	Shred-All Recycling Systems Inc. <sup>1</sup>	Α	R2.72
Skyline Disposal Co. Inc.	Chicago Heights	Skyline Disposal Co. Inc.	Skyline Disposal Co. Inc.	IA	R2.73
SRS North Lot	Chicago	E.L.K. Corporation	Shred-All Recycling Systems Inc. <sup>1</sup>	Α	R2.74
Star Disposal Service TS	Park Forest	Homewood Scavenger Service Inc.	Homewood Scavenger Service Inc.	Α	R2.75
Sullivan Transfer Station	Sullivan	Allied Waste Transportation Inc. 1	Allied Waste Transportation Inc.	UD	R4.21

Transfer Station Name	Municipality	Owner	Operator	Status	Page
United Disposal of Bradley TS	Bradley	United Disposal of Bradley Inc.	United Disposal of Bradley Inc.	Α	R2.76
Waste Management/Pana TS h	Pana	Waste Management of Illinois Inc. 4	Waste Management of Illinois Inc. 4	IA	R5.12
Waste Management/Rockford TS	Roscoe	Waste Management of Wisconsin Inc. 4	Waste Management of Wisconsin Inc.	<sup>4</sup> A	R1.19
Waste Management/Springfield TS	Springfield	Waste Management of Illinois Inc. 4	Waste Management of Illinois Inc. 4	Α	R5.13
Waste Management-Elburn i	Elburn	Waste Management of Illinois Inc. 4	Waste Management of Illinois Inc. 4	Α	R2.77
Waste Management-Joliet TS j	Joliet	Waste Management of Illinois Inc. 4	Waste Management of Illinois Inc. 4	Α	R2.78
Waste MgtMetro/Stickney TS	Stickney	Waste Management of Illinois Inc. 4	Waste Management of Illinois Inc. 4	Α	R2.79
Waste MgtNorth/McHenry TS	McHenry	Waste Management of Illinois Inc. 4	Waste Management - North/McHenry	<sup>4</sup> A	R2.80
Waste MgtNorthwest/Wheeling TS	Wheeling	Waste Management of Illinois Inc. 4	Waste Management of Illinois Inc. 4	Α	R2.81
Waste MgtSo. Suburbs/Rec. Am.	Alsip	Waste Management of Illinois Inc. 4	Waste Management - Alsip Transfer 4	Α	R2.82
Waste Transfer & Mat'l. Recovery	Champaign	U of I; Physical Plant Services Bldg.	U of I; Waste Transfer & MRF	Α	R4.22
West Cook Transfer Station	Forest View	Town and Country Transfer LLC	Heartland Recycling LLC	Α	R2.83
Wheeling Township Transfer Stn.	Glenview	Solid Wst. Agency of No. Cook Co.	Groot Industries Inc.	Α	R2.84
Wigand Recycl. & Trans. Facility	Chillicothe	Wigand Disposal Co. 3	Wigand Disposal Co. <sup>3</sup>	Α	R3.18
Willow Ranch Composting Inc.	Romeoville	LaSalle Bank National Association	Land and Lakes Yard Waste Reclamate	tion A	R2.85
Wilmette Village Yard	Wilmette	Village of Wilmette	Village of Wilmette	Α	R2.86
Winnetka Municipal LSW Trans.	Winnetka	Village of Winnetka, Public Works	Village of Winnetka, Public Works	Α	R2.87
Woodland LSW Trans. Stn.	South Elgin	Oak Brook Bank, Trust #8-1735	Waste Management of Illinois Inc. 4	Α	R2.88
Zion Municipal Trans. Stn.	Zion	City of Zion, Public Works Dept.	City of Zion, Public Works Dept.	Α	R2.89
Owner/Operator Footnotes:					

#### Site Information Footnotes:

- a. 34th Street Mat'l. Recov. & Recyc./Medill Mat'l Recov. & Recyc./Northwest Mat'l. Recov. & Recyc. new operator as of 2-15-03
- b. Ashalex Recycling C & D TS permit to develop issued 2-19-02; operating permit granted 6-8-04
- c. AKA United Transfer
- d. AKA Loop Transfer-Laflin
- e. Keller Excavating TS opened 4-2-03
- f. Peoria City/County Compost LSW TS open 12-2-02
- g. Peoria Recycling & Transfer expected to operate late 2004
- h. Waste Mgt/Pana TS inactive as of April 2002
- Waste Mgt.-Elburn formerly Speedway Disposal and Recycling
- Waste Mgt.-Joliet formerly CDT Transfer Material Recovery Facility

A = ActiveC = Closed IA = Inactive N = New UD = Under Development Status:

<sup>&</sup>lt;sup>1</sup> A subsidiary of Allied Waste Industries Inc.

<sup>&</sup>lt;sup>3</sup> A subsidiary of Coulter Companies

<sup>&</sup>lt;sup>5</sup> A subsidiary of Midwest Waste

<sup>&</sup>lt;sup>2</sup> A subsidiary of Republic Services Inc.

<sup>&</sup>lt;sup>4</sup> A subsidiary of Waste Management Inc. Midwest

 $<sup>^{6}</sup>$  An affiliate of Onyx/North America Inc. and a subsidiary of Veolia Environnement, France

<sup>&</sup>lt;sup>7</sup> An affiliate of Land & Lakes Co.

### **Appendix F**

# Solid Waste Transfer Station Owners and Operators

**Alphabetic by County** 

County	Eacility		
County Municipality	Facility Identification No.	Owner	Operator
Adams	Evans Recycling Inc.	Evans Recycling Inc.	Evans Recycling Inc.
Quincy	(New)	Rex D. Evans	Rex D. Evans
,	0010655258	1868 Midway Road	1868 Midway Road
	(Open, 3-21-03)	Murrayville, ÍL 62688	Murrayville, ÍL 62668
	,	217-882-2081	217-882-2081
Bond	D & L Disposal Transfer	D & L Disposal LLC	D & L Disposal LLC
Greenville	Station (Active)	Scott Fennewald	Scott Fennewald
	0050055049	900 Willard St.; P.O. Box 405	900 Willard St.; P.O. Box 405
		Greenville, IL 62231	Greenville, IL 62231
		618-664-3185 Ext. 106	618-664-3185 Ext. 106
Bureau	Princeton Solid Waste	City of Princeton	City of Princeton
Princeton	Transfer Station (Active)	Steve Wright	Steve Wright
	0110850012	2 S. Main St.	2 S. Main St.
	(New operator for 2004)	Princeton, IL 61356	Princeton, IL 61356
		815-875-2631	815-875-2631
Carroll	MDI Environmental	Moring Disposal Inc.	MDI Environmental Systems
Lanark	Systems Transfer Station	Dennis R. Pate	Dennis R. Pate
	(Active)	306 E. Main	P.O. Box 158
	0150100001	Forreston, IL 61030	Forreston, IL 61030
		815-938-3602	815-493-6331
0	0	011	0.4
Carroll	Savanna Solid Waste	City of Savanna	City of Savanna
Savanna	Transfer Station (Active)	101 Main St.	101 Main St.
	0150250005	Savanna, IL 61074	Savanna, IL 61074
		815-273-2251	815-273-2251
01	Wests Transfer 0	Habitanita of Illinois Bhooled Blood	Heliconstruction of Illinois - Monte Tonochen O
Champaign	Waste Transfer &	University of Illinois; Physical Plant	University of Illinois; Waste Transfer &
Champaign	Material Recovery	Services Bldg.	MRF
	Facility (Active)	Tim Hoss	Tim Hoss
	0190105219	1501 S. Oak St.	1501 S. Oak St.
		Champaign, IL 61820 217-244-7283	Champaign, IL 61820 217-244-7283
		217-244-7203	217-244-7203
Christian	Waste Management/Pana	Waste Management of Illinois Inc.	Waste Management of Illinois Inc.
Pana	Transfer Station	Mark Baccadutre	Mark Baccadutre
	(Inactive)	890 E. 1500 N. Road	890 E. 1500 N. Road
	0218100002	Taylorville, IL 62568	Taylorville, IL 62658
	(Inactive, 4-02 and in	217-824-3942 Ext. 115	217-824-3942 Ext. 115
	2003)	217 021 00 12 2xt. 110	211 621 66 12 2xt. 116
Cook	34th Street Material	Chicago Department of Streets &	Allied Waste Transportation Inc.
Chicago	Recovery & Recycling	Sanitation	James Lanenga
•	Facility (Active)	Al Sanchez	2400 S. Loomis St.
	0316300004	121 N. LaSalle St., Room 704	Chicago, IL 60608
	(New operator, 2-15-03)	Chicago, IL 60602	312-492-0014
		312-744-4611	
Cook	American Wood	American Wood Recycling Inc.	American Wood Recycling Inc.
Hoffman	Recycling Transfer	2560 Beverly Rd.	16077 Depot Place
Estates	Station (Active)	Hoffman Estates, IL 60192	Prairie View, IL 60069
	0314490002	847-426-6354	847-426-6354
Cook	ARC Disposal &	ARC Disposal & Recycling	ARC Disposal & Recycling
Mt. Prospect	Recycling (Active)	Dan Bulthuis, Operations Manager	Dan Bulthuis, Operations Manager
	0318040001	2101 S. Busse Road	2101 S. Busse Road
		Mt. Prospect, IL 60056	Mt. Prospect, IL 60056
		847-981-0091	847-981-0091
	Deat Lawre Teer (	Deat Laure Inc	Post Levine In -
Cook	Best Lawns Transfer	Best Lawns Inc.	Best Lawns Inc.
Streamwood	Station (Active)	1435 Yorkshire Drive	1435 Yorkshire Drive
	0313065042	Streamwood, IL 60137	Streamwood, IL 60107
		630-213-7900	630-213-7900

County	Eggility		
County Municipality	Facility Identification No.	Owner	Operator
Cook	C & L Landscape Waste	C & L LLC	Skyline Disposal Co. Inc.
Chicago	Transfer Station (Active)	Clem DeLuca	Gary Blue
Heights	0310455101	66 E. 24th St.	66 E. 24th St.
		Chicago Heights, IL 60411	Chicago Heights, IL 60411
		630-879-3006	708-754-5460
Cook	Calumet Transfer Station	Liberty Waste Services of Illinois LLC	Liberty Waste Services of Illinois LLC
Chicago	(Active)	James Lanenga	James Lanenga
	0316005603	2400 S. Loomis Street	2400 S. Loomis St.
	(AKA Liberty Waste)	Chicago, IL 60608 312-492-0014	Chicago, IL 60608 312-492-0014
		312-492-0014	312-432-0014
<b>Cook</b> Chicago	CID Transfer Station (Active)	Waste Management of Illinois Inc. Scott Combis	Waste Management of Illinois Inc. Scott Combis
Officago	0310395011	13707 S. Jeffrey	13707 S. Jeffrey
	(New name 5-20-04)	Chicago, IL 60633	Chicago, IL 60633
	(New Hame 5 20 04)	773-646-3099	773-646-3099
Cook	City Waste Transfer	American Disposal Transfer Services	United Transfer Inc.
Chicago	(Active)	James Lanenga	Javier d'Escoto
Criicago	0316310003	2400 S. Loomis Street	2464 S. Laflin
	(AKA United Transfer)	Chicago, IL 60608	Chicago, IL 60608
	(AIVA OTILICA TTATISTICI)	312-492-0014	312-491-1154
Cook	Cloverleaf Farms	Midwest Compost LLC	Midwest Compost LLC
Elgin	Transfer (Active)	Charles J. Murphy	Charles J. Murphy
Ligin	0314385091	1320 Spaulding Road	1320 Spaulding Road
	(Open, 4-24-01)	Elgin, IL 60120	Elgin, IL 60120
	(Opon, 4 24 01)	847-931-2900	847-931-2900
Cook	D & D Loop Transfer-	Allied Waste North America Inc.	Allied Waste Transportation Inc.
Chicago	Laflin (Active)	James Lanenga	James Lanenga
	0316310014	2400 S. Loomis St.	2400 S. Loomis St.
	(AKA Loop Transfer-Laflin)	Chicago, IL 60608	Chicago, IL 60608
		312-492-0014	312-492-0014
Cook	Des Plaines Landscape	City of Des Plaines, City Hall	City of Des Plaines, Public Works
Des Plaines	Waste Trans. Stn.	1420 Miner St.	Christine W. Bajor
	(Active)	Des Plaines, IL 60016	1111 Joseph Schwab Road
	0310630073	847-391-5300	Des Plaines, IL 60016
			847-391-5464
Cook	Glencoe Water Tower	Village of Glencoe, Public Works Dept.	Village of Glencoe, Public Works Dept.
Glencoe	Site & Material Storage	David C. Mau	David C. Mau
	Facility (Active)	675 Village Court	675 Village Court
	0310995024	Glencoe, IL 60022	Glencoe, IL 60022-1369
	(Open, 9-26-02)	847-835-4111	847-835-4111
Cook	Gonzales Transfer	LaSalle National Trust, North America	Gonzales Construction Co.
Chicago	Station (Under	Nancy A. Stack	Alphonse Gonzales
	Development)	135 S. LaSalle St., Suite 1840	3725 S. Maplewood
	0316585166	Chicago, IL 60603	Chicago, IL 60632
		312-904-2000	N/A
Cook	Great Lakes Disposal	Great Lakes Disposal Inc.	Great Lakes Disposal Inc.
Blue Island	Services Transfer Station	Brian Holcomb	Brian Holcomb
	(Inactive)	13832 S. Kostner Ave.	13832 S. Kostner Ave.
	0310240023	Crestwood, IL 60445	Crestwood, IL 60445
	(Temporarily closed indefinitely)	708-824-3060	708-824-3060
	,		
Cook	Groen Waste	Allied Waste Transportation Inc.	Groen Waste Services
Crestwood	Services/Crestwood	Brian Holcomb	Zaied Aballah
	Transfer Station (Active)	13832 S. Kostner Ave.	13701 S. Kostner Ave.
	0310600001	Crestwood, IL 60445 708-824-3060	Crestwood, IL 60445 708-385-8252
		100 024 0000	100 000 0202

County	Facility	Ouman	Omerator
Municipality	Identification No.	Owner	Operator
Cook	Groot Industries/Chicago	Groot Industries Inc.	Groot Industries Inc.
Chicago	Transfer Station (Active)	Bob Cordell	Bob Cordell
	0316760001	2500 Landmeier Road	2500 Landmeier Road
		Elk Grove Village, IL 60007	Elk Grove Village, IL 60007
		847-734-6400	847-734-6400
Cook	Groot Industries/McCook	Groot Industries Inc.	Groot Industries Inc.
McCook	Transfer Station (Active)	Neil Andersen	Neil Andersen
	0311740016	2500 Landmeier Road	2500 Landmeier Road
		Elk Grove Village, IL 60007	Elk Grove Village, IL 60007
		847-734-6400	847-734-6400
Cook	Harvey Transfer Station	J & L Enterprises	Contractors Recycling Service
Harvey	(Active)	Louis Meneghin	Don Stienstra
•	0311110039	298 E. 152nd St.; P. O. Box 2308	P.O. Box 1426
	(New, 3-26-02)	Harvey, IL 60426	South Holland, IL 60473
	,	N/A	708-331-6066
Cook	Homewood Scavenger	Homewood Scavenger Service Inc.	Homewood Scavenger Service Inc.
East Hazel	Service Transfer Station	17415 S. Ashland Ave.	17415 S. Ashland Ave.
Crest	(Active)	East Hazel Crest, IL 60429	East Hazel Crest, IL 60429
0.000	0310750002	708-798-1004	708-798-1004
0	Haalaan Otmast Toomas	Wests Management of Illinois Inc.	Weste Management of Illinois Inc.
Cook	Hooker Street Transfer	Waste Management of Illinois Inc.	Waste Management of Illinois Inc.
Chicago	Station (Active)	Dean Van der Baan	Henry Parker
	0316000052	1411 Opus Place, Suite 400	1500 N. Hooker St.
	(New name 4-13-04)	Downers Grove, IL 60515	Chicago, IL 60622
		630-724-8400	312-915-4780
Cook	JKS Ventures Inc.	LaSalle National Trust, North America	JKS Ventures Inc.
Melrose Park	(Active)	Nancy A. Stack	Josephine DiFronzo
	0311860039	135 Ś. LaSalle St., Suite 1840	8601 W. Bryn Mawr, Suite 116
		Chicago, IL 60603	Chicago, IL 60631
		312-904-2000	773-714-9330
Cook	Kucera Disposal	Frank F. Kucera Co.	Frank F. Kucera Co.
Cicero	Company (Active)	1800 S. Laramie Ave.	1800 S. Laramie Ave.
	0310510004	Cicero, IL 60850	Cicero, IL 60850
		708-652-0025	708-652-0025
Cook	Liberty Waste/McCook	Liberty Waste Services of Illinois LLC	Liberty Waste Services of McCook LLC
McCook	Transfer Station (Active)	James Lanenga	James Lanenga
IVICCOOK	0311745027	2400 S. Loomis Street	2400 S. Loomis St.
	0311743027	Chicago, IL 60608	Chicago, IL 60608
		312-492-0014	312-492-0014
0	Lean Transfer C4th		
Cook	Loop Transfer - 64th	Allied Waste North America Inc.	Loop Transfer Inc.
Chicago	Street (Active)	James Lanenga	James Lanenga
	0316680003	2400 S. Loomis St.	2400 S. Loomis St.
		Chicago, IL 60608	Chicago, IL 60608
		312-492-0014	312-492-0014
Cook	Medill Material Recovery	Chicago Department of Streets &	Allied Waste Transportation Inc.
Chicago	& Recycling Facility	Sanitation	James Lanenga
	(Active)	Al Sanchez	2400 S. Loomis St.
	0316075074	121 N. LaSalle St., Room 704	Chicago, IL 60608
	(Blue Bag program; New operator 5-22-03)	Chicago, IL 60602 312-744-4611	312-492-0014
	5p5.00.0 0 LL 00/	5.2	
Cook	Midtown Transfer	BFI Waste Systems of North America Inc.	BFI Waste Systems of North America Inc.
Chicago	(Active)	James Lanenga	James Lanenga
	0316280008	1220 W. Carroll Ave.	1220 W. Carroll Ave.
	(Formerly BFI -Midtown)	Chicago, IL 60607	Chicago, IL 60607
	ŕ	312-492-0014	312-492-0014
		012 702 0017	012 H02 001H

County Municipality	Facility Identification No.	Owner	Operator
			•
Cook	Mr. K's Garden &	Mr. K's Garden & Material Center	Mr. K's Garden & Material Center
Park Ridge	Material Center Transfer	Mark Kowalski	Mark Kowalski
	Station (Active)	1440 W. Higgins Road	1440 W. Higgins Road
	0312460019	Park Ridge, IL 60068	Park Ridge, IL 60068
		847-692-2118	847-692-2118
Cook	Northwest Material	Chicago Department of Streets &	Allied Waste Transportation Inc.
Chicago	Recovery & Recycling	Sanitation	James Lanenga
	Facility (Active)	Al Sanchez	2400 S. Loomis St.
	0316265018	121 N. LaSalle St., Room 704	Chicago, IL 60608
	(Blue Bag program; New	Chicago, IL 60602	312-492-0014
	operator as of 2-15-03)	312-744-4611	0.2 .02 00
Cook	Onyx Waste	Onyx Waste Services Inc.	Onyx Waste Services Inc.
Evanston	Services/Evanston	Jeff Hayes	Jeff Hayes
Lvanston	Transfer (Active)	2800 Shermer Road	1712 Church St.
	` ,	Northbrook, IL 60062	
	0310810003		Evanston, IL 60201
		847-272-4145	847-328-5100
Cook	Onyx Waste	Onyx Waste Services Inc.	Onyx Waste Services Inc.
Melrose Park	Services/Melrose Park	Mike Fenwick	Mike Fenwick
	Transfer (Active)	4700 W. Lake St.	4700 W. Lake St.
	0311865053	Melrose Park, IL 60160	Melrose Park, IL 60160
		708-345-7735	708-345-7735
Cook	Onyx Waste	Onyx Waste Services Inc.	Onyx Waste Services Inc.
Northbrook	Services/Northbrook	Jeff Hayes	Jeff Hayes
	Transfer (Active)	2800 Shermer Road	2750 Shermer Road
	0312073004	Northbrook, IL 60062	Northbrook, IL 60062
		847-272-4145	847-272-4145
Cook	Planet Recovery Transfer	Allied Waste North America Inc.	Allied Waste Transportation Inc.
Chicago	Station (Active)	James Lanenga	James Lanenga
Officago	0316280012	2400 S. Loomis St.	2400 S. Loomis St.
	(New building, 11-13-02)	Chicago, IL 60608 312-492-0014	Chicago, IL 60608 312-492-0014
Cook	Ravenswood Disposal	Payonewood Dienosal Sorvice Inc	Payanswood Disposal Sarvice Inc
	<u>•</u>	Ravenswood Disposal Service Inc.	Ravenswood Disposal Service Inc.
Chicago	Service Transfer Station	Branko Vardijan	Branko Vardijan
	(Active)	221 N. Washtenaw	200 N. Talman Ave.
	0316270011	Chicago, IL 60612	Chicago, IL 60612
		773-638-7676	773-638-7676
Cook	River Bend Prairie	Marina Developments Inc.	Land & Lakes Co.
Chicago	Recycling & Transfer	James J. Cowhey, Jr.	James J. Cowhey, Jr.
	Facility (Active)	123 N. Northwest Highway; P.O. Box 778	123 N. Northwest Hwy., P.O. Box 778
	0316550016	Park Ridge, IL 60068	Park Ridge, IL 60068
	(AKA Land & Lakes TS)	847-825-5000	847-825-5000
Cook	Riverdale Recycling	Riverdale Recycling Inc.	Tri-State Disposal Inc.
Riverdale	(Active)	Kristi Vorderer	Sheryl Germany
Miverdale	•	13901 S. Ashland Ave.	, ,
	0312580014	Riverdale, IL 60827	13903 S. Ashland Ave.
		708-489-1900	Riverdale, IL 60827 708-388-9910
01-	Delling Mandaus	City of Polling Monday	Once Wests Samisers Inc.
Cook	Rolling Meadows	City of Rolling Meadows	Onyx Waste Services Inc.
Rolling	Transfer Station (Active)	3900 Berdnick St.	Marc Moxon
Meadows	0312730009	Rolling Meadows, IL 60008	3851 Berdnick St.
		847-963-0500	Rolling Meadows, IL 60008 847-776-7529
_			
Cook Chicago	Shred-All Recycling Systems Transfer Station	American Disposal Services of Illinois Inc.	Shred-All Recycling Systems Inc. James Lanenga
Cilicayu			2400 S. Loomis St.
	(Active)	James Lanenga	
	0316610042	2400 S. Loomis St. Chicago, IL 60608, IL 60608	Chicago, IL 60608
		COURTOO II DUDUX II DUDUX	312-492-0014
	(Assoc. with SRS North Lot)	312-492-0014	0.2 .02 00

County	Facility				
Municipality	Identification No.	Owner	Operator		
Cook	Skyline Disposal Co. Inc.	Skyline Disposal Co. Inc.	Skyline Disposal Co. Inc.		
Chicago	(Closed)	Gary Blue	Gary Blue		
Heights	0310453006	66 E. 24th St.	66 E. 24th St.		
	(Certificate of Closure filed 1-11-01)	Chicago Heights, IL 60411 708-754-5460	Chicago Heights, IL 60411 708-754-5460		
	1-11-01)	700-734-3400	700-734-3400		
Cook	SRS North Lot (Active)	E.L.K. Corporation	Shred-All Recycling Systems Inc.		
Chicago	0316595045	Eugene Kohn	James Lanenga		
	(Associated with Shred-All	4230 S. Racine Ave.	2400 S. Loomis St.		
	Rec. Sys.)	Chicago, IL 60609	Chicago, IL 60608		
		773-523-1566	312-492-0014		
Cook	Star Disposal Service	Homewood Scavenger Service Inc.	Homewood Scavenger Service Inc.		
Park Forest	Transfer Station (Active)	17415 S. Ashland Ave.	17415 S. Ashland Ave.		
	0314740001	East Hazel Crest, IL 60429	East Hazel Crest, IL 60429		
		708-798-1004	708-798-1004		
Cook	Wasta Mat	Wasta Managament of Illinois Inc	Wasta Managament of Illinois Inc		
<b>Cook</b> Stickney	Waste Mgt Metro/Stickney Transfer	Waste Management of Illinois Inc. Dean Van der Baan	Waste Management of Illinois Inc. Tim Kuerschner		
Ottoknoy	Station (Active)	1411 Opus Place, Suite 400	3815 S. Laramie Ave.		
	0313000001	Downers Grove, IL 60515	Stickney, IL 60650		
		630-724-8400	708-656-5350 or 217-222-5031		
Caala	Wasta Mat	Wasta Managament of Illinois Inc	Wasta Managament of Illinois Inc		
Cook Wheeling	Waste Mgt Northwest/Wheeling	Waste Management of Illinois Inc.  Dean Van der Baan	Waste Management of Illinois Inc. John Gerger		
vineeling	Transfer Station (Active)	1411 Opus Place, Suite 400	1021 E. Green St., P.O. Box 278		
	0313240004	Downers Grove, IL 60515	Franklin Park, IL 60131		
		630-724-8400	847-520-0059 Ext. 16		
Cook	Waste MgtSouth	Waste Management of Illinois Inc.	Waste Management - Alsip Transfer		
Alsip	Suburbs/Recycle	Dean Van der Baan	Jeff Mack		
,o.p	America (Active, Now	1411 Opus Place, Suite 400	11601 S. Austin Ave.		
	Closed)	Downers Grove, IL 60515	Alsip, IL 60803		
	0310030003	630-724-8400	708-388-8855		
	(Certified closed 7-15-03)				
Cook	West Cook Transfer	Town and Country Transfer LLC	Heartland Recycling LLC		
Forest View	Station (Active)	Loretta F. Volini	Loretta F. Volini		
	0310930005	6201 W. Canal Bank Road	6201 W. Canal Bank Road		
		Forest View, IL 60402	Forest View, IL 60402		
		708-458-9800	708-458-9800		
Cook	Wheeling Township	Solid Waste Agency of Northern Cook Co.	Groot Industries Inc.		
Glenview	Transfer Station (Active)	C. Brooke Beal	Fred Folkerts		
	0310630059	2700 Patriot Blvd., Ste. 110	2500 Landmeier Road		
		Glenview, IL 60026	Elk Grove Village, IL 60007		
		847-724-9205	847-734-6400		
Cook	Wilmette Village Yard	Village of Wilmette	Village of Wilmette		
Wilmette	(Active)	Ken Kennedy	Ken Kennedy		
	0313305030	1200 Wilmette Ave.	1200 Wilmette Ave.		
		Wilmette, IL 60091-0400	Wilmette, IL 60091-0400		
		847-251-2700	847-251-2700		
Cook	Winnetka Municipal	Village of Winnetka, Public Works	Village of Winnetka, Public Works		
Winnetka	Landscape Waste	Steven Saunders	Steven Saunders		
	Transfer Facility (New)	510 Green Bay Road	510 Green Bay Road		
	0313330001	Winnetka, IL 60093	Winnetka, IL 60093		
	(Permitted to operate, 4-30-01)	847-501-6051	847-501-6051		
	,				
	Clinton Transfer Station	Clinton Landfill Inc.	Clinton Landfill Inc.		
DeWitt	/l===4!\				
<b>DeWitt</b> Clinton	(Inactive)	Ron Edwards	Ron Edwards		
	(Inactive) 0398080006 (Inactive in 2001-2003)	P.O. Box 9071 Peoria, IL 61612-9071	Ron Edwards P.O. Box 9071 Peoria, IL 61612-9071		

County Municipality	Facility Identification No.	Owner	Operator
DuPage	DuKane Transfer Facility	Groot Industries Inc.	Crown Recycling & Waste Services Inc.
West Chicago	(Active)	Neil Andersen	Neil Andersen
•	0430905819	2500 Landmeier Road	2500 Landmeier Road
		Elk Grove Village, IL 60007	Elk Grove Village, IL 60007
		847-734-6400	847-734-6400
D. D	Dar Darras Warrel Warre	Midward Commonthia	Michael Comment II C
<b>DuPage</b> West Chicago	DuPage Yard Waste	Midwest Compost LLC	Midwest Compost LLC
west Chicago	Transfer Station (Active)	Charles J. Murphy	Charles Murphy 1195 W. Washington St.
	0430905794 (New owner/operator, 11-	1195 W. Washington St. West Chicago, IL 60185	West Chicago, IL 60185
	(New owner/operator, 11-	630-876-8900	630-876-8900
	,		
Edgar	Paris Transfer Station	City of Paris	Ingrum Waste Disposal
Paris	(Active)	City Building	Scott Ingrum
	0458080003	Paris, IL 61944	501 Grandview Ave., P.O. Box 1088
		217-465-7601	Paris, IL 61944 217-465-3335
			217 400 0000
Henry	Kewanee Solid Waste	City of Kewanee	City of Kewanee
Kewanee	Transfer Station (Active)	Kip Spear	Kip Spear
	0730650023	401 E. Third St.	401 E. Third St.
		Kewanee, IL 61443	Kewanee, IL 61443
		309-852-2611	309-852-2611
Jefferson	Mt. Vernon Transfer	Republic Services Inc.	<b>Continental Waste Industries of Illinois</b>
Mt. Vernon	Station (Active)	Will Flower	Inc.
	0818100011	110 S.E. 6th St., 28th Floor	Gary Pearson
		Ft. Lauderdale, FL 33301	1540 Landfill Road
		954-769-2400	DeSoto, IL 62924
			618-867-2356
JoDaviess	Montgomery Trucking	Montgomery Trucking	Montgomery Trucking
Elizabeth	(Active)	929 Fulton St.	929 Fulton St.
	0850155009	Galena, IL 61036	Galena, IL 61036
	0000100000	815-777-0672	815-777-0672
		No. 1	N''' (12 )
Kane	Montgomery Landscape	Village of Montgomery, Public Works	Village of Montgomery, Public Works
Montgomery	Waste Collection Site	Dept.	Dept.
	(Active)	Mike Pubentz	Mike Pubentz
	0894690004	1300 S. Broadway	1300 S. Broadway
		Montgomery, IL 60538	Montgomery, IL 60538
		630-896-1354	630-896-1354
Kane	Waste Management-	Waste Management of Illinois Inc.	Waste Management of Illinois Inc.
Elburn	Elburn Transfer (Active)	Doug Hopkins	Doug Hopkins
	0898030004	1 N. 138 Linlar Dr.	1 N. 138 Linlar Dr.
	(AKA Speedway Disp. &	Elburn, IL 60119	Elburn, IL 60119
	Recyc.)	630-232-4390	630-232-4390
Kane	Woodland RDF	Oak Brook Bank, Trust #8-1735	Waste Management of Illinois Inc.
South Elgin	Landscape Waste	Kathy Blumenthal or Adriana Rodek	lan Johnson or Michael J. Wiersema
	Transfer Area (Active)	1400 W. 16th St.	7 N. 500 Route 25, P.O. Box 364
	0894830005	Oak Brook, IL 60521	South Elgin, IL 60177
	(New loc. 5-22-02)	630-571-1050	630-232-7664
Kankakee	Apollo Disposal Service	Allied Waste Transportation Inc.	Allied Waste Transportation Inc.
Momence	Transfer Station (Active)	Steven Smith	Scott Evenhouse
MOTHETICE	0910650003	120 E. Industrial Dr.	120 E. Industrial Dr.
	0910000000		Momence, IL 60954
		Momence, IL 60954 815-472-3332	815-472-3332
March 1	Halfa d Blance 1 1		
Kankakee	United Disposal of	United Disposal of Bradley Inc.	United Disposal of Bradley Inc.
Bradley	Bradley Transfer Station	Mike Watson	Mike Watson
	(Active)	1000 E. Liberty, P.O. Box 179	1000 E. Liberty, P.O. Box 179
	0910200013	Bradley, IL 60915	Bradley, IL 60915
		815-933-0081	815-933-0017

County Municipality	Facility Identification No.	Owner	Operator
			•
Lake	DK Transfer Station	Scott Byron & Co.	DK Organics LLC
Lake Bluff	(Active)	Scott Byron	David Gorter
	0970750009	30088 N. Skokie Hwy.	725 N. Skokie Highway, P.O. Box 412
	(Open, 10-1-02; new	Lake Bluff, IL 60044	Lake Bluff, IL 60044
	operator 8-18-03)	847-689-0266	847-234-5499
Lake	EMCO Special Waste	EMCO Chemical Distributors Inc.	EMCO Chemical Distributors Inc.
North Chicago	Transfer Station (Now	Jerry Fabian	Jerry Fabian
	Closed)	9114 58th Place, Ste. 900	9114 58th Place, Ste. 900
	0971255088	Kenosha, WI 53144	Kenosha, WI 53144
	(Certified Closed, 10-1-02)	262-658-4000	262-658-4000
Lake	Highland Park LSW	City of Highland Park, Public Services	City of Highland Park, Public Services
Highland Park	Transfer Station (Active)	Center	Center
-	0970500007	Bob McCraren, Facilities Manager	Bob McCraren
	(Open, 12-13-01; services	1150 Half Day Road	1150 Half Day Road
	only Highland Park)	Highland Park, IL 60035	Highland Park, IL 60035
	, , ,	847-432-0807	847-432-0807
Lake	Lake Forest Transfer	City of Lake Forest	DK Organics LLC
Lake Forest	Facility (Active)	220 E. Deer Path	David Gorter
	0970805082	Lake Forest, IL 60045	725 N. Skokie Highway, P.O. Box 412
	(New operator, 8-18-03;	847-615-4218	Lake Bluff, IL 60044
	services only Lake Forest)		847-234-5499
Lake	Land Restoration	MBL Development	DK Recycling Systems Inc.
Lake Bluff	Products Transfer	Robert Lenzini	Thomas Scheidt
Lake Blan	Station (Active, Now	1950 Beverly	P.O. Box 412
	Closed)	Highland Park, IL 60035	Lake Bluff, IL 60044
	0970750013	847-634-9561	847-234-5499
	(Closed, 1-15-03)	047-034-9301	047-234-3438
Lake	Rocks-Ann Trucking Inc.	State Bank of the Lakes	Rocks-Ann Trucking Inc.
Waukegan	(New)	Carolyn J. Blanchette	Ann Slayton
vvaukeyan	0971900053	400 Lake Street	3030 10th St.
	(Opened 6-30-03)	Antioch, IL 60002-1406	Waukegan, IL 60085
	(Opened 0-30-03)	630-223-0414	847-249-9120
Lake	Zion Municipal Transfer	City of Zion, Public Works Dept.	City of Zion, Public Works Dept.
Zion	Station (Active)	Ron Colangelo or Charlie Fisher	Ron Colangelo or Charlie Fisher
21011		· · · · · · · · · · · · · · · · · · ·	•
	0972005048	2828 Sheridan Road	2828 Sheridan Road
	(Opened, 8-27-01;	Zion, IL 60099	Zion, IL 60099
	services only Zion)	847-746-4054	847-746-4054
LaSalle	Mendota Solid Waste	City of Mendota	Waste Management of Illinois Inc.
Mendota	Transfer Station	607 Eighth Ave.	Dean Van der Baan
	(Inactive)	Mendota, IL 61342	1411 Opus Place, Suite 400
	0990550013	815-539-7459	Downers Grove, IL 60525
	(Planned to close late summer 2004)		630-724-8400
_	,		
Lee	Lee Co. Landfill LSW	Lee County Landfill Inc.	Lee County Landfill Inc.
Dixon	Transfer Facility (Active)	Steve Smith	Dave Geier
	1030205110	13832 S. Kostner	1214 S. Bataan Road
	(Open, 4-26-02)	Crestwood, IL 60445	Dixon, IL 61021
		708-824-3060	815-288-4607
Logan	Area Disposal Transfer	Area Disposal Co.	Area Disposal Co.
Lincoln	Station (Active)	Ron Edwards	Ron Edwards
	1078160001	P.O. Box 9071	P.O. Box 9071
		Peoria, IL 61612-9071	Peoria, IL 61612-9071
		309-676-4893	309-676-4893
Macon	Macon County	Edward Larry Garver, Jr.	Evans Recycling Inc.
Decatur	Composting Facility	3455 N. Bearsdale Road	Rex D. Evans
Docatul	(LSW Transfer Station)	Decatur, IL 62526	1868 Midway Road
	(New)	217-428-1039	Murrayville, IL 62668
		20 1000	
	1150150066		/ 1 / -00/ - / 1/0 1
	1150150066 (Open 12-12-03)		217-882-2081

County Municipality	Facility Identification No.	Owner	Operator
Madison Bethalto	Bethalto Waste Transfer Facility (Active) 1190150006	Village of Bethalto, Public Works 213 N. Prairie Bethalto, IL 62010 618-377-8013	Village of Bethalto, Public Works 213 N. Prairie Bethalto, IL 62010 618-377-8013
<b>Madison</b> Granite City	Granite City Landscape Transfer (Active) 1190405136	City of Granite City, City Hall Rick Fancher 2000 Edison Ave. Granite City, IL 62040 618-452-6214	City of Granite City, Street Department Rick Fancher 2301 Adams St. Granite City, IL 62040 618-452-6222
<b>Madison</b> Edwardsville	Keller Excavating Transfer Station (New) 1190255081 (Open, 4-2-03)	Keller Construction Company Inc. Tom Lavelle/Dale V. Keller 13 Cougar Dr. Glen Carbon, IL 62034 618-656-0033	Keller Construction Company Inc. Tom Lavelle/Dale V. Keller 13 Cougar Dr. Glen Carbon, IL 62034 618-656-0033
<b>Madison</b> Granite City	Nameoki Township Transfer Station (Active) 1198130023	Nameoki Township Highway Department Otis O'Brien 4250 Highway 162 Granite City, IL 62040 618-931-1290	Nameoki Township Highway Department Otis O'Brien 4250 Highway 162 Granite City, IL 62040 618-931-1290
<b>McHenry</b> McHenry	Waste Mgt North/McHenry Transfer Station (Active) 1110605043	Waste Management of Illinois Inc. Norm Lewis 2233 W. Highway 173 Antioch, IL 60002 847-395-2020	Waste Management - North/McHenry Norm Lewis 1713 S. Route 31 McHenry, IL 60050 847-395-2020
<b>McLean</b> Bloomington	American Disposal Services of Bloomington Transfer Stn. (Active) 1138040002	American Disposal Services of Illinois Inc. Randy Salmich 4340 Acer Grove Dr., Suite B Springfield, IL 62707 217-787-6079	American Disposal Services of Illinois Inc. Dan Winters Rural Route #3, Box 145 Bloomington, IL 61704 309-827-8631
<b>McLean</b> Bloomington	Bloomington Bulk Transfer Station (Active) 1130200073	City of Bloomington, Public Service Department 109 E. Olive St., P.O. Box 3157 Bloomington, IL 61701 309-434-2220	City of Bloomington, Public Service Department 109 E. Olive St., P.O. Box 3157 Bloomington, IL 61701 309-434-2220
<b>Moultrie</b> Sullivan	Sullivan Transfer Station (Under Development) 1390300009 (Permit to operate not yet granted)	Allied Waste Transportation Inc. Rich Galloway P.O. Box 137 Charleston, IL 61920 217-345-7404	Allied Waste Transportation Inc. Rich Galloway P.O. Box 137 Charleston, IL 61920 217-345-7404
<b>Peoria</b> Brimfield	Peoria City/County Compost LSW Transfer Station (New) 1438165005 (Open, 12-2-02)	Joint City and County of Peoria Solid Waste Disposal Board Steve Van Winkle 419 Fulton Peoria, IL 61602 309-494-8800	Waste Management of Illinois Inc. Steve Harenberg 11501 W. Cottonwood Brimfield, IL 61517 309-565-4281
<b>Peoria</b> Peoria	Peoria Recycling and Transfer (Under Development) 1438075007 (To open in 2004)	Peoria Disposal Co. Ron Edwards 4700 N. Sterling Ave. Peoria, IL 61615 309-676-4893	Peoria Disposal Co. Ron Edwards 4700 N. Sterling Ave. Peoria, IL 61615 309-676-4893
<b>Peoria</b> Chillicothe	Wigand Recycling & Transfer Facility (Active) 1430205031	Wigand Disposal Co. Ron Edwards P.O. Box 9071 Peoria, IL 61612-9071 309-676-4893	Wigand Disposal Co. Ron Edwards P.O. Box 9071 Peoria, IL 61612-9071 309-676-4893

County	Facility		
Municipality	Identification No.	Owner	Operator
Piatt	Monticello Transfer	City of Monticello	City of Monticello
Monticello	Station (Active)	Floyd L. Allsop	Floyd L. Allsop
	1478040003	210 N. Hamilton, P.O. Box 437 Monticello, IL 61856	210 N. Hamilton, P.O. Box 437 Monticello, IL 61856
		217-762-2583	217-762-2583
Randolph	Randolph County	Larry Henderson	Continental Waste Industries of Illinois
Sparta	Transfer Station (Active) 1570600020	102 Patricia Lane Sparta, IL 62286	<b>Inc.</b> Gary Pearson
	1370600020	N/A	1540 Landfill Road
		,, .	DeSoto, IL 62924
			618-867-2356
Sangamon	Waste	Waste Management of Illinois Inc.	Waste Management of Illinois Inc.
Springfield	Management/Springfield	Roy Whittinghill	Roy Whittinghill
Opinignoid	Transfer Station (Active)	3000 E. Ash St.	3000 E. Ash St.
	1671200127	Springfield, IL 62703	Springfield, IL 62703
		217-523-5498 Ext. 102	217-523-5498 Ext. 102
Shelby	Shelbyville Disposal	Shelbyville Disposal Service Inc.	Shelbyville Disposal Service Inc.
Shelbyville	Service Transfer Station	Marsha L. Grubb	Marsha L. Grubb
	(Active)	West Route 16, P.O. Box 143	West Route 16, P.O. Box 143
	1738170003	Shelbyville, IL 62565	Shelbyville, IL 62565
		217-774-5625	217-774-5625
St. Clair	Midwest Waste Industrial	Midwest Land Development Corp.	Midwest Waste RDF Inc.
Cahokia	Inc. (Under	Patrick Heraty	Patrick Heraty
	Development)	3950 Mississippi Ave.	3950 Mississippi Ave.
	1630200019	Cahokia, IL 62206 618-337-6455	Cahokia, IL 62206 618-337-6455
		010-337-0433	018-337-0433
Warren	Monmouth Municipal	City of Monmouth	City of Monmouth
Monmouth	Transfer Station (Active)	Andrew Jackson	Andrew Jackson
	1878080001	100 E. Broadway Monmouth, IL 61462	100 E. Broadway Monmouth, IL 61462
		309-734-2141	309-734-2141
Will	Banner - Western	Waste Management of Illinois Inc.	Waste Management of Illinois Inc.
Rockdale	Transfer & Recycling Center (Active)	Dean Van der Baan 1411 Opus Place, Suite 400	Pat McDowell 2100 Moen Ave.
	1970850012	Downers Grove, IL 60515	Rockdale, IL 60436
		630-724-8400	815-773-1166
\A/:II	Citivosta Transfer	Citimenta Inc	Citivos eta Ina
<b>Will</b> Joliet	Citiwaste Transfer Station (Active)	Citiwaste Inc. 808 S. Joliet St.	Citiwaste Inc. 808 S. Joliet St.
Jollet	1978093002	Joliet, IL 60436	Joliet, IL 60436
		815-723-3200	815-723-3200
Will	E.C. Rizzi & Assoc.	Joan Tameling	E.C. Rizzi & Assoc. Inc.
Bolingbrook	(Active) 1974155082	7500 S. Madison St. Willowbrook, IL 60521	31 W. 310 Schoger Drive Naperville, IL 60564
	1374133002	630-323-7171	630-898-3333
Will	Land & Lakes/Willow	LaSalle Bank National Association	Land and Lakes Yard Waste Reclamation
Romeoville	Ranch Transfer Station (New)	Dorothy Denning 2355 S. Arlington Heights Road	<b>Inc.</b> James J. Cowhey, Jr.
	1978030003	Arlington Heights, IL 60005	123 N. Northwest Hwy., P.O. Box 778
	(Opened 5-22-03)	N/A	Park Ridge, IL 60068
			847-825-5000
Will	Waste Management-	Waste Management of Illinois Inc.	Waste Management of Illinois Inc.
Joliet	Joliet Transfer Station	Pat McDowell	Pat McDowell
3301	(Active)	2100 Moen Ave.	2100 Moen Ave.
	1970450096	Rockdale, IL 60634	Rockdale, IL 60436
	(AKA CDT Transfer MRF)	815-773-1166	815-773-1166
L			

County Municipality	Facility Identification No.	Owner	Operator
Will Romeoville	Willow Ranch Composting Inc. Landscape Waste Transfer Facility (New) 1970100001 (New, 5-23-03)	LaSalle Bank National Association Dorothy Denning 2355 S. Arlington Heights Road Arlington Heights, IL 60005 N/A	Land and Lakes Yard Waste Reclamation Inc. James J. Cowhey, Jr. 123 N. Northwest Hwy., P.O. Box 778 Park Ridge, IL 60068 847-825-5000
<b>Williamson</b> Marion	Ashalex Recycling C & D Transfer Station (Under Development) 1990555107 (Operating permit, 6-8-04)	McVicker Farms Jim McVicker 111 S. McVicker Dr. Energy, IL 62933 618-942-3880	McVicker Excavating Inc. Jim McVicker 111 S. McVicker Dr. Energy, IL 62933 618-942-3880
<b>Williamson</b> Herrin	Herrin Solid Waste Transfer Station (Active) 1990400014 (New operator 4-22-04)	City of Herrin Victor M. Ritter, Mayor 300 N. Park Ave. Herrin, IL 62948 618-942-6166	Allied Waste Transportation Inc. Ken Miller 716 Skyline Drive Marion, IL 62959 618-997-9561
<b>Williamson</b> Marion	Marion Transfer Station (Active) 1998560011	City of Marion 100 Tower Square Plaza Marion, IL 62959 618-997-2592	Continental Waste Industries of Illinois Inc. Gary Pearson 1540 Landfill Road DeSoto, IL 62924 618-867-2356
Winnebago Roscoe	Waste Management/Rockford Transfer Station (Active) 2010400008	Waste Management of Wisconsin Inc. West 124 North, 8925 Boundary Road Menomonee Falls, WI 53051 262-251-4000	Waste Management of Wisconsin Inc. Carol Casey Kubley 13125 N. 2nd St. Roscoe, IL 61073 815-389-6180

## **Appendix G**

## Solid Waste Transfer Stations Ranked by Waste Received

2003

				_			
Transfer Station Name	Municipality	County	Tons	Tons Per Day <sup>1</sup>	Rank	Remarks	Page
DuKane Transfer Facility	West Chicago	DuPage	518,053	1,733	1		R2.37
Onyx Wst. Svs./Melrose Park Trans.	Melrose Park	Cook	505,000	1,942	2		R2.64
Groot Industries/Chicago TS	Chicago	Cook	502,161	1,931	3		R2.45
Ravenswood Disposal Service TS	Chicago	Cook	355,430	0	4		R2.67
Waste MgtNorthwest/Wheeling TS	Wheeling	Cook	344,813	1,326	5		R2.81
ARC Disposal & Recycling	Mt. Prospect	Cook	331,741	1,084	6		R2.25
Waste MgtMetro/Stickney TS	Stickney	Cook	315,477	1,008	7		R2.79
Wheeling Township Transfer Stn.	Glenview	Cook	302,504	1,164	8		R2.84
West Cook Transfer Station	Forest View	Cook	275,000	1,100	9		R2.83
Rolling Meadows Trans. Stn.	Rolling Meadows	Cook	254,320	850	10		R2.71
Groot Industries/McCook TS	McCook	Cook	195,411	752	11		R2.46
Waste Management-Joliet TS	Joliet	Will	188,748	640	12	AKA CDT Transfer	R2.78
Waste MgtSo. Suburbs/Rec. Am.	Alsip	Cook	169,566	652	13	Certified closed 7-15-03	R2.82
Waste Management/Springfield TS	Springfield	Sangamon	165,000	500	14		R5.13
Banner-Western Trans. & Recyc.	Rockdale	Will	153,238	563	15		R2.26
Onyx Wst. Svs./Northbrook Transfer	Northbrook	Cook	130,000	500	16		R2.65
Waste Management-Elburn	Elburn	Kane	107,572	0	17	AKA Speedway Disp.	R2.77
Waste Management/Rockford TS	Roscoe	Winnebago	76,362	294	18		R1.19
MDI Environmental Systems TS	Lanark	Carroll	49,000	190	19		R1.14
Citiwaste Transfer Station	Joliet	Will	46,244	178	20		R2.31
Marion Transfer Station	Marion	Williamson	32,928	115	21		R7.13
D & L Disposal Trans. Stn.	Greenville	Bond	30,471	117	22		R6.12
Randolph County Trans. Stn.	Sparta	Randolph	29,614	103	23		R6.17
Mt. Vernon Transfer Station	Mt. Vernon	Jefferson	27,328	95	24		R7.14
Apollo Disposal Service TS	Momence	Kankakee	23,220	90	25		R2.24
CID Transfer Station	Chicago	Cook	22,462	46	26	New name 5-20-04	R2.30
Princeton Solid Waste Trans. Stn.	Princeton	Bureau	19,781	72	27	New Op. for 2004	R1.17
American Wood Recycling TS	Hoffman Estates	Cook	18,692	87	28		R2.23
Harvey Transfer Station	Harvey	Cook	12,500	50	29	New, 3-26-02	R2.47
DK Transfer Station	Lake Bluff	Lake	11,189	0	30	New operator 8-18-03	R2.36
Kewanee Solid Waste Trans. Stn.	Kewanee	Henry	10,050	41	31		R3.14
Wilmette Village Yard	Wilmette	Cook	9,800	245	32		R2.86
Waste Transfer & Mat'l. Recovery	Champaign	Champaign	8,000	31	33		R4.22
Onyx Wst. Svs./Evanston Trans.	Evanston	Cook	5,000	750	34		R2.63
Peoria City/Co. Comp. LSW TS	Brimfield	Peoria	3,400	12	35	Open, 12-2-02	R3.16
Monmouth Municipal Trans. Stn.	Monmouth	Warren	2,175	9	36		R3.15
Glencoe Water Tower Site	Glencoe	Cook	1,909	0	37	Open, 9-26-02	R2.41
Monticello Transfer Station	Monticello	Piatt	1,400	0	38		R4.18
Zion Municipal Trans. Stn.	Zion	Lake	1,289	0	39	Opened, 8-27-01	R2.89
Lee Co. LF LSW TF	Dixon	Lee	1,073	4	40	Open, 4-26-02	R1.13
Waste MgtNorth/McHenry TS	McHenry	McHenry	160	0	41		R2.80
Keller Excavating TS	Edwardsville	Madison	104	0	42	Open, 4-2-03	R6.14
Highland Park LSW Trans. Stn.	Highland Park	Lake	50	1	43	Open, 12-13-01	R2.48
Nameoki Township Transfer Station	Granite City	Madison	20	0	44		R6.16
34th Street Mat'l. Recov. & Recyc.	Chicago	Cook	N/A	N/A	N/A	New operator, 2-15-03	R2.22
American Disp. Serv. TS	Bloomington	McLean	N/A	N/A	N/A		R4.14
Area Disposal Transfer Station	Lincoln	Logan	N/A	N/A	N/A		R5.10

	Municipality	County	Tons	Per Day 1	Rank	Remarks	Page
Best Lawns Trans. Stn.	Streamwood	Cook	N/A	N/A	N/A		R2.2
Bethalto Waste Transfer Facility	Bethalto	Madison	N/A	N/A	N/A		R6.1
Bloomington Bulk Transfer Station	Bloomington	McLean	N/A	N/A	N/A		R4.1
C & L LSW Trans. Stn.	Chicago Heights	Cook	N/A	N/A	N/A		R2.2
Calumet Transfer Station	Chicago	Cook	N/A	N/A	N/A	AKA Liberty Waste	R2.2
City Waste Transfer	Chicago	Cook	N/A	N/A	N/A	AKA United Transfer	R2.3
Cloverleaf Farms Transfer	Elgin	Cook	N/A	N/A	N/A	Open, 4-24-01	R2.3
D & D Loop Transfer-Laflin	Chicago	Cook	N/A	N/A	N/A	AKA Loop Transfer-Lafli	nR2.
Des Plaines LSW Trans. Stn.	Des Plaines	Cook	N/A	N/A	N/A		R2.
DuPage Yard Waste Trans. Stn.	West Chicago	DuPage	N/A	N/A	N/A	New O/O, 11-01	R2.
E.C. Rizzi & Assoc.	Bolingbrook	Will	N/A	N/A	N/A		R2.
Evans Recycling Inc.	Quincy	Adams	N/A	N/A	N/A	Open, 3-21-03	R5.
Granite City Landscape Transfer	Granite City	Madison	N/A	N/A	N/A	,	R6.
Groen Waste Services/Crestwood TS	Crestwood	Cook	N/A	N/A	N/A		R2.4
Herrin Solid Waste Trans. Stn.	Herrin	Williamson	N/A	N/A	N/A	New operator 4-22-04	R7.
Homewood Scavenger Service TS	East Hazel Crest	Cook	N/A	N/A	N/A		R2.4
Hooker Street TS	Chicago	Cook	N/A	N/A	N/A	New name 4-13-04	R2.
JKS Ventures Inc.	Melrose Park	Cook	N/A	N/A	N/A		R2.
Kucera Disposal Company	Cicero	Cook	N/A	N/A	N/A		R2.
Lake Forest Transfer Facility	Lake Forest	Lake	N/A	N/A	N/A	New operator, 8-18-03	R2.
Land & Lakes/Willow Ranch TS	Romeoville	Will	N/A	N/A	N/A	Opened 5-22-03	R2.
Liberty Waste/McCook Trans. Stn.	McCook	Cook	N/A	N/A	N/A	.,	R2.
Loop Transfer - 64th Street	Chicago	Cook	N/A	N/A	N/A		R2.
Macon County Composting	Decatur	Macon	N/A	N/A	N/A	Open 12-12-03	R4.
Medill Mat'l. Recov. & Recyc.	Chicago	Cook	N/A	N/A	N/A	New operator 5-22-03	R2.
Midtown Transfer	Chicago	Cook	N/A	N/A	N/A	Formerly BFI -Midtown	R2.
Montgomery Landscape Wst. Coll.	Montgomery	Kane	N/A	N/A	N/A		R2.0
Montgomery Trucking	Elizabeth	JoDaviess	N/A	N/A	N/A		R1.
Mr. K's Garden & Mat'l. Center TS	Park Ridge	Cook	N/A	N/A	N/A		R2.0
Northwest Mat'l. Recov. & Recyc.	Chicago	Cook	N/A	N/A	N/A	New operator, 2-15-03	R2.6
Paris Transfer Station	Paris	Edgar	N/A	N/A	N/A	tion operator, 2 to oc	R4.
Planet Recovery Transfer Station	Chicago	Cook	N/A	N/A	N/A	New building, 11-13-02	
River Bend Prairie Recyc. & Trans.	Chicago	Cook	N/A	N/A	N/A	AKA Land & Lakes TS	R2.6
Riverdale Recycling	Riverdale	Cook	N/A	N/A	N/A		R2.6
Rocks-Ann Trucking Inc.	Waukegan	Lake	N/A	N/A	N/A	Opened 6-30-03	R2.
Savanna Solid Waste Trans. Stn.	Savanna	Carroll	N/A	N/A	N/A		R1.
Shelbyville Disposal Service TS	Shelbyville	Shelby	N/A	N/A	N/A		R4.2
Shred-All Recycling Systems TS	Chicago	Cook	N/A	N/A	N/A	Assoc. with SRS	R2.
SRS North Lot	Chicago	Cook	N/A	N/A	N/A	Assoc. with Shred-All	R2.
Star Disposal Service TS	Park Forest	Cook	N/A	N/A	N/A		R2.7
United Disposal of Bradley TS	Bradley	Kankakee	N/A	N/A	N/A		R2.
Wigand Recycl. & Trans. Facility	Chillicothe	Peoria	N/A	N/A	N/A		R3.
Willow Ranch Composting Inc.	Romeoville	Will	N/A	N/A	N/A	New, 5-23-03	R2.8
Winnetka Municipal LSW Trans.	Winnetka	Cook	N/A	N/A	N/A	Permitted to op., 4-30-0	
Woodland RDF LSW Trans.	South Elgin	Kane	N/A	N/A	N/A	New loc. 5-22-02	R2.
Totals	··· — · <del>y</del> ···		5,258,255	18,275			
sed upon 261 operating days per year							

## Landscape Waste Compost Facilities

## Appendices H, I & J



Grass clippings and leaves generated at the State Capitol complex are hauled to a property on Dirksen Parkway in Springfield near to the Secretary of State's Headquarters, to be processed into compost.

# Landscape Waste Compost Facility Owners and Operators Alphabetic by Facility

Compost Facility Name	Municipality	Owner	Operator	Status	Page
Ashalex Recycling Compost Site	Marion	McVicker Farms	McVicker Excavating Inc.	UD	R7.15
BFI Modern Landfill	Belleville	BFI Wst. Stms. of N. America Inc. <sup>1</sup>	St. Louis Composting Inc.	Α	R6.18
Brickyard Disp. & Recy. Compost	Danville	Brickyard Disposal & Recycling Inc. 1	City of Danville	Α	R4.23
CDT Landfill Corp.	Joliet	CDT Landfill Corp.	CDT Landfill Corp.	Α	R2.90
Centralia Landscape & Waste Recyc.	Centralia	City of Centralia, Public Works	City of Centralia, Public Works	Α	R6.19
Chicago Botanic Garden <sup>a</sup>	Glencoe	Cook County Forest Preserve Dist.	Chicago Botanic Garden	IA	R2.91
CID RDF #4 Compost Facility	Chicago	Waste Management of Illinois Inc. 2	Waste Management of Illinois Inc. 2	С	R2.92
Coles County Landfill b	Charleston	Environmental Reclamation Co. 1	Environmental Reclamation Co. 1	С	R4.24
Cottonwood Hills Compost Fac.	Marissa	Waste Management of Illinois Inc. 2	Waste Management of Illinois Inc. 2	UD	R6.20
Crystal Lake Composting	Crystal Lake	City of Crystal Lake, Engineering Dept.	City of Crystal Lake, Engineering Dep	t. A	R2.93
D & L Landfill <sup>c</sup>	Greenville	D & L Landfill Inc.	D & L Landfill Inc.	IA	R6.21
DeKalb County Landfill	DeKalb	Waste Management of Illinois Inc. 2	Waste Management of Illinois Inc. <sup>2</sup>	Α	R1.20
Des Plaines Compost Fac. d	Des Plaines	City of Des Plaines	City of DesPlaines, Public Works	IA	R2.94
Dirksen Parkway Compost Facility	Springfield	Secretary of State, Physical Services	Secretary of State, Physical Services	Α	R5.14
Dixon/GROP Landfill #2 <sup>e</sup>	Dixon	City of Dixon	Allied Waste Industries of Illinois <sup>1</sup>	IA	R1.21
DK-Lake Bluff	Lake Bluff	Village of Lake Bluff	DK Organics LLC	Α	R2.95
Elgin Compost Facility	Elgin	City of Elgin	City of Elgin	С	R2.96
Envirofil Compost Facility	Macomb	Environfil Inc.	Environfil Inc.	IA	R3.19
Freeport Municipal Landfill #4 T	Freeport	City of Freeport	City of Freeport	IA	R1.22
Fulton County Landfill #2 Composting <sup>g</sup>	Cuba	Fulton County	Fulton County, Public Works Dept.	IA	R3.20
Green Organics Inc.	Bristol	Aurora Blacktop Inc.	Green Organics Inc.	Α	R2.97
Harbor View Compost Facility #1 & #2	Chicago	Stony Island Reclamation Company	Land and Lakes Yd. Wst. Reclamation	n³ IA	R2.98
Hazel Crest Composting	Hazel Crest	Village of Hazel Crest	Village of Hazel Crest	A	R2.99
James Park Leaf Compost	Evanston	City of Evanston	City of Evanston	Α	R2.100
Joyce Farms Recycling Inc.  Knox County Landfill Compost Site	Essex	Home Star Bank, Land Trust #883 Knox County Landfill Committee Dept.	Joyce Farms Recycling Inc.  Knox County Landfill Committee Dept	. A	R2.101 R3.21
Lake Bluff Municipal #2 Compost Fac.	Wataga Lake Bluff	Village of Lake Bluff	DK Organics LLC	. А	R2.102
Lake Forest Recycling Center	Lake Forest	City of Lake Forest	DK Organics LLC	Α	R2.103
Land & Lakes #1 & #2		MCM Land Co.	Land and Lakes Yd. Wst. Reclamation	n <sup>3</sup> IA	R2.104
Land & Lakes Wheeling	Deerfield	Prairie Recreational Development Inc.	Land and Lakes Yd. Wst. Reclamation	2	R2.105
Land & Lakes/Willow Ranch	Romeoville	LaSalle Bank National Association	Land and Lakes Yd. Wst. Reclamation		R2.106
LDK Compost h	Lake Bluff	MBL Development	DK Recycling Systems Inc.	С	R2.107
LHF Compost Inc.	Peoria	Anna L. Pille	LHF Compost Inc.	N/A	R3.22
Macon County Composting Facility	Decatur	Edward Larry Garver, Jr.	Evans Recycling Inc.	Α	R4.25
Milam RDF	East St. Louis	Waste Management of Illinois Inc. <sup>2</sup>	Waste Management of Illinois Inc. <sup>2</sup>	Α	R6.22
Monmouth Municipal	Monmouth	City of Monmouth, Public Works	City of Monmouth, Public Works	Α	R3.23
Nashville Municipal	Nashville	City of Nashville	City of Nashville	Α	R6.23
New Earth	Carterville	Joseph Groskind	Joseph Groskind	Α	R7.16
Onyx Valley View Landfill	Decatur	Onyx Valley View Landfill Inc. 4	Onyx Valley View Landfill Inc. 4	IA	R4.26
Pekin Composting Facility	Pekin	D. J. Mahoney Inc.	City of Pekin	Α	R3.24
Peoria City/Co. LF #1 Compost Site	Brimfield	City of Peoria/County of Peoria	Waste Management of Illinois Inc. 2	Α	R3.25
Peru Municipal Landfill #2	Peru	City of Peru	City of Peru	Α	R1.23
Quincy Compost Facility i	Quincy	City of Quincy	City of Quincy	IA	R5.15
River Bend Prairie <sup>j</sup>	Dolton	Land & Lakes Yd. Wst. Reclamation <sup>3</sup>	Land & Lakes Co.	IA	R2.108
Rockford Composting/Cherry Valley	Cherry Valley	City of Rockford, Public Works Dept.	Rock River Disposal Services Inc.	Α	R1.24

Compost Facility Name	Municipality	Owner	Operator	Status	Page
Rockford Composting/Rockford	Rockford	Woodcycle Inc.	Woodcycle Inc.	Α	R1.25
Roxana Landfill Compost Site	Roxana	Laidlaw Waste Systems Inc. 1	Laidlaw Waste Systems Inc. 1	Α	R6.24
Salem Municipal Landfill #2	Salem	City of Salem, Public Works	City of Salem, Public Works	Α	R6.25
Sangamon One	Springfield	City of Springfield	City of Springfield	С	R5.16
South Chain of Rocks RDF-Phase 2 k	Granite City	Waste Management of Illinois Inc. 2	Waste Management of Illinois Inc. 2	С	R6.26
Starlight Drive-in Compost Facility	Kankakee	City of Kankakee, Public Works	City of Kankakee, Public Works	Α	R2.109
States Land Improve. LSW Proc.	Ottawa	States Land Improvement Corp. 1	States Land Improvement Corp. 1	Α	R1.26
Thelen Sand & Gravel #1	Antioch	Thelen Sand & Gravel	Thelen Sand & Gravel	Α	R2.110
Upper Rock Island County Landfill	East Moline	Upper Rock Island County Landfill <sup>1</sup>	Upper Rock Island County Landfill <sup>1</sup>	Α	R3.26
Urbana Municipal Landscape Recyc.	Urbana	City of Urbana, Public Works Dept.	City of Urbana, Public Works Dept.	Α	R4.27
Van Drunen Farms	Momence	Edward Van Drunen	Edward Van Drunen	Α	R2.111
Waukegan LSW Compost Facility I	Waukegan	City of Waukegan, Public Works	City of Waukegan, Public Works	Ν	R2.112
Willow Ranch Composting Facility	Romeoville	LaSalle Bank National Association	Land and Lakes Yd. Wst. Reclamation	1 A	R2.113
Winnetka Municipal	Winnetka	Village of Winnetka Public Works	Village of Winnetka Public Works	IA	R2.114

<sup>&</sup>lt;sup>1</sup> A subsidiary of Allied Waste Industries Inc.

## Footnotes

- a. Site closed in 2003, Certificate of Closure approved 7-7-03.
- b. Now closed in 2003.
- c. Letter of closure submitted 4-27-04
- d. Certified closed as of 4-9-03
- e. Certificate of closure approved 4-22-03
- f. Certified closed as of 1-04
- g. Certified closed 8-4-03
- h. Site closed in Oct. 2002; Certificate of Closure issued 1-31-03.
- i. Certificate of Closure issued 7-30-03.
- j. Certified closed 3-10-03
- k. Certificate of Closure issued 3-6-02 & 4-17-02.
- I. Open, 4-28-03

Status: A = Active C = Closed EP = Expired Permit IA = Inactive UD = Site has permit but has not been developed

<sup>&</sup>lt;sup>2</sup> A subsidiary of Waste Management Inc. Midwest

<sup>&</sup>lt;sup>3</sup> An affiliate of Land and Lakes Co.

<sup>&</sup>lt;sup>4</sup> An affiliate of Onyx Waste Services Inc., which is a subsidiary of Veolia Environnement, France

# Landscape Waste Compost Facility Owners and Operators Alphabetic by County

Facility Identification No.	Owner	Operator
Quincy Compost Facility (Inactive, Now Closed) 0010650038 (Cert. of Closure issued 7-30-03)	City of Quincy Rod Davis 730 Maine St., Suite 215 Quincy, IL 62301 217-430-9535	City of Quincy Rod Davis 730 Maine St., Suite 215 Quincy, IL 62301 217-430-9535
D & L Landfill Compost Facility (Inactive, Now Closed) 0050050007 (Letter of closure 4-27- 04)	D & L Landfill Inc. Lee Roy McCray 825 Willard St., Rural Route 3 Greenville, IL 62246 618-664-2587	D & L Landfill Inc. Lee Roy McCray 825 Willard St., Rural Route 3 Greenville, IL 62246 618-664-2587
Urbana Municipal Landscape Recycling Center 0198270001	City of Urbana, Public Works Dept. Michael J. Brunk 706 S. Glover Ave. Urbana, IL 61802-4427 217-384-2393	City of Urbana, Public Works Dept. Michael J. Brunk 706 S. Glover Ave. Urbana, IL 61802-4427 217-384-2393
Coles County Landfill Compost Facility (Closed) 0298050007 (Discontinued accepting waste in 2002)	Environmental Reclamation Co. Randy Salmich P.O. Box 137 Charleston, IL 61920 217-345-7404	Environmental Reclamation Co. Rich Galloway P.O. Box 137 Charleston, IL 61920 217-345-7404
Chicago Botanic Garden (Inactive, Now Closed) 0310990003 (Certified closed, 7-7-03)	Cook County Forest Preserve Dist. 536 N. Harlem Ave. River Forest, IL 60305 847-835-8300	Chicago Botanic Garden Tom Nissly P.O. Box 400 Glencoe, IL 60022 847-835-8300
CID RDF #4 Compost Facility (Closed) 0310390001 (Certified closed 5-11- 01)	Waste Management of Illinois Inc. Scott Combis 138th & Interstate St. Calumet City, IL 60409 773-646-3099	Waste Management of Illinois Inc. Scott Combis P.O. Box 1309 Calumet City, IL 60409 773-646-3099
Des Plaines Compost Facility (Inactive, Now Closed) 0310630003 (Certified closed as of 4- 9-03)	City of Des Plaines Mayor 1420 Miner St. Des Plaines, IL 60016 847-391-5300	City of Des Plaines, Public Works Matt Dusckett 1111 Joseph Schwab Road Des Plaines, IL 60016 847-391-5464
Harbor View Compost Facility #1 & #2 (Inactive) 0316000034 (Inactive in 2003)	Stony Island Reclamation Company James Cowhey Jr. 123 N. Northwest Highway, P.O. Box 778 Park Ridge, IL 60068 847-825-5000	Land and Lakes Yard Waste Reclamation, Inc. James J. Cowhey, Jr. 123 N. Northwest Highway, P.O. Box 778 Park Ridge, IL 60068-0778 847-825-5000
Hazel Crest Composting (Active) 0311170002 (Permit renewed 5-11- 04)	Village of Hazel Crest Robert L. Palmer 3000 W. 170th Place Hazel Crest, IL 60429 708-335-9600	Village of Hazel Crest Timothy G. Fassnacht 3000 W. 170th Place Hazel Crest, IL 60429 708-335-9600

	Facility Identification No.	Owner	Operator
<u> </u>	James Park Leaf		Operator
	Compost (Active)	City of Evanston David Jennings	City of Evanston David Jennings
Evansion	0310810013	2100 Ridge Ave.	2020 Asbury Ave.
	0310010013	Evanston, IL 60201	Evanston, IL 60201
		847-328-2100	847-866-2922
		011 020 2100	011 000 2022
Cook	Land & Lakes #1 & #2	MCM Land Co.	Land and Lakes Yard Waste
Chicago	Compost Facility	James Cowhey, Jr.	Reclamation, Inc.
	(Inactive, Now Active)	123 N. Northwest Highway, P.O. Box 778	James J. Cowhey, Jr.
	0316000005	Park Ridge, IL 60068	123 N. Northwest Highway, P.O. Box 778
	(Inactive in 2001 to first	847-825-5000	Park Ridge, IL 60068-0778
	half of 2003)		847-825-5000
Cook	River Bend Prairie	Land & Lakes Yard Waste Reclamation	Land & Lakes Co.
	Compost Facility	Inc.	James J. Cowhey, Jr.
	(Inactive, Now closed)	James J. Cowhey, Jr.	123 N. Northwest Highway, P.O. Box 778
	0310690003	123 N. Northwest Highway, P.O. Box 778	Park Ridge, IL 60068
	(Certified closed 3-10-	Park Ridge, IL 60068	708-720-7028
	03)	708-720-7028	
Cook	Winnetka Municipal	Village of Winnetka Public Works	Village of Winnetka Public Works
	Landfill Compost	Steven M. Saunders	Steven M. Saunders
· · · · · · · · · · · · · · · · · · ·	Facility (Inactive)	510 Green Bay Road	510 Green Bay Road
	0313330001	Winnetka, IL 60093	Winnetka, IL 60093
		847-501-6000 Ext. 3534	847-501-6000 Ext. 3534
D - K - II-	Dalkalla Oassatus Laurakilla	Marta Managana of Illinois Inc	Marta Managanant of Illinois Inc
	DeKalb County Landfill		Waste Management of Illinois Inc. Dale Hoekstra
Dekaib	Compost Facility (Active)	Dale Hoekstra 18370 Somonauk Road	18370 Somonauk Road
	0378020001	DeKalb, IL 60115-8738	DeKalb, IL 60115-8738
	007 0020001	815-758-6906	815-758-6906
	Fulton County Landfill	Fulton County	Fulton County, Public Works Dept.
Cuba	#2 Composting Facility	100 N. Main St.	Samuel C. Swickard
	(Inactive, Now Closed)	Lewistown, IL 61542	430 E. Oak St.
	0578200003	309-647-0351	Canton, IL 61520-3155
	(Cert. of Closure 8-4-03)		309-785-5123
Kane	Elgin Compost Facility	City of Elgin	City of Elgin
	(Closed)	Tish Powell	Tish Powell
	0894380047	150 Dexter Court	150 Dexter Court
	(Cert. closed 11-7-01)	Elgin, IL 60120	Elgin, IL 60120
		847-931-5980	847-931-5980
Kankakee	Joyce Farms Recycling	Home Star Bank, Land Trust #883	Joyce Farms Recycling Inc.
	Inc. (Active)	Kathryn Fritz	Patrick J. Joyce
	0910355001	308 Section Line Road	P.O. Box 129
		Manteno, IL 60950	Essex, IL 60935
		815-468-2265	815-426-2133
Kankakoo	Starlight Drive-in	City of Kankakee, Public Works	City of Kankakee, Public Works
	Compost Facility	Leroy Smith	Leroy Smith
	0918045001	401 W. Oak St.	401 W. Oak St.
		Kankakee, IL 60901	Kankakee, IL 60901
		815-933-8472	815-933-8472
Kankakaa	Van Drunen Farms	Edward Van Drunen	Edward Van Drunen
Momence		214 Mechanic Street	214 Mechanic Street
Montenice	0910655024	Momence, IL 60954	Momence, IL 60954
	(New, 9-29-03)	815-472-3080	815-472-3080
	•		

Facility Identification No.	Owner	Operator
Green Organics Inc. 0938010005	Aurora Blacktop Inc. David Leifheit 1065 Sand Ave. Montgomery, IL 60538 630-892-9389	Green Organics Inc. Joe Mazza 290 S. Main Place Carol Stream, IL 60188-2476 630-588-0993
Knox County Landfill Compost Site 0950600001 (Permit renewed on 11- 26-03)	Knox County Landfill Committee Dept. Larry Larson 1361 W. Fremont St. Galesburg, IL 61401 309-341-0901	Knox County Landfill Committee Dept. Larry Larson 1361 W. Fremont St. Galesburg, IL 61401 309-341-0901
<b>DK-Lake Bluff (Active)</b> 0970750012 (New operator as of 5-1-03)	Village of Lake Bluff Kent S. Street 40 E. Center Ave. Lake Bluff, IL 60044 847-234-0774	DK Organics LLC Tom Scheidt 725 N. Skokie Highway Lake Bluff, IL 60044 847-234-5499
Lake Bluff Municipal #2 Compost Facility (Active) 0970750002 (New operator as of 5-1- 03)	Kent S. Street 40 E. Center Ave. Lake Bluff, IL 60044	DK Organics LLC Tom Scheidt 725 N. Skokie Highway Lake Bluff, IL 60044 847-234-5499
Lake Forest Recycling & Compost Center (Active) 0970800005 (New operator as of 5-1- 03)	City of Lake Forest Tom Naatz 220 E. Deer Path Lake Forest, IL 60045 847-615-4218	DK Organics LLC Tom Scheidt 725 N. Skokie Highway Lake Bluff, IL 60044 847-234-5499
Land & Lakes/Wheeling 0978120004 (AKA Land & Lakes #5)	Prairie Recreational Development Inc. James J. Cowhey, Jr. 123 N. Northwest Highway, P.O. Box 778 Park Ridge, IL 60068 847-825-5000	Land and Lakes Yard Waste Reclamation, Inc. James J. Cowhey, Jr. 123 N. Northwest Highway, P.O. Box 778 Park Ridge, IL 60068-0778 847-825-5000
LDK Compost (Closed) 0971250014 (Site closed 10-02; Cert. closed 1-31-03)	MBL Development L. Robert Lenzini 200 Industrial Drive Lincolnshire, IL 60069 847-634-9561	DK Recycling Systems Inc. Thomas R. Scheidt 21 N. Skokie Hwy. 105 Lake Bluff, IL 60044 847-234-5499
Waukegan Landscape Waste Compost Facility (New) 0971905407 (New, 4-28-03)	City of Waukegan, Dept. of Public Works Thomas Hagerty 1700 McAree Road Waukegan, IL 60085 847-360-0944	City of Waukegan, Dept. of Public Works Thomas Hagerty 1700 McAree Road Waukegan, IL 60085 847-360-0944
Peru Municipal Landfill #2 Compost Facility (Active) 0990850002	City of Peru Stephen L. Kowalczyk 1727 4th Street Peru, IL 61354 815-223-2962	City of Peru Stephen L. Kowalczyk 1727 4th Street Peru, IL 61354 815-223-2962

Municipality	Facility Identification No.	Owner	Operator
	States Land	States Land Improvement Corp.	States Land Improvement Corp.
	Improvement LSW	Paul DeGroot	Mark Dykema
Ottawa	Processing and	P.O. Box 520	P.O. Box 520
	Composting Facility	Ottawa, IL 61350	Ottawa, IL 61350
	(Active)	815-434-1808	815-434-1808
	0990800040	010 404 1000	010 404 1000
Lee	Dixon/GROP Landfill	City of Dixon	Allied Waste Industries of Illinois
Dixon	#2 Compost Facility	Roy Bridgeman	Steve Smith
	(Inactive, Now Closed)	121 W. Second St.	13832 Kostner Ave.
	1038010002	Dixon, IL 61021	Crestwood, IL 60445
	(Certificate of Closure 4-22-03)	815-288-1485	708-824-3060
	Macon County	Edward Larry Garver, Jr.	Evans Recycling Inc.
Decatur	Composting Facility	3455 N. Bearsdale Rd.	Rex D. Evans
	(Inactive, Now Active)	Decatur, IL 62526	1868 Midway Road
	1150150066	217-428-1039	Murrayville, IL 62668
	(New operator in 12-12-03)		217-882-2081
	Onyx Valley View	Onyx Valley View Landfill Inc.	Onyx Valley View Landfill Inc.
Decatur	Landfill Compost	Chris Peters	Chris Peters
	Facility (Inactive,	1363 Bear Road	1363 Bear Road
	Expired Permit)	Decatur, IL 62522	Decatur, IL 62522
	1158040008 (Permit expired)	217-963-2976	217-963-2976
	Roxana Landfill	Laidlaw Waste Systems Inc.	Laidlaw Waste Systems Inc.
Roxana	Compost Site	Jay Ross	Jay Ross
	1190250011	4600 Cahokia Creek Road, P.O. Box 97	4600 Cahokia Creek Road, P.O. Box
	(Permit renewed 10-2-	Roxana, IL 62084	Roxana, IL 62084
	03. Expansion appr. 3-8-04)	618-656-6912	618-656-6912
	South Chain of Rocks	Waste Management of Illinois Inc.	Waste Management of Illinois Inc.
Granite City	RDF-Phase 2 Compost	Ernest Dennison	Ernest H. Dennison
	Facility (Closed)	601 Madison Road	601 Madison Road
	1198010002	East St. Louis, IL 62201	East St. Louis, IL 62201
	(Cert. closed 3-6-02 & 4- 17-02)	618-271-6788 Ext. 122	618-271-6788 Ext. 122
	Centralia Landscape &	City of Centralia, Public Works	City of Centralia, Public Works
Centralia	Waste Recycling (Active, Now Inactive)	Shirley Jones 222 S. Poplar St.	Shirley Jones 222 S. Poplar St.
	1218020012	Centralia, IL 62801	Centralia, IL 62801
	(Closure pending)	618-533-7640	618-533-7640
	Salem Municipal	City of Salem, Public Works	City of Salem, Public Works John Pruden
Salem	Landfill #2 Compost	John Pruden	
	Facility	101 S. Broadway	101 S. Broadway
	1218130007	Salem, IL 62881	Salem, IL 62881
	(Renewal issued 6-15- 04)	618-548-2222 Ext. 232	618-548-2222 Ext. 232
	Envirofil Compost	Environfil Inc.	Environfil Inc.
	Facility (Inactive)	Steve Harenberg	Steve Harenberg
		Steve Harenberg 13998 E. 1400th StA Macomb, IL 61455	Steve Harenberg 13998 E. 1400th StA Macomb, IL 61455

	Facility		
Municipality	Identification No.	Owner	Operator
	Crystal Lake Composting (Active) 1110150034	City of Crystal Lake, Engineering Dept. Clyde F. Wakefield P.O. Box 597 Crystal Lake, IL 60039-0597 815-459-2020	City of Crystal Lake, Engineering Dept. Clyde F. Wakefield P.O. Box 597 Crystal Lake, IL 60039-0597 815-459-2020
<b>McHenry</b> Antioch	Thelen Sand & Gravel #1 1114200001	Thelen Sand & Gravel Steve Thelen 28955 W. Route 173-B Antioch, IL 60002 847-395-3313	Thelen Sand & Gravel Steve Thelen 28955 W. Route 173-B Antioch, IL 60002 847-395-3313
	LHF Compost Inc. 1430655530 (Open, 6-24-02; mod. permit to an organic compost fac.)	Anna L. Pille 11510 W. Grub Rd. Mapleton, IL 61547 309-565-4826	LHF Compost Inc. Paul Rosenbohm 8412 W. Middle Rd. Peoria, IL 61547 309-697-0963
	Peoria City/County Landfill #1 Compost Site 1438165005 (New operator in 2001)	City of Peoria/County of Peoria Joint Solid Waste Disposal Facility Board Stephen VanWinkle 419 Fulton St., Room 307 Peoria, IL 61602 309-494-8800	Waste Management of Illinois Inc. Steven R. Harenberg 11501 W. Cottonwood Road Brimfield, IL 61517 309-694-8772
	Upper Rock Island County Landfill Compost Site #2 1618100014 (New operating permit issued 11-1-02)	Upper Rock Island County Landfill David Geier 17201 20th Ave., P.O. Box 159 East Moline, IL 61244 309-496-2396	Upper Rock Island County Landfill David Geier 17201 20th Ave., P.O. Box 159 East Moline, IL 61244 309-496-2396
	Dirksen Parkway Compost Facility 1671200110 (Permit renewal pending)	Secretary of State, Physical Services Dave Rusciolelli Room 189, Howlett Building Springfield, IL 62756 217-782-6530	Secretary of State, Physical Services Dave Rusciolelli 107 1/2 E. Monroe Springfield, IL 62756 217-782-6530
Sangamon Springfield	Sangamon One (Closed) 1671200134 (Certificate of Closure 8- 22-01)	City of Springfield Jim Reinhart Rm. 100 Municipal Bldg. Springfield, IL 62701 217-789-2255	City of Springfield Jim Reinhart Rm. 100 Municipal Bldg. Springfield, IL 62701 217-789-2255
	BFI Modern Landfill Compost Facility Site #2 (Inactive, Now Active) 1630100022 (Re-activated, 10-20-03 & new operator)	BFI Waste Systems of N. America Inc. Tim Curry 3521 Centerville Ave. Belleville, IL 62223 618-656-6912	St. Louis Composting Inc. Patrick Geraty, President 39 Old Elam Ave. Valley Park, MO 63088 636-861-3344
	Cottonwood Hills Compost Facility (Under Development) 1630755017 (Expected to open Fall 2004)	Waste Management of Illinois Inc. Ernest Dennison 601 Madison Road East St. Louis, IL 62201 618-271-6788 Ext. 122	Waste Management of Illinois Inc. Ernest H. Dennison 601 Madison Road East St. Louis, IL 62201 618-271-6788 Ext. 122

	Facility Identification No.	Owner	Operator
	Milam RDF Compost Facility Site #3 1630450001	Waste Management of Illinois Inc. Ernest Dennison 601 Madison Road East St. Louis, IL 62201 618-271-6788 Ext. 122	Waste Management of Illinois Inc. Ernest H. Dennison 601 Madison Road East St. Louis, IL 62201 618-271-6788 Ext. 122
	Freeport Municipal Landfill #4 Compost Facility (Inactive, Now Closed) 1770200015 (Certified closed 1-9-04)	City of Freeport Reggie Taylor 230 W. Stephenson St. Freeport, IL 61032 815-235-8221	City of Freeport Reggie Taylor 230 W. Stephenson St. Freeport, IL 61032 815-235-8221
	Pekin Composting Facility 1790600019 (Renewal pending)	D. J. Mahoney Inc. Jerry Mahoney 14379 Illinois Route 29 Pekin, IL 61554 309-347-7166	City of Pekin Lyn Howard 111 S. Capitol St. Pekin, IL 61554 309-477-2300
	Brickyard Disposal & Recycling Compost Facility 1838040029	Brickyard Disposal & Recycling Inc. Larry Shilling P.O. Box 985 Danville, IL 61834-0985 217-442-8139	City of Danville Timothy R. Smiley 17 W. Main St. Danville, IL 61832 217-431-2287
<b>Warren</b> Monmouth	Monmouth Municipal 1878080001 (Permit renewed 1-27- 04)	City of Monmouth, Public Works Andrew Jackson 100 E. Broadway Monmouth, IL 61462 309-734-2141	City of Monmouth, Public Works Andrew Jackson 100 E. Broadway Monmouth, IL 61462 309-734-2141
	Nashville Municipal Compost Facility 1890300009 (Permit renewed on 8-6- 02)	City of Nashville Mayor Raymond Kolweier 190 N. East Court St. Nashville, IL 62263 618-327-5058	City of Nashville Tom McFeron 190 N. East Court St. Nashville, IL 62263 618-327-8918
	CDT Landfill Compost Facility (Active) 1978170005	CDT Landfill Corp. Dan Geiss 2851 Mound Road Joliet, IL 60436 815-741-0736	CDT Landfill Corp. Dan Geiss 2851 Mound Road Joliet, IL 60436 815-741-0736
	Land & Lakes/Willow Ranch Compost Facility 1978030003	LaSalle Bank National Association, Trust #2624-EG Dorothy Denning 2355 S. Arlington Heights Road Arlington Heights, IL 60005 847-545-5480	Land and Lakes Yard Waste Reclamation, Inc. James J. Cowhey, Jr. 123 N. Northwest Highway, P.O. Box 778 Park Ridge, IL 60068-0778 847-825-5000
	Willow Ranch Composting Facility 1970100001	LaSalle Bank National Association, Trust #2624-EG Dorothy Denning 2355 S. Arlington Heights Road Arlington Heights, IL 60005 847-545-5480	Land and Lakes Yard Waste Reclamation, Inc. James J. Cowhey, Jr. 123 N. Northwest Highway, P.O. Box 778 Park Ridge, IL 60068-0778 847-825-5000

	Facility Identification No.	Owner	Operator
	Ashalex Recycling Compost Site (Under Development) 1990555107 (Operating permit application withdrawn 5- 24-04)	McVicker Farms Jim McVicker 111 S. McVicker Dr. Energy, IL 62933 618-942-3880	McVicker Excavating Inc. Jim McVicker 111 S. McVicker Dr. Energy, IL 62933 618-942-3880
Williamson Carterville	New Earth 1998520006 (Permit renewal 7-30-03)	Joseph Groskind 11189 Samuel Road Carterville, IL 62918 618-985-5007	Joseph Groskind 11189 Samuel Road Carterville, IL 62918 618-985-5007
Winnebago Cherry Valley	Rockford Composting Facility/Cherry Valley (Active) 2010301128	City of Rockford Douglas P. Scott 425 E. State St. Rockford, IL 61104 815-967-6737	Rock River Disposal Services Inc. Tom Hilbert 5450 Wansford Way, Ste. 201B Rockford, IL 61109 815-381-5646
<b>Winnebago</b> Rockford		Woodcycle Inc. IL dba Rockford Composting Inc. Robert Markam 111 E. 3rd St., Ste. 515 Davenport, IA 52801 563-322-1783	Woodcycle Inc. IL dba Rockford Composting Inc. Robert Markman 111 E. 3rd St., Ste. 515 Davenport, IA 52801 563-322-1783

## **Appendix J**

## Landscape Waste Compost Facilities Ranked by Waste Received

2003

Compost Facility Name	Municipality	County	Tons/Year	Rank	Remarks	Page
Thelen Sand & Gravel #1	Antioch	McHenry	44,616	1		R2.110
Joyce Farms Recycling Inc.	Essex	Kankakee	43,109	2		R2.101
Green Organics Inc.	Bristol	Kendall	31,533	3		R2.97
CDT Landfill Corp.	Joliet	Will	29,035	4		R2.90
Land & Lakes/Wheeling	Deerfield	Lake	28,562	5	AKA Land & Lakes #5	R2.105
Milam RDF	East St. Louis	St. Clair	26,690	6		R6.22
Rockford Composting/Cherry Valley	Cherry Valley	Winnebago	22,630	7		R1.24
Land & Lakes/Willow Ranch	Romeoville	Will	19,799	8		R2.106
DeKalb County Landfill	DeKalb	DeKalb	18,410	9		R1.20
Peoria City/Co. LF #1 Compost Site	Brimfield	Peoria	12,761	10	New operator in 2001	R3.25
Urbana Municipal Landscape Recycling	Urbana	Champaign	10,985	11		R4.27
Macon County Composting Facility	Decatur	Macon	9,280	12	New operator 12-12-03	R4.25
Roxana Landfill Compost Site	Roxana	Madison	8,368	13	Permit renewed 10-2-03	R6.24
BFI Modern Landfill	Belleville	St. Clair	8,346	14	Re-activated, 10-20-03	R6.18
Willow Ranch Composting Facility	Romeoville	Will	6,600	15		R2.113
Lake Forest Recycling Center	Lake Forest	Lake	4,405	16	New operator as 5-1-03	R2.103
Land & Lakes #1 & #2	Chicago	Cook	4,157	17	Inactive 2001 to 2003	R2.104
Knox County Landfill Compost Site	Wataga	Knox	3,555	18	Permit renewal 11-26-03	R3.21
Rockford Composting/Rockford	Rockford	Winnebago	3,226	19	New O/O & name, 2003	R1.25
Van Drunen Farms	Momence	Kankakee	3,200	20	New, 9-29-03	R2.111
Crystal Lake Composting	Crystal Lake	McHenry	3,122	21		R2.93
Monmouth Municipal	Monmouth	Warren	2,810	22	Permit renewed 1-27-04	R3.23
Waukegan LSW Compost Facility	Waukegan	Lake	2,731	23	New, 4-28-03	R2.112
Upper Rock Island County Landfill	East Moline	Rock Island	2,427	24	New op. permit 11-1-02	R3.26
Starlight Drive-in Compost Facility	Kankakee	Kankakee	2,278	25		R2.109
James Park Leaf Compost	Evanston	Cook	2,211	26		R2.100
Pekin Composting Facility	Pekin	Tazewell	1,854	27	Renewal pending	R3.24
States Land Improve. LSW Processing	Ottawa	LaSalle	1,580	28		R1.26
Brickyard Disp. & Recy. Compost Facility	Danville	Vermilion	1,565	29		R4.23
New Earth	Carterville	Williamson	1,557	30	Permit renewal 7-30-03	R7.16
Peru Municipal Landfill #2	Peru	LaSalle	1,279	31		R1.23
Centralia Landscape & Waste Recycling	Centralia	Marion	1,278	32	Closure pending	R6.19
DK-Lake Bluff	Lake Bluff	Lake	801	33	New operator as 5-1-03	R2.95
Salem Municipal Landfill #2	Salem	Marion	737	34	Renewal issued 6-15-04	R6.25
Lake Bluff Municipal #2 Compost Fac.	Lake Bluff	Lake	701	35	New operator as 5-1-03	R2.102
Nashville Municipal	Nashville	Washington	355	36	Permit renewed 8-6-02	R6.23
Dirksen Parkway Compost Facility	Springfield	Sangamon	15	37	Permit renewal pending	R5.14
Hazel Crest Composting	Hazel Crest	Cook	3	38	Permit renewed 5-11-04	R2.99
Total			366,571			
Average			9,647			

## Solid Waste Planning & Recycling

## Appendices K, L & M



Children and their parents may recycle household paper, cardboard, and plastic at drop-off recycling centers like Springfield's Lake Area Recycling Center on weekdays or weekends.

# Contact List for Solid Waste Planning And Recycling Alphabetic by County

County	Organization	Contact	Phone
Adams	Adams County Health Department	Mr. Leonard Schnellbecker	217-222-8440 Ext. 132
Alexander	Southern Five Regional Planning Commission	Ms. Susan Snow	618-634-2284
Bond	Bond County Health Department	Mr. Tom Melvin	618-664-1442 Ext. 149
Boone	Boone County Government	Mr. Kenneth Terrinoni	815-547-4770
Brown	Two Rivers Regional Council of Public Officials	Vacant	217-224-8171 Ext. 309
Bureau	Bureau County Courthouse	Ms. Kristine Donarski	815-875-2077
Calhoun	Calhoun County	Mr. Vince Tepen	618-576-2666
Carroll	JoDaviess/Carroll County Solid Waste Agency	Mr. Paul Hartman	815-273-2251
Cass	Two Rivers Regional Council of Public Officials	Vacant	217-224-8171 Ext. 309
Champaign	Champaign County Administrator Services	Ms. Debra Busey	217-384-3776
Christian	Christian Co. Solid Waste Management Dept.	Mr. Joe Stepping	217-287-2334
Clark		Ms. Cathy Hayden	217-282-4207
Clay	Clay County Health Department  Clay County Health Department	Mr. Bill Jay Bruce	618-662-4406
Clinton	Clinton County Health Department	Mr. Mike McMillan	618-594-2723
Coles	Coles Co. Reg. Planning and Devel. Commission	Mr. Jeff Lahr	217-348-0521
Cook	•	Mr. Raymond Akers Jr.	312-603-8217
	Chicago Department of Streets and Sanitation	Mr. Christopher Sauve Mr. Marcus Arnold	312-744-4616
	South Suburban Mayors and Managers Assoc.		708-206-1155
	Solid Waste Agency of Northern Cook County	Mr. C. Brooke Beal	847-724-9205
0 ()	West Cook County Solid Waste Agency	Vacant (Pist) Palata	708-450-0100 Ext. 249
Crawford	Ambraw Valley Solid Waste Management Agency	Mr. Richard A. (Dick) Ralston	618-544-7045
Cumberland	Cumberland County Health Department	Ms. Janet Stierwalt	217-849-3211
DeKalb	DeKalb County Health Department	Ms. Patricia Dashney	815-748-2451
DeWitt	DeWitt County Courthouse	Mr. Andrew L. Killam	217-935-8391
Douglas	Douglas County Health Department	Ms. Amanda Minor	217-253-4137
DuPage	DuPage County Dept. of Dvpt. and Envl. Concerns	Ms. Joy Hinz	630-682-6753
Edgar		Ms. Shannon Robison	217-465-2212 Ext. 238
Edwards	Edwards County Solid Waste Mgt.	Ms. Becky Alka	618-445-2818
Effingham	Effingham County Health Department	Ms. Donna Overbeck	217-342-9237
Fayette	Fayette County Health Department	Mr. Rodney Schultz	618-283-1044
Ford	Ford County Board	Mr. Gene May	217-304-1381
Franklin	Franklin County Courthouse	Mr. Keith Ward	618-439-4038
	Fulton County Health Department	Ms. Rita Wilkinson	309-647-1134 Ext. 241
Gallatin	Egyptian Health Department	Mr. Danny January	618-273-3326 Ext. 455
Greene	Greene County Board	Mr. Joseph Nord	217-942-5443
Grundy	Grundy County Office of Solid Waste Mgt.	Mr. Dean Reed	815-941-3214
Hamilton	Hamilton County Courthouse	Ms. Lovella Craddock	618-643-2721
Hancock	Hancock County Courthouse	Mr. Kenneth Nudd	217-453-6502
Hardin	Hardin County Government	Ms. Mary Ellen Denton	618-287-2551
Henderson	Henderson County Courthouse	Mr. John Carrier	309-867-2780
Henry	Henry County Zoning/Building Office	Mr. William J. Philhower	309-937-3419
Iroquois	Iroquois County Administrative Center	Mr. Brian Martell	815-683-2905
Jackson	Jackson County Health Department	Mr. Bart Hagston	618-684-3143 Ext. 136
Jasper	Jasper County Highway Department	Mr. Richard Patterson	618-783-2915
Jefferson	Jefferson County Health Department	Mr. Gary Ashby	618-244-7134
Jersey	Jersey County Administrative Offices	Mr. David Isringhausen	618-498-5571 Ext. 145
JoDaviess	JoDaviess/Carroll County Solid Waste Agency	Mr. Paul Hartman	815-273-2251
Johnson	Southern Five Regional Planning Commission	Ms. Susan Snow	618-634-2284
Kane	Kane County Dept. of Environmental Mgt.	Mr. Gary Mielke	630-208-3841
Kankakee	Kankakee County Planning Dept.	Ms. Donna Shehane	815-937-2940 Ext. 230
Kendall	Kendall County	Mr. Marlin Hartman	815-467-9201
Knox	Knox County Landfill Department	Mr. Larry Larson	309-341-0901
Lake	Solid Waste Agency of Lake County	Mr. Peter Adrian	847-336-9340 Ext. 3
LaSalle	LaSalle County Environmental Services & Development	Mr. Michael E. Harsted	815-434-8666
Lawrence	Ambraw Valley Solid Waste Management Agency	Mr. Richard A. (Dick) Ralston	618-544-7045

County	Organization	Contact	Phone
Lee	Lee County	Mr. David Anderson	815-284-1164
Livingston	Livingston County Zoning Department	Mr. Charles T. (Chuck) Schopp	815-844-7741
Logan	Logan County Joint Solid Waste Agency	Ms. Mitzi Rohlfs	217-732-9636
Macon	Macon County Solid Waste Management Dept.	Mr. Luis Perez, III	217-425-4512
Macoupin	Macoupin County	Mr. Richard Lounsbury	217-854-3717
Madison	Madison County Planning and Development	Ms. Denise McClearey	618-692-6200 Ext. 4666
Marion	Marion County Courthouse	Mr. Steve Bailey	618-548-3400
Marshall	Three County Recycling Program	Ms. Cassie Jeffery	815-875-3396
Mason	Two Rivers Regional Council of Public Officials	Vacant	217-224-8171 Ext. 309
Massac	Southern Five Regional Planning Commission	Ms. Susan Snow	618-634-2284
McDonough	Western Illinois Regional Council	Mr. Chad Braatz	309-837-3941
McHenry	McHenry County Planning & Development	Ms. Jean H. Niemann	815-334-4560
McLean	Ecology Action Center	Ms. Michelle Covi	309-454-3169
Menard	Menard County	Mr. Stephen T. Rozanski	217-632-5123
Mercer	Western Illinois Regional Council	Mr. Chad Braatz	309-837-3941
Monroe	Monroe-Randolph Bi-County Health Department	Mr. John Wagner	618-939-3871 Ext. 13
Montgomery	Montgomery Co. Coordinated Services Office	Ms. Christine Daniels	217-532-9577
Morgan	Morgan County Courthouse	Mr. Virgil Smith	217-243-4711
Moultrie	Moultrie County Health Dept.	Ms. Angie Hogan	217-728-4114
Ogle	Ogle Co. Solid Waste Management Dept.	Mr. Steve Rypkema	815-732-4020
Peoria	Peoria County SW Management	Ms. Karen Raithel	309-672-6932
Perry		Mr. Danny Wildermuth	618-357-5144
Piatt	-	Mr. William John Lyons	217-578-3142
Pike	Pike County Cooperative Extension Service	Ms. Marianne M. Adams	217-285-5543
Pope	Pope County Courthouse	Mr. Larry Richards	618-683-8101
Pulaski		Ms. Susan Snow	618-634-2284
Putnam	Three County Recycling Program	Ms. Cassie Jeffery	815-875-3396
Randolph	Randolph County	Mr. Mike Springston	618-443-4127
Richland	Ambraw Valley Solid Waste Management Agency	Mr. Richard A. (Dick) Ralston	618-544-7045
Rock Island	Rock Island County Solid Waste Mgt. Agency (RICWMA)	Mr. Mike Boesen	309-788-8925
Saline	Egyptian Health Department	Mr. Danny January	618-273-3326 Ext. 455
Sangamon		Ms. Natalie Albers	217-535-3100
Schuyler	Two Rivers Regional Council of Public Officials	Vacant	217-224-8171 Ext. 309
Scott	Two Rivers Regional Council of Public Officials	Vacant	217-224-8171 Ext. 309
Shelby	Shelby County Board	Mr. George Frazier	217-774-4534
St. Clair	St. Clair County Health Department	Mr. Greg James	618-233-7769
Stark	Three County Recycling Program	Ms. Cassie Jeffery	815-875-3396
Stephenson	Stephenson County Solid Waste Dept.	Mr. Chris L. Isbell	815-235-7497
Tazewell	Tazewell County Health Department	Mr. Ray Corey	309-925-5511 Ext. 226
Union	Southern Five Regional Planning Commission	Ms. Susan Snow	618-634-2284
Vermilion	Vermilion County Health Department	Ms. Lynn Wolgamot	217-431-2662 Ext. 249
Wabash	Wabash County Health Department	Ms. Marina Sample	618-263-3873
Warren	Western Illinois Regional Council	Mr. Chad Braatz	309-837-3941
Washington	Washington County Health Department	Ms. Jamie L. Guymon	618-327-3644
Wayne	Wayne County Health Department	Mr. Clark Griffith	618-842-5166
White	Egyptian Health Department	Mr. Danny January	618-273-3326 Ext. 455
Whiteside	Whiteside County Public Works Dept.	Mr. Peter A. Petrowsky	815-772-7651
Will	Will Co. Land Use Dept.	Mr. Dean Olson	815-774-7891
Williamson	Williamson County Courthouse	Ms. Saundra Jent	618-997-1301 Ext. 100
Winnebago	Winnebago County Administration Building	Mr. Steve Chapman	815-987-2590
Woodford	Association for the Developmentally Disabled (ADDWC)	Ms. Lisa Meads	309-467-3015

## Appendix L

Adoption Dates
And Updates for
Solid Waste
Management Plans
Alphabetic by County

		Orig	inal Plan	Five Year Plan Update		
County	Organization	Adopted	Readopted	Due Date	Completed	
Adams	Adams County Health Department	1-13-93	8-10-93	8-10-98	No	
Alexander	Southern Five Regional Planning Commission	4-20-94	9-20-94	9-20-99	No	
Bond	Bond County Health Department	2-7-95	1-2-96	1-2-01	2-7-01	
Boone	Boone County Government	2-23-95		2-23-00	12-10-01	
Brown	Two Rivers Regional Council of Public Officials	2-14-95	9-11-95	9-11-00	9-8-00	
Bureau	Bureau County Courthouse	6-13-95		6-13-00	6-13-00	
Calhoun	Calhoun County	6-6-96		6-6-01	4-5-01	
Carroll	JoDaviess/Carroll County Solid Waste Agency	2-16-95		2-16-00	2-16-00	
Cass	Two Rivers Regional Council of Public Officials	2-27-95	9-11-95	9-11-00	9-8-00	
Champaign	Champaign County Administrator Services	2-19-91		2-19-96	11-19-96	
Christian	Christian Co. Solid Waste Management Dept.	7-12-94	10-11-94	10-11-99	10-12-00	
Clark	Clark County Health Department	7-12-96		7-12-01	1-11-02	
Clay	Clay County Health Department	7-9-96		7-9-01	07-02-03	
Clinton	Clinton County Health Department	3-20-95	1-15-96	1-15-01	8-1-01	
Coles	Coles Co. Reg. Planning and Devel. Commission	7-9-96		7-9-01	No	
Cook	Cook Co. Dept. of Environmental Control	5-7-96		5-7-00	10-6-00	
	Chicago Department of Streets and Sanitation	3-25-92		3-25-97	12-1-97	
	South Suburban Mayors and Managers Assoc.	5-2-91		N/A	N/A	
	Solid Waste Agency of Northern Cook County	4-10-91		N/A	N/A	
	West Cook County Solid Waste Agency	6-18-92	9-17-92	6-18-97	5-3-00	
Crawford	Ambraw Valley Solid Waste Management Agency	1-13-95	10-13-95	10-13-00	10-6-00	
Cumberland	Cumberland County Health Department	7-9-96		7-9-01	No	
DeKalb	DeKalb County Health Department	3-15-95		3-15-00	4-19-00	
DeWitt	DeWitt County Courthouse	1-12-95	9-14-95	9-14-00	5-17-01	
Douglas	Douglas County Health Department	1-17-95	9-20-95	9-20-00	1-17-01	
DuPage	DuPage County Dept. of Dvpt. and Envl. Concerns	2-26-91		2-26-96	11-12-96	
Edgar	Edgar County Health Dept.	7-17-96		7-17-01	No	
Edwards	Edwards County Solid Waste Mgt.	6-3-96		6-3-01	5-29-01	
Effingham	Effingham County Health Department	12-19-94		12-19-99	12-22-99	
Fayette	Fayette County Health Department	12-13-94		12-13-99	12-3-99	
Ford	Ford County Board	1-17-95	9-12-95	9-12-00	No	
Franklin	Franklin County Courthouse	8-20-95		8-20-00	11-20-01	
Fulton	Fulton County Health Department	7-9-96		7-9-01	7-13-01	
Gallatin	Egyptian Health Department	7-13-95		7-13-00	11-9-00	
Greene	Greene County Board	6-12-96		6-12-01	12-6-01	
Grundy	Grundy County Office of Solid Waste Mgt.	11-10-92	6-15-93	6-15-98	6-9-98	
Hamilton	Hamilton County Courthouse	No	No	No	No	
Hancock	Hancock County Courthouse	7-17-91		7-17-96	No	
Hardin	Hardin County Government	4-20-94	9-6-94	9-6-99	3-17-99	
Henderson	Henderson County Courthouse	9-13-94		9-13-99	4-4-00	
Henry	Henry County Zoning/Building Office	10-13-92		10-13-97	5-12-98	
Iroquois	Iroquois County Administrative Center	12-10-91		12-10-96	4-8-97	
Jackson	Jackson County Health Department	8-14-96		8-14-01	8-8-01	
Jasper	Jasper County Highway Department	12-14-94		12-14-99	10-5-99	
Jefferson	Jefferson County Health Department	8-12-96		8-12-01	12-10-01	
Jersey	Jersey County Administrative Offices	6-11-96		6-11-01	No	
JoDaviess	JoDaviess/Carroll County Solid Waste Agency	2-14-95		2-14-00	2-16-00	
Johnson	Southern Five Regional Planning Commission	4-20-94	9-9-94	9-9-99	No	
Kane	Kane County Dept. of Environmental Mgt.	11-10-92	- 3 - 3 - 3	11-10-97	3-10-98	
Kankakee	Kankakee County Planning Dept.	10-12-93	8-8-95	8-8-00	8-1-00	
Kendall	Kendall County	5-16-95	, - 30	5-16-00	7-00	
	Knox County Landfill Department	6-19-96		6-19-01	11-21-01	
Knox						
Knox Lake	Solid Waste Agency of Lake County	9-12-89	9-1-91	9-1-96	9-13-94	

		<u>Orig</u> i	inal Plan	Five Year	Plan Upda
County	Organization	Adopted	Readopted	Due Date	Complete
Lawrence	Ambraw Valley Solid Waste Management Agency	1-11-95	10-11-95	10-11-00	10-6-0
Lee	Lee County	8-18-93	9-18-93	9-18-98	10-20-9
Livingston	Livingston County Zoning Department	11-8-94		11-8-99	10-14-9
Logan	Logan County Joint Solid Waste Agency	1-17-95	9-19-95	9-19-00	9-19-0
Macon	Macon County Solid Waste Management Dept.	2-13-91		2-13-96	4-11-9
Macoupin	Macoupin County	6-10-96		6-10-01	5-14-0
Madison	Madison County Planning and Development	6-20-90	4-29-91	4-29-96	4-29-
Marion	Marion County Courthouse	12-13-94		12-13-99	8-14-0
Marshall	Three County Recycling Program	6-8-95		6-8-00	6-8-
Mason	Two Rivers Regional Council of Public Officials	2-14-95	10-10-95	10-10-00	9-8-
Massac	Southern Five Regional Planning Commission	4-20-94	9-6-94	9-6-99	12-10-
McDonough	Western Illinois Regional Council	2-14-95		2-14-00	4-12-
McHenry	McHenry County Planning & Development	8-20-91		8-20-96	11-18-
McLean	Ecology Action Center	10-15-91	10-20-92	10-20-97	12-16-
Menard	Menard County	2-28-95		2-28-00	3-6-
Mercer	Western Illinois Regional Council	2-15-95		2-15-00	5-9-
Monroe	Monroe-Randolph Bi-County Health Department	6-20-90	4-29-91	4-29-96	7-16-
Montgomery	Montgomery Co. Coordinated Services Office	6-11-96		6-11-01	1-9-
Morgan	Morgan County Courthouse	2-14-95	9-25-95	9-25-00	9-25-
Moultrie	Moultrie County Health Dept.	7-9-96		7-9-01	1
Ogle	Ogle Co. Solid Waste Management Dept.	11-17-92	6-15-93	6-15-98	6-16-
Peoria	Peoria County SW Management	5-13-91	6-11-91	6-11-96	5-3-
Perry	Perry County Government Building	8-27-96		8-27-01	11-27-
Piatt	Piatt County Board	1-17-95	9-19-95	9-19-00	5-5-
Pike	Pike County Cooperative Extension Service	2-17-95	9-26-95	9-26-00	9-8-
Pope	Pope County Courthouse	4-20-94	9-6-94	9-6-99	5-25-
Pulaski	Southern Five Regional Planning Commission	4-20-94	9-6-94	9-6-99	1
Putnam	Three County Recycling Program	6-12-95		6-12-00	6-12-
Randolph	Randolph County	2-27-95	1-16-96	1-16-01	10-25-
Richland	Ambraw Valley Solid Waste Management Agency	1-10-95	10-10-95	10-10-00	10-6-
Rock Island	Rock Island County Solid Waste Mgt. Agency (RICWMA)	2-19-91		2-19-96	1-23-
Saline	Egyptian Health Department	7-20-95		7-20-00	10-19-
Sangamon	Sangamon County Department of Public Health	2-5-91	7-9-91	7-9-96	8-13-
Schuyler	Two Rivers Regional Council of Public Officials	2-13-95	9-11-95	9-11-00	9-8-
Scott	Two Rivers Regional Council of Public Officials	2-6-95	9-18-95	9-18-00	9-8-
Shelby	Shelby County Board	7-10-96		7-10-01	04-19-
St. Clair	St. Clair Co. Health Dept.	6-20-90	4-29-91	4-29-96	4-29-
Stark	Three County Recycling Program	6-13-95		6-13-00	6-13-
Stephenson	Stephenson County Solid Waste Dept.	11-9-94		11-9-99	10-12-
Tazewell	Tazewell County Health Department	3-27-91	8-28-91	8-28-96	8-28-
Union	Southern Five Regional Planning Commission	4-20-94	9-7-94	9-7-99	9-20-
Vermilion	Vermilion County Health Department	11-15-94		11-15-99	10-12-
Wabash	Wabash County Health Department	6-3-96		6-3-01	6-18-
Warren	Western Illinois Regional Council	3-6-95		3-6-00	4-12-
Washington	Washington County Health Department	3-14-95	3-5-96	3-5-01	5-13-
Wayne	Wayne County Health Department	6-13-96		6-13-01	6-12-
White	Egyptian Health Department	7-19-95		7-19-00	11-14-
Whiteside	Whiteside County Public Works Dept.	9-18-91		9-18-96	11-19-
Will	Will Co. Land Use Dept.	1-17-91		1-17-96	11-16-
Williamson	Williamson County Courthouse	8-29-96		8-29-01	
Winnebago	Winnebago County Administration Building	2-28-91		2-28-96	2-22-9
				00	`

		Ten Year P	lan Update	Fifteen Year	Plan Update
County	Organization	Due Date		Due Date	Completed
Adams	Adams County Health Department	8-10-03	•		•
Alexander	Southern Five Regional Planning Commission	9-20-04			
Bond	Bond County Health Department	2-7-06			
Boone	Boone County Government	12-10-06			
Brown	Two Rivers Regional Council of Public Officials	9-8-05			
Bureau	Bureau County Courthouse	6-13-05			
Calhoun	Calhoun County	4-5-06			
Carroll	JoDaviess/Carroll County Solid Waste Agency	2-16-05			
Cass	Two Rivers Regional Council of Public Officials	9-8-05			
Champaign	Champaign County Administrator Services	11-19-01	1-23-02	1-23-07	
Christian	Christian Co. Solid Waste Management Dept.	10-12-05			
Clark		1-11-07	•		
Clay	Clay County Health Department	07-02-08			
Clinton	Clinton County Health Department	8-1-06	;		
Coles		7-9-06	i		
Cook	Cook Co. Dept. of Environmental Control	10-6-05	;		
	Chicago Department of Streets and Sanitation	12-1-02	No		
	South Suburban Mayors and Managers Assoc.	N/A			
	Solid Waste Agency of Northern Cook County	N/A			
	West Cook County Solid Waste Agency	5-3-05			
Crawford	Ambraw Valley Solid Waste Management Agency	10-6-05			
Cumberland	Cumberland County Health Department	7-9-06	•		
DeKalb	DeKalb County Health Department	4-19-05			
DeWitt		5-17-06	1		
Douglas	Douglas County Health Department	1-17-06	•		
DuPage	DuPage County Dept. of Dvpt. and Envl. Concerns	11-12-01	4-23-02	4-23-07	
Edgar	Edgar County Health Dept.	7-17-06	i		
Edwards	Edwards County Solid Waste Mgt.	5-29-06	i		
Effingham	Effingham County Health Department	12-22-04			
Fayette	Fayette County Health Department	12-13-04			
Ford	Ford County Board	9-12-05			
Franklin	Franklin County Courthouse	11-20-06	;		
Fulton	Fulton County Health Department	7-13-06	;		
Gallatin	Egyptian Health Department	11-9-05			
Greene	Greene County Board	12-6-06	;		
Grundy	Grundy County Office of Solid Waste Mgt.	6-9-03	9-9-03	9-9-08	
Hamilton	Hamilton County Courthouse	No	No		
Hancock	Hancock County Courthouse	7-17-01	No		
Hardin	Hardin County Government	3-17-04	No		
Henderson	Henderson County Courthouse	4-4-05	;		
Henry	Henry County Zoning/Building Office	5-12-03	5-13-03	5-12-08	
Iroquois	Iroquois County Administrative Center	4-8-02	09-10-02	9-10-07	
Jackson	Jackson County Health Department	8-8-06	i		
Jasper	Jasper County Highway Department	10-5-04	5-18-04		
Jefferson	Jefferson County Health Department	12-10-06	i		
Jersey	Jersey County Administrative Offices	6-11-06	i		
JoDaviess	JoDaviess/Carroll County Solid Waste Agency	2-16-05	i		
Johnson	Southern Five Regional Planning Commission	9-9-04			
Kane	Kane County Dept. of Environmental Mgt.	3-10-03	05-11-04	05-11-09	
Kankakee	Kankakee County Planning Dept.	8-1-05	i		
Kendall	Kendall County	7-05	i		
Knox	Knox County Landfill Department	11-21-06	i		
Lake	Solid Waste Agency of Lake County	9-13-99	9-14-99	9-14-04	
LaSalle	LaSalle County Environmental Services and Development	11-7-01	10-29-01	10-29-06	
Lawrence	Ambraw Valley Solid Waste Management Agency	10-6-05			

		Ten Year F	<u> Ian Update</u>	Fifteen Year	Plan Updat
County	Organization	<b>Due Date</b>	Completed	<b>Due Date</b>	Completed
Lee	Lee County	10-20-0	3 11-18-03	11-18-08	•
Livingston	Livingston County Zoning Department	10-14-0	4		
Logan	Logan County Joint Solid Waste Agency	9-19-0	5		
Macon	Macon County Solid Waste Management Dept.	4-11-0			
Macoupin	Macoupin County	5-14-0			
Madison	Madison County Planning and Development	4-29-0		5-16-06	
Marion	Marion County Courthouse	8-14-0			
Marshall	Three County Recycling Program	6-8-0			
Mason	Two Rivers Regional Council of Public Officials	9-8-0			
Massac	Southern Five Regional Planning Commission	12-10-0			
McDonough	Western Illinois Regional Council	4-12-0			
McHenry	McHenry County Planning & Development	11-18-0		9-3-07	
McLean	Ecology Action Center	12-16-0		11-19-07	
Menard	Menard County	3-6-0		11-13-07	
Mercer	Western Illinois Regional Council	5-9-0			
Monroe	Monroe-Randolph Bi-County Health Department	7-16-0		5-23-06	
Montgomery	Montgomery Co. Coordinated Services Office	1-9-0		3-23-00	
Morgan	Morgan County Courthouse	9-25-0			
Moultrie	Moultrie County Health Dept.	7-9-0			
Ogle	Ogle Co. Solid Waste Management Dept.	6-16-0		12-08-08	
Peoria		5-3-0		4-12-06	
	, 3	11-27-0		4-12-06	
Perry	Perry County Government Building				
Piatt	Pitat County Board	9-19-0			
Pike	Pike County Cooperative Extension Service	9-8-0			
Pope	Pope County Courthouse	5-25-0			
Pulaski	3	9-6-0-			
Putnam	Three County Recycling Program	6-12-0			
Randolph	Randolph County	10-25-0			
Richland	Ambraw Valley Solid Waste Management Agency	10-6-0		2 20 00	
Rock Island	Rock Island County Solid Waste Mgt. Agency (RICWMA)	1-23-0		3-20-06	
Saline	Egyptian Health Department	10-19-0		44 40 00	
Sangamon	, ,	8-13-0		11-13-06	
Schuyler	Two Rivers Regional Council of Public Officials	9-8-0			
	Two Rivers Regional Council of Public Officials	9-8-0			
Shelby	Shelby County Board	04-14-0			
	St. Clair Co. Health Dept.	4-29-0		1-28-07	
Stark	Three County Recycling Program	6-13-0			
Stephenson	Stephenson County Solid Waste Dept.	10-12-0			
Tazewell	Tazewell County Health Department	8-28-0		6-27-06	
Union	Southern Five Regional Planning Commission	9-20-0			
Vermilion	Vermilion County Health Department	10-12-0			
Wabash	Wabash County Health Department	6-18-0			
Warren	Western Illinois Regional Council	4-12-0			
Washington	Washington County Health Department	5-13-0			
Wayne	Wayne County Health Department	6-12-0			
White	Egyptian Health Department	11-14-0			
Whiteside	Whiteside County Public Works Dept.	11-19-0		11-1-06	
Will	Will Co. Land Use Dept.	11-16-0		11-15-06	
Williamson	Williamson County Courthouse	8-29-0	6		
Winnebago	Winnebago County Administration Building	2-22-0	1 2-22-01	2-22-06	
Woodford	Association for the Developmentally Disabled (ADDWC)	12-12-0			

## Municipal Waste Generation and Recycling Alphabetic by County

		Estimated	Waste	Generated		Wa	ste Recycl	ed
County	County Seat	Population	Latest Data	Tons	PCD	Latest Data	Tons	Percent
Adams	Quincy	68,277	2001	74,763	6.0	2001	19,438	26.0
Alexander	Cairo	9,590	2001	10,151	5.8	2001	463	4.6
Bond	Greenville	17,070	2003	21,807	7.0	2003	1,789	8.2
Boone	Belvidere	41,786	2000	32,029	4.2	2000	8,802	27.5
Brown <sup>1</sup>	Mt. Sterling	6,345	1994	2,965	2.6	1994	90	3.0
Bureau	Princeton	35,503	2002	22,030	3.4	2002	2,678	12.2
Calhoun	Hardin	4,960	1996	2,879	3.2	1996	36	1.3
Carroll <sup>1</sup>	Mount Carroll	16,941	1998	10,231	3.3	1998	2,194	21.4
Cass <sup>1</sup>	Virginia	13,223	1993	7,245	3.0	1993	117	1.6
Champaign	Urbana	168,473	1995	194,569	6.3	1995	43,948	22.6
Christian	Taylorville	35,372	2003	23,994	3.7	2003	10,498	43.8
Clark	Marshall	17,572	2002	19,121	6.0	2002	1,544	8.1
Clay	Louisville	14,450	1994	12,778	4.8	1994	2,989	23.4
Clinton	Carlyle	34,777	1998	17,215	2.7	1998	3,000	17.4
Coles Cook	Charleston Chicago	53,196	2003 1997	70,870	7.3	2003	7,500	10.6 25.8
400		620,000		678,900	6.0	1998	175,400	
Cook (City of Chicago)		2,896,010	2003	5,110,974	9.7	2003	2,950,533	57.7
Cook (SSMMA)		637,628	2003	491,382	4.2	2003	109,564	22.3
Cook (SWANCC)		770,281	2003	1,120,392	8.0	2003	403,341	36.0
Cook (WCCSWA) 1	5.1.	566,948	2003	548,123	5.3	2003	170,193	31.1
Crawford	Robinson	20,251	2003	17,000	4.6	2003	2,700	15.9
Cumberland	Toledo	11,172	1994	12,860	6.3	1992	1,035	8.0
DeKalb DeWitt	Sycamore Clinton	91,561 16,516	2003 2002	92,855 11,303	5.6	2003 2002	45,692 999	49.2 8.8
Douglas	Tuscola	19,922	2002	13,200	3.7 3.6	2002	999	6.9
DuPage	Wheaton	904,161	2003	1,138,564	6.9	2003	115,255	10.1
Edgar	Paris	19,905	1994	22,339	6.1	1992	1,091	4.9
Edwards	Albion	6,950	2002	7,823	6.2	2002	2,735	35.0
Effingham	Effingham	33,700	2002	18,451	3.0	2002	4,925	26.7
Fayette	Vandalia	21,629	2003	19,736	5.0	2003	1,796	9.1
Ford	Paxton	14,049	1997	7,948	3.1	1997	468	5.9
Franklin	Benton	40,679	2003	30,940	4.2	2003	4,700	15.2
Fulton	Lewiston	38,250	2003	29,537	4.2	2003	4,116	13.9
Gallatin	Shawneetown	6,191	2003	6,666	5.9	2003	800	12.0
Greene	Carrollton	14,573	2001	10,904	4.1	2001	146	1.3
Grundy	Morris	38,000	2003	42,124	6.1	2003	10,550	25.0
Hamilton <sup>3</sup>	McLeansboro	8,621	N/A		.0	N/A		.0
Hancock	Carthage	21,146	1988	15,602	4.0	1988	280	1.8
Hardin	Elizabethtown	5,189	1998	5,487	5.8	1994	226	4.1
Henderson 1 & 2	Oquawka	8,213	2002	7,494	5.0	2003	2,101	28.0
Henry <sup>1 &amp; 2</sup>	Cambridge	51,020	2002	32,589	3.5	2003	3,842	11.8
Iroquois	Watseka	30,787	2002	28,093	5.0	2002	3,669	13.1
Jackson 1 & 2	Murphysboro	59,612	2003	62,351	5.7	2003	14,499	23.3
Jasper	Newton	10,117	2002	3,323	1.8	2003	227	6.8
Jefferson	Mt. Vernon	38,966	1999	36,800	5.2	1999	9,680	26.3
Jersey	Jerseyville	23,018	2003	21,003	5.0	2003	1,120	5.3
JoDaviess 1	Galena	21,678	1998	12,697	3.2	1998	1,425	11.2
Johnson	Vienna	12,878	2001	12,926	5.5	2001	484	3.7
Kane 1 & 2	Geneva	450,000	2003	630,193	7.7	2003	268,129	42.5
Kankakee <sup>4</sup>	Kankakee	104,657	2003	170,686	8.9	2003	60,999	35.7
Kendall <sup>1</sup>	Yorkville		2003	61,056				
Kendali Knox <sup>1 &amp; 2</sup>		58,000			5.8	2003	27,395	44.9
Knox	Galesburg	56,100	2003	47,100	4.6	2003	13,400	28.5
Lake <sup>1</sup>	Waukegan	685,019	2003	891,364	7.1	2003	384,793	43.2
LaSalle .	Ottawa	110,000	2003	147,626	7.4	2003	36,446	24.7
Lawrence	Lawrenceville	15,287	2003	12,833	4.6	2003	800	6.2
Lee	Dixon	36,062	2001	32,906	5.0	1996	8,029	24.4

		Estimated	Waste	<u>Generated</u>		Was	te Recycl	ed
County	<b>County Seat</b>	Population	Latest Data	Tons	PCD	Latest Data	Tons	Percent
Livingston	Pontiac	39,678	2002	46,344	6.4	2002	8,800	19.0
Logan 1 & 2	Lincoln	31,183	2002	20,500	3.6	2002	5,000	24.4
Macon	Decatur	114,706	2002	119,323	5.7	2003	45,786	38.4
Macoupin	Carlinville	49,019	2002	18,786	2.1	2002	3,243	17.3
Madison <sup>1</sup>	Edwardsville	258,941	2003	340,354	7.2	2003	103,354	30.4
Marion	Salem	41,691	2003	41,086	5.4	2003	6,840	16.6
Marshall <sup>1</sup>	Lacon	13,180	2001	9,621	4.0	2003	2,028	21.1
Mason <sup>1</sup>	Havana	16,885	1994	9,193	3.0	1994	242	2.6
Massac	Metropolis	15,161	2001	15,218	5.5	2001	642	4.2
McDonough <sup>1</sup>	Macomb	32,913	2002	8,429	1.4	2002	2,934	34.8
1816 Donough								
McHenry 1 & 5	Woodstock	286,091	2003	316,903	6.1	2003	94,760	29.9
McLean	Bloomington	151,878	2003	217,735	7.9	2003	68,616	31.5
Menard	Petersburg	12,345	1992	6,485	2.9	1992	103	1.6
Mercer <sup>1</sup>	Aledo	16,957	2002	2,743	.9	2002	663	24.2
Monroe	Waterloo	29,500	2003	18,894	3.5	2003	2,194	11.6
Montgomery	Hillsboro	30,652	2003	17,341	3.1	2003	4,258	24.6
Morgan	Jacksonville	36,616	2003	28,734	4.3	2003	8,103	28.2
Moultrie	Sullivan	14,287	2003	16,426	6.3	1992	1,351	8.2
Ogle	Oregon	52,858	2003	40,516	4.2	2003	11,335	28.0
Peoria <sup>2</sup>	Peoria	183,443	2003	344,535	10.3	2003	111,681	32.4
Perry	Pinckneyville	21,368	1995	16,430	4.2	1995	1,847	11.2
Piatt	Monticello	16,369	2002	8,595	2.9	2002	397	4.6
Pike <sup>1</sup>	Pittsfield	17,287	1994	9,709	3.1	1994	293	3.0
Pope	Golconda	4,681	1994	6,826	8.0	1994	191	2.8
Pulaski	Mound City	7,348	2001	7,644	5.7	2001	328	4.3
Putnam <sup>1</sup>	Hennepin	6,086	2001	4,332	3.9	2003	552	12.7
Randolph	Chester	33,893	2003	25,979	4.2	2003	2,698	10.4
Richland	Olney	16,042	2003	13,467	4.6	2003	1,800	13.4
Rock Island	Rock Island	149,374	2003	228,990	8.4	2003	59,224	25.9
Saline	Harrisburg	26,080	2003	23,798	5.0	2003	2,856	12.0
Sangamon	Springfield	188,951	2003	276,135	8.0	2003	28,848	10.4
Schuyler <sup>1</sup>	Rushville	7,625	1994	4,217	3.0	1994	112	2.7
Scott 1	Winchester	5,591	1994	3,192	3.1	1993	85	2.7
Shelby	Shelbyville	22,893	2000	25,903	6.2	1992	2,159	8.3
St. Clair	Belleville	256,082	2002	140,205	3.0	2003	61,142	43.6
Stark <sup>1</sup>	Toulon	6,332	2001	3,467	3.0	2003	347	10.0
Stephenson	Freeport	48,979	2002	49,163	5.5	2002	2,190	4.5
Tazewell	Pekin	128,521	2002	148,936	6.3	2003	39,332	26.4
Union	Jonesboro	18,293	2001	18,362	5.5	2001	766	4.2
Vermilion	Danville	83,319	2002	98,837	6.5	2003	14,418	14.6
Wabash	Mt. Carroll	12,731	1995	14,518	6.2	1995	2,955	20.4
Warren <sup>1</sup>	Monmouth	18,735	2002	7,145	2.1	2002	1,995	27.9
Washington	Nashville	15,149	1990	6,912	2.5	1990	60	.9
Wayne	Fairfield	17,151	2000	11,581	3.7	2000	1,479	12.8
White	Carmi	16,096	2003	15,275	5.2	2003	1,932	12.6
Whiteside	Morrison	60,186	2003	42,763	3.9	2003	1,303	3.0
Will <sup>1 &amp; 2</sup>	Joliet	559,861	2003	702,927	6.9	2003	246,417	35.1
Williamson	Marion	61,163	1995	47,595	4.3	1995	4,465	9.4
Winnebago	Rockford	286,000	2003	333,000	6.4	2003	70,249	21.1
Woodford	Eureka	35,960	2002	40,032	6.1	2003	1,065	2.7
Total		12,708,411	10	6,161,898	7.0	5	,983,012	37.0 <sup>6</sup>

Has residential recycling ordinance (28).
 Has commercial recycling ordinance (9).
 Did not adopt a plan, data unavailable.

<sup>&</sup>lt;sup>4</sup> Developing residential & commercial hauler reporting ordinance <sup>5</sup> Doesn't include all recycling (some done by private company)

<sup>&</sup>lt;sup>6</sup> Statewide weighted average.

### 50272-101

REPORT DOCUMENTATION PAGE	1. REPORT NO. IEPA/BOL/04-021	2.	3. Recipient's Accession No.
4. Title and Subtitle Nonhazardous Solid Waste 2003	5. Report Date October 2004 6.		
7. Author(s) Ellen Robinson, Waste Redu	1	8. Performing Organization Rept. No.	
Performing Organization Name and Addr     Illinois Environmental Protect			10. Project/Task/Work Unit No. IEPA/BOL/04-021
Bureau of Land 1021 North Grand Ave. East, Springfield, Illinois 62794-9	<ul><li>11. Contract (C) or Grant (G) No.</li><li>(C)</li><li>(G)</li></ul>		
12. Sponsoring Organization name and Addre Illinois Environmental Protect Bureau of Land 1021 North Grand Ave. East, Springfield, Illinois 62794-	ction Agency , P.O. Box 19276		13. Type of Report & Period Covered Annual: 2003

15. Supplementary Notes

### 16. Abstract (Limit 200 words)

This 17th annual report on municipal solid waste disposal and remaining landfill capacity is arranged by Illinois EPA administrative regions. Featured are specification pages describing the chief characteristics of 56 municipal solid waste landfills; their status (active, inactive, closed, under development); locations and hours of operation; tipping fees; quantities of wastes received in 2001, 2002 and 2003; remaining capacities on Jan. 1, 2003, and Jan. 1, 2004; solid waste management fees paid in 2003; names, addresses and phone numbers of landfill owners and operators. Quantities reported by landfills are given in gate cubic yards; as a convenience to the reader, those volumes are divided by 3.3 to provide rough equivalents in tons. The report also includes scaled-down specifications for 111 municipal solid waste transfer stations and 59 compost facilities.

During 2003, 50 landfills reported receiving 57.0 million gate cubic yards of waste. This volume was almost 2.4 million gate cubic yards more than the total received during 2002, a 4.4 percent increase. As of Jan. 1, 2004, 49 landfills reported remaining capacities totaling 674.6 million gate cubic yards, or 26 million gate cubic yards less than on Jan. 1, 2003, a decline of 3.7 percent. Dividing wastes disposed during 2003 by capacity remaining on Jan. 1, 2004, suggests a landfill life expectancy in Illinois of 12 years, at current (2003) disposal rates, barring capacity adjustments, until capacity is depleted.

17. Document Analysis a. Descriptors
municipal solid waste
solid waste landfills
solid waste transfer stations
landscape waste compost facilities
municipal waste planning and recycling

b. Identifiers/Open-Ended Terms

## Illinois

c. COSATI Field/Group

18. Availability Statement  Available from Illinois EPA or from NTIS	19. Security Class (This Report) Unclassified	21. No. of Pages 375	
Available from filmois Er A of from NTIS	20. Security Class (This Page) Unclassified	22. Price Free	