

Nonhazardous Solid Waste Management and Landfill Capacity in Illinois: 2005



Nonhazardous Solid Waste Management And Landfill Capacity In Illinois: 2005

Reporting period for waste disposal: Jan. 1 to Dec. 31, 2005 Reporting date for landfill capacity: Jan. 1, 2006

This report has been prepared for the Governor of the State of Illinois and the General Assembly in accordance with Section 4 of the Illinois Solid Waste Management Act.

Illinois Environmental Protection Agency
Bureau of Land
Division of Land Pollution Control
Waste Reduction and Compliance Section

1021 North Grand Avenue East P.O. Box 19276 Springfield, IL 62794-9276

October 2006

IEPA/BOL/06-003

Contents

Additional Information and Acknowledgements	vii
Photo Credits	viii
Preface	ix
How to Use the Illinois EPA Landfill Capacity Report	x
Executive Summary	xi
Introduction	1
Maps	17
Region One: Northwestern Illinois	R1.1
Region Two: Chicago Metropolitan	R2.1
Region Three: Peoria/Quad Cities	R3.1
Region Four: East Central Illinois	R4.1
Region Five: West Central Illinois.	R5.1
Region Six: Metropolitan East St. Louis	R6.1
Region Seven: Southern Illinois	R7.1
Appendix A: Solid Waste Landfill Owners and Operators: Alphabetic by Facility	A1
Appendix B: Solid Waste Landfill Owners and Operators: Alphabetic by County	B1
Appendix C: Solid Waste Landfills Ranked by Waste Received: 2005	C1
Appendix D: Solid Waste Landfills Ranked by Remaining Capacities; as of Jan. 1, 2006	D1
Appendix E: Solid Waste Transfer Station Owners and Operators: Alphabetic by Facility	E1
Appendix F: Solid Waste Transfer Station Owners and Operators: Alphabetic by County	F1
Appendix G: Solid Waste Transfer Stations Ranked by Waste Received: 2005	G1
Appendix H: Landscape Waste Compost Facility Owners and Operators: Alphabetic by Facility .	H1
Appendix I: Landscape Waste Compost Facility Owners and Operators: Alphabetic by County .	I1
Appendix J: Landscape Waste Compost Facilities Ranked by Waste Received: 2005	J1
Appendix K: Contact List for Solid Waste Planning and Recycling: Alphabetic by County	K1
Appendix L: Adoption Dates and Updates of Solid Waste Management Plans: Alphabetic by County	L1
Appendix M: Municipal Waste Generation and Recycling: Alphabetic by County	M1

Maps and Tables

State Solid Waste Surcharge Fees	2
New Facilities Permitted to Expand or be Upgraded in 2006	4
State of Origin of Wastes Received at Illinois Landfills in 2005	5
Illinois Landfills: Waste Accepted in 2005 Versus 2004	5
Illinois Landfills: Remaining Capacities Jan. 1, 2006 Versus Jan. 1, 2005	6
Waste Disposed and Landfill Capacity Per Capita; Landfill Life Expectancy	6
Statewide Landfill Capacity is Adequate Despite Same Number of Facilities	7
National Solid Waste Management Figures for 2003 Reported by US EPA	8
Municipal Waste Management in Illinois: 2005	8
Municipal Waste Generated & Recycled	9
Compost Facilities: Waste Handled in 2005	
Transfer Stations: Waste Handled in 2005	11
Local Agencies Delegated to Inspect Pollution Control Facilities for the Illinois EPA (map)	15
Illinois Landfills, 2005 (map)	17
Landfills Receiving Waste from Other States in 2005 (map)	19
Illinois Environmental Protection Agency Administrative Regions (map)	21
Region One: Landfills and Transfer Stations in 2005 (map depicting capacity gains or losses)	R1.1
Region One: Landfills: Waste Accepted 2005; Remaining Capacities Jan. 1, 2006	R1.2
Region One: Transfer Stations: Waste Handled 2005	R1.3
Region One: Compost Facilities: Waste Accepted 2005	
Region One: Municipal Waste Recycled	R1.4
Region Two: Chicago Metro Area Landfills and Transfer Stations in 2005 (map)	R2.0
Region Two: Landfills: Waste Accepted 2005; Remaining Capacities Jan. 1, 2006	R2.3
Region Two: Solid Waste Statistics	
Region Two: Transfer Stations: Waste Handled 2005	
Region Two: Compost Facilities: Waste Accepted 2005	R2.6
Region Two: New Chicago Metro Area Transfer Stations 2003-2005	R2.6
Region Two: Municipal Waste Recycled	
Region Three: Landfills and Transfer Stations in 2005 (map depicting capacity gains or losses)	R3.1
Region Three: Landfills: Waste Accepted 2005; Remaining Capacities Jan. 1, 2006	R3.2
Region Three: Transfer Stations: Waste Handled 2005	R3.3
Region Three: Compost Facilities: Waste Accepted 2005	R3.4
Region Three: Municipal Waste Recycled	R3.4
Region Four: Landfills and Transfer Stations in 2005 (map depicting capacity gains or losses)	R4.1
Region Four: Landfills: Waste Accepted 2005; Remaining Capacities Jan. 1, 2006	R4.2
Region Four: Transfer Stations: Waste Handled 2005	R4.3
Region Four: Compost Facilities: Waste Accepted 2005	R4.3
Region Four: Municipal Waste Recycled	R4.4
Region Five: Landfills and Transfer Stations in 2005 (map depicting capacity gains or losses)	R5.1

Maps and Tables

Region Five: Landfills: Waste Accepted 2005; Remaining Capacities Jan. 1, 2006	R5.2
Region Five: Transfer Stations: Waste Handled 2005	R5.3
Region Five: Compost Facilities: Waste Accepted 2005	R5.3
Region Five: Municipal Waste Recycled	R5.4
Region Six: Landfills and Transfer Stations in 2005 (map depicting capacity gains or losses)	R6.1
Region Six: Landfills: Waste Accepted 2005; Remaining Capacities Jan. 1, 2006	R6.2
Region Six: Transfer Stations: Waste Handled 2005	R6.3
Region Six: Compost Facilities: Waste Accepted 2005	R6.4
Region Six: Municipal Waste Recycled	R6.4
Region Seven: Landfills and Transfer Stations in 2005 (map depicting capacity gains or losses)	R7.1
Region Seven: Landfills: Waste Accepted 2005; Remaining Capacities Jan. 1, 2006	R7.2
Region Seven: Transfer Stations: Waste Handled 2005	R7.3
Region Seven: Compost Facility: Waste Accepted 2005	R7.3
Region Seven: Municipal Waste Recycled	R7.4

Additional Information and Acknowledgements

How to Obtain Additional Information

To learn more about municipal solid waste landfills, transfer stations or compost facilities in Illinois, please call 217-785-8604, or write to:

Illinois Environmental Protection Agency Bureau of Land Division of Land Pollution Control Waste Reduction and Compliance Section P.O. Box 19276 Springfield, IL 62794-9276

Our Internet address is http://www.epa.state.il.us

When using courier services (UPS, Airborne, etc.), please use the following street address and zip code:

1021 North Grand Avenue East Springfield, IL 62702

Acknowledgements

This document is produced and published by the Illinois Environmental Protection Agency, Douglas P. Scott, Director. Primary Editor was Ellen Robinson of the Waste Reduction and Compliance Section, Bureau of Land.

The report is printed in the Agency's print shop. Many thanks to Tom Davis who provided publishing advice to the Primary Editor. Dennis McMurray and Nina Dugger provided editing. Excellent typing and design was provided by Judy Brubaker, the Section's administrative support. Posters were from fifth and sixth graders from Illinois schools who won our 2003-2004 contest. Full length, fold-out State of Illinois and Chicago Metropolitan area maps were designed by Ted Prescott using GIS software.

Illinois EPA Bureau of Land personnel contributed their time and expertise to the development of this publication. Computer data calculation was provided by Darrel Watkins. Assistance with technical matters regarding permitting and inspecting was provided by Tom Hubbard, Gary Cima, Gary Steele and Imran Syed. Photos were chosen by Gary Steele and Ellen Robinson. Todd Marvel is our used tire expert. Cheryl Stinnett collected data regarding transfer stations.

The Agency also wishes to thank the staff of the 18 delegated counties, plus Ambraw Valley Solid Waste Agency and the City of Chicago who inspect and have first-hand knowledge of approximately 50 percent of the landfills, transfer stations and compost sites covered in this report. Staff from our seven regional offices and delegated partners are responsible for inspecting all Agency-permitted waste management facilities.

Photo Credits

Cover Photo: Closure activities at the Kankakee Recycling and Disposal Facility, Chebanse, include placement

of a high density polyethylene (HDPE) geo-membrane liner over a six-inch re-compacted clay layer and a six-inch clay grading layer. The landfill served the waste disposal needs of Kankakee County exclusively for 30 years. Photo taken by Donna Shehane, Solid Waste & Environmental Manager,

Kankakee County Planning Department, Kankakee

Page 1: \$75,000 check presented to Keep Illinois Beautiful organization, Chicago

Page 11: Photo taken at Banner-Western Transfer & Recycling Center, Rockdale, by Tim Anderson,

Inspector, Will County Land Use Department, Waste Services Division, Joliet

Region 1: Poster: "Pitch in! Put Waste in its Place" By Lauren Lee, student, Grower Middle School,

Willowbrook (DuPage County). Winner of Illinois EPA's School Poetry, Prose and Poster Contest

for 5th and 6th graders.

Region 2: Photos taken at Kankakee Recycling and Disposal Facility, Chebanse, by Donna Shehane, Solid

Waste & Environmental Manager, Kankakee County Planning Department, Kankakee

Region 3: Poster: "Pitch in. Put Waste in its Place: Are You as Smart as They Are?" by Emily Heinz, student,

Hampshire Middle School, Hampshire (Kane County). Winner of Illinois EPA's School Poetry,

Prose and Poster Contest for 5th and 6th graders.

Region 4: Poster: "Pitch in - Put Waste in its Place" by Adrienne Strohm, student, North Elementary School,

Marshall (Clark County). Winner of Illinois EPA's School Poetry, Prose and Poster Contest for 5th

and 6th graders.

Region 5: Photo taken of recyclable race car in front of Illinois EPA Headquarters by Robert Wiatrolik,

photographer, Illinois EPA, Springfield

Region 6: Photo taken at Roxana Landfill Inc., Roxana, by Richard Mersinger, Inspector, Madison County

Planning and Development Department, Edwardsville

Region 7: Photo taken of the Honorable Mayor John Rednour, City of DuQuoin, with the city's Green

Communities visioning award, by Jason Van Zandt, Inspector, Perry County Solid Waste

Department, Pinckneyville

Landfills

Appendices A-D: Photo taken at Southern Illinois Regional Landfill, DeSoto, by Don Terry, Inspector, Jackson

County Health Department, Murphysboro

Transfer Stations

Appendices E-G: Photo taken at Groot Industries/Chicago, by George Hairston, Inspector, Chicago Department of

Environment, Chicago

Compost Sites

Appendices H-J: Photo taken at Thelen Sand & Gravel, Antioch, by Kristy Hecke, Inspector, McHenry County

Department of Health, Woodstock

Solid Waste Planning & Recycling

Appendices K-M: Photo taken of Illinois EPA's prize-winning float entered in the Illinois State Fair and the

DuQuoin State Fair parades by Robert Wiatrolik, photographer, Illinois EPA, Springfield

Preface

he capacity remaining in Illinois landfills as of January 1, 2006, decreased slightly, less than one percent. The available space overall should serve the State's residents for at least another 19 years. In this, the Agency's 19th annual report on landfill disposal and available landfill capacity in Illinois, we report to you not only the remaining capacity, but many other useful facts about landfills and pollution control facilities throughout the state.

Since its inception thirty-five years ago, the Illinois EPA has overseen the development and operation of a productive system of modern sanitary landfills. The Agency continues to ensure that these facilities meet the strictest disposal standards in history, and that they are engineered to be fully protective of human health and the environment, especially where it concerns any possibility of groundwater contamination.

In 2005, the number of active landfills in Illinois accepting waste was 51. Years of waste disposal remaining for these landfills, however, varied tremendously from region to region; ranging from nine years in the Chicago Metropolitan area to 51 years in Southern Illinois.

During 2005, Indian Creek Landfill #2, Hopedale, received a significant modification permit and re-opened. Two other landfills remain under development in Atkinson and Marion.

Roxana Landfill Inc. was allowed to expand both vertically and horizontally on June 6, 2005. On June 8, 2006, Lee County Landfill, Dixon, was permitted to expand.

Kankakee Recycling & Disposal Facility, Chebanse, ceased accepting waste on November 18, 2005. RCS Landfill Inc., Jerseyville, decided for business reasons to de-activate their landfill on April 28, 2006. These activities of landfill operators to close landfills affect the local governments who rely on revenue from landfill fees to fund recycling programs.

In 2005, 102 active transfer stations and 40 active compost facilities are available to help manage waste generated in Illinois.

Inspections of waste management facilities are conducted by personnel from Illinois EPA's seven regional field offices and our delegated partners. Our delegated partners include 18 counties, Ambraw Valley Solid Waste Agency and the City of Chicago. They have the authority to inspect landfills, transfer stations and compost sites in their jurisdictions, and investigate citizen complaints about illegal dumping of waste.

The Illinois EPA hopes you will find this information useful and instructive and welcomes your comments and suggestions as to how it may be improved.

Douglas P. Scott Director Illinois EPA



How to Use the Illinois EPA Landfill Capacity Report

Nonhazardous Solid Waste Management and Landfill Capacity in Illinois is Illinois EPA's annual report describing the management of nonhazardous municipal solid waste by the State's solid waste landfills, transfer stations and compost facilities. The report is divided into sections representing Illinois EPA's administrative regions. Region 1 includes Northwestern Illinois counties; Region 2 includes Chicago Metropolitan counties; Region 3 includes Peoria/Quad Cities area counties; Region 4 includes East Central Illinois counties; Region 6 includes Metropolitan East St. Louis area counties; and Region 7 includes Southern Illinois counties.

Each regional section includes newly designed specification pages describing the chief physical characteristics of each landfill. Provided are: its location and hours of operation, tipping fee, quantities of wastes received for the last three years, the landfill's



certified remaining capacity (in gate cubic yards) for the last two reporting dates, solid waste management fees paid in 2005, the Agency regional field office or delegated local authority that inspects the facility, and the name, address and phone number of the landfill's owner and operator. Similar, but scaled down, specification pages are included for each transfer station. In all, this report includes details of 55 landfills, 104 transfer stations and 44 compost facilities. Those sites included were permitted to and accepted some waste in 2003, 2004 and/or 2005.

Landfill details are found in Appendices A through D; transfer station details are found in Appendices E through G; landscape waste compost facility information is found in Appendices H through J; the contact list for local (county) solid waste planning and recycling coordinators is found in Appendix K; in Appendix L, information is found about updated local (county) solid waste plans; and information about local municipal waste generation and recycling is found in Appendix M.

Additionally, this 19th edition of the report contains a state map designed with GIS software showing locations of Illinois landfills. A Chicago Metropolitan area map also shows the locations of transfer stations in addition to the location of landfills.



Executive Summary

HIS IS THE ILLINOIS EPA'S 19TH ANNUAL REPORT describing the management of nonhazardous municipal solid waste by the state's solid waste landfills, transfer stations and compost facilities.

The report is divided into sections representing Illinois EPA administrative regions. Each regional section includes specification pages describing the chief physical characteristics of each landfill.

The list of active waste management facilities during 2005 includes 51 landfills, 102 transfer stations and 40 compost sites.

Illinois municipal solid waste landfills are required to report to the Illinois EPA the quantities of solid waste they receive each year, and to calculate and report the amount of remaining capacity on the first day of the following year.

During 2005, 51 landfills reported receiving a total of almost 52.3 million gate cubic yards (more than 15.8 million gate tons) of waste. This volume was almost 1.5 million gate cubic yards less than the total received during 2004, a 2.7 percent decline.

As of Jan. 1, 2006, 51 landfills reported having a combined remaining capacity of almost 980.4 million gate cubic yards (almost 297.1 million gate tons), or almost 6.1 million gate cubic yards less than on Jan. 1, 2005, a decline of less than one (0.6) percent.

Dividing wastes disposed during 2005 by capacity remaining on Jan. 1, 2006, indicates an overall landfill life expectancy in Illinois of 19 years at 2005 disposal rates and barring capacity adjustments.

A new landfill in Region 3: Indian Creek Landfill #2, Hopedale, is open. One landfill, Kankakee RDF, Chebanse closed in November 2005. Expansions were approved at Lee County Landfill, Dixon, and at Roxana Landfill Inc., Roxana, in 2005.

Introduction

Nonhazardous Solid Waste Management And Landfill Capacity

2005

Introduction

UNICIPAL SOLID WASTE IS THE TERM USED TO DESCRIBE the garbage discarded by America's households, stores, offices, factories, restaurants, schools and other institutions. "Discarded" most often, in Illinois, means disposed in Agency-permitted landfills. Waste is also handled through other alternative means of solid waste management, such as recycling and composting, after it is collected.

The US EPA's *Municipal Solid Waste in the United States: 2003 Facts & Figures* says that nationwide 55.4 percent of solid waste was landfilled, 23.5 percent was recycled, 7.1 percent was composted and 14 percent was incinerated. The 2003 report is the latest one published by US EPA.

In 2005, Illinois landfills accepted almost 52.3 million gate cubic yards of solid waste. Most Illinois waste was discarded in landfills within our borders. Wastes entering or leaving Illinois are not believed to noticeably affect this equation. Of all solid waste landfilled in Illinois in 2005, 13 percent, or almost 7.0 million cubic yards or 2.1 million tons, accepted by 25 landfills came from 10 other states. We know this because Illinois landfills have reported these quantities on a quarterly basis to the Illinois EPA since 1992. Waste haulers are not required to report how much Illinois waste they transport to landfills in other states or from which counties in Illinois waste is transported.

Almost 7.7 million tons of municipal waste is recycled

Much of Illinois is rural and far from recycling markets. Most local governments provide recycling education and collect recycling data from haulers as a public service.

Local recycling coordinators in Illinois, in 2005, voluntarily reported that almost 7.7 million tons of municipal waste were recycled. Total municipal waste generated was reported at 18.5 million tons.

Most of the heavily populated counties in the Chicago Metropolitan and Metropolitan East St. Louis areas voluntarily report recycling and waste generation figures annually. Recycling markets and public interest in recycling are high there.

There is at present no mechanism in the State of Illinois law that requires permitting for or reporting from recycling centers that do not already transfer other municipal waste types from transfer stations to landfills.

\$75,000 Grant Keeps Illinois Beautiful

Keep Illinois Beautiful's President Joyce Kagan Charmatz accepted a ceremonial check from Illinois EPA's Director on May 10, 2005. Funding for this \$75,000 grant came from enforcement penalties.

Each of 13 affiliates will receive \$5,000 to be used for environmental education, waste reduction (reducing litter and increasing recycling), beautification and community improvement. The rest will support the organization and its web site. The organization's mission is to provide environmental education, public awareness and community involvement, keeping Illinois clean and green.



Region 1: Winnebago/Rockford Clean & Beautiful; Region 2: Elgin Proud & Beautiful, Keep Chicago Beautiful, Keep Evanston Beautiful Inc., Keep Oak Park Beautiful, and Keep West Cook Beautiful; Region 3: Keep Rock Island Clean & Beautiful Inc. and Peoria City Beautiful; Region 4: Keep Vermilion County Beautiful; Region 6: Keep Centralia Beautiful Clean & Green, Keep Salem Beautiful and Keep Mt. Vernon/Jefferson County Beautiful; Region 7: Keep Carbondale Beautiful Inc.

For more information, contact Joyce Kagan Charmatz at 312-863-6196.

2005 Annual Report

 Waste disposed in landfills, 2003-2005 (in gate cubic yards and in gate tons) Specification pages for 55 landfills, 104 transfer stations and 44 compost sites ■ Waste handled by transfer stations, 2003-2005 (in tons)

Topics Covered

Remaining disposal capacity as of Jan. 1, 2005, and Jan. 1, 2006 (in gate cubic yards)

Waste generated and recycled, 2005 (in tons) Waste composted, 2003-2005 (in tons)

Burn Barrels Outreach Campaign

Illinois EPA began a Burn Barrel Public Education Campaign in September 2004 with funding from US EPA. The goal of this 10-week initiative was to educate the public about the environmental hazards of burning household waste and help them find alternative disposal options. The campaign consisted of newspaper advertisements and radio spots targeted in various parts of Illinois.

Local governments, including Solid Waste & Recycling Coordinators and delegated agencies, became a great asset for us in promoting this public education campaign. Federal resources combined with State and local partnerships could influence some citizens to make better choices for waste disposal.

Two newspaper ads may include local contact information, and may be placed in local newspapers. Our web site, http://www.lllinoisburnbarrels.org could link to yours. Newly revised Illinois EPA brochures are also available to distribute. ◆

State Environmental Program Fees altered as of July 1, 2003

In 2003, the Illinois General Assembly approved Governor Rod R. Blagojevich's proposal for new and increased fees for several types of environmental programs operated by Illinois EPA to implement federal and state regulations. The fees impacted a wide range of facilities, including landfills.

Those fees are authorized under Senate Bill 1903 (Public Act 93-32, signed into law on June 20, 2003), and the fees became effective on July 1, 2003, at the beginning of the state fiscal year.

Municipal waste landfill operators currently pay two fees based upon the volume of waste received each year. Both of these fees (Solid Waste Surcharge and Subtitle D Fee) were increased beginning with the waste received on July 1, 2003 and there after.

The amount of the fee depends upon the total waste volume received in a calendar year. Operators receiving more than 150,000 cubic yards of waste annually have the option of measuring waste by volume (cubic yards) or weight (tons) to decide which unit to use in calculating the fee payment. Operators that receive less than 150,000 cubic yards in a year would fall into one of four other fee payment categories (see table below).

Permit-holders are aware that failure to pay fees when they are due could result in a referral to the Attorney General's Office and potential penalties, pursuant to statute.

Additional information or assistance is available by contacting Kevin Mably, Accountant, Bureau of Land, Planning and Reporting Section, Financial Management Unit, at 217-785-8604.

Solid waste surcharges paid to units of local governments at this time remain the same as those described in the (Illinois) Environmental Protection Act, Section 22.15(j).

State Solid Waste Surcharge Fees						
now pay a solid and also Landfills Receiving: waste fee of: Subtitle D Fees						
Greater than 150,000 cu. yds./yr.	\$2.00/ton or \$0.95/cy	\$0.22/ton or \$0.101/cy				
Between 100,000 and 150,000 cu. yds./yr.	\$52,630	\$7,020				
Between 50,000 and 100,000 cu. yds./yr.	\$23,790	\$3,120				
Between 10,000 and 50,000 cu. yds./yr.	\$7,260	\$975				
Less than 10,000 cu. yds./yr.	\$1,050	\$210				

Cost to build landfills require investments

Developing a landfill requires enormous investments in land and equipment totaling millions of dollars, plus engineering expenses, fees to state and local governments, taxes, typical operating costs and additional millions set aside for post-closure care. Consideration will need to be made of costs to design, build, permit, operate, and conduct post-closure care at a landfill.

Consideration of costs include those in the pre-development stage, for site development and site operation, closure and post-closure care and financial assurance.

Landfills are developed cell by cell

Landfills are divided into sections called phases or cells, which are developed as needed, filled systematically so that specific loads of waste can be located weeks or months later, and covered with soil or other materials to prevent the spread of odors and problems with vermin.

Trucks arriving at a landfill are inspected for prohibited nonhazardous wastes and for hazardous wastes that Illinois bans from landfilling including: bulk liquids, landscape wastes, lead acid batteries, potentially infectious medical waste, used motor oil, white good components and whole used tires. Loads are weighed and details about them are recorded. They are then taken to the exposed portion of the active cell, which is known as the working face.

Trucks empty their loads at the working face, where specially designed bulldozers spread and compact the waste, crushing it to eliminate air pockets and squeezing it into the smallest space possible.

A ranking of these active facilities (Appendix C) finds the top five landfills received 43.9 percent of waste landfilled in Illinois. This unequal distribution of waste creates a difference between an *average* landfill, which would have accepted almost 1.0 million gate cubic yards (about 311 thousand gate tons) of waste, and a *median* landfill, which would have received about 395 thousand gate cubic yards (about 120 thousand gate tons).

Three landfill closings affect capacity

Three landfills reached their capacity limit and closed their gates during 2003, 2004 and 2005. In Region 1: Freeport Municipal Landfill #4 ceased accepting waste in April, 2003. In Region 2: Kankakee Recycling and Disposal Facility ceased accepting waste on Nov. 18, 2005. In Region 6: South Chain of Rocks RDF ceased accepting waste on July 23, 2004, and declared certified closure on June 22, 2005.

Streator Area Landfill #3, Streator, had a horizontal expansion of 4.7 million cubic yards of airspace under review, but chose to temporarily close on April 9, 2005. On April 28, 2006, the landfill in Jerseyville went inactive, for business reasons.

New funding to crack down on illegal dumps

Governor Rod Blagojevich recommended a Fiscal Year 2006 Budget for the Illinois Environmental Protection Agency (IEPA) that includes \$5.5 million for Project IRID (Illinois Removes Illegal Dumps), a new initiative that will shut down open dumps, crack down on landfill violators and regulate construction debris disposal sites. The new initiative will be paid for by using a portion of existing fees paid by landfills.

The new IRID funding allots \$1.5 million for additional IEPA landfill inspection and enforcement staff who will take on new responsibilities for regulating an estimated 500 abandoned quarries and sand pits in Illinois that are used for disposal of construction and demolition waste.

An additional \$1 million would be used for increased grants to county governments that help inspect landfills and open dumping. The remaining \$3 million would go toward cleaning up the estimated 600-900 open dumps across the state where responsible parties cannot be found, and to assist communities in removing construction and demolition debris from brownfields sites needed for redevelopment.

"In the past year we have also made it easier for citizens to use the Internet to access IEPA's information on air and water quality, cleanups and enforcement," Director Scott added. "They can also file environmental complaints and make suggestions for enforcement projects online and these efforts will also continue and expand," Director Scott added. ◆

Statistics for an Average Landfill in Illinois, 2005

Waste Disposed

1.0 million gate cu. yds. (about 311 thousand gate tons)

Capacity Available

19.2 million gate cu. yds. (5.8 million gate tons)

Gate Cubic Yards and Tons

Illinois landfills are required to report to the Illinois EPA the quantities of waste received during each calendar year. They must also calculate how much capacity remains available for future waste disposal as of Jan. 1st of the following year.

These figures are submitted to the Agency in "gate cubic yards," or the volume of waste entering the landfill's gate. Remaining capacities are expressed as *certified* gate cubic yards, meaning that calculations have been certified as true and accurate by a licensed professional engineer. These numbers are found on landfill specification pages in each of seven regional sections in this report.

The term "in-place cubic yards" is used to indicate wastes that have been compressed to a half or a third or a quarter of their original volume, depending on the degree of compaction achieved by the landfill.

Gate cubic yards can be difficult to visualize. To aid the reader, we have divided gate cubic yards by an industry standard of 3.3 to achieve approximate tons. In other words **3.3 gate cubic yards = one gate ton.**

AKA	Also known as
CS or CF	Compost site or compost facility
CY or Cu.Yd.	Cubic Yard (may be gate or in-place)
HDPE	High density polyethylene
LF	Landfill
LSW	Landscape waste
MRRF	Material Recycling and Recovery Facility
PPD/PCD	Pounds per person per day/Pounds per capita per day
RDF	Recycling and Disposal Facility
TPD	Tons per day

Six landfills permitted to expand in 2004; two landfills open in northern and southern Illinois

Tons per year

Transfer station

Six landfills in the state were permitted by Illinois EPA to expand in 2004. Additionally, in June 2004, Indian Creek Landfill No. 2, Hopedale, was allowed to modify its permit and re-open, although it had been inactive since the early 1990's.

Prairie View RDF newly opened in January 2004 in Wilmington. In March 2004, Perry Ridge Landfill newly opened in DuQuoin.

US EPA's MSW Report, 2003

TPY

TS

National solid waste data is available in the report *Municipal Solid Waste in the United States: 2003 Facts & Figures* that was published in April 2005. The report is found on-line at http://www.epa.gov/msw/msw99.htm by searching for report number EPA530-F-05-003. This report contains information about waste generation. It categorizes the municipal solid waste stream by waste type. The report's executive summary is abstracted on page 8.

New Facilities Permitted to Expand or be Upgraded in 2006							
Region	Landfill	Municipality	Opening Date	Details	Design Airspace (cu. yds.) ¹		
One: Northwestern Illinois	Lee County Landfill	Dixon	6-8-06	Vertical (78 ft.) and horizontal (125 ac.) expansion	29,400,000		
Three: Peoria/Quad Cities	Atkinson Landfill	Atkinson	Under Construction	Lateral (78.2 ac.) and vertical expansions over 45.7 ac.	9,250,000		
Four: East Central Illinois	ADS/McLean Co. LF #2	Bloomington	Under Review	horizontal expansion	1,500,000		
Four: East Central Illinois	Streator Area #3	Streator	Under Construction	horizontal expansion	4,700,000		
Seven: Southern Illinois	Saline County Landfill	Harrisburg	Under Construction	Unit 2, Lateral Expansion 28.9 ac.	3,113,575		
Total					47,963,575		
¹ Includes space for waste, intermediate or daily cover and capacity (in-place cubic yards)							

Waste was imported into Illinois from 10 other states

Illinois regional waste disposal and landfill capacities are shown on a per capita basis in the table on the bottom of page six. Chicago Metropolitan Region has the lowest remaining capacity per capita. There is a moratorium against landfills within Chicago's city limits. Land prices are high in Chicago. Waste generated by Chicago Metropolitan region's population then becomes a state-wide problem for Illinois counties. Also affected is available capacity at landfills in at least two adjacent states, Indiana and Wisconsin.

Solid waste disposal data for 2005 is now available from the State of Indiana

Indiana Department of Environmental Management (IDEM), Indianapolis, reported in its *2005 Summary of Indiana Solid Waste Facility Data* that 87 percent of waste imports to Indiana came from 27 Illinois counties. More than 2.7 million tons of Illinois waste were imported into Indiana in 2005. Of the amount of Illinois waste disposed of in Indiana in 2005, 96 percent came from the Chicago area.

Illinois waste in 2005 was sent for disposal to one or more of 12 different landfills, seven transfer stations, one incinerator or two construction & demolition disposal sites in these 16 Indiana counties: Allen, Fulton, Hendricks, Knox, Lake, Marion, Newton, Pike, Porter, Putnam, Shelby, Vanderburgh, Vermilion, Vigo, Warren and White.

Cook County, Illinois, in 2005 sent to Indiana's landfills and transfer stations 2,624,219 tons of waste. That amount is 80 percent of the waste imports to Indiana.

Indiana's 2005 report is available on-line at www.in.gov/idem/land. Contact Ms. Michelle Weddle, Project Coordinator, IDEM at 317-233-4624 for more information.

Any limits to out-of-state waste disposal in other states, or local capacity shortages, could put pressure on Chicago Metropolitan area waste management systems, and may cause a local shortage in landfill disposal capacity for Chicago Metropolitan area's citizens, in the next decade.

State of Origin of Wastes Received at Illinois Landfills in 2005¹

Thirteen percent of all solid waste landfilled in Illinois in 2005, 7 million gate cubic yards (2.1 million tons), comes to Illinois as imports from out-of-state. Waste haulers are not required by state law to report how much Illinois waste they transported to landfills in other states or from which counties (in Illinois) waste is transported.

Most states exporting waste to Illinois are neighbors of Illinois and share its borders.

State of Origin	Cu. Yds.	Percent
Missouri	5,275,461	75.6%
Iowa	1,313,769	18.8%
Indiana	204,119	2.9%
Wisconsin	155,284	2.2%
Other States ²	16,419	0.2%
Kentucky	<u> 14,113</u>	0.2%
Total	6,979,165	100%

¹ 25 landfills accepted some waste from other states in 2005.

Illinois Landfills: Waste Accepted in 2005 Versus 2004

	Landfills Accepting Waste	Waste Acce	oted, Gate Cu. Yds.	Yearly Ch	nange	2005 Waste Share of
Region	2005 ¹	2005 2	2004 ³	Cu. Yds.	Percent	State Total
One: Northwestern Illinois	7	12,960,037	12,317,877	+ 642,160	+ 5.2	24.8
Two: Chicago Metropolitan	10	11,579,571	11,918,357	- 338,786	- 2.8	22.1
Three: Peoria/Quad Cities	9	4,364,835	4,521,285	- 156,450	- 3.5	8.3
Four: East Central Illinois	9	9,896,608	11,810,022	- 1,913,414	- 16.2	18.9
Five: West Central Illinois	5	2,177,606	1,925,322	+ 252,284	+ 13.1	4.2
Six: Metropolitan East St. Louis	5	9,026,017	9,201,085	- 175,068	- 1.9	17.3
Seven: Southern Illinois	6	2,290,601	2,060,922	+ 229,679	+ 11.1	4.4
Totals	51	52,295,275	53,754,870	- 1,459,595	- 2.7	100

¹ Includes facilities that accepted municipal waste for less than one complete calendar year.

² Five other states include: Arkansas, Kansas, Minnesota, Nebraska and Tennessee

² Includes 6,979,165 cubic yards of out-of-state waste (13% of state total) accepted by 25 Illinois landfills during 2005.

Includes 7,240,330 cubic yards of out-of-state waste (13% of state total) accepted by 27 Illinois landfills during 2004.

Illinois Landfills: Remaining Capacities Jan. 1, 2006 Versus Jan. 1, 2005

Landfills Reporting Capacity		Reported Capac	city, Gate Cu. Yds.	Yearly Cha	nge	Capacity Share of
Region	1-1-06	1-1-06	1-1-05	Gate Cu. Yds.	Percent	State Total
One: Northwestern Illinois	7	186,215,000	193,613,000	- 7,398,000	- 3.8	19.0
Two: Chicago Metropolitan	10	107,994,000	130,133,000	- 22,139,000	- 17.0	11.0
Three: Peoria/Quad Cities	9	202,066,000	203,304,000	- 1,238,000	- 0.6	20.6
Four: East Central Illinois	9	164,228,000	172,131,000	- 7,903,000	- 4.6	16.8
Five: West Central Illinois	5	51,087,000	50,645,000	+ 442,000	+ 0.9	5.2
Six: Metropolitan East St. Louis	5	150,965,000	117,050,000	+ 33,915,000	+ 29.0	15.4
Seven: Southern Illinois	6	117,847,000	119,597,000	- 1,750,000	- 1.5	12.0
Totals	51	980,402,000	986,473,000	- 6,071,000	- 0.6	100

Two Landfills Opened in 2004

Prairie View Recycling and Disposal Facility, Wilmington, and Perry Ridge Landfill, DuQuoin, opened in January and March 2004.

Six additional landfills expanded in 2004, and one landfill in Hopedale was upgraded and re-opened.

Capacity loss of less than one percent documented on Jan. 1, 2006

In a year that brought a less than one (0.6) percent decrease in landfill capacity, five of seven regions reported declines ranging from 0.6 percent to 17 percent.

The table below compares landfill remaining capacities in "snapshots" taken Jan. 1, 2005, and Jan. 1, 2006. The highest capacity decline of 17 percent was reported in the Chicago Metropolitan region.

Two new landfills (Prairie View Landfill, Wilmington, and Perry Ridge Landfill, DuQuoin), six expansions and one upgraded landfill (Indian Creek Landfill #2, Hopedale) throughout the State help buffer these landfill closures.

Waste Disposed and Landfill Capacity Per Capita; Landfill Life Expectancy

	Estimated	Waste Dispos	ed, Cu. Yds. ¹	Remaining Cap	pacity, Cu. Yds	Landfill Life
Region	Population	2005	Per Capita	Jan. 1, 2006	Per Capita	Years ²
One: Northwestern Illinois	822,898	12,960,037	15.7	186,215,000	226.3	14
Two: Chicago Metropolitan	8,745,491	11,579,571	1.3	107,994,000	12.3	9
Three: Peoria/Quad Cities	760,131	4,364,835	5.7	202,066,000	265.8	46
Four: East Central Illinois	863,562	9,896,608	11.5	164,228,000	190.2	17
Five: West Central Illinois	563,134	2,177,606	3.9	51,087,000	90.7	23
Six: Metropolitan East St. Louis	712,077	9,026,017	12.7	150,965,000	212.0	17
Seven: Southern Illinois	434,736	2,290,601	5.3	117,847,000	271.1	51
Totals	12,902,029	52,295,275	4.1	980,402,000	76.0	19

¹ Amounts reported in gate cu. yds.

² Remaining capacity divided by waste disposed. Tells how long a region may be served by local landfills at current disposal rates, barring capacity adjustments, until capacity is depleted.

Statewide Landfill Capacity is Adequate Despite Same Number of Facilities

At the end of each year, Illinois landfill operators calculate how much waste they will be able to accept in the future. This volume is known as remaining or available capacity, and is expressed in gate cubic yards, meaning waste received at the landfill's gate before it is compacted. One industry rule of thumb says 10 gate cubic yards of waste can be compressed into five compacted cubic yards. Obviously, the greater the compaction, the more waste can be buried.

In 2005, 51 landfills reported accepting 52.3 million gate cu. yds. of waste from Illinois counties and 10 other states besides Illinois. The 980.4 million cubic yards of available capacity allows for 19 years of landfill life statewide.

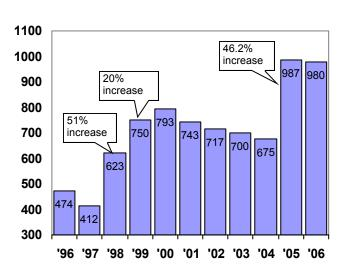
Tight Regulations Force Cutbacks

Active landfills accepting waste each year

140 120 100 80 60 57 56 53 53 51 51 50 40 20 0 '98 '99 '00 '01 '02 '03 '04 '05 '96 '97

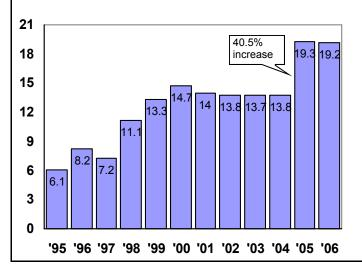
Pushing Survivors to Build Capacity

Available landfill space, millions of gate cubic yards



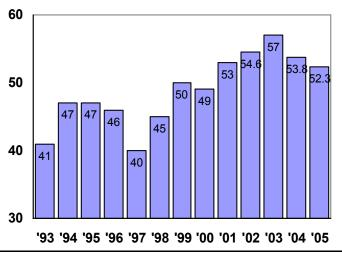
Average Landfill Capacity Increases

Millions of gate cubic yards



While Disposal Rates Remained Constant

Wastes landfilled, millions of gate cubic yards



National Solid Waste Management Figures for 2003 Reported by US EPA¹

Number of municipal solid waste landfills in the US (2002)	1,767
Average number of landfills per state	35

	Million Tons	Percent	PPD ²
Waste generated	236.2	100%	4.45
Waste recycled and composted	72.3	30.6%	1.36
Waste recycled	55.4	23.5%	1.04
Waste composted	16.9	7.1%	0.32
Waste landfilled and combusted	163.9	69.4%	3.09
Waste landfilled	130.8	55.4%	N/A
Waste combusted	33.1	14.0%	N/A

Source: Municipal Solid Waste in the United States: 2003 Facts & Figures, US EPA Office of Solid Waste and Emergency Response, April 2005

Municipal Waste Management Plans and Plan Updates

The Solid Waste Planning and Recycling Act requires all Illinois counties and the City of Chicago to develop, adopt and implement 20-year municipal waste management plans.

Every five, 10 and 15 years, each plan must identify changes in planning areas, evaluate progress in the plan implementation and, if necessary, revise plan recommendations and goals. A county also has the option of updating its solid waste generation data. The plan is then submitted to Illinois EPA for review and comment.

Questions concerning these plans should be directed to the appropriate local administrators listed in Appendix K of this report. Due dates for submitting plan updates to Illinois EPA are found in Appendix L.

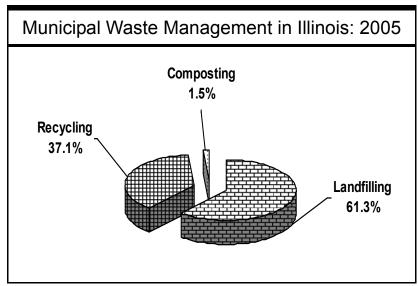
Contact Ellen Robinson for more information about this requirement of state law at 217-785-8604. ◆

Municipal waste management in Illinois: 2005

Landfilling continues to play the largest role in the handling of municipal waste in Illinois. It is estimated that 61.3 percent of the waste stream was landfilled in 2005. Waste data collected is from landfill operators (more than 15.8 million tons), and compost site operators (393,568 tons), and the amount reported as recycled by local recycling coordinators (about 9.6 million tons) were added together and percentages for each were calculated.

Waste generation, as calculated by recycling coordinators, does not include the amounts of landscape waste land applied on-farm and any household management of municipal waste. No waste was burned in commercial municipal waste incinerators in Illinois during 2005.

Municipal waste management then, computes to the following rates: landfilling: 61.3 percent; recycling: 37.1 percent and composting: 1.5 percent. These figures are outlined below in a pie chart.



PPD = Pounds Per Person Per Day

In Illinois, recycling information is county-based

County solid waste coordinators are asked to voluntarily answer an Illinois EPA survey and to provide a checklist of items that can be recycled in their county.

Contact information for recycling coordinators from the counties is available on-line at http://www.illinoisrecycles.com. In Illinois, 102 counties and the City of Chicago are required under the Solid Waste Planning and Recycling Act to be responsible for solid waste management issues within their jurisdiction.



Municipal Waste Generated & Recycled					
	Estimated	Waste Ge	nerated	Waste	Recycled
Region	Population	Tons	PCD ¹	Tons	Percent
One: Northwestern Illinois	822,898	895,781	6.0	224,315	25.0
Two: Chicago Metropolitan	8,745,491	20,890,853	13.1	8,527,772	40.8
Three: Peoria/Quad Cities	760,131	977,033	7.0	281,427	28.8
Four: East Central Illinois	863,562	1,055,654	6.7	214,921	20.4
Five: West Central Illinois	563,134	467,624	4.6	106,377	22.7
Six: Metropolitan East St. Louis	712,077	611,011	4.7	177,970	29.1
Seven: Southern Illinois	434,736	389,708	4.9	59,002	15.1
Total	12,902,029	25,287,664	10.7	9,591,784	37.9
¹ PCD = Pounds per capita per day.					

217-524-0933

State Solid Waste and Recycling Grants

The Illinois Department of Commerce and Economic Opportunity (DCEO), Bureau of Energy and Recycling, issues a number of state grants to governments, not-for-profit organizations and businesses.

For information about state grant programs promoting recycling, view their program information at www.illinoisrecycles.com.

Di	vision and Contact Person	<u>Phone</u>
Di	vision of Recycling & Waste Reduction David Ross, Division Manager	217-782-7887
•	Illinois Recycling Grants Program David Ross, Acting Section Manager	217-782-7887
•	Recycling & Expansion Modernization Program	

♦ *I-STEP (Energy & Recycling Education) Program*Peggy Chamness, Section Manager 217-785-2765

Mike Motor, Section Manager

The web site www.illinoisrecycles.com also has information about companies within Illinois who recycle computers and other electronics and links to other recycling resources.

Recycling Related Links

Links available for the following at http://www.illinoisrecycles.com

Illinois EPA's Household Hazardous Waste Collection Information

Illinois EPA's Partners for Waste Paint Solutions

Illinois EPA's Waste Tire Collection Information

Industrial Material Exchange Service

Illinois Counties Solid Waste Management Association

http://www.ilcswma.org

Illinois Department of Agriculture's Agrichemical Container Recycling Information

http://www.agr.state.il.us/ Environment/recycle.html

Illinois Recycling Association http://www.illinoisrecycles.org

On-Farm Composting Facilities

In rural areas, farming provides an outlet to manage landscape waste through the (Illinois) Environmental Protection Act's provisions for on-farm composting and its exemption from permitting, provided the site meets all Section 830.106 a) and b) requirements including:

- The site where composting is done must be located on property farmed by the person operating the composting facility. The farm acreage used for the composting process cannot be more than two percent of the property's acreage.
- The compost site, and the land where the compost is to be used, shall be "principally and diligently devoted to the production of agricultural crops".
- The land used and the farmer shall not be associated with a waste hauling company, or a generator of nonagricultural compost materials (a tree trimming business, nursery, cemetery or utility company). If the farmer is paid to haul the landscape waste to the site, he would not be qualified for the exemption.
- The compost needs to be used on the farm within 18 months after completion of composting.
- The compost site must meet required setbacks from wells (200 feet), nearest residence (one-fourth mile) and groundwater (five feet). The site cannot be within the 10-year flood plain, or have more than 10 occupied non-farm homes within one-half mile.
- The farmer needs to register the site with the Illinois EPA, and submit an annual report. Fourteen sites in Illinois have done so.
- The standards of 35 III. Adm. Code, Section 830.106 and minimum performance standards of 830.202 apply, that includes controlling odors, processing waste within five days, runoff and run-on control and windrow construction.

Composting increased by 1.5 percent

Landscape wastes were banned from Illinois landfills beginning July 1, 1990.

In 2005, the State's 40 compost facilities processed 393,568 tons of landscape waste, a 1.5 percent increase from 2004's total of 387,645 tons handled at 40 sites.

Seventeen compost sites are located in the Chicago Metropolitan area. Six compost sites are located in the Metropolitan East St. Louis area.

Almost 30 percent of the landscape waste collected in 2005 was managed at the top two compost sites: Thelan Sand & Gravel Site #1, Antioch, and BFI Modern Landfill Compost Facility Site #2, Belleville, operated by St. Louis Composting.

Compost Facilities: Waste Handled in 2005					
Region	Active Facilities	Tons			
One: Northwestern Illinois	5	37,179			
Two: Chicago Metropolitan	17	198,408			
Three: Peoria/Quad Cities	5	21,203			
Four: East Central Illinois	4	30,251			
Five: West Central Illinois	1	60			
Six: Metropolitan East St. Louis	6	104,468			
Seven: Southern Illinois	2	1,999			
Total	40	393,568			

Six facilities in Illinois accept organic materials for composting:

Region	Site Name	City
1	Rare Earth Diversified Services	Walnut
2	Thelen Sand & Gravel #3	Antioch
3	LHF Compost Inc.	Peoria
4	Eldon Steidinger Farm	Strawn
	ISU Farm Compost	Lexington
5	Excel Corporation	Beardstown

Land application of landscape waste

An increasing amount of landscape waste may also be managed by land application in Illinois in accordance with Section 21(q)(2) of the (Illinois) Environmental Protection Act. Application must not exceed 20 tons per acre per year. There are 14 farms throughout Illinois that accept landscape waste for land application.

Transfer station and recycling center regulations proposed

The Agency has proposed developing specific regulations for transfer stations. The Illinois Pollution Control Board web site http://www.ipcb.state.il.us has more details about the status of the rule-making process. For more information about this process, contact 217-524-3300; our Bureau of Land permit reviewer on call.

Transfer Stations: Waste Handled in 2005

Region ¹	Facilities	Tons
One: Northwestern Illinois	6	125,316
Two: Chicago Metropolitan	70	4,805,636
Three: Peoria/Quad Cities	4	43,180
Four: East Central Illinois	9	106,378
Five: West Central Illinois	4	153,450
Six: Metropolitan East St. Louis	5	28,596
Seven: Southern Illinois	4	126,222
Total	102	5,388,778

Each region contains active sites that did not voluntarily report amounts of waste accepted.

In 2005, 45 of the 102 active transfer stations (44 percent) voluntarily reported handling almost 5.4 million tons of municipal waste, or 10 percent of waste landfilled statewide.

We do know the number of transfer stations that were permitted and accepted waste for transfer, because they are inspected on a regular basis by our Field Operations staff and the delegated partners. Over the next decade, the number of transfer stations can be expected to increase, as will the amount of waste they will handle.

The list of transfer stations above includes those that accept waste for less than a complete year and those that only accept landscape waste for transfer.



Resource Conservation Challenge (RCC) has Multifaceted Goals

This federal initiative has three primary objectives:

- to prevent pollution and promote recycling and reuse of materials;
- 2) to reduce the use of toxic chemicals; and
- 3) to conserve energy and materials.

The Scrap Tire Workgroup of the RCC works on issues related to scrap tire management, clean-up and market development. There are several committees that consist of representatives from various State environmental agencies, industry, U.S. EPA and those academics having expertise in scrap tire management, market development and application technologies. These committees discuss goals, tire-derived fuel, civil engineering, rubberized asphalt and ground rubber issues.

Action plans were developed to:

- divert 85 percent of newly generated scrap tires to reuse, recycling or energy recovery by 2008 (vs. 70% in 2003) and
- reduce by 55 percent the number of tires (270 million in 2003) in existing stockpiles by 2008.

Diversion of scrap tires to reuse, recycling or energy recovery

The best solution to divert scrap tires from tire piles and landfills consists of finding strong and diverse markets. About 290 million scrap tires are generated in the United States each year, so any major market disruption will cause a significant increase in tire piles. More diverse recycling and re-use markets are needed to adapt to market fluctuations.

Reduction of tire piles/stockpiles

Tire pile cleanup is principally achieved by supporting State tire pile clean-up programs already in place. In addition, the topics of ground rubber, civil engineering applications, rubberized asphalt and Tire Derived Fuel will be thoroughly explored.

Future Projects

Sixteen distinct projects are planned that will collectively achieve the overall goals for diversion of scrap tires to reuse, recycling or energy recovery and stockpile reduction. Some steps will need to be modified in order to react to developing situations before and after 2008.

For more information about used tire management, contact Todd Marvel, Bureau of Land, Used Tire Program, at 217-785-8604. ◆

CCDD regulations adopted for operations in mines, quarries or other excavations

Public Act PA-272, effective July 19, 2005, required a permit to use Clean Construction or Demolition Debris (CCDD) as fill in a current mine, quarry or other excavation. It also required the Pollution Control Board to adopt regulations for these operations by September 1, 2006. This was completed on August 17, 2006 with the adoption of Part 1100 of the Illinois Administrative Code. These regulations were adopted after input from several stakeholders. including the Illinois Association of Aggregate Producers. Part 1100 replaces the interim operating standards contained in Section 22.51 (c) (2) of the Act. The use of an instrument to screen in-coming loads, and the record-keeping requirements were retained. The Part 1100 standards address the additional issues of surface water control, more formalized load checking, salvaging and boundary control. An annual report and an annual map showing the extent of filling are now needed. Subpart C and D of the 1100 regulations describe what will be needed in a permit application and the procedural requirements. The Bureau of Land's Permit Section will contact registered operations regarding the submittal of permit applications.

The remainder of the Section 22.51 requirements do not change. Also, these standards only apply to those sites that are in a current or former mine, quarry or other excavation. The conditions contained in the Illinois Environmental Protection Act, Section 3.160, must be met at other sites utilizing clean construction or demolition debris.

The new regulations may be obtained from the Illinois Pollution Control Board's Web page at www.ipcb.state.il.us. ◆

Permitting requirements of Illinois EPA

New landfills or landfill expansions cannot be built unless the Bureau of Land issues a permit. A Bureau of Air permit for a landfill identified as a potential new source of air pollution must also be obtained.

An initial completeness review of a permit application normally takes 30 days. If omissions are found, the application is rejected as incomplete. The applicant then has 35 days to provide additional information to make an application complete. Once an application is found to be complete, technical reviews are conducted.

Approval or denial of permit applications

During the review period, comments are solicited from Bureau of Land's Regional Office, Groundwater Assistance Unit and the Solid Waste Unit. After review of the application, the addenda, and comments from public officials, the general public and the regional office, final action is ready to be taken.

If the reviewers have found the application to completely adhere to applicable environmental regulations, the permit is approved outright or with special conditions. If the application is deficient, the Permit Section denies the permit.

Rather than sending out a formal denial letter, the reviewer prepares a draft denial letter which explains the areas in the application that are deficient. The applicant has a choice of either providing some additional information in the form of an addenda to the original application or asking the reviewer for a formal denial that could be appealed to the Illinois Pollution Control Board. Additional information is usually provided. Approval or denial of a permit application takes 180 days, unless an extension is granted.

If the application is denied, an owner/operator could submit a new application, appeal the Agency's denial of the permit through the Illinois Pollution Control Board or they could abandon the project. Most applicants choose to submit a new application, starting the 180-day process over again.

Permits for landfills contain detailed requirements for the design, construction, capacity and operation of the landfills. They also contain stringent requirements for monitoring the groundwater beneath and around the landfill to detect releases from the landfill that would adversely impact the quality of the groundwater. Finally, the permit contains detailed requirements to properly "close" the landfill once it has been filled to permitted capacity and to provide for proper care of the landfill after it has been closed.

Periodically, the owner/operator of a landfill must modify the facility's permit. These modifications may address many things, including changes in construction and/or operational practices; construction of cells within the permitted landfill boundaries; and groundwater monitoring issues.

This report documents significant permit actions. However, only those permit actions which change the items mentioned in the "Facility Facts" section of the landfill specification pages are acknowledged. Footnotes on each facility specification page show permit actions made during 2002, 2003 and 2004. On page four of the Introduction there is a chart entitled "New Facilities Permitted to Expand or be Upgraded in 2004," that presents more details on vertical or horizontal (lateral) expansions.

For more information about items discussed in this report, submit a Freedom of Information Act (FOIA) request on-line. Please be very specific in your request for information and include the site's identification number, if possible. Go to http://www.epa.state.il.us to make a FOIA request.

Closure and post-closure care period

Once a landfill has received its permitted volume of waste, it must be "closed" in accordance with an approved plan and with Illinois landfill regulations. Proper closure of a landfill includes establishing a proper grading plan to allow for precipitation to run off the landfill; constructing a final cover over the waste to minimize the amount of precipitation that can infiltrate the landfill; establishing a vegetative cover system over the final cover system to minimize erosion; and finalizing the gas and leachate management systems to ensure that gas and leachate generated in the landfill after the landfill is closed are properly managed.

After a landfill has been properly closed, it must then receive at least 30 years of post-closure care. Proper post-closure care includes maintaining the vegetative cover to ensure it does not erode; monitoring the groundwater to ensure there have been no releases due to the landfill; and removing the gas and leachate generated in the landfill to ensure that they do not have adverse impacts on the area surrounding the landfill.

Closure activities, depending on the site, may include: capping the landfill; installing monitoring devices if they are not already in place; providing topsoil, seeding, and mulching as necessary; and possibly converting the land for follow-up use. Routine post-closure care continues for 30 years after the landfill closure certification is approved and includes maintaining the surface cover; monitoring gas produced; flaring or collecting any gas; monitoring, pumping and transporting any leachate; and monitoring groundwater. Cost estimates for both closure and post-closure care must be based on an engineering estimate of the cost for a third party to perform the necessary work and maintenance. Financial assurance is also required for corrective action measures, such as remediation of groundwater contamination.

Financial Assurance Requirements

Funding for landfill closure, postclosure maintenance and corrective action must be provided by the landfill owners and operators, ensuring costs are not borne by taxpayers. Many different mechanisms are available to help landfill owners prove now that they will be able to pay later.

Financial assurance mechanisms for landfill closure and long-term care fall into three broad categories: cash-inhand, trust funds or escrow accounts; third-party insurance, including letters of credit and surety bonds; and various types of self-insurance. Self-insurance can include a financial test, a guarantee by a parent corporation or government entity, or deferred funding in the form of pledge of revenues. The state can further determine which mechanisms are allowable for publicly and privately owned landfills and how landfill owners and operators must provide accounting.

Closure and long-term cost estimates are revisited annually for active landfills. For those which closed under Part 807 regulations, review takes place every two years. Costs are updated based upon the remaining post-closure care period and adjusted for inflation. The funds available must be adequate to cover the projected costs.

For more information about Illinois regulations regarding financial assurance for landfills, contact Brian White, Bureau of Land, at 217-785-8604. ◆

How to Check Status of Bureau of Land Permit Applications on the Internet

Once the Agency receives a permit application, the Bureau of Land, Permit Section (Section), proceeds with a technical review. One of the databases available to everyone on the Internet is the Solid Waste Unit's web database search. With this database, one can determine the status of permit applications that have been submitted, and who the permit reviewer is.

A Solid Waste Unit web database search located at http://epadata.epa.state.il.us/land/solidwaste is designed to inform the public about applications submitted, or permits obtained from the Bureau of Land (BOL). The Section issues permits for the management of non-hazardous waste at landfills, transfer stations, compost, and waste storage, treatment, processing, and recovery facilities. On the search results page, the log number is linked to a brief description of the application. The main identifiers for applications are:

- 1. the official BOL name of the site
- 2. the closest city to the site
- 3. the county where the facility is located
- 4. the application's log number and
- 5. the site number: a 10-digit number that is unique to each specific facility.

Choose search method from "Active" or "Inactive" applications:

"Active" means an application is pending for the site. "Inactive" means that there are no applications currently pending, but there may be applications for which the Section has taken final action (issued, denied or withdrawn).

Further searches may be made by City, County, Log number or Site number.

For more help in using this database search, contact the BOL Permit Reviewer on call at 217-524-3300. ◆

Landfill liner study and engineering education for Illinois EPA staff

Illinois EPA's Bureau of Land, Permit Section, wrote some recommendations in January 2003 for the 92nd General Assembly in fulfillment of House Resolution 715.

"A Study of the Merits and Effectiveness of Alternate Liner Systems at Illinois Landfills" is outlined on our web site. Methodology and conclusions reached, as well as the entire report, can be accessed at www.epa.state.il.us/land/publications/#solid-waste-permits.

In addition, Illinois EPA has provided civil engineering training for its staff. Topics included landfill liquid management, landfill gas emissions, slope stability and slope failures, and geotechnical engineering analysis. These classes were taught by civil engineering professors from Clemson University, Clemson, South Carolina, and University of Illinois, Urbana.

Nonhazardous Solid Waste Management and Landfill Capacity in Illinois: 19th Annual Report (2005)

Section 4 of the Illinois Solid Waste Management Act requires the Agency to "publish a report regarding the projected disposal capacity available for solid waste in sanitary landfills. . . . Such reports shall present the data on an appropriate regional basis. . . [and] shall include an assessment of the life expectancy of each site."

This legislative mandate explains why the main body of this report is organized by seven Illinois EPA administrative regions, and why landfill capacity and life expectancy are emphasized in nearby tables and charts, and in text, tables, map symbology and landfill specification pages in the regional sections.

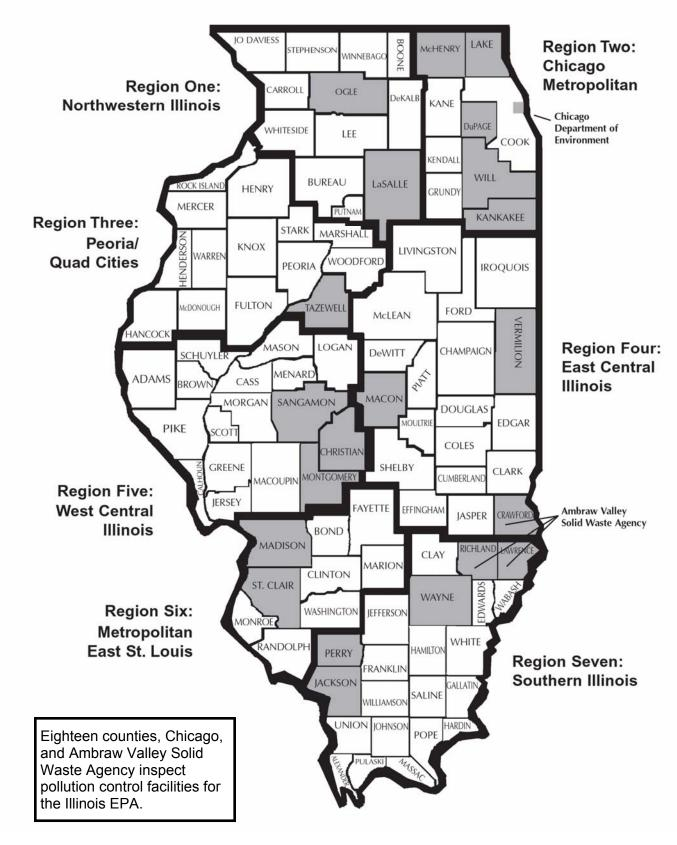
Other states which write a report similar to this are Florida, Indiana, Washington and Virginia. For more information contact Peter Gorer, Florida Dept. of Environmental Protection at 850-487-9532; Michelle Weddle, Indiana Dept. of Environmental Management at 317-233-4624; Ellen Caywood, Washington Dept. of Ecology at 206-459-6259; and John Ely, Virginia Dept. of Environmental Quality at 804-698-4249.

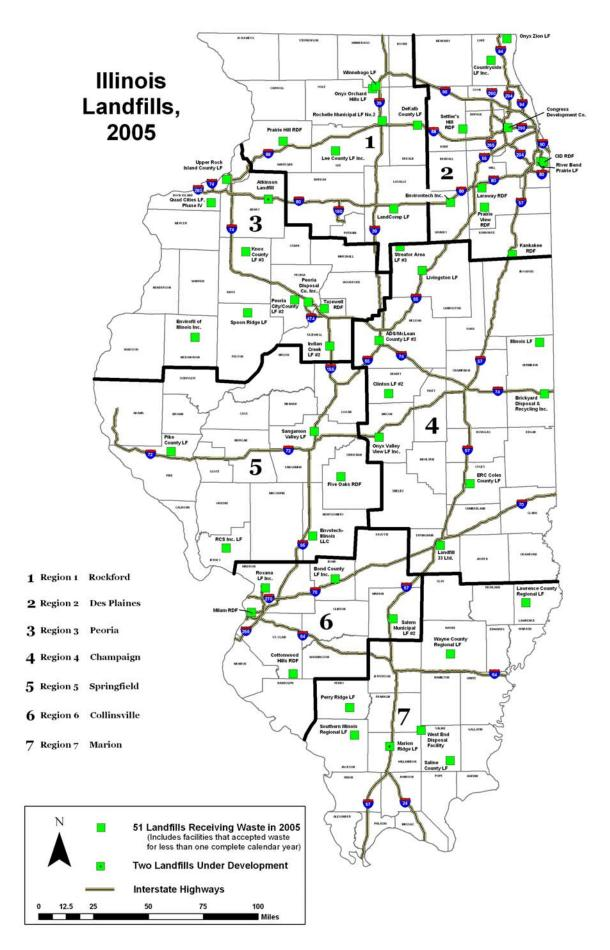
Conclusion

Our state-wide analysis of solid waste management is now concluded.

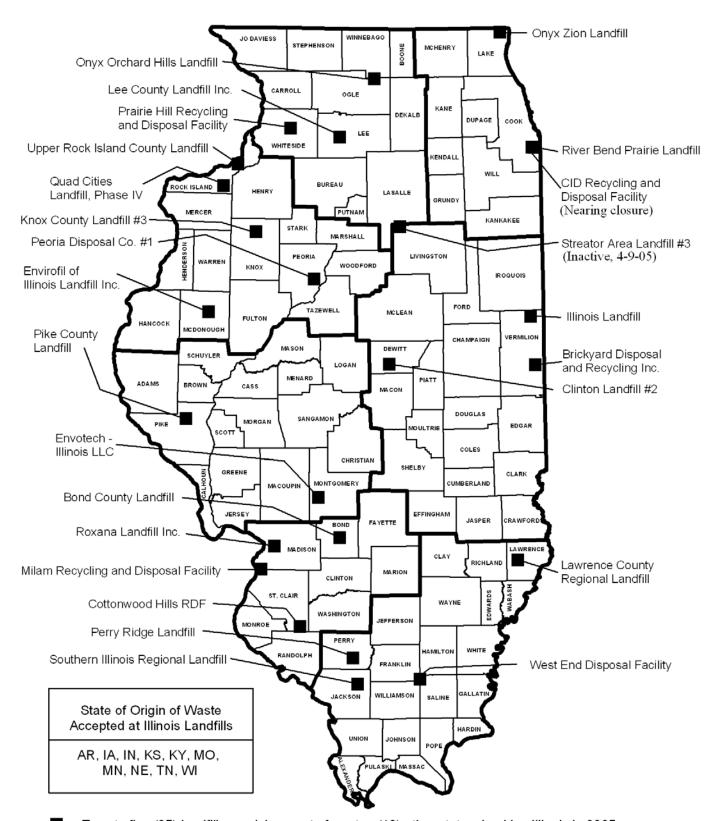
For more details about solid waste management throughout the seven Illinois EPA administrative regions of Illinois, see the body of the document on pages R1.1 through R7.17.

The Appendices also contain supporting documentation that will prove to be very useful to those interested in these facilities. ••



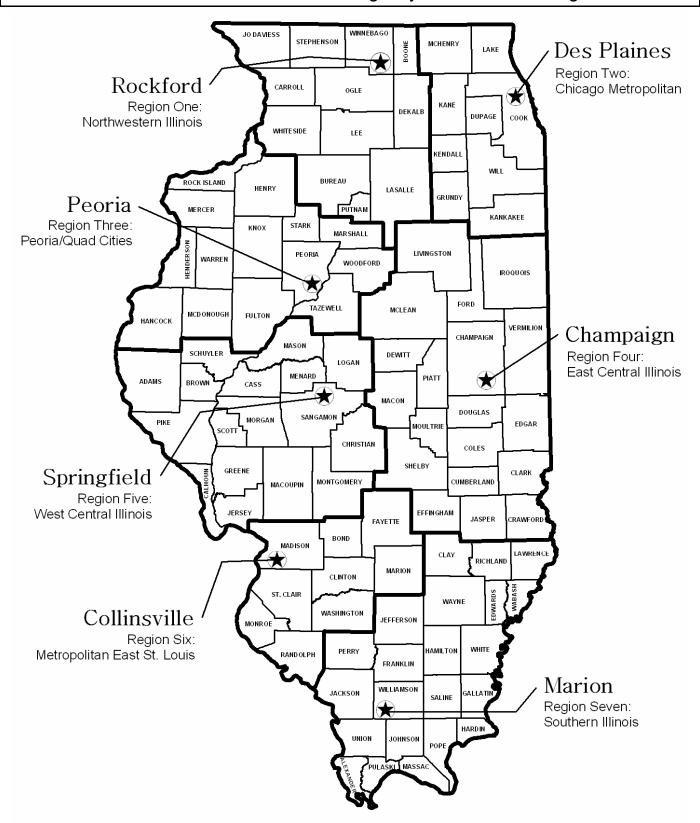


Landfills Receiving Waste from Other States in 2005



Twenty-five (25) landfills receiving waste from ten (10) other states, besides Illinois in 2005


Illinois Environmental Protection Agency Administrative Regions



Regional offices are located in Rockford, Des Plaines, Peoria, Champaign, Springfield, Collinsville and Marion

Region One: Northwestern Illinois

Landfills Transfer Stations Compost Facilities



"Pitch in! Put Waste in its Place" By Lauren Lee, student, Grower Middle School, Willowbrook (DuPage County). Winner of Illinois EPA's School Poetry, Prose and Poster Contest for 5th and 6th graders.


WO LANDFILLS IN REGION ONE SHOW UP IN THE TOP THREE rankings of all the State's landfills in terms of waste receipts for 2005. Onyx Orchard Hills Landfill, Davis Junction, ranks second in the state by accepting almost 5.1 million gate cubic yards; Lee County Landfill, Dixon, is third with 4.0 million gate cubic yards received.

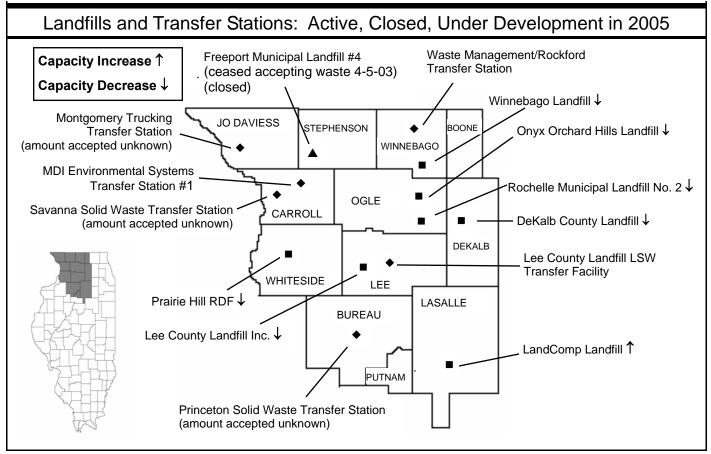
Because Cook County (County Seat: Chicago) has only two landfills left: CID RDF #3 and #4 and Congress Development Company, transfer stations in Chicago Metropolitan area have been consolidating wastes into semi trucks and transporting it to landfills in Northwestern and Central Illinois.

Region One's seven active facilities received 13 million gate cubic yards of waste in 2005 — or 642,160 gate cubic yards more than in 2004, a 5.2 percent increase.

Two landfills expand available capacity in 2004

Capacity available for waste disposal decreased 3.8 percent from 2004 to 2005, by a total of 7.4 million gate cubic yards based upon increased waste disposal in the region. Onyx Orchard Hills, Davis Junction, received approval for vertical and horizontal expansions on July 26, 2004. Winnebago Reclamation Service, Rockford, added capacity on April 27, 2004 when its permit application for vertical and horizontal expansions was approved.





Region One Solid Waste Statistics

Counties 12
Area (square miles) 7,371
Population (est.) 822,898

Landfill life expectancy
Years remaining 14 *

Landfills
Active in 2005 7

Transfer Stations
Active in 2005 6

Compost facilities
Active in 2005 5

Expansions Approved Later Airspace

Lee County Landfill Inc. 29.4 million

Capacity declined 3.8 percent as of Jan. 1, 2006

This region is second in the state, behind Peoria/Quad Cities, in remaining capacity, with a 19 percent capacity share. Onyx Orchard Hills Landfill reported almost 100.6 million gate cubic yards of space available as of Jan. 1, 2006, making it third in the state in capacity ranking on that date. Prairie Hill RDF, Morrison, with almost 44 million gate cubic yards ranks seventh in capacity remaining.

Total capacity for the Region's seven landfills, reporting on Jan. 1, 2006, was over 186.2 million gate cubic yards which means 14 years of remaining capacity for the region.

Expansions help boost the State's capacity

On July 26, 2004, Onyx Orchard Hills obtained approval for an additional 19.6 million cubic yards airspace with its 40.5 foot vertical expansion and its 76 acre horizontal expansion.

Winnebago Reclamation Services, Rockford, received a permit to expand vertically and horizontally on April 27, 2004. This expansion will add 1.8 million cubic yards of airspace for waste disposal at this landfill. Operation of south unit expansion Phase 1 was approved on Dec. 21, 2005.

Lee County Landfill, Dixon, also opened Cells 13 and 14 in September and October 2004. Vertical and horizontal expansions at this landfill were approved on June 18, 2006, but is not included in the latest capacity figure available.

Landfills: Waste Accepted 2005; Remaining Capacities Jan. 1, 2006

	Municipality	County	Waste Cu. Yds.	es Rank ¹	Capac ¹ Cu. Yds.	city Rank ²	Disp. Area Acres	Close Year
DeKalb County Landfill	DeKalb	DeKalb	320,943	30	3,067,000	35	88	2015
LandComp Landfill	Ottawa	LaSalle	728,813	21	20,231,000	13	101.5	2033
Lee County Landfill Inc. 3 *	Dixon	Lee	4,044,660	3	10,688,000	21	266.9	2014
Onyx Orchard Hills Landfill 4 *	Davis Junction	Ogle	5,097,255	2	100,629,000	3	251.1	2025
Prairie Hill RDF*	Morrison	Whiteside	1,085,842	15	43,804,000	7	226.6	2036
Rochelle Municipal Landfill No. 2	Rochelle	Ogle	324,000	29	884,000	41	61	2009
Winnebago Landfill ⁵	Rockford	Winnebago	1,358,524	13	6,912,000	27	70.2	2011
Totals			12,960,037		186,215,000			

^{*} Three landfills accepted out-of-state waste from Iowa and Wisconsin during 2005 totaling 94,854 gate cu. yds. or < 1% of the region's total.

^{*}Total remaining capacity (from table below) divided by total waste accepted. Tells how long the region may be served by local landfills at current disposal rates, barring capacity adjustments, until capacity is depleted.

¹Approved on June 18, 2006, so it was not included in the Jan. 1, 2006 capacity figure

¹ Standing among 51 landfills that accepted waste during 2005.

² Standing among 51 landfills that reported capacity as of Jan. 1, 2006.

³ Vertical and horizontal expansions approved on 6-18-06, not included in this capacity figure.

⁴ Expansions of 40.5 foot vertical and 76 ac. horizontal approved on 7-26-04.

⁵ Additional capacity of 1.8 million in-place cu. yds. permitted on 4-27-04. Operation of south unit expansion Phase 1 approved on 12-21-05.

Another expansion approved later than Jan. 1, 2006 in Lee County

Seven landfills in the Northwestern Illinois region remained open into 2005. Lee County Landfill, Dixon, received approval to expand its capacity by 29.4 million cubic yards in June 2006.

Delegated inspections in LaSalle and Ogle counties

The Illinois EPA delegated inspection authority to the LaSalle County Department of Environmental Services and Development and to the Ogle County Solid Waste Management Department. Delegation agreements authorize these agencies to conduct many of the duties that would otherwise have to be performed by the Illinois EPA field office in Rockford: investigating and enforcing suspected violations of land pollution laws and reports of open dumping, also inspecting landfills, transfer stations and compost facilities permitted through the Agency's Bureau of Land. (Inspections also include nonhazardous industrial waste landfills, or monofills, and landfills that closed prior to 2003; these facilities are not included in this report.)

Waste Mgt./Rockford dominated regional transfer station activity

An Agency survey determined Region One's transfer stations handled 125,316 gate tons of municipal waste in 2005, an amount equivalent to almost one percent of the waste landfilled in the region. Of those three voluntarily reporting, Waste Management/Rockford processed 60 percent of the regional total, and MDI Environmental Systems Transfer Station #1 accepted an additional 38 percent. Three others did not voluntarily report.

There were two inactive transfer stations in 2005. In the City of Mendota, Illinois, Waste Management temporarily closed its transfer station during the year. Rockford Landscape Waste Transfer Station was inactive during 2005.

The City of Freeport proposes to open a transfer station to replace its landfill that closed. More information about it will appear in the 2006 (20th) annual report. The City of Freeport received a permit to develop the site on December 8, 2004, but the site has not yet been permitted to operate.

Transfer Stations: Waste Handled 2005							
Municipality County Tons							
Waste Mgt./Rockford	Roscoe	Winnebago	75,400				
MDI Env. Systems TS #1	Lanark	Carroll	48,087				
Lee Co. LF LSW TF	Dixon	Lee	1,829				
Montgomery Trucking ¹	Elizabeth	JoDaviess	0				
Princeton Solid Waste ¹	Princeton	Bureau	0				
Savanna Solid Waste ¹	Savanna	Carroll	0				
Total 125,316							
Accepted an unknown amount of waste in 2005							

Questions and Complaints

Illinois EPA Region One field office personnel investigate reports of suspected illegal waste disposal, and inspect the region's landfills, transfer stations and compost facilities, except in **LaSalle and Ogle** counties, where some responsibility has been delegated to local authorities.

Questions or complaints concerning pollution control facilities, open dumping or other incidents should be directed to the office having jurisdiction over the site:

Illinois EPA, Bureau of Land 4302 N. Main St. Rockford, IL 61103 Phone: 815-987-7760

Fax: 815-987-7005

LaSalle County Department of Environmental Services and Development LaSalle County Courthouse 119 W. Madison, Room 400 Ottawa, IL 61350-5015

Phone: 815-434-8666 Fax: 815-433-9303

Ogle County Solid Waste Management Department 909 W. Pines Road Oregon, IL 61061-9067 Phone: 815-732-4020

Fax: 815-732-3709

Municipal Waste Management Plans

The Solid Waste Planning and Recycling Act requires all Illinois counties and the city of Chicago to develop, adopt and implement 20-year municipal waste management plans.

Plans include programs and recommendations to achieve solid waste management goals, which typically include waste reduction, recycling, incineration and landfilling as program options.

The law requires each plan to include a program designed to recycle 15 percent of municipal waste by the end of the third year of the program and 25 percent of municipal waste by the end of the fifth year (1996), depending upon the availability of markets.

Every five years, each plan must identify changes in planning areas, evaluate progress in plan implementation and, if necessary, revise plan recommendations and goals. The county also has the option of updating its solid waste generation rate. The plan is then submitted to the Illinois EPA for review and comment.

Five year plan updates have been adopted by all counties in Region One.

Ten year plan updates have also been adopted by DeKalb, LaSalle, Lee, Ogle, Putnam, Stephenson, Whiteside and Winnebago counties.

Questions concerning these plans and their availability should be directed to the appropriate local administrators listed in Appendix K of this report.

Details concerning Region One landfills, transfer stations and compost facilities follow on pages R1.5 through R1.23.

Rockford Composting/Cherry Valley leads in composting

Region One's five active compost facilities reported processing more than 37,179 gate tons of landscape waste in 2005. The two sites: Rockford Composting, Cherry Valley, (ranked sixth in the state) processed 62 percent of the region's total. Freeport Municipal Landfill #4 Compost Facility was certified closed on Jan. 9, 2004.

Compost Facilities: Waste Accepted 2005					
	Municipality	County	Tons		
Rockford Composting	Cherry Valley	Winnebago	23,104		
DeKalb County Landfill 1	DeKalb	DeKalb	9,961		
Rockford Composting	Rockford	Winnebago	1,688		
States Land Improve.	Ottawa	LaSalle	1,530		
Peru Municipal Landfill #2	Peru	LaSalle	896		
Total			37,179		
¹ Permit renewed on 3-22-06					

Average regional recycling rate remains healthy

The Agency does not regulate recycling, nor is the Agency required to obtain statistics. Nevertheless, as a public service, the Agency sought this information from county recycling coordinators, who reported recycling rates ranging from 3.0 to 54.6 percent.

Region One's overall recycling rate of 25 percent is a multi-year average. Seven counties did not report new data in 2005. Rankings were not made, as recycling goals are subject to markets for the recyclable materials.

Municipal Waste Recycled					
County	Estimated Population	Waste Ge Tons	nerated PCD	Waste R	Recycled Percent
Boone	48,229	36,967	4.2	8,946	24.2
Bureau	35,503	22,030	3.4	2,678	12.2
Carroll ¹	16,941	10,231	3.3	2,194	21.4
DeKalb	93,089	127,379	7.5	69,599	54.6
JoDaviess ¹	21,678	12,697	3.2	1,425	11.2
LaSalle	110,000	175,880	8.8	49,205	28.0
Lee	36,063	32,906	5.0	8,374	25.4
Ogle	54,290	41,613	4.2	14,162	34.0
Putnam ¹	6,086	4,332	3.9	639	14.8
Stephenson ¹	48,979	49,163	5.5	2,190	4.5
Whiteside	60,186	42,763	3.9	1,303	3.0
Winnebago	291,854	339,820	6.4	63,600	18.7
Totals	822,898	895,781	6.0	224,315	25.0% ²
1 Has residential regulating ardinance					

Has residential recycling ordinance.

² Regional average

DeKalb County Landfill County DeKalb Municipality DeKalb Location 18370 Somonauk Road **Location** 815-758-6906 Mon.-Fri.: 6:30 a.m. - 5 p.m.; Sat.: 6:30 a.m. - noon Hours of operation Waste accepted Municipal, nonhazardous special* Tipping fee \$44.75 per ton Owner Waste Management of Illinois Inc.** Waste Management of Illinois Inc.** Operator *Generated within county; does not accept out-of-county waste. **Facility Facts** 0378020001 **Identification number** 5,660,000 Design capacity, cu.yds. Total permitted landfill area, acres 245 Permitted disposal area, acres 88 945 Highest permitted elevation, feet (msl) Leachate monitoring stations 5 27 **Groundwater monitoring wells** Methane collection system Yes Years remaining, estimated by landfill 10 1958 - 2015 Date/year to open -- Date/year to close

Waste Received: 2003, 2004, 2005

	TOTAL WASTE ACCEPTED		OUT-OF-STATE WASTE ACCEPTED			
	gate cu. yds	tons	tons/day	gate cu/yds.	tons	% of total
2003	274,838	83,284	320	0	0	0
2004	320,041	96,982	373	0	0	0
2005	320,943	97,255	374	0	0	0
2003 State	e of Origin: Illinois only	2004 State of	f Origin: Illinois only	2005 State of C	Origin: Illinois only	

Remaining Capacities: Jan. 1, 2005 and Jan. 1, 2006					
2005 certified gate cu. yds. (tons)	3,322,000	(1,007,000)			
2006 certified gate cu. yds. (tons)	3,067,000	(929,000)			

Audits and Inspections		
Solid Waste Mgt. Fees paid in 2005	\$167,798	
Facility inspected by	Illinois EPA, Rockford Regional Office	

Contacts

OwnerOperatorWaste Management of Illinois Inc.**Waste Management of Illinois Inc.**18370 Somonauk Road18370 Somonauk RoadDeKalb, IL 60115-8738DeKalb, IL 60115-8738Contact: Mike WiersemaContact: Mike Wiersema☎ 815-758-6906☎ 815-758-6906

Permit Mod. #50 dated 2-8-06 opened a 3.2 acre area named Phase 2B

^{**}A subsidiary of Waste Management of IL & Waste Management Inc. Midwest, 1001 Fannin, Suite 4000, Houston, TX 77002, 713-512-6200. Regional Office: Waste Management of Illinois Inc., 1411 Opus Place, Suite 400, Downers Grove, IL 60515, 630-724-8400.

Freeport Municipal Landfill #4 (Closed)

County	Stephenson
Municipality	Freeport
Location	2133 S. Walnut Road
Location 2	N/A
Hours of operation	N/A
Waste accepted	N/A*
Tipping fee	N/A
Owner	City of Freeport
Operator	City of Freeport

*Ceased accepting waste 4-5-03.

Facility Facts

Identification number	1770200015
Design capacity, cu.yds.	1,302,907
Total permitted landfill area, acres	33
Permitted disposal area, acres	17
Highest permitted elevation, feet (msl)	855
Leachate monitoring stations	2
Groundwater monitoring wells	9
Methane collection system	None
Years remaining, estimated by landfill	0
Date/year to open Date/year to close	1987 - 4-5-03
1005 201 LEM HO 1 (20 02 11 125 000 11);	1 1 0 1 1 1 1011 1 1 1 1 1 1

1995-281-LFM #9 approved 6-28-02 allowed 25,000 additional cu. yds. of trash to be landfilled. Extension to complete closure activities approved 4-3-06, Mod. #15.

Waste Received: 2003, 2004, 2005

	TOTAL WASTE ACCEPTED		OUT-OF-STATE WASTE ACCEPTED			
	gate cu. yds	tons	tons/day	gate cu/yds.	tons	% of total
2003	17,048	5,166	20	0	0	0
2004	0	0	0	0	0	0
2005	0	0	0	0	0	0
2003 State	of Origin: Illinois only	2004 State of	f Origin: N/A	2005 State of Origin: N	N/A	

Remaining Capacities: Jan. 1, 2005 and Jan. 1, 2006

2005 certified gate cu. yds. (tons)	0	(0)
2006 certified gate cu. yds. (tons)	0	(0)

Audits and Inspections

Solid Waste Mgt. Fees paid in 2005	N/A
Facility inspected by	Illinois EPA, Rockford Regional Office

Contacts

Owner

City of Freeport 230 W. Stephenson St. Freeport, IL 61032 Contact: Shelly R. Griswold

2 815-235-8221

Operator

City of Freeport 230 W. Stephenson St. Freeport, IL 61032 Contact: Shelly R. Griswold

2 815-235-8221

Land	Comp Landfill					
			County Las	Salle		
		Mı	· · · · · · · · · · · · · · · · · · ·	awa		
				10 E. 13th Road		
		Le	ocation 🖀 815	815-434-1808		
		Hours of	operation Mo	MonFri.: 6 a.m 5 p.m.; Sat.: 6 a.m 11:30 a.m.		
		Waste		Municipal, nonhazardous special		
		T		per ton		
				ndComp Corp.**		
			Operator Lar	ndComp Corp.		
			Facility F	acts		
		Identificatio	on number 099	00808103		
		Design capaci	ty, cu.yds. 13,	398,000		
Total permitted landfill area, acres			rea, acres 188	188		
Permitted disposal area, acres			rea, acres 101	101.5		
Highest permitted elevation, feet (msl)			680			
Leachate monitoring stations			ng stations 13			
	Ground	water monito	oring wells 38			
	Me	thane collecti	ion system Gas	s-to-Energy (designed	and operating)	
	Years remainii	ng, estimated	by landfill 28			
	Date/year to op	oen Date/ye	ar to close 11-	6-98 - 2033		
		Wast	e Received: 20	03, 2004, 2005		
	TOTAL W	ASTE ACCE			ATE WASTE AC	CEPTED
	gate cu. yds	tons	tons/day	gate cu/yds.	tons	% of total
2003	740,227	224,311	863	0	0	0
2004	780,344	236,468	909	0	0	0
2005	728,813	220,852	849	0	0	0
	e of Origin: Illinois only		of Origin: Illinois	-	Origin: Illinois only	

Remaining Capacities:	Jan. 1, 2005 and Jan. 1, 200)6
2005 certified gate cu. yds. (tons)	19,938,000	(6,042,000)
2006 certified gate cu. yds. (tons)	20,231,000	(6,131,000)

Audits and Inspections			
Solid Waste Mgt. Fees paid in 2005 \$313,428			
Facility inspected by Illinois EPA, Rockford Regional Office & LaSalle Co. Dept.			
Environmental Services & Development			

Contacts

OwnerOperatorLandComp Corp.**LandComp Corp.13701 S. Kostner Ave.P.O. Box 520Crestwood, IL 60445Ottawa, IL 61350Contact: M. Khalid UmerContact: Mark Dykema☎ 708-385-8252☎ 815-434-1808

^{**}A subsidiary of Allied Waste Industries Inc., 6969 E. Mayo Boulevard, Scottsdale, AZ 85260, 480-627-2700.

Lee County Landfill Inc.

County	Lee
Municipality	Dixon
Location	1214 S. Bataan Road
Location 2	815-288-4607
Hours of operation	MonSat.: 6 a.m 6 p.m.
Waste accepted	Municipal, nonhazardous special
Tipping fee	\$36 per ton
Owner	Lee County Landfill Inc.**
Operator	Lee County Landfill Inc.**

Facility Facts				
Identification number	1030205110			
Design capacity, cu.yds.	47,900,000			
Total permitted landfill area, acres	434.9			
Permitted disposal area, acres	266.9			
Highest permitted elevation, feet (msl)	947			
Leachate monitoring stations	5			

Groundwater monitoring wells

Methane collection system

Active System

Years remaining, estimated by landfill 19
Date/year to open -- Date/year to close 11-11-98 - 2014*

*Cell #11 & #12 opened on 10-29-03 and 11-21-03. Mod. #42 & #50 approves operation of part of the leachate recirculation system. Mod. #43 & #46 approves operation of a 7.584 acre Cell 13 on 9-21-04 and 6.748 acre Cell 14 on 10-28-04. Mod. #53 approves opening of 7.569 acre Cell 15 on 9-21-05. Mod. #57 approved a vertical expansion of 78 feet and horizontal expansion 29.4 million cu. yds (125 ac.) on 6-8-06, adding 16 to 19 years of landfill life.

Waste Received: 2003, 2004, 2005

	TOTAL WASTE ACCEPTED			OUT-OF-ST	OUT-OF-STATE WASTE ACCEPTED		
	gate cu. yds	tons	tons/day	gate cu/yds.	tons	% of total	
2003	4,337,507	1,314,396	5,055	60,908	18,457	1	
2004	4,025,263	1,219,777	4,691	15,813	4,792	< 1	
2005	4,044,660	1,225,655	4,714	142	43	< 1	
2003 State	of Origin: Illinois, I	owa 2004 State of	of Origin: Illinois, Io	wa 2005 State o	f Origin: Illinois, Iov	wa	

Remaining Capacities: Jan. 1, 2005 and Jan. 1, 2006

2005 certified gate cu. yds. (tons)	13,744,000	(4,165,000)
2006 certified gate cu. yds. (tons)	10,688,000	(3,239,000)

Audits and Inspections

Solid Waste Mgt. Fees paid in 2005	\$2,115,293
Facility inspected by	Illinois EPA, Rockford Regional Office

Contacts

Owner Lee County Landfill Inc.**

13701 S. Kostner Ave. Crestwood, IL 60445 Contact: M. Khalid Umer ☎ 708-385-8252

Operator

Lee County Landfill Inc.**
1214 S. Bataan Road
Dixon, IL 61021
Contact: David Geier

\$\mathbb{2}\$ 815-288-4607

^{**}A subsidiary of Allied Waste Industries Inc., 6969 E. Mayo Boulevard, Scottsdale, AZ 85260, 480-627-2700.

Onyx Orchard Hills Landfill

County	Ogle
Municipality	Davis Junction
Location	8290 Highway 251
Location 2	815-874-9000
Hours of operation	MonFri.: 4:30 a.m 7 p.m.; Sat.: 4:30 a.m 1 p.m.
Waste accepted	Municipal, nonhazardous special
Tipping fee	\$47.50 per ton
Owner	Onyx Orchard Hills Landfill Inc.**
Operator	Onyx Orchard Hills Landfill Inc.**

Facility Facts

Pacinty Pacts				
Identification number	1410175005			
Design capacity, cu.yds.	45,369,400			
Total permitted landfill area, acres	446.32			
Permitted disposal area, acres	251.1*			
Highest permitted elevation, feet (msl)	922			
Leachate monitoring stations	9			
Groundwater monitoring wells	25			
Methane collection system	Active			
Years remaining, estimated by landfill	20			
Date/year to open Date/year to close	1-13-98 - 2025			
* 1 1 1 1 1 1 1 1 1 1	1 : (: 1 040 5 0 11 : : 1 : : : : : : : : : : : : : :			

^{*}Mod. #26 approved on 7-26-04 an additional 19,628,655 cu. yds. air space (vertical of 40.5 ft. and horizontal expansion of 76 acres). Phase IV, Module 1 (18 acres) opened 1-31-03. On 9-21-04 & 4-8-05 parts of the leachate recirculation system were approved. Phase V, Module 1 (13 acres) opened 4-8-05. Mod. #32 approves construction for gas collection and leachate recirculation system on 7-12-05. Mod. #36 approved Phase V, Module 2 (9.3 acres) on 12-16-05.

Waste Received: 2003, 2004, 2005

	TOTAL WASTE ACCEPTED			OUT-OF-STATE WASTE ACCEPTED		
	gate cu. yds	tons	tons/day	gate cu/yds.	tons	% of total
2003	4,928,362	1,493,443	5,744	3,294	998	< 1
2004	4,721,672	1,430,810	5,503	277	84	< 1
2005	5,097,255	1,544,623	5,941	55	17	< 1

2003 State of Origin: Illinois, Wisconsin (Tons per day and year reported differently by operator) 2004 State of Origin: Illinois, Wisconsin 2005 State of Origin: Illinois, Wisconsin

Remaining Capacities: Jan. 1, 2005 and Jan. 1, 2006

2005 certified gate cu. yds. (tons)	102,387,000	(31,026,000)
2006 certified gate cu. yds. (tons)	100,629,000	(30,494,000)

Audits and Inspections

Solid Waste Mgt. Fees	paid in 2005	\$2,090,210	

Facility inspected by Illinois EPA, Rockford Regional Office & Ogle County Solid Waste Management Department

Contacts

Owner Operator

Onyx Orchard Hills Landfill Inc.**
8290 Highway 251 South
Davis Junction, IL 61020
Contact: Chris Peters
815-874-9000

Onyx Orchard Hills Landfill Inc.**
8290 Highway 251 South
Davis Junction, IL 61020
Contact: Chris Peters
815-874-9000

^{**}An affiliate of Onyx Waste Services, 125 S. 84th St., Suite 200, Milwaukee, WI 53214, 414-479-7800 and a subsidiary of Onyx North America, 1605 Main St., Ste. 904, Sarasota, FL 34236, 941-953-9111 and Veolia Environnement, France.

Prairie Hill Recycling and Disposal Facility

County	Whiteside
Municipality	Morrison
Location	18762 Lincoln Road
Location 2	815-772-7308
Hours of operation	MonFri.: 6 a.m 4 p.m.; Sat.: 6 a.m noon
Waste accepted	Municipal, declassified special streams
Tipping fee	\$19 per ton
Owner	Whiteside County
Operator	Waste Management of Illinois Inc.**

Facility Facts

Tacin	ny Pacis
Identification number	1950350014
Design capacity, cu.yds.	28,300,000
Total permitted landfill area, acres	423
Permitted disposal area, acres	226.6
Highest permitted elevation, feet (msl)	877
Leachate monitoring stations	12
Groundwater monitoring wells	41
Methane collection system	None
Years remaining, estimated by landfill	30*
Date/year to open Date/year to close	8-26-96 - 2036
10 110 07 17 1 101	26 1 100

^{*}On 1-13-05 Mod. #34 approved leachate recirculation procedures. Mod. #38 approved Phase 5, Cell 1 South (8.5 ac.) on 12-28-05

Waste Received: 2003, 2004, 2005

TOTAL WASTE ACCEPTED		OUT-OF-STATE WASTE ACCEPTED		PTED		
	gate cu. yds	tons	tons/day g	gate cu/yds.	tons	% of total
2003	900,600	272,909	1,050	54,380	16,479	6
2004	1,100,359	333,442	1,282	72,854	22,077	7
2005	1,085,842	329,043	1,266	94,657	28,684	9
2003 State	e of Origin: Illinois, Iowa	2004 State	of Origin: Illinois, Iowa	2005 State o	of Origin: Illinois, Iow	a

Remaining Capacities: Jan. 1, 2005 and Jan. 1, 2006

2005 certified gate cu. yds. (tons)	44,930,000	(13,615,000)	
2006 certified gate cu. yds. (tons)	43,804,000	(13,274,000)	

Audits and Inspections

Solid W	/aste Mgt. I	ees paid in	2005	\$555,097

Facility inspected by Illinois EPA, Rockford Regional Office

Contacts

Owner Operator

Whiteside County Whiteside County Courthouse, 200 E. Knox St.

Morrison, IL 61270 Contact: Peter Petrowsky ☎ 815-772-7651 Waste Management of Illinois Inc.**

18762 Lincoln Road Morrison, IL 61270 Contact: Ian Johnson ☎ 630-232-7664

^{**}A subsidiary of Waste Management of IL & Waste Management Inc. Midwest, 1001 Fannin, Suite 4000, Houston, TX 77002, 713-512-6200. Regional Office: Waste Management of Illinois Inc., 1411 Opus Place, Suite 400, Downers Grove, IL 60515, 630-724-8400.

				Ogle			
		J .			<u> </u>		
	* *				ılford Road		
				815-384			
			MonSa	t.: 6 a.m 6 p.m.			
		Waste	accepted	Municip	al, nonhazardous	special	
		Tij	pping fee	\$45 per t			
			Owner	City of F			
		(Operator	Rochelle	Waste Disposal I	LLC	
			Facilit	ty Facts			
		Identification		1418030	020		
]	Design capacity	y, cu.yds.	1,827,90	0		
	Total permi	tted landfill ar	ea, acres	80.6			
Permitted disposal area, acres			61				
Highest permitted elevation, feet (msl)				876			
Leachate monitoring stations				6			
Groundwater monitoring wells			14				
Methane collection system			Flares				
Years remaining, estimated by landfill			3				
Date/year to open Date/year to close			r to close	6-30-72	- 2009		
ermit rene	wed 2-28-03.						
		Waste	Received:	2003, 2	2004, 2005		
	TOTAL W	ASTE ACCEP		_	OUT-OF-ST	ATE WASTE AC	
	gate cu. yds	tons	tons/da	y	gate cu/yds.	tons	% of total
003	327,000	99,091	381		0	0	0
004	348,000	105,455	406		0	0	0
005	324,000	98,182	378		0	0	0
003 State	of Origin: Illinois only	2004 State of	f Origin: Illin	nois only	2005 State of C	rigin: Illinois on	ly
	Ren	naining Cap	acities: Ja	an. 1, 20	05 and Jan. 1	2006	
2005 certified gate cu. yds. (tons)			ds. (tons)		1,013,000	(3	07,000)
2006 certified gate cu. yds. (tons)			ds. (tons)		884,000	(2	68,000)
			Audits and	Inspect	tions		

Audits and Inspections		
Solid Waste Mgt. Fees paid in 2005 \$52,630		
Facility inspected by Illinois EPA, Rockford Regional Office & Ogle Count Waste Management Department		

Contacts

Owner

City of Rochelle 420 N. 6th St. (6th St. & 5th Ave.)

Rochelle, IL 61068 Contact: Dennis Sims **2** 815-561-2000

Operator

Rochelle Waste Disposal LLC
1161 Hwy. 251 South, P.O. Box 268
Rochelle, IL 61068
Contact: Clyde Gelderloos

\$\mathbb{\textit{315}} 815-562-4134

Winnebago La	andfill
--------------	---------

County	Winnebago
Municipality	Rockford
Location	8403 Lindenwood Road
Location 2	815-874-4806
Hours of operation	MonFri.: 5 a.m 7 p.m.; Sat.: 7 a.m 5 p.m.
Waste accepted	Municipal, nonhazardous special
Tipping fee	\$60 per ton
Owner	Winnebago Reclamation Service Inc.
Operator	Winnebago Reclamation Service Inc.

Facility I	acts
------------	------

racinty racts		
Identification number	2018080001	
Design capacity, cu.yds.	21,012,300*	
Total permitted landfill area, acres	235	
Permitted disposal area, acres	42.7 (northern); 27.5 (southern) = 70.2	
Highest permitted elevation, feet (msl)	865 (northern); 846 (southern)	
Leachate monitoring stations	6	
Groundwater monitoring wells	45	
Methane collection system	Gas-to-Energy (operating)	
Years remaining, estimated by landfill	5.1	
Date/year to open Date/year to close	4-30-72 - 2011	
*A 11'4' 1 '4 C 1 700 040 1	4.27.04 11; 6; 6; 1;6 (2012) 31	

^{*}Additional capacity of 1,798,840 in-place cu. yds. permitted on 4-27-04, adding five more years of site life (2012). Name changed on 9-28-05 from Winnebago Reclamation Service. Mod. #30 approved operation of its south unit expansion Phase 1 (7.2 acres) on 12-21-05.

Waste Received: 2003, 2004, 2005

	TOTAL W	TOTAL WASTE ACCEPTED		OUT-OF-STATE WASTE ACCEPTED		
	gate cu. yds	tons	tons/day	gate cu/yds.	tons	% of total
2003	1,106,058	335,169	1,289	0	0	0
2004	1,022,198	309,757	1,191	0	0	0
2005	1,358,524	411,674	1,583	0	0	0
2003 State	e of Origin: Illinois only	2004 State o	f Origin: Illinois only	2005 State of C	Origin: Illinois only	

Remaining Capacities: Jan. 1, 2005 and Jan. 1, 2006

2005 certified gate cu. yds. (tons)	8,279,000	(2,509,000)
2006 certified gate cu. yds. (tons)	6,912,000	(2,095,000)

Audits and Inspections

Solid Waste Mgt. Fees paid in 2005	\$516,552
Facility inspected by	Illinois EPA, Rockford Regional Office

Contacts

Owner

Winnebago Reclamation Service Inc. 4920 Forest Hills Road Loves Park, IL 61111 Contact: Tom Hilbert

2 815-381-5646

Operator

Winnebago Reclamation Service Inc.

4920 Forest Hills Road Loves Park, IL 61111 Contact: Tom Hilbert ☎ 815-381-5646

Lee Co. Landfill LSW Transfer Facility (Active)

County	Lee
Municipality	Dixon
Location	1214 S. Bataan Road
Location T	815-288-4607
Hours of operation	MonSat.: 24 hours per day
Waste accepted	Landscape waste only
Tipping fee	\$40/ton
Owner	Lee County Landfill Inc.**
Operator	Lee County Landfill Inc.**

Facility Facts

Io	dentification number	1030205110
	Opened, year	2002
	Facility acreage	N/A

Waste Received: 2003, 2004, 2005

	Tons per year	Tons per day (average)
2003	1,073	4
2004	1,753	6
2005	1,829	7

Inspections

Facility inspected by Illinois EPA, Rockford Regional Office

Contacts

Owner Operator

Lee County Landfill Inc.**Lee County Landfill Inc.**Allied Waste Industries Inc.David Geier13832 S. Kostner Ave.1214 S. Bataan RoadCrestwood, IL 60445Dixon, IL 61021☎ 708-824-3060☎ 815-288-4607

^{**}A subsidiary of Allied Waste Industries Inc., 6969 E. Mayo Boulevard, Scottsdale, AZ 85260, 480-627-2700.

MDI Environmental Systems	Transfer Station #1 (Active)
	Transici Station // I (/Ictive)

Carroll
Lanark
30687 Rte. 52 & 64
815-938-3602
MonFri.: 6 a.m 6 p.m.; Sat.: 6 a.m 4 p.m.
Municipal, recyclables
\$55/ton
Moring Disposal Inc.
MDI Environmental Systems

Facility Facts

Identification number	0150100001
Opened, year	1994
Facility acreage	5

Waste Received: 2003, 2004, 2005

	Tons per year	Tons per day (average)
2003	49,000	190
2004	45,367	176
2005	48,087	185

Inspections

Facility inspected by Illinois EPA, Rockford Regional Office

2 815-493-6331

Contacts

Owner	Operator

Moring Disposal Inc.

Larry Moring

Dennis R. Pate

306 E. Main, P.O. Box 158

Forreston, IL 61030

MDI Environmental Systems

Dennis R. Pate

306 E. Main, P.O. Box 158

Forreston, IL 61030

2 815-938-3602

Montgomery Trucking (Activ	e)	
	County	JoDaviess

County	JoDaviess
Municipality	Elizabeth
Location	Route 20 West
Location 2	815-777-0672
Hours of operation	MonFri.: 8 a.m 3 p.m.; Sat.: 8 a.m11 a.m.
Waste accepted	Municipal, recyclables
Tipping fee	N/A
Owner	Montgomery Trucking
Operator	Montgomery Trucking

Facility Facts

Identification number	0850155009
Opened, year	1997
Facility acreage	1.32

Waste Received: 2003, 2004, 2005

	Tons per year	Tons per day (average)
2003	0	0
2004	0	0
2005	0	0

Tons per year and average tons per day are unknown.

Inspections

Facility inspected by Illinois EPA, Rockford Regional Office

Contacts

Owner Operator

Montgomery Trucking Gordy Montgomery 929 Fulton St., P.O. Box 6081 Galena, IL 61036

2 815-777-0672

Montgomery Trucking Gordy Montgomery 929 Fulton St., P.O. Box 6081

2 815-777-0672

Galena, IL 61036

Princeton Solid Waste Transfer Station (Active)

County	Bureau
Municipality	Princeton
Location	101 Peggy Lane
Location 2	815-875-1682
Hours of operation	MonSat.: 5 a.m 5 p.m.
Waste accepted	Municipal, recyclables
Tipping fee	N/A
Owner	City of Princeton
Operator	Dean's Transfer Services Inc.**

Facility Facts

Identification number	0110850012
Opened, year	1993
Facility acreage	5

Waste Received: 2003, 2004, 2005

	Tons per year	Tons per day (average)
2003	19,781	72
2004	30,879	113
2005	0	0

Tons per year and average tons per day are unknown.

Inspections

Facility inspected by Illinois EPA, Rockford Regional Office

Contacts

Owner

City of Princeton Steve Wright 2 S. Main St. Princeton, IL 61356 \$\mathbb{T}\$ 815-875-2631

**New operator for 2004.

Operator

Dean's Transfer Services Inc. Steve Schmitt 1922 Park Ave. West Princeton, IL 61356 ☎ 815-875-2293

	County	Carroll
	Municipality	Savanna
	Location	Chamber of Commerce Industrial Park, Portland Avenue
	Location 🖀	815-273-2251
	Hours of operation	TueWed.: 8 a.m 2 p.m.; Sat.: 8 a.m noon
	Waste accepted	Municipal, landscape waste, recyclables
	Tipping fee	N/A
	Owner	City of Savanna City of Savanna
	Operator	City of Savanna
	Facil	ity Facts
	Identification number	0150250005
	Opened, year	1990
	Facility acreage	1
	Waste Received	1: 2003, 2004, 2005
	Tons per year	Tons per day (average)
2003	0	0
2004	0	0
2005	0	0
Tons per year and ave	erage tons per day are unknown.	
- F- J		
F	Insp	pections
	Insp	Illinois EPA, Rockford Regional Office
	Facility inspected by	
Owner	Facility inspected by	Illinois EPA, Rockford Regional Office
	Facility inspected by	Illinois EPA, Rockford Regional Office ntacts
Owner City of Savanna	Facility inspected by	Illinois EPA, Rockford Regional Office ntacts Operator
Owner	Facility inspected by	Illinois EPA, Rockford Regional Office ntacts Operator City of Savanna
Owner City of Savanna Timothy Schoenig	Facility inspected by	Illinois EPA, Rockford Regional Office ntacts Operator City of Savanna Timothy Schoenig

Waste Management/Rockford Transfer Station (Active)

County	Winnebago
Municipality	Roscoe
Location	13125 N. Second St.
Location T	815-389-6180
Hours of operation	MonSat.: 4 a.m 10 p.m.
Waste accepted	Municipal, landscape waste
Tipping fee	N/A
Owner	Waste Management of Wisconsin Inc.**
Operator	Waste Management of Rockford**

Facility Facts

Identification number	2010400008
Opened, year	1984
Facility acreage	N/A

Waste Received: 2003, 2004, 2005

	Tons per year	Tons per day (average)
2003	76,362	294
2004	78,520	302
2005	75,400	290

Inspections

Facility inspected by Illinois EPA, Rockford Regional Office

Contacts

Owner Operator

Waste Management of Wisconsin Inc.**Waste Management of Rockford**Richard L. AnceletGregory KaminskiWest 124 North, 8925 Boundary Road13125 N. 2nd St., P.O. Box 359Menomonee Falls, WI 53051Roscoe, IL 61073☎ 262-251-4000☎ 815-389-6180

^{**}A subsidiary of Waste Management Inc. Midwest, 1001 Fannin, Suite 4000, Houston, TX 77002, 713-512-6200.

Count	y DeKalb	
Municipalit		
Locatio		
Location 1		
Hours of operatio		
Waste Accepte		
Owne		
Operato *Maximum amounts accepted 80,000 cu. yds. per year.	or waste wanagement of	minois inc.
1 1 1	acility Facts	
Identification number	-	
Date/Year Open - Date/Year Close		
Permit Expire		
		Dagional Office
*Permit renewed 3-22-06	y Illinois EPA, Rockford	Regional Office
Landscape Waste Recei	ved (cu. vds): 2003, 200	04 & 2005
Grass	Leaves	Brush
cu. vds.	cu. yds.	cu. yds.
2003 0	0	0
2004 0	0	0
2005 0	0	0
*Records did not itemize landscape waste components.		
Total Landscape Waste F	Received (tons): 2003, 2	004 & 2005
2003 tons per yea	· · · · · · · · · · · · · · · · · · ·	3,410
2004 tons per yea	nr 10),598
2005 tons per yea	ır 9	9,961
2005 Amounts	Used/Sold (cubic yards	
	Composted	Chipped/Shredded
Land Reclamation	0	0
Daily Landfill Cover	0	0
Final Landfill Cover	0	0
Landscaping	0	0
Land Application at Agronomic Rates	0	0
Other	11,732	0
TOTAL	11,732	0
	11,/32	0
Other means used by off-site customers	Contacts	
Owner	Operator	
	•	1'' T ψψ
Waste Management of Illinois Inc.**	Waste Management of Il	linois inc.**
Mike Wiersema 18370 Somonauk Road	Mike Wiersema 18370 Somonauk Road	
103/0 SUHIUHauk Kuau	DeKalb, IL 60115-8738	2
DeKalb, IL 60115-8738		

	unicipal Landfill #2 Compo	ntv LaSalle	
	Municipali	- 3	
	Locati	U .	k Road
	Location		
	Hours of operati	on MonFri.: 7 a.m 4 p.:	m.
	Waste Accept		
	Own	3	
	Operat	cor City of Peru	
	F	acility Facts	
	Identification numb	oer 0990850002	
	Date/Year Open - Date/Year Clos	ed 6-1-90 -	
	Permit Expir	res 4-1-08*	
	Facility Inspected	By Illinois EPA, Rockford	Regional Office & LaSalle County mental Services & Development
*Permit rene	wed for additional five years on 5-12-03.		
		eived (cu. yds): 2003, 200	
	Grass	Leaves	Brush
2003	cu. yds. 2,015	cu. yds. 1,880	cu. yds.
2003	1,549	1,952	416
400 4		1.9.12	
2005			
	1,092	1,654	512
	1,092 ards of wood chips converted at 500 lbs. per	1,654 cu. yd.	512
	1,092 ards of wood chips converted at 500 lbs. per Total Landscape Waste	1,654 cu. yd. Received (tons): 2003, 2 0	512 004 & 2005
	1,092 ards of wood chips converted at 500 lbs. per Total Landscape Waste 2003 tons per ye	1,654 cu. yd. Received (tons): 2003, 2 0 car	512 004 & 2005 ,279
	1,092 ards of wood chips converted at 500 lbs. per Total Landscape Waste 2003 tons per ye 2004 tons per ye	1,654 cu. yd. Received (tons): 2003, 20 car 1	512 004 & 2005 ,279 ,114
	1,092 ards of wood chips converted at 500 lbs. per Total Landscape Waste 2003 tons per ye	1,654 cu. yd. Received (tons): 2003, 20 car 1	512 004 & 2005 ,279
	1,092 ards of wood chips converted at 500 lbs. per of the second	1,654 cu. yd. Received (tons): 2003, 20 car 1	512 004 & 2005 ,279 ,114 896
	1,092 ards of wood chips converted at 500 lbs. per of the second	1,654 cu. yd. Received (tons): 2003, 20 car 1 car 1 car S Used/Sold (cubic yards) Composted	512 004 & 2005 ,279 ,114 896
	1,092 ards of wood chips converted at 500 lbs. per of the second	1,654 cu. yd. Received (tons): 2003, 20 car 1 car 1 car 1 car	512 004 & 2005 ,279 ,114 896
	1,092 ards of wood chips converted at 500 lbs. per of the second	1,654 cu. yd. Received (tons): 2003, 20 car 1 car 1 car S Used/Sold (cubic yards) Composted	512 004 & 2005 ,279 ,114 896 Chipped/Shredded
	1,092 ards of wood chips converted at 500 lbs. per of the second	1,654 cu. yd. Received (tons): 2003, 20 car 1 c	512 004 & 2005 ,279 ,114 896 Chipped/Shredded 0
	1,092 ards of wood chips converted at 500 lbs. per Total Landscape Waste 2003 tons per ye 2004 tons per ye 2005 tons per ye 2005 Amounts Land Reclamation Daily Landfill Cover	1,654 cu. yd. Received (tons): 2003, 20 car 1 c	512 004 & 2005 ,279 ,114 896 Chipped/Shredded 0 0
*512 cubic y	1,092 ards of wood chips converted at 500 lbs. per of the triangle of	1,654 cu. yd. Received (tons): 2003, 20 car 1 car 1 car S Used/Sold (cubic yards) Composted 0 0 100	512 004 & 2005 .,279 .,114 .896 Chipped/Shredded 0 0 0
*512 cubic y	1,092 ards of wood chips converted at 500 lbs. per of the triangle of	1,654 cu. yd. Received (tons): 2003, 20 ear	512 004 & 2005 ,279 ,114 896 Chipped/Shredded 0 0 175 0
*512 cubic y	1,092 ards of wood chips converted at 500 lbs. per of the triangle of triangle of the triangle of the triangle of triangle	1,654 cu. yd. Received (tons): 2003, 20 car 1 c	512 004 & 2005 ,,279 ,,114 896 Chipped/Shredded 0 0 175 0 0
*512 cubic y	1,092 ards of wood chips converted at 500 lbs. per of the triangle of	1,654 cu. yd. Received (tons): 2003, 20 ear	512 004 & 2005 ,279 ,114 896 Chipped/Shredded 0 0 175 0
*512 cubic y	1,092 ards of wood chips converted at 500 lbs. per of the triangle of triangle of the triangle of the triangle of triangle	1,654 cu. yd. Received (tons): 2003, 20 car 1 c	512 004 & 2005 ,,279 ,,114 896 Chipped/Shredded 0 0 175 0 0
	1,092 ards of wood chips converted at 500 lbs. per of the triangle of triangle of the triangle of the triangle of triangle	1,654 cu. yd. Received (tons): 2003, 20 car	512 004 & 2005 ,,279 ,,114 896 Chipped/Shredded 0 0 175 0 0
*512 cubic y Land App	1,092 ards of wood chips converted at 500 lbs. per of the triangle of triangle of the triangle of the triangle of triangle	1,654 cu. yd. Received (tons): 2003, 20 car	512 004 & 2005 ,,279 ,,114 896 Chipped/Shredded 0 0 175 0 0
*512 cubic y	1,092 ards of wood chips converted at 500 lbs. per of the Total Landscape Waste 2003 tons per yes 2004 tons per yes 2005 tons per yes 2005 Amounts Land Reclamation Daily Landfill Cover Final Landfill Cover Landscaping Dication at Agronomic Rates Other TOTAL	1,654 cu. yd. Received (tons): 2003, 20 car	512 004 & 2005 ,,279 ,,114 896 Chipped/Shredded 0 0 175 0 0
*512 cubic y Land App Owner City of Peru	1,092 ards of wood chips converted at 500 lbs. per of the Total Landscape Waste 2003 tons per yet 2004 tons per yet 2005 tons per yet 2005 Amounts Land Reclamation Daily Landfill Cover Final Landfill Cover Landscaping Dication at Agronomic Rates Other TOTAL	1,654 cu. yd. Received (tons): 2003, 20 car	512 004 & 2005 ,,279 ,,114 896 Chipped/Shredded 0 0 175 0 0

County	Winnebago	
Municipality		
Location	6200 Baxter Road	
Location 2	815-381-5641	
Hours of operation	MonSat.: 8 a.m 3 p.m.	
Waste Accepted	Grass, leaves, brush	
Owner	City of Rockford	
Operator	Rock River Disposal Services	Inc.
Fac	cility Facts	
Identification number	2010301128	
Date/Year Open - Date/Year Closed	10-26-89 -	
Permit Expires	7-1-09*	
Facility Inspected By	Illinois EPA, Rockford Region	al Office
Permit renewed on 7-27-04 for another five years.		
•	ed (cu. yds): 2003, 2004 & 2	
Grass	Leaves	Brush
cu. yds.	cu. yds.	cu. yds.
2003 33,540	34,470	15,467
2004 39,442	37,235	14,340
2005 31,868	36,580	20,273
Total Landsoons Wasta De		
TOTAL CARREST WASTE KA	eceived (tons): 2003-2004 <i>&</i>	2005
	eceived (tons): 2003, 2004 & 22,630	2005
2003 tons per year	22,630	2 2005
2003 tons per year 2004 tons per year	22,630 25,375	2 2005
2003 tons per year	22,630	2 2005
2003 tons per year 2004 tons per year 2005 tons per year	22,630 25,375 23,104 Used/Sold (cubic yards)	
2003 tons per year 2004 tons per year 2005 tons per year	22,630 25,375 23,104	Chipped/Shredded
2003 tons per year 2004 tons per year 2005 tons per year	22,630 25,375 23,104 Used/Sold (cubic yards)	
2003 tons per year 2004 tons per year 2005 tons per year 2005 Amounts U	22,630 25,375 23,104 Used/Sold (cubic yards) Composted	Chipped/Shredded
2003 tons per year 2004 tons per year 2005 tons per year 2005 Amounts U Land Reclamation	22,630 25,375 23,104 Used/Sold (cubic yards) Composted 0	Chipped/Shredded
2003 tons per year 2004 tons per year 2005 tons per year 2005 Amounts U Land Reclamation Daily Landfill Cover	22,630 25,375 23,104 Used/Sold (cubic yards) Composted 0 0	Chipped/Shredded 0 0
2003 tons per year 2004 tons per year 2005 tons per year 2005 Amounts U Land Reclamation Daily Landfill Cover Final Landfill Cover	22,630 25,375 23,104 Used/Sold (cubic yards) Composted 0 0	Chipped/Shredded 0 0 0
2003 tons per year 2004 tons per year 2005 tons per year 2005 Amounts U Land Reclamation Daily Landfill Cover Final Landfill Cover Landscaping	22,630 25,375 23,104 Used/Sold (cubic yards) Composted 0 0 0	Chipped/Shredded 0 0 0 0
2003 tons per year 2004 tons per year 2005 tons per year 2005 Amounts U Land Reclamation Daily Landfill Cover Final Landfill Cover Landscaping Land Application at Agronomic Rates	22,630 25,375 23,104 Used/Sold (cubic yards) Composted 0 0 0	Chipped/Shredded 0 0 0 0 0 0
2003 tons per year 2004 tons per year 2005 tons per year 2005 Amounts U Land Reclamation Daily Landfill Cover Final Landfill Cover Landscaping Land Application at Agronomic Rates Other TOTAL	22,630 25,375 23,104 Used/Sold (cubic yards) Composted 0 0 0 0 0	Chipped/Shredded 0 0 0 0 0 0 0
2003 tons per year 2004 tons per year 2005 tons per year 2005 Amounts U Land Reclamation Daily Landfill Cover Final Landfill Cover Landscaping Land Application at Agronomic Rates Other TOTAL Amount used/sold for landscaping purposes was given in ton	22,630 25,375 23,104 Used/Sold (cubic yards) Composted 0 0 0 0 0	Chipped/Shredded 0 0 0 0 0 0 0
2003 tons per year 2004 tons per year 2005 tons per year 2005 Amounts U Land Reclamation Daily Landfill Cover Final Landfill Cover Landscaping Land Application at Agronomic Rates Other TOTAL Amount used/sold for landscaping purposes was given in ton	22,630 25,375 23,104 Used/Sold (cubic yards) Composted 0 0 0 0 0 0 0 0 0 ss, not cu. yds. (2,140 tons)	Chipped/Shredded 0 0 0 0 0 0 0
2003 tons per year 2004 tons per year 2005 tons per year 2005 Amounts U Land Reclamation Daily Landfill Cover Final Landfill Cover Landscaping Land Application at Agronomic Rates Other TOTAL Amount used/sold for landscaping purposes was given in ton	22,630 25,375 23,104 Used/Sold (cubic yards) Composted 0 0 0 0 0 0 0 s, not cu. yds. (2,140 tons)	Chipped/Shredded 0 0 0 0 0 0 0 0 0
2003 tons per year 2004 tons per year 2005 tons per year 2005 Amounts U Land Reclamation Daily Landfill Cover Final Landfill Cover Landscaping Land Application at Agronomic Rates Other TOTAL Amount used/sold for landscaping purposes was given in ton Owner	22,630 25,375 23,104 Used/Sold (cubic yards) Composted 0 0 0 0 0 0 s, not cu. yds. (2,140 tons) Contacts Operator Rock River Disposal Services In Tom Hilbert	Chipped/Shredded 0 0 0 0 0 0 0 0 0
2003 tons per year 2004 tons per year 2005 tons per year 2005 Amounts U Land Reclamation Daily Landfill Cover Final Landfill Cover Landscaping Land Application at Agronomic Rates Other TOTAL Amount used/sold for landscaping purposes was given in ton Owner City of Rockford John Gessner 425 E. State St.	22,630 25,375 23,104 Used/Sold (cubic yards) Composted 0 0 0 0 0 0 s, not cu. yds. (2,140 tons) Contacts Operator Rock River Disposal Services In Tom Hilbert 5450 Wansford Way, Ste. 201B	Chipped/Shredded 0 0 0 0 0 0 0 0 0
2003 tons per year 2004 tons per year 2005 tons per year 2005 Amounts U Land Reclamation Daily Landfill Cover Final Landfill Cover Landscaping Land Application at Agronomic Rates Other TOTAL Amount used/sold for landscaping purposes was given in ton Owner City of Rockford ohn Gessner 25 E. State St.	22,630 25,375 23,104 Used/Sold (cubic yards) Composted 0 0 0 0 0 0 s, not cu. yds. (2,140 tons) Contacts Operator Rock River Disposal Services In Tom Hilbert 5450 Wansford Way, Ste. 201B	Chipped/Shredde 0 0 0 0 0 0 0 0 0
2003 tons per year 2004 tons per year 2005 tons per year 2005 Amounts U Land Reclamation Daily Landfill Cover Final Landfill Cover Landscaping Land Application at Agronomic Rates Other TOTAL mount used/sold for landscaping purposes was given in ton (where ty of Rockford hin Gessner	22,630 25,375 23,104 Used/Sold (cubic yards) Composted 0 0 0 0 0 0 s, not cu. yds. (2,140 tons) Contacts Operator Rock River Disposal Services In Tom Hilbert	Chipped/Shredde 0 0 0 0 0 0 0 0

	County	Winnebago	
	Municipality	Rockford	
	Location	1800 S. Meridian Road	d
	Location 2	563-322-1783	
	Hours of operation		p.m.; Sat.: 6 a.m 2 p.m.
	Waste Accepted	Grass, leaves, brush	
	Owner		a Rockford Composting Inc.
*NIorri orrinon o	Operator nd operator in 2003; new name in 2003.	Rockford Composting	Inc.
· New owner a	<u> </u>	124 E4	
		lity Facts	
	Identification number	2010300109	
	Date/Year Open - Date/Year Closed	10-28-92 -	
	Permit Expires	1-1-08*	
	Facility Inspected By	Illinois EPA, Rockford	d Regional Office
*Permit renew	ed on Jan. 23, 2003 for five more years.		
	Landscape Waste Receive	d (cu. yds): 2003, 20	004 & 2005
	Grass	Leaves	Brush
	cu. yds.	cu. yds.	cu. yds.
2003	2,683	4,975	4,402
2004	2,435	4,514	3,995
2005	1,404	2,603	2,303
	Total Landscape Waste Rec	ceived (tons): 2003.	2004 & 2005
	2003 tons per year	(**************************************	3,226
	2004 tons per year		2,928
	2005 tons per year		1,688
	2000 tons per year		1,000
	2005 Amounts U	sed/Sold (cubic yard	s)
		Composted	Chipped/Shredded
	Land Reclamation	0	0
	Daily Landfill Cover	0	0
	Final Landfill Cover	0	0
	Landscaping	6,310	0
Land Appli	ication at Agronomic Rates	0	0
FP	Other	0	0
	TOTAL	6,310	0
	C	ontacts	
Owner		Operator	
Woodcycle Inc Robert Markan	e. IL dba Rockford Composting Inc.	Rockford Composting l Hank Neblock	Inc.

Woodcycle Inc. IL dba Rockford Composting Inc.

Robert Markam

Hank Neblock

111 E. 3rd St., Ste. 515, Union Arcade Bldg.

Davenport, IA 52801

Rockford Composting Inc.

Hank Neblock

1800 S. Meridian Road

Rockford, IL 61102

☎ 563-322-1783 **☎** 815-703-1165

States Land Improvement LSW Processing and Composting Facility (Active)

County	LaSalle
Municipality	Ottawa
Location	North of Koenig Road
Location 2	815-434-1808
Hours of operation	MonFri.: 7 a.m 4 p.m.
Waste Accepted	Grass, leaves, brush
Owner	States Land Improvement Corp.
Operator	States Land Improvement Corp.**
43.5	

^{*}Maximum amounts accepted 10,000 cu. yds. per year.

Facility Facts					
Identification number 0990800040					
Date/Year Open - Date/Year Closed 6-8-90 -					
Permit Expires 1-1-09*					
Facility Inspected By Illinois EPA, Rockford Regional Office & LaSalle County Department of Environmental Services & Development					

^{*}Permit renewed on 1-23-04 for five more years.

Landscape Waste Received (cu. yds): 2003, 2004 & 2005			
	Grass cu. vds.	Leaves cu. vds.	Brush cu. vds.
2003	2,685	2,140	523
2004	2,477	2,396	400
2005	2,477	2,396	400

Total Landscape Waste Received (tons): 2003, 2004 & 2005			
2003 tons per year 1,580			
2004 tons per year	1,530		
2005 tons per year	1,530		

2005 Amounts Used/Sold (cubic yards)

Composted	Chipped/Shredded
0	0
950	200
1,420	0
0	0
0	0
0	0
2,370	200
	0 950 1,420 0 0

Contacts

Owner	Operator
States Land Improvement Corp.	States Land Improvement Corp.**
Paul DeGroot	Mark Dykema
P.O. Box 520	P.O. Box 520
Ottawa, IL 61350	Ottawa, IL 61350
2 815-434-1808	2 815-434-1808

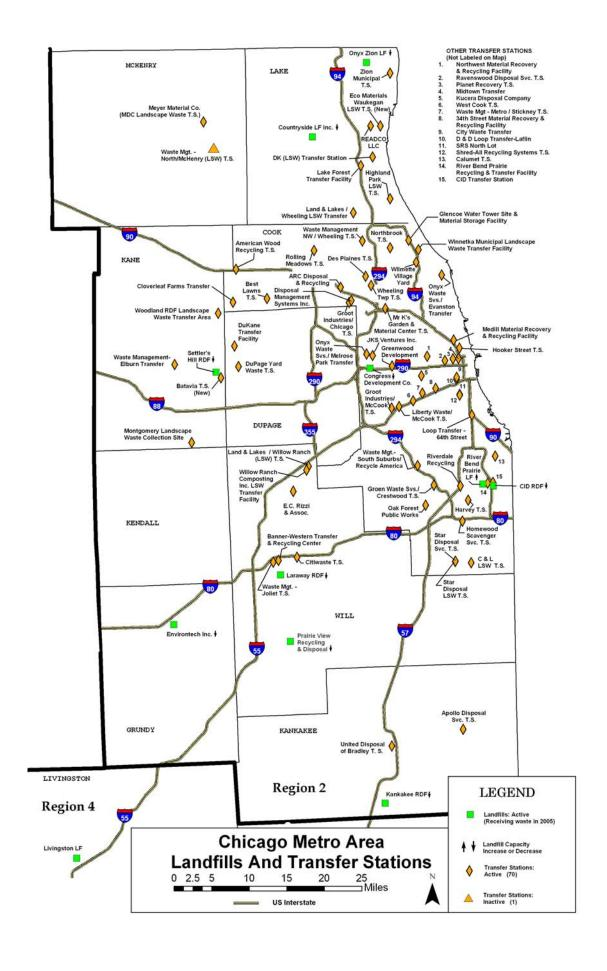
^{**}A subsidiary of Allied Waste Industries Inc., 6969 E. Mayo Boulevard, Scottsdale, AZ 85260, 480-627-2700. Regional Office: 13832 S. Kostner, Crestwood, IL 60445, 708-824-3060.

Region Two: Chicago Metropolitan

Landfills Transfer Stations Compost Facilities



The separate panels of a flexible membrane liner are joined using a continuous seam welder. This device fuses the panels together with two parallel seams. This creates the channel that is later used to test the welds using air pressure.



HE VOLUME OF SOLID WASTE BURIED IN REGION TWO IN 2005 declined by 2.8 percent from the previous year. The region's landfills received over 11.6 million gate cubic yards of waste (about 3.5 million gate tons) — which amounted to 22 percent of all waste landfilled in Illinois that year.

Significantly, 45.6 percent (almost 5.3 million cubic yards) of waste accepted locally was deposited in two landfills: Onyx Zion Landfill, Zion, ranked sixth of all landfills in the State; and Settler's Hill Recycling and Disposal Facility (RDF), Batavia, ranked seventh. These landfills each accepted between 2.4 and 2.8 million gate cubic yards of waste for disposal in 2005. Two other landfills in the region rank 8th and 9th in terms of waste received.

The newest landfill, Prairie View RDF, Wilmington, was under development by 2003. It was approved to operate on Jan. 16, 2004, and Phase 1A South (8.06 ac.) opened three days later. On Mar. 3, 2004, Phase 1 B South (5.76 ac.) opened. Waste receipts at this site are limited to coming from Will County only. Fifty-Six (56) percent of the capacity available is located at this landfill which ranked fifth in the State, in terms of available capacity.

For the region, nine years of capacity remain, based upon current waste disposal rates.

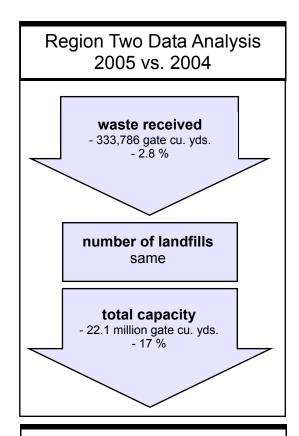
On Jan. 1, 2005, the Chicago Metropolitan Region had 130.1 million gate cubic yards of available landfill space. By Jan. 1, 2006, that capacity had decreased 17 percent. The capacity available was down by 22.1 million gate cubic yards.

The region will have even fewer landfills in the coming years. One landfill, Kankakee RDF, Chebanse, closed in November, 2005. Ten landfills remained open into 2006.

However, two landfills plan to close prior to December 31, 2006. CID RDF (Calumet City/Chicago) is nearing closure. This site and Settler's Hill RDF will close by Dec. 31, 2006.

To buffer this need for more landfill space, more transfer stations were permitted to open in the Chicago Metropolitan area. Cook and DuPage Counties additionally have construction and demolition debris recycling centers/transfer stations that are not required to have state permits, although local zoning requirements need to be followed.

Local solid waste coordinators have provided model recycling programs for their citizens. They also continually kept their citizens informed during a garbage hauler labor strike that lasted nine days in October, 2003 that affected both commercial and residential sectors in the Chicago Metropolitan area.



Garbage Hauler's Strike: 2003

In October, 2003, national newspapers and on-line internet news services reported daily on a nine day strike by personnel employed by private waste companies regarding wages and benefits. The strike affected approximately eight million people in the Chicago metropolitan area.

Commercial businesses reported overflowing trash bins. Transfer station operators reported over-flowing staging areas; and some of the landfills as far away as Pontiac, Illinois, reportedly closed for a short period of time.

Local solid waste coordinators answered many calls from citizens about garbage pick-up schedules. Inspectors at Chicago Department of Environment and Illinois EPA's Des Plaines Regional Office were available to provide guidance to ensure that problems were minimized.

Most transfer stations within Chicago's city limits are open 24 hours per day, and resumed multi-shift operations at 6 p.m. on the ninth day after an agreement was reached.

Illinois EPA issues operating permit for Will County Landfill

Facility is located within the former Joliet Army Ammunition Plant property

Former Illinois EPA Director Renee Cipriano announced that the Agency had issued a landfill operating permit on Jan. 16, 2004 to Prairie View Recycling and Disposal Facility, which is owned by Will County and will be operated by Waste Management of Illinois Inc.

The landfill is situated on an approximately 455-acre parcel within the former Joliet Army Ammunition Plant property, near Wilmington. The approved plans will allow the landfill to accept municipal waste and nonhazardous special waste for disposal and will have a waste "footprint" of approximately 223 acres, with a total waste volume of over 30 million cubic yards.

"The economic benefit of constructing and operating this facility will be important to the community," said Cipriano. "In addition to the over 100 construction jobs it will provide, and ultimately up to a dozen employees, the county and communities will reap the benefits from their share of the tipping fees paid to the facility for disposal."

Specifically, this permit will allow waste disposal in an eight-acre cell. Additional cells are expected to be added, as disposal needs mandate. The design of this facility should allow it to operate for 23 years. Proper closure and long-term monitoring requirements are also incorporated into the permit conditions. The Illinois EPA DesPlaines Regional Office inspected construction activities to ensure compliance with the development permit issued by the Illinois EPA in Nov. 24, 2003.

The Joliet Arsenal produced explosives and munitions for the Army, and was a major employer in the area during World War II and the Korean and Vietnam conflicts.

The landfill is mandated by the federal government to accept nonhazardous waste from the former Arsenal at no charge from the properties owned by the Army, Veteran's Cemetery and the Midewin National Tallgrass Prairie.

Chicago's Solid Waste Management Plan and Updates

The City of Chicago adopted a solid waste management plan in 1992 that established a four point waste management strategy including: source reduction; recycling, reuse and composting; combustion with energy recovery; and disposal in landfill facilities. They recognize that not all waste can be eliminated; recycling and composting have environmental impacts; combustion has attractive features but its resultant ash may require special disposal. In its five year plan update, the City had eliminated combustion as a preferred method of waste disposal.

In 1995, the city implemented a bold program for recycling by co-collection of recyclables with waste and processing at three Material Recovery and Recycling Facilities (MRRF's) (pp. R2.21, R2.58, R2.64).

The city conducts two household hazardous waste and tire collection days along with an electronic collection day. The Mayor's Office for Green Technologies investigates additional energy saving and recycling initiatives. Other departments involved in waste management are the Department of Environment; Department of Purchases and Contracts that oversees vendor use of recycled products; Department of Transportation uses re-ground asphalt in road beds; and General Services installs energy-saving light fixtures in city buildings.

The City Council committee on Energy, Environmental Protection and Public Utilities monitors programs and produces legislative initiatives to accomplish the goals of the City's plan.

The city is examining new initiatives including brightly colored stickers on garbage bags containing recyclables, blue shopping bags provided by Dominicks and Walgreens, neighborhood recycling grants, and equipment and procedures that could improve both the blue bag recycling program and assist the city in the event of another strike by commercial waste haulers, such as the one that occurred in October, 2003 (see side bar on p. R2.1).

Citizens are encouraged to phone the city of Chicago's recycling hot line with questions or comments about all areas of waste disposal and recycling. In 2003, the city received and responded to over 2,300 public inquiries.

The City's ten year plan update was written in March 2006. More initiatives that reduce, reuse and recycle waste will be aimed at improving and expanding current programs. One goal is to establish a permanent household hazardous waste collection site and electronics recycling drop-off program, that help create skilled jobs promoting the City's local economy.

For more information contact Christopher Sauve, Recycling Coordinator, at 312-744-4616.◆

Landfills: Waste Accepted 2005; Remaining Capacities Jan. 1, 2006

			Was	te	Capa	city	Disp. Area	Close
	Municipality	County	Cu. Yds.	Rank ¹	Cu. Yds.	Rank ²	Acres	Year
CID RDF ³ *	Calumet City	Cook	124,049	44	43,000	50	202	2006
Congress Development Company	Hillside	Cook	308,313	31	728,000	42	55	2008
Countryside Landfill Inc.	Grayslake	Lake	1,742,516	9	19,855,000	14	153	2017
Environtech Inc.	Morris	Grundy	1,260,446	14	2,745,000	39	80	2014
Kankakee RDF ⁴	Chebanse	Kankakee	239,354	36	93,000	49	57	2005
Laraway Recyc. and Disp. Facility	Elwood	Will	195	50	4,000	51	43	2012
Onyx Zion Landfill *	Zion	Lake	2,805,300	6	13,985,000	19	131.2	2011
Prairie View RDF	Wilmington	Will	1,876,777	8	61,258,000	5	223	2027
River Bend Prairie Landfill *	Dolton	Cook	737,276	20	6,635,000	29	55	2015
Settler's Hill RDF	Batavia	Kane	2,485,345	7	2,648,000	40	197	2006
Totals			11,579,571		107,994,000			

^t Three landfills accepted out-of-state waste from Indiana, Iowa and Wisconsin during 2005 totaling 82,802 gate cubic yards, or only < 1 percent of the region's total.

Region Two: Solid Waste Statistics

Counties

5.109 Area (square miles)

Population (est.) 8,745,491

Percent of Total Illinois Population 67.8

Landfill life expectancy Transfer Stations Years remaining 9* Active in 2005 70 New in 2003 6 Landfills New in 2004 3 Active in 2005 10 New in 2005 2

Expect to close before 2006 ends 2

Compost facilities Active in 2005 17 New in 2003 2

Standing among 51 landfills that accepted waste during 2005.

² Standing among 51 landfills that reported capacity as of Jan. 1, 2006.

³ Remains open to accept special and hazardous wastes until at least 12-31-06.

Ceased accepting waste on November 18, 2005. Closure activities began in April 2006.

^{*} Total remaining capacity (from table on this page) divided by total waste accepted. Tells how long the region may be served by local landfills at current disposal rates, barring capacity adjustments, until capacity is depleted.

Questions and Complaints

Illinois EPA Des Plaines field office personnel investigate reports of suspected illegal waste disposal, and inspect the region's landfills, transfer stations and compost facilities, except in **DuPage**, **Kankakee**, **Lake**, **McHenry and Will counties and the City of Chicago**, where joint responsibility has been delegated to local authorities.

Questions or complaints concerning pollution control facilities, open dumping or other incidents should be directed to the office having jurisdiction over the site:

Illinois EPA, Bureau of Land 9511 W. Harrison Des Plaines, IL 60016 Phone: 847-294-4000

Fax: 847-294-4058

Chicago Department of Environment Permitting & Enforcement Division 30 N. LaSalle Blvd., 25th Floor Chicago, IL 60602-2575 Phone: 312-744-7235

Fax: 312-744-5272 or 312-744-1534

DuPage County Dept. of Economic Development and Planning 421 N. County Farm Road Wheaton, IL 60187 Phone: 630-407-6753 Fax: 630-407-6702

Kankakee County Planning Dept. 189 E. Court St., Rm. 201 Kankakee, IL 60901-3841 Phone: 815-937-2940 ext. 230

Fax: 815-937-2974

Lake County Health Department and Community Health Center Engineering Section/SW Unit 3010 Grand Ave.

Waukegan, IL 60085-2399

Phone: 847-377-8016/847-377-8030 Fax: 847-249-4972 or 847-782-6280

Continued on page R2.6

Solid waste transfer stations vital to Region Two

Region Two is home to 70 of the state's 102 active transfer stations. Cook County has 47 (that figure includes 15 sites in the City of Chicago); Will and Lake Counties each have six; Kane County has four; Kankakee and DuPage counties have two each and McHenry County has one.

Transfer stations consolidate locally collected waste for efficient shipment to distant landfills. Some transfer stations separate and remove recyclables from the municipal waste stream. Transfer stations handling only landscape waste, with transfer in less than 24 hours, are included in the list of Agency-permitted sites.

The region's transfer stations are noted in the map on page R2.0, and in the table on pages R2.5 and R2.6. Some of Region Two's transfer stations handled more waste than the state's busiest landfills. Therefore 4.8 million tons transferred is an estimate, because less than half of them voluntarily reported. We know they are active because field staff inspect their operations regularly.

New transfer stations permitted to open in Chicago Metropolitan area

New sites open in May and June 2003

Disposal (Municipal Waste) Management Systems Inc., DesPlaines, ceased accepting waste Nov. 3, 2005, certified closed Jan. 27, 2006; Greenwood Development, Maywood; and Oak Forest Public Works Department (LSW only) all opened transfer stations in May 2003. Will County also had two new landscape waste transfer stations in Romeoville (Land & Lakes/Willow Ranch and Willow Ranch Composting Inc.) which both opened in May 2003. Rocks Ann Trucking, Waukegan, opened a transfer station in Lake County in June 2003, although the operator changed in 2005 to READCO LLC.

New sites open in May, July and December 2004

Land & Lakes/Wheeling LSW Transfer Station opened in Deerfield in May 2004. Marengo Disposal Company (MDC) opened a landscape waste (LSW) transfer facility at the Meyer Material Company property in McHenry in July 2004. Star Disposal LSW Transfer Station, Park Ridge, opened in December 2004.

New sites open in October and November 2005

Batavia Transfer Station (Kane County) opened in Batavia on Nov. 30, 2005. Eco Materials/Waukegan LSW Transfer Station (Lake County) opened on Oct. 24, 2005.

Site permitted in October 2005, but did not open

Robbins Recycling and Transfer has not yet decided to open, due to business concerns.

Transfer Stations	s: Waste Handled 2005					
	Municipality	County	Tons			
Groot Industries/Chicago TS	Chicago	Cook	553,616			
Waste MgtMetro/Stickney TS	Stickney	Cook	371,824			
Waste MgtNorthwest/Wheeling TS	Wheeling	Cook	330,758			
Hooker Street TS Northwest Mat'l. Recov. & Recyc.	Chicago Chicago	Cook Cook	322,426 318,186			
ARC Disposal & Recycling	Mt. Prospect	Cook	311,969			
Wheeling Township Transfer Stn.	Glenview	Cook	311,100			
Groen Waste Services/Crestwood TS	Crestwood	Cook	300,781			
Waste Management-Joliet TS	Joliet	Will	294,743			
West Cook Transfer Station	Forest View Elburn	Cook	275,000			
Waste Management-Elburn Medill Mat'l. Recov. & Recyc.	Chicago	Kane Cook	197,725 189,749			
Onyx Wst. Svs./Evanston Trans.	Evanston	Cook	185,000			
Riverdale Recycling ^a	Riverdale	Cook	162,654			
34th Street Mat'l. Recov. & Recyc.	Chicago	Cook	155,897			
Northbrook Transfer Station	Northbrook	Cook	145,000			
Waste MgtSo. Suburbs/Rec. Am.	Alsip	Cook	118,731			
Banner-Western Trans. & Recyc. Apollo Disposal Service TS	Rockdale Momence	Will Kankakee	81,505			
Citiwaste Transfer Station	Joliet	Will	62,715 50,992			
CID Transfer Station	Chicago	Cook	16,307			
Harvey Transfer Station	Harvey	Cook	14,000			
JKS Ventures Inc.	Melrose Park	Cook	10,800			
DK (LSW) Transfer Station	Lake Bluff	Lake	9,385			
Wilmette Village Yard	Wilmette Winnetka	Cook Cook	9,107 2,230			
Winnetka Municipal LSW Trans. Meyer Material/MDC LSW TS ²			2,230 1,250			
Glencoe Water Tower Site	McHenry Glencoe	McHenry Cook	1,250			
Zion Municipal Trans. Stn.	Zion	Lake	976			
Highland Park LSW Trans. Stn.	Highland Park	Lake	50			
American Wood Recycling TS	Hoffman Estates	Cook	0			
Batavia Transfer Station 3	Batavia	Kane	0			
Best Lawns Trans. Stn.	Streamwood	Cook	0			
C & L LSW Trans. Stn. Calumet Transfer Station	Chicago Heights Chicago	Cook	0			
Calumet Transfer Station City Waste Transfer	Chicago	Cook Cook	0 0			
Cloverleaf Farms Transfer	Elgin	Cook	0			
D & D Loop Transfer-Laflin	Chicago	Cook	0			
Des Plaines Trans. Stn.	Des Plaines	Cook	0			
Disposal Mgt. Systems Inc. 1 & b	Des Plaines	Cook	0			
DuKane Transfer Facility	West Chicago	DuPage	0			
DuPage Yard Waste Trans. Stn. E.C. Rizzi & Assoc.	West Chicago Bolingbrook	DuPage Will	0 0			
Eco Materials Waukegan LSW TS 3	Waukegan	Lake	0			
Greenwood Development 1	Maywood	Cook	0			
Greenwood Development Groot Industries/McCook TS	McCook	Cook	0			
Homewood Scavenger Service TS	East Hazel Crest	Cook	0			
Kucera Disposal Company	Cicero	Cook	0			
Lake Forest Transfer Facility	Lake Forest	Lake	0			
Land & Lakes/Wheeling LSW 2	Deerfield	Lake	0			
Land & Lakes/Willow Ranch TS 1	Romeoville	Will	0			
Liberty Waste/McCook Trans. Stn.	McCook	Cook	0			
Loop Transfer - 64th Street Midtown Transfer	Chicago Chicago	Cook Cook	0			
Montgomery Landscape Wst. Coll.	Montgomery	Kane	0			
Mr. K's Garden & Mat'l. Center TS	Park Ridge	Cook	0			
Oak Forest Public Works ¹	Oak Forest	Cook	0			
Onyx Wst. Svs./Melrose Park Trans.	Melrose Park	Cook	0			
Planet Recovery Transfer Station	Chicago	Cook	0			
Ravenswood Disposal Service TS	Chicago	Cook	0			
1 Now in 2002 (6)	a O	ongo != 0005				
New In 2003 (6)	^a Ownership ch	-				
New III 2004 (3)	D Now certified	ciosed				
New III 2005 (3)						
see also pg. R2.6						

Six agencies hold delegation agreements

The Illinois EPA has delegated inspection authority to the following agencies in Region Two:

- Chicago Department of Environment
- DuPage County Dept. of Economic Development and Planning
- Kankakee County Planning Dept.
- Lake County Health Department and Community Health Center
- McHenry County Health Department
- Will County Land Use Dept., Waste Services Division

Delegation agreements authorize these agencies to conduct many of the duties that would otherwise have to be performed by the Illinois EPA DesPlaines field office: investigating and enforcing suspected violations of land pollution laws and regulations and reports of open dumping, and inspecting landfills, transfer stations and compost facilities permitted through the Agency's Bureau of Land. (Inspections also include nonhazardous industrial waste landfills, or monofills, and landfills that closed prior to 2003; these facilities are not included in this report.)

DuPage County inspects two transfer stations. Kankakee County inspects one inactive landfill, two transfer stations and two compost facilities.

Lake County inspects two active landfills, six transfer stations, and six compost facilities. McHenry County inspects one transfer station and two active compost facilities. Will County inspects two active landfills, six active transfer stations, and three compost facilities. Chicago Department of Environment is responsible for inspecting 13 transfer stations. The Agency's Des Plaines office inspects the hazardous waste landfill CID RDF, Calumet City, and landfills, transfer stations and compost sites in Cook, Grundy, Kane and Kendall counties and sites owned/operated by the city of Chicago and Will County.

Questions and Complaints

Continued from page R2.4

McHenry County Department of Health

2200 N. Seminary Ave., Route 47 N. Woodstock, IL 60098-2637

Phone: 815-334-4585 Fax: 815-338-7661

Will County Land Use Dept. Waste Services Division 58 E. Clinton St., Suite 500 Joliet, IL 60432

Phone: 815-727-8834 Fax: 815-722-3410

Batavia Transfer Station³

New Chicago Metro Area Transfer Stations Open 2003-2005

Disposal Management Systems Inc. ¹
Eco Materials/Waukegan LSW TS ³
Greenwood Development ¹
Land & Lakes/Wheeling LSW ²
Land & Lakes/Willow Ranch TS ¹
Meyer Material/MDC LSW TS ²
Oak Forest Public Works ¹
READCO LLC
(formerly Rocks-Ann Trucking Inc.) ¹
Star Disposal LSW Transfer Station ²

Star Disposal LSW Transfer Station² Willow Ranch Composting Inc.¹

- ¹ New in 2003 (6)
- ² New in 2004 (3)
- ³ New in 2005 (2)

Continued from R2.5			
READCO LLC 1	Waukegan	Lake	0
River Bend Prairie Recyc. & Trans.	Chicago	Cook	0
Rolling Meadows Trans. Stn.	Rolling Meadows	Cook	0
Shred-All Recycling Systems TS	Chicago	Cook	0
SRS North Lot	Chicago	Cook	0
Star Disposal LSW Transfer Station ²	Park Forest	Cook	0
Star Disposal Service TS	Park Forest	Cook	0

Willow Ranch Composting Inc. A Romeoville Will 0
Woodland RDF LSW Trans. South Elgin Kane 0
Total 4,805,636

Transfer Stations showing zero were active and accepted some amount of waste in

Bradley

Kankakee

0

More than 198,000 tons of landscape waste composted

United Disposal of Bradley TS

The tonnage accepted by compost sites in Region 2, 198,408 tons, is equivalent to 50 percent of total landscape waste composted in the State at all permitted facilities.

Three of the Region's compost sites show up in the top five of all of the State's compost facilities. Thelen Sand and Gravel #1, Antioch, was first; Green Organics, Bristol, was fourth; and Joyce Farms Recycling Inc., Essex, was fifth. A new compost site called Midwest Organics Recycling opened in McHenry on Sept. 6, 2005. Christiansen Farms was permitted as a compost site on March 6, 2006.

Compost Facilities: Waste Accepted 2005

	Municipality	County	Tons
Thelen Sand & Gravel	Antioch	McHenry	59,822
Green Organics Inc.	Bristol	Kendall	27,895
Joyce Farms Recycling Inc. 2	Essex	Kankakee	23,842
Land & Lakes/Willow Ranch	Romeoville	Will	19,758
Land & Lakes/Wheeling	Deerfield	Lake	18,969
CDT Landfill Compost Fac. 2	Joliet	Will	10,290
Willow Ranch Composting	Romeoville	Will	9,953
Midwest Organics Recycling ¹	McHenry	Lake	6,966
Waukegan LSW Compost	Waukegan	Lake	3,800
Lake Forest Recycling Center	Lake Forest	Lake	3,381
Crystal Lake Composting	Crystal Lake	McHenry	2,960
Harbor View Compost	Chicago	Cook	2,517
James Park Leaf Compost	Evanston	Cook	2,456
Hazel Crest Composting	Hazel Crest	Cook	1,853
Van Drunen Farms	Momence	Kankakee	1,700
DK-Lake Bluff	Lake Bluff	Lake	1,372
Lake Bluff Municipal #2	Lake Bluff	Lake	874
Total			198,408

Land and Lakes #1 & #2, Starlight Drive-In, and Winnetka Municipal Landfill Compost Facility were inactive compost sites during 2005.

¹ New in 2005 (1)

² Permit renewal still under review

Recycling rates ranged from 11.2 to 52.1 percent

The Agency does not regulate recycling; however, it does survey recycling coordinators statewide. Coordinators in Region Two reported recycling rates ranging from 11.2 to 52.1 percent, giving the region an average recycling rate of 40.8 percent.

Seven counties (Grundy, Kane, Kankakee, Kendall, Lake, McHenry and Will) have passed ordinances in support of recycling in residential and/or commercial sectors. In Cook County, Chicago and West Cook County Solid Waste Agency have passed similar ordinances in support of recycling.

Recycling rates are high here, in part, because of accessibility of markets for recyclables in Chicago and because Chicago is an international business center. The Chicago Board of Trade considers recyclables to be commodities. •

N	1unicipal	Waste R	Recyc	led	
County	Estimated Population	Waste Ge Tons	enerated PCD		Recycled Percent
Cook *	620,000	4,301,393	4.4	1,230,000	28.6
(City of Chicago) ^{1 &2}	2,896,016	10,361,381	19.6	5,402,907	52.1
(SSMMA)	637,628	520,001	4.5	109,113	21.0
(SWANCC)	770,281	1,120,392	8.0	414,545	37.0
(WCCSWA) 1	566,948	548,123	5.3	170,193	31.1
Cook (subtotal)	5,490,873	16,851,290		7,326,758	43.5
DuPage	904,161	1,138,564	6.9	127,516	11.2
Grundy 1 & 3	43,000	47,869	6.1	14,545	30.4
Kane 1 & 2	450,000	630,193	7.7	268,129	42.5
Kankakee 1, 2 & 3	107,972	159,416	8.1	48,741	30.6
Kendall 1	100,000	73,000	4.0	11,481	15.7
Lake 1 & 2	702,682	963,078	7.5	426,881	44.3
McHenry 1 & 3	303,990	320,972	5.8	81,318	25.3
Will ^{1, 2 & 3}	642,813	706,471	6.0	222,403	31.5
All other counties	3,254,618	4,039,563		1,201,014	29.7
Totals	8,745,491	20,890,853	13.1	8,527,772	40.8% ⁴

Rest of the county

Municipal Waste Management Plans

The Solid Waste Planning and Recycling Act requires all Illinois counties and the City of Chicago to develop, adopt and implement 20-year municipal waste management plans.

Plans include programs and recommendations to achieve solid waste management goals, which typically include waste reduction, recycling, incineration and landfilling as program options.

The law requires each plan to include a program designed to recycle 15 percent of municipal waste by the end of the third year of the program and 25 percent of municipal waste by the end of the fifth year, depending upon the availability of markets.

Every five years, each plan must identify changes in planning areas, evaluate progress in plan implementation and, if necessary, revise plan recommendations and goals. The county also has the option of updating its solid waste generation rate. The plan is then submitted to the Illinois EPA for review and comment.

Five year plan updates have been adopted by all. City of Chicago, DuPage, Grundy, Kane, Kendall, Lake, McHenry and Will Counties have completed ten year plan updates. Lake County has also completed its 15 year plan update.

Questions concerning these plans and their availability should be directed to the appropriate local administrators listed in Appendix K of this report.

Details concerning Region Two landfills, transfer stations, and compost facilities follow on pages R2.9 through R2.110.

¹ Has residential recycling ordinance.

² Has commercial recycling ordinance.

³ Hauler licensing ordinance.

⁴ Regional average.

CID Recycling and Disposal Facility

County	Cook
Municipality	Calumet City
Location	138th St. and I-94
Location 2	773-646-3099
Hours of operation	MonFri.: 6:30 a.m 3 p.m.
Waste accepted	#3: Nonhazardous special, inert and #4*: nonhazardous special
wasie accepted	(non-putrecible), hazardous, inert
Tipping fee	Varies based on waste type & disposal location on-site*
Owner	Waste Management of Illinois Inc.**
Operator	Waste Management of Illinois Inc.**
** // 4.1 1.1 **	

^{*}Area #4 holds permit to accept hazardous waste.

Facili	ity Facts
Identification number	0310390001
Design capacity, cu.yds.	Unknown
Total permitted landfill area, acres	#3: 175 and #4: 115
Permitted disposal area, acres	#3: 173 and #4: 29
Highest permitted elevation, feet (msl)	#3: 746 and #4: 629
Leachate monitoring stations	#3: 13 and #4: 12
Groundwater monitoring wells	#3: 32 and #4: 19
3.5 . 3	G + E 0 131 4

Methane collection systemGas-to-Energy #3 and None #4Years remaining, estimated by landfill#3: 1 and #4: 1Date/year to open -- Date/year to close#3: 12-31-67 - 2006 and #4: 1974 - 2006*

*Material received in #3 (nonhazardous special waste soils) occurs in settled areas and most of that waste was exempt from state solid waste fees. Nonhazardous waste soils and similar wastes will continue to be brought in to facilitate re-grading of settled areas throughout 2006.

Waste Received: 2003, 2004, 2005

	TOTAL	WASTE ACCEP	TED	OUT-OF-ST	TE WASTE AC	CCEPTED
	gate cu. yds	tons	tons/day	gate cu/yds.	tons	% of total
2003	380,256	115,229	443	3,683	1,116	1
2004	437,089	132,451	509	8,479	2,569	2
2005	124,049	37,591	145	6,353	1,925	5

2003 State of Origin: Illinois, Indiana (Tons per day and tons per year different than reported by operator) 2004 State of Origin: Illinois, Indiana 2005 State of Origin: Illinois, Indiana, Iowa

Remaining Capacities: Jan. 1, 2005 and Jan. 1, 2006

2005 certified gate cu. yds. (tons)	176,000	(53,000)
2006 certified gate cu. yds. (tons)	43,000	(13,000)

Audits and Inspections

Solid Waste Mgt. Fees paid in 2005 \$9
--

Facility inspected by #3: Illinois EPA, De

#3: Illinois EPA, Des Plaines Regional Office & Chicago Dept. of Environment & #4: Illinois EPA, Des Plaines Regional Office

Contacts

Owner Operator

Waste Management of Illinois Inc.**
138th and Interstate 94, P.O. Box 1309
Calumet City, IL 60409-1309
Contact: Scott Combis

₹ 773-646-3099 Ext. 109

Waste Management of Illinois Inc.**
138th and Interstate 94, P.O. Box 1309
Calumet City, IL 60409-1309
Contact: Scott Combis

2 773-646-3099 Ext. 109

**A subsidiary of Waste Management Inc. Midwest, 1001 Fannin, Suite 4000, Houston, TX 77002, 713-512-6200. Regional Office: Waste Management of Illinois Inc., 1411 Opus Place, Suite 400, Downers Grove, IL 60515, 630-724-8400.

Congress Development Company* County Cook Hillside Municipality 4100 W. Frontage Road Location Location 2 708-544-5195 Mon.-Fri.: 6 a.m. - 6 p.m.; Sat.: 6 a.m. - 3:30 p.m. Hours of operation Waste accepted Municipal, C & D debris Tipping fee \$45.50 per ton Owner Congress Development Co. Operator John Sexton Sand & Gravel Corp. *Also known as Sexton #2 **Facility Facts** 0318170002 **Identification number** 1,595,412 Design capacity, cu.yds. Total permitted landfill area, acres 72 Permitted disposal area, acres 55 700 Highest permitted elevation, feet (msl) Leachate monitoring stations 25 Groundwater monitoring wells Blower/flare installed (temporary), Gas-to-energy (under Methane collection system construction) Years remaining, estimated by landfill Date/year to open -- Date/year to close 12-31-80 - 2008 Waste Received: 2003, 2004, 2005 OUT-OF-STATE WASTE ACCEPTED TOTAL WASTE ACCEPTED % of total tons/day gate cu/yds. gate cu. yds tons tons 387,266 117,353 451 2003 0 0 0 2004 359,255 108,865 419 0 0 0 2005 308,313 93,428 359 0 0 0 2003 State of Origin: Illinois only 2004 State of Origin: Illinois only 2005 State of Origin: Illinois only Remaining Capacities: Jan. 1, 2005 and Jan. 1, 2006 790,000 (239,000)2005 certified gate cu. yds. (tons) 2006 certified gate cu. yds. (tons) 728,000 (221,000)**Audits and Inspections** \$136,309 Solid Waste Mgt. Fees paid in 2005 Facility inspected by Illinois EPA, Des Plaines Regional Office

Contacts

Owner

Congress Development Co. 4415 W. Harrison St., Suite 535 Hillside, IL 60162-1900 Contact: James Butler

2 708-547-3703

Operator

John Sexton Sand & Gravel Corp. 4415 W. Harrison St., Suite 535 Hillside, IL 60162-1900 Contact: James Butler **2** 708-547-3703

Countryside Landfill Inc. County Lake Municipality Grayslake Location 31725 N. Route 83 **Location** 847-223-2722 Mon.-Fri.: 6 a.m. - 4 p.m.; Sat.: 7 a.m. - noon; Sat.: 7 a.m. - 2 Hours of operation p.m. (if a holiday week) Waste accepted Municipal, nonhazardous special \$44.45 per ton Tipping fee Countryside Landfill Inc.** Owner Countryside Landfill Inc.** Operator

Facility Facts				
Identification number	0970250003			
Design capacity, cu.yds.	14,400,000			
Total permitted landfill area, acres	201			
Permitted disposal area, acres	153*			
Highest permitted elevation, feet (msl)	930			
Leachate monitoring stations	7			
Groundwater monitoring wells	25			
Methane collection system	Enclosed flare and gas-to-energy (modified & expanded)			
Years remaining, estimated by landfill	11			
Date/year to open Date/year to close	12-7-76 - 2017			
*NI	5 22 22 34 1 1/51			

^{*}New cell (Subcell 4A east) commenced disposal operations on 5-23-03. Mod. #51 on 7-31-03 approved the operation of a landfill gas/leachate extraction system. Subcell 4B opened 7-24-04 & Subcell 5A opened 12-20-04. Mod. #68 on 11-4-05 approved operation of Subcell 4C (4.5 ac.)

Waste Received: 2003, 2004, 2005

	TOTAL W	ASTE ACCE	PTED	OUT-OF-ST	ATE WASTE ACCE	EPTED
	gate cu. yds	tons	tons/day	gate cu/yds.	tons	% of total
2003	1,796,279	544,327	2,094	0	0	0
2004	1,881,489	570,148	2,193	0	0	0
2005	1,742,516	528,035	2,031	0	0	0
2003 State	of Origin: Illinois only	2004 State	of Origin: Illinois only	2005 State of C	rigin: Illinois only	

Remaining Capacities: Jan. 1, 2005 and Jan. 1, 2006 2005 certified gate cu. yds. (tons) 21,735,000 (6,586,000) 2006 certified gate cu. yds. (tons) 19,855,000 (6,017,000)

Audits and	d Inspections
Solid Waste Mgt. Fees paid in 2005	\$829,611
Facility inspected by	Illinois EPA, Des Plaines Regional Office & Lake County Health Department

Contacts

OwnerOperatorCountryside Landfill Inc.**Countryside Landfill Inc.**31725 N. Route 8331725 N. Route 83Grayslake, IL 60030Grayslake, IL 60030Contact: Chris RubakContact: Chris Rubak☎ 847-223-2722☎ 847-223-2722

^{**}A subsidiary of Waste Management of IL & Waste Management Inc. Midwest, 1001 Fannin, Suite 4000, Houston, TX 77002, 713-512-6200. Regional Office: Waste Management of Illinois Inc., 1411 Opus Place, Suite 400, Downers Grove, IL 60515, 630-724-8400.

Environtech Inc.				
County	Grundy			
Municipality	Morris			
Location	1800 N. Ashley Road			
Location 2	815-942-1800			
Hours of operation	MonSat.: 5 a.m 6 p.m.			
Waste accepted	Municipal, nonhazardous special			
Tipping fee	\$35 per ton			
Owner	Environtech Inc.**			
Operator	Environtech Inc.**			
Facility Facts				

Facility Facts			
Identification number	0638140002		
Design capacity, cu.yds.	13,304,485		
Total permitted landfill area, acres	169		
Permitted disposal area, acres	80		
Highest permitted elevation, feet (msl)	592		
Leachate monitoring stations	2		
Groundwater monitoring wells	13		
Methane collection system	Active (Gas-to-Energy plant operating)		
Years remaining, estimated by landfill	8		
Date/year to open Date/year to close	9-5-87 - 2014		
*It is anticipated that as site canacity decreases, gate volume w	ill decrease extending site life until 2014. Permit was renewed on		

^{*}It is anticipated that as site capacity decreases, gate volume will decrease extending site life until 2014. Permit was renewed on 2-11-04. Fill area 7 of Phase II (5.6 acres) approved on 12-28-04.

Waste Received: 2003, 2004, 2005

	TOTAL WASTE ACCEPTED			OUT-OF-ST	ATE WASTE ACCE	EPTED
	gate cu. yds	tons	tons/day	gate cu/yds.	tons	% of total
2003	1,346,988	408,178	1,570	0	0	0
2004	1,147,644	347,771	1,338	0	0	0
2005	1,260,446	381,953	1,469	0	0	0
2003 State	e of Origin: Illinois only	2004 State of	f Origin: Illinois only	2005 State of C	rigin: Illinois only	

Remaining Capacities: Jan. 1, 2005 and Jan. 1, 2006 2005 certified gate cu. yds. (tons) 3,236,000 (981,000) 2006 certified gate cu. yds. (tons) 2,745,000 (832,000)

Audits and Inspections				
Solid Waste Mgt. Fees paid in 2005 \$499,488				
Facility inspected by	Illinois EPA, Des Plaines Regional Office			

Contacts

Environtech Inc.**
13701 S. Kostner Ave.
Crestwood, IL 60445
Contact: John McDonnell
708-385-8252

Owner

Operator
Environtech Inc.**
1800 N. Ashley Road
Morris, IL 60450
Contact: Mark Dykema

☎ 815-942-1800

^{**}A subsidiary of Allied Waste Industries Inc., 6969 E. Mayo Boulevard, Scottsdale, AZ 85260, 480-627-2700.

Kankakee Recycling and Disposal Facility County Kankakee Chebanse Municipality Location 6259 S. Route 45 & 52 **Location** 815-937-5539 Hours of operation N/A Waste accepted Municipal, nonhazardous special Tipping fee N/A Waste Management of Illinois Inc.** Owner Waste Management of Illinois Inc.** Operator

Facility Facts		
Identification number	0910550006	
Design capacity, cu.yds.	4,200,000	
Total permitted landfill area, acres	93.5	
Permitted disposal area, acres	57*	
Highest permitted elevation, feet (msl)	708	
Leachate monitoring stations	13	
Groundwater monitoring wells	15	
Methane collection system	Gas-to-Energy	
Years remaining, estimated by landfill	0	
Date/year to open Date/year to close	12-31-74 - 11-18-05*	
*Includes continued aids and companies (Dhane 4) of 14 and and 1	1 10 04 Considerating wests 11 19 05 Cleaves estivities will	

^{*}Includes vertical side-seal expansion (Phase 4) of 14 ac. on 11-19-04. Ceased accepting waste 11-18-05. Closure activities will commence in April 2006 and will be completed by 12-1-06.

Waste	Received:	2003,	2004,	2005

			,	,		
	TOTAL WASTE ACCEPTED			OUT-OF-ST	ATE WASTE ACCE	EPTED
	gate cu. yds	tons	tons/day	gate cu/yds.	tons	% of total
2003	380,117	115,187	443	0	0	0
2004	433,135	131,253	505	0	0	0
2005	239,354	72,532	279	0	0	0
2003 State	of Origin: Illinois only	2004 State of	f Origin: Illinois only	2005 State of C	Origin: Illinois only	

Remaining Capacities: Jan. 1, 2005 and Jan. 1, 2006

2005 certified gate cu. yds. (tons)	296,000	(90,000)
2006 certified gate cu. yds. (tons)	93,000	(28,000)

Audits and Inspections				
Solid Waste Mgt. Fees paid in 2005 \$151,713				
Facility inspected by	Illinois EPA, Des Plaines Regional Office & Kankakee County Planning Department			

Contacts

Owner

Waste Management of Illinois Inc.** 6259 S. Routes 45 & 52 Chebanse, IL 60922 Contact: Mark Batherson **2** 815-423-5120

Waste Management of Illinois Inc.**

Operator

6259 S. Routes 45 & 52 Chebanse, IL 60922 Contact: Mark Batherson

2 815-423-5120

^{**}A subsidiary of Waste Management of IL & Waste Management Inc. Midwest, 1001 Fannin, Suite 4000, Houston, TX 77002, 713-512-6200. Regional Office: Waste Management of Illinois Inc., 1411 Opus Place, Suite 400, Downers Grove, IL 60515, 630-724-8400.

Laraway Recycling and Disposal Facility County Will Municipality Elwood Location 21101 W. Laraway Road **Location** 815-727-6148 Mon.-Sat.: 6 a.m. - 6 p.m. Hours of operation Waste accepted Nonhazardous special, chemical, inert, asbestos, liquids Tipping fee \$23.50 per cubic yard Owner Waste Management of Illinois Inc.** Operator Waste Management of Illinois Inc.** **Facility Facts** 1970450002 **Identification number** Design capacity, cu.yds. 1,185,414 Total permitted landfill area, acres 43 43 Permitted disposal area, acres Highest permitted elevation, feet (msl) 665-672 Leachate monitoring stations 5 Groundwater monitoring wells 11 None Methane collection system 6* Years remaining, estimated by landfill 1972 - 2012 Date/year to open -- Date/year to close *Waste received will be limited during the next six years of site life. Permit was renewed on 9-9-03. Waste Received: 2003, 2004, 2005 TOTAL WASTE ACCEPTED OUT-OF-STATE WASTE ACCEPTED % of total tons/day gate cu. yds tons gate cu/yds. tons 2003 19,688 5,966 23 0 0 0 2004 2,629 797 3 0 0 0 59 2005 195 < 1 0 0 0 2003 State of Origin: Illinois only 2004 State of Origin: Illinois only 2005 State of Origin: Illinois only Remaining Capacities: Jan. 1, 2005 and Jan. 1, 2006 2005 certified gate cu. yds. (tons) 22,000 (7,000)4,000 2006 certified gate cu. yds. (tons) (1,000)The 22,000 is bank cu. yds. which is 1.2 tons per cu. yd.

Audits and Inspections			
Solid Waste Mgt. Fees paid in 2005 \$1,050			
Facility inspected by	Illinois EPA, Des Plaines Regional Office & Will County Land Use Department, Waste Services Division		

Contacts

OwnerOperatorWaste Management of Illinois Inc.**Waste Management of Illinois Inc.**21101 W. Laraway Road21101 W. Laraway RoadElwood, IL 60421Elwood, IL 60421Contact: Scott CombisContact: Scott Combis☎ 815-423-5120☎ 815-423-5120

^{**}A subsidiary of Waste Management of IL & Waste Management Inc. Midwest, 1001 Fannin, Suite 4000, Houston, TX 77002, 713-512-6200. Regional Office: Waste Management of Illinois Inc., 1411 Opus Place, Suite 400, Downers Grove, IL 60515, 630-724-8400.

2003 2,661,210 806,427 3,102 84,000 25,455 3 2004 2,593,587 785,935 3,023 81,528 24,705 3		Zion Landfill					
Location							
Hours of operation				1 /			
Hours of operation	-					d	
Name			Loc			4.20	1
Waste accepted Municipal, nonhazardous special S45 per ton Owner Own			Hours of o				m 1 p.m.; Sat.:
Tipping fee S45 per ton Onyx Zion Landfill Inc.**			Wasta				
Owner Operator Onyx Zion Landfill Inc.**						as special	
Comparison Com						**	
Facility Facts Open			(
Identification number				•			
Design capacity, cu.yds. 10,970,000				·			
Total permitted landfill area, acres 191.7 Permitted disposal area, acres 131.2							
Permitted disposal area, acres 131.2							
Highest permitted elevation, feet (msl) 850 Leachate monitoring stations 8 Groundwater monitoring wells 43 Methane collection system Gas-to-Energy (active 4-1-02) Years remaining, estimated by landfill 5 Date/year to open Date/year to close 5-26-98 - 2011 *Site 2 expansion - Cell 8A (13 acres) approved on 12-6-04. Mod. #47 approved Site 2 expansion, Cell 8B (12.7 ac.) approximate of the color of the col							
Leachate monitoring stations Scroundwater monitoring wells 43 Methane collection system Gas-to-Energy (active 4-1-02) Years remaining, estimated by landfill 5 Date/year to open Date/year to close 5-26-98 - 2011 *Site 2 expansion - Cell 8A (13 acres) approved on 12-6-04. Mod. #47 approved Site 2 expansion, Cell 8B (12.7 ac.) approximately approved on 12-6-04. Mod. #47 approved Site 2 expansion, Cell 8B (12.7 ac.) approximately approved on 12-6-04. Mod. #47 approved Site 2 expansion, Cell 8B (12.7 ac.) approximately approved on 12-6-04. Mod. #47 approved Site 2 expansion, Cell 8B (12.7 ac.) approximately approved on 12-6-04. Mod. #47 approved Site 2 expansion, Cell 8B (12.7 ac.) approximately approved on 12-6-04. Mod. #47 approved Site 2 expansion, Cell 8B (12.7 ac.) approximately approved on 12-6-04. Mod. #47 approved Site 2 expansion, Cell 8B (12.7 ac.) approximately approved on 12-6-04. Mod. #47 approved Site 2 expansion, Cell 8B (12.7 ac.) approximately approved on 12-6-04. Mod. #47 approved Site 2 expansion, Cell 8B (12.7 ac.) approximately approved Site 2 expansion, Cell 8B (12.7 ac.) approximately approved Site 2 expansion, Cell 8B (12.7 ac.) approximately approved Site 2 expansion, Cell 8B (12.7 ac.) approximately approved Site 2 expansion, Cell 8B (12.7 ac.) approximately approved Site 2 expansion, Cell 8B (12.7 ac.) approximately approved Site 2 expansion, Cell 8B (12.7 ac.) approximately approved Site 2 expansion, Cell 8B (12.7 ac.) approximately approved Site 2 expansion, Cell 8B (12.7 ac.) approximately approved Site 2 expansion, Cell 8B (12.7 ac.) approximately approved Site 2 expansion, Cell 8B (12.7 ac.) approximately approved Site 2 expansion, Cell 8B (12.7 ac.) approximately approved Site 2 expansion, Cell 8B (12.7 ac.) approximately approved Site 2 expansion, Cell 8B (12.7 ac.) approximately approved Site 2 expansion, Cell 8B (12.7 ac.) approximately approved Site 2 expansion, Cell 8B (12.7 ac.) approximately approved Site 2 expansion, Cell 8B (12.7 ac.) approximate							
Second							
Methane collection system Gas-to-Energy (active 4-1-02) Years remaining, estimated by landfill 5 Date/year to open Date/year to close 5-26-98 - 2011 *Site 2 expansion - Cell 8A (13 acres) approved on 12-6-04. Mod. #47 approved Site 2 expansion, Cell 8B (12.7 ac.) approximately approved Site 2 expansion, Cell 8B (12.7 ac.) approximately approved Site 2 expansion, Cell 8B (12.7 ac.) approximately app				,			
Years remaining, estimated by landfill 5		Giu				4-1-02)	
Nate/year to open Date/year to close		Vears rema				1 1 02)	
*Site 2 expansion - Cell 8A (13 acres) approved on 12-6-04. Mod. #47 approved Site 2 expansion, Cell 8B (12.7 ac.) approaches a constant of the constant of th							
TOTAL WASTE ACCEPTED Gate cu. yds tons tons/day gate cu/yds tons wo fot tons/day gate cu/yds tons wo fot tons/day date cu/yds date cu			o oben Date/vea	r to close - 3	5-26-98 - 2011		
gate cu. yds tons tons/day gate cu/yds. tons % of to 2003 2,661,210 806,427 3,102 84,000 25,455 3 2004 2,593,587 785,935 3,023 81,528 24,705 3 2005 2,805,300 850,091 3,270 75,864 22,989 3 2003 State of Origin: Illinois, Wisconsin 2004 State of Origin: Illinois, Wisconsin 2005 State of Origin: Illinois, Wisconsin Remaining Capacities: Jan. 1, 2005 and Jan. 1, 2006 2005 certified gate cu. yds. (tons) 15,688,000 (4,754,000) Audits and Inspections Solid Waste Mgt. Fees paid in 2005 \$1,200,779 Facility inspected by Illinois EPA, Des Plaines Regional Office & Lake Count						expansion, Cell 8B (1	2.7 ac.) approved
2003 2,661,210 806,427 3,102 84,000 25,455 3 2004 2,593,587 785,935 3,023 81,528 24,705 3 2005 2,805,300 850,091 3,270 75,864 22,989 3 Remaining Capacities: Jan. 1, 2005 and Jan. 1, 2005 State of Origin: Illinois, Wisconsin 2005 State of Origin: Illinois, Wisconsin Visconsin 2005 certified gate cu. yds. (tons) 15,688,000 (4,754,000) Audits and Inspections Audits and Inspections Facility inspected by \$1,200,779 Facility inspected by Illinois EPA, Des Plaines Regional Office & Lake Count			acres) approved on	12-6-04. Mod.	#47 approved Site 2 e	expansion, Cell 8B (1	2.7 ac.) approved
2004 2,593,587 785,935 3,023 81,528 24,705 3 2005 2,805,300 850,091 3,270 75,864 22,989 3 Remaining Capacities: Jan. 1, 2005 and Jan. 1, 2005 State of Origin: Illinois, Wisconsin Remaining Capacities: Jan. 1, 2005 and Jan. 1, 2006 2005 certified gate cu. yds. (tons) 15,688,000 (4,754,000) Audits and Inspections Solid Waste Mgt. Fees paid in 2005 \$1,200,779 Facility inspected by Illinois EPA, Des Plaines Regional Office & Lake Count		pansion - Cell 8A (13	acres) approved on Waste	12-6-04. Mod. Received:	#47 approved Site 2 e 2003, 2004, 2005		
2005 2,805,300 850,091 3,270 75,864 22,989 3 2003 State of Origin: Illinois, Wisconsin 2004 State of Origin: Illinois, Wisconsin Remaining Capacities: Jan. 1, 2005 and Jan. 1, 2006 2005 certified gate cu. yds. (tons) 15,688,000 (4,754,000) 2006 certified gate cu. yds. (tons) 13,985,000 (4,238,000) Audits and Inspections Solid Waste Mgt. Fees paid in 2005 \$1,200,779 Facility inspected by Illinois EPA, Des Plaines Regional Office & Lake County		pansion - Cell 8A (13	waste	Received:	#47 approved Site 2 e 2003, 2004, 2005 OUT-OF-	STATE WASTE AG	
2003 State of Origin: Illinois, Wisconsin 2004 State of Origin: Illinois, Wisconsin 2005 State of Origin: Illinois, Wisconsin Remaining Capacities: Jan. 1, 2005 and Jan. 1, 2006 2005 certified gate cu. yds. (tons) 15,688,000 (4,754,000) 2006 certified gate cu. yds. (tons) 13,985,000 (4,238,000) Audits and Inspections Solid Waste Mgt. Fees paid in 2005 \$1,200,779 Facility inspected by Illinois EPA, Des Plaines Regional Office & Lake County	3-16-06.	pansion - Cell 8A (13 TOTAL gate cu. yds	Waste Waste ACCEP tons	Received: TED tons/day	#47 approved Site 2 e 2003, 2004, 2005 OUT-OF- gate cu/yds.	STATE WASTE AG	ССЕРТЕВ
Remaining Capacities: Jan. 1, 2005 and Jan. 1, 2006	3-16-06. 2003	TOTAL gate cu. yds 2,661,210	Waste WASTE ACCEP tons 806,427	Received: TED tons/day 3,102	#47 approved Site 2 e 2003, 2004, 2005 OUT-OF- gate cu/yds. 84,000	STATE WASTE AG tons 25,455	CCEPTED % of total
Remaining Capacities: Jan. 1, 2005 and Jan. 1, 2006 2005 certified gate cu. yds. (tons) 15,688,000 (4,754,000) 2006 certified gate cu. yds. (tons) 13,985,000 (4,238,000) Audits and Inspections Solid Waste Mgt. Fees paid in 2005 \$1,200,779 Facility inspected by Illinois EPA, Des Plaines Regional Office & Lake Count	2003 2004	TOTAL gate cu. yds 2,661,210 2,593,587	Waste Waste Waste ACCEP tons 806,427 785,935	Received: TED tons/day 3,102 3,023	#47 approved Site 2 e 2003, 2004, 2005 OUT-OF- gate cu/yds. 84,000 81,528	STATE WASTE AG tons 25,455 24,705	CCEPTED % of total 3
2006 certified gate cu. yds. (tons) 13,985,000 (4,238,000) Audits and Inspections Solid Waste Mgt. Fees paid in 2005 \$1,200,779 Facility inspected by Illinois EPA, Des Plaines Regional Office & Lake Count	2003 2004 2005 2003 State	TOTAL gate cu. yds 2,661,210 2,593,587 2,805,300 e of Origin: Illinois, V	Waste Waste Waste ACCEP tons 806,427 785,935 850,091	Received: TED tons/day 3,102 3,023 3,270	#47 approved Site 2 e 2003, 2004, 2005 OUT-OF- gate cu/yds. 84,000 81,528 75,864	STATE WASTE AG tons 25,455 24,705 22,989	CCEPTED % of total 3 3 3 3
Audits and Inspections Solid Waste Mgt. Fees paid in 2005 \$1,200,779 Facility inspected by Illinois EPA, Des Plaines Regional Office & Lake Count	2003 2004 2005 2003 State	TOTAL gate cu. yds 2,661,210 2,593,587 2,805,300 of Origin: Illinois, V	Waste Waste Waste ACCEP tons 806,427 785,935 850,091 Visconsin 2004 S	Received: TED tons/day 3,102 3,023 3,270 State of Origin:	#47 approved Site 2 e 2003, 2004, 2005 OUT-OF- gate cu/yds. 84,000 81,528 75,864 Illinois, Wisconsin	5TATE WASTE AG tons 25,455 24,705 22,989 2005 State of Original	CCEPTED % of total 3 3 3 3
Solid Waste Mgt. Fees paid in 2005 \$1,200,779 Facility inspected by Illinois EPA, Des Plaines Regional Office & Lake Count	2003 2004 2005 2003 State	TOTAL gate cu. yds 2,661,210 2,593,587 2,805,300 c of Origin: Illinois, V	Waste Waste Waste Waste ACCEP tons 806,427 785,935 850,091 Wisconsin 2004 S Remaining Cap	12-6-04. Mod. Received: TED tons/day 3,102 3,023 3,270 State of Origin: pacities: Jan	#47 approved Site 2 e 2003, 2004, 2005 OUT-OF- gate cu/yds. 84,000 81,528 75,864 Illinois, Wisconsin 1. 1, 2005 and Jan	25,455 24,705 22,989 2005 State of Original Control of	CCEPTED % of total 3 3 3 in: Illinois,
Solid Waste Mgt. Fees paid in 2005 \$1,200,779 Facility inspected by Illinois EPA, Des Plaines Regional Office & Lake Count	2003 2004 2005 2003 State	TOTAL gate cu. yds 2,661,210 2,593,587 2,805,300 of Origin: Illinois, V	Waste Waste ACCEP tons 806,427 785,935 850,091 Wisconsin 2004 S Remaining Cap	Received: TED tons/day 3,102 3,023 3,270 State of Origin: eacities: Januards. (tons)	#47 approved Site 2 e 2003, 2004, 2005 OUT-OF- gate cu/yds. 84,000 81,528 75,864 Illinois, Wisconsin 1. 1, 2005 and Jan 15,688,000	\$\frac{\text{tons}}{\text{tons}} \\ 25,455 \\ 24,705 \\ 22,989 \\ 2005 \text{ State of Original}\$	3 3 3 in: Illinois,
Facility inspected by Illinois EPA, Des Plaines Regional Office & Lake Count	2003 2004 2005 2003 State	TOTAL gate cu. yds 2,661,210 2,593,587 2,805,300 of Origin: Illinois, V	Waste Waste Waste Waste ACCEP tons 806,427 785,935 850,091 Visconsin 2004 S Remaining Cap certified gate cu. ye	Received: TED tons/day 3,102 3,023 3,270 State of Origin: eacities: Jan ds. (tons) ds. (tons)	#47 approved Site 2 e 2003, 2004, 2005 OUT-OF- gate cu/yds. 84,000 81,528 75,864 Illinois, Wisconsin 1. 1, 2005 and Jan 15,688,000 13,985,000	\$\frac{\text{tons}}{\text{tons}} \\ 25,455 \\ 24,705 \\ 22,989 \\ 2005 \text{ State of Original}\$	3 3 3 in: Illinois,
	2003 2004 2005 2003 State	TOTAL gate cu. yds 2,661,210 2,593,587 2,805,300 of Origin: Illinois, V	Waste Waste Waste Waste ACCEP tons 806,427 785,935 850,091 Wisconsin 2004 S Remaining Cap certified gate cu. year	Received: TED tons/day 3,102 3,023 3,270 State of Origin: acities: Jan ds. (tons) ds. (tons)	#47 approved Site 2 e 2003, 2004, 2005 OUT_OF= gate cu/yds. 84,000 81,528 75,864 Illinois, Wisconsin 1. 1, 2005 and Jan 15,688,000 13,985,000	\$\frac{\text{tons}}{\text{tons}} \\ 25,455 \\ 24,705 \\ 22,989 \\ 2005 \text{ State of Original}\$	3 3 3 in: Illinois,

OwnerOperatorOnyx Zion Landfill Inc.**Onyx Zion Landfill Inc.**701 N. Green Bay Road701 N. Green Bay RoadZion, IL 60099Zion, IL 60099Contact: James A. LewisContact: James A. Lewis

2 847-599-5900 **2** 847-599-5900

^{**}An affiliate of Onyx Waste Services, 125 S. 84th St., Suite 200, Milwaukee, WI 53214, 414-479-7800 and a subsidiary of Onyx North America, 1605 Main St., Ste. 904, Sarasota, FL 34236, 941-953-9111 and Veolia Environnement, France.

Prairie View Recycling and Disposal Facility

County	Will
Municipality	Wilmington
Location	29755 S. Prairie View Dr.
Location 2	815-423-5120
Hours of operation	MonFri.: 6 a.m 5 p.m.; Sat.: 6 a.m noon
Waste accepted	Municipal, nonhazardous special, C & D debris recycling*
Tipping fee	\$33 per ton
Owner	Will County Land Use Department, Waste Services Div.
Operator	Waste Management of Illinois Inc.**

^{*}Waste accepted from Will County and adjoining municipalities that are partially in Will County. Waste receipts (in tons) are calculated, not reported.

Facility Facts		
Identification number	1971105050	
Design capacity, cu.yds.	30,196,438	
Total permitted landfill area, acres	408	
Permitted disposal area, acres	223	
Highest permitted elevation, feet (msl)	795	
Leachate monitoring stations	10	
Groundwater monitoring wells	29	
Methane collection system	Proposed; flare	
Years remaining, estimated by landfill	21	
Date/year to open Date/year to close	2004-2027*	

^{*}Development permit application issued on 9-24-03. Phase 1A south (8.06 ac.) opened and operating permit was issued on 1-16-04. Site started accepting waste on 1-19-04. Phase 1B south (5.76 ac.) opened on 3-3-04. Phase 1 north disposal area opened on 9-13-04. Phase 2 west disposal area opened on 12-21-04. Mod. #11 approved the operation of Phase 2 East area on 11-14-05.

Waste Received: 2003, 2004, 2005

	TOTAL WASTE ACCEPTED			OUT-OF-ST	TATE WASTE ACCEPTED		
	gate cu. yds	tons	tons/day	gate cu/yds.	tons	% of total	
2003	0	0	0	0	0	0	
2004	1,885,665	571,414	2,198	0	0	0	
2005	1,876,777	568,720	2,187	0	0	0	
2003 State	e of Origin: N/A	2004 State of Origin:	Illinois only	2005 State of Origin: I	llinois only	_	

Remaining Capacities: Jan. 1, 2005 and Jan. 1, 2006

2005 certified gate cu. yds. (tons)	78,022,000	(23,643,000)
2006 certified gate cu. yds. (tons)	61,258,000	(18,563,000)

Audits and Inspections

Solid Waste Mgt. Fees paid in 2005	\$849,161
Facility inspected by	Illinois EPA, Des Plaines Regional Office

Contacts

Owner Operator

Will County Land Use Department, Waste Services Div. 58 E. Clinton St., Suite 500 Joliet, IL 60432 Contact: Dean Olson

2 815-774-7891

**A subsidiary of Waste Management of IL & Waste Management Inc. Midwest, 1001 Fannin, Suite 4000, Houston, TX 77002, 713-512-6200. Regional Office: Waste Management of Illinois Inc., 1411 Opus Place, Suite 400, Downers Grove, IL 60515, 630-724-8400.

Miver	Bend Prairie	Lanuin				
			County	Cook		
Municipality			Dolton			
			Location	801 E. 138th St.		
			cation 🖀	773-264-8508	7	
		Hours of o		MonSat.: 5:30 a.		
			accepted pping fee	Municipal, nonhaz		
		11	Owner	Land & Lakes Co.	aru	
			Owner	Land & Lakes Co.		
			5 per ator	Dana & Dakes Co.		
			Facilit	y Facts		
		Identification		0310690003		
	TF. 4.3	Design capacity		10,800,000		
		rmitted landfill ar		68		
		mitted disposal ar mitted elevation, f		55 690		
		achate monitoring		12		
		achate monitoring indwater monitor	,	29		
		Methane collectio		Gas-to-Energy		
		ining, estimated by		9		
		o open Date/year		12-31-77 - 2015		
Permit wa	s renewed on 8-9-04.	1 2				
		Waste	Received:	2003, 2004, 20	05	
	TOTAL	WASTE ACCEP	TED	OUT-	OF-STATE WAS	TE ACCEPTED
	gate cu. yds	tons	tons/da	y gate cu/y	ds. tons	% of total
2003	663,684	201,116	774	28,189	8,542	4
2004	716,530	217,130	835	2,630	797	< 1
2005	737,276	223,417	859	585	177	< 1
2003 State	e of Origin: Illinois, Ir	ndiana 2004 Stat	te of Origin:	Illinois, Indiana	2005 State of Origi	n: Illinois, Indiana
	F	Remaining Cap	acities: Ja	n. 1, 2005 and	Jan. 1, 2006	
2005 certified gate cu. yds. (tons)			5,517,00	00	(1,672,000)	
2006 certified gate cu. yds. (tons)		6,635,00	00	(2,011,000)		
			A 1!4 1	Towns and		
	C 11.11			Inspections		
Solid Waste Mgt. Fees paid in 2005			\$250,030	ni	or.	
		Facility insp	pected by	Illinois EPA, Des	Plaines Regional O	ttice
			Con	tacts		
Owner				Operator		
	akes Co.			Land & Lakes Co.		

123 N. Northwest Highway, P.O. Box 778 Park Ridge, IL 60068-0778 Contact: James J. Cowhey, Jr. 8 847-825-5000

Land & Lakes Co. 123 N. Northwest Highway, P.O. Box 778 Park Ridge, IL 60068-0778 Contact: James J. Cowhey, Jr. ☎ 847-825-5000

Settler's Hill Recycling and Disposal Facility County Kane Municipality Batavia Location 1031 E. Fabyan Parkway **Location** 630-232-7664 Mon.-Sat.: 6 a.m. - 6 p.m. Hours of operation Waste accepted Municipal, nonhazardous special Tipping fee \$45 per ton Owner Kane County Dept. of Environmental Management Operator Waste Management of Illinois Inc.**

Facility Facts				
Identification number	0890100009			
Design capacity, cu.yds.	24,000,000			
Total permitted landfill area, acres	291			
Permitted disposal area, acres	197			
Highest permitted elevation, feet (msl)	903			
Leachate monitoring stations	9			
Groundwater monitoring wells	20			
Methane collection system	Gas-to-Energy & flares			
Years remaining, estimated by landfill	<1			
Date/year to open Date/year to close	1982 - 2006*			
*Paralaraharan antari dan mantaharan antaharan 221.00 Phara 10D (7.5 anna) diamantaharan 10.4.04				

^{*}Per local agreement, site must close on or before 12-31-06. Phase 10B (7.5 acres) disposal area was approved on 10-4-04.

Waste Received: 2003, 2004, 2005

	TOTAL WASTE ACCEPTED			OUT-OF-ST	ATE WASTE ACCEPTED		
	gate cu. yds	tons	tons/day	gate cu/yds.	tons	% of total	
2003	4,766,833	1,444,495	5,556	0	0	0	
2004	2,461,334	745,859	2,869	0	0	0	
2005	2,485,345	753,135	2,897	0	0	0	
2003 State	e of Origin: Illinois only	2004 State o	f Origin: Illinois only	2005 State of C	rigin: Illinois only		

Remaining Capacities: Jan. 1, 2005 and Jan. 1, 2006 2005 certified gate cu. yds. (tons) 4,651,000 (1,409,000) 2006 certified gate cu. yds. (tons) 2,648,000 (802,000)

Audits and Inspections				
Solid Waste Mgt. Fees paid in 2005	\$1,033,519			
Facility inspected by	Illinois EPA Des Plaines Regional Office			

Contacts

OwnerOperatorKane County Dept. of Environmental ManagementWaste Management of Illinois Inc.**719 S. Batavia Ave.1031 E. Fabyan ParkwayGeneva, IL 60134Batavia, IL 60510Contact: Tim HarbaughContact: Ian Johnson

2 630-208-5173 **2** 630-232-7664 **2** 630-232-7664

^{**}A subsidiary of Waste Management of IL & Waste Management Inc. Midwest, 1001 Fannin, Suite 4000, Houston, TX 77002, 713-512-6200. Regional Office: Waste Management of Illinois Inc., 1411 Opus Place, Suite 400, Downers Grove, IL 60515, 630-724-8400.

34th Street Material Recovery & Recycling Facility (Active)

Facility acreage

County	Cook
Municipality	Chicago
Location	3757 W. 34th St.
Location 2	773-843-3341
Hours of operation	Continuous from 5 a.m. Mon 5 p.m. Sat.
Waste accepted	Municipal, recyclables*
Tipping fee	N/A
Owner	Chicago Department of Streets & Sanitation
Operator	Allied Waste Transportation Inc.**

^{*}Blue Bag recycling participant only. Overnight storage of waste permitted 1-31-03. New operator on 2-15-03. AKA Chicago Sorting Center - 34th Street.

Facility Facts		
Identification number	0316300004	
Opened, year	1995	

Waste Received: 2003, 2004, 2005

8.3

	Tons per vear	Tons per day (average)
2003	166,525	653
2003 2004 2005	167,975	654
2005	155,897	621

Inspections

Facility inspected by Illinois EPA, Des Plaines Regional Office & Chicago Department of Environment

Contacts

Owner Operator	Owner	Operator

Chicago Department of Streets & Sanitation

Michael J. Picardi

Robert Kalebich

121 N. LaSalle St., Room 704

Chicago, IL 60602

3757 W. 34th St.

Chicago, IL 60623

372-744-4611

773-927-6773

^{**}A subsidiary of Allied Waste Industries Inc., 6969 E. Mayo Boulevard, Scottsdale, AZ 85260, 480-627-2700. Regional Office: 13832 S. Kostner, Crestwood, IL 60445, 708-824-3060.

America i	n Wood Recycling Transfe	r Station (Active)
	Coun	ty Cook
	Municipali	ty Hoffman Estates
	Location	on 1601 Beverly Road & Prairie Stone
	Location	N/A
	Hours of operation	on MonFri.: 7 a.m 4 p.m.; Sat.: 7 a.m 3 p.m.*
	Waste accepto	ed Landscape waste only
	Tipping f	ee \$38/ton
	Own	er American Wood Recycling Inc.
	Operat	or American Wood Recycling Inc.
Open nine mo	onths during the year.	
	F	acility Facts
	Identification numb	er 0314490002
	Opened, ye	ar 1996
	Facility acrea	ge 5.01
	Waste Rece	ived: 2003, 2004, 2005
	Tons per year	Tons per day (average)
	18,692	87
003		
003 004	0	0

|--|

Illinois EPA, Des Plaines Regional Office Facility inspected by

Operator

Contacts

American Wood Recycling Inc.	American Wood Recycling Inc.
2560 Beverly Rd.	16077 Depot Place
Hoffman Estates, IL 60192	Prairie View, IL 60069
8 47-426-6354	8 47-426-6354

Owner

Apollo Disposal Service Transfer Station (Active)

County	Kankakee
Municipality	Momence
Location	120 E. Industrial Drive
Location 2	815-472-3332
Hours of operation	MonSat.: 7 a.m 5 p.m.
Waste accepted	Municipal
Tipping fee	\$38/ton
Owner	Allied Waste Transportation Inc.**
Operator	Allied Waste Transportation Inc.**

Facility Facts

Identification number	0910650003
Opened, year	1997
Facility acreage	<1

Waste Received: 2003, 2004, 2005

	Tons per year	Tons per day (average)
2003	25,489	100
2004	29,112	115
2005	62,715	247

Inspections

Facility inspected by Illinois EPA, Des Plaines Regional Office & Kankakee County Planning Department

Contacts

Owner	Operator

Allied Waste Transportation Inc.**

John Larsen

120 E. Industrial Dr.

Momence, IL 60954

815-472-3332

Allied Waste Transportation Inc.**

John Larsen

120 E. Industrial Dr.

Momence, IL 60954

815-472-3332

^{**}A subsidiary of Allied Waste Industries Inc., 6969 E. Mayo Boulevard, Scottsdale, AZ 85260, 480-627-2700. Regional Office: 13832 S. Kostner, Crestwood, IL 60445, 708-824-3060.

ARC Disposal & Recycling (Active)

Cook
Mt. Prospect
2101 S. Busse Road
847-981-0091
MonFri.: 6 a.m 9 p.m.; Sat.: 6 a.m 6 p.m.
Municipal, industrial, commercial
\$47/ton
ARC Disposal & Recycling**
ARC Disposal & Recycling**

Facility Facts

T.1	0210040001
Identification number	0318040001
Opened, year	1984
Facility acreage	3.28*

^{*}Site consists of two buildings to accommodate separate waste and recyclables and operation of a LSW transfer area.

Waste Received: 2003, 2004, 2005

	Tons per year	Tons per day (average)
2003	331,741	1,180
2004	352,456	1,248
2005	311,969	1,016

Inspections

Facility inspected by Illinois EPA, Des Plaines Regional Office

Contacts

Owner	Operator

ARC Disposal & Recycling**

Bernie Boer, Operations Manager

2101 S. Busse Road

Mt. Prospect, IL 60056

847-981-0091 Ext. 148

ARC Disposal & Recycling**

Mike O'Brien

2101 S. Busse Road

Mt. Prospect, IL 60056

847-981-0091 Ext. 143

^{**}A subsidiary of Republic Services Inc., 110 SE 6th St., Suite 2800, Ft. Lauderdale, FL 33301, 954-769-2400.

Banner - Western Transfer & Recycling Center (Active)

County	Will
Municipality	Rockdale
Location	2100 Moen Ave.
Location 2	815-725-4200
Hours of operation	MonFri.: 6 a.m 5 p.m.
Waste accepted	Municipal, landscape waste (limited), recyclables*
Tipping fee	N/A
Owner	Waste Management of Illinois Inc.
Operator	Waste Management of Illinois Inc.**

*Accepts inter-company waste only.

Facility Facts

Identification number	1970850012
Opened, year	1993
Facility acreage	4.62

Waste Received: 2003, 2004, 2005

	Tons per year	Tons per day (average)
2003	153,238	563
2004	81,505	312
2005	81,505	312

Inspections

Facility inspected byIllinois EPA, Des Plaines Regional Office & Will County Land Use Department, Waste Services Division

Contacts

Owner Operator

Waste Management of Illinois Inc.

Waste Management of Illinois Inc.**

Dean Van der Baan

Mark Batherson

 Dean Van der Baan
 Mark Batherson

 1411 Opus Place, Suite 400
 2100 Moen Ave.

 Downers Grove, IL 60515
 Rockdale, IL 60436

 ☎ 630-724-8400
 ☎ 815-423-5120

^{**}A subsidiary of Waste Management Inc. Midwest, 1001 Fannin, Suite 4000, Houston, TX 77002, 713-512-6200.

Batavia Transfer Station (New)

County	Kane
Municipality	Batavia
Location	766 Hunter DrB
Location 2	630-879-3587
Hours of operation	MonFri.: 6 a.m 6 p.m.; Sat.: 6 a.m 2 p.m. (holidays or
•	inclement weather until 6 p.m.)
Waste accepted	Municipal, landscape waste, recyclable materials*
Tipping fee	N/A
Owner	Onyx Waste Services Midwest Inc.**
Operator	Onyx Waste Services Midwest Inc.**

*Maximum 1,250 tons per day

Facility Facts

Identification number	0894138157
Opened, year	2005*
Facility acreage	5

*Opened, 12-15-05

Waste Received: 2003, 2004, 2005

	Tons per year	Tons per day (average)
2003	0	0
2004 2005	0	0
2005	0	0

Was not asked to report because it just opened.

Inspections

Facility inspected by Illinois EPA, Des Plaines Regional Office

Contacts

Owner Operator

Onyx Waste Services Midwest Inc.**
James C. Maher

1525 Kautz Rd., Suite 1000 West Chicago, IL 60185

2 630-587-1144

Onyx Waste Services Midwest Inc.**

Raymond Strong 2750 Shermer Road Northbrook, IL 60062-7709

2 847-272-4145

^{**}An affiliate of Onyx Waste Services, 125 S. 84th St., Suite 200, Milwaukee, WI 53214, 414-479-7800 and a subsidiary of Onyx North America, 1605 Main St., Ste. 904, Sarasota, FL 34236, 941-953-9111 and Veolia Environnement, France.

Best Lawns Transfer Station (Active)

Cook
Streamwood
1435 Yorkshire Drive
630-213-7900
MonFri.: 6:30 a.m 5 p.m.; Sat.: 7 a.m noon
Landscape waste only
N/A
Best Lawns Inc.**
Best Lawns Inc.

Facility Facts

Identification number	0313065042
Opened, year	1995
Facility acreage	2.98

Waste Received: 2003, 2004, 2005

	Tons per year	Tons per day (average)
2003	0	0
2004 2005	0	0
2005	0	0

Tons per year and average tons per day are unknown.

Inspections

Facility inspected by Illinois EPA, Des Plaines Regional Office

Contacts

Owner	Operator
-------	----------

Best Lawns Inc.**

Michael Cavaliere

1435 Yorkshire Drive

Streamwood, IL 60137

630-213-7900

Best Lawns Inc.

Michael Cavaliere

1435 Yorkshire Drive

Streamwood, IL 60107

630-213-7900

^{**}Trust #8822, West Suburban Bank, 711 S. Westmore Ave., Lombard, IL 60148, 630-916-1195.

C & L Landscape	Waste Transf	er Station	(Active)
-----------------	---------------------	------------	----------

County	Cook
Municipality	Chicago Heights
Location	56 E. 25th St.
Location 2	630-879-3006
Hours of operation	MonFri.: 7 a.m 5 p.m.; Sat.: 7 a.m 12 noon
Waste accepted	Landscape waste only
Tipping fee	N/A
Owner	C & L LLC
Operator	Skyline Disposal Co. Inc.

Facility Facts

Identification number	0310455101
Opened, year	2000
Facility acreage	3

Waste Received: 2003, 2004, 2005

	Tons per year	Tons per day (average)
2003	0	0
2004	0	0
2005	0	0

Tons per year and average tons per day are unknown.

Inspections

Facility inspected by Illinois EPA, Des Plaines Regional Office

Contacts

Owner	Operator	
	01 1; D	

C & L LLC Skyline Disposal Co. Inc.
Clem DeLuca Gary Blue
66 E. 24th St.
Chicago Heights, IL 60411 Chicago Heights, IL 60411

☎ 630-879-3006 **☎** 708-754-5460

Calumet Transfer Station* (Active)

County	Cook
Municipality	Chicago
Location	2040 E. 106th St.
Location 2	312-284-5201
Hours of operation	24 hours per day
Waste accepted	Municipal
Tipping fee	N/A
Owner	Liberty Waste Services of Illinois LLC**
Operator	Liberty Waste Services of Illinois LLC**
	<u> </u>

*Also known as Liberty Waste.

Facility Facts

Identification number	0316005603
Opened, year	1998
Facility acreage	28
Facility acreage	28

Waste Received: 2003, 2004, 2005

	Tons per year	Tons per day (average)
2003	250,957	984
2004	279,960	1,089
2005	0	0

Tons per year and average tons per day are unknown.

Inspections

Illinois EPA, Des Plaines Regional Office & Chicago Facility inspected by

Department of Environment

Contacts

Liberty Waste Services of Illinois LLC** Liberty Waste Services of Illinois LLC** James Lanenga James Lanenga 2400 S. Loomis St. 2400 S. Loomis St. Chicago, IL 60608 Chicago, IL 60608 **2** 312-492-0014 **2** 312-492-0014

^{**}A subsidiary of Allied Waste Industries Inc., 6969 E. Mayo Boulevard, Scottsdale, AZ 85260, 480-627-2700. Regional Office: 13832 S. Kostner, Crestwood, IL 60445, 708-824-3060.

CID Transfer Station (Active)

p.m. (24 hours a day)
Illinois Inc.**
Illinois Inc.**
-

New name, 5-20-04.

Facility Facts

Identification number	0310395011
Opened, year	1995
Facility acreage	13.6

Waste Received: 2003, 2004, 2005

	Tons per year	Tons per day (average)
2003	22,462	46
2004	3,149	74
2005	16,307	60

Inspections

Facility inspected by Illinois EPA, Des Plaines Regional Office & Chicago Department of Environment

Contacts

Owner	Operator

Waste Management of Illinois Inc.**

Scott Combis

Scott Combis

Scott Combis

138th & I-94, P.O. Box 1309

Calumet City, IL 60409

₹ 773-646-3099

Waste Management of Illinois Inc.**

Scott Combis

138th & I-94, P.O. Box 1309

Calumet City, IL 60409

₹ 773-646-3099

**A subsidiary of Waste Management of IL & Waste Management Inc. Midwest, 1001 Fannin, Suite 4000, Houston, TX 77002, 713-512-6200. Regional Office: Waste Management of Illinois Inc., 1411 Opus Place, Suite 400, Downers Grove, IL 60515, 630-724-8400.

Citiwaste Transfer Station (Active)

County	Will
Municipality	Joliet
Location	808 S. Joliet St.
Location T	815-723-3200
Hours of operation	MonSat.: 5:00 a.m 6:00 p.m.
Waste accepted	C & D debris, landscape waste, recyclables (no garbage)
Tipping fee	N/A
Owner	Citiwaste Transfer Inc.**
Operator	Citiwaste Transfer Inc.**

Facility Facts

Identification number	1978093002
Opened, year	1994
Facility acreage	4.91

Waste Received: 2003, 2004, 2005

	Tons per year	Tons per day (average)
2003	46,244	178
2004	46,225	177
2005	50,992	178

Inspections

Facility inspected byIllinois EPA, Des Plaines Regional Office & Will County Land Use Department, Waste Services Division

Contacts

Owner	Operator

Citiwaste Transfer Inc.**Citiwaste Transfer Inc.**Randy SalmichRandy Salmich808 S. Joliet St.808 S. Joliet St.Joliet, IL 60436Joliet, IL 60436☎ 815-723-3200☎ 815-723-3200

^{**}A subsidiary of Allied Waste Industries Inc., 6969 E. Mayo Boulevard, Scottsdale, AZ 85260, 480-627-2700. Regional Office: 13832 S. Kostner, Crestwood, IL 60445, 708-824-3060.

City Waste Transfer (Active)

County	Cook
Municipality	Chicago
Location	2464 S. Laflin St.
Location T	312-491-1154
Hours of operation	MonFri.: 5 a.m 8 p.m.; Sat.: 5 a.m 2 p.m.
Waste accepted	Municipal, recyclables
Tipping fee	N/A
Owner	City Transfer Systems**
Operator	City Transfer Systems

Facility Facts

Identification n	umber	0316310003
Opened	d, year	1984
Facility a	creage	1.25

Waste Received: 2003, 2004, 2005

	Tons per year	Tons per day (average)
2003	178,500	700
2004	179,900	700
2005	0	0

Tons per year and average tons per day are unknown.

Inspections

Facility inspected by

Illinois EPA, Des Plaines Regional Office & Chicago
Department of Environment

Contacts

Owner Operator

City Transfer Systems**City Transfer SystemsJames LanengaJames Lanenga745 McClintock Dr., Suite 2302464 S. Laflin Ave.Burr Ridge, IL 60608Chicago, IL 60608☎ 312-492-0014☎ 312-492-0014

^{**}A subsidiary of Allied Waste Industries Inc., 6969 E. Mayo Boulevard, Scottsdale, AZ 85260, 480-627-2700. Regional Office: 13832 S. Kostner, Crestwood, IL 60445, 708-824-3060.

	County	Cook
	Municipality	Elgin
	Location	1320 Spaulding Road
	Location 2	847-931-2900
	Hours of operation	MonFri.: 7 a.m 5 p.m.
	Waste accepted	Landscape waste only
	Tipping fee	N/A
	Owner	Midwest Compost LLC
	Operator	Midwest Compost LLC
	Facili	ity Facts
	Identification number	0314385091
	Opened, year	2001
	Facility acreage	5.1
	Waste Received	l: 2003, 2004, 2005
T	ons per year	Tons per day (average)
2003	0	0
2004	0	0
2005	0	0
Tons per year and average		
	Insp	ections
	Facility inspected by	Illinois EPA, Des Plaines Regional Office
	Co	ntacts
Owner		Operator
Midwest Compost LLC		Midwest Compost LLC
Charles J. Murphy		Charles J. Murphy
1320 Spaulding Road		1320 Spaulding Road
Elgin, IL 60120		Elgin, IL 60120
☎ 847-931-2900		☎ 847-931-2900

D & D Loop Transfer-Laflin* (Active)

Count	y Cook
Municipalit	y Chicago
Location	n 2251 S. Laflin St.
Location 2	312-225-6774
Hours of operation	n 24 hours per day
Waste accepted	d Municipal, C & D debris
Tipping fe	e N/A
Owne	r Allied Waste of North America Inc.**
Operato	r Allied Waste Transportation Inc.**

*AKA Loop Transfer - Laflin

Facility Facts

Identification number	0316310014
Opened, year	1989
Facility acreage	5.6

Waste Received: 2003, 2004, 2005

	Tons per year	Tons per day (average)
2003	386,791	1,517
2004	305,547	1,189
2005	0	0

Tons per year and average tons per day are unknown.

Inspections

Facility inspected by Illinois EPA, Des Plaines Regional Office & Chicago Department of Environment

Contacts

Owner Operator

Allied Waste of North America Inc.**

James Lanenga

2400 S. Loomis St.

Chicago, IL 60608

■ 312-492-0014

Allied Waste Transportation Inc.**

James Lanenga

2400 S. Loomis St.

Chicago, IL 60608

■ 312-492-0014

^{**}A subsidiary of Allied Waste Industries Inc., 6969 E. Mayo Boulevard, Scottsdale, AZ 85260, 480-627-2700. Regional Office: 13832 S. Kostner, Crestwood, IL 60445, 708-824-3060.

Des Plaines Transfer Station (Active)

Cook
Des Plaines
1111 Joseph J. Schwab Rd.
847-391-5300
MonFri.: 7 a.m 6 p.m.
Leaves, woodchips, clean C & D debris (from municipal
projects)*
N/A
City of Des Plaines, City Hall
City of Des Plaines, Public Works

*Maximum amounts: 2,000 cu. yds. concrete & clean asphalt; 6,000 cu. yds. dirt/sand; 10,000 cu. yds. leaves.

Facility Facts

Identification number	0310630073
Opened, year	1994
Facility acreage	2.8*

*Expansion approved, 3-22-05.

Waste Received: 2003, 2004, 2005

	Tons per year	Tons per day (average)
2003	0	0
2004	0	0
2005	0	0

Tons per year and average tons per day are unknown.

Inspections

Facility inspected by Illinois EPA, Des Plaines Regional Office

Contacts

Owner Operator

City of Des Plaines, City Hall David Niemeyer 1420 Miner St. Des Plaines, IL 60016

2 847-391-5300

City of Des Plaines, Public Works

Christine W. Bajor 1111 Joseph Schwab Road

Des Plaines, IL 60016

2 847-391-5464

Disposal Management Systems Inc. (Active, now closed)

County	Cook
Municipality	DesPlaines
Location	103 Sell Road
Location T	847-375-9626
Hours of operation	N/A*
Waste accepted	C & D debris, pallets, cardboard
Tipping fee	N/A
Owner	Disposal Management Systems Inc.
Operator	Disposal Management Systems Inc.
+G 1	

*Ceased accepting waste, 11-3-05. Certified closed, 1-27-06.

Facility Facts

Identification number 0310635488	
Opened, year 2003	
Facility acreage < 1	

Waste Received: 2003, 2004, 2005

	Tons per year	Tons per day (average)
2003	0	0
2004	0	0
2005	0	0

Tons per year and average tons per day are unknown.

Inspections

Facility inspected by Illinois EPA & Des Plaines Regional Office

Contacts

Owner Operator

Disposal Management Systems Inc.Disposal Management Systems Inc.Joe AndersonJoe Anderson420 Cutters Mill Ln.420 Cutters Mill Ln.Schaumburg, IL 60194Schaumburg, IL 60194☎ 847-884-7676☎ 847-884-7676

DK (LSW) Transfer Station (Active)

County	Lake
Municipality	Lake Bluff
Location	30088 N. Skokie Hwy.
Location 2	847-689-0266
Hours of operation	MonFri.: 7:45 a.m 4 p.m.; Sat.: 7:45 a.m 1 p.m.
Waste accepted	Landscape waste only*
Tipping fee	\$16/cu. yd.
Owner	Scott Byron & Co.
Operator	DK Organics LLC**
	- 8

*Amount accepted not to exceed 1,200 cu yds per day.

Facility Facts

Identification number	0970750009
Opened, year	2002
Facility acreage	1.51

Waste Received: 2003, 2004, 2005

	Tons per year	Tons per day (average)
2003	11,189	0
2004 2005	9,459	0
2005	9,385	0

Inspections

Facility inspected by Illinois EPA, Des Plaines Regional Office & Lake County Health Department

Contacts

Owner Operator

Scott Byron & Co. Scott Byron 30088 N. Skokie Highway Lake Bluff, IL 60044

2 847-689-0266

**New operator as of 8-18-03.

DK Organics LLC**

David Gorter

725 N. Skokie Highway Lake Bluff, IL 60044

2 847-234-5499

DuKane	Transfer	Facility	(Active)
Dulkunc		1 acity	(1 1 C C I (C)

County	DuPage
Municipality	West Chicago
Location	East of Powis Road, South of North Ave.
Location 2	630-587-5672
Hours of operation	4:00 a.m. Mon 12:00 p.m. Saturday
Waste accepted	Municipal, landscape, recyclables*
Tipping fee	N/A
Owner	Groot Industries Inc.
Operator	Crown Recycling & Waste Services Inc.
43 1 (4 12 000 4 1	

*Not to exceed 3,000 tons per day

Facility Facts

Identification number	0430905819
Opened, year	1999
Facility acreage	6.3

Waste Received: 2003, 2004, 2005

	Tons per year	Tons per day (average)
2003	518,053	1,733
2004	0	0
2005	0	0

Tons per year and average tons per day are unknown.

Inspections

Facility inspected byIllinois EPA, Des Plaines Regional Office & DuPage County
Dept. of Economic Development and Planning

Contacts

Owner Operator

Groot Industries Inc.

Neil Andersen

2500 Landmeier Road

Crown Recycling & Waste Services Inc.

Neil Andersen

2500 Landmeier Road

Elk Grove Village, IL 60007 Elk Grove Village, IL 60007

2 847-734-6400 **2** 847-734-6400

Dupage yard waste Transfer Station (Active)		
County	DuPage	
Municipality	West Chicago	

Location	1195 W. Washington St.
Location 2	630-876-8900
Hours of operation	MonFri.: 7 a.m 4 p.m.
Waste accepted	Landscape waste only
Tipping fee	N/A
Owner	Midwest Compost LLC
Operator	Midwest Compost LLC

Facility Facts

Identification number	0430905794
Opened, year	1996
Facility acreage	1

Waste Received: 2003, 2004, 2005

	Tons per year	Tons per day (average)
2003	0	0
2004	0	0
2005	0	0

Tons per year and average tons per day are unknown.

Inspections

Facility inspected by

Illinois EPA, Des Plaines Regional Office & DuPage County
Dept. of Economic Development and Planning

Contacts

Owner	Operator

Midwest Compost LLCMidwest Compost LLCCharles J. MurphyCharles J. Murphy1195 W. Washington St.1195 W. Washington St.West Chicago, IL 60185West Chicago, IL 60185☎ 630-876-8900☎ 630-876-8900

	County	Will
	Municipality	Bolingbrook
	Location	449 Murphy Road
	Location 2	630-898-3333
	Hours of operation	MonSat.: 7:30 a.m 4:30 p.m.
	Waste accepted	Landscape waste only
	Tipping fee	N/A
	Owner	Joan Tameling
	Operator	E.C. Rizzi & Assoc. Inc.
	Facil	ity Facts
	Identification number	1974155082
	Opened, year	1997
	Facility acreage	3.3
	Waste Received	: 2003, 2004, 2005
	Tons per year	Tons per day (average)
2003	0	0
2004	0	0
2005	0	0
Tons per ye	ar and average tons per day are unknown.	
	Insp	ections
	Facility inspected by	Illinois EPA, Des Plaines Regional Office & Will County Land Use Department, Waste Services Division

Contacts	
Owner	Operator
Joan Tameling	E.C. Rizzi & Assoc. Inc.
7500 S. Madison St.	31 W. 310 Schoger Dr.
Willowbrook, IL 60521	Naperville, IL 60564
2 630-323-7171	2 630-898-3333

Eco Materials Waukegan LSW Transfer Station* (New)

County	Lake
Municipality	Waukegan
Location	1020 Elizabeth St
Location 2	847-662-0760
Hours of operation	MonSat.: 6 a.m 7 p.m.
Waste accepted	Landscape waste
Tipping fee	N/A
Owner	Thelen Sand and Gravel Inc.
Operator	Eco Materials Inc.

*New name and operator as of 1-11-06

Facility Facts

Identification number	0971905328
Opened, year	2005*
Facility acreage	<1
racinty acreage	<1

*New, 10-24-05

Waste Received: 2003, 2004, 2005

	Tons per year	Tons per day (average)
2003	0	0
2004 2005	0	0
2005	0	0

Was not asked to report in 2005.

Inspections

Facility inspected by Illinois EPA, Des Plaines Regional Office & Lake County Health Department

Contacts

Owner Operator

Thelen Sand and Gravel Inc. Timothy Krum 28955 W. IL Rt. 173 Antioch, IL 60002-9116

2 847-662-0760

Eco Materials Inc.
Mark Holtcamp
28955 W. IL Rt. 173
Antioch, IL 60002-9116
8 847-662-0760

Glencoe Water	Tower Site	& Material	Storage Fac	cility (Active)

County	Cook
Municipality	Glencoe
Location	1900 Frontage Rd.
Location 2	847-835-4111
Hours of operation	MonSat.: 6 a.m - 6 p.m. (seasonal)
Waste accepted	Landscape waste only
Tipping fee	N/A
Owner	Village of Glencoe, Public Works Dept.
Operator	Village of Glencoe, Public Works Dept.

Facility Facts

Identification number	0310995024
Opened, year	2002
Facility acreage	2.5

Waste Received: 2003, 2004, 2005

	Tons per year	Tons per day (average)
2003	1,909	0
2004	1,912	0
2005	1,160	0

Inspections

Facility inspected by Illinois EPA, Des Plaines Regional Office

Contacts

Owner	Operator

Village of Glencoe, Public Works Dept.Village of Glencoe, Public Works Dept.David C. MauDavid C. Mau675 Village Court675 Village CourtGlencoe, IL 60022Glencoe, IL 60022-1369☎ 847-835-4111☎ 847-835-4111

Greenwood Development (Active) County Cook Municipality Maywood 1301 Greenwood Ave. Location Location **2** 708-344-5000 Mon.-Sat.: 6 a.m. - 6 p.m. Hours of operation Landscape waste only* Waste accepted Tipping fee N/A Greenwood Development LLC Owner

*Not to exceed 3,000 tons per year.

Facility Facts

Operator

Identification number	0311835117
Opened, year	2003*
Facility acreage	<1

Greenwood Development LLC

*Opened, 5-6-03

2 708-344-5000

Waste Received: 2003, 2004, 2005

	Tons per year	Tons per day (average)
2003	0	0
2004	0	0
2005	0	0

Tons per year and average tons per day are unknown.

Inspections

Facility inspected by Illinois EPA, Des Plaines Regional Office

2 708-344-5000

Contacts

Owner	Operator
Owner	Operator

Greenwood Development LLC

Dale Brooks

1201 Greenwood Ave.

Maywood, IL 60153

Greenwood Development LLC

Dale Brooks

1201 Greenwood Ave.

Maywood, IL 60153

Groen Waste Services/Crestwood Transfer Station (Active)

County	Cook
Municipality	Crestwood
Location	4330 W. 137th Place
Location 2	708-389-6389
Hours of operation	MonFri.: 5 a.m 10 p.m.; Sat.: 5 a.m 3 p.m.
Waste accepted	Municipal, landscape waste, recyclables
Tipping fee	\$63.50/ton
Owner	Allied Waste Transportation Inc.**
Operator	Groen Waste Services

Facility Facts

Identification number	0310600001
Opened, year	1981
Facility acreage	3.04
racinty acreage	3.04

Waste Received: 2003, 2004, 2005

	Tons per year	Tons per day (average)
2003	342,196	1,351
2004	334,452	1,317
2005	300,781	1,188

Inspections

Facility inspected by Illinois EPA, Des Plaines Regional Office

Contacts

Owner	Operator
Allied Waste Transportation Inc.**	Groen Waste Serv

Allied Waste Transportation Inc.**

John Larsen

13701 S. Kostner Ave.

Crestwood, IL 60445

708-385-8252

Groen Waste Services

John Larsen

13701 S. Kostner Ave.

Crestwood, IL 60445

708-385-8252

^{**}A subsidiary of Allied Waste Industries Inc., 6969 E. Mayo Boulevard, Scottsdale, AZ 85260, 480-627-2700. Regional Office: 13832 S. Kostner, Crestwood, IL 60445, 708-824-3060.

Groot Industries/Chicago Transfer Station (Active)

County	Cook
Municipality	Chicago
Location	6747 N. Elmhurst Road
Location 2	773-242-1977
Hours of operation	Mon.: 12:00 a.m Sun: 12:00 a.m.
Waste accepted	Municipal, C & D debris
Tipping fee	N/A
Owner	Groot Industries Inc.
Operator	Groot Industries Inc.

Facility Facts

Identification number	0316760001
Opened, year	1983
Facility acreage	6

Waste Received: 2003, 2004, 2005

	Tons per year	Tons per day (average)
2003	502,161	1,931
2004	563,985	2,169
2005	553,616	2,121

Inspections

Illinois EPA, Des Plaines Regional Office & Chicago Facility inspected by Department of Environment

Contacts

Owner Operator

Groot Industries Inc. Groot Industries Inc. Bob Cordell Bob Cordell 2500 Landmeier Road 2500 Landmeier Road

Elk Grove Village, IL 60007 Elk Grove Village, IL 60007

2 847-734-6400 **2** 847-734-6400

	County	Cook
	Municipality	McCook
	Location	8475 W. 53rd St.
	Location 2	708-485-0900
	Hours of operation	MonSat.: 24 hours/day (with 1 hour for cleanup)
	Waste accepted	Municipal, landscape waste, recyclables N/A
	Tipping fee Owner	Groot Industries Inc.
	Operator	Groot Industries Inc.
	9674001	5100v 111ddiot.140 1114.
	Facil	ity Facts
	Identification number	0311740016
	Opened, year	1988
	Facility acreage	4.9
	Waste Received	1: 2003, 2004, 2005
	Tons per year	Tons per day (average)
2003	195,411	752
2004	0	0
2005	0	0
	Insp	pections
	Facility inspected by	Illinois EPA, Des Plaines Regional Office
	Со	ontacts
Owner		Operator
Groot Industries Inc.		Groot Industries Inc.
Neil Andersen		Neil Andersen
2500 Landmeier Road		2500 Landmeier Road
2300 Landineter Road		Elk Grove Village, IL 60007
Elk Grove Village, IL 60	0007	
Elk Grove Village, IL 60 847-734-6400	0007	2 847-734-6400
Elk Grove Village, IL 60	0007	
Elk Grove Village, IL 60	0007	
Elk Grove Village, IL 60	0007	
Elk Grove Village, IL 60	0007	
Elk Grove Village, IL 60	0007	
Elk Grove Village, IL 60	0007	
Elk Grove Village, IL 60	0007	
Elk Grove Village, IL 60	0007	
Elk Grove Village, IL 60	0007	
Elk Grove Village, IL 60	0007	
Elk Grove Village, IL 60	0007	
Elk Grove Village, IL 60	0007	

Harvey 7	Transfer	Station	(Active)
----------	----------	---------	----------

County	Cook
Municipality	Harvey
Location	298 E. 152nd St.
Location T	708-331-6066
Hours of operation	MonFri.: 6 a.m 9 p.m.; Sat. 6 a.m - 4 p.m.
Waste accepted	C & D debris & landscape waste
Tipping fee	N/A
Owner	J & L Enterprises
Operator	Contractors Recycling Service
•	

Facility Facts

Identification number	0311110039
Opened, year	2002
Facility acreage	1/2

Waste Received: 2003, 2004, 2005

	Tons per year	Tons per day (average)
2003	12,500	50
2004	14,000	60
2005	14,000	60

Inspections

Facility inspected by Illinois EPA, Des Plaines Regional Office

Contacts

Owner Operator		
o miles	Owner	Operator

J & L EnterprisesContractors Recycling ServiceLouis MeneghinDon Stienstra

298 E. 152nd St.; P. O. Box 2308 P.O. Box 1426 Harvey, IL 60426 South Holland, IL 60473

☎ N/A **☎** 708-331-6066

Highland Park LSW	Transfer	Station ((Active)
—			(

County	Lake
Municipality	Highland Park
Location	1150 Half Day Road
Location 2	847-432-0807
Hours of operation	MonFri.: 7 a.m 5 p.m.
Waste accepted	Landscape waste only*
Tipping fee	N/A
Owner	City of Highland Park, Public Services Center
Operator	City of Highland Park, Public Services Center
+0	

*Services only Highland Park.

Facility Facts

Identification number	0970500007
Opened, year	2001
Facility acreage	5

Waste Received: 2003, 2004, 2005

	Tons per year	Tons per day (average)
2003	50	1
2004 2005	50	1
2005	50	3

Inspections

Facility inspected by Illinois

Illinois EPA, Des Plaines Regional Office & Lake County Health Department

Contacts

Owner Operator

City of Highland Park, Public Services Center Bob McCraren, Facilities Manager 1150 Half Day Road Highland Park, IL 60035

2 847-432-0807

City of Highland Park, Public Services Center

Bob McCraren, Facilities Manager

1150 Half Day Road Highland Park, IL 60035

2 847-432-0807

Homewood Scavenger Service Transfer Station (Active)

County	Cook
Municipality	East Hazel Crest
Location	17415 S. Ashland Ave.
Location 2	708-798-1004
Hours of operation	MonFri.: 5 a.m 4 p.m.
Waste accepted	Municipal
Tipping fee	N/A
Owner	Star Investments LLC**
Operator	Homewood Scavenger Service Inc.

Facility Facts

Identification number	0310750002
Opened, year	1983
Facility acreage	1

Waste Received: 2003, 2004, 2005

	Tons per year	Tons per day (average)
2003	0	0
2004	0	0
2005	0	0

Tons per year and average tons per day are unknown.

Inspections

Facility inspected by Illinois EPA, Des Plaines Regional Office

Contacts

Owner

Star Investments LLC**
Tom Agema
17415 S. Ashland Ave.
East Hazel Crest, IL 60429
708-798-1004

**New owner, 12-13-04.

Operator

Homewood Scavenger Service Inc. Tom Agema 17415 S. Ashland Ave. East Hazel Crest, IL 60429

2 708-798-1004

Hooker Street Transfer Station* (Active)

County	Cook
Municipality	Chicago
Location	1500 N. Hooker St.
Location 2	312-994-6031
Hours of operation	MonSun.: 24 hours daily
Waste accepted	Municipal
Tipping fee	N/A
Owner	Waste Management of Illinois Inc.
Operator	Waste Management of Illinois Inc.**
*F 1 1 W . M . M . /C1: T	C C

*Formerly known as Waste Management-Metro/Chicago Transfer Station. New name, 4-13-04.

Facility Facts

Identification number	0316000052
Opened, year	1981
Facility acreage	7.95

Waste Received: 2003, 2004, 2005

	Tons per year	Tons per day (average)
2003	0	0
2004	356,930	1,151
2005	322,426	884

Inspections

Facility inspected by Illinois EPA, Des Plaines Regional Office & Chicago Department of Environment

Contacts

Owner Operator

Waste Management of Illinois Inc. Waste Management of Illinois Inc. **

 Dean Van der Baan
 Henry Parker

 1411 Opus Place, Suite 400
 1500 N. Hooker St.

 Downers Grove, IL 60515
 Chicago, IL 60622

 ☎ 630-724-8400
 ☎ 312-915-4780

^{**}A subsidiary of Waste Management of IL & Waste Management Inc. Midwest, 1001 Fannin, Suite 4000, Houston, TX 77002, 713-512-6200. Regional Office: Waste Management of Illinois Inc., 1411 Opus Place, Suite 400, Downers Grove, IL 60515, 630-724-8400.

JKS Ventures Inc. (Active)

County	Cook
Municipality	Melrose Park
Location	3800 W. Lake Avenue - A
Location 2	708-338-3408
Hours of operation	MonSat.: 6 a.m. to 6 p.m.
Waste accepted	Landscape waste only*
Tipping fee	\$40/ton
Owner	LaSalle National Trust, North America**
Operator	JKS Ventures Inc.***
47 1 01 10	200

^{*}Landscape waste may be stored for a maximum of three days or 300 tons, whichever occurs first, before transfer.

Facility Facts

0311860039
1994
<1

Waste Received: 2003, 2004, 2005

	Tons per year	Tons per day (average)
2003	0	0
2004	0	0
2005	10,800	260

Inspections

Facility inspected by Illinois EPA, Des Plaines Regional Office

Contacts

Owner

LaSalle National Trust, North America**
Nancy A. Stack
135 S. LaSalle St., Suite 1840
Chicago, IL 60603

312-904-2000

Operator

JKS Ventures Inc.***
Josephine DiFronzo

8601 W. Bryn Mawr, Suite 116

Chicago, IL 60631 **2** 773-714-9330

^{**}Trust #117478.

^{***}New operator address, phone, and contact person as of 5-27-03.

Municipality Cicero Location 1800 S. Laramie Ave. Location 2708-652-0025 Hours of operation MonSat.: 5 a.m 6 p.m. Waste accepted Municipal, recyclables, C & D debris Tipping fee Sol/ton Owner Frank F. Kucera Co. Operator Frank F. Kucera Co. Facility Facts Identification number 0310510004 Opened, year 1984 Facility acreage 2.35 Waste Received: 2003, 2004, 2005 Tons per vear Tons per day (average) 2003 0		County	Cook
Location			Cicero
Hours of operation MonSat.: 5 a.m 6 p.m.			1800 S. Laramie Ave.
Waste accepted Municipal, recyclables, C & D debris		Location 2	708-652-0025
Tipping fee \$50/ton Owner Frank F. Kucera Co.			
Nowner Frank F. Kucera Co.			
Tacility Facts Identification number O310510004 Opened, year 1984 Facility acreage 2.35			
Tacility Facts 1dentification number 0310510004 1984 1984 1984 1984 1984 1984 1984 1984 1984 1984 1985 19			
Identification number 0310510004 Opened, year 1984 Facility acreage 2.35		Operator	Frank F. Kucera Co.
Opened, year 1984 Facility acreage 2.35		Facili	ity Facts
Second		Identification number	0310510004
Second			1984
Tons per year Tons per day (average) 2003 0 0 2004 0 0 0 2005 0 Tons per year and average tons per day are unknown. Inspections Facility inspected by Illinois EPA, Des Plaines Regional Office Contacts Owner Operator Frank F. Kucera Co. Dan Aichinger 1800 S. Laramie Ave. Cicero, IL 60850 Contacts Cicero, IL 60850			2.35
Tons per vear Tons per day (average) 2003 0 0 2004 0 0 0 2005 0 Tons per year and average tons per day are unknown. Inspections Facility inspected by Illinois EPA, Des Plaines Regional Office Contacts Owner Operator Frank F. Kucera Co. Dan Aichinger 1800 S. Laramie Ave. Cicero, IL 60850 Cicero, IL 60850		Waste Received	: 2003, 2004, 2005
2004 0 0 2005 0 0 Tons per year and average tons per day are unknown. Seriality inspected by Illinois EPA, Des Plaines Regional Office Contacts Owner Operator Frank F. Kucera Co. Dan Aichinger Dan Aichinger 1800 S. Laramie Ave. Cicero, IL 60850 O Dan Aichinger Seriality inspected by Illinois EPA, Des Plaines Regional Office			
2004 0 0 2005 0 0 Tons per year and average tons per day are unknown. Inspections	2003	0	0
2005 0 Tons per year and average tons per day are unknown. Inspections Facility inspected by Illinois EPA, Des Plaines Regional Office Contacts Owner Operator Frank F. Kucera Co. Dan Aichinger Dan Aichinger 1800 S. Laramie Ave. Cicero, IL 60850 O Dan Aichinger Cicero, IL 60850			
Tons per year and average tons per day are unknown. Inspections			
Contacts Owner Operator Frank F. Kucera Co. Dan Aichinger Dan Aichinger 1800 S. Laramie Ave. Cicero, IL 60850 Cicero, IL 60850		Insp	ections
Owner Operator Frank F. Kucera Co. Dan Aichinger Dan Aichinger 1800 S. Laramie Ave. Cicero, IL 60850 Cicero, IL 60850		Facility inspected by	Illinois EPA, Des Plaines Regional Office
Frank F. Kucera Co. Dan Aichinger 1800 S. Laramie Ave. Cicero, IL 60850 Frank F. Kucera Co. Dan Aichinger 1800 S. Laramie Ave. Cicero, IL 60850		Со	ntacts
Dan Aichinger 1800 S. Laramie Ave. Cicero, IL 60850 Dan Aichinger 1800 S. Laramie Ave. Cicero, IL 60850 Cicero, IL 60850	Owner		Operator
Dan Aichinger 1800 S. Laramie Ave. Cicero, IL 60850 Dan Aichinger 1800 S. Laramie Ave. Cicero, IL 60850 Cicero, IL 60850	Frank F. Kucera Co.		Frank F. Kucera Co.
1800 S. Laramie Ave. 1800 S. Laramie Ave. Cicero, IL 60850 Cicero, IL 60850			
☎ 708-652-0025 ☎ 708-652-0025			
	2 708-652-0025		2 708-652-0025

Lake Forest Transfer Facility (Active)

County	Lake
Municipality	Lake Forest
Location	1381 W. Kennedy Road-B
Location 2	847-234-5499
Hours of operation	Daily: 7 a.m 7 p.m.
Waste accepted	Landscape waste for Lake Forest only*
Tipping fee	Free to residents
Owner	City of Lake Forest
Operator	DK Organics LLC**

^{*}Active mainly on weekends. Under contract with city, for city residents only.

Facility Facts

0970805082
1998
<1

Waste Received: 2003, 2004, 2005

	Tons per year	Tons per day (average)
2003	0	0
2004	0	0
2005	0	0

Under contract, seldom used

Inspections

Facility inspected by Illinois EPA, Des Plaines Regional Office & Lake County Health Department

Contacts

Owner

City of Lake Forest Elizabeth Marquez 220 E. Deer Path Lake Forest, IL 60045 847-615-4218

**New operator as of 8-18-03.

Operator

DK Organics LLC**
David Gorter
725 N. Skokie Highw

725 N. Skokie Highway Lake Bluff, IL 60044 ☎ 847-234-5499

Land &	Lakes/Wheeling	LSW Transfer	(Active)

County	Lake
Municipality	Deerfield
Location	21488 N Milwaukee Ave.
Location 2	847-520-1857
Hours of operation	MonSat.: 5:30 a.m 5:30 p.m.
Waste accepted	landscape waste only
Tipping fee	\$18/cu. yds.
Owner	Prairie Recreational Development Inc.
Operator	Land & Lakes Yard Waste Reclamation Inc.**

Facility Facts

Identification number	0978120004
Opened, year	2004*
Facility acreage	<1

*Opened, 5-20-04

Waste Received: 2003, 2004, 2005

	Tons per year	Tons per day (average)
2003	0	0
2004	0	0
2005	0	0

Tons per year and average tons per day are unknown.

Inspections

Facility inspected by Illinois EPA, Des Plaines Regional Office & Lake County Health Department

Contacts

Owner Operator

Prairie Recreational Development Inc. James J. Cowhey, Jr. 123 N. Northwest Highway, P.O. Box 778 Park Ridge, IL 60068-0778

2 847-825-5000

**A subsidiary of Land and Lakes Company.

Land & Lakes Yard Waste Reclamation Inc.**
James J. Cowhey, Jr.

123 N. Northwest Highway, P.O. Box 778

Park Ridge, IL 60068-0778

2 847-825-5000

Land & Lakes/Willow Ranch (LSW) Transfer Station (Active)

Will
Romeoville
1371 N. Joliet Road*
708-720-5100
MonFri.: 5 a.m 5 p.m.; Sat.: 5 a.m 3:30 p.m.
Landscape waste only
\$14/cu. yd.
Chicago Title Land and Trust Co.
Land & Lakes Yard Waste Reclamation Inc.**

*See also Willow Ranch Composting Inc. Maximum volume shall not exceed 3,000 cu. yds. per day.

Facility Facts

Identification nun	nber 1978030003
Opened,	year 2003*
Facility acre	reage < 1
4.0 1.7.00.00	

*Opened, 5-22-03.

Waste Received: 2003, 2004, 2005

	Tons per year	Tons per day (average)
2003	0	0
2004	0	0
2005	0	0

Tons per year and average tons per day are unknown.

Inspections

Facility inspected byIllinois EPA, Des Plaines Regional Office & Will County Land Use Department, Waste Services Division

Contacts

Owner Operator

Chicago Title Land and Trust Co. Jane Zakerzewski 85 W. Algonquin Rd. Arlington Heights, IL 60005 ■ 847-758-4857 Land & Lakes Yard Waste Reclamation Inc.**
James J. Cowhey, Jr.
123 N. Northwest Highway, P.O. Box 778
Park Ridge, IL 60068-0778

8847-825-5000

Liberty Waste/McCook Transfer Station (Active)

County	Cook
Municipality	McCook
Location	5100 S. Lawndale Ave.
Location 2	N/A
Hours of operation	MonFri.: 6 a.m 6 p.m.; Sat.: 6 a.m noon
Waste accepted	Municipal, landscape, used tires, recyclables, C & D debris
Tipping fee	N/A
Owner	Liberty Waste Services of Illinois LLC**
Operator	Liberty Waste Services of McCook LLC**

Facility Facts

Identification number	0311745027
Opened, year	1997
Facility acreage	11.7

Waste Received: 2003, 2004, 2005

	Tons per year	Tons per day (average)
2003	150,500	590
2004	158,118	615
2005	0	0

Tons per year and average tons per day are unknown.

Inspections

Facility inspected by Illinois EPA, Des Plaines Regional Office

Contacts

Owner	Operator

Liberty Waste Services of Illinois LLC**

James Lanenga

2400 S. Loomis St.

Chicago, IL 60608

■ 312-492-0014

Liberty Waste Services of McCook LLC**

James Lanenga

2400 S. Loomis St.

Chicago, IL 60608

■ 312-492-0014

^{**}A subsidiary of Allied Waste Industries Inc., 6969 E. Mayo Boulevard, Scottsdale, AZ 85260, 480-627-2700. Regional Office: 13832 S. Kostner, Crestwood, IL 60445, 708-824-3060.

Loop Transfer - 64th Street (Active)

County	Cook
Municipality	Chicago
Location	16 W. 64th St.
Location 2	773-994-6031
Hours of operation	MonSun.: 24 hours per day
Waste accepted	Municipal*
Tipping fee	N/A
Owner	Allied Waste of North America Inc.**
Operator	Loop Transfer Inc.
*N-11-200 - 1-/110011	

*Not to exceed 1,200 cu. yds./day or 100 garbage trucks.

Facility Facts

Identification number	0316680003
Opened, year	1986
Facility acreage	5.9
·	

Waste Received: 2003, 2004, 2005

	Tons per year	Tons per day (average)
2003	180,847	709
2004	163,374	636
2005	0	0

Tons per year and average tons per day are unknown.

Inspections

Facility inspected by Illinois EPA, Des Plaines Regional Office & Chicago Department of Environment

Contacts

Owner	Operator

Allied Waste of North America Inc.**

James Lanenga

2400 S. Loomis St.

Chicago, IL 60608

■ 312-492-0014

Loop Transfer Inc.

James Lanenga

2400 S. Loomis St.

Chicago, IL 60608

■ 312-492-0014

^{**}A subsidiary of Allied Waste Industries Inc., 6969 E. Mayo Boulevard, Scottsdale, AZ 85260, 480-627-2700. Regional Office: 13832 S. Kostner, Crestwood, IL 60445, 708-824-3060.

Medill Material Recovery & Recycling Facility (Active)

County	Cook	
Municipality	Chicago	
Location 1633 W. Medill Ave.		
Location 773-843-3341		
Hours of operation	MonSat.: 24 hours	
Waste accepted	Municipal, recyclables*	
Tipping fee	N/A	
Owner	Chicago Department of Streets & Sanitation	
Operator	Allied Waste Transportation Inc.**	
1-1 - 11 11 1 1 1 1 1 1		

*Blue Bag recycling participant only. Overnight storage is allowed experimentally on 1-31-03. New operator as of 5-22-03.

Facility Facts

Identification number	0316075074
Opened, year	1995
Facility acreage	5.4

Waste Received: 2003, 2004, 2005

	Tons per year	Tons per day (average)
2003	199,100	781
2004	204,339	795
2005	189,749	756

Inspections

Facility inspected by

Illinois EPA, Des Plaines Regional Office & Chicago
Department of Environment

Contacts

Owner Operator

Chicago Department of Streets & Sanitation

Michael J. Picardi

Robert Kalebich

121 N. LaSalle St., Room 704

Chicago, IL 60602

3757 W. 34th St.

Chicago, IL 60623

372-744-4611

773-927-6773

^{**}A subsidiary of Allied Waste Industries Inc., 6969 E. Mayo Boulevard, Scottsdale, AZ 85260, 480-627-2700. Regional Office: 13832 S. Kostner, Crestwood, IL 60445, 708-824-3060.

Meyer Material Co. (MDC Landscape Waste Transfer Station) (Active)

County	McHenry
Municipality	McHenry
Location	1819 N. Dot St.
Location 2	815-385-4920
Hours of operation	MonFri.: 7 a.m 5 p.m.
Waste accepted	Landscape waste
Tipping fee	N/A
Owner	Meyer Material Co.
Operator	Marengo Disposal Company

This two-acre site is leased and operated within the fooprint of the quarry's property by Marengo Disposal Company (MDC).

Facility Facts

	Identification number	1110600004
	Opened, year	2004*
	Facility acreage	2
*0 1.7.20.04		

*Opened, 7-29-04

Waste Received: 2003, 2004, 2005

	Tons per year	Tons per day (average)
2003	0	0
2004 2005	1,200	0
2005	1,250	0

Tons per day is seasonal

Inspections

Facility inspected by Illinois EPA, Des Plaines Regional Office & McHenry County Health Department

Contacts

Owner Operator

Meyer Material Co.Marengo Disposal CompanyAlan MillerGreg York1819 Dot St.1050 Greenlee St.McHenry, IL 60050Marengo, IL 60152☎ 815-331-7200☎ 815-568-7274

Midtown	Transfer	(Active)

County	Cook
Municipality	Chicago
Location	1220 W. Carroll Ave.
Location 2	312-492-0014
Hours of operation	MonFri.: 5 a.m 7 p.m.
Waste accepted	Municipal
Tipping fee	N/A
Owner	BFI Waste Systems of North America Inc.**
Operator	BFI Waste Systems of North America Inc.**
-	

Facility Facts

Identification number	0316280008
Opened, year	1982
Facility acreage	2 1.09

Waste Received: 2003, 2004, 2005

	Tons per year	Tons per day (average)
2003	180,979	710
2004	223,413	869
2005	0	0

Tons per year and average tons per day are unknown.

Inspections

Facility inspected by Illinois EPA, Des Plaines Regional Office & Chicago Department of Environment

Contacts

Owner	Operator

BFI Waste Systems of North America Inc.**

James Lanenga

1220 W. Carroll Ave.

Chicago, IL 60607

■ 312-492-0014

BFI Waste Systems of North America Inc.**

James Lanenga

1220 W. Carroll Ave.

Chicago, IL 60607

■ 312-492-0014

**A subsidiary of Allied Waste Industries Inc., 6969 E. Mayo Boulevard, Scottsdale, AZ 85260, 480-627-2700. Regional Office: 13832 S. Kostner, Crestwood, IL 60445, 708-824-3060.

Montgomery Landscape Waste Collection Site (Active)

County	Kane
Municipality	Montgomery
Location	891 Knell Road
Location 2	630-896-9241
Hours of operation	MonFri.: 7 a.m 3 p.m.
Waste accepted	Leaves*
Tipping fee	N/A
Owner	Village of Montgomery, Public Works Dept.
Operator	Village of Montgomery, Public Works Dept.
47 11 1 7 11 0 1 7 7 11 1	

^{*}Leaves are collected in the Fall from the Village only.

Facility Facts

Identification number	0894690004
Opened, year	2000
Facility acreage	<1

Waste Received: 2003, 2004, 2005

	Tons per year	Tons per day (average)
2003	0	0
2004	0	0
2005	0	0

Tons per year and average tons per day are unknown.

Inspections

Facility inspected by Illinois EPA, Des Plaines Regional Office

Contacts

Owner Operator

Village of Montgomery, Public Works Dept.Village of Montgomery, Public Works Dept.Mike PubentzMike Pubentz1300 S. Broadway Ave.1300 S. Broadway Ave.Montgomery, IL 60538Montgomery, IL 60538☎ 630-896-1354☎ 630-896-1354

Municipality Park Ridge Location 1440 W. Higgins Road Location ■ 847-692-2118 Hours of operation MonFri.: 8 a.m 7 p.m.	County	Cook
Location 847-692-2118	Municipality	Park Ridge
	Location	1440 W. Higgins Road
Hours of operation MonFri.: 8 a.m 7 p.m.	Location 2	847-692-2118
	Hours of operation	MonFri.: 8 a.m 7 p.m.
Waste accepted Landscape waste only	Waste accepted	Landscape waste only
Tipping fee N/A	Tipping fee	N/A
Owner Mr. K's Garden & Material Center	Owner	Mr. K's Garden & Material Center
Operator Mr. K's Garden & Material Center	Operator	Mr. K's Garden & Material Center

Facility Facts

Identification number	0312460019
Opened, year	1996
Facility acreage	2.19

Waste Received: 2003, 2004, 2005

	Tons per year	Tons per day (average)
2003	0	0
2004	0	0
2005	0	0

Tons per year and average tons per day are unknown.

Inspections

Facility inspected by Illinois EPA, Des Plaines Regional Office

Contacts

Owner	Operator

Mr. K's Garden & Material Center Mark Kowalski 1440 W. Higgins Road Park Ridge, IL 60068 ☎ 847-692-2118 Mr. K's Garden & Material Center Mark Kowalski 1440 W. Higgins Road Park Ridge, IL 60068 ☎ 847-692-2118

Northbrook Transfer Station (Active)

County	Cook
Municipality	Northbrook
Location	2750 Shermer Road
Location 🕿	847-272-4145
Hours of operation	MonFri.: 5 a.m 5 p.m.; Sat.: 5 a.m 2 p.m.
Waste accepted	Municipal, recyclables
Tipping fee	\$55/ton
Owner	Onyx Waste Services Midwest Inc.
Operator	Onyx Waste Services Midwest Inc.**

Facility Facts

Identification number	0312073004
Opened, year	1983
Facility acreage	1

Waste Received: 2003, 2004, 2005

	Tons per year	Tons per day (average)
2003	130,000	500
2004 2005	140,000	550
2005	145,000	571

Inspections

Facility inspected by Illinois EPA, Des Plaines Regional Office

Contacts

Onyx Waste Services Midwest Inc.Onyx Waste Services Midwest Inc.**Raymond StrongRaymond Strong2750 Shermer Road2750 Shermer RoadNorthbrook, IL 60062-7709Northbrook, IL 60062-7709★ 847-272-4145★ 847-272-4145

**An affiliate of Onyx Waste Services, 125 S. 84th St., Suite 200, Milwaukee, WI 53214, 414-479-7800 and a subsidiary of Onyx North America, 1605 Main St., Ste. 904, Sarasota, FL 34236, 941-953-9111 and Veolia Environnement, France.

Northwest Material Recovery & Recycling Facility (Active)

County	Cook
Municipality	Chicago
Location	750 N. Kilbourn Ave.
Location 2	773-473-6801
Hours of operation	Continuous from 5 a.m. Mon 5 p.m. Sat.
Waste accepted	Municipal, landscape waste, recyclables*
Tipping fee	N/A
Owner	Chicago Department of Streets & Sanitation
Operator	Allied Waste Transportation Inc.**
#D1 D 1: 1 0 :1 6	2.15.00

*Blue Bag recycling participant only. Overnight storage of waste is permitted. New operator on 2-15-03.

Facility Facts

0316265018
1995
10.01

Waste Received: 2003, 2004, 2005

	Tons per year	Tons per day (average)
2003	296,544	1,163
2004	334,250	1,301
2005	318,186	1,268

Inspections

Facility inspected by Illinois EPA, Des Plaines Regional Office & Chicago Department of Environment

Contacts

Chicago Department of Streets & Sanitation

Michael J. Picardi

Robert Kalebich

121 N. LaSalle St., Room 704

Chicago, IL 60602

3757 W. 34th St.

Chicago, IL 60623

372-744-4611

773-927-6773

^{**}A subsidiary of Allied Waste Industries Inc., 6969 E. Mayo Boulevard, Scottsdale, AZ 85260, 480-627-2700. Regional Office: 13832 S. Kostner, Crestwood, IL 60445, 708-824-3060.

Oak Forest Public Works (Active)

County	Cook
Municipality	Oak Forest
Location	5400 159th St.
Location 2	708-687-4050
Hours of operation	SunSat.: 7 a.m 3 p.m.
Waste accepted	Landscape waste only
Tipping fee	N/A
Owner	City of Oak Forest, Dept. of Public Works
Operator	City of Oak Forest, Dept. of Public Works

Facility Facts

Identification numb	per 0312195064
Opened, ye	ear 2003*
Facility acrea	nge <1

*Opened, 5-2-03

Waste Received: 2003, 2004, 2005

	Tons per year	Tons per day (average)
2003	0	0
2004	0	0
2005	0	0

Tons per year and average tons per day are unknown.

Inspections

Facility inspected by Illinois EPA, Des Plaines Regional Office & Chicago Department of Environment

Contacts

Owner Operator

City of Oak Forest, Dept. of Public Works

Troy Ishler

15440 S. Central Ave.

Oak Forest, IL 60452

708-535-4090

City of Oak Forest, Dept. of Public Works

Troy Ishler

15440 S. Central Ave.

Oak Forest, IL 60452

708-535-4090

Onyx Waste Services/Evanston Transfer (Active)

County	Cook
Municipality	Evanston
Location	1711 Church St.
Location T	847-328-3427
Hours of operation	MonSat.: 6 a.m 6 p.m.
Waste accepted	Municipal*
Tipping fee	\$67/ton
Owner	Onyx Waste Services Inc.**
Operator	Onyx Waste Services Inc.**

*Only accepts waste hauled by their own company.

Facility Facts

Identification number	0310810003
Opened, year	1984
Facility acreage	1.69

Waste Received: 2003, 2004, 2005

	Tons per year	Tons per day (average)
2003	5,000	750
2004	150,000	650
2005	185,000	730

Inspections

Facility inspected by Illinois EPA, Des Plaines Regional Office

Contacts

Owner	Operator
0	•
Owner	Operator

Onyx Waste Services Inc.**

Raymond Strong

2800 Shermer Road
Northbrook, IL 60062-7711

Onyx Waste Services Inc.**

Raymond Strong

2800 Shermer Road

Northbrook, IL 60062-7711

☎ 847-412-6100 **☎** 847-412-6100

^{**}An affiliate of Onyx Waste Services, 125 S. 84th St., Suite 200, Milwaukee, WI 53214, 414-479-7800 and a subsidiary of Onyx North America, 1605 Main St., Ste. 904, Sarasota, FL 34236, 941-953-9111 and Veolia Environnement, France.

Onyx Waste Services/Melrose Park Transfer (Active)

County	Cook
Municipality	Melrose Park
Location	4700 W. Lake St.
Location 2	708-345-7735
Hours of operation	24 hours per day
Waste accepted	Municipal
Tipping fee	N/A
Owner	Onyx Waste Services Inc.**
Operator	Onyx Waste Services Inc.**

Facility Facts

Identification number	0311865053
Opened, year	1998
Facility acreage	4

Waste Received: 2003, 2004, 2005

	Tons per year	Tons per day (average)
2003	505,000	1,942
2004	0	0
2005	0	0

Tons per year and average tons per day are unknown.

Inspections

Facility inspected by Illinois EPA, Des Plaines Regional Office

Contacts

Owner Opera	ator

Onyx Waste Services Inc.**Onyx Waste Services Inc.**Mike FenwickMike Fenwick4700 W. Lake St.4700 W. Lake St.Melrose Park, IL 60160Melrose Park, IL 60160☎ 708-345-7735☎ 708-345-7735

^{**}An affiliate of Onyx Waste Services, 125 S. 84th St., Suite 200, Milwaukee, WI 53214, 414-479-7800 and a subsidiary of Onyx North America, 1605 Main St., Ste. 904, Sarasota, FL 34236, 941-953-9111 and Veolia Environnement, France.

Planet Recovery Transfer Station* (Active)

County	Cook
Municipality	Chicago
Location	1750-1850 W. Carroll Ave.
Location 2	312-226-0092
Hours of operation	MonSun.: 24 hours
Waste accepted	Municipal, recyclables
Tipping fee	N/A
Owner	Allied Waste of North America Inc.**
Operator	Allied Waste Transportation Inc.**

Facility Facts

Identification number	0316280012
Opened, year	1985
Facility acreage	1.7
1 / /	1 7

Waste Received: 2003, 2004, 2005

	Tons per year	Tons per day (average)
2003	456,081	1,789
2004	510,702	1,987
2005	0	0

Tons per year and average tons per day are unknown.

Inspections

Facility inspected by

Illinois EPA, Des Plaines Regional Office & Chicago
Department of Environment

Contacts

Owner Operator

Allied Waste of North America Inc.**

James Lanenga

2400 S. Loomis St.

Chicago, IL 60608

■ 312-492-0014

Allied Waste Transportation Inc.**

James Lanenga

2400 S. Loomis St.

Chicago, IL 60608

■ 312-492-0014

^{**}A subsidiary of Allied Waste Industries Inc., 6969 E. Mayo Boulevard, Scottsdale, AZ 85260, 480-627-2700. Regional Office: 13832 S. Kostner Ave., Crestwood, IL 60445, 708-824-3060.

	County	Cook
	Municipality	Chicago
	Location	200 N. Talman Ave.
	Location 2	773-638-7676
	Hours of operation	MonFri.: 6 a.m 11 p.m.; Sat.: 6 a.m 5 p.m.
	Waste accepted	C & D debris
	Tipping fee	N/A
	Owner	Ravenswood Disposal Service Inc.
	Operator	Ravenswood Disposal Service Inc.
	TO 91	24 172 4
	Facil	ity Facts
	Identification number	0316270011
	Opened, year	1994
	Facility acreage	1.6
	Waste Received	1: 2003, 2004, 2005
	Tons per year	Tons per day (average)
2003	355,430	0
2004	369,600	1,400
2005	0	0
Tons per year ar	nd average tons per day are unknown.	
	Insp	ections
	Facility inspected by	Illinois EPA, Des Plaines Regional Office & Chicago Department of Environment
	('A	ntacts

Contacts		
Operator		
Ravenswood Disposal Service Inc.		
Branko Vardijan		
200 N. Talman Ave.		
Chicago, IL 60612		
2 773-638-7676		
	Operator Ravenswood Disposal Service Inc. Branko Vardijan 200 N. Talman Ave. Chicago, IL 60612	

READCO	LLC*	(Active))
		,,,,,,,,,,,,,,,,,,,,,,,,,,,,,,,,,,,,,,,	,

County	Lake
Municipality	Waukegan
Location	3030 W. 10th St.
Location 2	847-249-9120
Hours of operation	MonFri.: 7 a.m 4 p.m.; Sat.: 7 a.m noon
Waste accepted	Landscape waste only
Tipping fee	N/A
Owner	Norstates Bank (formerly Bank of Waukegan)
Operator	READCO LLC
*Name change 1 / 06 was formerly Pocks Ann Trucking	

*Name change, 1-4-06, was formerly Rocks-Ann Trucking.

Facility Facts

00053	0971900053	Identification number
	2003*	Opened, year
	1.1	Facility acreage
		Opened, year

*Permitted to operate 6-30-03.

Waste Received: 2003, 2004, 2005

	Tons per year	Tons per day (average)
2003	0	0
2004	0	0
2005	0	0

Tons per year and average tons per day are unknown.

Inspections

Facility inspected by Illinois EPA, Des Plaines Regional Office & Lake County Health Department

Contacts

Owner	Operator

Norstates Bank (formerly Bank of Waukegan)

READCO LLC

Barbara Richter

Fred Slayton

1601 N. Lewis Ave.

3030 10th St.

Waukegan II 60085

Waukegan, IL 60085 Waukegan, IL 60085
■ 847-244-6000 ■ 847-249-9120

River Bend Prairie Recycling & Transfer Facility* (Active)

County	Cook
Municipality	Chicago
Location	1300 E. 138th St.
Location T	773-995-7631
Hours of operation	MonSun.: 24 hours daily if necessary
Waste accepted	MSW, non-special bulk waste, landscape waste, recyclables
Tipping fee	N/A
Owner	Marina Developments Inc.**
Operator	Land & Lakes Co.
	·

*Also known as Land & Lakes Transfer Station. Maximum volume shall not exceed 1,000 tons per day.

Facility Facts

Identification number	0316550016
Opened, year	1999
Facility acreage	6.76

Waste Received: 2003, 2004, 2005

	Tons per year	Tons per day (average)
2003	0	0
2004	0	0
2005	0	0

Tons per year and average tons per day are unknown.

Inspections

Illinois EPA, Des Plaines Regional Office & Chicago Facility inspected by Department of Environment

Contacts

Owner

Marina Developments Inc.** James J. Cowhey, Jr. 123 N. Northwest Highway; P.O. Box 778 Park Ridge, IL 60068-0778

2 847-825-5000

**A subsidiary of Land and Lakes Company.

Operator

Land & Lakes Co. James J. Cowhey, Jr.

123 N. Northwest Highway, P.O. Box 778

Park Ridge, IL 60068-0778

2 847-825-5000

	County	Cook
	Municipality	Riverdale
	Location	13851 S. Ashland Ave.
	Location 2	708-388-9910
	Hours of operation	SunSat.: 24 hours daily
	Waste accepted	Municipal, recyclables, C&D debris
	Tipping fee	\$40/ton
	Owner	Tri-State Disposal Inc.
	Operator	Tri-State Disposal Inc.
New owner and operator		
	Facili	ity Facts
	Identification number	0312580014
	Opened, year	1997
	Facility acreage	11.47
	Waste Received	l: 2003, 2004, 2005
	Tons per year	Tons per day (average)
2003	0	0
2004	0	0
2005	162,654	0
	Insp	ections
	Facility inspected by	Illinois EPA, Des Plaines Regional Office
	Co	ntacts
Owner		Operator
		•
Owner Tri-State Disposal Inc. Sheryl Germany		Tri-State Disposal Inc.
		•

	шѕр	ections
	Facility inspected by	Illinois EPA, Des Plaines Regional Office
	Со	ntacts
Owner		Operator
Tri-State Disposal Inc. Sheryl Germany 13903 S. Ashland Ave. Riverdale, IL 60827 ☎ 708-388-9910		Tri-State Disposal Inc. Sheryl Germany 13903 S. Ashland Ave. Riverdale, IL 60827 ☎ 708-388-9910

Rolling Meadows Transfer Station (Active)

County	Cook
Municipality	Rolling Meadows
Location	3851 Berdnick St.
Location 2	847-776-7529
Hours of operation	MonFri.: 6 a.m 4 p.m.; Sat.: 6 a.m 11 a.m.
Waste accepted	Municipal
Tipping fee	\$45/ton (2 ton minimum)
Owner	City of Rolling Meadows, Public Works
Operator	Onyx Waste Services Inc.**

Facility Facts

Identification number	0312730009
Opened, year	1991
Facility acreage	2.5

Waste Received: 2003, 2004, 2005

	Tons per year	Tons per day (average)
2003	254,320	850
2004	0	0
2005	0	0

Tons per year and average tons per day are unknown.

Inspections

Illinois EPA, Des Plaines Regional Office Facility inspected by

Contacts

Owner	Operator

City of Rolling Meadows, Public Works 3900 Berdnick St. Rolling Meadows, IL 60008

2 847-963-0500

Onyx Waste Services Inc.**

Marc Moxon 3851 Berdnick St.

Rolling Meadows, IL 60008

2 847-776-7529

^{**}An affiliate of Onyx Waste Services, 125 S. 84th St., Suite 200, Milwaukee, WI 53214, 414-479-7800 and a subsidiary of Onyx North America, 1605 Main St., Ste. 904, Sarasota, FL 34236, 941-953-9111 and Veolia Environnement, France.

Shred-All Recycling Systems Transfer Station* (Active)

County	Cook
Municipality	Chicago
Location	1231 W. 42nd St.
Location 2	773-523-6900
Hours of operation	MonSat.: 23 hours daily - 3 a.m 2 a.m.
Waste accepted	Municipal, recyclables
Tipping fee	N/A
Owner	American Disposal Svs. of Illinois Inc.**
Operator	Shred-All Recycling Systems Inc.**

*See also SRS North Lot

Facility Facts

Identification number	0316610042
Opened, year	1993
Facility acreage	2.89
•	

Waste Received: 2003, 2004, 2005

	Tons per year	Tons per day (average)
2003	249,063	977
2004 2005	206,254	803
2005	0	0

Tons per year and average tons per day are unknown.

Inspections

Facility inspected by

Illinois EPA, Des Plaines Regional Office & Chicago
Department of Environment

Contacts

Owner Operator

American Disposal Svs. of Illinois Inc.**Shred-All Recycling Systems Inc.**James LanengaJames Lanenga2400 S. Loomis St.2400 S. Loomis St.Chicago, IL 60608Chicago, IL 60608☎ 312-492-0014☎ 312-492-0014

^{**}A subsidiary of Allied Waste Industries Inc., 6969 E. Mayo Boulevard, Scottsdale, AZ 85260, 480-627-2700. Regional Office: 13832 S. Kostner, Crestwood, IL 60445, 708-824-3060.

SRS North Lot* (Active)

County	Cook	
Municipality	Chicago	
Location	1230 W. 42nd St.	
Location 2	312-492-0014	
Hours of operation	MonSun.: 3 a.m 2 a.m.	
Waste accepted	C & D debris	
Tipping fee	N/A	
Owner	E.L.K. Corporation	
Operator	Shred-All Recycling Systems Inc.**	
*Designed to function in conjugation with Chrod All Describing Systems facility to the gouth		

*Designed to function in conjunction with Shred-All Recycling Systems facility to the south.

Facility Facts

0316595045
1996
1.03

Waste Received: 2003, 2004, 2005

	Tons per year	Tons per day (average)
2003	134,631	528
2004	133,817	521
2005	0	0

Tons per year and average tons per day are unknown.

Inspections

Facility inspected by

Illinois EPA, Des Plaines Regional Office & Chicago
Department of Environment

Contacts

Owner	Operator

E.L.K. Corporation Shred-All Recycling Systems Inc.**
Eugene Kohn James Lanenga
4230 S. Racine Ave. 2400 S. Loomis St.
Chicago, IL 60609 Chicago, IL 60608

₹ 773-523-1566 ₹ 312-492-0014

^{**}A subsidiary of Allied Waste Industries Inc., 6969 E. Mayo Boulevard, Scottsdale, AZ 85260, 480-627-2700. Regional Office: 13832 S. Kostner, Crestwood, IL 60445, 708-824-3060.

Star Disposal LSW	Transfer Station	(Active)
-------------------	------------------	----------

County	Cook
Municipality	Park Forest
Location	27 South St.
Location T	708-798-1004
Hours of operation	MonFri.: 6 a.m 6 p.m.
Waste accepted	Landscape waste
Tipping fee	N/A
Owner	Star Investments LLC**
Operator	Homewood Scavenger Service Inc.

Facility Facts

Identification number	0314745050
Opened, year	2004*
Facility acreage	2.91

*Opened, 12-13-04

Waste Received: 2003, 2004, 2005

	Tons per year	Tons per day (average)
2003	0	0
2004	0	0
2005	0	0

Tons per year and average tons per day are unknown.

Inspections

Facility inspected by Illinois EPA, Des Plaines Regional Office

Contacts

Owner

Star Investments LLC**
Tom Agema
17415 S. Ashland Ave.
East Hazel Crest, IL 60429
708-798-1004

**New owner, 12-13-04.

Operator

Homewood Scavenger Service Inc. Tom Agema

17415 S. Ashland Ave. East Hazel Crest, IL 60429

2 708-798-1004

Star Disposal Service Transfer Station* (Active)

County	Cook
Municipality	Park Forest
Location	25 South St.
Location 2	708-748-8381
Hours of operation	MonFri.: 4 a.m 6 p.m.
Waste accepted	Municipal
Tipping fee	N/A
Owner	Star Investments LLC**
Operator	Homewood Scavenger Service Inc.
45	

^{*}Expansion of transfer operations approved 12-13-04.

Facility Facts

Identification number	0314740001
Opened, year	1981
Facility acreage	3.08

Waste Received: 2003, 2004, 2005

	Tons per year	Tons per day (average)
2003	0	0
2004	0	0
2005	0	0

Tons per year and average tons per day are unknown.

Inspections

Facility inspected by Illinois EPA, Des Plaines Regional Office

Contacts

Owner

Star Investments LLC**
Tom Agema
17415 S. Ashland Ave.
East Hazel Crest, IL 60429
708-798-1004

**New owner 12-13-04.

Operator

Homewood Scavenger Service Inc. Tom Agema

17415 S. Ashland Ave. East Hazel Crest, IL 60429

2 708-798-1004

United Disposal of Bradley Transfer Station (Active)

Kankakee
Bradley
1000 E. Liberty, P. O. Box 179
815-933-0081
MonSat.: 6 a.m 5 p.m.
Municipal
N/A
United Disposal of Bradley Inc.**
United Disposal of Bradley Inc.**

Facility Facts

Identification number	0910200013
Opened, year	1995
Facility acreage	4.7

Waste Received: 2003, 2004, 2005

	Tons per year	Tons per day (average)
2003	0	0
2004	0	0
2005	0	0

Tons per year and average tons per day are unknown.

Inspections

Facility inspected by Illinois EPA, Des Plaines Regional Office & Kankakee County Planning Department

Contacts

Owner Operator

United Disposal of Bradley Inc.**

Mike Watson

1000 E. Liberty, P.O. Box 179

Bradley, IL 60915

■ 815-933-0081

United Disposal of Bradley Inc.**

Mike Watson

1000 E. Liberty, P.O. Box 179

Bradley, IL 60915

■ 815-933-0017

**Trust #0799, Municipal Trust & Savings Bank, Box 146, Bourbonnais, IL 60914, 815-226-9803.

Waste Management-Elburn Transfer (Active)

County	Kane
Municipality	Elburn
Location	1 N. 138th Linlar St.
Location 2	630-232-4390
Hours of operation	MonSat.: 6 a.m 6 p.m.
Waste accepted	Non-special waste, municipal
Tipping fee	\$47.25/ton
Owner	Waste Management of Illinois Inc.**
Operator	Waste Management of Illinois Inc.**

Facility Facts

Identification number	0898030004
Opened, year	1992
Facility acreage	4.7
, 8	

Waste Received: 2003, 2004, 2005

	Tons per year	Tons per day (average)
2003	107,572	0
2004	154,580	0
2005	197,725	0

Inspections

Facility inspected by Illinois EPA, Des Plaines Regional Office

Contacts

Owner	Operator
Waste Management of Illinois Inc.**	Waste Management of Illinois Inc.**
Doug Hopkins	Doug Hopkins
1 N. 138 Linlar Dr.	1 N. 138 Linlar Dr.
Elburn, IL 60119	Elburn, IL 60119
☎ 630-232-4390	2 630-232-4390

^{**}A subsidiary of Waste Management Inc. Midwest, 1001 Fannin, Suite 4000, Houston, TX 77002, 713-512-6200. Regional Office: Waste Management of Illinois Inc., 1411 Opus Place, Suite 400, Downers Grove, IL 60515, 630-724-8400.

Waste Management-Joliet Transfer Station* (Active)

County	Will
Municipality	Joliet
Location	2850 Mound Road
Location 2	815-729-4105
Hours of operation	MonSat.: 4 a.m 8 p.m.
Waste accepted	Municipal, C & D debris
Tipping fee	\$51.75/ton
Owner	Waste Management of Illinois Inc.**
Operator	Waste Management of Illinois Inc.

Facility Facts

Identification number	1970450096
Opened, year	1996
Facility acreage	8.73

Waste Received: 2003, 2004, 2005

	Tons per year	Tons per day (average)
2003	188,748	640
2004	294,743	942
2005	294,743	942

Inspections

Facility inspected byIllinois EPA, Des Plaines Regional Office & Will County Land Use Department, Waste Services Division

Contacts

Owner	Operator

Waste Management of Illinois Inc.**

Mark Batherson

2850 Mound Road

Waste Management of Illinois Inc.

Mark Batherson

2850 Mound Road

Joliet, IL 60634 Joliet, IL 60436 **2** 815-423-5120 **2** 815-423-5120

^{**}A subsidiary of Waste Management Inc. Midwest, 1001 Fannin, Suite 4000, Houston, TX 77002, 713-512-6200. Regional Office: Waste Management of Illinois Inc., 1411 Opus Place, Suite 400, Downers Grove, IL 60515, 630-724-8400.

Waste Mgt.-Metro/Stickney Transfer Station (Active)

Cook
Stickney
3815 S. Laramie Ave.
708-656-5350
MonSat.: 12 a.m 12 p.m.
Municipal, Potentially Infectious Medical Waste (PIMW)*
N/A
Waste Management of Illinois Inc.
Waste Management of Illinois Inc.**

*PIMW collected on-site by Stericycle Inc., Cicero

Facility Facts

Identification number	0313000001
Opened, year	1980
Facility acreage	9.27

Waste Received: 2003, 2004, 2005

	Tons per year	Tons per day (average)
2003	315,477	1,008
2004	356,599	1,176
2005	371,824	1,252

Inspections

Facility inspected by Illinois EPA, Des Plaines Regional Office

Contacts

Owner Op	erator
----------	--------

Waste Management of Illinois Inc.

Dean Van der Baan

Tim Kuerschner

1411 Opus Place, Suite 400

3815 S. Laramie Ave.

 1411 Opus Place, Suite 400
 3815 S. Laramie Ave.

 Downers Grove, IL 60515
 Stickney, IL 60650

 ☎ 630-724-8400
 ☎ 708-656-5350 or 708-222-5031

**A subsidiary of Waste Management Inc. Midwest, 1001 Fannin, Suite 4000, Houston, TX 77002, 713-512-6200. Regional Office: Waste Management of Illinois Inc., 1411 Opus Place, Suite 400, Downers Grove, IL 60515, 630-724-8400.

Waste Mgt.-North/McHenry (LSW) Transfer Station (Inactive)

County	McHenry
Municipality	McHenry
Location	1713 S. Route 31
Location 2	815-385-2863
Hours of operation	MonFri.: 6 a.m 7 p.m.; Sat.: 6 a.m 4 p.m.
Waste accepted	Landscape waste only
Tipping fee	N/A
Owner	Waste Management of Illinois Inc.**
Operator	Waste Management - North/McHenry**

Facility Facts

Identification number	1110605043
Opened, year	1998
Facility acreage	4.74

Waste Received: 2003, 2004, 2005

	Tons per year	Tons per day (average)
2003	160	0
2004	0	0
2005	0	0
Inactive durin	ng 2005	

Inspections

Facility inspected by Illinois EPA, Des Plaines Regional Office & McHenry County Health Department

Contacts

Owner	Operator

Waste Management of Illinois Inc.**

Norm Lewis

2233 W. Highway 173

Antioch, IL 60002

847-395-2020

Waste Management - North/McHenry**

Norm Lewis

1713 S. Route 31

McHenry, IL 60050

847-395-2020

**A subsidiary of Waste Management Inc. Midwest, 1001 Fannin, Suite 4000, Houston, TX 77002, 713-512-6200. Regional Office: Waste Management of Illinois Inc., 1411 Opus Place, Suite 400, Downers Grove, IL 60515, 630-724-8400.

Waste Mgt.-Northwest/Wheeling Transfer Station (Active)

County	Cook
Municipality	Wheeling
Location	350 Sumac Road
Location 2	847-520-0059 x 16
Hours of operation	MonFri.: 5 a.m 6:30 p.m.; Sat.: 6 a.m noon
Waste accepted	Municipal, recyclables
Tipping fee	\$50/ton
Owner	Waste Management of Illinois Inc.
Operator	Waste Management of Illinois Inc.**

Facility Facts

Identification number	0313240004
Opened, year	1984
Facility acreage	1.32

Waste Received: 2003, 2004, 2005

	Tons per year	Tons per day (average)
2003	344,813	1,326
2004	325,690	1,188
2005	330,758	1,225

Inspections

Facility inspected by Illinois EPA, Des Plaines Regional Office

Contacts

Owner	Operator
-------	----------

Waste Management of Illinois Inc.

Dean Van der Baan

John Gerger

1411 Opus Place, Suite 400

Downers Grove, IL, 60515

Franklin Park, IL, 60131

^{**}A subsidiary of Waste Management Inc. Midwest, 1001 Fannin, Suite 4000, Houston, TX 77002, 713-512-6200. Regional Office: Waste Management of Illinois Inc., 1411 Opus Place, Suite 400, Downers Grove, IL 60515, 630-724-8400.

Waste Mgt.-South Suburbs/Recycle America (Active)

County	Cook
Municipality	Alsip
Location	11601 S. Austin Ave.
Location T	708-388-8855
Hours of operation	MonFri.: 4 a.m 8 p.m.
Waste accepted	Municipal
Tipping fee	N/A
Owner	Waste Management of Illinois Inc.
Operator	Waste Management - Alsip Transfer**
-	

Facility Facts

Identification number	0310030003
Opened, year	1982
Facility acreage	1.8

Waste Received: 2003, 2004, 2005

	Tons per year	Tons per day (average)
2003	169,566	652
2004	152,704	668
2005	118,731	457

Inspections

Facility inspected by Illinois EPA, Des Plaines Regional Office

Contacts

Owner Operator

Waste Management of Illinois Inc.

Waste Management - Alsip Transfer**

Data Van der Board

Dean Van der Baan

Jeff Mack

1411 Opus Place, Suite 400

11601 S. Austin Ave.

Downers Grove, IL 60515 Alsip, IL 60803

☎ 630-724-8400 ☎ 708-388-8855

^{**}A subsidiary of Waste Management Inc. Midwest, 1001 Fannin, Suite 4000, Houston, TX 77002, 713-512-6200. Regional Office: Waste Management of Illinois Inc., 1411 Opus Place, Suite 400, Downers Grove, IL 60515, 630-724-8400.

	County	Cook
	Municipality	Forest View
	Location	6201 W. Canal Bank Road
	Location 2	708-458-9800
	Hours of operation	MonSun.: 24 hours daily
	Waste accepted	Municipal, C & D debris
	Tipping fee	\$48/ton
	Owner	Town and Country Transfer LLC
	Operator	Heartland Recycling LLC
	Facili	ity Facts
	Identification number	0310930005
	Opened, year	1997
	Facility acreage	4.96
	Waste Received	: 2003, 2004, 2005
T	ons per year	Tons per day (average)
2003 2	75,000	1,100
	75,000	1,100
2005 2	75,000	1,100
	Insp	ections
	Facility inspected by	Illinois EPA, Des Plaines Regional Office
	Со	ntacts
Owner		Operator
Town and Country Transfer	LLC	Heartland Recycling LLC
Loretta F. Volini		Loretta F. Volini/Joseph A. Volini
6201 W. Canal Bank Road		6201 W. Canal Bank Road
Forest View, IL 60402		Forest View, IL 60402
2 708-458-9800		☎ 708-458-9800

County	Cook
Municipality	Glenview
Location	3 Providence Drive
Location T	847-390-6820
Hours of operation	MonFri.: 6 a.m 9 p.m.; Sat.: 6 a.m nooi
Waste accepted	Municipal, landscape waste
Tipping fee	N/A
Owner	Solid Waste Agency of Northern Cook Co.
Operator	Groot Industries Inc.
Facil	ity Facts
Identification number	0310630059
Opened, year	1994
Facility acreage	7

	Tons per year	Tons per day (average)
2003	302,504	1,164
2004 2005	311,986	1,199
2005	311,100	1,196

Inspections

Facility inspected by Illinois EPA, Des Plaines Regional Office

Contacts
Operator

Solid Waste Agency of Northern Cook Co.
C. Brooke Beal
2700 Patriot Blvd., Suite 110
Glenview, IL 60026
8847-724-9205

Owner

Groot Industries Inc.
Fred Folkerts
2500 Landmeier Road
Elk Grove Village, IL 60007
847-734-6400

Willow Ranch Composting Inc. Landscape Waste Transfer Facility* (Active)

County	Will
Municipality	Romeoville
Location	1371-A N. Joliet Rd.
Location T	708-720-5100
Hours of operation	MonSat.: 5:30 a.m 5:30 p.m.
Waste accepted	Landscape waste only*
Tipping fee	\$14/cu. yd.
Owner	Chicago Title Land and Trust Co.
Operator	Land & Lakes Yard Waste Reclamation Inc.**
AC 1 T 10 T 1 (TYTH D 1 (TOTT) TO C CO.	

*See also Land & Lake/Willow Ranch (LSW) Transfer Station

Facility Facts

Identification number	1970100001
Opened, year	2003*
Facility acreage	1.32

*Opened, 5-23-03

Waste Received: 2003, 2004, 2005

	Tons per year	Tons per day (average)
2003	0	0
2004	0	0
2005	0	0

Tons per year and average tons per day are unknown.

Inspections

Facility inspected byIllinois EPA, Des Plaines Regional Office & Will County Land Use Department, Waste Services Division

Contacts

Owner Operator

Chicago Title Land and Trust Co. Jane Zakerzewski 85 W. Algonquin Rd. Arlington Heights, IL 60005

2 847-758-4857

**A subsidiary of Land and Lakes Company.

Land & Lakes Yard Waste Reclamation Inc.**
James J. Cowhey, Jr.

123 N. Northwest Highway, P.O. Box 778

Park Ridge, IL 60068-0778

2 847-825-5000

	County	Cook
	Municipality	Wilmette
	Location	711 Laramie Ave.
	Location 2	N/A
	Hours of operation	MonFri.: 7 a.m 7 p.m.; Sat.: 8 a.m 5 p.m.
	Waste accepted	Landscape waste (leaves)
	Tipping fee	N/A
	Owner	Village of Wilmette
	Operator	Village of Wilmette
	Faci	dity Facts
	Identification number	0313305030
	Opened, year	1998
	Facility acreage	0.2
	Waste Receive	d: 2003, 2004, 2005
	Tons per year	Tons per day (average)
2003	9,800	245
2004	8,550	225
2005	9,107	240
	Ins	pections
	Facility inspected by	Illinois EPA, Des Plaines Regional Office

Contacts		
Owner Operator		
Village of Wilmette	Village of Wilmette	
Ken Kennedy	Ken Kennedy	
1200 Wilmette Ave.	1200 Wilmette Ave.	
Wilmette, IL 60091-0400	Wilmette, IL 60091-0400	
2 847-853-7581	2 847-853-7581	

Winnetka Municipal Landscape Wa	ste Transfer Facility (Active)
---------------------------------	--------------------------------

Cook
Winnetka
501 Green Bay Road
847-501-6000
MonFri.: 7 a.m 5:30 p.m.; Sat. 7 a.m 3:30 p.m.
Landscape waste only
N/A
Village of Winnetka, Public Works
Village of Winnetka, Public Works

Facility Facts

Identification number	0313330001
Opened, year	2001
Facility acreage	<1

Waste Received: 2003, 2004, 2005

	Tons per year	Tons per day (average)
2003	0	0
2004	1,330	7
2005	2,230	11

Inspections

Facility inspected by Illinois EPA, Des Plaines Regional Office

Contacts

Owner	Operator

Village of Winnetka, Public Works
Steven M. Saunders, Village Engineer
510 Green Bay Road
Winnetka, IL 60093

☎ 847-716-3534

Village of Winnetka, Public Works Steven M. Saunders, Village Engineer 510 Green Bay Road Winnetka, IL 60093 ☎ 847-716-3534

Woodland RDF Landscape Waste Transfer Area (Active)

County	Kane
Municipality	South Elgin
Location	Area 4 of Woodland II, 7 N. 500 Route 25*
Location 2	847-741-0219
Hours of operation	Unknown
Waste accepted	Landscape waste only
Tipping fee	N/A
Owner	Oak Brook Bank, Trust #8-1735
Operator	Waste Management of Illinois Inc.**

Facility Facts

Identification number	0894830005
Opened, year	1995
Facility acreage	<1

Waste Received: 2003, 2004, 2005

	Tons per year	Tons per day (average)
2003	0	0
2004 2005	0	0
2005	0	0

Tons per year and average tons per day are unknown.

Inspections

Facility inspected by Illinois EPA, Des Plaines Regional Office

Contacts

Owner Operator

Oak Brook Bank, Trust #8-1735 Waste Management of Illinois Inc.**
Kathy Blumenthal or Adriana Rodek Doug Hopkins
1400 W. 16th St. 1031 E. Fabyan Parkway
Oak Brook, IL 60521 Batavia, IL 60510

 Oak Brook, IL 60521
 Batavia, IL 6051

 ☎ 630-571-1050
 ☎ 630-232-7664

^{**}A subsidiary of Waste Management Inc. Midwest, 1001 Fannin, Suite 4000, Houston, TX 77002, 713-512-6200. Regional Office: Waste Management of Illinois Inc., 1411 Opus Place, Suite 400, Downers Grove, IL 60515, 630-724-8400.

Zion Municipal Transfer Station (Active)

Lake
Zion
29th Street & Damascus
None
MonFri.: 7 a.m 3:30 p.m.
Street sweepings, leaves, & wood chips*
N/A
City of Zion, Public Works Dept.
City of Zion, Public Works Dept.

*Maximum volume of waste stored shall be less than 400 cu. yds. Services only Zion.

Facility Facts

Identification number	0972005048
Opened, year	2001
Facility acreage	1
Facility acreage	1

Waste Received: 2003, 2004, 2005

	Tons per year	Tons per day (average)
2003	1,289	0
2004 2005	1,195	0
2005	976	0

Inspections

Facility inspected by Illinois EPA, Des Plaines Regional Office & Lake County Health Department

Contacts

Owner Operator

City of Zion, Public Works Dept. Ron Colangelo or Charlie Fisher 2828 Sheridan Road Zion, IL 60099 8 847-746-4054 City of Zion, Public Works Dept. Ron Colangelo or Charlie Fisher 2828 Sheridan Road Zion, IL 60099 847-746-4054

	County	Will		
	Municipality			
	Location	2851 Mound Road		
	Location 2	815-741-0736		
	Hours of operation	MonFri.: 6 a.m 4 p.m., Sat.: 6 a.m noon*		
	Waste Accepted	Grass, shrubbery cuttings, leaves, tree limbs, wood chips		
	Owner	CDT Landfill Corp. CDT Landfill Corp.		
*On Saturdays fol	Operator Ope	CDT Landini Corp.		
On Suturdays 10	, , , , , , , , , , , , , , , , , , ,	cility Facts		
	Identification number	1978170005		
	Date/Year Open - Date/Year Closed		7-31-95 -	
	Permit Expires			
			D : 100° 0 Will C . I	
	Facility Inspected By		Illinois EPA, Des Plaines Regional Office & Will County Land Use Department, Waste Services Division	
*Permit renewal s	till under review as of June 2006.	-		
	Landscape Waste Receiv	ved (cu. yds): 2003, 2004	4 & 2005	
	Grass	Leaves	Brush	
	cu. yds.	cu. yds.	cu. yds.	
2003	59,200	26,605	228	
2004	56,433	15,200	896	
2005	25,721	9,255	0	
	T 4 11 1 W 4 D	. 1/4) 2002 20	04.0.2005	
	Total Landscape Waste R	`	035	
	2003 tons per year			
	2004 tons per year		282	
	2005 tons per year	10,	290	
	2005 Amounts	Used/Sold (cubic yards)		
		· ,		
		Composted	Chipped/Shredded	
	Land Reclamation		• •	
	Land Reclamation	0	0	
	Daily Landfill Cover	0 0	0 0	
	Daily Landfill Cover Final Landfill Cover	0 0 0	0 0 0	
	Daily Landfill Cover Final Landfill Cover Landscaping	0 0 0 0 7,301	0 0 0 0	
Land Applicat	Daily Landfill Cover Final Landfill Cover Landscaping tion at Agronomic Rates	0 0 0 7,301 0	0 0 0 0 0	
Land Applicat	Daily Landfill Cover Final Landfill Cover Landscaping tion at Agronomic Rates Other	0 0 0 7,301 0	0 0 0 0 0	
Land Applicat	Daily Landfill Cover Final Landfill Cover Landscaping tion at Agronomic Rates	0 0 0 7,301 0	0 0 0 0 0	
Land Applicat	Daily Landfill Cover Final Landfill Cover Landscaping tion at Agronomic Rates Other TOTAL	0 0 0 7,301 0 0 7,301	0 0 0 0 0 0	
	Daily Landfill Cover Final Landfill Cover Landscaping tion at Agronomic Rates Other TOTAL	0 0 0 7,301 0 0 7,301	0 0 0 0 0	
Owner	Daily Landfill Cover Final Landfill Cover Landscaping tion at Agronomic Rates Other TOTAL	0 0 0 7,301 0 0 7,301	0 0 0 0 0 0	
Owner CDT Landfill Cor	Daily Landfill Cover Final Landfill Cover Landscaping tion at Agronomic Rates Other TOTAL	0 0 0 7,301 0 0 7,301 Contacts Operator CDT Landfill Corp.	0 0 0 0 0 0	
Owner CDT Landfill Cor Dan Geiss	Daily Landfill Cover Final Landfill Cover Landscaping tion at Agronomic Rates Other TOTAL	0 0 0 7,301 0 0 7,301 0 7,301 Contacts Operator CDT Landfill Corp. Dan Geiss	0 0 0 0 0 0	
	Daily Landfill Cover Final Landfill Cover Landscaping tion at Agronomic Rates Other TOTAL	0 0 0 7,301 0 0 7,301 Contacts Operator CDT Landfill Corp.	0 0 0 0 0	

County Will Municipality Peotone 12151 W. Willmington Rd. 708-258-6123 Mours of operation Mon.Fini. 630 a.m 5 p.m.; Sat.: 7 a.m 2 p. Mon.Fini. 630 a.m 5 p.m.; Sat.: 7 a.m 2 p. Mon.Fini. 630 a.m 5 p.m.; Sat.: 7 a.m 2 p. Mon.Fini. 630 a.m 5 p.m.; Sat.: 7 a.m 2 p. Christiansen Farms Mon.Fini. 630 a.m 5 p.m.; Sat.: 7 a.m 2 p. Christiansen Farms Mon.Fini. 630 a.m 5 p.m.; Sat.: 7 a.m 2 p. Christiansen Farms Mon.Fini. 630 a.m 5 p.m.; Sat.: 7 a.m 2 p. Christiansen Farms Mon.Fini. 630 a.m 5 p.m.; Sat.: 7 a.m 2 p. Christiansen Farms Mon.Fini. 630 a.m 5 p.m.; Sat.: 7 a.m 2 p. Christiansen Farms Mon.Fini. 630 a.m 5 p.m.; Sat.: 7 a.m 2 p. Christiansen Farms Christiansen Farms Mon.Fini. 630 a.m 5 p.m.; Sat.: 7 a.m 2 p. Christiansen Farms Mon.Fini. 630 a.m 5 p.m.; Sat.: 7 a.m 2 p. Christiansen Farms Mon.Fini. 630 a.m 5 p.m.; Sat.: 7 a.m 2 p. Christiansen Farms Mon.Fini. 630 a.m 5 p.m.; Sat.: 7 a.m 2 p. Christiansen Farms Christiansen Farms Mon.Fini. 630 a.m 5 p.m.; Sat.: 7 a.m 2 p. Christiansen Farms Christiansen Farm	
Location	
Hours of operation Waste Accepted Mon. Fri.: 6:30 a.m 5 p.m.; Sat.: 7 a.m 2 p Christiansen Farms Christianse	
Hours of operation Waste Accepted Landscape waste*	
Waste Accepted	,m.
Operator Christiansen Farms	
*Total volume of landscape waste accepted shall not exceed 80,000 cu yds. Facility Facts 1970755021 1970755021 1970755021 1970755021 1970755021 1970755021 1970755021 1970755021 1970755021 1970755021 1970755021 1970755021 1970761 1970755021 1970761 1970765021 1970761	
Facility Facts Identification number 1970755021 1970755021 2004/Year Open - Date/Year Closed 3-6-06* - 2004 2005 2004 2005 2004 2005 2004 2005 2004 2005 2004 2005 2004 2005 2005 2004 2005 200	
Identification number 1970755021	
Date/Year Open - Date/Year Closed 3-6-06* - Permit Expires 10-1-10 Facility Inspected By Illinois EPA, Des Plaines Regional Office & W Use Department, Waste Services Division Waste Div	
Permit Expires 10-1-10 Facility Inspected By Illinois EPA, Des Plaines Regional Office & W Use Department, Waste Services Division Britana Waste Services Division Waste	
Facility Inspected By Use Department, Waste Services Division *Formerly an on-farm permit exempt site, as of 3-6-06 now a permitted compost site. Landscape Waste Received (cu. yds): 2003, 2004 & 2005 Grass Leaves cu. yds. cu.	
Use Department, Waste Services Division	
Landscape Waste Received (cu. yds): 2003, 2004 & 2005	ill County Lan
Grass Leaves Bri Cu. yds. Cu. 2003 0 0 0 0 0 0 0 0 0	
Cu. yds. Cu. yds. Cu.	
Contacts	
Total Landscape Waste Received (tons): 2003, 2004 & 2005	0
Total Landscape Waste Received (tons): 2003, 2004 & 2005 2003 tons per year 0 2004 tons per year 0 2005 tons per year 0 2005 Amounts Used/Sold (cubic yards) Composted Chipped/Shr Land Reclamation 0 Daily Landfill Cover 0 Final Landfill Cover 0 Landscaping 0 Land Application at Agronomic Rates 0 Other 0 TOTAL 0 Contacts	0
Total Landscape Waste Received (tons): 2003, 2004 & 2005 2003 tons per year 0 2004 tons per year 0 2005 tons per year 0 2005 Amounts Used/Sold (cubic yards) Composted Chipped/Shr Land Reclamation 0 Daily Landfill Cover 0 Final Landfill Cover 0 Landscaping 0 Land Application at Agronomic Rates 0 Other 0 TOTAL 0 Contacts	0
2005 Amounts Used/Sold (cubic yards) Composted Chipped/Shr Land Reclamation 0 Daily Landfill Cover 0 Final Landfill Cover 0 Landscaping 0 Land Application at Agronomic Rates 0 Other 0 TOTAL 0 Contacts	
Composted Chipped/Shr Land Reclamation 0 Daily Landfill Cover 0 Final Landfill Cover 0 Landscaping 0 Land Application at Agronomic Rates 0 Other 0 TOTAL 0	
Land Reclamation 0 Daily Landfill Cover 0 Final Landfill Cover 0 Landscaping 0 Land Application at Agronomic Rates 0 Other 0 TOTAL 0 Contacts	
Daily Landfill Cover 0 Final Landfill Cover 0 Landscaping 0 Land Application at Agronomic Rates 0 Other 0 TOTAL 0 Contacts	redded
Final Landfill Cover 0 Landscaping 0 Land Application at Agronomic Rates 0 Other 0 TOTAL 0 Contacts	0
Landscaping 0 Land Application at Agronomic Rates 0 Other 0 TOTAL 0 Contacts	
Land Application at Agronomic Rates Other OTAL Contacts	0
Other 0 TOTAL 0 Contacts	
Other 0 TOTAL 0 Contacts	0
Contacts	0
	0 0 0
	0 0 0
Owner Operator	0 0 0 0
Christiansen Farms Larry Christiansen	0 0 0 0

2 708-258-6123

2 708-258-6123

- J - J	Lake Composting (Activ			
		County McHenry cipality Crystal Lake		
		ocation 410 S. Main		
		tion 2 815-459-202		
	Hours of ope	eration MonFri.: 7	a.m. to 5 p.m. (AprSept.) & MonFri.:	8 a.m. to
	Waste Ac		h, tree limbs, [street sweeping leaves (Oct	. 1 - Nov
		30)]* Owner City of Crys	tal Lake, Engineering Dept.	
			tal Lake, Engineering Dept.	
*Total volum			ceed 28,000 cu yds. For City of Crystal La	ke only
		Facility Facts		
	Identification n	umber 1110150034		
	Date/Year Open - Date/Year	Closed 6-5-92 -		
	Permit I	Expires 5-15-10*		
	Facility Inspec	eted By Illinois EPA Health Depa	, Des Plaines Regional Office & McHenry	County
*Permit renev	wed, 6-30-05		· · · · · · · · · · · · · · · · · · ·	
	Landscape Waste F	Received (cu. yds):	2003, 2004 & 2005	-
	Grass	Leaves	Brush	
	cu. yds.	cu. yds.	cu. yds.	
2003	0	8,383	9,636	
2004	0	8,380	9,171	
2005	0	8,162	8,850	
	Total Landscape Wa	ste Received (tons)	2003, 2004 & 2005	
	2003 tons po	` ` `	3,122	
	2004 tons po	· ·	3,052	
	2005 tons po	•	2,960	
	2005 Amo	unts Used/Sold (cul	oic yards)	
		Composted	Chipped/Shredded	l
	Land Reclamation	0	0	
	Daily Landfill Cover	0	0	
	Final Landfill Cover	0	0	
	Landscaping	1,656	1,890	
Land App	lication at Agronomic Rates	0	0	
• • • • • • • • • • • • • • • • • • • •	Other	0	0	
	TOTAL	1,656	1,890	
		Contacts		
Owner		Operator		
	al Lake, Engineering Dept.	•	al Lake, Engineering Dept.	
Eric Lecuyer	ii Lake, Engineering Dept.	Eric Lecuyer	ii Lake, Engineering Dept.	
		P() Box 597		
P.O. Box 597	IL 60039-0597	P.O. Box 597 Crystal Lake,	IL 60039-0597	

·	ity Lake Bluff ion 664 Rockland Road 847-234-0774 ion MonSat.: 7 a.m 6 p ted Grass, leaves, brush* Village of Lake Bluff).m.
Locati Location Hours of operati Waste Accept Owr Operati For City of Lake Bluff residents only. Total volume of l	664 Rockland Road 847-234-0774 ion MonSat.: 7 a.m 6 p ted Grass, leaves, brush* Village of Lake Bluff	o.m.
Location Hours of operati Waste Accept Own Operati For City of Lake Bluff residents only. Total volume of l	847-234-0774 ion MonSat.: 7 a.m 6 p ted Grass, leaves, brush* Village of Lake Bluff	o.m.
Hours of operati Waste Accept Own Operati For City of Lake Bluff residents only. Total volume of l	MonSat.: 7 a.m 6 p ted Grass, leaves, brush* Village of Lake Bluff	o.m.
Waste Accept Own Operat *For City of Lake Bluff residents only. Total volume of l	ted Grass, leaves, brush* er Village of Lake Bluff	o.m.
Own Operat *For City of Lake Bluff residents only. Total volume of l	ner Village of Lake Bluff	
Operate *For City of Lake Bluff residents only. Total volume of l		
*For City of Lake Bluff residents only. Total volume of l		
·		not exceed 25,000 cu vds.
r	Facility Facts	100 011000 20,000 0a yas.
Identification numb	₹	
Date/Year Open - Date/Year Clos		
Permit Expi		
Facility Inspected	By Illinois EPA, Des Plain	nes Regional Office & Lake County
	Health Department	
L andseana Wasta Page	eived (cu. yds): 2003, 20	04 & 2005
Grass	Leaves	Brush
cu. yds.	cu. yds.	cu. yds.
2003 769	2,015	606
2004 1,305	2,420	675
2005 1,950	2,610	452
Total Landscape Waste	Received (tons): 2003, 2	2004 & 2005
2003 tons per ye	ear	801
2004 tons per ye	ear	1,107
2005 tons per ye	ear	1,372
2005 Amount	s Used/Sold (cubic yards	s)
	Composted	Chipped/Shredded
Land Reclamation	0	0
Daily Landfill Cover	0	0
Final Landfill Cover	0	0
Landscaping	1,830	0
Land Application at Agronomic Rates	0	0
Other	0	0
TOTAL	1,830	0
	Contacts	
Owner	Contacts Operator	
Village of Lake Bluff Kent S. Street	DK Organics LLC** Thomas R. Scheidt	

**New operator as of 5-1-03.

40 E. Center Ave.

847-234-0774

Lake Bluff, IL 60044

725 N. Skokie Highway

Lake Bluff, IL 60044 **8** 847-234-5499

Green Organics Inc. (Active)		
County	Kendall	
Municipality Location	Bristol 1270 E. Beecher	
Location 2	630-588-0993	
Hours of operation	MonFri.: 7 a.m 4 p.m.;	Sat.: 7 a.m noon
Waste Accepted	Grass, leaves, brush	,
Owner	Aurora Blacktop Inc.	
Operator	Green Organics Inc.	
Faci	lity Facts	
Identification number	0938010005	
Date/Year Open - Date/Year Closed	1993 -	
Permit Expires	1-1-07	
Facility Inspected By	Illinois EPA, Des Plaines I	Regional Office
Landscape Waste Receive	ed (cu. vds): 2003, 2004	& 2005
Grass	Leaves	Brush
cu. yds.	cu. yds.	cu. yds.
19,104	54,674	87,577
004 13,433	24,071	47,184
005 28,838		
Total Landscape Waste Rec	56,338 ceived (tons): 2003, 200 31,53	
Total Landscape Waste Rec 2003 tons per year 2004 tons per year	ceived (tons): 2003, 200	4 & 2005 33 02
Total Landscape Waste Rec 2003 tons per year 2004 tons per year 2005 tons per year	ceived (tons): 2003, 200 31,53 19,60 27,89	4 & 2005 33 02
Total Landscape Waste Rec 2003 tons per year 2004 tons per year 2005 tons per year 2005 Amounts Us	ceived (tons): 2003, 200 31,53 19,60 27,89 sed/Sold (cubic yards)	4 & 2005 33 02 95
Total Landscape Waste Rec 2003 tons per year 2004 tons per year 2005 tons per year 2005 Amounts Us	2003, 200 31,53 19,66 27,89 sed/Sold (cubic yards) Composted	4 & 2005 33 32 95 Chipped/Shredded
Total Landscape Waste Rec 2003 tons per year 2004 tons per year 2005 tons per year 2005 Amounts Us	ceived (tons): 2003, 200 31,53 19,60 27,89 sed/Sold (cubic yards) Composted 0	4 & 2005 33 32 95 Chipped/Shredded 0
Total Landscape Waste Rec 2003 tons per year 2004 tons per year 2005 tons per year 2005 Amounts Us Land Reclamation Daily Landfill Cover	ceived (tons): 2003, 200 31,53 19,66 27,89 sed/Sold (cubic yards) Composted 0 0	4 & 2005 33 02 95 Chipped/Shredded 0 0
Total Landscape Waste Rec 2003 tons per year 2004 tons per year 2005 tons per year 2005 Amounts Us	ceived (tons): 2003, 200 31,53 19,66 27,89 sed/Sold (cubic yards) Composted 0 0 0	4 & 2005 33 32 95 Chipped/Shredded 0
Total Landscape Waste Rec 2003 tons per year 2004 tons per year 2005 tons per year 2005 Amounts Us Land Reclamation Daily Landfill Cover	ceived (tons): 2003, 200 31,53 19,66 27,89 sed/Sold (cubic yards) Composted 0 0	4 & 2005 33 02 95 Chipped/Shredded 0 0
Total Landscape Waste Rec 2003 tons per year 2004 tons per year 2005 tons per year 2005 Amounts Us Land Reclamation Daily Landfill Cover Final Landfill Cover	ceived (tons): 2003, 200 31,53 19,66 27,89 sed/Sold (cubic yards) Composted 0 0 0	4 & 2005 33 32 95 Chipped/Shredded 0 0 0
Total Landscape Waste Rec 2003 tons per year 2004 tons per year 2005 tons per year 2005 Amounts Us Land Reclamation Daily Landfill Cover Final Landfill Cover Landscaping	ceived (tons): 2003, 200 31,53 19,60 27,89 sed/Sold (cubic yards) Composted 0 0 0 52,873	4 & 2005 33 32 25 Chipped/Shredded 0 0 142
Total Landscape Waste Rec 2003 tons per year 2004 tons per year 2005 tons per year 2005 Amounts Us Land Reclamation Daily Landfill Cover Final Landfill Cover Landscaping Land Application at Agronomic Rates	ceived (tons): 2003, 200 31,53 19,66 27,89 sed/Sold (cubic yards) Composted 0 0 0 52,873 0	4 & 2005 33 Chipped/Shredded 0 0 142 0
Total Landscape Waste Rec 2003 tons per year 2004 tons per year 2005 tons per year 2005 Amounts Us Land Reclamation Daily Landfill Cover Final Landfill Cover Landscaping Land Application at Agronomic Rates Other	ceived (tons): 2003, 200 31,53 19,66 27,89 sed/Sold (cubic yards) Composted 0 0 0 52,873 0 0	4 & 2005 33 02 95 Chipped/Shredded 0 0 142 0 0
Total Landscape Waste Rec 2003 tons per year 2004 tons per year 2005 tons per year 2005 Amounts Us Land Reclamation Daily Landfill Cover Final Landfill Cover Landscaping Land Application at Agronomic Rates Other TOTAL	ceived (tons): 2003, 200 31,53 19,66 27,89 sed/Sold (cubic yards) Composted 0 0 0 52,873 0 0 52,873	4 & 2005 33 32 295 Chipped/Shredded 0 0 142 0 0
Total Landscape Waste Rec 2003 tons per year 2004 tons per year 2005 tons per year 2005 Amounts Us Land Reclamation Daily Landfill Cover Final Landfill Cover Landscaping Land Application at Agronomic Rates Other TOTAL	ceived (tons): 2003, 200 31,53 19,66 27,89 sed/Sold (cubic yards) Composted 0 0 0 52,873 0 0 52,873 ontacts Operator	4 & 2005 33 32 295 Chipped/Shredded 0 0 142 0 0
Total Landscape Waste Rec 2003 tons per year 2004 tons per year 2005 tons per year 2005 Amounts Us Land Reclamation Daily Landfill Cover Final Landfill Cover Landscaping Land Application at Agronomic Rates Other TOTAL Coowner Aurora Blacktop Inc.	ceived (tons): 2003, 200 31,53 19,66 27,89 sed/Sold (cubic yards) Composted 0 0 0 52,873 0 0 52,873 ontacts Operator Green Organics Inc.	4 & 2005 33 32 295 Chipped/Shredded 0 0 142 0 0
Total Landscape Waste Rec 2003 tons per year 2004 tons per year 2005 tons per year 2005 Amounts Us Land Reclamation Daily Landfill Cover Final Landfill Cover Landscaping Land Application at Agronomic Rates Other TOTAL Coowner Aurora Blacktop Inc. David Leifheit	2003, 200 31,53 19,66 27,89 sed/Sold (cubic yards) Composted 0 0 52,873 0 0 52,873 Ontacts Operator Green Organics Inc. Joe Mazza	4 & 2005 33 32 295 Chipped/Shredded 0 0 142 0 0
Total Landscape Waste Rec 2003 tons per year 2004 tons per year 2005 tons per year 2005 Amounts Us Land Reclamation Daily Landfill Cover Final Landfill Cover Landscaping Land Application at Agronomic Rates Other TOTAL	ceived (tons): 2003, 200 31,53 19,66 27,89 sed/Sold (cubic yards) Composted 0 0 0 52,873 0 0 52,873 ontacts Operator Green Organics Inc.	4 & 2005 33 32 35 Chipped/Shredded 0 0 142 0 142

Harbor View Compost Facility (Active) County Cook Municipality Chicago Location 2000 E. 122nd St. Location **2** N/A Mon.-Fri.: 5 a.m. - 5 p.m.; Sat.: 5:30 a.m. - 5:30 p.m. Hours of operation Landscape waste* Waste Accepted Stony Island Reclamation Company Owner Operator Land and Lakes Yard Waste Reclamation Inc.** *Total volume of landscape waste accepted shall not exceed 392,000 cu yds. **Facility Facts Identification number** 0316000034 Date/Year Open - Date/Year Closed 3-16-90 -**Permit Expires** 1-1-08* **Facility Inspected By** Illinois EPA, Des Plaines Regional Office & Chicago Department of Environment *Permit renewed for five more years on 1-29-03. Landscape Waste Received (cu. yds): 2003, 2004 & 2005 Grass Leaves **Brush** cu. yds. cu. yds. cu. yds. 2003 0 0 0 2004 0 0 0 2005 0 0 0 Total Landscape Waste Received (tons): 2003, 2004 & 2005 2003 tons per year 0 2004 tons per year 0 2005 tons per year 2,517 Landscape waste transferred in from alternate facilities 2005 Amounts Used/Sold (cubic yards) Composted Chipped/Shredded **Land Reclamation Daily Landfill Cover** 0 0 Final Landfill Cover 0 0 Landscaping 0 0 0 **Land Application at Agronomic Rates** 0 0 0 Other **TOTAL** 0 0

Contacts

Owner Operator

Stony Island Reclamation Company James J. Cowhey, Jr. 123 N. Northwest Highway, P.O. Box 778 Park Ridge, IL 60068-0778

2 847-825-5000

**A subsidiary of Land and Lakes Company.

Land and Lakes Yard Waste Reclamation Inc.**
James J. Cowhey, Jr.
123 N. Northwest Highway, P.O. Box 778
Park Ridge, IL 60068-0778

2 847-825-5000

Hazei Ci	rest Composting (Active)		
	Coun	ty Cook	
	Municipali		
	Location		
	Location		
	Hours of operation		p.m.; Wed. extended to 7 p.m.; Sat.
	Waste Accepto	Sun.: 10 a.m 4 p.m. ed Grass, leaves, brush*	
	Own		
	Operat		
No longer ac	cepts yard waste from other companies. Ma		0 cu. vds. per vear.
		acility Facts	J 1 J
	Identification numb		
	Date/Year Open - Date/Year Close		
	Permit Expir		
	Facility Inspected 1		s Regional Office
*Permit renew	red 5-11-04 for five more years	by minors Erri, Destrumen	o regional office
	·	ived (cu. yds): 2003, 200	4 & 2005
	Grass	Leaves	Brush
	cu. yds.	cu. yds.	cu. yds.
2003	4,464	6,938	0
2004	3,446	4,294	0
2005	Total Landscape Waste		
2005	Total Landscape Waste l 2003 tons per ye 2004 tons per ye	Received (tons): 2003, 20 ar 2	004 & 2005 3 ,236
2005	Total Landscape Waste 1 2003 tons per ye	Received (tons): 2003, 20 ar 2	004 & 2005 3
2005	Total Landscape Waste I 2003 tons per ye 2004 tons per ye 2005 tons per ye	Received (tons): 2003, 20 ar ar 2, ar 1,	004 & 2005 3 ,236
2005	Total Landscape Waste I 2003 tons per ye 2004 tons per ye 2005 tons per ye	Received (tons): 2003, 20 ar ar 2 ar 1 s Used/Sold (cubic yards)	004 & 2005 3 ,236 ,853
2005	Total Landscape Waste I 2003 tons per ye 2004 tons per ye 2005 tons per ye 2005 Amounts	Received (tons): 2003, 20 ar ar 2, ar 1, s Used/Sold (cubic yards) Composted	004 & 2005 3 ,236 ,853 Chipped/Shredded
2005	Total Landscape Waste I 2003 tons per ye 2004 tons per ye 2005 tons per ye 2005 Amounts Land Reclamation	Received (tons): 2003, 20 ar ar 2 ar 1 s Used/Sold (cubic yards) Composted	004 & 2005 3 ,236 ,853 Chipped/Shredded
2005	Total Landscape Waste I 2003 tons per ye 2004 tons per ye 2005 tons per ye 2005 Amounts Land Reclamation Daily Landfill Cover	Received (tons): 2003, 20 ar ar 2, ar 1, s Used/Sold (cubic yards) Composted 0 0	004 & 2005 3 ,236 ,853 Chipped/Shredded 0 0
2005	Total Landscape Waste I 2003 tons per ye 2004 tons per ye 2005 tons per ye 2005 Amounts Land Reclamation Daily Landfill Cover Final Landfill Cover	Received (tons): 2003, 20 ar ar 2, ar 1, s Used/Sold (cubic yards) Composted 0 0 0	004 & 2005 3,236 ,853 Chipped/Shredded 0 0 0
	Total Landscape Waste I 2003 tons per ye 2004 tons per ye 2005 tons per ye 2005 Amounts Land Reclamation Daily Landfill Cover Final Landfill Cover Landscaping	Received (tons): 2003, 20 ar ar 2 ar 1 S Used/Sold (cubic yards) Composted 0 0 0 0 665	004 & 2005 3 ,236 ,853 Chipped/Shredded 0 0 0 0
	Total Landscape Waste I 2003 tons per ye 2004 tons per ye 2005 tons per ye 2005 Amounts Land Reclamation Daily Landfill Cover Final Landfill Cover	Received (tons): 2003, 20 ar ar 2, ar 1, S Used/Sold (cubic yards) Composted 0 0 0 665 1,000	004 & 2005 3 3,236 853 Chipped/Shredded 0 0 0 0 0
	Total Landscape Waste I 2003 tons per ye 2004 tons per ye 2005 tons per ye 2005 Amounts Land Reclamation Daily Landfill Cover Final Landfill Cover Landscaping	Received (tons): 2003, 20 ar ar 2 ar 1 S Used/Sold (cubic yards) Composted 0 0 0 0 665	004 & 2005 3 ,236 ,853 Chipped/Shredded 0 0 0 0
	Total Landscape Waste I 2003 tons per ye 2004 tons per ye 2005 tons per ye 2005 Amounts Land Reclamation Daily Landfill Cover Final Landfill Cover Landscaping ication at Agronomic Rates	Received (tons): 2003, 20 ar ar 2, ar 1, S Used/Sold (cubic yards) Composted 0 0 0 665 1,000	004 & 2005 3 3,236 853 Chipped/Shredded 0 0 0 0 0
	Total Landscape Waste I 2003 tons per ye 2004 tons per ye 2005 tons per ye 2005 Amounts Land Reclamation Daily Landfill Cover Final Landfill Cover Landscaping ication at Agronomic Rates Other	Received (tons): 2003, 20 ar ar 2, ar 1, s Used/Sold (cubic yards) Composted 0 0 0 665 1,000 0 1,665	004 & 2005 3,236 ,853 Chipped/Shredded 0 0 0 0 0 0
Land Appl	Total Landscape Waste I 2003 tons per ye 2004 tons per ye 2005 tons per ye 2005 Amounts Land Reclamation Daily Landfill Cover Final Landfill Cover Landscaping ication at Agronomic Rates Other	Received (tons): 2003, 20 ar ar 2, ar 1, s Used/Sold (cubic yards) Composted 0 0 0 665 1,000 0 1,665 Contacts	004 & 2005 3,236 ,853 Chipped/Shredded 0 0 0 0 0 0
Land Appl	Total Landscape Waste 1 2003 tons per ye 2004 tons per ye 2005 tons per ye 2005 Amounts Land Reclamation Daily Landfill Cover Final Landfill Cover Landscaping ication at Agronomic Rates Other TOTAL	Received (tons): 2003, 20 ar ar 2, ar 1, s Used/Sold (cubic yards) Composted 0 0 0 665 1,000 0 1,665 Contacts Operator	004 & 2005 3,236 ,853 Chipped/Shredded 0 0 0 0 0 0
Land Appl Owner Village of Haz	Total Landscape Waste I 2003 tons per ye 2004 tons per ye 2005 tons per ye 2005 Amounts Land Reclamation Daily Landfill Cover Final Landfill Cover Landscaping ication at Agronomic Rates Other TOTAL	Received (tons): 2003, 20 ar ar 2, ar 1, s Used/Sold (cubic yards) Composted 0 0 0 665 1,000 0 1,665 Contacts Operator Village of Hazel Crest	004 & 2005 3,236 ,853 Chipped/Shredded 0 0 0 0 0 0
Land Appl Owner Village of Haz Robert L. Palr	Total Landscape Waste I 2003 tons per ye 2004 tons per ye 2005 tons per ye 2005 Amounts Land Reclamation Daily Landfill Cover Final Landfill Cover Landscaping ication at Agronomic Rates Other TOTAL	Received (tons): 2003, 20 ar ar 2, ar 1, s Used/Sold (cubic yards) Composted 0 0 0 665 1,000 0 1,665 Contacts Operator Village of Hazel Crest Timothy G. Fassnacht	004 & 2005 3,236 ,853 Chipped/Shredded 0 0 0 0 0 0
Cowner Village of Haz Robert L. Palr 3000 W. 170tl Hazel Crest, I.	Total Landscape Waste I 2003 tons per ye 2004 tons per ye 2005 tons per ye 2005 Amounts Land Reclamation Daily Landfill Cover Final Landfill Cover Landscaping ication at Agronomic Rates Other TOTAL	Received (tons): 2003, 20 ar ar 2, ar 1, s Used/Sold (cubic yards) Composted 0 0 0 665 1,000 0 1,665 Contacts Operator Village of Hazel Crest	004 & 2005 3,236 ,853 Chipped/Shredded 0 0 0 0 0 0

(County Cook	
	cipality Evanston	
	ocation 2222 Oakton St.	
	tion T N/A	
Hours of ope		p.m.
Waste Ac	cepted Grass, leaves* Owner City of Evanston	
	oerator City of Evanston	
Maximum amounts accepted 10,000 cu. yds. per yea	-	
1	Facility Facts	
Identification n	•	
Date/Year Open - Date/Year		
Permit E	-	D : 1000
Facility Inspector Permit renewal approved on 11-20-03 for another five		nes Regional Office
11	-	
	Received (cu. yds): 2003, 20	
Grass	Leaves	Brush
cu. yds. 003 1,371	cu. yds. 6,000	cu. yds.
004 300	6,123	0
005 250	7,937	0
003 230	1,731	U
Total Landson Wa	ata Danairod (tarra), 2002	2004 8 2005
	ste Received (tons): 2003,	
2003 tons po	•	2,211
2004 tons po	•	1,927
2005 tons po	er year	2,456
2005 Amo	unta Ugad/Sald (aubia yaud	(a)
2005 Amor	unts Used/Sold (cubic yard	,
	unts Used/Sold (cubic yard Composted	,
2005 Amo	` '	,
	Composted	Chipped/Shredded
Land Reclamation	Composted 0	Chipped/Shredded
Land Reclamation Daily Landfill Cover	Composted 0 0	Chipped/Shredded
Land Reclamation Daily Landfill Cover Final Landfill Cover	Composted 0 0 0	Chipped/Shredded 0 0 0
Land Reclamation Daily Landfill Cover Final Landfill Cover Landscaping	0 0 0 0 8,187	Chipped/Shredded 0 0 0 0
Land Reclamation Daily Landfill Cover Final Landfill Cover Landscaping Land Application at Agronomic Rates Other	Composted 0 0 0 8,187 0 0	Chipped/Shredded 0 0 0 0 0 0
Land Reclamation Daily Landfill Cover Final Landfill Cover Landscaping Land Application at Agronomic Rates Other TOTAL	Composted 0 0 0 8,187 0 0 8,187	Chipped/Shredded 0 0 0 0 0 0 0 0
Land Reclamation Daily Landfill Cover Final Landfill Cover Landscaping Land Application at Agronomic Rates Other	Composted 0 0 0 8,187 0 0 8,187 irewood/logs (99,200 board feet).	Chipped/Shredded 0 0 0 0 0 0 0 0 0
Land Reclamation Daily Landfill Cover Final Landfill Cover Landscaping Land Application at Agronomic Rates Other TOTAL Also reported accepting woodchips (3,600 cu. yds.)/fi	Composted 0 0 0 8,187 0 0 8,187 Contacts	Chipped/Shredded 0 0 0 0 0 0 0 0
Land Reclamation Daily Landfill Cover Final Landfill Cover Landscaping Land Application at Agronomic Rates Other TOTAL Also reported accepting woodchips (3,600 cu. yds.)/fi	Composted 0 0 0 8,187 0 0 8,187 irewood/logs (99,200 board feet). Contacts Operator	Chipped/Shredded 0 0 0 0 0 0 0 0
Land Reclamation Daily Landfill Cover Final Landfill Cover Landscaping Land Application at Agronomic Rates Other TOTAL Also reported accepting woodchips (3,600 cu. yds.)/fi	Composted 0 0 0 8,187 0 0 8,187 irewood/logs (99,200 board feet). Contacts Operator City of Evanston	Chipped/Shredded 0 0 0 0 0 0 0 0
Land Reclamation Daily Landfill Cover Final Landfill Cover Landscaping Land Application at Agronomic Rates Other TOTAL Also reported accepting woodchips (3,600 cu. yds.)/fi	Composted 0 0 0 8,187 0 0 8,187 irewood/logs (99,200 board feet). Contacts Operator City of Evanston Zeltee Edwards	Chipped/Shredded 0 0 0 0 0 0 0 0 0
Land Reclamation Daily Landfill Cover Final Landfill Cover Landscaping Land Application at Agronomic Rates Other TOTAL Also reported accepting woodchips (3,600 cu. yds.)/fi	Composted 0 0 0 8,187 0 0 8,187 irewood/logs (99,200 board feet). Contacts Operator City of Evanston	Chipped/Shredded 0 0 0 0 0 0 0 0 0

	Coun	nty Kankakee	
	Municipali		
	Locatio	•	d
	Location		
	Hours of operation	on MonFri.: 6 a.m 7 J	o.m.; Sat.: 6 a.m noon
	Waste Accept	(additive)*	ree limbs, fresh fruit and vegetable waste
	Own	er Home Star Bank, Land	1 Trust #883
	Operat	for Joyce Farms Recycling	g Inc.
*Maximum am	nounts accepted 170,000 cu. yds. per year.		
	F	acility Facts	
	Identification numb	oer 0910355001	
	Date/Year Open - Date/Year Close	ed 9-12-00 -	
	Permit Expir	res 9-1-05*	
	Facility Inspected I	By Illinois EPA, Des Plain Planning Department	nes Regional Office & Kankakee County
*Renewal of p	ermit application under review as of 6-30-00	<u> </u>	
	Landscape Waste Rece	eived (cu. yds): 2003, 20	004 & 2005
	Grass	Leaves	Brush
	cu. yds.	cu. yds.	cu. yds.
2003	61,966	53,632	50,648
2004	48,000	34,000	33,000
2005	35,729	27,532	24,568
Additional 7,50	04 yds. of fruit and vegetable waste		•
,	Total Landscape Waste	Received (tons): 2003	2004 & 2005
	2003 tons per ye	• • • • • • • • • • • • • • • • • • • •	43,109
	2004 tons per ye		30,950
	2005 tons per ye	ar 2	23,842
	2005 Amounts	s Used/Sold (cubic yard	s)
		Composted	Chipped/Shredded
	Land Reclamation	0	0
	Daily Landfill Cover	0	0
	Final Landfill Cover	0	0
	Landscaping	20,956	0
Land Annli	ication at Agronomic Rates	0	0
Land Appn	Other	0	0
			*
	TOTAL	20,956	0
		C 1 1	
Oremon		Contacts	
Owner		Operator	
Home Star Bar	nk, Land Trust #883	Joyce Farms Recycling	Inc.
	Bruhn	Patrick J. Joyce	
Jacklene Sue B			
Jacklene Sue E 222 North Indu		P.O. Box 129	
Jacklene Sue B	0915	P.O. Box 129 Essex, IL 60935 ☎ 815-426-2133	

County	Lake	
Municipality	Lake Bluff	
Location	664 Rockland Road	
Location 2	847-234-5499	a . =
Hours of operation	MonFri.: 7 a.m 5 p.m.;	Sat.: 7 a.m noon
Waste Accepted Owner	Grass, leaves, brush* Village of Lake Bluff	
Owner Operator	DK Organics LLC**	
For City of Lake Bluff residents only. Maximum amounts a		
	cility Facts	
Identification number	0970750002	
Date/Year Open - Date/Year Closed	4-2-90 -	
Permit Expires	6-1-07	
Facility Inspected By		egional Office & Lake County
racinty inspected by	Health Department	egional office & Lake County
	*	
Landscape Waste Receive	ed (cu. vds): 2003, 2004 &	& 2005
Grass	Leaves	Brush
cu. yds.	cu. yds.	cu. yds.
2003 694	1,945	231
2004 0	2,005	0
2005 1,121	2,129	0
		v
	,	· · · · · · · · · · · · · · · · · · ·
Total Landscane Waste Re	ceived (tons): 2003, 2004	v
Total Landscape Waste Re		& 2005
2003 tons per year	70	& 2005
2003 tons per year 2004 tons per year	70 40	& 2005 1
2003 tons per year	70	& 2005 1
2003 tons per year 2004 tons per year 2005 tons per year	70 40 87	& 2005 1
2003 tons per year 2004 tons per year 2005 tons per year	70 40 87 Used/Sold (cubic yards)	& 2005 1 1 4
2003 tons per year 2004 tons per year 2005 tons per year 2005 Amounts U	70 40 87- Used/Sold (cubic yards) Composted	& 2005 1 1 4 Chipped/Shredded
2003 tons per year 2004 tons per year 2005 tons per year 2005 Amounts U Land Reclamation	Jsed/Sold (cubic yards) Composted 0	& 2005 Chipped/Shredded 0
2003 tons per year 2004 tons per year 2005 tons per year 2005 Amounts U Land Reclamation Daily Landfill Cover	Jsed/Sold (cubic yards) Composted 0 0	Chipped/Shredded 0 0
2003 tons per year 2004 tons per year 2005 tons per year 2005 Amounts U Land Reclamation Daily Landfill Cover Final Landfill Cover	70 40 874 Used/Sold (cubic yards) Composted 0 0 0	Chipped/Shredded 0 0 0
2003 tons per year 2004 tons per year 2005 tons per year 2005 Amounts U Land Reclamation Daily Landfill Cover Final Landfill Cover Landscaping	70 40 87- Used/Sold (cubic yards) Composted 0 0 0 0	Chipped/Shredded 0 0 0 0
2003 tons per year 2004 tons per year 2005 tons per year 2005 Amounts U Land Reclamation Daily Landfill Cover Final Landfill Cover	70 40 87- Used/Sold (cubic yards) Composted 0 0 0 1,600	Chipped/Shredded 0 0 0
2003 tons per year 2004 tons per year 2005 tons per year 2005 Amounts U Land Reclamation Daily Landfill Cover Final Landfill Cover Landscaping	70 40 87- Used/Sold (cubic yards) Composted 0 0 0 0	Chipped/Shredded 0 0 0 0
2003 tons per year 2004 tons per year 2005 tons per year 2005 Amounts U Land Reclamation Daily Landfill Cover Final Landfill Cover Landscaping Land Application at Agronomic Rates	70 40 87- Used/Sold (cubic yards) Composted 0 0 0 1,600	Chipped/Shredded Chipped/Shredded 0 0 0 0 0
2003 tons per year 2004 tons per year 2005 tons per year 2005 Amounts U Land Reclamation Daily Landfill Cover Final Landfill Cover Landscaping Land Application at Agronomic Rates Other	70 40 87- Used/Sold (cubic yards) Composted 0 0 0 1,600 0 0	Chipped/Shredded Chipped/Shredded 0 0 0 0 0 0 0
2003 tons per year 2004 tons per year 2005 tons per year 2005 Amounts U Land Reclamation Daily Landfill Cover Final Landfill Cover Landscaping Land Application at Agronomic Rates Other TOTAL	70 40 87- Used/Sold (cubic yards) Composted 0 0 0 1,600 0 0	Chipped/Shredded Chipped/Shredded 0 0 0 0 0 0 0
2003 tons per year 2004 tons per year 2005 tons per year 2005 Amounts U Land Reclamation Daily Landfill Cover Final Landfill Cover Landscaping Land Application at Agronomic Rates Other TOTAL	70 40 87- Used/Sold (cubic yards) Composted 0 0 0 1,600 0 1,600	Chipped/Shredded Chipped/Shredded 0 0 0 0 0 0 0
2003 tons per year 2004 tons per year 2005 tons per year 2005 Amounts U Land Reclamation Daily Landfill Cover Final Landfill Cover Landscaping Land Application at Agronomic Rates Other TOTAL	70 40 87- Used/Sold (cubic yards) Composted 0 0 0 1,600 0 1,600 Contacts Operator	Chipped/Shredded Chipped/Shredded 0 0 0 0 0 0 0
2003 tons per year 2004 tons per year 2005 tons per year 2005 Amounts U Land Reclamation Daily Landfill Cover Final Landfill Cover Landscaping Land Application at Agronomic Rates Other TOTAL COwner Village of Lake Bluff	70 40 87- Used/Sold (cubic yards) Composted 0 0 1,600 0 1,600 Contacts Operator DK Organics LLC**	Chipped/Shredded Chipped/Shredded 0 0 0 0 0 0 0
2003 tons per year 2004 tons per year 2005 tons per year 2005 Amounts U Land Reclamation Daily Landfill Cover Final Landfill Cover Landscaping Land Application at Agronomic Rates Other TOTAL	70 40 87- Used/Sold (cubic yards) Composted 0 0 1,600 0 1,600 Contacts Operator DK Organics LLC** Thomas R. Scheidt	Chipped/Shredded Chipped/Shredded 0 0 0 0 0 0 0
2003 tons per year 2004 tons per year 2005 tons per year 2005 Amounts U Land Reclamation Daily Landfill Cover Final Landfill Cover Landscaping Land Application at Agronomic Rates Other TOTAL COwner Village of Lake Bluff Kent S. Street	70 40 87- Used/Sold (cubic yards) Composted 0 0 1,600 0 1,600 Contacts Operator DK Organics LLC**	Chipped/Shredded Chipped/Shredded 0 0 0 0 0 0 0
2003 tons per year 2004 tons per year 2005 tons per year 2005 Amounts U Land Reclamation Daily Landfill Cover Final Landfill Cover Landscaping Land Application at Agronomic Rates Other TOTAL COwner Village of Lake Bluff Kent S. Street 40 E. Center Ave.	Jsed/Sold (cubic yards) Composted 0 0 1,600 0 1,600 Contacts Operator DK Organics LLC** Thomas R. Scheidt 725 N. Skokie Highway	Chipped/Shredded Chipped/Shredded 0 0 0 0 0 0 0

	County	Lake	
	Municipality	Lake Forest	
	Location	Route 60; 1381 W. Kennedy	Road
	Location 2	N/A	
	Hours of operation	SunSat.: 7 a.m 7 p.m.	
	Waste Accepted	Grass, leaves, brush*	
	Owner	City of Lake Forest	
*Maximum amounts acc	Operator epted 20,000 cu. yds. per year. For Ci	DK Organics LLC**	Loint operation with the City
· Waximum amounts acc		ity Facts	. Joint operation with the City
	Identification number	0970800005	
Da	nte/Year Open - Date/Year Closed	1993 -	
2.	Permit Expires	8-01-07	
	Facility Inspected By	Illinois EPA, Des Plaines Re Health Department	gional Office & Lake County
	Landscape Waste Received	l (cu. vds): 2003, 2004 &	2005
	Grass	Leaves	Brush
	cu. yds.	cu. yds.	cu. yds.
2003	6,434	6,226	3,911
2004	4,416	6,681	2,775
2005	4,215	6,823	2,201
	Total Landscape Waste Rec	eived (tons): 2003, 2004	& 2005
	2003 tons per year	4,405	
	2004 tons per year	3,519	
	2005 tons per year	3,381	
	2007 4	1/0 11 / 11	
		ed/Sold (cubic yards)	
		Composted	Chipped/Shredded
	and Reclamation	0	0
Dai	ly Landfill Cover	0	0
Fin	al Landfill Cover	0	0
	Landscaping	5,680	0
Land Application at	Agronomic Rates	0	0
	Other	0	0
	TOTAL	5,680	0
	Co	ntacts	
Owner		Operator	
City of Lake Forest		DK Organics LLC**	
Tom Naatz		Thomas R. Scheidt	
220 E. Deer Path		725 N. Skokie Highway	

2 847-234-5499

**New operator as of 5-1-03.

2 847-615-4218

Land & Lakes #1 & #2 Compost Facility (Inactive)			
Land & Lakes #1 & #2 Compost Facil	Cook		
County Municipality			
Municipality Location	Chicago 1220 E. 138th St.		
Location Location			
Location 2	708-720-5100		
Hours of operation	MonSat.: 5:30 a.m 5:30 p.m.		
Waste Accepted	Grass, leaves, brush*		
Owner	MCM Land Co.**		
Operator	Land and Lakes Yard Waste Reclamation Inc.**		
*Maximum amounts accepted 384,000 cu. yds. per year.			
Facil	ity Facts		
Identification number	0316000005		
Date/Year Open - Date/Year Closed	2-23-90 -		
Permit Expires	2-15-08*		
Facility Inspected By	Illinois EPA, Des Plaines Regional Office & Chicago Department of Environment		

*Permit renewed on 7-18-03 for five more years.

	Landscape Waste Received (cu. yds): 2003, 2004 & 2005			
	Grass	Leaves	Brush	
	cu. yds.	cu. yds.	cu. yds.	
2003	0	0	0	
2004	0	0	0	
2005	0	0	0	

Total Landscape Waste Received (tons): 2003, 2004 & 2005		
2003 tons per year	4,157	
2004 tons per year	148	
2005 tons per year	0	

2005 Amounts Used/Sold (cubic yards) Chipped/Shredded Composted **Land Reclamation Daily Landfill Cover** 0 0 **Final Landfill Cover** 0 0 0 0 Landscaping 0 **Land Application at Agronomic Rates** 0 0 0 Other TOTAL 0 0

Owner Contacts Operator

MCM Land Co.**
James J. Cowhey, Jr.
123 N. Northwest Highway, P.O. Box 778
Park Ridge, IL 60068-0778

2 847-825-5000

**A subsidiary of Land and Lakes Company.

Land and Lakes Yard Waste Reclamation Inc.**
James J. Cowhey, Jr.
123 N. Northwest Highway, P.O. Box 778
Park Ridge, IL 60068-0778

2 847-825-5000

County	Lake	
Municipality	Deerfield	
Location	21488 N. Milwaukee	
Location 2	708-720-5100	
Hours of operation	MonSat.: 5:30 a.m 5	
Waste Accepted	Grass, leaves, brush, tree	
Owner	Prairie Recreational Dev Land and Lakes Yard Wa	
Operator *AKA Land and Lakes #5 Compost Facility. ***Maximum am		
	ity Facts	yus. per year.
	v	
Identification number	0978120004	
Date/Year Open - Date/Year Closed	4-2-90 -	
Permit Expires	11-1-07	D : 1000 0 1 1 0
Facility Inspected By		s Regional Office & Lake County
	Health Department	
Landscape Waste Received	d (en vds): 2003-200	1 & 2005
Grass	Leaves	Brush
cu. yds.	cu. yds.	cu. vds.
2003 0	0	0
2004 0	0	0
2005 0	0	0
Components of waste stream were not itemized.		
Total Landscape Waste Rec	eived (tons): 2003, 20	04 & 2005
2003 tons per year		562
2004 tons per year		499
2005 tons per year		969
Operator used conversion factor of 500 pounds per cubic yard	-	707
	ed/Sold (cubic yards)	
	` * ′	China d/Chaddad
	Composted	Chipped/Shredded
Land Reclamation	0	0
Daily Landfill Cover	0	0
Final Landfill Cover	0	0
Landscaping	20,002	0
Land Application at Agronomic Rates	0	0
Other	0	503
TOTAL	20,002	503
Other classified as woodchips.	,~~-	
•	ontacts	
Owner	Operator	
	-	
Prairie Recreational Development Inc.	Land and Lakes Yard Wa	ste Reclamation Inc.**
	Inmag I Carribas In	
James J. Cowhey, Jr.	James J. Cowhey, Jr.	ny P.O. Box 778
	James J. Cowhey, Jr. 123 N. Northwest Highwa Park Ridge, IL 60068-07	

**A subsidiary of Land and Lakes Company.

County	Will	
Municipality	Romeoville	
Location	1371 N. Joliet Road	
Location 2	708-720-5100	
Hours of operation		m.; Sat.: 5 a.m 3:30 p.m.
Waste Accepted Owner	Grass, leaves, brush,tre	
Operator		Association, Trust #2624-EG Vaste Reclamation Inc.**
*Maximum amounts accepted 256,000 cu. yds. per year.	Land and Lakes Tard V	vaste rectamation me.
	ility Facts	
Identification number	1978030003	
Date/Year Open - Date/Year Closed	4-2-90 -	
Permit Expires	9-1-07	
Facility Inspected By		es Regional Office & Will County Land
	Use Department, Waste	Services Division
Landscape Waste Receive	ed (cu. yds): 2003, 200	04 & 2005
Grass	Leaves	Brush
cu. yds.	cu. yds.	cu. yds.
2003 0	0	0
2004 0	0	0
2005 0	0	0
Landscape waste components not itemized.		
Total Landscape Waste Re	ceived (tons): 2003, 2	004 & 2005
2003 tons per year	19	9,799
2004 tons per year	13	3,597
2005 tons per year	19	9,758
2005 Amounts U	Jsed/Sold (cubic yards)
2005 Amounts U	Sed/Sold (cubic yards Composted	Chipped/Shredded
	Composted	Chipped/Shredded
Land Reclamation	Composted 0	Chipped/Shredded 0
Land Reclamation Daily Landfill Cover	Composted 0 0	Chipped/Shredded 0 0
Land Reclamation Daily Landfill Cover Final Landfill Cover	Composted 0 0 0	Chipped/Shredded 0 0 0
Land Reclamation Daily Landfill Cover Final Landfill Cover Landscaping	Composted 0 0 0 5,616	Chipped/Shredded 0 0 0 0
Land Reclamation Daily Landfill Cover Final Landfill Cover	Composted 0 0 0 5,616 0	Chipped/Shredded 0 0 0 0 0 0 0
Land Reclamation Daily Landfill Cover Final Landfill Cover Landscaping	Composted 0 0 0 5,616	Chipped/Shredded 0 0 0 0
Land Reclamation Daily Landfill Cover Final Landfill Cover Landscaping Land Application at Agronomic Rates	Composted 0 0 0 5,616 0	Chipped/Shredded 0 0 0 0 0 0
Land Reclamation Daily Landfill Cover Final Landfill Cover Landscaping Land Application at Agronomic Rates Other	Composted 0 0 0 5,616 0 0	Chipped/Shredded 0 0 0 0 0 0 0 0 0
Land Reclamation Daily Landfill Cover Final Landfill Cover Landscaping Land Application at Agronomic Rates Other TOTAL	Composted 0 0 0 5,616 0 0	Chipped/Shredded 0 0 0 0 0 0 0 0 0
Land Reclamation Daily Landfill Cover Final Landfill Cover Landscaping Land Application at Agronomic Rates Other TOTAL	Composted 0 0 0 5,616 0 5,616	Chipped/Shredded 0 0 0 0 0 0 0 0 0
Land Reclamation Daily Landfill Cover Final Landfill Cover Landscaping Land Application at Agronomic Rates Other TOTAL	Composted 0 0 0 5,616 0 5,616 Contacts Operator	Chipped/Shredded 0 0 0 0 0 0 0 0 0 0 0
Land Reclamation Daily Landfill Cover Final Landfill Cover Landscaping Land Application at Agronomic Rates Other TOTAL Owner LaSalle Bank National Association, Trust #2624-EG	Composted 0 0 0 5,616 0 5,616 Contacts Operator Land and Lakes Yard W	Chipped/Shredded 0 0 0 0 0 0 0 0 0 0 0
Land Reclamation Daily Landfill Cover Final Landfill Cover Landscaping Land Application at Agronomic Rates Other TOTAL	Composted 0 0 0 5,616 0 5,616 Contacts Operator	Chipped/Shredded 0 0 0 0 0 0 0 0 0 0 0 aste Reclamation Inc.**

**A subsidiary of Land and Lakes Company.

	County	Lake	
	Municipality	McHenry	
	Location	29353 N. Darrell Road	
	Location 🖀	312-750-6605	
	Hours of operation	MonSat.: 8 a.m 5 p	
	Waste Accepted		10% livestock waste additive)* Association, Trust #7622
	Owner Operator	Midwest Organics Recy	· · · · · · · · · · · · · · · · · · ·
Maximum amounts accepted 55,0		Wildwest Organies Recy	yelling ELEC
	* * *	lity Facts	
	Identification number	0978145004	
Data/Voor (Open - Date/Year Closed	9-6-05 -	
Date/Teal (
	Permit Expires	7-1-10	D : 1000 07 1 0
	Facility Inspected By	Health Department	es Regional Office & Lake County
		Treattii Departiileit	
I and	scape Waste Received	d (en vde): 2003-200	04 & 2005
Grass	iscape waste Received	Leaves	Brush
cu. yds.		cu. yds.	cu. yds.
0003		0	0
004 0		0	0
697		2,090	4,180
Total I	Landscape Waste Rec	eived (tons): 2003, 2	004 & 2005
Total I	2003 tons per year 2004 tons per year		0
Total I	2003 tons per year		0
Total I	2003 tons per year 2004 tons per year 2005 tons per year		0 0 6,966
Total I	2003 tons per year 2004 tons per year 2005 tons per year 2005 Amounts Us		0 0 6,966
Total I	2003 tons per year 2004 tons per year 2005 tons per year 2005 Amounts Us	sed/Sold (cubic yards	0 0 5,966
	2003 tons per year 2004 tons per year 2005 tons per year 2005 Amounts Us amation	sed/Sold (cubic yards	0 0 5,966) Chipped/Shredded
Land Recl Daily Landfi	2003 tons per year 2004 tons per year 2005 tons per year 2005 Amounts Us amation	sed/Sold (cubic yards Composted	0 0 5,966) Chipped/Shredded
Land Recl Daily Landfi Final Landfi	2003 tons per year 2004 tons per year 2005 tons per year 2005 Amounts Us amation	sed/Sold (cubic yards Composted 0 0 0	0 0 6,966) Chipped/Shredded 0 0
Land Recl Daily Landfi Final Landfi Land	2003 tons per year 2004 tons per year 2005 tons per year 2005 Amounts Us amation Il Cover Il Cover	ced/Sold (cubic yards) Composted 0 0 0 0 68	0 0 6,966) Chipped/Shredded 0 0 0
Land Recl Daily Landfi Final Landfi	2003 tons per year 2004 tons per year 2005 tons per year 2005 Amounts Us amation Il Cover Il Cover Iscaping ic Rates	sed/Sold (cubic yards Composted 0 0 0 68 6,318	0 0 6,966 Chipped/Shredded 0 0 0 0 0
Land Reck Daily Landfi Final Landfi Land Land Application at Agronom	2003 tons per year 2004 tons per year 2005 tons per year 2005 Amounts Us amation Il Cover Il Cover Iscaping ic Rates Other	0 0 0 0 68 6,318	0 0 5,966) Chipped/Shredded 0 0 0 0
Land Reck Daily Landfi Final Landfi Land Land Application at Agronom	2003 tons per year 2004 tons per year 2005 tons per year 2005 Amounts Us amation Il Cover Il Cover Iscaping ic Rates	sed/Sold (cubic yards Composted 0 0 0 68 6,318	0 0 6,966 Chipped/Shredded 0 0 0 0 0
Land Reck Daily Landfi Final Landfi Land Land Application at Agronom	2003 tons per year 2004 tons per year 2005 tons per year 2005 Amounts Us amation Il Cover Ilscaping ic Rates Other	0 0 0 0 68 6,318	0 0 5,966) Chipped/Shredded 0 0 0 0
Land Reck Daily Landfi Final Landfi Land Land Application at Agronom	2003 tons per year 2004 tons per year 2005 tons per year 2005 Amounts Us amation Il Cover Ilscaping ic Rates Other	0 0 0 0 68 6,318 0 6,386	0 0 5,966) Chipped/Shredded 0 0 0 0

Count	v Kankakee	
Municipalit	V	
Location		
Location 2		
Hours of operation		p.m.
Waste Accepted		of af Dublic Waster
Owne Operato		
*Nearing closure	etty of Kankakee, De	ot. of Lubic Works
	cility Facts	
Identification numbe		
Date/Year Open - Date/Year Close		
Permit Expire		
Facility Inspected B		nes Regional Office & Kankakee County
Tuemey Inspected D	Planning Department	nes regional crites es rammanes count,
*Permit was renewed on 4-29-03 for five more years.		
Landscape Waste Recei	ved (cu. yds): 2003, 20	004 & 2005
Grass	Leaves	Brush
cu. yds.	cu. yds.	cu. yds.
2003 0	0	15,188
2004 0	0	15,635
2005 0	0	•
	0	0
No composting is performed at the site.	0	0
No composting is performed at the site. Total Landscape Waste R	Ţ	Ť
	Received (tons): 2003,	ů
Total Landscape Waste R	deceived (tons): 2003,	2004 & 2005
Total Landscape Waste R 2003 tons per yea	Received (tons): 2003,	2004 & 2005 2,278
Total Landscape Waste R 2003 tons per yea 2004 tons per yea	Received (tons): 2003,	2004 & 2005 2,278 2,345
Total Landscape Waste R 2003 tons per yea 2004 tons per yea 2005 tons per yea	Received (tons): 2003,	2004 & 2005 2,278 2,345 0
Total Landscape Waste R 2003 tons per yea 2004 tons per yea 2005 tons per yea	Received (tons): 2003, r r	2004 & 2005 2,278 2,345 0
Total Landscape Waste R 2003 tons per yea 2004 tons per yea 2005 tons per yea 2005 Amounts	Received (tons): 2003, r r r r Composted	2004 & 2005 2,278 2,345 0 S) Chipped/Shredded
Total Landscape Waste R 2003 tons per yea 2004 tons per yea 2005 tons per yea 2005 Amounts Land Reclamation	Received (tons): 2003, r r r Composted 0	2004 & 2005 2,278 2,345 0 s) Chipped/Shredded
Total Landscape Waste R 2003 tons per yea 2004 tons per yea 2005 tons per yea 2005 Amounts Land Reclamation Daily Landfill Cover	Received (tons): 2003, r r r r Used/Sold (cubic yard Composted 0 0	2004 & 2005 2,278 2,345 0 S) Chipped/Shredded 0 0
Total Landscape Waste R 2003 tons per yea 2004 tons per yea 2005 tons per yea 2005 Amounts Land Reclamation Daily Landfill Cover Final Landfill Cover	Received (tons): 2003, r r r Used/Sold (cubic yard Composted 0 0 0	2004 & 2005 2,278 2,345 0 S) Chipped/Shredded 0 0 0
Total Landscape Waste R 2003 tons per yea 2004 tons per yea 2005 tons per yea 2005 Amounts Land Reclamation Daily Landfill Cover Final Landfill Cover Landscaping	Ceceived (tons): 2003, r r r Used/Sold (cubic yard Composted 0 0 0 0	2004 & 2005 2,278 2,345 0 S) Chipped/Shredded 0 0 0 0
Total Landscape Waste R 2003 tons per yea 2004 tons per yea 2005 tons per yea 2005 Amounts Land Reclamation Daily Landfill Cover Final Landfill Cover Landscaping Land Application at Agronomic Rates	Ceceived (tons): 2003, r r r Composted 0 0 0 0 0	2004 & 2005 2,278 2,345 0 Chipped/Shredded 0 0 0 0 0
Total Landscape Waste R 2003 tons per yea 2004 tons per yea 2005 tons per yea 2005 Amounts Land Reclamation Daily Landfill Cover Final Landfill Cover Landscaping Land Application at Agronomic Rates Other	Ceceived (tons): 2003, r r r Composted 0 0 0 0 0 0 0	2004 & 2005 2,278 2,345 0 S) Chipped/Shredded 0 0 0 0 0 6,140
Total Landscape Waste R 2003 tons per yea 2004 tons per yea 2005 tons per yea 2005 Amounts Land Reclamation Daily Landfill Cover Final Landfill Cover Landscaping Land Application at Agronomic Rates	Ceceived (tons): 2003, r r r Composted 0 0 0 0 0	2004 & 2005 2,278 2,345 0 Chipped/Shredded 0 0 0 0 0
Total Landscape Waste R 2003 tons per yea 2004 tons per yea 2005 tons per yea 2005 Amounts Land Reclamation Daily Landfill Cover Final Landfill Cover Landscaping Land Application at Agronomic Rates Other TOTAL	Received (tons): 2003, r r r r Used/Sold (cubic yard Composted 0 0 0 0 0 0 0 0	2004 & 2005 2,278 2,345 0 S) Chipped/Shredded 0 0 0 0 0 6,140
Total Landscape Waste R 2003 tons per yea 2004 tons per yea 2005 tons per yea 2005 Amounts Land Reclamation Daily Landfill Cover Final Landfill Cover Landscaping Land Application at Agronomic Rates Other TOTAL	Contacts	2004 & 2005 2,278 2,345 0 S) Chipped/Shredded 0 0 0 0 0 0 6,140
Total Landscape Waste R 2003 tons per yea 2004 tons per yea 2005 tons per yea 2005 Amounts Land Reclamation Daily Landfill Cover Final Landfill Cover Landscaping Land Application at Agronomic Rates Other TOTAL	Received (tons): 2003, r r r r Used/Sold (cubic yard Composted 0 0 0 0 0 0 0 0	2004 & 2005 2,278 2,345 0 S) Chipped/Shredded 0 0 0 0 0 6,140
Total Landscape Waste R 2003 tons per yea 2004 tons per yea 2005 tons per yea 2005 Amounts Land Reclamation Daily Landfill Cover Final Landfill Cover Landscaping Land Application at Agronomic Rates Other TOTAL Owner City of Kankakee, Dept. of Public Works	Contacts Operator City of Kankakee, Dep	2004 & 2005 2,278 2,345 0 S) Chipped/Shredded 0 0 0 0 6,140 6,140
Total Landscape Waste R 2003 tons per yea 2004 tons per yea 2005 tons per yea 2005 Amounts Land Reclamation Daily Landfill Cover Final Landfill Cover Landscaping Land Application at Agronomic Rates Other TOTAL Owner City of Kankakee, Dept. of Public Works Bert Dear	Contacts Operator City of Kankakee, Dep Bert Dear	2004 & 2005 2,278 2,345 0 S) Chipped/Shredded 0 0 0 0 6,140 6,140
2003 tons per yea 2004 tons per yea 2005 tons per yea 2005 Amounts Land Reclamation Daily Landfill Cover Final Landfill Cover Landscaping Land Application at Agronomic Rates Other TOTAL	Contacts Operator City of Kankakee, Dep	2004 & 2005 2,278 2,345 0 S) Chipped/Shredded 0 0 0 0 6,140 6,140

MaHanny	
•	
847-395-3313	
MonSat.: 6 a.m 6 p.m.	
	cs**
	at exceed 270 000 cu vds
	t exceed 270,000 cu yus.
2-1-10	
	egional Office & McHenry County
Health Department	
l (cu. yds): 2003, 2004 &	& 2005
Leaves	Brush
	cu. yds.
	8,807
	14,097
66,485	15,599
44 61	6
53,52	
53,52 59,82	
53,52	
53,52 59,82	
53,52 59,82 ed/Sold (cubic yards)	2
53,52 59,82 ed/Sold (cubic yards) Composted	Chipped/Shredded 0
53,52 59,82 ed/Sold (cubic yards) Composted 0 0	Chipped/Shredded 0 0
53,52 59,82 ed/Sold (cubic yards) Composted 0 0 0	Chipped/Shredded 0 0 0
53,52 59,82 ed/Sold (cubic yards) Composted 0 0 0 36,784	Chipped/Shredded 0 0 0 0
53,52 59,82 ed/Sold (cubic yards) Composted 0 0 0 36,784 0	Chipped/Shredded 0 0 0 0 0 0
53,52 59,82 ed/Sold (cubic yards) Composted 0 0 0 36,784 0	Chipped/Shredded 0 0 0 0 0 0 0 0
53,52 59,82 ed/Sold (cubic yards) Composted 0 0 0 36,784 0	Chipped/Shredded 0 0 0 0 0 0
53,52 59,82 ed/Sold (cubic yards) Composted 0 0 0 36,784 0	Chipped/Shredded 0 0 0 0 0 0 0
53,52 59,82 ed/Sold (cubic yards) Composted 0 0 0 36,784 0	Chipped/Shredded 0 0 0 0 0 0 0
53,52 59,82 ed/Sold (cubic yards) Composted 0 0 0 36,784 0 0 36,784	Chipped/Shredded 0 0 0 0 0 0 0
53,52 59,82 ed/Sold (cubic yards) Composted 0 0 0 36,784 0 0 36,784 Ontacts Operator	Chipped/Shredded 0 0 0 0 0 0 0 0
53,52 59,82 ed/Sold (cubic yards) Composted 0 0 0 36,784 0 0 36,784	Chipped/Shredded 0 0 0 0 0 0 0 0
53,52 59,82 ed/Sold (cubic yards) Composted 0 0 0 36,784 0 0 36,784 Ontacts Operator Thelen Sand & Gravel	Chipped/Shredded 0 0 0 0 0 0 0 0
	MonSat.: 6 a.m 6 p.m. Grass, leaves, brush, organi Thelen Sand & Gravel Thelen Sand & Gravel dscape waste accepted shall no ity Facts 1114200001 8-2-96 - 2-1-10 Illinois EPA, Des Plaines R Health Department

Van Drun	ch raims (Acuve)		
		unty Kankakee	
	Municip	5	
	Loca	ation 2584 North 8000 East	Road
	Locatio		
	Hours of opera		p.m.
	Waste Acce		
		wner Edward Van Drunen eator Edward Van Drunen	
*Maximum amo	Oper unts accepted 28,000 cu. yds. per year.	eator Edward van Drunen	
Widalii diilo	unts accepted 20,000 cu. yus. per year.	Facility Facts	
	Identification nur		
	Date/Year Open - Date/Year Cl		
	Permit Ex		
			nes Regional Office & Kankakee Count
	Facility Inspecte	Planning Department	lies Regional Office & Rankakee Count
*Permitted as a c	compost facility on 9-29-03.		
	Landscape Waste Re	ceived (cu. yds): 2003, 20	004 & 2005
	Grass	Leaves	Brush
	cu. yds.	cu. yds.	cu. yds.
2003	0	16,000	0
		10,000	0
2004	0	11,050	0
	<u> </u>	•	
	0 0	11,050 8,500	0 0
	0 0 Total Landscape Wast	11,050 8,500 e Received (tons): 2003, 2	0 0 2004 & 2005
	Total Landscape Wast 2003 tons per	11,050 8,500 e Received (tons): 2003, 2	0 0 2 004 & 2005 3,200
	0 0 Total Landscape Wast 2003 tons per 2004 tons per	11,050 8,500 e Received (tons): 2003, 2 year	0 0 2004 & 2005 3,200 2,200
	Total Landscape Wast 2003 tons per	11,050 8,500 e Received (tons): 2003, 2 year	0 0 2 004 & 2005 3,200
	Total Landscape Wast 2003 tons per 2004 tons per 2005 tons per	11,050 8,500 e Received (tons): 2003, 2 year year	0 0 2004 & 2005 3,200 2,200 1,700
	Total Landscape Wast 2003 tons per 2004 tons per 2005 tons per	11,050 8,500 e Received (tons): 2003, 2 year year year	0 0 2004 & 2005 3,200 2,200 1,700
	Total Landscape Wast 2003 tons per 2004 tons per 2005 tons per	11,050 8,500 e Received (tons): 2003, 2 year year year ts Used/Sold (cubic yards Composted	0 0 2004 & 2005 3,200 2,200 1,700 s) Chipped/Shredded
	Total Landscape Wast 2003 tons per 2004 tons per 2005 tons per 2005 Amoun	11,050 8,500 e Received (tons): 2003, 2 year year year ts Used/Sold (cubic yard) Composted 0	0 0 2004 & 2005 3,200 2,200 1,700 s) Chipped/Shredded
	Total Landscape Wast 2003 tons per 2004 tons per 2005 tons per	11,050 8,500 e Received (tons): 2003, 2 year year year ts Used/Sold (cubic yards Composted	0 0 2004 & 2005 3,200 2,200 1,700 s) Chipped/Shredded
	Total Landscape Wast 2003 tons per 2004 tons per 2005 tons per 2005 Amoun	11,050 8,500 e Received (tons): 2003, 2 year year year ts Used/Sold (cubic yard) Composted 0	0 0 2004 & 2005 3,200 2,200 1,700 s) Chipped/Shredded
	Total Landscape Wast 2003 tons per 2004 tons per 2005 tons per 2005 Amoun Land Reclamation Daily Landfill Cover	11,050 8,500 e Received (tons): 2003, 2 year year year ts Used/Sold (cubic yards Composted 0 0	0 0 2004 & 2005 3,200 2,200 1,700 s) Chipped/Shredded
2005	Total Landscape Wast 2003 tons per 2004 tons per 2005 tons per 2005 Amoun Land Reclamation Daily Landfill Cover Final Landfill Cover	e Received (tons): 2003, 2 year year year ts Used/Sold (cubic yards Composted 0 0 0	0 0 2004 & 2005 3,200 2,200 1,700 s) Chipped/Shredded
2005	Total Landscape Wast 2003 tons per 2004 tons per 2005 tons per 2005 Amoun Land Reclamation Daily Landfill Cover Final Landfill Cover Landscaping	11,050 8,500 e Received (tons): 2003, 2 year year year ts Used/Sold (cubic yards Composted 0 0 0 565	0 0 2004 & 2005 3,200 2,200 1,700 s) Chipped/Shredded 0 0
2005	Total Landscape Wast 2003 tons per 2004 tons per 2005 tons per 2005 Amoun Land Reclamation Daily Landfill Cover Final Landfill Cover Landscaping ation at Agronomic Rates	11,050 8,500 e Received (tons): 2003, 2 year year year The Used/Sold (cubic yards) Composted 0 0 0 565 2,040	0 0 2004 & 2005 3,200 2,200 1,700 s) Chipped/Shredded 0 0
2005	Total Landscape Wast 2003 tons per 2004 tons per 2005 tons per 2005 Amoun Land Reclamation Daily Landfill Cover Final Landfill Cover Landscaping ation at Agronomic Rates Other	e Received (tons): 2003, 2 year year year O O O 565 2,040 O	0 0 0 2004 & 2005 3,200 2,200 1,700 1,700 S) Chipped/Shredded 0 0 0
2005	Total Landscape Wast 2003 tons per 2004 tons per 2005 tons per 2005 Amoun Land Reclamation Daily Landfill Cover Final Landfill Cover Landscaping ation at Agronomic Rates Other	e Received (tons): 2003, 2 year year year O O O 565 2,040 O	0 0 2004 & 2005 3,200 2,200 1,700 s) Chipped/Shredded 0 0 0
2004 2005 Land Applica Owner	Total Landscape Wast 2003 tons per 2004 tons per 2005 tons per 2005 Amoun Land Reclamation Daily Landfill Cover Final Landfill Cover Landscaping ation at Agronomic Rates Other	11,050 8,500 e Received (tons): 2003, 2 year year year ts Used/Sold (cubic yard) Composted 0 0 0 565 2,040 0 2,605	0 0 0 2004 & 2005 3,200 2,200 1,700 1,700 S) Chipped/Shredded 0 0 0
Land Applica	Total Landscape Wast 2003 tons per 2004 tons per 2005 tons per 2005 Amoun Land Reclamation Daily Landfill Cover Final Landfill Cover Landscaping ation at Agronomic Rates Other TOTAL	11,050 8,500 e Received (tons): 2003, 2 year year year ts Used/Sold (cubic yard) Composted 0 0 0 565 2,040 0 2,605 Contacts Operator	0 0 0 2004 & 2005 3,200 2,200 1,700 1,700 S) Chipped/Shredded 0 0 0
Land Applica	Total Landscape Wast 2003 tons per 2004 tons per 2005 tons per 2005 Amoun Land Reclamation Daily Landfill Cover Final Landfill Cover Landscaping ation at Agronomic Rates Other TOTAL	11,050 8,500 e Received (tons): 2003, 2 year year year tts Used/Sold (cubic yards Composted 0 0 0 565 2,040 0 2,605 Contacts	0 0 0 2004 & 2005 3,200 2,200 1,700 1,700 S) Chipped/Shredded 0 0 0
Land Applica Owner Edward Van Dru	Total Landscape Wast 2003 tons per 2004 tons per 2005 tons per 2005 Amoun Land Reclamation Daily Landfill Cover Final Landfill Cover Landscaping ation at Agronomic Rates Other TOTAL	11,050 8,500 e Received (tons): 2003, 2 year year year ts Used/Sold (cubic yard) Composted 0 0 0 565 2,040 0 2,605 Contacts Operator Edward Van Drunen	0 0 0 2004 & 2005 3,200 2,200 1,700 1,700 S) Chipped/Shredded 0 0 0

Waukegan Landscape Waste Com		,
Cou Municipa	- J	
Locat	-	
Location		
Hours of operat		.m.
Waste Accep		
Ow		
Opera	ator City of Waukegan, Dep	ot. of Public Works
*Maximum amounts accepted 28,000 cu. yds. per year.		
]	Facility Facts	
Identification num	ober 0971905407	
Date/Year Open - Date/Year Clo	osed 4-28-03* -	
Permit Expi		
-		es Regional Office & Lake County
Facility Inspected	Health Department	es Regional Office & Lake County
*Permitted to open, 4-28-03	Treaton 2 oparament	
	eived (cu. yds): 2003, 20	04 & 2005
Grass	Leaves	Brush
cu. yds.	cu. yds.	cu. yds.
2003 0	13,657	0
2004 0	•	
	13 290	()
	13,290 19,000	0
0	19,000	0
2005 0 Total Landscape Waste	19,000 Received (tons): 2003, 2	0004 & 2005
Total Landscape Waste 2003 tons per y	19,000 e Received (tons): 2003, 2	0 2004 & 2005 2,731
Total Landscape Waste 2003 tons per y 2004 tons per y	19,000 Received (tons): 2003, 2 vear	0 2004 & 2005 2,731 1,993
Total Landscape Waste 2003 tons per y	19,000 Received (tons): 2003, 2 vear	0 2004 & 2005 2,731
Total Landscape Waste 2003 tons per y 2004 tons per y 2005 tons per y	19,000 Received (tons): 2003, 2 year year	0 2004 & 2005 2,731 1,993 3,800
Total Landscape Waste 2003 tons per y 2004 tons per y 2005 tons per y	19,000 Received (tons): 2003, 2 year year year ts Used/Sold (cubic yards	0 2004 & 2005 2,731 1,993 3,800
Total Landscape Waste 2003 tons per y 2004 tons per y 2005 tons per y	19,000 Received (tons): 2003, 2 year year	0 2004 & 2005 2,731 1,993 3,800
Total Landscape Waste 2003 tons per y 2004 tons per y 2005 tons per y	19,000 Received (tons): 2003, 2 year year year ts Used/Sold (cubic yards	0 2004 & 2005 2,731 1,993 3,800
Total Landscape Waste 2003 tons per y 2004 tons per y 2005 tons per y 2005 Amount Land Reclamation	Period 19,000 Period (tons): 2003, 2 Pear Pear Pear Pear Pear Pear Composted	0 2004 & 2005 2,731 1,993 3,800 Chipped/Shredded
Total Landscape Waste 2003 tons per y 2004 tons per y 2005 tons per y 2005 Amount Land Reclamation Daily Landfill Cover	19,000 Received (tons): 2003, 2 year year ts Used/Sold (cubic yards Composted 0 0	0 2004 & 2005 2,731 1,993 3,800 Chipped/Shredded 0 0
Total Landscape Waste 2003 tons per y 2004 tons per y 2005 tons per y 2005 Amount Land Reclamation Daily Landfill Cover Final Landfill Cover	Perceived (tons): 2003, 2 Pear Pear Pear Pear Pear Pear Pear Pear	0 2004 & 2005 2,731 1,993 3,800 Chipped/Shredded 0 0 0
Total Landscape Waste 2003 tons per y 2004 tons per y 2005 tons per y 2005 Amount Land Reclamation Daily Landfill Cover Final Landfill Cover Landscaping	ts Used/Sold (cubic yards Composted 0 0 5,764	0 2004 & 2005 2,731 1,993 3,800 Chipped/Shredded 0 0 0
Total Landscape Waste 2003 tons per y 2004 tons per y 2005 tons per y 2005 Amount Land Reclamation Daily Landfill Cover Final Landfill Cover Landscaping Land Application at Agronomic Rates	19,000 Received (tons): 2003, 2 year year ts Used/Sold (cubic yards) Composted 0 0 0 5,764 0	0 2004 & 2005 2,731 1,993 3,800 Chipped/Shredded 0 0 0 0 0
Total Landscape Waste 2003 tons per y 2004 tons per y 2005 tons per y 2005 Amount Land Reclamation Daily Landfill Cover Final Landfill Cover Landscaping	ts Used/Sold (cubic yards Composted 0 0 5,764	0 2004 & 2005 2,731 1,993 3,800 Chipped/Shredded 0 0 0
Total Landscape Waste 2003 tons per y 2004 tons per y 2005 tons per y 2005 Amount Land Reclamation Daily Landfill Cover Final Landfill Cover Landscaping Land Application at Agronomic Rates	19,000 Received (tons): 2003, 2 year year ts Used/Sold (cubic yards) Composted 0 0 0 5,764 0	0 2004 & 2005 2,731 1,993 3,800 Chipped/Shredded 0 0 0 0 0
Total Landscape Waste 2003 tons per y 2004 tons per y 2005 tons per y 2005 Amount Land Reclamation Daily Landfill Cover Final Landfill Cover Landscaping Land Application at Agronomic Rates Other	19,000 Received (tons): 2003, 2 year year year ts Used/Sold (cubic yards) Composted 0 0 0 5,764 0 0	0 2004 & 2005 2,731 1,993 3,800 Chipped/Shredded 0 0 0 0 0 0 0
Total Landscape Waste 2003 tons per y 2004 tons per y 2005 tons per y 2005 Amount Land Reclamation Daily Landfill Cover Final Landfill Cover Landscaping Land Application at Agronomic Rates Other	19,000 Received (tons): 2003, 2 year year ts Used/Sold (cubic yards) Composted 0 0 0 5,764 0 0 5,764	0 2004 & 2005 2,731 1,993 3,800 Chipped/Shredded 0 0 0 0 0 0 0
Total Landscape Waste 2003 tons per y 2004 tons per y 2005 tons per y 2005 Amount Land Reclamation Daily Landfill Cover Final Landfill Cover Landscaping Land Application at Agronomic Rates Other	19,000 Received (tons): 2003, 2 year year year ts Used/Sold (cubic yards) Composted 0 0 5,764 0 0 5,764 Contacts	0 2004 & 2005 2,731 1,993 3,800 Chipped/Shredded 0 0 0 0 0 0 0
Total Landscape Waste 2003 tons per y 2004 tons per y 2005 tons per y 2005 Amount Land Reclamation Daily Landfill Cover Final Landfill Cover Landscaping Land Application at Agronomic Rates Other TOTAL	19,000 Received (tons): 2003, 2 year year ts Used/Sold (cubic yards) Composted 0 0 0 5,764 0 0 5,764 Contacts Operator	0 2004 & 2005 2,731 1,993 3,800 Chipped/Shredded 0 0 0 0 0 0 0 0
Total Landscape Waste 2003 tons per y 2004 tons per y 2005 tons per y 2005 Amount Land Reclamation Daily Landfill Cover Final Landfill Cover Landscaping Land Application at Agronomic Rates Other TOTAL Owner City of Waukegan, Dept. of Public Works	19,000 Received (tons): 2003, 2 year year ts Used/Sold (cubic yards) Composted 0 0 0 5,764 0 0 5,764 Contacts Operator City of Waukegan, Depr	0 2004 & 2005 2,731 1,993 3,800 Chipped/Shredded 0 0 0 0 0 0 0 0
Total Landscape Waste 2003 tons per y 2004 tons per y 2005 tons per y 2005 Amount Land Reclamation Daily Landfill Cover Final Landfill Cover Landscaping Land Application at Agronomic Rates Other TOTAL Owner City of Waukegan, Dept. of Public Works William Johnston	19,000 Received (tons): 2003, 2 year year ts Used/Sold (cubic yards) Composted 0 0 0 5,764 0 0 5,764 Contacts Operator City of Waukegan, Deprivilliam Johnston	0 2004 & 2005 2,731 1,993 3,800 Chipped/Shredded 0 0 0 0 0 0 0 0
Total Landscape Waste 2003 tons per y 2004 tons per y 2005 tons per y 2005 Amount Land Reclamation Daily Landfill Cover Final Landfill Cover Landscaping Land Application at Agronomic Rates Other TOTAL Owner City of Waukegan, Dept. of Public Works	19,000 Received (tons): 2003, 2 year year ts Used/Sold (cubic yards) Composted 0 0 0 5,764 0 0 5,764 Contacts Operator City of Waukegan, Depr	0 2004 & 2005 2,731 1,993 3,800 Chipped/Shredded 0 0 0 0 0 0 0 0

Willow Ranch Composting Facility* (Active)

County	Will
Municipality	Romeoville
Location	1371 N. Joliet Road
Location 2	708-720-5100
Hours of operation	MonSat.: 5:30 a.m 5:30 p.m.
Waste Accepted	Grass, leaves, brush, tree limbs
Owner	LaSalle Bank National Association, Trust #2624-EG
Operator	Land and Lakes Yard Waste Reclamation Inc.**

^{*}Site footprint was re-configured on 1-4-06 under the permitting process, abandoning areas previously used for composting and adding new parts for composting.

Facility Facts		
Identification number	1970100001	
Date/Year Open - Date/Year Closed	7-28-89 -	
Permit Expires	11-1-07	
Facility Inspected By	Illinois EPA, Des Plaines Regional Office & Will County Land Use Department, Waste Services Division	

	Landscape Waste Received (cu. yds): 2003, 2004 & 2005			
	Grass cu. yds.	Leaves cu. yds.	Brush cu. yds.	
2003	0	0	0	
2004	0	0	0	
2005	0	0	0	
Landscape wast	te components not itemized.			

Total Landscape Waste Received (tons): 2003, 2004 & 2005		
2003 tons per year	6,600	
2004 tons per year	6,850	
2005 tons per year	9.953	

2005 Amounts Used/Sold (cubic yards)

	Composted	Chipped/Shredded
Land Reclamation	0	0
Daily Landfill Cover	0	0
Final Landfill Cover	2,829	0
Landscaping	0	0
Land Application at Agronomic Rates	0	0
Other	0	0
TOTAL	2,829	0

Contacts

Owner Operator

LaSalle Bank National Association, Trust #2624-EG Dorothy Denning 2355 S. Arlington Heights Road Arlington Heights, IL 60005

2 847-545-5480

**A subsidiary of Land and Lakes Company.

Land and Lakes Yard Waste Reclamation Inc.**
James J. Cowhey, Jr.

123 N. Northwest Highway, P.O. Box 778


Park Ridge, IL 60068-0778

2 847-825-5000

	ost Facility* (Ina	cuvej
Count		
Municipalit		
Locatio		
Location 1		
Hours of operatio		
Waste Accepte Owne		Public Works
Operato		
Inactive 4-1-01 to 2005. Maximum amount that may be a		
	ncility Facts	J
Identification numbe	v	
Date/Year Open - Date/Year Close		
Permit Expire		
Facility Inspected B		ines Regional Office
Permit renewed on 7-22-03	J	
Landscape Waste Recei	ved (cu. yds): 2003, 20	004 & 2005
Grass	Leaves	Brush
cu. yds.	cu. yds.	cu. yds.
2003 0	0	0
2004 0	0	0
005 0	0	0
2004 tons per yea 2005 tons per yea		0
2005 Amounts	Used/Sold (cubic yard	
2005 Amounts	Used/Sold (cubic yard Composted	
2005 Amounts Land Reclamation		
	Composted	Chipped/Shredded
Land Reclamation	Composted 0	Chipped/Shredded
Land Reclamation Daily Landfill Cover	Composted 0 0	Chipped/Shredded 0 0
Land Reclamation Daily Landfill Cover Final Landfill Cover	Composted 0 0 0	Chipped/Shredded 0 0 0
Land Reclamation Daily Landfill Cover Final Landfill Cover Landscaping Land Application at Agronomic Rates	0 0 0 0	Chipped/Shredded 0 0 0 0
Land Reclamation Daily Landfill Cover Final Landfill Cover Landscaping Land Application at Agronomic Rates Other	Composted 0 0 0 0 0 0 0 0 0	Chipped/Shredded 0 0 0 0 0 0
Land Reclamation Daily Landfill Cover Final Landfill Cover Landscaping Land Application at Agronomic Rates	0 0 0 0 0	Chipped/Shredded 0 0 0 0 0 0 0 0 0
Land Reclamation Daily Landfill Cover Final Landfill Cover Landscaping Land Application at Agronomic Rates Other TOTAL	Composted 0 0 0 0 0 0 0 0 0	Chipped/Shredded 0 0 0 0 0 0 0 0
Land Reclamation Daily Landfill Cover Final Landfill Cover Landscaping Land Application at Agronomic Rates Other TOTAL	Composted 0 0 0 0 0 0 0 0 0 0 0	Chipped/Shredded 0 0 0 0 0 0 0 0
Land Reclamation Daily Landfill Cover Final Landfill Cover Landscaping Land Application at Agronomic Rates Other TOTAL	Composted 0 0 0 0 0 0 0 0 0 Contacts Operator	Chipped/Shredded 0 0 0 0 0 0 0 0 0 0
Land Reclamation Daily Landfill Cover Final Landfill Cover Landscaping Land Application at Agronomic Rates Other TOTAL	Composted 0 0 0 0 0 0 0 0 0 Contacts	Chipped/Shredded 0 0 0 0 0 0 0 0 0 0
Land Reclamation Daily Landfill Cover Final Landfill Cover Landscaping Land Application at Agronomic Rates Other TOTAL Owner Village of Winnetka, Public Works Steven M. Saunders 510 Green Bay Road	Composted 0 0 0 0 0 0 0 0 0 Contacts Operator Village of Winnetka, P Steven M. Saunders 510 Green Bay Road	Chipped/Shredded 0 0 0 0 0 0 0 0 0 0
Land Reclamation Daily Landfill Cover Final Landfill Cover Landscaping Land Application at Agronomic Rates Other TOTAL Owner Village of Winnetka, Public Works	Composted 0 0 0 0 0 0 0 0 0 Contacts Operator Village of Winnetka, P Steven M. Saunders	Chipped/Shredded 0 0 0 0 0 0 0 0 0 0

Region Three: Peoria/Quad Cities

Landfills Transfer Stations Compost Facilities



"Pitch in. Put Waste in its Place: Are You as Smart as They Are?" by Emily Heinz, student, Hampshire Middle School, Hampshire (Kane County). Winner of Illinois EPA's School Poetry, Prose and Poster Contest for 5th and 6th graders.

ANDFILLS IN REGION THREE ACCOUNTED FOR 20.6 PERCENT OF the more than 980.4 million gate cubic yards of disposal capacity remaining statewide on Jan. 1, 2006, leading the State in capacity share.

The State's largest landfill, Spoon Ridge Landfill, Fairview, housed 64 percent of the capacity in the region, translating to 13.6 percent of the capacity in the State. It ranked last in terms of wastes received in 2005, yet first in the State in terms of remaining landfill capacity since Jan. 1, 1997.

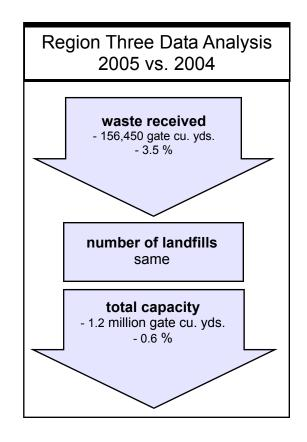
Total capacity in the region declined 1.2 percent from the previous year. The re-opening of Indian Creek Landfill No. 2 as well as horizontal and vertical expansions at Envirofil of Illinois in 2004 and several new areas or cells that were permitted to open at three landfills during 2005 helped buffer more extreme changes in capacity.

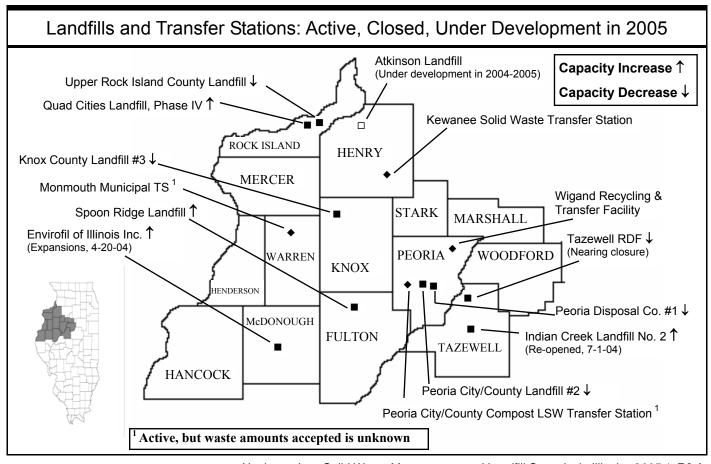
Waste disposal decreased 3.5 percent

The Region's landfills reported accepting more than 4.3 million gate cubic yards of waste for disposal during 2005.

In Region Three, the amount of waste received in 2005 by nine active landfills was down 1.2 million gate cubic yards from that received a year earlier, less than a one (0.6) percent decline.

No landfill in this region was in the top ten list in terms of large amounts of waste received in the State.





Region Three Solid Waste Statistics

Counties 14
Area (square miles) 8,170
Population (est.) 760,131

Landfill life expectancy
Years remaining 46 *

Landfills
Active in 2005 9
Re-opened in 2005 1
Under Development
in 2005 1

Transfer Stations
Active in 2005 4

Compost facilities
Active in 2005

*Total remaining capacity (from table below) divided by total waste accepted. Tells how long the region may be served by local landfills at current disposal rates, barring capacity adjustments, until capacity is depleted.

Indian Creek Landfill No. 2 re-opens, as Tazewell RDF nears closure

In Hopedale, Indian Creek Landfill No. 2 received a significant modification to its permit on Nov. 26, 2003 in order to develop Areas 2 and 3. An Illinois EPA permit to open was granted on June 30, 2004. This site had previously been inactive since the early 1990's.

All active landfills in the region expect to remain open into 2006. The operator for Tazewell Recycling and Disposal Facility, East Peoria, has proposed a closure date in 2006. A transfer station is expected to be built at the landfill site. The site was still open in June 2006.

Envirofil of Illinois Inc. and Atkinson Landfill expand

Illinois EPA approved two expansions at Envirofil of Illinois Inc. on Apr. 20, 2004. The site expanded horizontally by 57 acres and by 19 acres vertically, adding 9.25 million cubic yards airspace to its facility.

Atkinson Landfill, Atkinson, also received a significant modification permit on Jan. 16, 2004; including a new liner, waste excavation, a 45.7 acre vertical and a lateral expansion (78.2 ac.). The site is still under construction as of June 2006.

New cells opened in three other landfills in the region at Knox County Landfill #3, Oneida, Quad Cities Landfill, Phase IV, Milan, and Upper Rock Island County Landfill, East Moline, during 2004 and 2006.

Landfills: Waste Accepted 2005; Remaining Capacities Jan. 1, 2006

			Wast	<u>e</u>	Capa	city	Disp. Area	Close
	Municipality	County	Cu. Yds.	Rank ¹	Cu. Yds.	Rank ²	Acres	Year
UD Atkinson Landfill ³	Atkinson	Henry	0	N/A	0	N/A	204	2026
Envirofil of Illinois Inc. * 4	Macomb	McDonough	189,479	39	18,605,000	16	53.08	2104
Indian Creek Landfill No. 2 5	Hopedale	Tazewell	722,835	22	5,096,000	31	36.27	2013
Knox County Landfill #3 *	Oneida	Knox	446,197	25	4,806,000	32	42	2016
Peoria City/County Landfill #2	Brimfield	Peoria	394,805	26	9,531,000	22	60	2030
Peoria Disposal Co. Inc. *	Peoria	Peoria	153,788	40	400,000	45	74	2009
Quad Cities Landfill, Phase IV *	Milan	Rock Island	1,384,857	12	16,880,000	17	67.76	2017
Spoon Ridge Landfill	Fairview	Fulton	7	51	134,154,000	1	372	2051
Tazewell Recyc. and Disp. Facility	East Peoria	Tazewell	282,542	32	271,000	47	42	2006
Upper Rock Island County Landfill *	East Moline	Rock Island	790,325	18	12,323,000	20	107.56	2021
Total			4,364,835		202,066,000			

^{*} Five landfills accepted out-of-state waste during 2005 totaling 1,321,392 gate cubic yards, or 30.3% of the region's total, from nine other states.

¹ Standing among 51 landfills that accepted waste during 2005.

² Standing among 51 landfills that reported capacity as of Jan. 1, 2006.

³ UD = Under Development as of 1-16-04, a lateral expansion (78.2 ac.) and a vertical expansion (45.7 ac.) are under construction.

⁴ 57 ac. horizontal expansion & 19 ac. vertical expansion approved on 4-20-04, adding 9.25 million cu. yds. airspace.

⁵ Significant modification to permit approved 11-26-03, approved site opening on 6-30-04.

Spoon Ridge Landfill ranks first in capacity since 1997

The Agency granted Spoon Ridge Landfill, near Fairview, a permit in December, 1997, that allowed the facility's owner and operator to expand the disposal area from 80 to 372 acres. The total landfill area changed from 995 to 1,038 acres, and its peak elevation rose from 813.5 to 915 feet. With a design capacity of 84.6 million airspace cubic yards, the facility has been the state's largest landfill for the past eight years, but this year it is last in terms of waste received.

On June 30, 1998, the owners announced a change to temporarily close Spoon Ridge as part of a nationwide effort to cut costs. The landfill owners said, in published reports, they would use the time to continue developing transfer stations and securing waste contracts that will eventually allow waste from the greater Chicago area and southeastern Wisconsin to be transported to Spoon Ridge.

Delegated inspections performed in Tazewell County

The Illinois EPA has delegated inspection authority to Tazewell County Health Department for duties usually performed by the Agency's field office, such as investigating citizen complaints about open dumping and open burning, and for inspecting the county's two active landfills and one compost facility. Tazewell County's program was the first delegation partnership in the State, in place since 1987.

Transfer station operators report 43,180 tons handled

Wigand Recycling and Transfer Facility, Chillicothe, handled 35,083 gate tons of waste, 81 percent of the amount voluntarily reported for the region by two sites. Kewanee's municipally owned and operated transfer station handled more than 8,000 tons of municipal waste. However, two other transfer stations chose not to complete the Agency's voluntary survey.

Transfer Stations: Waste Handled 2005				
	Municipality	County	Tons	
Wigand Recycl. & Trans. Facility	Chillicothe	Peoria	35,083	
Kewanee Solid Waste Trans. Stn.	Kewanee	Henry	8,097	
Monmouth Municipal Trans. Stn. 1	Monmouth	Warren	0	
Peoria City/Co. Comp. LSW TS ¹	Brimfield	Peoria	0	
Total			43,180	
Active in 2005, but waste amounts accepted unknown				

Questions and Complaints

Illinois EPA Region Three personnel investigate reports of suspected illegal waste disposal, and inspect the Region's landfills, transfer stations and compost facilities, except in **Tazewell County**, where joint responsibility has been delegated to a local authority.

Questions or complaints concerning pollution control facilities, open dumping or other incidents should be directed to the office having jurisdiction over the site:

Illinois EPA, Bureau of Land 7620 N. University, Suite 201 Peoria, IL 61614

Phone: 309-693-5462 Fax: 309-693-5324

Tazewell County Health Department 21306 Illinois Route 9

Tremont, IL 61568-9252 Phone: 309-925-5511 Fax: 309-925-4381

Peoria/Quad Cities Area takes in waste from nine other states in 2005

State	Accepted By
Arkansas	PDC #1
Indiana	PDC #1
Iowa	Five landfills (Envirofil of Illinois Inc., Knox Co. LF #3, PDC #1, Quad Cities LF, Phase IV & Upper Rock Island Co. LF)
Kentucky	PDC #1
Minnesota	PDC #1
Missouri	PDC #1
Nebraska	PDC #1
Tennessee	PDC #1
Wisconsin	PDC #1 &
	Quad Cities LF, Phase IV

Municipal Waste Management Plans

The Solid Waste Planning and Recycling Act requires all Illinois counties and the city of Chicago to develop, adopt and implement 20-year municipal waste management plans.

Plans include programs and recommendations to achieve solid waste management goals, which typically include waste reduction, recycling, incineration and landfilling as program options.

The law requires each plan to include a program designed to recycle 15 percent of municipal waste by the end of the third year of the program and 25 percent of municipal waste by the end of the fifth year, depending upon the availability of markets.

Every five years, each plan must identify changes in planning areas, evaluate progress in plan implementation and, if necessary, revise plan recommendations and goals. The county also has the option of updating its solid waste generation rate. The plan is then submitted to the Illinois EPA for review and comment.

Five year plan updates have been adopted by all counties except for Hancock County.

Ten year plan updates have been adopted by Henderson, Henry, Knox, Marshall, Peoria, Rock Island, Stark, Tazewell and Woodford counties.

Hancock, Rock Island and Tazewell counties have completed their 15-year plan updates.

Questions concerning these plans and their availability should be directed to the appropriate local administrators listed in Appendix K of this report.

Details concerning Region Three landfills, transfer stations, and compost facilities follow on pages R3.5 through R3.23.

Almost forty percent of landscape waste receipts handled at Peoria City/County Landfill #1

The Peoria/Quad Cities region's compost facilities processed 21,203 gate tons of landscape wastes during 2005, 17 percent less than in the previous year. About 40 percent of the landscape waste in the region handled in 2005 was managed at the compost facility located at Peoria City/County Landfill #1, ranked fifteenth in the State.

Compost Facilities: Waste Accepted 2005			
	Municipality	County	Tons
Peoria City/Co. LF #1 1	Brimfield	Peoria	8,351
Pekin Composting Facility ¹	Pekin	Tazewell	3,949
Monmouth Municipal ¹	Monmouth	Warren	3,365
Knox County Landfill ¹	Oneida	Knox	2,794
Upper Rock Island County	East Moline	Rock Island	2,744
Total			21,203

County recycling rates average 28.8 percent

The Agency surveys recycling coordinators statewide each year. Four counties did not voluntarily report new data. Recycling rates ranging from 1.9 to 70.2 percent were reported. The regional recycling rate of 28.8 percent is considered to be the average rate for 2005. ◆

Manataha at Masata Dasaratad

Municipal Waste Recycled					
County	Estimated Population	Waste Ge Tons	nerated PCD	Waste I	Recycled Percent
Fulton	38,250	29,537	4.2	4,116	13.9
Hancock	20,112	14,682	4.0	280	1.9
Henderson 1 & 2	8,213	7,494	5.0	2,101	28.0
Henry ^{1 & 2}	51,020	32,589	3.5	4,876	15.0
Knox ^{1 & 2}	56,100	47,100	4.6	13,990	29.7
Marshall ¹	13,180	10,102	4.2	2,252	22.3
McDonough 1	32,913	18,019	3.0	2,012	11.2
Mercer 1	16,957	5,310	1.7	532	10.0
Peoria ²	183,443	371,218	11.1	138,566	37.3
Rock Island	149,388	237,169	8.7	62,735	26.5
Stark ¹	6,332	3,467	3.0	347	10.0
Tazewell	128,521	148,936	6.3	41,653	28.0
Warren ¹	18,735	10,257	3.0	7,196	70.2
Woodford	36,967	41,153	6.1	771	1.9

977,033

7.0

281,427

28.8%³

Totals

760,131

¹ Has residential recycling ordinance.

² Has commercial recycling ordinance.

³ Regional average.

Atkinson Landfill (Under Development)

County	Henry
Municipality	Atkinson
Location	137 Commercial Dr.
Location 2	309-936-7468
Hours of operation	N/A
Waste accepted	Municipal and nonhazardous special
Tipping fee	N/A
Owner	Atkinson Landfill Co.
Operator	Atkinson Landfill Co.

*Formerly named Henry County Landfill #2.

Facility Facts

	19 11 11
Identification number	0730200003
Design capacity, cu.yds.	14,100,000
Total permitted landfill area, acres	249.8
Permitted disposal area, acres	204
Highest permitted elevation, feet (msl)	790
Leachate monitoring stations	Unknown
Groundwater monitoring wells	7
Methane collection system	None
Years remaining, estimated by landfill	20
Date/year to open Date/year to close	1980 - 2026
*O 1 1 C 0 4	1: 1 : 570.2

^{*}On 1-16-04, a significant modification of the permit approved a new liner and waste excavation. A lateral expansion of 78.2 ac. for a total of 204 ac. waste footprint and a vertical expansion to be placed over 45.7 ac. of the presently permitted landfill were approved for construction on 1-16-04. Landfills under development report design capacity, rather than remaining capacity. As of June 2006, the landfill expansions are still under construction.

Waste Received: 2003, 2004, 2005

	TOTAL WASTE ACCEPTED		OUT-OF-ST	ATE WASTE AC	CCEPTED	
	gate cu. yds	tons	tons/day	gate cu/yds.	tons	% of total
2003	0	0	0	0	0	0
2004	0	0	0	0	0	0
2005	0	0	0	0	0	0
2003 State	of Origin: N/A	2004 State of Origin:	N/A 2005 Sta	te of Origin: N/A		

Remaining Capacities: Jan. 1, 2005 and Jan. 1, 2006

2005 certified gate cu. yds. (tons)	0	(0)
2006 certified gate cu. yds. (tons)	0	(0)

Audits and Inspections

Solid Waste Mgt. Fees paid in 2005	N/A
Facility inspected by	Illinois EPA, Peoria Regional Office

Contacts

Owner

Atkinson Landfill Co. 221 N. Washtenaw Ave. Chicago, IL 60612 Contact: Branko Vardijan

2 773-761-7706

Operator

Atkinson Landfill Co. 221 N. Washtenaw Ave. Chicago, IL 60612 Contact: Branko Vardijan

2 773-761-7706

Envirofil of Illinois Inc.

County	McDonough
Municipality	Macomb
Location	13998 E. 1400th St.
Location 2	309-836-2728
Hours of operation	MonSun.: 6 a.m 6 p.m.
Waste accepted	Municipal, nonhazardous special, liquids
Tipping fee	\$32.25 per ton
Owner	Waste Management of Illinois Inc.**
Operator	Waste Management of Illinois Inc.**

Facility Facts

raci	nty Facts
Identification number	1098100003
Design capacity, cu.yds.	1,751,040
Total permitted landfill area, acres	156.1*
Permitted disposal area, acres	53.08
Highest permitted elevation, feet (msl)	744
Leachate monitoring stations	10
Groundwater monitoring wells	24
Methane collection system	Utility landfill gas flare
Years remaining, estimated by landfill	98***
Date/year to open Date/year to close	1974 - 2104***
#D : 1 400 04 57 1 : 11	1 10 1 11: 0.25 1

^{*}Permit approved on 4-20-04, a 57 ac. horizontal expansion and a 19 ac. vertical expansion, adding 9.25 million cu. yds. airspace. Mod. #41 on 5-17-05 approved the proposal to solidify liquid waste. Mod. #46 on 5-11-06 approved operation of cell Phase 1A. ***Years remaining and year to close are based upon waste acceptance rates.

Waste Received: 2003, 2004, 2005

		,				
	TOTAL WASTE ACCEPTED		TED	OUT-OF-STATE WASTE ACCEPTED		EPTED
	gate cu. yds	tons	tons/day	gate cu/yds.	tons	% of total
2003	291,823	88,431	340	6	2	< 1
2004	200,492	60,755	234	126	38	< 1
2005	189,479	57,418	221	144	44	< 1
2003 State	e of Origin: Illinois, Iowa	2004 State	of Origin: Illinois, Iowa	2005 State of	f Origin: Illinois, Iov	va

Remaining Capacities: Jan. 1, 2005 and Jan. 1, 2006 2005 certified gate cu. yds. (tons) 17,256,000 (5,229,000) 2006 certified gate cu. yds. (tons) 18,605,000 (5,638,000)

Audits and Inspections		
Solid Waste Mgt. Fees paid in 2005	\$120,656	
Facility inspected by	Illinois EPA, Peoria Regional Office	

Contacts

Owner Opera

Waste Management of Illinois Inc.** 13998 E. 1400th St., P.O. Box 375

Macomb, IL 61455

Contact: Steven R. Harenberg

2 309-694-0295

Operator

Waste Management of Illinois Inc.** 13998 E. 1400th St., P.O. Box 375

Macomb, IL 61455

Contact: Steven R. Harenberg

2 309-694-0295

^{**}A subsidiary of Waste Management of IL & Waste Management Inc. Midwest, 1001 Fannin, Suite 4000, Houston, TX 77002, 713-512-6200. Regional Office: Waste Management of Illinois Inc., 1411 Opus Place, Suite 400, Downers Grove, IL 60515, 630-724-8400.

Indian Creek Landfill No. 2

County	Tazewell
Municipality	Hopedale
Location	24501 McMullen Rd.
Location 2	309-449-6864
Hours of operation	MonSat.: 6 a.m 6 p.m.
Waste accepted	Municipal and nonhazardous special waste
Tipping fee	\$35 per ton
Owner	Tazewell County Landfill Inc.**
Operator	Tazewell County Landfill Inc.**

Facility Facts		
Identification number	1790305011	
Design capacity, cu.yds.	2,395,022	
Total permitted landfill area, acres	216	
Permitted disposal area, acres	36.27*	
Highest permitted elevation, feet (msl)	645	
Leachate monitoring stations	3	
Groundwater monitoring wells	13	
Methane collection system	None	

Years remaining, estimated by landfill 7.0

Date/year to open -- Date/year to close 7-1-04 - 2013

*Permit was significantly modified on 11-26-03 to develop Area 2 and 3. Permit to operate Phase A1 issued 6-30-04, and a site

that had been closed since the 1990's re-opened. Area 2, Phase B (3.82 acres) opened on 3-15-05. Mod. #5 approved on 1-12-06 the opening of Area 2, Phase C (4.36 acres). Operating authorization was granted for a leachate re-circulation system on 3-10-

06.

Waste Received: 2003, 2004, 2005

	TOTAL WASTE ACCEPTED			OUT-OF-ST	OUT-OF-STATE WASTE ACCEPTED		
	gate cu. yds	tons	tons/day	gate cu/yds.	tons	% of total	
2003	0	0	0	0	0	0	
2004	356,162	107,928	415	0	0	0	
2005	722,835	219,041	842	0	0	0	
2003 State	of Origin: N/A	2004 State of Origin:	Illinois only	2005 State of Origin: I	llinois only		

Remaining Capacities: Jan. 1, 2005 and Jan. 1, 2006

2005 certified gate cu. yds. (tons)	4,721,000	(1,431,000)
2006 certified gate cu. yds. (tons)	5,096,000	(1,544,000)

Audits and Inspections

Solid Waste Mgt. Fees paid in 2005 \$332,971

Facility inspected by Illinois EPA, Peoria Regional Office & Tazewell County

Health Department

Contacts

Owner

Tazewell County Landfill Inc.**
4700 W. Sterling Ave., P.O. Box 9071
Peoria, IL 61612-9071

Contact: Ronald L. Edwards 309-676-4893 Ext. 204

Operator

Tazewell County Landfill Inc.**
4700 W. Sterling Ave., P.O. Box 9071

Peoria, IL 61612-9071 Contact: Ronald L. Edwards **3** 309-676-4893 Ext. 204

^{**}A separately incorporated affiliate of Peoria Disposal Company, 4700 N. Sterling Ave., P.O. Box 9071, Peoria, IL 61614, 309-676-4893.

Knox County Landfill #3 County Knox Municipality Oneida 996 Knox Road 2150 North Location 309-375-6795 **Location** Hours of operation Mon.-Sat.: 5 a.m. - 6 p.m. Waste accepted Municipal, nonhazardous special, C & D debris \$22.50 per ton Tipping fee Knox County Landfill Committee Knox County Landfill #3 Owner Operator

Facility Facts		
Identification number	0958160003	
Design capacity, cu.yds.	1,800,000	
Total permitted landfill area, acres	139.7	
Permitted disposal area, acres	42*	
Highest permitted elevation, feet (msl)	845	
Leachate monitoring stations	1	
Groundwater monitoring wells	8	
Methane collection system	Under development	
Years remaining, estimated by landfill	11	
Date/year to open Date/year to close	1982 - 2016	
*Cell 9 (5.9 acres) permitted to operate on 7-2-04. Mod. #2 Ce	ll 10 opened 2-14-06.	

Waste Received: 2003, 2004, 2005

	TOTAL WASTE ACCEPTED		OUT-OF-STATE WASTE ACCEPT		PTED	
	gate cu. yds	tons	tons/day	gate cu/yds.	tons	% of total
2003	518,000	156,970	604	0	0	0
2004	460,366	139,505	537	11	3	< 1
2005	446,197	135,211	520	1,640	497	< 1
2003 State	e of Origin: Illinois only	2004 State of	f Origin: Illinois, Iowa	2005 State of	Origin: Illinois, Iowa	

Remaining Capacities: Jan. 1, 2005 and Jan. 1, 2006			
2005 certified gate cu. yds. (tons)	5,249,000	(1,591,000)	
2006 certified gate cu. yds. (tons)	4,806,000	(1,456,000)	

Audits and Inspections		
Solid Waste Mgt. Fees paid in 2005	\$258,037	
Facility inspected by	Illinois EPA, Peoria Regional Office	

Contacts

Owner	Operator
Knox County Landfill Committee	Knox County Landfill #3
Knox County Courthouse	P.O. Box 407
Galesburg, IL 61401	Wataga, IL 61448
Contact: Larry Larson	Contact: Greg Ingle
3 309-341-0901	3 309-375-6795

Peoria City/County Landfill #2 County Peoria Municipality Brimfield 11501 W. Cottonwood Road Location Location 2 309-565-4281 Hours of operation Mon.-Sat.: 5 a.m. - 6 p.m.; Mon.-Sat. holidays: 5 a.m. - 4 p.m. Waste accepted Municipal, nonhazardous special, liquids* Tipping fee \$35 per ton Joint City and County of Peoria, Solid Waste Disposal Board Owner Operator Waste Management of Illinois Inc.** *Mod. #48 on 5-18-05 approved a liquid waste solification unit. **Facility Facts** 1438165003 **Identification number** Design capacity, cu.yds. 7,477,800 Total permitted landfill area, acres 99.6 Permitted disposal area, acres 60 Highest permitted elevation, feet (msl) 782 Leachate monitoring stations 2 9 Groundwater monitoring wells Under construction Methane collection system 24 Years remaining, estimated by landfill 3-9-98 - 2030 Date/year to open -- Date/year to close Waste Received: 2003, 2004, 2005 TOTAL WASTE ACCEPTED OUT-OF-STATE WASTE ACCEPTED % of total gate cu. yds tons tons/day gate cu/yds. tons 2003 624,804 189,335 728 0 2004 513,433 155,586 598 0 0 0 2005 394,805 119,638 460 0 0 0 2003 State of Origin: Illinois only 2004 State of Origin: Illinois only 2005 State of Origin: Illinois only Remaining Capacities: Jan. 1, 2005 and Jan. 1, 2006 2005 certified gate cu. yds. (tons) 9,805,000 (2,971,000)2006 certified gate cu. yds. (tons) 9,531,000 (2,888,000)**Audits and Inspections** Solid Waste Mgt. Fees paid in 2005 \$287,639

Contacts
Contacts

Facility inspected by

Owner

Operator

Joint City and County of Peoria, Solid Waste Disposal Board 419 Fulton St., Room 307

419 Fulton St., Room 307 Peoria, IL 61602

Contact: Stephen Van Winkle

309-494-8801

Waste Management of Illinois Inc.**
11501 W. Cottonwood Road
Brimfield, IL 61517
Contact: Steven R. Harenberg

Illinois EPA, Peoria Regional Office

2 309-565-4281

^{**}A subsidiary of Waste Management Inc. Midwest, 1001 Fannin, Suite 4000, Houston, TX 77002, 713-512-6200. Regional Office: Waste Management of Illinois Inc., 1411 Opus Place, Suite 400, Downers Grove, IL 60515, 630-724-8400.

Peoria Disposal Co. Inc.

County	Peoria
Municipality	Peoria
Location	4349 W. Southport Road
Location 2	309-676-4893 Ext. 204
Hours of operation	MonFri.: 7 a.m 3:30 p.m.
Waste accepted	Certified non-special process and remediation waste, special,
waste accepted	hazardous*
Tipping fee	\$100 per ton
Owner	Peoria Disposal Co.
Operator	Peoria Disposal Co.
*** ** 1 1011 : 111:	1

*One of two landfills in Illinois to hold a permit to accept hazardous waste.

Facility Facts

Identification number	1438120003
Design capacity, cu.yds.	1,847,000
Total permitted landfill area, acres	90
Permitted disposal area, acres	74
Highest permitted elevation, feet (msl)	670
Leachate monitoring stations	9
Groundwater monitoring wells	26
Methane collection system	None
Years remaining, estimated by landfill	3
Date/year to open Date/year to close	1979 - 2009

Waste Received: 2003, 2004, 2005

	TOTAL	WASTE ACCEP	TED	OUT-OF-ST	ATE WASTE A	CCEPTED
	gate cu. yds	tons	tons/day	gate cu/yds.	tons	% of total
2003	141,584	42,904	165	67,199	20,363	47
2004	175,952	53,319	205	96,317	29,187	55
2005	153,788	46,602	179	70,895	21,483	46

2003 State of Origin: Arkansas, Illinois, Indiana, Iowa, Kentucky, Minnesota, Missouri, Nebraska, Tennessee, Wisconsin 2004 State of Origin: Arkansas, Illinois, Indiana, Iowa, Kentucky, Minnesota, Missouri, Nebraska, Tennessee, Wisconsin 2005 State of Origin: Arkansas, Illinois, Indiana, Iowa, Kentucky, Minnesota, Missouri, Nebraska, Tennessee, Wisconsin

Remaining Capacities: Jan. 1, 2005 and Jan. 1, 2006

2005 certified gate cu. yds. (tons)	424,000	(128,000)
2006 certified gate cu. yds. (tons)	400,000	(121,000)

Audits and Inspections

Solid Waste Mgt. Fees paid in 2005	\$3,630
Facility inspected by	Illinois EPA, Peoria Regional Office

Contacts

Owner

Peoria Disposal Co. Inc. 4700 N. Sterling Ave., P.O. Box 9071 Peoria, IL 61612-9071 Contact: Ronald L. Edwards 309-676-4893 Ext. 204

Operator

Peoria Disposal Co. Inc. 4700 W. Sterling Ave., P.O. Box 9071 Peoria, IL 61612-9071 Contact: Ronald L. Edwards ☎ 309-676-4893 Ext. 204

Quad Cities Landfill, Phase IV

County	Rock Island
Municipality	Milan
Location	13606 Knoxville Road
Location 2	309-787-2303
Hours of operation	MonSat.: 5 a.m 6 p.m.
Waste accepted	Municipal, nonhazardous special, asbestos
Tipping fee	\$11 per cubic yard
Owner	Millennium Waste Inc.
Operator	Millennium Waste Inc.

Facility Facts

	racinty racts		
	Identification number	1610400018	
	Design capacity, cu.yds.	7,852,200	
	Total permitted landfill area, acres	142.21	
	Permitted disposal area, acres	67.76*	
	Highest permitted elevation, feet (msl)	825	
	Leachate monitoring stations	3	
	Groundwater monitoring wells	20	
	Methane collection system	Gas-to-Energy (approved)	
	Years remaining, estimated by landfill	12	
	Date/year to open Date/year to close	1983 - 2017	
*D '	1 (24.04.35.11.6	(1.5.) 1 0004 35 11 6 4 4 6	

^{*}Permit was renewed on 6-24-04. Module 6 west south portion (1.5 acres) approved on 8-9-04. Module 6 west north portion (1.75 acres) approved 9-28-04. Mod. #26 approved on 2-14-06 the operation of Phase IV Module 4/5 (6.9 acres).

Waste Received: 2003, 2004, 2005

TOTAL WASTE ACCEPTED		OUT-OF-ST	TATE WASTE AC	CCEPTED		
	gate cu. yds	tons	tons/day	gate cu/yds.	tons	% of total
2003	917,857	278,138	1,070	515,723	156,280	56
2004	1,254,030	380,009	1,462	826,858	250,563	66
2005	1,384,857	419,654	1,614	898,320	272,218	65
2003 State	e of Origin: Illinois, Io	wa. Wisconsin	2004 State of Orig	in: Illinois, Iowa, W	isconsin 2005 S	State of Origin:

2003 State of Origin: Illinois, Iowa, Wisconsin 2004 State of Origin: Illinois, Iowa, Wisconsin 2005 State of Origin: Illinois, Iowa, Wisconsin

Remaining Capacities: Jan. 1, 2005 and Jan. 1, 2006

2005 certified gate cu. yds. (tons)	15,725,000	(4,765,000)
2006 certified gate cu. yds. (tons)	16,880,000	(5,115,000)

Audits and Inspections

Solid	Waste Mgt. I	ees paid in 2005	\$382,164

Facility inspected by Illinois EPA, Peoria Regional Office

Contacts

Owner Operator

Millennium Waste Inc.Millennium Waste Inc.13606 Knoxville Road13606 Knoxville RoadMilan, IL 61264Milan, IL 61264

Contact: Dominic J. Remmes

Contact: Dominic J. Remmes

☎ 309-787-2303 **☎** 309-787-2303

Spoon Ridge Landfill*

County	Fulton
Municipality	Fairview
Location	Route 1, Highway 97 North
Location 2	309-778-2787
Hours of operation	MonSun.: 24 hours a day
Waste accepted	Municipal, nonhazardous special
Tipping fee	Unknown
Owner	BFI Waste Systems of North America Inc.**
Operator	BFI Waste Systems of North America Inc.**

^{*}The site is operating in a diminished capacity, in response to unfavorable market conditions. Under fully operating conditions, the waste volume could be three million cu. yds. per year. During calendar year 2005, waste was accepted only on 6-10-05. All other days during calendar year 2005 and onward through March 2006, this landfill did not accept any waste. In April - June 2006, waste was again accepted at the landfill, but it was exempt from state solid waste management fees. However, the site did become more active in calendar year 2006.

Facility Facts				
Identification number	0578080002			
Design capacity, cu.yds.	84,620,000			
Total permitted landfill area, acres	1,038			
Permitted disposal area, acres	372			
Highest permitted elevation, feet (msl)	915			
Leachate monitoring stations	19			
Groundwater monitoring wells	32			
Methane collection system	None			
Years remaining, estimated by landfill	45			
Date/year to open Date/year to close	5-31-93 - 2051			

Waste Received: 2003, 2004, 2005

	TOTAL WASTE ACCEPTED		OUT-OF-STATE WASTE ACCEPTED			
	gate cu. yds	tons	tons/day	gate cu/yds.	tons	% of total
2003	10	3	0	0	0	0
2004	8,359	2,533	10	0	0	0
2005	7	2	0	0	0	0
2003 State	of Origin: Illinois only	2004 State of	f Origin: Illinois only	2005 State of C	Origin: Illinois only	

Remaining Capacities:	Jan. 1, 2005 and Jan. 1, 2006		
2005 certified gate cu. yds. (tons)	130,458,000	(39,533,000)	
2006 certified gate cu. yds. (tons)	134,154,000	(40,653,000)	

Audits and Inspections				
Solid Waste Mgt. Fees paid in 2005 \$0				
Facility inspected by Illinois EPA, Peoria Regional Office				

Contacts

Owner

BFI Waste Systems of North America Inc.**

Route 1, Highway 97 North Fairview, IL 61432 Contact: Brian Holcomb

☎ 708-824-3060

Operator

BFI Waste Systems of North America Inc.**

Route 1, Highway 97 North Fairview, IL 61432 Contact: Brian Holcomb

2 708-824-3060

^{**}A subsidiary of Allied Waste Industries Inc., 6969 E. Mayo Boulevard, Scottsdale, AZ 85260, 480-627-2700. Regional Office: 13832 S. Kostner, Crestwood, IL 60445, 708-824-3060.

Tazewell Recycling and Disposal Facil	ity
County	Tazewell
Municipality	East Peoria
Location	3550 E. Washington St.
Location 2	309-694-0295
Hours of operation	MonSat.: 5 a.m 6 p.m.; MonSat. holidays: 5 a.m 9 a.m.
Waste accepted	Municipal, nonhazardous special, liquids for solidification
Tipping fee	\$35 per ton
Owner	Waste Management of Illinois Inc.**
Operator	Waste Management of Illinois Inc.**
Facil	ity Facts
Identification number	1798060004
Design capacity, cu.yds.	4,806,709
Total permitted landfill area, acres	154
Permitted disposal area, acres	42

Facility Facts				
Identification number	1798060004			
Design capacity, cu.yds.	4,806,709			
Total permitted landfill area, acres	154			
Permitted disposal area, acres	42			
Highest permitted elevation, feet (msl)	764.8			
Leachate monitoring stations	2			
Groundwater monitoring wells	20			
Methane collection system	Gas-to-Energy, flares			
Years remaining, estimated by landfill	<1			
Date/year to open Date/year to close	1975 - 2006*			
*Namina alamana hat associate and thereal Lane 2006				

^{*}Nearing closure, but remains open through June 2006

Waste Received: 2003, 2004, 2005

	TOTAL WASTE ACCEPTED		OUT-OF-STATE WASTE ACCEPTED			
	gate cu. yds	tons	tons/day	gate cu/yds.	tons	% of total
2003	921,317	279,187	1,074	0	0	0
2004	471,923	143,007	550	0	0	0
2005	282,542	85,619	329	0	0	0
2003 State	e of Origin: Illinois only	2004 State o	f Origin: Illinois only	2005 State of C	Origin: Illinois only	

Remaining Capacities: Ja	n. 1, 2005 and Jan. 1, 200	06
2005 certified gate cu. yds. (tons)	442,000	(134,000)
2006 certified gate cu. yds. (tons)	271,000	(82,000)

Audits and Inspections				
Solid Waste Mgt. Fees paid in 2005 \$259,940				
Facility inspected by	Illinois EPA, Peoria Regional Office & Tazewell County Health Department			

Contacts

OwnerOperatorWaste Management of Illinois Inc.**Waste Management of Illinois Inc.**

3550 E. Washington St. East Peoria, IL 61611 Contact: Daniel C. Erni ☎ 309-208-0632 Waste Management of Illinois Inc.** 3550 E. Washington St. East Peoria, IL 61611

Contact: Daniel C. Erni 309-208-0632

^{**}A subsidiary of Waste Management of IL & Waste Management Inc. Midwest, 1001 Fannin, Suite 4000, Houston, TX 77002, 713-512-6200. Regional Office: Waste Management of Illinois Inc., 1411 Opus Place, Suite 400, Downers Grove, IL 60515, 630-724-8400.

Upper Rock Island County Landfill

County	Rock Island
Municipality	East Moline
Location	17201 20th Ave. North
Location 2	309-496-2396
Hours of operation	MonSat.: 6 a.m 6 p.m.
Waste accepted	Municipal, nonhazardous special
Tipping fee	\$34 per ton
Owner	Upper Rock Island County Landfill Inc.**
Operator	Upper Rock Island County Landfill Inc.**

Facility Facts

1 memory 1 meto			
Identification number	1618100014		
Design capacity, cu.yds.	11,079,400		
Total permitted landfill area, acres	195*		
Permitted disposal area, acres	107.56		
Highest permitted elevation, feet (msl)	742		
Leachate monitoring stations	10		
Groundwater monitoring wells	15		
Methane collection system	Gas-to-Energy		
Years remaining, estimated by landfill	16		
Date/year to open Date/year to close	12-31-81 - 2021		
*Dormit Mod #24 approved approximate of fill area for a 5.97 as	call on 2.0.04. Phase 2 of the leachest recycling gustom was		

^{*}Permit Mod. #34 approved operation of fill area for a 5.87 ac. cell on 2-9-04. Phase 2 of the leachate recycling system was installed on 8-26-04 and is operating as of 2-7-06. Mod. #45 Cell 4C and B (4.82 acres) is operating as of 2-23-06.

Waste Received: 2003, 2004, 2005

	TOTAL WASTE ACCEPTED		OUT-OF-ST	OUT-OF-STATE WASTE ACCEPTED		
	gate cu. yds	tons	tons/day	gate cu/yds.	tons	% of total
2003	942,310	285,548	1,098	275,804	83,577	29
2004	1,080,568	327,445	1,259	359,769	109,021	33
2005	790,325	239,492	921	350,383	106,177	44
2003 State	e of Origin: Illinois, Iov	wa 2004 State of	of Origin: Illinois,	Iowa 2005 State of	of Origin: Illinois,	Iowa

Remaining Capacities: Jan. 1, 2005 and Jan. 1, 2006

2005 certified gate cu. yds. (tons)	19,224,000	(5,825,000)	
2006 certified gate cu. yds. (tons)	12,323,000	(3,734,000)	

Audits and Inspections

Solid Waste Mgt. Fees paid in 2005	\$532,180
Facility inspected by	Illinois EPA Peoria Regional Office

Contacts

Owner

Upper Rock Island County Landfill Inc.**
17201 20th Avenue North, P.O. Box 159
East Moline, IL 61244
Contact: David Geier

2 309-496-2396

Operator

Upper Rock Island County Landfill Inc.**
17201 20th Ave. North, P.O. Box 159
East Moline, IL 61244
Contact: David Geier

2 309-496-2396

^{**}A subsidiary of Allied Waste Industries Inc., 6969 E. Mayo Boulevard, Scottsdale, AZ 85260, 480-627-2700. Regional Office: 13832 S. Kostner, Crestwood, IL 60445, 708-824-3060.

Kewanee Solid Wast	e Transfer Station	(Active)
--------------------	--------------------	----------

County	Henry
Municipality	Kewanee
Location	Fisher Avenue
Location 2	309-852-5286
Hours of operation	MonFri.: 7 a.m 3 p.m.
Waste accepted	Municipal, C & D debris
Tipping fee	\$36.97/ton
Owner	City of Kewanee
Operator	City of Kewanee

Facility Facts

Identification number	0730650023
Opened, year	1993
Facility acreage	2.1

Waste Received: 2003, 2004, 2005

	Tons per year	Tons per day (average)
2003	10,050	41
2004	8,930	36
2005	8,097	33

Inspections

Facility inspected by Illinois EPA, Peoria Regional Office

Contacts

Owner	Operator	
City of Kewanee	City of Kewanee	
Kip Spear	Kip Spear	
401 E. Third St.	401 E. Third St.	
Kewanee, IL 61443	Kewanee, IL 61443	
2 309-852-2611	3 309-852-2611	

Monmouth Municipal Transfer Station (Active)	Monmouth	Municipal	Transfer	Station	(Active)
---	----------	-----------	----------	----------------	----------

County	Warren
Municipality	Monmouth
Location	836 186th Ave.
Location 2	309-734-2515
Hours of operation	MonFri.: 8 a.m 4 p.m.; Sat.: 8 a.m noon
Waste accepted	Municipal
Tipping fee	N/A
Owner	City of Monmouth, Public Works
Operator	City of Monmouth, Public Works

Facility Facts

Identification number	1878080001
Opened, year	1983
Facility acreage	3.5

Waste Received: 2003, 2004, 2005

	Tons per year	Tons per day (average)
2003	2,175	9
2004	1,796	6
2005	0	0

Tons per year and average tons per day are unknown.

Inspections

Facility inspected by Illinois EPA, Peoria Regional Office

Contacts

Owner Operator

City of Monmouth, Public Works Andrew Jackson 100 E. Broadway Monmouth, IL 61462

2 309-734-2141

City of Monmouth, Public Works

Andrew Jackson 100 E. Broadway Monmouth, IL 61462 309-734-2141

Peoria City/County Compost LSW Transfer Station (Active)

County	Peoria
Municipality	Brimfield
Location	11501 W. Cottonwood Road
Location 2	309-565-4281
Hours of operation	MonSat.: 6 a.m 7 p.m. (March - December)
Waste accepted	Landscape waste only
Tipping fee	N/A
Owner	Joint City and County of Peoria Solid Waste Disposal Board
Operator	Waste Management of Illinois Inc.**

Facility Facts

Identification number	1438165005
Opened, year	2002
Facility acreage	1.4

Waste Received: 2003, 2004, 2005

	Tons per year	Tons per day (average)
2003	3,400	12
2004	3,641	13
2005	0	0

Inspections

Facility inspected by Illinois EPA, Peoria Regional Office

Contacts

Owner Operator

Joint City and County of Peoria Solid Waste Disposal Board Stephen Van Winkle 419 Fulton St., Room 307

Peoria, IL 61602 **2** 309-494-8800

Waste Management of Illinois Inc.**

Steven R. Harenberg 11501 W. Cottonwood Road Brimfield, IL 61517 **2** 309-565-4281

^{**}A subsidiary of Waste Management of IL & Waste Management Inc. Midwest, 1001 Fannin, Suite 4000, Houston, TX 77002, 713-512-6200. Regional Office: Waste Management of Illinois Inc., 1411 Opus Place, Suite 400, Downers Grove, IL 60515, 630-724-8400.

Wigand Recycling & Transfer Facility (Active)

County	Peoria
Municipality	Chillicothe
Location	19908 N. Route 29
Location T	309-274-4589
Hours of operation	MonFri.: 7 a.m 6 p.m.; Sat. 7a.m 2p.m.
Waste accepted	Municipal, recyclables, landscape waste
Tipping fee	\$8.50/cu. yd. (loose); \$18.75/cu. yd. (compacted)
Owner	Wigand Disposal Co.**
Operator	Wigand Disposal Co.

Facility Facts

Identification number	1430205031
Opened, year	1998
Facility acreage	2.1

Waste Received: 2003, 2004, 2005

	Tons per year	Tons per day (average)
2003	0	0
2004	0	0
2005	35,083	130

Inspections

Facility inspected by Illinois EPA, Peoria Regional Office

Contacts

Owner	Operator

Wigand Disposal Co. **

Ronald L. Edwards

4700 N. Starling Ave. P.O. Box 9071

4700 N. Sterling Ave., P.O. Box 9071
Peoria, IL 61612-9071
Peoria, IL 61612-9071
Peoria, IL 61612-9071

Peoria, IL 61612-9071 Peoria, IL 61612-**☎** 309-676-4893 **☎** 309-676-4893

^{**}A subsidiary of Coulter Companies, P.O. Box 9071, Peoria, IL 61612-9071, 309-676-4893.

County	Knox	
Municipality	Oneida	
Location	996 Knox Road 2150E,	P.O. Box 407
Location 2	309-375-6795	
Hours of operation	MonFri.: 8 a.m 4 p.	m.; Sat.: 8 a.m noon
Waste Accepted Owner	Landscape waste* Knox County Landfill I	Dant
Operator	Knox County Landfill I	
Maximum amounts accepted 50,000 cu. yds. per year.	Timen county Dunaini	- -
Facil	ity Facts	
Identification number	0950600001	
Date/Year Open - Date/Year Closed	4-10-90 -	
Permit Expires	10-1-08*	
Facility Inspected By	Illinois EPA, Peoria Re	gional Office
Permit renewed on 11-26-03 for another five years.		8
Landscape Waste Received	d (cu. vds): 2003, 20	04 & 2005
Grass	Leaves	Brush
cu. yds.	cu. yds.	cu. yds.
2003 0	0	0
2004 0	0	0
2005 0	0	^
0005	0	0
0	0	0
Total Landscape Waste Rec	· ·	· ·
	eived (tons): 2003, 2	· ·
Total Landscape Waste Rec	eived (tons): 2003, 2	004 & 2005
Total Landscape Waste Rec 2003 tons per year	eived (tons): 2003, 2	004 & 2005 3,555
Total Landscape Waste Rec 2003 tons per year 2004 tons per year	eived (tons): 2003, 2	004 & 2005 3,555 3,628
Total Landscape Waste Rec 2003 tons per year 2004 tons per year 2005 tons per year	eived (tons): 2003, 2	004 & 2005 3,555 3,628 2,794
Total Landscape Waste Rec 2003 tons per year 2004 tons per year 2005 tons per year 2005 Amounts Us	eived (tons): 2003, 2	004 & 2005 3,555 3,628 2,794
Total Landscape Waste Rec 2003 tons per year 2004 tons per year 2005 tons per year 2005 Amounts Us	eived (tons): 2003, 2	004 & 2005 3,555 3,628 2,794
Total Landscape Waste Rec 2003 tons per year 2004 tons per year 2005 tons per year 2005 Amounts Us	eived (tons): 2003, 2 ed/Sold (cubic yards Composted	004 & 2005 3,555 3,628 2,794) Chipped/Shredded
Total Landscape Waste Rec 2003 tons per year 2004 tons per year 2005 tons per year 2005 Amounts Us Land Reclamation Daily Landfill Cover	eived (tons): 2003, 2 ed/Sold (cubic yards Composted 0 995	004 & 2005 3,555 3,628 2,794) Chipped/Shredded
Total Landscape Waste Rec 2003 tons per year 2004 tons per year 2005 tons per year 2005 Amounts Us Land Reclamation Daily Landfill Cover Final Landfill Cover	eived (tons): 2003, 2 ed/Sold (cubic yards Composted	004 & 2005 3,555 3,628 2,794) Chipped/Shredded 0
Total Landscape Waste Rec 2003 tons per year 2004 tons per year 2005 tons per year 2005 Amounts Us Land Reclamation Daily Landfill Cover Final Landfill Cover Landscaping	eived (tons): 2003, 2 ed/Sold (cubic yards Composted 0 995 360 0	004 & 2005 3,555 3,628 2,794) Chipped/Shredded 0 0 0 0
Total Landscape Waste Rec 2003 tons per year 2004 tons per year 2005 tons per year 2005 Amounts Us Land Reclamation Daily Landfill Cover Final Landfill Cover Landscaping Land Application at Agronomic Rates	eived (tons): 2003, 2 ed/Sold (cubic yards Composted 0 995 360 0 0	004 & 2005 3,555 3,628 2,794) Chipped/Shredded 0 0 0 0
Total Landscape Waste Rec 2003 tons per year 2004 tons per year 2005 tons per year 2005 Amounts Us Land Reclamation Daily Landfill Cover Final Landfill Cover Landscaping Land Application at Agronomic Rates Other	eived (tons): 2003, 2 ed/Sold (cubic yards) Composted 0 995 360 0 0	004 & 2005 3,555 3,628 2,794 Chipped/Shredded 0 0 0 0 0 0
Total Landscape Waste Rec 2003 tons per year 2004 tons per year 2005 tons per year 2005 Amounts Us Land Reclamation Daily Landfill Cover Final Landfill Cover Landscaping Land Application at Agronomic Rates	eived (tons): 2003, 2 ed/Sold (cubic yards Composted 0 995 360 0 0	004 & 2005 3,555 3,628 2,794) Chipped/Shredded 0 0 0 0
Total Landscape Waste Rec 2003 tons per year 2004 tons per year 2005 tons per year 2005 Amounts Us Land Reclamation Daily Landfill Cover Final Landfill Cover Landscaping Land Application at Agronomic Rates Other TOTAL	eived (tons): 2003, 2 ed/Sold (cubic yards) Composted 0 995 360 0 0 1,355	004 & 2005 3,555 3,628 2,794 Chipped/Shredded 0 0 0 0 0 0
Total Landscape Waste Rec 2003 tons per year 2004 tons per year 2005 tons per year 2005 Amounts Us Land Reclamation Daily Landfill Cover Final Landfill Cover Landscaping Land Application at Agronomic Rates Other TOTAL	eived (tons): 2003, 2 ed/Sold (cubic yards Composted 0 995 360 0 0 1,355	004 & 2005 3,555 3,628 2,794 Chipped/Shredded 0 0 0 0 0 0
Total Landscape Waste Rec 2003 tons per year 2004 tons per year 2005 tons per year 2005 Amounts Us Land Reclamation Daily Landfill Cover Final Landfill Cover Landscaping Land Application at Agronomic Rates Other TOTAL Co	eived (tons): 2003, 2 ed/Sold (cubic yards Composted 0 995 360 0 0 1,355 Ontacts Operator	004 & 2005 3,555 3,628 2,794 Chipped/Shredded 0 0 0 0 0 0 0 0
Total Landscape Waste Rec 2003 tons per year 2004 tons per year 2005 tons per year 2005 Amounts Us Land Reclamation Daily Landfill Cover Final Landfill Cover Landscaping Land Application at Agronomic Rates Other TOTAL Co Owner Knox County Landfill Dept.	eived (tons): 2003, 2 ed/Sold (cubic yards Composted 0 995 360 0 0 1,355 ontacts Operator Knox County Landfill D	004 & 2005 3,555 3,628 2,794 Chipped/Shredded 0 0 0 0 0 0 0 0
Total Landscape Waste Rec 2003 tons per year 2004 tons per year 2005 tons per year 2005 Amounts Us Land Reclamation Daily Landfill Cover Final Landfill Cover Landscaping Land Application at Agronomic Rates Other TOTAL Co Owner Knox County Landfill Dept. Larry Larson	eived (tons): 2003, 2 ed/Sold (cubic yards Composted 0 995 360 0 1,355 Ontacts Operator Knox County Landfill D Larry Larson	004 & 2005 3,555 3,628 2,794 Chipped/Shredded 0 0 0 0 0 0 0 0
Total Landscape Waste Rec 2003 tons per year 2004 tons per year 2005 tons per year 2005 Amounts Us Land Reclamation Daily Landfill Cover Final Landfill Cover Landscaping Land Application at Agronomic Rates Other TOTAL Coowner Knox County Landfill Dept.	eived (tons): 2003, 2 ed/Sold (cubic yards Composted 0 995 360 0 0 1,355 ontacts Operator Knox County Landfill D	004 & 2005 3,555 3,628 2,794 Chipped/Shredded 0 0 0 0 0 0 0 0

Monmouth Municipal (Active)				
County	Warren			
Municipality	Monmouth			
Location	836 186th Ave.			
Location 2	309-734-4026			
Hours of operation		3:30 p.m.; Sat.: 7:30 a.m 11:30 p.m		
Waste Accepted	Grass, leaves, brush			
Owner	City of Monmouth, Pub	lic Works		
Operator	City of Monmouth, Pub			
*Maximum amounts accepted 20,000 cu. yds. per year.				
Fac	ility Facts			
Identification number	1878080001			
Date/Year Open - Date/Year Closed	6-15-90 -			
Permit Expires	1-1-09*			
Facility Inspected By	Illinois EPA, Peoria Re	gional Office		
*Permit renewed on 1-27-04 for another five years.				
Landscape Waste Receive	ed (cu. yds): 2003, 200	04 & 2005		
Grass	Leaves	Brush		
cu. yds.	cu. yds.	cu. yds.		
2003 4,111	4,070	2,342		
2004 3,448	3,101	9,818		
2005 4,329	1,061	9,330		
Total Landscape Waste Re	ceived (tons): 2003, 2	004 & 2005		
2003 tons per year	2	2,810		
2003 tons per year 2004 tons per year		2,810 3,471		
	3	<u> </u>		
2004 tons per year	3	3,471		
2004 tons per year 2005 tons per year	Sed/Sold (cubic yards	3,471 3,365		
2004 tons per year 2005 tons per year	3	3,471 3,365		
2004 tons per year 2005 tons per year	Sed/Sold (cubic yards	3,471		
2004 tons per year 2005 tons per year 2005 Amounts U	Jsed/Sold (cubic yards Composted	3,471 3,365 Chipped/Shredded		
2004 tons per year 2005 tons per year 2005 Amounts U Land Reclamation	Jsed/Sold (cubic yards Composted	3,471 3,365 Chipped/Shredded		
2004 tons per year 2005 tons per year 2005 Amounts U Land Reclamation Daily Landfill Cover	Jsed/Sold (cubic yards Composted 0	3,365 Chipped/Shredded 0 0		
2004 tons per year 2005 tons per year 2005 Amounts U Land Reclamation Daily Landfill Cover Final Landfill Cover	Jsed/Sold (cubic yards) Composted 0 0 0	3,471 3,365 Chipped/Shredded 0 0		
2004 tons per year 2005 tons per year 2005 Amounts U Land Reclamation Daily Landfill Cover Final Landfill Cover Landscaping	Jsed/Sold (cubic yards) Composted 0 0 0 188	Chipped/Shredded 0 0 0 8		
2004 tons per year 2005 tons per year 2005 Amounts U Land Reclamation Daily Landfill Cover Final Landfill Cover Landscaping Land Application at Agronomic Rates	Jsed/Sold (cubic yards Composted 0 0 0 188	0 0 0 0 8 8 0		
2004 tons per year 2005 tons per year 2005 Amounts U Land Reclamation Daily Landfill Cover Final Landfill Cover Landscaping Land Application at Agronomic Rates Other	Jsed/Sold (cubic yards) Composted 0 0 0 188 0	0 0 0 0 8 0 0 0		
2004 tons per year 2005 tons per year 2005 Amounts U Land Reclamation Daily Landfill Cover Final Landfill Cover Landscaping Land Application at Agronomic Rates Other TOTAL	Jsed/Sold (cubic yards) Composted 0 0 0 188 0	0 0 0 0 8 0 0 0		
2004 tons per year 2005 tons per year 2005 Amounts U Land Reclamation Daily Landfill Cover Final Landfill Cover Landscaping Land Application at Agronomic Rates Other TOTAL	0 0 0 0 188 0 0	0 0 0 0 8 0 0 0		
2004 tons per year 2005 tons per year 2005 Amounts U Land Reclamation Daily Landfill Cover Final Landfill Cover Landscaping Land Application at Agronomic Rates Other TOTAL	Jsed/Sold (cubic yards) Composted 0 0 0 188 0 0 188 Contacts Operator	3,365 Chipped/Shredded 0 0 0 8 0 0 8 8		
2005 tons per year 2005 tons per year 2005 Amounts U Land Reclamation Daily Landfill Cover Final Landfill Cover Landscaping Land Application at Agronomic Rates Other TOTAL Owner City of Monmouth, Public Works	Jsed/Sold (cubic yards) Composted 0 0 0 188 0 0 188	3,365 Chipped/Shredded 0 0 0 8 0 0 8 8		
2004 tons per year 2005 tons per year 2005 Amounts U Land Reclamation Daily Landfill Cover Final Landfill Cover Landscaping Land Application at Agronomic Rates Other TOTAL	Jsed/Sold (cubic yards) Composted 0 0 0 188 0 0 188 Contacts Operator City of Monmouth, Publ	0 0 0 0 8 8 0 0 0 8 8		
2005 tons per year 2005 tons per year 2005 Amounts U Land Reclamation Daily Landfill Cover Final Landfill Cover Landscaping Land Application at Agronomic Rates Other TOTAL Cowner City of Monmouth, Public Works Andrew Jackson	Jsed/Sold (cubic yards) Composted 0 0 0 188 0 188 Contacts Operator City of Monmouth, Publ Andrew Jackson	0 0 0 0 8 8 0 0 0 8 8		

Pekin Composting Facility (Active) County Tazewell Municipality Pekin Location 14379 Illinois Route 29 Location **2** 309-347-7166 Mon.-Fri.: 7:30 a.m. - 4 p.m. Hours of operation Grass, leaves, brush Waste Accepted D. J. Mahoney Inc. Owner City of Pekin, Mayor's Office** Operator **Facility Facts Identification number** 1790600019 9-20-90 -Date/Year Open - Date/Year Closed **Permit Expires** 3-31-09* **Facility Inspected By** Illinois EPA, Peoria Regional Office & Tazewell County Health Department *Permit renewed on 9-1-04 for another five years. Landscape Waste Received (cu. yds): 2003, 2004 & 2005 Grass Leaves **Brush** cu. yds. cu. yds. cu. yds. 2,150 3,050 2,560 2003 2004 0 9.085 2005 0 0 *Landscape waste components not itemized. Total Landscape Waste Received (tons): 2003, 2004 & 2005 2003 tons per year 1,854 2004 tons per year 3,561 2005 tons per year 3,949 2005 Amounts Used/Sold (cubic yards) Composted Chipped/Shredded **Land Reclamation** 0 Daily Landfill Cover 0 0 0 Final Landfill Cover 0 Landscaping 0 0 9,085 0 **Land Application at Agronomic Rates** 0 Other 0 **TOTAL** 9.085 0 **Contacts** Owner Operator D. J. Mahoney Inc. City of Pekin, Mayor's Office**

Jerry Mahoney

Jerry Mahoney

Frank MacKaman

14379 Illinois Route 29

Pekin, IL 61554

Pekin, IL 61554

^{**}City of Pekin holds operator permit, but D. J. Mahoney Inc. actually owns and operates the compost facility.

	Country	Peoria			
	County Municipality	Brimfield			
	Location				
	Location 2	309-565-4281			
	Hours of operation	MonSat.: 6 a.m 7 J	o.m.		
	Waste Accepted	Grass, leaves, brush*			
	Owner	City of Peoria/County	of Peoria, Solid Waste Disposal Board		
43.F :	Operator 1	Waste Management of	Illinois Inc.**		
*Maximum a	mounts accepted 60,000 cu. yds. per year.	T. 1			
		ity Facts			
	Identification number	1438165005			
	Date/Year Open - Date/Year Closed	6-1-90 -			
	Permit Expires	10-1-08			
	Facility Inspected By	Illinois EPA, Peoria R	egional Office		
Permit renew	ed on 11-7-03 for another five years.				
	Landscape Waste Received	d (cu. yds): 2003, 20	004 & 2005		
	Grass	Leaves	Brush		
	cu. yds.	cu. yds.	cu. yds.		
2003	3,190	12,760	59,553		
2004	2,855	11,419	53,288		
2005	9,395	14,614	11,135		
	Total Landscape Waste Rec	eived (tons): 2003, 2	2004 & 2005		
	2003 tons per year	1	12,761		
	2004 tons per year	1	1,419		
	2005 tons per year		8,351		
	2005 Amounts Us	ed/Sold (cubic yard	s)		
		Composted	Chipped/Shredded		
	Land Reclamation	0	0		
	Daily Landfill Cover	0	11,000		
	Final Landfill Cover	0	0		
	Landscaping	60	0		
Land App	olication at Agronomic Rates	0	0		
F.F	Other	0	0		
	TOTAL	60	11,000		

Contacts

Owner Operator

City of Peoria/County of Peoria, Solid Waste Disposal Board Stephen VanWinkle 419 Fulton St., Room 307

Peoria, IL 61602 **2** 309-494-8801

Waste Management of Illinois Inc.**
Steven R. Harenberg
11501 W. Cottonwood Road
Brimfield, IL 61517
309-565-4281

	County	Rock Island			
	Municipality	East Moline			
	Location	17201 20th Ave. North			
	Location 🖀	309-496-2396			
	Hours of operation	MonSat.: 6 a.m 6 p.m.			
	Waste Accepted	Grass, leaves, brush*			
	Owner	Upper Rock Island County L			
	Operator	Upper Rock Island County L	andfill Inc.**		
Maximum amoun	ts accepted 10,000 cu. yds. per year.				
	Faci	lity Facts			
	Identification number	1618100014			
	Date/Year Open - Date/Year Closed	8-16-93 & 12-13-01 - Site 1	- 2002		
	Permit Expires	Site 1 - 9-1-06; Site 2 - 10-1-	-07		
	Facility Inspected By	Illinois EPA, Peoria Regiona	l Office		
3.17 acres in Site 1	certified closed, 4-24-06.				
	Landscape Waste Receive	d (cu. yds): 2003, 2004 &	2005		
	Grass	Leaves	Brush		
	cu. yds.	cu. yds.	cu. yds.		
003	3,553	3,648	1,758		
2004	5,877	6,401	2,082		
005	7,209	3,790	2,001		
	Total Landscape Waste Rec	eived (tons): 2003, 2004	& 2005		
	2003 tons per year	2,427			
	2004 tons per year	3,641			
	2005 tons per year	2,744			
	2005 Amounts Us	sed/Sold (cubic yards)			
		Composted	Chipped/Shredded		
	Land Reclamation	0	0		
	Daily Landfill Cover	5,418	0		
	Final Landfill Cover	0	0		
	Landscaping	0	0		
Land Application	on at Agronomic Rates	0	0		
**	Other	0			
	TOTAL	5,418	0		
		-,	<u> </u>		
	Ca	ontacts			
Owner		Operator			
	Country I and Ell Inc. **	•	1C11 T **		
Upper Rock Island David Geier	County Landfill Inc.**	Upper Rock Island County La	mann inc. **		
17201 20th Ave. N	orth PO Box 159	17201 20th Ave. North, P.O. Box 159			
17201 20th Ave. N East Moline, IL 6		East Moline, IL 61244	DOX 139		


**A subsidiary of Allied Waste Industries Inc., 6969 E. Mayo Boulevard, Scottsdale, AZ 85260, 480-627-2700. Regional Office: 13832 S. Kostner, Crestwood, IL 60445, 708-824-3060.

2 309-496-2396

2 309-496-2396

Region Four: East Central Illinois

Landfills Transfer Stations Compost Facilities



Poster by Adrienne Strohm, student, North Elementary School, Marshall, 2003-2004 Winner of Illinois EPA's School Poetry, Prose and Poster Contest for 5th and 6th graders.

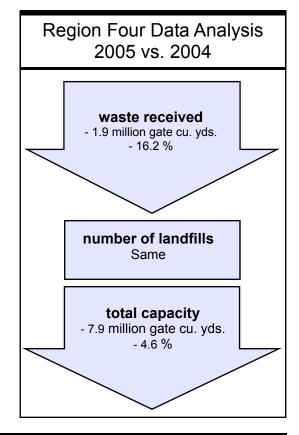
BOUT 9.9 MILLION GATE CUBIC YARDS OF WASTE WAS accepted in East Central Illinois during 2005. This figure is down 16.2 percent from the previous year, a difference of 1.9 million cubic yards.

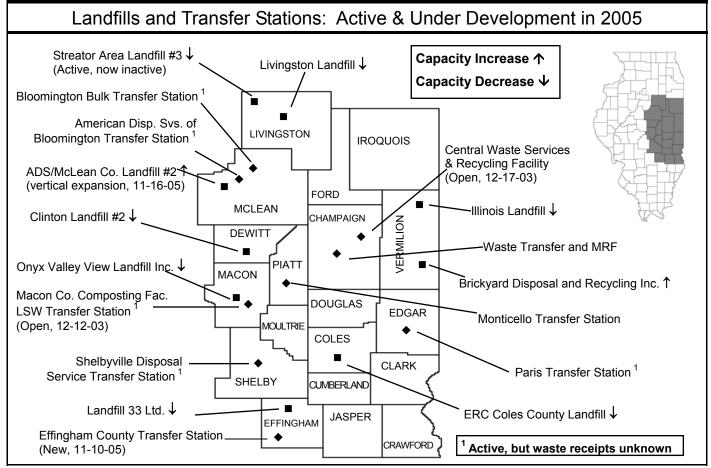
Sixty-seven percent of that region's total waste receipts was accepted at Livingston Landfill, Pontiac. In fact, Livingston Landfill accepted more waste than any other landfill in the State, a total of almost 6.7 million gate cubic yards, almost 1.6 million cubic yards more than that of the next largest recipient. Onyx/Orchard Hills Landfill, Davis Junction, took the number two slot, having accepted almost 5.1 million gate cubic yards of waste in 2005.

More than 7.9 million gate cubic yards less landfill capacity was available in Region Four this year, declining just 4.6 percent from the previous year.

Available capacity reported at nine landfills in the region on Jan. 1, 2006 was more than 164.2 million gate cubic yards.

However, one landfill has become inactive since the beginning of 2006. Streator Area Landfill #3, Streator, was active during the spring season until April 2006 when it closed its gates for now. The landfill is being prepared for future waste acceptance in its proposed expansion that is still under review by Illinois EPA.





Region Four Solid Waste Statistics

Counties 19
Area (square miles) 12,096
Population (est.) 863,562

Landfill life expectancy
Years remaining 17 *

Landfills
Active in 2005 9

Transfer Stations
Active in 2005 9
New in 2005 1

Compost facilities
Active in 2005 4

*Total remaining capacity (from table below) divided by total waste accepted. Tells how long the region may be served by local landfills at current disposal rates, barring capacity adjustments, until capacity is depleted.

Livingston Landfill ranked second in capacity remaining

More than 69.2 percent of the capacity available in the region is at Livingston Landfill, ranked second in the State. Fifteen years of capacity remain in the region.

On Oct. 8, 2004, Illinois EPA approved Livingston Landfill's permit that included a 48 acre horizontal expansion of Parcel ABC, a 159 acre horizontal expansion of Parcel D, and a 75 foot vertical increase over Parcel D. This added 50.5 million cubic yards airspace capacity at this landfill.

ADS/McLean County Landfill, Bloomington, also received an Illinois EPA permit to open a vertical expansion on Nov. 16, 2005.

Streator Area Landfill's vertical expansion was approved on June 4, 2003. This landfill became inactive as of April, 2005, while the landfill is being prepared to accept waste.

New cells opened at two landfills in 2003 and at one landfill in 2004. Three landfills had new areas open in 2005. A new disposal area opened at one landfill in early 2006.

An additional horizontal expansion application is under review at this time at the landfill in Bloomington and at Streator's Landfill as well.

Landfills: Waste Accepted 2005; Remaining Capacities Jan. 1, 2006

			Was	Waste		city	Disp. Area Clos	
	Municipality	County	Cu. Yds.	Rank	¹ Cu. Yds.	Rank ²	Acres	Year
ADS/McLean County Landfill #2 3	Bloomington	McLean	94,653	47	634,000	43	31	2013
Brickyard Disp. and Recyc. Inc. * 4	Danville	Vermilion	952,843	16	18,841,000	15	152	2025
Clinton Landfill #2 *	Clinton	DeWitt	923,497	17	2,951,000	37	63.9	2009
ERC Coles County Landfill 4	Charleston	Coles	199,447	38	551,000	44	43	2008
Illinois Landfill *	Hoopeston	Vermilion	149,726	41	21,066,000	12	120.5	2146
Landfill 33 Ltd.	Effingham	Effingham	278,008	33	3,059,000	36	40.6	2017
Livingston Landfill ⁵	Pontiac	Livingston	6,667,994	1	113,762,000	2	254	2026
Onyx Valley View Landfill Inc. 4	Decatur	Macon	562,777	23	3,165,000	34	64.1	2011
Streator Area Landfill #3 * 6	Streator	Livingston	67,663	48	199,000	48	20.4	2008
Totals			9,896,608		164,228,000			

^{*} Four landfills accepted out-of-state waste during 2005 totaling 125,800 gate cubic yards, or 1% of the region's total.

¹ Standing among 51 landfills that accepted waste during 2005.

² Standing among 51 landfills that reported capacity as of Jan. 1, 2006.

³ Vertical expansion approved 11-16-05; horizontal expansion under review.

⁴ New cells approved in 2005 at three landfills.

⁵ Horizontal and vertical expansions totaling 50.5 million in-place cu. yds. of capacity approved on 10-8-04.

⁶ Vertical expansion of 480,000 in-place cu. yds. approved on 6-4-03. Site became inactive as of 4-05. Horizontal expansion still under review.

Ambraw Valley Solid Waste Agency, Macon and Vermilion counties have delegated duties

The Illinois EPA has delegated inspection authority to Ambraw Valley Solid Waste Agency (covering the counties of Crawford, Lawrence and Richland), the Macon County Solid Waste Management Department and the Vermilion County Health Department.

Delegation agreements authorize these agencies to conduct many of the duties that would otherwise have to be performed by the Illinois EPA's Champaign field office: investigations into complaints about open dumping, inspecting pollution control facilities, investigating and enforcing suspected violations of land pollution laws.

Central Waste Services & Recycling leads transfer activity at 91 percent

Three of the Region's nine transfer stations voluntarily reported solid waste accepted in 2005. The 106,378 ton figure of waste receipts underrepresents what waste is actually transferred in the region. Ninety-one percent of reported waste was transferred at one site, Central Waste Services & Recycling in Urbana.

Transfer Stations: Waste Handled 2005 Municipality **Tons** County Central Waste Services & Recycling Urbana Champaign 96,978 Waste Transfer & Mat'l. Recovery Champaign Champaign 8,000 Monticello Transfer Station Monticello 1,400 Piatt NEW American Disp. Serv. TS 1 Bloomington McLean O Bloomington Bulk Transfer Station ¹ Bloomington McLean 0 Effingham County TS 1 & 2 Mason Effingham 0 Macon County Composting 1 Decatur Macon 0 Paris Transfer Station Paris Edgar 0 Shelbyville Disposal Service TS Shelbyville Shelby 106,378 Active in 2005, but waste receipts unknown. Open. 11-10-05

Seventy percent of composting in region at two sites

More than 30,251 gate tons of landscape waste were processed at four compost facilities in Region Four.

Compost Facilities: Waste Accepted 2005					
	Municipality	County	Tons		
Urbana Municipal Landscape	Urbana	Champaign	12,404		
Decatur Compost Inc.	Decatur	Macon	9,810		
Macon County Composting	Decatur	Macon	6,083		
Brickyard Disp. & Recy. Compost ¹	Danville	Vermilion	1,954		
Total			30,251		
¹ Operated by City of Danville					

Horizontal expansion permit applications still under review

Landfill	Town	Airspace
ADS/McLean Co. LF #2	Bloomington	1.5 million
Streator Area LF #3	Streator	4.7 million

Questions and Complaints

Illinois EPA Region Four personnel investigate reports of suspected illegal waste disposal, and inspect the region's landfills, transfer stations and compost facilities, except in **Crawford, Macon and Vermilion counties**, where joint responsibility has been delegated to local authorities.

Questions or complaints concerning pollution control facilities, open dumping or other incidents should be directed to the office having jurisdiction over the site:

Illinois EPA, Bureau of Land 2125 S. 1st St.

Champaign, IL 61820 Phone: 217-278-5800 Fax: 217-278-5808

Ambraw Valley Solid Waste Agency (Crawford County)

P.O. Box 83, 1630-1700 S. Eaton St. Robinson, IL 62454-3638

Phone: 618-544-7045 Fax: 618-544-5027

Macon County Solid Waste Management Department Room 212 141 S. Main

Decatur, IL 62523-1293 Phone: 217-425-4505 Fax: 217-424-1459

Vermilion County Health Department

200 S. College St., Suite A

Danville, IL 61832 Phone: 217-431-2662 Fax: 217-431-7483

Municipal Waste Management Plans

The Solid Waste Planning and Recycling Act requires all Illinois counties and the City of Chicago to develop, adopt and implement 20-year municipal waste management plans.

Plans include programs and recommendations to achieve solid waste management goals, which typically include waste reduction, recycling, incineration and landfilling as program options.

The law requires each plan to include a program designed to recycle 15 percent of municipal waste by the end of the third year of the program and 25 percent of municipal waste by the end of the fifth year, depending upon the availability of markets.

Every five years, each plan must identify changes in planning areas, evaluate progress in plan implementation and, if necessary, revise plan recommendations and goals. The county also has the option of updating its solid waste generation rate. The plan is then submitted to the Illinois EPA for review and comment.

Five year plan updates were submitted by Champaign, Clark, Crawford, DeWitt, Douglas, Effingham, Iroquois, Jasper, Livingston, Macon, McLean and Vermilion Counties.

Ten year plan updates have been completed by Champaign, Coles, Crawford, DeWitt, Effingham, Ford, Iroquois, Jasper, McLean, Piatt, Shelby and Vermilion Counties. Macon County also completed its 15 year plan update.

Questions concerning these plans and their availability should be directed to the appropriate local administrators listed in Appendix K in this report.

Details concerning Region Four landfills, transfer stations, and compost facilities follow on pages R4.5 through R4.26.

Multiple years recycling rate average is 20.4 percent

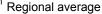
Each year, the Agency attempts to seek current waste generation and recycling information from recycling coordinators statewide.

In Region Four, just five of 19 county recycling coordinators offered data for 2005, a 26 percent response rate.

Recycling rates in this region range from 4.9 percent to 30.7 percent. The data that is given dates from 1992 to 2005.

The region's multi-year average recycling rate is 20.4 percent. The recycled amount for this region is 214,921 tons.◆

Municipal Waste Recycled					
County	Estimated Population	Waste Ge Tons	enerated PCD	Waste l	Recycled Percent
Champaign	168,473	194,569	6.3	43,948	22.6
Clark	17,008	18,615	6.0	1,544	8.3
Coles	53,196	70,870	7.3	7,500	10.6
Crawford	20,251	17,000	4.6	2,700	15.9
Cumberland	11,253	12,938	6.3	1,035	8.0
DeWitt	16,516	11,303	3.7	999	8.8
Douglas	19,922	13,200	3.6	905	6.9
Edgar	19,905	22,339	6.1	1,091	4.9
Effingham	33,700	18,451	3.0	4,925	26.7
Ford	14,049	7,948	3.1	468	5.9
Iroquois	30,787	28,093	5.0	3,669	13.1
Jasper	10,117	3,323	1.8	233	7.0
Livingston	39,678	46,344	6.4	9,000	19.4
Macon	114,706	218,729	10.4	50,800	23.2
McLean	156,879	222,066	7.8	68,181	30.7
Moultrie	14,287	16,426	6.3	1,351	8.2
Piatt	16,623	8,700	2.9	451	5.2
Shelby	22,893	25,903	6.2	2,159	8.3
Vermilion	83,319	98,837	6.5	13,962	14.1
Totals	863,562	1,055,654	6.7	214,921	20.4% ¹
Degional average					





ADS/McLean County Landfill #2

County	McLean
Municipality	Bloomington
Location	2105 W. Oakland Ave.*
Location 2	309-827-8631
Hours of operation	MonSat.: 5 a.m 9 p.m.
Waste accepted	Municipal, nonhazardous special
Tipping fee	\$8.35 per cubic yard
Owner	American Disposal Services of Illinois Inc.**
Operator	American Disposal Services of Illinois Inc.**

^{*}Interstate Route 55 at Oakland Avenue #2.

Facility Facts

	V .
Identification number	1130200042
Design capacity, cu.yds.	1,900,000
Total permitted landfill area, acres	55
Permitted disposal area, acres	31
Highest permitted elevation, feet (msl)	811*
Leachate monitoring stations	4
Groundwater monitoring wells	19
Methane collection system	None
Years remaining, estimated by landfill	7
Date/year to open Date/year to close	4-30-90 - 2013
*A vertical expansion was approved on 11 16.05 to a maximum	n height of \$11 feet mel adding 308 000 ou yels ingresse in

^{*}A vertical expansion was approved on 11-16-05 to a maximum height of 811 feet msl adding 308,000 cu. yds. increase in airspace. A horizontal expansion permit application (Log #2005-455) adding 1,477,000 cu. yds. airspace is still under review.

Waste Received: 2003, 2004, 2005

	TOTAL WASTE ACCEPTED		OUT-OF-STATE WASTE ACCI		EPTED	
	gate cu. yds	tons	tons/day	gate cu/yds.	tons	% of total
2003	546,582	165,631	637	0	0	0
2004	249,705	75,668	291	0	0	0
2005	94,653	28,683	110	0	0	0
2003 State	e of Origin: Illinois only	2004 State of	f Origin: Illinois only	2005 State of C	Origin: Illinois only	

Remaining Capacities: Jan. 1, 2005 and Jan. 1, 2006

2005 certified gate cu. yds. (tons)	138,000	(42,000)
2006 certified gate cu. yds. (tons)	634,000	(192,000)

Audits and Inspections

Solid Waste Mgt. Fees paid in 2005	\$48,055
·	·

Facility inspected by Illinois EPA, Champaign Regional Office

Contacts

Owner American Disposal Services of Illinois Inc.**

2112 W. Washington
Bloomington, IL 61704
Contact: Roger Groen

309-827-8631

Operator

American Disposal Services of Illinois Inc.**
2112 W. Washington
Bloomington, IL 61704
Contact: Daniel Winters
309-827-8631

^{**}A subsidiary of Allied Waste Industries Inc., 6969 E. Mayo Boulevard, Scottsdale, AZ 85260, 480-627-2700. Regional Office: 13832 S. Kostner Ave., Crestwood, IL 60445, 708-824-3060.

Brickyard Disposal and Recycling Inc.

County	Vermilion
Municipality	Danville
Location	601 E. Brickyard Road
Location 2	217-443-3128
Hours of operation	MonSat.: 2 a.m 10 p.m.
Waste accepted	Municipal, nonhazardous special
Tipping fee	\$25 per ton
Owner	Brickyard Disposal and Recycling Inc.**
Operator	Brickyard Disposal and Recycling Inc.**

Facility Facts

Facility Facts		
Identification number	1838040029	
Design capacity, cu.yds.	14,200,000	
Total permitted landfill area, acres	293	
Permitted disposal area, acres	152*	
Highest permitted elevation, feet (msl)	716	
Leachate monitoring stations	6	
Groundwater monitoring wells	31	
Methane collection system	Unit 1 gas collection system (designed)	
Years remaining, estimated by landfill	20	
Date/year to open Date/year to close	12-31-72 - 2025	
*D : 34 1 1/27 + 1 2 7 02 4	B 1135 1 H41 1 1 10 11 00 1 1 1 CO 11 54	

^{*}Permit Mod. #37 granted on 2-7-03 the operation of Cell 4C. Permit Mod. #41 granted on 12-11-03 the operation of Cell 5A. The site's permit was renewed on 10-3-05. Mod. #53 allowed construction and operation of Cells 4D and 5C on 12-16-05.

Waste Received: 2003, 2004, 2005

TOTAL WASTE ACCEPTED		OUT-OF-STATE WASTE ACCEPTED				
	gate cu. yds	tons	tons/day	gate cu/yds.	tons	% of total
2003	917,086	277,905	1,069	77,246	23,408	8
2004	1,057,408	320,427	1,232	109,281	33,115	10
2005	952,843	288,740	1,111	118,228	35,827	12
2003 State	e of Origin: Illinois, Ir	diana 2004 Stat	e of Origin: Illino	is. Indiana 2005 S	State of Origin: Illi	nois. Indiana

Remaining Canacities: Jan. 1, 2005 and Jan. 1, 2006

	remaining Capacities.	van. 1, 2005 and van. 1, 2000		
20	05 certified gate cu. yds. (tons)	18,837,000	(5,708,000)	
20	06 certified gate cu. vds. (tons)	18,841,000	(5,709,000)	

Audits and Inspections

Solid Waste Mat	Fees paid in 2005	\$490.072
Solid Waste Migt.	rees Daid III 2005	カチタリ・リノム

Facility inspected by Illinois EPA, Champaign Regional Office & Vermilion County Health Department

Contacts

Owner

Brickyard Disposal and Recycling Inc.**
1730 Dirksen Parkway

Springfield, IL 62707 Contact: Terry Bent

217-522-7797

Operator

Brickyard Disposal and Recycling Inc.** 601 E. Brickyard Road, P.O. Box 985

Danville, IL 61834-0985 Contact: Ken Samet 217-443-3128

**A subsidiary of Allied Waste Industries Inc., 6969 E. Mayo Boulevard, Scottsdale, AZ 85260, 480-627-2700. Regional Office: 13832 S. Kostner Ave., Crestwood, IL 60445, 708-824-3060.

Clinton Landfill #2 County DeWitt Municipality Clinton Location Route 51 South, RR 2, Box 216L Location 217-935-8028 Hours of operation Mon.-Fri.: 6 a.m. - 6 p.m.; Sat.: 7 a.m. - noon

Waste accepted Municipal, nonhazardous special
Tipping fee \$38 per ton

Owner Clinton Landfill Inc.**
Operator Clinton Landfill Inc.**

E 114 E 4

Facility Facts		
Identification number	0398080007	
Design capacity, cu.yds.	4,700,000	
Total permitted landfill area, acres	153	
Permitted disposal area, acres	63.9*	
Highest permitted elevation, feet (msl)	758	
Leachate monitoring stations	7	
Groundwater monitoring wells	16	
Methane collection system	Gas-to-Energy (design and construction	
Years remaining, estimated by landfill	3	
Date/year to open Date/year to close	1990 - 2009	
43 5 1 110 5 1 1 1 2 2 0 2 1 5 2 0 5 0 1 3 5	1.000	

^{*}Mod. #35 approved the operation of Phase 5B on 3-25-04. Mod. #38 approved construction of the leachate re-circulation system on 1-31-05. Gas-to-electricity plant design and construction acceptance report was approved on 9-13-05.

Waste Received: 2003, 2004, 2005

•	TOTAL WASTE ACCEPTED		OUT-OF-STATE WASTE ACCEPTED		CCEPTED	
	gate cu. yds	tons	tons/day	gate cu/yds.	tons	% of total
2003	907,068	274,869	1,057	2,602	788	< 1
2004	937,526	284,099	1,093	1,223	371	< 1
2005	923,497	279,848	1,076	1,305	395	< 1
2003 State	of Origin: Illinois, Ir	diana, Iowa, Misso	ouri, Wisconsin	2004 State of Origin:	Illinois, Indiana,	Iowa, Missouri

2003 State of Origin: Illinois, Indiana, Iowa, Missouri 2004 State of Origin: Illinois, Indiana, Iowa, Missouri 2005 State of Origin: Arkansas, Illinois, Indiana, Iowa, Missouri

Remaining Capacities: Jan. 1, 2005 and Jan. 1, 2006		
2005 certified gate cu. yds. (tons)	3,518,000	(1,066,000)
2006 certified gate cu. yds. (tons)	2,951,000	(894,000)

Audits and Inspections		
Solid Waste Mgt. Fees paid in 2005	\$534,823	
Facility inspected by	Illinois EPA, Champaign Regional Office	

Contacts

Owner

Clinton Landfill Inc.**
4700 N. Sterling Ave., P.O. Box 9071
Peoria, IL 61612-9071

Contact: Ronald L. Edwards 309-676-4893 Ext. 204

Operator

Clinton Landfill Inc.**

4700 W. Sterling Ave., P.O. Box 9071

Peoria, IL 61612-9071 Contact: Ronald L. Edwards **3**09-676-4893 Ext. 204

^{**}A separately incorporated affiliate of Peoria Disposal Co.

ERC Coles County Landfill*

County	Coles
Municipality	Charleston
Location	6351 W. State St.
Location 2	217-345-7404
Hours of operation	MonSat.: 6 a.m 5 p.m.
Waste accepted	Municipal, nonhazardous special
Tipping fee	\$10.05 per cubic yard
Owner	Environmental Reclamation Co.**
Operator	Environmental Reclamation Co.**

Facility Facts

1 defility 1 dets	
Identification number	0298050007
Design capacity, cu.yds.	2,291,000
Total permitted landfill area, acres	80
Permitted disposal area, acres	43*
Highest permitted elevation, feet (msl)	735
Leachate monitoring stations	2
Groundwater monitoring wells	19
Methane collection system	Flares
Years remaining, estimated by landfill	3
Date/year to open Date/year to close	1979 - 2008
*Mod #22 on 4.20.05 approved aparation of Call 10D (1.2 ag.)	

^{*}Mod. #33 on 4-20-05 approved operation of Cell 10B (1.2 ac.).

Waste Received: 2003, 2004, 2005

	TOTAL WASTE ACCEPTED		OUT-OF-STATE WASTE ACCEPTED		CPTED	
	gate cu. yds	tons	tons/day	gate cu/yds.	tons	% of total
2003	322,086	97,602	375	0	0	0
2004	283,959	86,048	331	0	0	0
2005	199,447	60,438	232	0	0	0
2003 State	e of Origin: Illinois only	2004 State o	f Origin: Illinois only	2005 State of C	rigin: Illinois only	

Remaining Capacities: Jan. 1, 2005 and Jan. 1, 2006

2005 certified gate cu. yds. (tons)	799,000	(242,000)	
2006 certified gate cu. yds. (tons)	551,000	(167,000)	

Audits and Inspections

Solid Waste Mgt. Fees paid in 2005	\$134,385

Facility inspected by Illinois EPA, Champaign Regional Office

Contacts

Owner

Environmental Reclamation Co.** 6351 W. State St., P.O. Box 137 Charleston, IL 61920 Contact: Rich Galloway

217-345-7404

Operator

Environmental Reclamation Co.** 6351 W. State St., P.O. Box 137 Charleston, IL 61920

Contact: Rich Galloway **2** 217-345-7404

^{**}A subsidiary of Allied Waste Industries Inc., 6969 E. Mayo Boulevard, Scottsdale, AZ 85260, 480-627-2700. Regional Office: 13832 S. Kostner Ave., Crestwood, IL 60445, 708-824-3060.

Illinois Landfill*

County	Vermilion
Municipality	Hoopeston
Location	16310 E. 4000 North Rd.
Location 2	217-283-5968
Hours of operation	MonSat.: 5 a.m 4 p.m.
Waste accepted	Municipal, nonhazardous special
Tipping fee	\$9 per cubic yard
Owner	Illinois Landfill Inc.**
Operator	Illinois Landfill Inc.**

^{*}This landfill is actually located in Hoopeston, not Danville. The mailing address indicated is for another landfill owned and operated by the same company.

Facility Facts				
Identification number	1830450009			
Design capacity, cu.yds.	11,400,000			
Total permitted landfill area, acres	120.5			
Permitted disposal area, acres	120.5			
Highest permitted elevation, feet (msl)	807			
Leachate monitoring stations	Unknown			
Groundwater monitoring wells	Unknown			
Methane collection system	Gas-to-Energy (planned)			
Years remaining, estimated by landfill	141			
Date/year to open Date/year to close	12-31-91 - 2146***			

Permit Mod. #16, on 2-28-03, approved the renewal of the permit. Mod. #21 approves operation of Cell 2B (2.05 ac.) on 4-6-06. ***Years remaining and year to close is based upon waste acceptance rates.

Waste Received: 2003, 2004, 2005

	TOTAL WASTE ACCEPTED			OUT-OF-STATE WASTE ACCEPTED		
	gate cu. yds	tons	tons/day	gate cu/yds.	tons	% of total
2003	224,563	68,049	262	1,926	584	1
2004	182,789	55,391	213	2,908	881	2
2005	149.726	45.372	175	6.214	1.883	4

2003 State of Origin: Illinois, Indiana Of the 281,469 gate cu. yds., 93,208 cu. yds. comes from on-site relocation of Tweedy Estate Landfill 2004 State of Origin: Illinois, Indiana 2005 State of Origin: Illinois, Indiana

Remaining Capacities: Jan. 1, 2005 and Jan. 1, 2006

2005 certified gate cu. yds. (tons)	21,503,000	(6,516,000)	•
2006 certified gate cu. yds. (tons)	21,066,000	(6,384,000)	

Audits and Inspections

Solid Waste Mgt. Fees paid in 2005	\$66,476	
T	HI: : ED + GI : D : 100% (_

Facility inspected by Illinois EPA, Champaign Regional Office & Vermilion County Health Department

Contacts

Owner Operator

Illinois Landfill Inc.**
P.O. Box 985

Illinois Landfill Inc.**
P.O. Box 985

Danville, IL 61834-0985
Contact: Ken Samet

217-283-6242

□ 217-283-6242

□ 217-283-6242

^{**}A subsidiary of Allied Waste Industries Inc., 6969 E. Mayo Boulevard, Scottsdale, AZ 85260, 480-627-2700. Regional Office: 13832 S. Kostner Ave., Crestwood, IL 60445, 708-824-3060.

County	Effingham
Municipality	Effingham
Location	1713 S. Willow St.
Location 2	217-342-3747
Hours of operation	MonSat.: 5 a.m 7 p.m.
Waste accepted	Municipal, nonhazardous special
Tipping fee	\$10.50 per cubic yard
Owner	Wendt Family Trust, Landfill 33 Ltd., R. Deibel**
Operator	Landfill 33 Ltd.

Facility Facts				
Identification number	0498100007			
Design capacity, cu.yds.	1,392,000			
Total permitted landfill area, acres	96.31			
Permitted disposal area, acres	40.6			
Highest permitted elevation, feet (msl)	644*			
Leachate monitoring stations	5			
Groundwater monitoring wells	21			
Methane collection system	None			
Years remaining, estimated by landfill	11			
Date/year to open Date/year to close	12-1981 - 2017			

Waste Received: 2003, 2004, 2005

	TOTAL WASTE ACCEPTED		OUT-OF-STATE WASTE ACCEPTED			
	gate cu. yds	tons	tons/day	gate cu/yds.	tons	% of total
2003	225,000	68,182	262	0	0	0
2004	256,139	77,618	299	0	0	0
2005	278,008	84,245	324	0	0	0
2003 State	e of Origin: Illinois only	2004 State of	f Origin: Illinois only	2005 State of C	Origin: Illinois only	

Remaining Capacities: Jan. 1, 2005 and Jan. 1, 2006						
2005 certified gate cu. yds. (tons) 3,280,000 (994,000)						
2006 certified gate cu. yds. (tons)	3,059,000	(927,000)				

Audits and Inspections				
Solid Waste Mgt. Fees paid in 2005 \$169,887				
Facility inspected by	Illinois EPA, Champaign Regional Office			

Contacts

Owner

Wendt Family Trust, Landfill 33 Ltd., R. Deibel** 1713 S. Willow St., P.O. Box 703

Effingham, IL 62401 Contact: Brian Hayes 217-342-3747 Operator

Landfill 33 Ltd.

1713 S. Willow St., P.O. Box 703

Effingham, IL 62401 Contact: Brian Hayes **2**17-342-3747

^{**}Mildred Wendt Estate, Landfill 33 Ltd., and Richard Deibel co-owners.

Livingston Landfill County Livingston Municipality Pontiac 14206 East 2100 North Road Location **Location** 815-844-3054 Mon.-Sat.: 5:30 a.m. - 6:30 p.m. Hours of operation Waste accepted Municipal, nonhazardous special Tipping fee \$33 per ton American Disposal Services of Illinois Inc.** Owner

American Disposal Services of Illinois Inc.

Operator

Facility Facts		
Identification number	1058210002	
Design capacity, cu.yds.	25,585,145	
Total permitted landfill area, acres	550	
Permitted disposal area, acres	254	
Highest permitted elevation, feet (msl)	785	
Leachate monitoring stations	36	
Groundwater monitoring wells	44	
Methane collection system	Gas-to-Energy operating; enclosed flare and blower system	
Years remaining, estimated by landfill	17	
Date/year to open Date/year to close	1978 - 2026*	

^{*}Operation of Cell D-6 was permitted on 12-30-03 with Mod. #42. Mod. #48 approved, on 10-8-04, a 48 acre horizontal expansion of Parcel ABC; a 159 acre horizontal expansion of Parcel D and a 75 foot increase in final height of Parcel D adding 50.5 million airspace cubic yards of capacity. Plan to reduce waste acceptance prior to 2023 to meet Host County Agreement that requires facility to be open until 2026.

TT 7 4	D . 1	2002	2004	2005
Waste	Received:	2003.	2004.	2005

				, ,		
	TOTAL	TOTAL WASTE ACCEPTED		OUT-OF-STATE WASTE ACCEPTED		EPTED
	gate cu. yds	tons	tons/day	gate cu/yds.	tons	% of total
2003	10,550,336	3,197,072	12,296	0	0	0
2004	7,547,607	2,287,154	8,797	0	0	0
2005	6,667,994	2,020,604	7,772	0	0	0
2003 Stat	e of Origin: Illinois or	nly 2004 State of	f Origin: Illinois only	v 2005 State of C	Origin: Illinois only	

Remaining Capacities: Jan. 1, 2005 and Jan. 1, 2006 2005 certified gate cu. yds. (tons) 119,986,000 (36,359,000) 2006 certified gate cu. yds. (tons) 113,762,000 (34,473,000)

Audits and Inspections				
Solid Waste Mgt. Fees paid in 2005 \$3,882,913				
Facility inspected by	Illinois EPA, Champaign Regional Office			

Contacts

Owner Operator

American Disposal Services of Illinois Inc.**
13701 S. Kostner Ave.
Crestwood, IL 60445
Contact: M. Khalid Umer

2 708-385-8252 Ext. 112

American Disposal Services of Illinois Inc. 14206 East 2100 North Road, P.O. Box 646

Pontiac, IL 61764 Contact: Paul Beezhold \$\mathbb{B}\$ 815-844-3054

^{**}A subsidiary of Allied Waste Industries Inc., 6969 E. Mayo Boulevard, Scottsdale, AZ 85260, 480-627-2700.

Onyx Valley View Landfill Inc.

County	Macon
Municipality	Decatur
Location	1363 Bear Road
Location 2	217-963-2976
Hours of operation	MonSat.: 6 a.m 6 p.m.
Waste accepted	Municipal, nonhazardous special
Tipping fee	\$33.34 per ton
Owner	Onyx Valley View Landfill Inc.**
Operator	Onyx Valley View Landfill Inc.**

Facility Facts

i welley I weep		
Identification number	1158040008	
Design capacity, cu.yds.	3,491,540	
Total permitted landfill area, acres	234	
Permitted disposal area, acres	64.1	
Highest permitted elevation, feet (msl)	705	
Leachate monitoring stations	8*	
Groundwater monitoring wells	45	
Methane collection system	Gas-to-Energy (non operational), flares	
Years remaining, estimated by landfill	6	
Date/year to open Date/year to close	1978 - 2011	
*Mod #20 iggred on 0.20 02 approved the expansion of a law	dfil are autrentian quatem and installation of the initial nortion of	

^{*}Mod. #28, issued on 8-28-03, approved the expansion of a landfill gas extraction system and installation of the initial portion of a leachate re-circulation system. Mod. #41 approved a waste disposal in Area 4B, Section IV (5.3 acres) on 4-18-05.

Waste Received: 2003, 2004, 2005

				, ,		
	TOTAL WASTE ACCEPTED		OUT-OF-STATE WASTE ACCEPTED			
	gate cu. yds	tons	tons/day	gate cu/yds.	tons	% of total
2003	591,235	179,162	689	9	3	< 1
2004	740,857	224,502	863	5	2	< 1
2005	562,777	170,538	656	0	0	0
2003 State	of Origin: Illinois, In	diana 2004 Stat	te of Origin: Illino	is, Indiana 2005 St	ate of Origin: Illi	nois only

Remaining Canacities: Jan. 1, 2005 and Jan. 1, 2006

Remaining Capacities.	van. 1, 2005 and van. 1, 2000		
2005 certified gate cu. yds. (tons)	3,831,000	(1,161,000)	
2006 certified gate cu. yds. (tons)	3,165,000	(959,000)	

Audits and Inspections

Solid Waste Mat	Fees paid in 2005	\$271.502
SOHU WASLE WIEL.	rees Daid III 2005	DZ / L.DUZ

Facility inspected by Illinois EPA, Champaign Regional Office & Macon County Solid Waste Management Department

Onyx Valley View Landfill Inc.**

1363 Bear Road

Contacts

Owner Operator

Onyx Valley View Landfill Inc.** 1363 Bear Road Decatur, IL 62522 Contact: Troy Ward

Decatur, IL 62522 Contact: Troy Ward **2**17-963-2976 **2**17-963-2976

^{**}An affiliate of Onyx Waste Services, 125 S. 84th St., Suite 200, Milwaukee, WI 53214, 414-479-7800 and a subsidiary of Onyx North America, 1605 Main St., Ste. 904, Sarasota, FL 34236, 941-953-9111 and Veolia Environnement, France.

Streator Area Landfill #3 (Active, now inactive)

County	Livingston
Municipality	Streator
Location	2111 Coalville Road
Location 2	815-672-0097
Hours of operation	MonSat.: 6 a.m 5 p.m.
Waste accepted	Municipal, nonhazardous special
Tipping fee	\$37.50 per ton
Owner	Streator Area Landfill Inc.**
Operator	Streator Area Landfill Inc.**

Facility Facts

racinty racts		
Identification number	1054900003	
Design capacity, cu.yds.	2,352,723	
Total permitted landfill area, acres	42.3	
Permitted disposal area, acres	20.4	
Highest permitted elevation, feet (msl)	657*	
Leachate monitoring stations	7	
Groundwater monitoring wells	20	
Methane collection system	Gas-to-Energy	
Years remaining, estimated by landfill	2.9	
Date/year to open Date/year to close	1995 - 2008*	
*D ''.C 1 11 (1 1 1 1	11111 1 400 000 1 1 1 1 1 1 1 1 1 1 1	

^{*}Permit for a vertical expansion to allow for the disposal of an additional 480,000 in-place cu. yds. and permit renewal for another five years approved on 6-4-03 with Mod. #28. Application under review, (Log #2005-081) requests horizontal expansion (4.7 million cu. yds. of airspace). Site became inactive as of 4-9-05 as the operator makes preparations for future waste acceptance.

Waste Received: 2003, 2004, 2005

	TOTAL	TOTAL WASTE ACCEPTED		OUT-OF-ST	OUT-OF-STATE WASTE ACCEPTED	
	gate cu. yds	tons	tons/day	gate cu/yds.	tons	% of total
2003	369,803	112,062	431	5,393	1,634	1
2004	554,032	167,888	646	2,645	802	< 1
2005	67,663	20,504	79	53	16	< 1
2003 State	e of Origin: Illinois, Ir	diana, Minnesota	2004 State of Or	rigin: Illinois, Indiana	, Wisconsin	2005 State of Origin:
Illinois, Ir	ndiana					

Remaining Capacities: Jan. 1, 2005 and Jan. 1, 2006		
2005 certified gate cu. yds. (tons)	239,000	(72,000)
2006 certified gate cu. yds. (tons)	199,000	(60,000)

Audits and Inspections Solid Waste Mgt. Fees paid in 2005 \$37,040 Facility inspected by Illinois EPA, Champaign Regional Office

Contacts

Owner Operator

Streator Area Landfill Inc.**
13701 S. Kostner Ave.
Crestwood, IL 60445
Contact: M. Khalid Umer

2111 Coalville Road, P.O. Box 755 Streator, IL 61364 Contact: Mark L. Kohrt \$\mathbb{\textit{8}} 815-672-0097

2 708-385-8252

**A subsidiary of Allied Waste Industries Inc., 6969 E. Mayo Boulevard, Scottsdale, AZ 85260, 480-627-2700.

Streator Area Landfill Inc.**

American Disposal Services of Bloomington Transfer Stn. (Active)

County	McLean
Municipality	Bloomington
Location	Rural Route 9 West
Location T	309-828-4214
Hours of operation	MonFri.: 7:30 a.m 3:30 p.m.; Sat.: 7:30 a.m 11:30 p.m.
Waste accepted	Municipal, recyclables, medical waste
Tipping fee	N/A
Owner	American Disposal Services of Illinois Inc.**
Operator	American Disposal Services of Illinois Inc.

Facility Facts

Identification number	1138040002
Opened, year	1978
Facility acreage	7

Waste Received: 2003, 2004, 2005

	Tons per year	Tons per day (average)
2003	0	0
2004 2005	0	0
2005	0	0

Tons per year and average tons per day are unknown.

Inspections

Facility inspected by Illinois EPA, Champaign Regional Office

Contacts

Owner Operator

American Disposal Services of Illinois Inc.**

Rich DeYoung

745 McClintock Dr., Suite 230

Burr Ridge, IL 60521

708-449-1250

American Disposal Services of Illinois Inc.

Rich Kogler

2112 W. Washington

Bloomington, IL 61704

309-828-3383

^{**}A subsidiary of Allied Waste Industries Inc., 6969 E. Mayo Boulevard, Scottsdale, AZ 85260, 480-627-2700. Regional Office: 13832 S. Kostner Ave., Crestwood, IL 60445, 708-824-3060.

Bloomington Bulk Transfer Station (Active)		
County	McLean	
Municipality	Bloomington	
Location	401 S. East St.	
Location T	309-434-4220	
Hours of operation	MonFri.: 7 a.m 3 p.m.	
Waste accepted	White goods, scrap metal, furniture, C & D debris and	
	landscape waste*	
Tipping fee	N/A	
Owner	City of Bloomington, Public Service Department	
Operator	City of Bloomington, Public Service Department	

*All waste collected was handled by American Disposal Services of Bloomington Transfer Station

Facility Facts

Identification number	1130200073
Opened, year	1997
Facility acreage	<1

Waste Received: 2003, 2004, 2005

	Tons per year	Tons per day (average)
2003	0	0
2004 2005	0	0
2005	0	0

Tons per year and average tons per day are unknown.

Inspections

Facility inspected by Illinois EPA, Champaign Regional Office

Brian Brakebill

Contacts

Owner Operator

City of Bloomington, Public Service Department Brian Brakebill 401 S. East St. Bloomington, IL 61701

2 309-434-2220

401 S. East St. Bloomington, IL 61701 **2** 309-434-2220

City of Bloomington, Public Service Department

Central Waste Services & Recycling Facility (Active)

County	Champaign
Municipality	Urbana
Location	921 W. Saline Ct.
Location T	N/A
Hours of operation	MonSat.: midnight to 10 p.m.
Waste accepted	Municipal, recyclables*
Tipping fee	N/A
Owner	Allied Waste Transportation Inc.**
Operator	Allied Waste Transportation Inc.**
43.5 1 1 11 1 1500 1	

^{*}Maximum volume shall not exceed 500 tons per day.

Facility Facts

Identification number	0191055163
Opened, year	2003*
Facility acreage	11.367
4D 10 10 10 10 10 10 10 10 10 10 10 10 10	

^{*}Permitted to operate on 12-17-03.

Waste Received: 2003, 2004, 2005

	Tons per year	Tons per day (average)
2003	2,056	89
2004	90,150	335
2005	96,978	300

Inspections

Facility inspected by Illinois EPA, Champaign Regional Office

Contacts

Owner Opera	ator

Allied Waste Transportation Inc.**

P.O. Box 985

Danville, IL 61834

217-367-2278

Allied Waste Transportation Inc.**

P.O. Box 985

Danville, IL 61834

217-367-2278

^{**}A subsidiary of Allied Waste Industries Inc., 6969 E. Mayo Boulevard, Scottsdale, AZ 85260, 480-627-2700. Regional Office: 13832 S. Kostner Ave., Crestwood, IL 60445, 708-824-3060.

Effingham County Transfer Station (New) Effingham County Municipality Mason 2184 N. 300 St. (Co. Rt. 25) Location Location **2** 618-483-3563 Hours of operation Mon.-Fri.: 5 a.m. to 5 p.m.; Sat.: 7 a.m. - 11 a.m. Municipal, recyclables (paper, cardboard, metals, aluminum, Waste accepted plastic)* Tipping fee N/A Owner Sutter Sanitation Service Inc. Operator Sutter Sanitation Service Inc. *Maximum waste acceptance: 800 cu. yds. per day **Facility Facts Identification number** 0490305004 Opened, year 2005* Facility acreage 3.234 *Permitted to operate, 11-10-05.

Waste	Received:	2003.	2004.	2005

	Tons per year	Tons per day (average)
2003	0	0
2004	0	0
2005	0	0
Was not aske	ed to report	

Inspections

Facility inspected by Illinois EPA, Champaign Regional Office

Contacts Operator

Owner

Sutter Sanitation Service Inc.	Sutter Sanitation Service Inc.
Tracy Sutter	Tracy Sutter
105 E. Main, P.O. Box 569	105 E. Main, P.O. Box 569
Shumway, IL 62461	Shumway, IL 62461
217-868-2734	2 17-868-2734

Macon County Composting Facility (LSW Transfer Station) (Active)

County	Macon
Municipality	Decatur
Location	4225 N. Bearsdale Road
Location T	217-424-1626
Hours of operation	MonFri.: 7:30 a.m 4:30 p.m.
Waste accepted	Landscape waste only
Tipping fee	N/A
Owner	Edward Larry Garver, Jr.
Operator	Evans Recycling Inc.

Facility Facts

Identification number	1150150066
Opened, year	2003*
Facility acreage	2

*Permit to operate issued 12-12-03.

Waste Received: 2003, 2004, 2005

	Tons per year	Tons per day (average)
2003	0	0
2004	0	0
2005	0	0

Tons per year and average tons per day are unknown.

Inspections

Facility inspected byIllinois EPA, Champaign Regional Office & Macon County Solid Waste Management Department

Contacts

Owner Operator

Edward Larry Garver, Jr. 3455 N. Bearsdale Road Decatur, IL 62526 217-428-1039

Evans Recycling Inc.
Rex D. Evans
1868 Midway Road
Murrayville, IL 62668
217-882-2081

Monticello Transfer Station (Active)

County	Piatt
Municipality	Monticello
Location	904 Allerton Road
Location 2	N/A
Hours of operation	Limited*
Waste accepted	Municipal
Tipping fee	\$0
Owner	City of Monticello
Operator	City of Monticello

^{*}Open two weeks each year for clean-up days: one week in the fall and one week in the spring.

Facility Facts

Identification number	1478040003
Opened, year	1984
Facility acreage	1.8

Waste Received: 2003, 2004, 2005

	Tons per year	Tons per day (average)
2003	1,400	0
2004	1,400	0
2005	1,400	0

Inspections

Facility inspected by Illinois EPA, Champaign Regional Office

City of Monticello

Contacts

Owner Operator

City of Monticello
Floyd L. Allsop
210 N. Hamilton, P.O. Box 437
Monticello, IL 61856
217-762-2583

Floyd L. Allsop 210 N. Hamilton, P.O. Box 437 Monticello, IL 61856 ■ 217-762-2583

Paris Transfer Station (Active)

County	Edgar
Municipality	Paris
Location	Two miles west on Springfield Road
Location T	217-463-9220
Hours of operation	MonFri.: 9 a.m 4 p.m.
Waste accepted	Municipal
Tipping fee	N/A
Owner	City of Paris, City Hall
Operator	Ingrum Waste Disposal**

Facility Facts

Identification number	0458080003
Opened, year	1979
Facility acreage	2

Waste Received: 2003, 2004, 2005

	Tons per year	Tons per day (average)
2003	0	0
2004	0	0
2005	0	0

Tons per year and average tons per day are unknown.

Inspections

Facility inspected by Illinois EPA, Champaign Regional Office

Contacts

Owner Operate	or
---------------	----

City of Paris, City Hall Ingrum Waste Disposal**
Craig Smith Scott Ingrum

City Building 501 Grandview Ave., P.O. Box 1088 Paris, IL 61944 Paris, IL 61944

 Paris, IL 61944
 Paris, IL 61944

 ☎ 217-465-7601
 ☎ 217-465-3335

^{**}A subsidiary of Allied Waste Industries Inc., 6969 E. Mayo Boulevard, Scottsdale, AZ 85260, 480-627-2700. Regional Office: 13832 S. Kostner Ave., Crestwood, IL 60445, 708-824-3060.

Shelby
Shelbyville
West Route 16
217-744-5625
MonFri.: 5:30 a.m 3 p.m.; Sat.: 5:30 a.m noon
Municipal
N/A
Shelbyville Disposal Service Inc.
Shelbyville Disposal Service Inc.

Facility Facts

Identification number	1738170003
Opened, year	1984
Facility acreage	1

Waste Received: 2003, 2004, 2005

	Tons per year	Tons per day (average)
2003	0	0
2004	0	0
2005	0	0

Tons per year and average tons per day are unknown.

Inspections

Facility inspected by Illinois EPA, Champaign Regional Office

Contacts

Owner

Shelbyville Disposal Service Inc. Marsha L. Grubb West Route 16, P.O. Box 143 Shelbyville, IL 62565 ☎ 217-774-5625

Operator

Shelbyville Disposal Service Inc. Marsha L. Grubb
West Route 16, P.O. Box 143
Shelbyville, IL 62565

217-774-5625

Waste Transfer	& Material Recovery	y Facility ((Active)
vv aste i i anstei		, i aciiic, i	

County	Champaign
Municipality	Champaign
Location	10 E. St. Mary's Road
Location T	217-244-7283
Hours of operation	MonFri.: 5 a.m midnight
Waste accepted	Recyclables & waste from University only*
Tipping fee	\$19.05/ton
Owner	University of Illinois; Physical Plant Services Bldg.
Operator	University of Illinois; Waste Transfer & MRF
43.5	-

*Maximum waste acceptance: 75 tons per day

Facility Facts

Identification number	0190105219
Opened, year	1996
Facility acreage	2.2

Waste Received: 2003, 2004, 2005

	Tons per year	Tons per day (average)
2003	8,000	31
2004 2005	8,000	31
2005	8,000	31

Inspections

Facility inspected by Illinois EPA, Champaign Regional Office

Contacts

Owner	Operator
Owner	Operator

University of Illinois; Physical Plant Services Bldg.

Tim Hoss

1501 S. Oak St.

Champaign, IL 61820

217-244-7283

University of Illinois; Waste Transfer & MRF

Tim Hoss

1501 S. Oak St.

Champaign, IL 61820

217-244-7283

Brickyard Disposal & Recycling Compost Facility (Active) Vermilion County Danville Municipality Location 601 E. Brickvard Road 217-443-3128 Location **2** Mon.-Fri.: 7 a.m. - 6 p.m.; Sat.: 7 a.m. - noon Hours of operation Grass, leaves, brush Waste Accepted Brickyard Disposal & Recycling Inc.** Owner Operator City of Danville City of Danville leases this property from the landfill and operates the compost site. **Facility Facts Identification number** 1838040029 Date/Year Open - Date/Year Closed 6-1-90 -**Permit Expires** 4-1-11* **Facility Inspected By** Illinois EPA, Champaign Regional Office & Vermilion County Health Department *Permit renewed on 5-18-06 for five more years. Landscape Waste Received (cu. yds): 2003, 2004 & 2005 Grass Leaves **Brush** cu. yds. cu. yds. cu. yds. 2,170 2,659 2003 1,100 2004 1.690 3.450 15.415 2005 2,541 2.698 2,653 Total Landscape Waste Received (tons): 2003, 2004 & 2005 2003 tons per year 1,565 2004 tons per year 3,678 2005 tons per year 1,954 2005 Amounts Used/Sold (cubic yards) Composted Chipped/Shredded **Land Reclamation** 0 0 **Daily Landfill Cover** Final Landfill Cover 0 0 Landscaping 1,927 429 **Land Application at Agronomic Rates** 0 0 0 0 Other **TOTAL** 1,927 429 **Contacts** Owner Operator Brickyard Disposal & Recycling Inc.** City of Danville Ken Samet Carl Carpenter

**A subsidiary of Allied Waste Industries Inc., 6969 E. Mayo Boulevard, Scottsdale, AZ 85260, 480-627-2700. Regional Office: 13832 S. Kostner Ave., Crestwood, IL 60445, 708-824-3060.

601 E. Brickyard Road, P.O. Box 985

Danville, IL 61834-0985

217-442-8139

17 W. Main St.

Danville, IL 61832

217-431-2287

Decatur Compost Inc. (Active)	. Magan	
Count Municipalit	<i>u</i>	
Location		
Location T		
Hours of operation		m.
Waste Accepted		
Owne	r Decatur Compost Inc.	-
Operato	r Decatur Compost Inc.	
Maximum amount accepted 10,000 cu. yds. per year.		
Fa	cility Facts	
Identification numbe	r 1150155553	
Date/Year Open - Date/Year Close	d 4-5-04 -	
Permit Expire		
		Designal Office & Mason Country
Facility Inspected B	y Illinois EPA, Champaign Solid Waste Managemen	Regional Office & Macon County
Opened, 4-5-04	Sond Waste Managemen	t. Department
	1(1-). 2002 200	4 8 2005
Landscape Waste Recei	Leaves	Brush
Grass cu. yds.	cu. yds.	Brusn cu. yds.
0003 0	()	0
0004 6,553	*	
•	2,251	3,662
0,005 2,390	539	591
2,390	539	591
2,390 Total Landscape Waste R	539 Received (tons): 2003, 20	591 04 & 2005
Total Landscape Waste R 2003 tons per yea	539 Received (tons): 2003, 20 r	591 04 & 2005 0
Total Landscape Waste R 2003 tons per yea 2004 tons per yea	539 Received (tons): 2003, 20 r r 2,	591 04 & 2005 0 965
Total Landscape Waste R 2003 tons per yea	539 Received (tons): 2003, 20 r r 2,	591 04 & 2005 0
Total Landscape Waste R 2003 tons per yea 2004 tons per yea 2005 tons per yea	539 Received (tons): 2003, 20 r r r 2,	591 04 & 2005 0 965
Total Landscape Waste R 2003 tons per yea 2004 tons per yea 2005 tons per yea	539 Received (tons): 2003, 20 r r	591 04 & 2005 0 965 810
Total Landscape Waste R 2003 tons per yea 2004 tons per yea 2005 tons per yea	539 Received (tons): 2003, 20 r r r 2,	591 04 & 2005 0 965
Total Landscape Waste R 2003 tons per yea 2004 tons per yea 2005 tons per yea	539 Received (tons): 2003, 20 r r	591 04 & 2005 0 965 810
Total Landscape Waste R 2003 tons per yea 2004 tons per yea 2005 tons per yea 2005 Amounts	539 Received (tons): 2003, 20 r r r 2, r 9, Used/Sold (cubic yards) Composted	591 04 & 2005 0 965 810 Chipped/Shredded
Total Landscape Waste R 2003 tons per yea 2004 tons per yea 2005 tons per yea 2005 Amounts Land Reclamation Daily Landfill Cover	539 Received (tons): 2003, 20 r r	591 04 & 2005 0 965 810 Chipped/Shredded 0
Total Landscape Waste R 2003 tons per yea 2004 tons per yea 2005 tons per yea 2005 Amounts Land Reclamation Daily Landfill Cover Final Landfill Cover	539 Received (tons): 2003, 20 r r	04 & 2005 0 965 810 Chipped/Shredded 0 0
Total Landscape Waste R 2003 tons per yea 2004 tons per yea 2005 tons per yea 2005 Amounts Land Reclamation Daily Landfill Cover Final Landfill Cover Landscaping	539 Received (tons): 2003, 20 r r	591 04 & 2005 0 965 810 Chipped/Shredded 0 0 0 735
Total Landscape Waste R 2003 tons per yea 2004 tons per yea 2005 tons per yea 2005 Amounts Land Reclamation Daily Landfill Cover Final Landfill Cover Landscaping Land Application at Agronomic Rates	539 Received (tons): 2003, 20 r r r	591 04 & 2005 0 965 810 Chipped/Shredded 0 0 0 735
Total Landscape Waste R 2003 tons per yea 2004 tons per yea 2005 tons per yea 2005 Amounts Land Reclamation Daily Landfill Cover Final Landfill Cover Landscaping Land Application at Agronomic Rates Other	539 Received (tons): 2003, 20 r r	591 04 & 2005 0 965 810 Chipped/Shredded 0 0 735 0 0
Total Landscape Waste R 2003 tons per yea 2004 tons per yea 2005 tons per yea 2005 Amounts Land Reclamation Daily Landfill Cover Final Landfill Cover Landscaping Land Application at Agronomic Rates	539 Received (tons): 2003, 20 r r r	591 04 & 2005 0 965 810 Chipped/Shredded 0 0 0 735
Total Landscape Waste R 2003 tons per yea 2004 tons per yea 2005 tons per yea 2005 Amounts Land Reclamation Daily Landfill Cover Final Landfill Cover Landscaping Land Application at Agronomic Rates Other	539 Received (tons): 2003, 20 r r	591 04 & 2005 0 965 810 Chipped/Shredded 0 0 735 0 0
Total Landscape Waste R 2003 tons per yea 2004 tons per yea 2005 tons per yea 2005 Amounts Land Reclamation Daily Landfill Cover Final Landfill Cover Landscaping Land Application at Agronomic Rates Other TOTAL	539 Received (tons): 2003, 20 r r	591 04 & 2005 0 965 810 Chipped/Shredded 0 0 735 0 0
Total Landscape Waste R 2003 tons per yea 2004 tons per yea 2005 tons per yea 2005 Amounts Land Reclamation Daily Landfill Cover Final Landfill Cover Landscaping Land Application at Agronomic Rates Other TOTAL	539 Received (tons): 2003, 20 r r r	591 04 & 2005 0 965 810 Chipped/Shredded 0 0 0 735 0 0
Total Landscape Waste R 2003 tons per yea 2004 tons per yea 2005 tons per yea 2005 Amounts Land Reclamation Daily Landfill Cover Final Landfill Cover Landscaping Land Application at Agronomic Rates Other TOTAL	539 Received (tons): 2003, 20 r r	591 04 & 2005 0 965 810 Chipped/Shredded 0 0 735 0 0
Total Landscape Waste R 2003 tons per yea 2004 tons per yea 2005 tons per yea 2005 Amounts Land Reclamation Daily Landfill Cover Final Landfill Cover Landscaping Land Application at Agronomic Rates Other TOTAL Dwner Decatur Compost Inc.	539 Received (tons): 2003, 20 r r	591 04 & 2005 0 965 810 Chipped/Shredded 0 0 735 0 0
Total Landscape Waste R 2003 tons per yea 2004 tons per yea 2005 tons per yea 2005 Amounts Land Reclamation Daily Landfill Cover Final Landfill Cover Landscaping Land Application at Agronomic Rates Other TOTAL Dwner Decatur Compost Inc. Don Roderick	539 Received (tons): 2003, 20 r r	591 04 & 2005 0 965 810 Chipped/Shredded 0 0 735 0 0
Total Landscape Waste R 2003 tons per yea 2004 tons per yea 2005 tons per yea 2005 Amounts Land Reclamation Daily Landfill Cover Final Landfill Cover Landscaping Land Application at Agronomic Rates Other TOTAL Dwner Decatur Compost Inc.	539 Received (tons): 2003, 20 r r	591 04 & 2005 0 965 810 Chipped/Shredded 0 0 735 0 0

	Coun	ty Macon	
	Municipali		
	Location		
	Location 9		20
	Hours of operation Waste Acceptor		30 p.m.
	Own		
	Operate	•	
*Maximum am	ounts accepted 55,300 cu. yds. per year.	, ,	
	F	acility Facts	
	Identification numb	er 1150150066	
	Date/Year Open - Date/Year Close	ed 6-15-90 -	
	Permit Expir	es 11-1-08*	
	Facility Inspected I	By Illinois EPA, Champaign Solid Waste Management	Regional Office & Macon County . Department
*Permit renewe	ed for five more years on 12-12-03.	-	
	Landscape Waste Rece	ived (cu. yds): 2003, 2004	& 2005
	Grass	Leaves	Brush
2002	cu. yds.	cu. yds.	cu. yds.
2003	11,295	15,050	9,783
2004 2005	4,315 5,481	11,322 9,881	6,797 5,694
	2003 tons per yes 2004 tons per yes		280
	2005 tons per year	ar 6,0	083
Wood shing 7 (
wood chips 7,0	975.5 cu. yds.		
wood emps 7,0	•	Used/Sold (cubic yards)	
wood emps 7,0	2005 Amounts	Composted	Chipped/Shredded
wood emps 7,0	2005 Amounts Land Reclamation	` '	Chipped/Shredded
wood emps 7,0	2005 Amounts	Composted	
wood emps 7,0	2005 Amounts Land Reclamation	Composted 0	0
wood emps 7,0	2005 Amounts Land Reclamation Daily Landfill Cover	Composted 0 0	0 11,704
	2005 Amounts Land Reclamation Daily Landfill Cover Final Landfill Cover	Composted 0 0 0	0 11,704 0
	Land Reclamation Daily Landfill Cover Final Landfill Cover Landscaping	Composted 0 0 0 0 0	0 11,704 0 1,200
	Land Reclamation Daily Landfill Cover Final Landfill Cover Landscaping cation at Agronomic Rates	Composted 0 0 0 0 0 0 0	0 11,704 0 1,200
	Land Reclamation Daily Landfill Cover Final Landfill Cover Landscaping cation at Agronomic Rates Other TOTAL	Composted 0 0 0 0 0 0 0 0 0	0 11,704 0 1,200 0 1,190
Land Appli	Land Reclamation Daily Landfill Cover Final Landfill Cover Landscaping cation at Agronomic Rates Other TOTAL	Composted 0 0 0 0 0 0 0 0 0	0 11,704 0 1,200 0 1,190
Land Appli Other: Livesto	Land Reclamation Daily Landfill Cover Final Landfill Cover Landscaping cation at Agronomic Rates Other TOTAL	Composted 0 0 0 0 0 0 0 0 0 0 0	0 11,704 0 1,200 0 1,190
Land Appli Other: Livesto Owner	Land Reclamation Daily Landfill Cover Final Landfill Cover Landscaping cation at Agronomic Rates Other TOTAL ck bedding	Composted 0 0 0 0 0 0 0 0 0 Contacts Operator	0 11,704 0 1,200 0 1,190
Land Appli Other: Livesto Owner Edward Larry	Land Reclamation Daily Landfill Cover Final Landfill Cover Landscaping cation at Agronomic Rates Other TOTAL ck bedding	Composted 0 0 0 0 0 0 0 0 Contacts	0 11,704 0 1,200 0 1,190
Land Appli	Land Reclamation Daily Landfill Cover Final Landfill Cover Landscaping cation at Agronomic Rates Other TOTAL ck bedding Garver, Jr. dale Road 2526	Composted 0 0 0 0 0 0 0 0 0 Contacts Operator Evans Recycling Inc.**	0 11,704 0 1,200 0 1,190

Co	unty Champaign		
Municipa			
Loca		•	
Location			
Hours of opera			
Waste Acce			
Oyer		City of Urbana, Public Works Dept. City of Urbana, Public Works Dept.	
Maximum amounts accepted 100,000 cu. yds. per year	·	works Dept.	
	Facility Facts		
Identification nun			
Date/Year Open - Date/Year Clo			
Permit Exp			
Facility Inspected		n Regional Office	
Landscape Waste Rec	ceived (cu. yds): 2003, 200	04 & 2005	
Grass	Leaves	Brush	
cu. yds.	cu. yds.	cu. yds.	
2003 1,180	37,160	10,267	
2004 966	37,261	0	
3,799	39,853	9,708	
Clean brush & 50 percent mixed material is processed in	nto wood mulch using a tub grinde	er.	
Total Landscape Waste	e Received (tons): 2003, 20	004 & 2005	
2003 tons per	year 10),985	
2004 tons per	year 11	11,029	
2005 tons per	year 12	2,404	
2005 Amoun	nts Used/Sold (cubic yards)		
	Composted	Chipped/Shredded	
Land Reclamation	0	0	
Daily Landfill Cover	800	300	
Final Landfill Cover	0	0	
Landscaping	1,888	5,130	
Land Application at Agronomic Rates	0	0	
Other	300	0	
TOTAL	2,988	5,430	
Other: on-site re-vegetation efforts at landfill.			
Other: on-site re-vegetation efforts at landfill.	Contacts		
Other: on-site re-vegetation efforts at landfill. Owner	Contacts Operator		
Owner	Operator	/orks Dept.	
		/orks Dept.	
Owner City of Urbana, Public Works Dept.	Operator City of Urbana, Public W	orks Dept.	
Owner City of Urbana, Public Works Dept. Michael J. Brunk	Operator City of Urbana, Public W Michael J. Brunk		

Region Five: West Central Illinois

Landfills Transfer Stations Compost Facilities



Illinois EPA's float won the "Director's Award for Best Non-Commercial Entry" in the Illinois State Fair opening Twilight Parade on August 10, 2006. The race car was constructed primarily by students in the Governor's Environmental Corps from aluminum cans, plastic containers and other recyclable items. It was also on display at the DuQuoin State Fair.

ASTE LANDFILLED IN WEST CENTRAL ILLINOIS (REGION Five) during 2005 amounted to only 4.2 percent of the state's total, the lowest in the state. Nevertheless, the landfills serve their purposes locally.

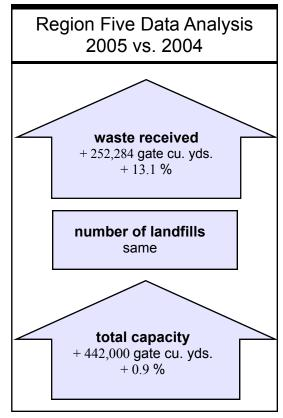
Region Five's five active landfills accepted almost 2.2 million gate cubic yards of waste during 2005. This volume differed slightly from 2004's total waste landfilled by adding 13.1 percent, or an increase of 252,284 gate cubic yards.

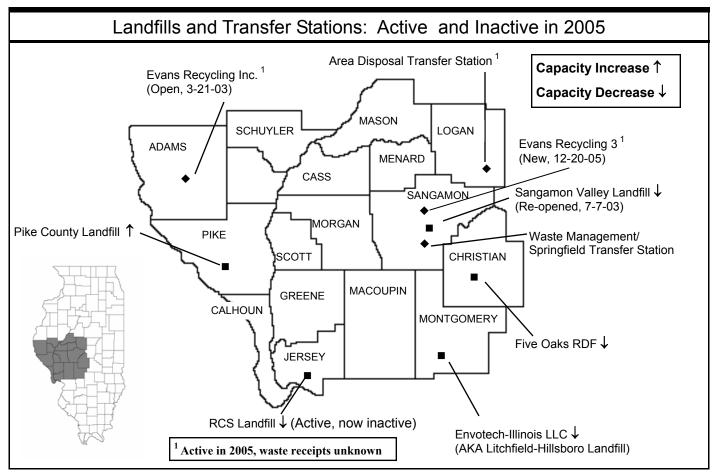
Landfill life exceeds statewide average

As a region, West Central Illinois has the third most landfill life remaining: 23 years; Southern Illinois (Region 7) at 51 years and Region Three (Peoria/Quad Cities) at 46 years have more years of landfill life remaining. On the low end, Chicago Metropolitan Area (Region 2) has 11 years remaining. The whole state has 19 years of landfill capacity left.

The region's capacity increased by 442,000 gate cubic yards as reported on Jan. 1, 2006, just a 0.9 percent increase from the previous year.

Five Oaks Recycling and Disposal Facility, Taylorville, is ranked ninth in terms of capacity remaining at Illinois landfills as of Jan. 1, 2006, with 29.2 million gate cubic yards of capacity remaining.





Region Five Solid Waste Statistics

Counties 17
Area (square miles) 9,408
Population (est.) 563,134

Landfill life expectancy
Years remaining 23*

Landfills
Active in 2005 5
Became inactive in 2006 1

Transfer Stations
Active in 2005 4
New in 2005 1

Compost facilities
Active in 2005 1

RCS Inc. Landfill became Inactive in 2006

Date	Action

4-28-06 Ceased accepting

waste

6-1-06 Intermediate cover

applied

Sangamon Valley Landfill re-opened in July 2003

Sangamon Valley Landfill re-opened in the latter part of 2003, under its new operators. Sangamon Valley Landfill's owners reactivated a site that had been inactive since 1995 (with Illinois EPA's approval) on July 7, 2003, when the operators opened Cell 1A, Area II. New areas have been built since then: Cell 1B, on Aug. 9, 2004; Cell 2A on May 26, 2005 and Cell 2B on Aug. 12, 2005.

New cells open at three other landfills

Cell 7, Phase 2B (4.1 acres) opened at Envotech-Illinois LLC, Litchfield, on Dec. 22, 2003. On Jan. 16, 2004, Pike County Landfill received a permit to operate Phases 10 and 11A, adding 5.2 acres to their permitted disposal area. On Jan. 25, 2005, RCS Inc. Landfill, Jerseyville, opened Cell #2 (side slope) and Cell #3A, adding 3.5 acres to their operating disposal area. A year later though the operators ceased accepting waste at this landfill and moved staff to their landfill in Roxana.

Three counties have delegation agreements

The Illinois EPA has delegated inspection authority to the Christian County Solid Waste Management Department, Montgomery County Coordinated Services Office and Sangamon County Department of Public Health.

Delegation agreements authorize these agencies to conduct many of the duties that would otherwise have to be performed by the Illinois EPA's Springfield field office: investigating and enforcing suspected violations of land pollution laws and reports of open dumping, and inspecting landfills, transfer stations and compost facilities permitted through the Agency's Bureau of Land.

Landfills: Waste Accepted 2005; Remaining Capacities Jan. 1, 2006

			Was	Wastes		Capacity		Close
	Municipality	County	Cu. Yds.	Rank ¹	Cu. Yds.	Rank ²	Acres	Year
Envotech-Illinois LLC *	Litchfield	Montgomery	377,953	27	3,847,000	33	62	2015
Five Oaks RDF	Taylorville	Christian	769,435	19	29,245,000	9	175	2044
Pike County Landfill *	Baylis	Pike	364,041	28	6,846,000	28	69	2025
RCS Inc. Landfill 3	Jerseyville	Jersey	132,436	42	2,749,000	38	23.6	2026
Sangamon Valley Landfill 4	Springfield	Sangamon	533,741	24	8,400,000	24	74.42	2022
Totals			2,177,606		51,087,000			

^{*} Two landfills accepted out-of-state waste during 2004 from Iowa and Missouri totaling 115,443 gate cubic yards, or 5.3% of the region's total.

^{*}Total remaining capacity (from table below) divided by total waste accepted. Tells how long the region may be served by local landfills at current disposal rates, barring capacity adjustments, until capacity is depleted.

¹ Standing among 51 landfills that accepted waste during 2005.

² Standing among 51 landfills that reported capacity as of Jan. 1, 2006.

³ Ceased accepting waste temporarily on 4-28-06.

⁴ Re-opened, July 7, 2003.

(Inspections also include nonhazardous industrial waste landfills, or monofills, and landfills that closed prior to 2003; these facilities are not included in this report.)

Christian and Montgomery counties each have one active landfill. Sangamon County's landfill was re-activated in 2003.

Sangamon County has an active transfer station; Montgomery County and Christian County do not. Sangamon County also has an active compost facility.

Transfer station's activity in 2005 is largely from the capital city of Springfield

Only one of Region Five's four transfer stations voluntarily reported accepting municipal waste during 2005. This means that 153,450 tons of waste reported as being transferred tells only part of the story.

Evans Recycling Inc. operates landscape waste transfer operations in Quincy and Springfield. Quincy's site has been opened since Mar. 21, 2003 and Springfield's site, since Dec. 20, 2005.

Transfer Stations: Waste Handled 2005						
	Municipality	County	Tons			
Waste Mgt./Springfield	Springfield	Sangamon	153,450			
Area Disposal TS ¹	Lincoln	Logan	0			
Evans Recycling Inc. 1	Quincy	Adams	0			
Evans Recycling 3 ^{1 & 2} Springfield Sangamon						
Total 153,450						
¹ Active in 2005, waste receipts unknown. ² Permitted to develop and operate, 12-20-05.						

One compost site in the region receives landscape waste

Sixty gate tons of landscape wastes (an amount less than one percent of regional wastes landfilled) were processed through the region's only compost site active in 2005. Dirksen Parkway Compost Facility manages landscape waste generated from the State Capitol complex in downtown Springfield. Its permit was renewed on Sept. 8, 2005.

Quincy Compost Facility, Quincy, was certified closed on July 30, 2003.

Compost Facilities: Waste Accepted 2005						
	Municipality	County	Tons			
Dirksen Parkway Compost ¹ Springfield Sangamon 60						
Total 60						
¹ Permit renewed, 9-8-05.						

Questions and Complaints

Illinois EPA Region Five personnel investigate reports of suspected illegal waste disposal, and inspect the region's landfills, transfer stations and compost facilities, except in Christian, **Montgomery and Sangamon** counties, where joint responsibility has been delegated to local authorities.

Questions or complaints concerning pollution control facilities, open dumping or other incidents should be directed to the office having jurisdiction over the site:

Illinois EPA, Bureau of Land 4500 South Sixth Street Road Springfield, IL 62706 Phone: 217-786-6892

Fax: 217-786-6357

Christian County Solid Waste Management Department 214 W. Market St. Taylorville, IL 62568-2233

Phone: 217-287-2334 Fax: 217-287-7755

Montgomery County Coordinated Services

P.O. Box 122

Hillsboro, IL 62049-1137 Phone: 217-532-9577 Fax: 217-532-9585

Sangamon County Department of Public Health

2501 N. Dirksen Parkway **Springfield, IL 62702-1405** Phone: 217-535-3100

Fax: 217-535-3104

On-farm compost site near **Springfield**

Mr. Carroll Heissinger operates an on-farm land application site at 4140 E. State Route 29, between Springfield and Rochester. For more information, call 217-529-3531.

Municipal Waste Management Plans

The Solid Waste Planning and Recycling Act requires all Illinois counties and the City of Chicago to develop, adopt and implement 20-year municipal waste management plans.

Plans include programs and recommendations to achieve solid waste management goals, which typically include waste reduction, recycling, incineration and landfilling as program options.

The law requires each plan to include a program designed to recycle 15 percent of municipal waste by the end of the third year of the program and 25 percent of municipal waste by the end of the fifth year, depending upon the availability of markets.

Every five years, each plan must identify changes in planning areas, evaluate progress in plan implementation and, if necessary, revise plan recommendations and goals. The county also has the option of updating its solid waste generation rate. The plan is then submitted to the Illinois EPA for review and comment.

Five year plan updates have been adopted by Brown, Calhoun, Cass, Christian, Greene, Logan, Macoupin, Mason, Menard, Montgomery, Morgan, Pike, Sangamon, Schuyler and Scott counties.

Additionally, Christian, Jersey, Logan, Menard, Morgan and Sangamon counties completed their ten year plan updates.

Questions concerning these plans and their availability should be directed to the appropriate local administrators listed in Appendix K of this report.

Details concerning Region Five landfills, transfer stations and compost facilities follow on pages R5.5 through R5.14.

Multiple year recycling rates average 22.7 percent

Each year, Illinois EPA attempts to seek recycling and waste generation data from county recycling coordinators.

Four recycling coordinators (of 17 counties) in Region Five provided new data for 2005, a 23.5 percent response rate.

The multi-year average for the entire region, which includes recycling data from 1992 to 2005, is 22.7 percent. ◆

Municipal Waste Recycled **Estimated Waste Generated** Waste Recycled County **Population** Tons PCD **Tons Percent** Adams 68.277 74.763 6.0 19.438 26.0 Brown ¹ 6,345 2.965 2.6 90 3.0 Calhoun 5.084 2,879 3.1 36 1.3 Cass 1 13,223 7.245 1.6 3.0 117 Christian 35,372 22,212 3.4 10,081 45.4 14,573 10,904 Greene 4.1 168 1.5 Jersev 23.713 21.638 5.0 1.389 6.4 Logan 1 & 2 31,183 20,500 3.6 5,000 24.4 Macoupin 49,019 18,786 2.1 3,243 17.3 Mason 1 16.885 9.193 3.0 242 2.6 Menard³ 12,738 6,743 80 1.2 2.9 Montgomery 30,652 17,341 3.1 4,543 26.2 Morgan 36,616 28,734 4.3 8,103 28.2 Pike 1 17,287 9.709 3.1 293 3.0 Sangamon 188,951 206,603 6.0 53,357 25.8 Schuyler 1 7,625 4,217 2.7 3.0 112 Scott 1 5,591 3.192 3.1 85 2.7

467,624

4.6

106,377

22.7%⁴

563,134

Totals

¹ Has residential recycling ordinance.

² Has commercial recycling ordinance.

³ Six months of data provided.

⁴ Regional average.

Envotech-Illinois LLC* County Montgomery Municipality Litchfield Location Route 16 East Location ₹ 217-324-2811 Hours of operation Mon.-Sat.: 6 a.m. - 6 p.m. Waste accepted Municipal, nonhazardous special Tipping fee \$18.34 per ton

Owner

Operator

*Also known as Litchfield-Hillsboro Landfill.

-			_	
H'a	ci	litv	H'a	cte

Envotech-Illinois LLC**

Envotech-Illinois LLC**

	- J
Identification number	1358150007
Design capacity, cu.yds.	5,546,400
Total permitted landfill area, acres	4.5
Permitted disposal area, acres	62*
Highest permitted elevation, feet (msl)	723
Leachate monitoring stations	3
Groundwater monitoring wells	13
Methane collection system	Flare***
Years remaining, estimated by landfill	10
Date/year to open Date/year to close	1976 - 2015
* 1 1/20 1 12 22 02 11 11 CC 11 7 DI	OD (4.1) *****

^{*}Mod. #30 approved on 12-22-03, the operation of Cell 7, Phase 2B (4.1 ac.). ***Permit Mod. #27 approved active landfill gas collection and disposal system on 7-1-03.

Waste Received: 2003, 2004, 2005

	TOTAL W	TOTAL WASTE ACCEPTED		OUT-OF-STATE WASTE ACCEPTED		
	gate cu. yds	tons	tons/day	gate cu/yds.	tons	% of total
2003	405,365	122,838	472	0	0	0
2004	228,332	69,192	266	10,985	3,329	5
2005	377,953	114,531	441	89,706	27,184	24
2003 State	e of Origin: Illinois only	2004 State o	f Origin: Illinois, N	Aissouri 2005 Stat	e of Origin: Illino	ois, Missouri

Remaining Capacities: Jan. 1, 2005 and Jan. 1, 2006

2005 certified gate cu. yds. (tons)	4,000,000	(1,212,000)	
2006 certified gate cu. yds. (tons)	3,847,000	(1,166,000)	

Audits and Inspections

Solid Waste	Mgt. Fees	paid in 2005	\$139,139

Facility inspected by Illinois EPA, Springfield Regional Office & Montgomery County Coordinated Services

Contacts

Owner

Envotech-Illinois LLC** 2782 Landfill Trail, P.O. Box 97 Litchfield, IL 62056

Contact: Jay Ross **☎** 217-324-2811

Operator

Envotech-Illinois LLC** 2782 Landfill Trail, P.O. Box 97 Litchfield, IL 62056

Contact: Jay Ross

217-324-2811

^{**}A subsidiary of Allied Waste Industries Inc., 6969 E. Mayo Boulevard, Scottsdale, AZ 85260, 480-627-2700. Regional Office: 13832 S. Kostner Ave., Crestwood, IL 60445, 708-824-3060.

Five Oaks Recycling and Disposal Facility County Christian Municipality Taylorville Location 890 E. 1500 North Road **Location** 217-824-3942 Ext. 115 Mon.-Sat.: 6 a.m. - 6 p.m.; hours extended for special events Hours of operation Waste accepted Municipal, nonhazardous special, liquids for solidification Tipping fee \$37 per ton Waste Management of Illinois Inc.** Owner Waste Management of Illinois Inc.** Operator

Facility Facts			
Identification number	0218160006		
Design capacity, cu.yds.	13,887,700		
Total permitted landfill area, acres	213		
Permitted disposal area, acres	175		
Highest permitted elevation, feet (msl)	685		
Leachate monitoring stations	3		
Groundwater monitoring wells	18		
Methane collection system	Active extraction with flare*		
Years remaining, estimated by landfill	38		
Date/year to open Date/year to close	12-31-78 - 2044		
*Mad #21d 2 12 02 -llation of an action	The state of the s		

*Mod. #31 approved on 2-13-03, allows operation of an active gas management system in Unit 6, Phase III, Units 7-I and 7-II.

Waste Received: 2003, 2004, 2005

	TOTAL WASTE ACCEPTED		OUT-OF-ST	CCEPTED		
	gate cu. yds	tons	tons/day	gate cu/yds.	tons	% of total
2003	765,270	231,900	892	3,508	1,063	< 1
2004	814,114	246,701	949	0	0	0
2005	769,435	233,162	897	0	0	0
2003 State	e of Origin: Georgia, I	llinois, Indiana, Ka	ansas, Missouri, Wi	isconsin 2004 State	of Origin: Illino	ois only 2005
State of O	rigin. Illinois only					

Remaining Capacities: Jan. 1, 2005 and Jan. 1, 2006						
2005 certified gate cu. yds. (tons)	30,269,000	(9,172,000)				
2006 certified gate cu. yds. (tons)	29,245,000	(8,862,000)				

Audits and Inspections		
Solid Waste Mgt. Fees paid in 2005 \$411,121		
Facility inspected by	Illinois EPA, Springfield Regional Office & Christian County	
	Solid Waste Management Department	

Contacts

OwnerOperatorWaste Management of Illinois Inc.**Waste Management of Illinois Inc.**890 East 1500 North Road890 East 1500 North RoadTaylorville, IL 62568Taylorville, IL 62568Contact: Mark BaccadutreContact: Mark Baccadutre☎ 217-824-3942 Ext. 115☎ 217-824-3942 Ext. 115

^{**}A subsidiary of Waste Management of IL & Waste Management Inc. Midwest, 1001 Fannin, Suite 4000, Houston, TX 77002, 713-512-6200. Regional Office: Waste Management of Illinois Inc., 1411 Opus Place, Suite 400, Downers Grove, IL 60515, 630-724-8400.

Pike County Landfill

County	Pike
Municipality	Baylis
Location	32246 375th St.
Location 2	217-833-2732
Hours of operation	MonSat.: 6 a.m 6 p.m.
Waste accepted	Municipal, nonhazardous special
Tipping fee	\$37 per ton
Owner	Pike County Landfill Inc.**
Operator	Pike County Landfill Inc.**

Facility Facts

racinty racts		
Identification number	1498160001	
Design capacity, cu.yds.	4,700,000	
Total permitted landfill area, acres	77	
Permitted disposal area, acres	69*	
Highest permitted elevation, feet (msl)	836	
Leachate monitoring stations	5	
Groundwater monitoring wells	11	
Methane collection system	Yes	
Years remaining, estimated by landfill	19	
Date/year to open Date/year to close	12-31-75 - 2025	
4D : 1 //26 1 1 1 1 6 0 4 D1 1 1 0 1 1 1 1 1 7		

^{*}Permit mod. #36 approved on 1-16-04, Phases 10 and 11A (5.2 ac.).

Waste Received: 2003, 2004, 2005

	TOTAL	TOTAL WASTE ACCEPTED		OUT-OF-STATE WASTE ACCEPTED		
	gate cu. yds	tons	tons/day	gate cu/yds.	tons	% of total
2003	340,583	103,207	397	44,730	13,555	13
2004	332,599	100,788	388	25,451	7,712	8
2005	364,041	110,315	424	25,737	7,799	7
2003 State	e of Origin: Illinois, Ic	wa, Missouri	2004 State of Origin:	Illinois, Iowa, Missouri	2005 Sta	ate of Origin: Illinois,
Iowa, Mis	ssouri					

Remaining Capacities: Jan. 1, 2005 and Jan. 1, 2006

2005 certified gate cu. yds. (tons)	4,825,000	(1,462,000)
2006 certified gate cu. yds. (tons)	6,846,000	(2,075,000)

Audits and Inspections

Solid Waste Mgt. Fees paid in 2005	\$209,066
Facility inspected by	Illinois EPA, Springfield Regional Office

Contacts

Owner

Pike County Landfill Inc.**
4700 W. Sterling Ave., P.O. Box 9071
Peoria, IL 61612-9071
Contact: Ronald L. Edwards
309-676-4893 Ext. 204

Operator

Pike County Landfill Inc.**
4700 W. Sterling Ave., P.O. Box 9071
Peoria, IL 61612-9071
Contact: Ronald L. Edwards

☎ 309-676-4893 Ext. 204

^{**}A separately incorporated affiliate of Peoria Disposal Co.

RCS Inc. Landfill (Active, now inactive)*

County	Jersey
Municipality	Jerseyville
Location	1336 W. Crystal Lake Road
Location 2	618-498-2024
Hours of operation	MonSat.: 6 a.m 6 p.m.
Waste accepted	Municipal, nonhazardous special
Tipping fee	\$42.50 per ton
Owner	RCS Inc. Landfill**
Operator	RCS Inc. Landfill**

*Inactive as of 4-28-06

Facility Facts

2 0001	
Identification number	0830250012
Design capacity, cu.yds.	2,526,239
Total permitted landfill area, acres	190.6
Permitted disposal area, acres	23.6*
Highest permitted elevation, feet (msl)	662
Leachate monitoring stations	2
Groundwater monitoring wells	9
Methane collection system	Passive gas flares
Years remaining, estimated by landfill	21
Date/year to open Date/year to close	1-31-95 - 2026***
*M - 1 20 1 1 1 1 1	7.11 //2 A (2.5) 1.24 05 ****C'

^{*}Mod. #20 approved waste disposal in Cell #2 side slope and Cell #3A (3.5 acre) on 1-24-05. ***Site ceased accepting waste on 4-28-06. Intermediate cover with seed and strawing was applied by 6-1-06, according to the certified operator.

Waste Received: 2003, 2004, 2005

			,	,		
	TOTAL W	TOTAL WASTE ACCEPTED		OUT-OF-STATE WASTE ACCEPTED		
	gate cu. yds	tons	tons/day	gate cu/yds.	tons	% of total
2003	144,513	43,792	168	0	0	0
2004	90,538	27,436	106	0	0	0
2005	132,436	40,132	154	0	0	0
2003 State	of Origin: Illinois only	2004 State of	f Origin: Illinois only	2005 State of C	rigin: Illinois only	

Remaining Capacities: Jan. 1, 2005 and Jan. 1, 2006

2005 certified gate cu. yds. (tons)	2,915,000	(883,000)
2006 certified gate cu. yds. (tons)	2,749,000	(833,000)

Audits and Inspections

Solid Waste Mgt. Fees paid in 2005	\$23,790
Facility inspected by	Illinois EPA, Springfield Regional Office

Contacts

Owner

RCS Inc. Landfill**
1337 W. Crystal Lake Road
Jerseyville, IL 62052
Contact: Tony Rosback
618-498-2024

Operator

RCS Inc. Landfill**
1336 W. Crystal Lake Road
Jerseyville, IL 62052
Contact: Jay Ross
☎ 618-498-2024

^{**}A subsidiary of Allied Waste Industries Inc., 6969 E. Mayo Boulevard, Scottsdale, AZ 85260, 480-627-2700. Regional Office: 13832 S. Kostner Ave., Crestwood, IL 60445, 708-824-3060.

Sangamon Valley Landfill* County Sangamon Springfield Municipality 2565 Sand Hill Road Location **Location** 217-528-9256 Mon.-Fri.: 6 a.m. - 6 p.m.; Sat.: 6 a.m. - noon; extended hours Hours of operation Mon.-Sun.: 3 a.m. - 12 a.m. (7 days before, during and 14 days after the IL State Fair) Waste accepted Municipal, nonhazardous special Tipping fee Unknown Sangamon Valley Landfill Inc.** Owner Operator Sangamon Valley Landfill Inc.** *Permitted to re-open July 7, 2003. **Facility Facts** 1678220037 **Identification number** 1,405,222 (Area I) + 5,135,625 (Area II)* Design capacity, cu.yds. Total permitted landfill area, acres 198.24 24.11 (Area I) + 50.31 (Area II) = 74.42Permitted disposal area, acres 668 (Area I); 654 (Area II) Highest permitted elevation, feet (msl) Leachate monitoring stations 34 **Groundwater monitoring wells** Gas-to-Energy (non operational), flares Methane collection system Years remaining, estimated by landfill 16 3-12-81 - 2022 Date/year to open -- Date/year to close *Permit Mod. #4 issued 7-7-03 allowed Cell 1A, Area II to operate. Mod. #11 issued 8-9-04, allowed Cell 1B to operate. Mod. #14 on 5-26-05, opens Cell 2A and allows a landfill gas flare system. Cell 2B was permitted to operate on 8-12-05. Waste Received: 2003, 2004, 2005 TOTAL WASTE ACCEPTED OUT-OF-STATE WASTE ACCEPTED gate cu. yds tons/day gate cu/yds. tons % of total 2003 193,379 58,600 225 0 0 0 459,739 139,315 2004 536 0 0 0 2005 533.741 161.740 622 0 0 0 2003 State of Origin: Illinois only 2004 State of Origin: Illinois only 2005 State of Origin: Illinois only Remaining Capacities: Jan. 1, 2005 and Jan. 1, 2006 2005 certified gate cu. yds. (tons) 8,636,000 (2,617,000)8,400,000 (2,545,000)2006 certified gate cu. yds. (tons)

Audits and Inspections		
Solid Waste Mgt. Fees paid in 2005 \$254,466		
Facility inspected by	Illinois EPA, Springfield Regional Office & Sangamon County	
	Department of Public Health	

Contacts

Owner

Sangamon Valley Landfill Inc.**
1730 S. Dirksen Parkway
Springfield, IL 62703
Contact: Ray Carter

217-522-7797

Operator

Sangamon Valley Landfill Inc.** 2565 Sandhill Road Springfield, IL 62707 Contact: Daniel Winters 217-528-9256

^{**}A subsidiary of Allied Waste Industries Inc., 6969 E. Mayo Boulevard, Scottsdale, AZ 85260, 480-627-2700. Regional Office: 13832 S. Kostner, Crestwood, IL 60445, 708-824-3060.

Area Disposal Transfer Station (Active)

Municipality Lincoln Location 835 1575th St. Location 217-735-5881 Hours of operation MonFri.: 8 a.m 5 p.m. Waste accepted Municipal, recyclables* Tipping fee \$56/ton Owner Area Disposal Co.**	County	Logan
Location 217-735-5881 Hours of operation MonFri.: 8 a.m 5 p.m. Waste accepted Municipal, recyclables* Tipping fee \$56/ton Owner Area Disposal Co.**	Municipality	Lincoln
Hours of operation MonFri.: 8 a.m 5 p.m. Waste accepted Municipal, recyclables* Tipping fee \$56/ton Owner Area Disposal Co.**	Location	835 1575th St.
Waste accepted Municipal, recyclables* Tipping fee \$56/ton Owner Area Disposal Co.**	Location 2	217-735-5881
Tipping fee \$56/ton Owner Area Disposal Co.**	Hours of operation	MonFri.: 8 a.m 5 p.m.
Owner Area Disposal Co.**	Waste accepted	Municipal, recyclables*
^	Tipping fee	\$56/ton
O	Owner	Area Disposal Co.**
Uperator Area Disposal Co.**	Operator	Area Disposal Co.**

^{*}Accepts inter-company wastes only

Facility Facts

Identification number	1078160001
Opened, year	1982
Facility acreage	20

Waste Received: 2003, 2004, 2005

	Tons per year	Tons per day (average)
2003	0	0
2004	0	0
2005	0	0

Tons per year and average tons per day are unknown.

Inspections

Facility inspected by Illinois EPA, Springfield Regional Office

Contacts

Owner Operator

Area Disposal Co.**

Ronald L. Edwards

4700 N. Sterling Ave., P.O. Box 9071

Area Disposal Co.**

Ronald L. Edwards

4700 N. Sterling Ave.

4700 N. Sterling Ave., P.O. Box 9071
Peoria, IL 61612-9071
Peoria, IL 61612-9071
Peoria, IL 61612-9071

Peoria, IL 61612-9071 Peoria, IL 61612

■ 309-676-4893 ■ 309-676-4893

^{**}A subsidiary of Coulter Companies, P.O. Box 9071, Peoria, IL 61612-9071, 309-676-4893.

	County	Sangamon
	Municipality	Springfield
	Location	2100 J David Jones Pkwy-B
	Location 2	217-882-2081
	Hours of operation	MonSun.: 6 a.m 6 p.m.
	Waste accepted	Landscape waste only
	Tipping fee	\$1.50/bag for general public
	Owner	Evans Recycling Inc.
	Operator	Evans Recycling Inc.
	Facil	ity Facts
	Identification number	1671205529
	Opened, year	2005*
	Facility acreage	1.43
*New, 12-20-05		
	Waste Received	1: 2003, 2004, 2005
_	Tons per year	Tons per day (average)
2003	0	0
2004	0	0
2005	0	0
Not asked to report	because it was only open less than one mor	nth in 2005
	Insp	pections
	Facility inspected by	Illinois EPA, Springfield Regional Office & Sangamon County Department of Public Health

Contacts		
Owner	Operator	
Evans Recycling Inc.	Evans Recycling Inc.	
Rex D. Evans	Rex D. Evans	
1868 Midway Road	1868 Midway Road	
Murrayville, IL 62688	Murrayville, IL 62668	
2 17-882-2081	2 17-882-2081	

Evans Recycling Inc. (Active)

County	Adams
Municipality	Quincy
Location	711 W. Radio Rd.
Location 2	N/A
Hours of operation	MonSun.: 6 a.m 6 p.m.
Waste accepted	Landscape waste only*
Tipping fee	N/A
Owner	Evans Recycling Inc.
Operator	Evans Recycling Inc.
*14.	

^{*}Maximum amounts accepted 15,000 cu. yds. per year.

Facility Facts

Identification number	0010655258
Opened, year	2003*
Facility acreage	26.69

^{*}Permitted to develop and operate on 3-21-03.

Waste Received: 2003, 2004, 2005

	Tons per year	Tons per day (average)
2003	0	0
2003 2004 2005	0	0
2005	0	0

Tons per year and average tons per day are unknown.

Inspections

Facility inspected by Illinois EPA, Springfield Regional Office

Contacts

Owner Operator

Evans Recycling Inc.

Rex D. Evans

1868 Midway Road

Murrayville, IL 62688

217-882-2081

Evans Recycling Inc.

Rex D. Evans

1868 Midway Road

Murrayville, IL 62668

217-882-2081

Waste Management/Springfield Transfer Station (Active)

County	Sangamon
Municipality	Springfield
Location	3000 E. Ash St.
Location T	217-523-5497
Hours of operation	SunSat.: 5 a.m 6 p.m. or extended upon approval
Waste accepted	Municipal, recyclables, solid waste
Tipping fee	\$42/ton
Owner	Waste Management of Illinois Inc.**
Operator	Waste Management of Illinois Inc.**

Facility Facts

Identification number	1671200127
Opened, year	1980
Facility acreage	3.6

Waste Received: 2003, 2004, 2005

	Tons per year	Tons per day (average)
2003	165,000	500
2004	165,000	500
2005	153,450	465

Inspections

Facility inspected byIllinois EPA, Springfield Regional Office & Sangamon County
Department of Public Health

Contacts

Owner	Operato

Waste Management of Illinois Inc.**

Dan Erni

890 East 1500 North Road

Taylorville, IL 62568

217-824-3942 Ext. 115

Waste Management of Illinois Inc.**

Bob Meyer

3000 E. Ash St.

Springfield, IL 62703

217-523-5498

^{**}A subsidiary of Waste Management of IL & Waste Management Inc. Midwest, 1001 Fannin, Suite 4000, Houston, TX 77002, 713-512-6200. Regional Office: Waste Management of Illinois Inc., 1411 Opus Place, Suite 400, Downers Grove, IL 60515, 630-724-8400.

Dirksen Parkway Compost Facility (Active) County Sangamon Municipality Springfield Location 2901 S. Dirksen Parkway Location **2** N/A Mon.-Fri.: 7 a.m. - 3 p.m. Hours of operation Grass, leaves, brush* Waste Accepted Secretary of State, Physical Services Owner Operator Secretary of State, Physical Services *Landscape waste accepted from and used on State Capitol Complex properties only. Maximum amount accepted 8,000 cu. yds. per year. **Facility Facts** 1671200110 **Identification number** Date/Year Open - Date/Year Closed 6-22-90 -8-1-10 **Permit Expires** Illinois EPA, Springfield Regional Office & Sangamon County **Facility Inspected By** Department of Public Health Permit renewed, 9-8-05 Landscape Waste Received (cu. yds): 2003, 2004 & 2005 Grass Leaves Brush cu. yds. cu. yds. cu. yds. 2003 15 35 10 13 37 2004 180 60 0 2005 Total Landscape Waste Received (tons): 2003, 2004 & 2005 2003 tons per year 15 2004 tons per year 13 60 2005 tons per year 2005 Amounts Used/Sold (cubic yards) Composted Chipped/Shredded **Land Reclamation** 0 0 **Daily Landfill Cover** 0 0 Final Landfill Cover 0 0 Landscaping 0 0 **Land Application at Agronomic Rates** 85 0 Other **TOTAL** 85 0 Other: indicates excess material spread on-site. **Contacts** Owner Operator Secretary of State, Physical Services Secretary of State, Physical Services Dave Rusciolelli Dave Rusciolelli

107 1/2 E. Monroe

217-782-6530

Springfield, IL 62756

Room 189, Howlett Building

Springfield, IL 62756

217-782-6530

Region Six: Metropolitan East St. Louis

Landfills Transfer Stations Compost Facilities



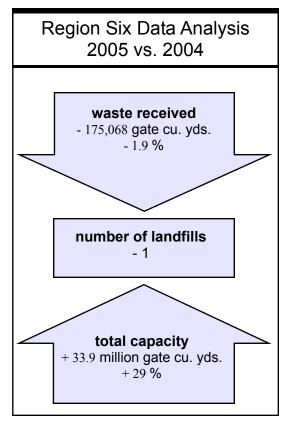
All landfills are required to have leachate collection tanks, whether they re-circulate it or ship it off-site to a municipal wastewater plant. The entire leachate collection system must have secondary containment to hold any leaks.

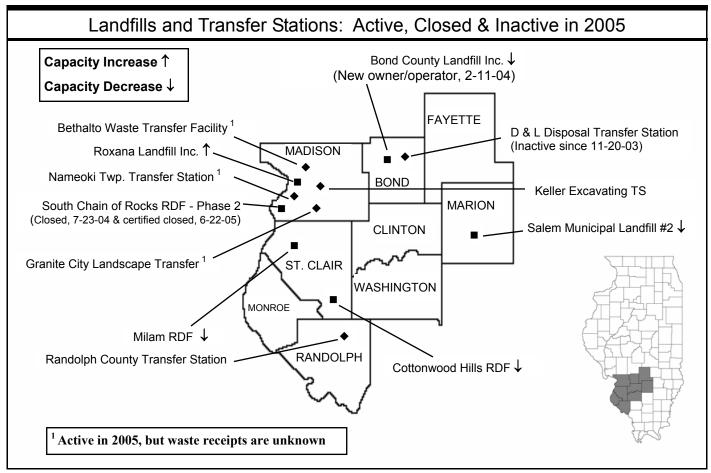
URING 2005, FIVE METROLITAN EAST ST. LOUIS FACILITIES received 17.3 percent of solid wastes landfilled statewide. The amount disposed in 2005 declined by 1.9 percent from the previous year. Almost 9.1 million gate cubic yards of wastes were landfilled in the Metropolitan East St. Louis area in 2005. Figures differed by 175,068 gate cubic yards from year to year.

The region had one less landfill accepting waste this year.

On Jan. 1, 2006, Region Six landfill capacity increased by almost 33.9 million gate cubic yards, or up 29 percent from the previous year. Landfill operators in the region reported 17 years of capacity remaining for waste disposal.

The almost 83.9 million gate cubic yards of capacity reported on Jan. 1, 2006 by Cottonwood Hills RDF, Marissa, is 55.5 percent of the landfill capacity available in the region. Roxana Landfill's 42.5 million gate cubic yards of capacity also added 28 percent capacity. Together, they encompass 83.5 percent of the available capacity in the region.





Region Six Solid Waste Statistics

Counties 9
Area (square miles) 5,061
Population (est.) 712,077

Landfill life expectancy
Years remaining 17 *

Landfills
Active in 2005 5
Open into 2006 5

Transfer Stations
Active in 2005
Inactive in 2005

Compost facilities
Active in 2005
Open into 2006

Construction of new cells permitted at all six landfills

All six landfills applied for and received permits to construct new cells or areas during 2003 to early 2006. More details about these developments are found on the landfill specification pages that follow this regional overview.

Expansion permits are approved at two landfills

The Illinois EPA approved on Oct. 16, 2003, a 4.75 million cubic yard vertical expansion at Milam RDF, East St. Louis. At the same site, its Phase IV Northeast expansion received approval on Jan. 26, 2004; and Phase V Northwest area changes received approval on Jan. 5, 2005.

On June 6, 2005, at Roxana Landfill Authority, Roxana, a 99.49 acre horizontal and a 20.5 million cubic yards airspace vertical expansion received Illinois EPA approval. Additionally, Cells 2A and 3A (10 ac.) were approved on May 18, 2006.

Two landfills rank in top 10 in waste receipts

Roxana Landfill Inc. also had the distinction of ranking fourth in the state in quantities of all the municipal waste disposed during 2005, and Milam RDF ranked fifth. These two landfills accepted 79.4 percent of the waste that was landfilled in the region.

Landfills: Waste Accepted 2005; Remaining Capacities Jan. 1, 2006

			Was	tes	Сара	city	Disp. Area	Close
	Municipality	County	Cu. Yds.	Rank ¹	Cu. Yds.	Rank ²	Acres	Year
Bond County Landfill Inc. * 3	Greenville	Bond	274,204	34	7,736,000	25	63	2033
Cottonwood Hills RDF * 4	Marissa	St. Clair	1,482,264	11	83,860,000	4	203	2063
Milam Recyc. and Disp. Facility * 5	East St. Louis	St. Clair	3,276,126	5	16,587,000	18	176	2011
Roxana Landfill Inc. * ⁶	Roxana	Madison	3,896,148	4	42,505,000	8	204.8	2016
Salem Municipal Landfill #2 7	Salem	Marion	97,275	46	277,000	46	22	2009
Totals			9,026,017		150,965,000			

^{*} Four landfills accepted waste from four other states during 2005 totaling 4,779,200 gate cubic yards, or 53% of the region's total.

^{*}Total remaining capacity (from table below) divided by total waste accepted. Tells how long the region may be served by local landfills at current disposal rates, barring capacity adjustments, until capacity is depleted.

¹ Standing among 51 landfills that accepted waste during 2005.

² Standing among 51 landfills that reported capacity as of Jan. 1, 2006.

³ Mod. #20 opened Phase IIIB (4.3 ac.) on 1-21-05. Mod. #26 opened a side slope cell (1.2 ac.) on 4-20-06.

⁴ Phase 1A North approved on 11-20-03. Phase 3 Northwest (4.32 ac.) and all of Phase I East slope was open by 12-16-04. Phase 3 southwest (4.2 ac.) opened on 9-23-05.

⁵ Phase IV NW expansion approved on 2-25-03. Vertical expansion of 4.75 million cu. yds. approved on 10-16-03. Phase IV Northeast expansion approved on 1-26-04. Phase V Northwest approved on 1-5-05. Phase V North approved on 4-19-06.

⁶ New modules 8A (4.8 ac.), 9A (5 ac.), 10A North & South (1.8 ac.), 11A (5.1 ac.) approved in 2003 and 2004. Vertical expansion (20.5 million air-space cu. yds.) and 99.49 ac. horizontal expansion approved on 6-6-05. Cells 2A & 3A (10 ac.) approved on 5-18-06.

⁷ Phase II East half approved on 9-24-03. Phase II West half (1.3 ac.) approved on 10-4-04. Phase 3 Southern part (1.3 ac.) approved on 12-29-05.

More than half of wastes disposed came from four other states

Salem Municipal Landfill #2 was the only active facility in the region that did not accept out-of-state waste. Of the total waste accepted by four landfills, almost 4.8 million cubic yards originated elsewhere.

Region 6 sites received 53 percent of its waste from these four states: Arkansas, Kansas, Kentucky and Missouri.

Which landfills accepted from other states and its percentage include: Cottonwood Hills (76 percent); Milam RDF (56 percent), Roxana Landfill Inc. (46 percent), and Bond County Landfill (one percent).

Madison and St. Clair counties also conduct inspections

The Illinois EPA has delegated inspection authority to the Madison County Planning and Development Department and the St. Clair County Health Department.

Delegation agreements authorize these agencies to conduct many of the duties that would otherwise be performed by the Illinois EPA's Collinsville field office: investigating and enforcing suspected violations of land pollution laws and reports of open dumping, and inspecting landfills, transfer stations and compost facilities permitted through the Agency's Bureau of Land.

(Inspections also include nonhazardous industrial waste landfills, or monofills, and landfills that closed prior to 2003; these facilities are not included in this report.)

Both Madison and St. Clair Counties have two active landfills each. Both counties also have compost facilities, but only Madison County has transfer stations (four).

Five transfer stations were open, and two voluntarily reported

Two of the five transfer stations in Region Six voluntarily reported that 28,596 tons were transferred during 2005. The amount of waste transferred by these facilities is underrepresented, because three others did not report.

Transfer Stations: Waste Handled 2005					
	Municipality	County	Tons		
Randolph County Trans. Stn.	Sparta	Randolph	28,484		
Keller Excavating TS	Edwardsville	Madison	112		
Bethalto Waste Transfer Facility ¹	Bethalto	Madison	0		
Granite City Landscape Transfer 1	Granite City	Madison	0		
Nameoki Township Transfer Station ¹	Granite City	Madison	0		
Total 28,596					
Active in 2005, but waste receipts unknown					

Questions and Complaints

Illinois EPA Region Six field office personnel investigate reports of suspected illegal waste disposal, and inspect the region's landfills, transfer stations and compost facilities, except in **Madison and St. Clair counties**, where joint responsibility has been delegated to local authorities.

Questions or complaints concerning pollution control facilities, open dumping or other incidents should be directed to the office having jurisdiction over the site:

Illinois EPA, Bureau of Land 2009 Mall St.

Collinsville, IL 62234 Phone: 618-346-5120 Fax: 618-346-5155

Madison County Planning and Development Dept. 157 N. Main, Suite 254 Edwardsville, IL 62025-1964 Phone: 618-692-7040 Ext. 4663

Fax: 618-692-8982

St. Clair County Health Department
19 Public Square, Suite 150
Belleville, IL 62220-1624
Phone: 618-233-7769

Fax: 618-236-0676 or 618-233-7713

Expansions approved on June 6, 2005

Landfill	Details
Roxana Landfill Inc., Roxana	horizontal (99.49 ac.) and vertical (20.5 million airspace cu. yds.)

Municipal Waste Management Plans

The Solid Waste Planning and Recycling Act requires all Illinois counties and the City of Chicago to develop, adopt and implement 20-year municipal waste management plans.

Plans include programs and recommendations to achieve solid waste management goals, which typically include waste reduction, recycling, incineration and landfilling as program options.

The law requires each plan to include a program designed to recycle 15 percent of municipal waste by the end of the third year of the program and 25 percent of municipal waste by the end of the fifth year, depending upon the availability of markets.

Every five years, each plan must identify changes in planning areas, evaluate progress in plan implementation and, if necessary, revise plan recommendations and goals. The county also has the option of updating its solid waste generation rate. The plan is then submitted to the Illinois EPA for review and comment.

Five year plan updates have been adopted by all the Region Six counties: Bond, Madison, Monroe, St. Clair and Washington counties have also completed ten year plan updates. Monroe County also has completed its 15 year plan update.

Questions concerning these plans and their availability should be directed to the appropriate local administrators listed in Appendix K of this report.

Details concerning Region Six landfills, transfer stations and compost facilities follow on pages R6.5 through R6.23.

BFI Modern Landfill Compost Facility Site #2 is State's second largest

St. Louis Composting, Belleville's only compost facility, accepted 57,074 tons of landscape waste in 2005. It accepted 2,748 less tons than first-ranked Thelen Sand and Gravel Site #1, Antioch. The two sites together handled 29.7 percent of the amount that was composted in Illinois during 2005.

Six compost facilities in the region processed 104,468 gate tons of landscape waste in 2005. The region's sites handled 26.5 percent of the total landscape waste received for composting in Illinois.

Centralia Landscape and Waste Recycling, Centralia, closed on Nov. 5, 2004, and was certified closed on Jan. 11, 2005. A new compost site opened at the landfill in Marissa in 2005.

Compost Facilities:	Waste	Accepted 2	2005
Mu	nicipality	County	Tons
BFI Modern Landfill	Belleville	St. Clair	57,074
Milam RDF Eas	t St. Louis	St. Clair	37,956
Roxana Landfill Compost ²	Roxana	Madison	8,712
Salem Municipal Landfill #2	Salem	Marion	449
Nashville Municipal	Nashville	Washington	264
Cottonwood Hills Compost ¹	Marissa	St. Clair	13
Total			104,468
¹ Opened 4-05, closed during May ² Compost site expansion approved	and June, red, 3-8-04.	e-opened in July.	

Multiple year recycling rates average 29.1 percent

Each year, the Illinois EPA seeks recycling and waste generation data from county recycling coordinators. Four of the nine counties in the region voluntarily responded to the recycling survey in 2005, a 44 percent response rate.

Recycling rates in Region Six ranged from 2.1 percent to 35.2 percent. The regional average recycling rate was 29.1 percent.

Municipal Waste Recycled					
	Estimated	Waste Ge	nerated	Waste	Recycled
County	Population	Tons	PCD	Tons	Percent
Bond	17,633	21,883	6.8	1,357	6.2
Clinton	35,600	17,215	2.6	3,000	17.4
Fayette	21,838	19,927	5.0	409	2.1
Madison ¹	259,941	318,482	6.7	111,446	35.0
Marion	41,691	41,086	5.4	6,840	16.6
Monroe	30,250	19,322	3.5	2,315	12.0
Randolph	33,893	25,979	4.2	2,860	11.0
St. Clair	256,082	140,205	3.0	49,384	35.2
Washington	15,149	6,912	2.5	359	5.2
Totals	712,077	611,011	4.7	177,970	29.1% ²
1 Has residential red	cycling ordinar	100			

^{&#}x27; Has residential recycling ordinance.

² Regional average.

Bond County Landfill Inc.*

County	Bond
Municipality	Greenville
Location	825 Willard Street, RR 3
Location 2	618-664-2587
Hours of operation	MonSat.: 5 a.m 8 p.m.
Waste accepted	Municipal, nonhazardous special
Tipping fee	\$26 per ton
Owner	Bond County Landfill Inc.**
Operator	Bond County Landfill Inc.**

*New owner and operator as of 2-11-04.

Facility Facts

Identification number	0050055055
Design capacity, cu.yds.	4,500,000
Total permitted landfill area, acres	217
Permitted disposal area, acres	63*
Highest permitted elevation, feet (msl)	605
Leachate monitoring stations	1
Groundwater monitoring wells	26
Methane collection system	None
Years remaining, estimated by landfill	28
Date/year to open Date/year to close	2-7-95 - 2033
*Mad #20 issued on 1 21 05 around Phase HID (4.2 around) are	d Mad 20 issued and 20 00 around 1.2 around

*Mod. #20 issued on 1-21-05 opened Phase IIIB (4.3 acres) and Mod. 26 issued on 4-20-06 opened 1.2 acres cell on a side slope.

Waste Received: 2003, 2004, 2005

	TOTAL WASTE ACCEPTED		OUT-OF-STATE WASTE ACCEPTED		CEPTED	
	gate cu. yds	tons	tons/day	gate cu/yds.	tons	% of total
2003	314,357	95,260	366	7,852	2,379	2
2004	366,600	111,091	427	4,834	1,465	1
2005	274,204	83,092	320	2,441	740	1
2003 State	e of Origin: Illinois, M	lissouri 2004 Sta	ate of Origin: Illin	ois, Missouri 20	05 State of Origin: I	llinois, Missouri

Remaining Capacities: Jan. 1, 2005 and Jan. 1, 2006

2005 certified gate cu. yds. (tons)	8,113,000	(2,458,000)	
2006 certified gate cu. yds. (tons)	7,736,000	(2,344,000)	

Audits and Inspections

Solid Waste Mgt. Fees paid in 2005	\$129,433
Facility inspected by	Illinois EPA, Collinsville Regional Office

Facility inspected by Illinois EPA, Collinsville Regional Office

Contacts

Owner

Bond County Landfill Inc.** 825 Willard St., R.R. 3 Greenville, IL 62246 Contact: Tony Rosback

2 618-664-2587

Operator

Bond County Landfill Inc.**
825 Willard St., R.R. 3
Greenville, IL 62246
Contact: Bob London

☎ 618-664-2587

**A subsidiary of Allied Waste Industries Inc., 6969 E. Mayo Boulevard, Scottsdale, AZ 85260, 480-627-2700. Regional Office: 13832 S. Kostner Ave., Crestwood, IL 60445, 708-824-3060.

Cottonwood Hills RDF

County	St. Clair
Municipality	Marissa
Location	10400 Hillstown Road
Location T	618-295-2809
Hours of operation	SunSat.: 3 a.m midnight
Waste accepted	Municipal, nonhazardous special
Tipping fee	\$27.50 per ton
Owner	Waste Management of Illinois Inc.**
Operator	Waste Management of Illinois Inc.**
•	•

Facility Facts		
Identification number	1630755017	
Design capacity, cu.yds.	39,448,850	
Total permitted landfill area, acres	437	
Permitted disposal area, acres	203*	
Highest permitted elevation, feet (msl)	575	
Leachate monitoring stations	10	
Groundwater monitoring wells	10	
Methane collection system	67 extraction wells	
Years remaining, estimated by landfill	57	
Date/year to open Date/year to close	11-1-00 - 2063*	

^{*}On 11-20-03, Phase 1A North was approved to open and on 3-8-04, Phase 1 East Slope/Southwest corner opened. Permit was renewed on 12-16-04. Phase 3 northwest (4.32 acres) and remainder of Phase 1 east slope (approximately 0.11 acres) opened on 12-16-04. Phase 3 southwest (4.2 acres) opened on 9-23-05.

Waste Received: 2003, 2004, 2005

	TOTAL WASTE ACCEPTED			OUT-OF-STATE WASTE ACCEPTED		
	gate cu. yds	tons	tons/day	gate cu/yds	. tons	% of total
2003	1,269,306	384,638	1,479	949,515	287,732	75
2004	1,429,435	433,162	1,666	1,117,894	338,756	78
2005	1,482,264	449,171	1,728	1,122,832	340,252	76
2003 State	e of Origin: Arkansas,	Illinois, Kentucky	, Missouri 2	004 State of Origin:	Arkansas, Illinois,	Kentucky, Missouri
2005 State	e of Origin: Arkansas,	Illinois, Kentucky	, Missouri			

Remaining Capacities: Jar	n. 1, 2005 and Jan. 1, 2	006
2005 certified gate cu. yds. (tons)	85,016,000	(25,762,000)
2006 certified gate cu. yds. (tons)	83,860,000	(25,412,000)

Audits and Inspections			
Solid Waste Mgt. Fees paid in 2005	\$832,769		
Facility inspected by	Illinois EPA, Collinsville Regional Office & St. Clair County Health Department		

Contacts

OwnerOperatorWaste Management of Illinois Inc.**Waste Ma

601 Madison Road
East St. Louis, IL 62201
Contact: Ernest H. Dennison

☎ 618-271-6788 Ext. 122

Waste Management of Illinois Inc.** 601 Madison Road

East St. Louis, IL 62201 Contact: Ernest H. Dennison ☎ 618-271-6788 Ext. 122

^{**}A subsidiary of Waste Management of IL & Waste Management Inc. Midwest, 1001 Fannin, Suite 4000, Houston, TX 77002, 713-512-6200. Regional Office: Waste Management of Illinois Inc., 1411 Opus Place, Suite 400, Downers Grove, IL 60515, 630-724-8400.

Milam Recycling and Disposal Facility

County	St. Clair
Municipality	East St. Louis
Location	601 Madison Road
Location 2	618-271-6788 Ext. 122
Hours of operation	SunSat.: 3 a.m midnight
Waste accepted	Municipal, nonhazardous special
Tipping fee	\$30.33 per ton
Owner	Waste Management of Illinois Inc.**
Operator	Waste Management of Illinois Inc.**

Facility Facts

1 ucii	ity i ucts
Identification number	1630450001
Design capacity, cu.yds.	19,450,000
Total permitted landfill area, acres	208
Permitted disposal area, acres	176*
Highest permitted elevation, feet (msl)	630
Leachate monitoring stations	1
Groundwater monitoring wells	26
Methane collection system	Gas-to-Energy
Years remaining, estimated by landfill	5
Date/year to open Date/year to close	1974 - 2011*
*Parmit Mad #26 approved on 2.25.02 the construction of Pho	osa IV Northwest evnension. Med. #27 permitted a 4.75 million

^{*}Permit Mod. #26 approved on 2-25-03 the construction of Phase IV Northwest expansion. Mod. #27 permitted a 4.75 million cu. yd. vertical expansion on 10-16-03 (changed design capacity and elevation). Permit Mod. #28 approved on 01-26-04, the operation of Phase IV Northeast expansion. Mod. #29 approved Phase V northwest on 1-5-05. Mod. #33 approved Phase V North approved on 4-19-06.

Waste Received: 2003, 2004, 2005

	TOTAL WASTE ACCEPTED			OUT-OF-STATE WASTE ACCEPTED		
	gate cu. yds	tons	tons/day	gate cu/yds.	tons	% of total
2003	4,205,148	1,274,287	4,901	2,418,457	732,866	58
2004	3,810,272	1,154,628	4,441	2,370,040	718,194	62
2005	3,276,126	992,765	3,818	1,846,147	559,438	56
2002 0		T111 1 T T7	3.41	004 Ct + CO : T	11: ' T T	3.61.1.1

2003 State of Origin: Georgia, Illinois, Iowa, Kansas, Missouri
 2004 State of Origin: Illinois, Iowa, Kansas, Michigan,
 Missouri
 2005 State of Origin: Illinois, Kansas, Kentucky, Missouri

Remaining Capacities: Jan. 1, 2005 and Jan. 1, 2006

2005 certified gate cu. yds. (tons)	17,699,000	(5,363,000)
2006 certified gate cu. yds. (tons)	16,587,000	(5,026,000)

Audits and Inspections

Solid Waste Mgt. Fees paid in 2005 \$1,	483,722
---	---------

Facility inspected by Illinois EPA, Collinsville Regional Office & St. Clair County Health Department

Contacts

Owner Operator

Waste Management of Illinois Inc.**
601 Madison Road
East St. Louis, IL 62201
Contact: Ernest H. Dennison

☎ 618-271-6788 Ext. 122

Waste Management of Illinois Inc.**
601 Madison Road
East St. Louis, IL 62201
Contact: Ernest H. Dennison
618-271-6788 Ext. 122

^{**}A subsidiary of Waste Management of IL & Waste Management Inc. Midwest, 1001 Fannin, Suite 4000, Houston, TX 77002, 713-512-6200. Regional Office: Waste Management of Illinois Inc., 1411 Opus Place, Suite 400, Downers Grove, IL 60515, 630-724-8400.

Roxana Landfill Inc.

County	Madison
Municipality	Roxana
Location	4600 Cahokia Creek Road, P.O. Box 97
Location 2	618-656-6912
Hours of operation	MonSat.: 3 a.m midnight
Waste accepted	Municipal, nonhazardous special, C & D debris
Tipping fee	\$35.35 per ton
Owner	Roxana Landfill Authority Inc.**
Operator	Roxana Landfill Authority Inc.**

Facility Facts

Tacin	ity Pacts
Identification number	1190900002
Design capacity, cu.yds.	29,781,395
Total permitted landfill area, acres	576.4
Permitted disposal area, acres	204.8*
Highest permitted elevation, feet (msl)	634
Leachate monitoring stations	4
Groundwater monitoring wells	17
Methane collection system	Flares & gas-to-energy
Years remaining, estimated by landfill	11
Date/year to open Date/year to close	1975 - 2016
1 0000 11 01 (5) 0	1. 1.1. 10.1 (1.0)

Module 8A (4.8 ac.) approved on 9-8-03; Module 9A (5 ac.) & Module 10A (1.8 ac.) approved on 1-21-04; Southern half of Module 10A approved on 6-24-04. Module 10A north and 11A (5.1 ac.) approved on 11-10-04. A horizontal (99.49 ac.) and a vertical expansion of 20,536,485 airspace cu. yds. was approved on 6-6-05. Mod. #55 approved operation of Cells 2A and 3A (10 ac.) on 5-18-06.

Waste Received: 2003, 2004, 2005

	TOTAL WASTE ACCEPTED			OUT-OF-STATE WASTE ACCEPTED		
	gate cu. yds	tons	tons/day	gate cu/yd	s. tons	% of total
2003	3,120,712	945,670	3,637	963,461	291,958	31
2004	3,423,830	1,037,524	3,990	1,506,738	456,587	44
2005	3,896,148	1,180,651	4,541	1,807,780	547,812	46
2003 State	e of Origin: Illinois, N	Missouri 2004 Sta	ate of Origin: Illin	ois, Missouri	2005 State of Origin:	Illinois, Missouri

Remaining Canacities: Jan 1, 2005 and Jan 1, 2006

Temaning Capacities.	oun. 1, 2005 una oun. 1, 2000	<u>, </u>	
2005 certified gate cu. yds. (tons)	5,847,000	(1,772,000)	
2006 certified gate cu. yds. (tons)	42,505,000	(12,880,000)	

Audits and Inspections

Solid Waste Mgt. Fees paid in 2005	\$1,825,778
T 114 1 4 1 1	III. : ED4 C II. :II D : 1000 0 M I. C

Facility inspected by Illinois EPA, Collinsville Regional Office & Madison County Planning & Development Department

Contacts

Owner

Roxana Landfill Authority Inc.** 4600 Cahokia Creek Road, P. O. Box 97 Roxana, IL 62084-0097

Contact: Tony Rosback
618-656-6912

Operator

Roxana Landfill Authority Inc.**
4600 Cahokia Creek Road, P.O. Box 97

Roxana, IL 62084-0097 Contact: Jay Ross ☎ 618-656-6912

**A subsidiary of Allied Waste Industries Inc., 6969 E. Mayo Boulevard, Scottsdale, AZ 85260, 480-627-2700. Regional Office: 13832 S. Kostner Ave., Crestwood, IL 60445, 708-824-3060.

Salem Municipal Landfill #2

County	Marion
Municipality	Salem
Location	900 E. Lake St.
Location 2	618-548-2222
Hours of operation	MonFri.: 7:30 a.m 4 p.m.
Waste accepted	Municipal
Tipping fee	\$7.50 per cubic yard
Owner	City of Salem, Mayor's Office
Operator	Salem Municipal Landfill #2

Facility Facts

racinty racts				
Identification number	1218130007			
Design capacity, cu.yds.	457,000			
Total permitted landfill area, acres	49			
Permitted disposal area, acres	22*			
Highest permitted elevation, feet (msl)	574			
Leachate monitoring stations	2			
Groundwater monitoring wells	12			
Methane collection system	None			
Years remaining, estimated by landfill	3			
Date/year to open Date/year to close	1977 - 2009*			
*Parmit Mod #15 approved on 8 22 03 the renewal of the parm	nit for five more years. Mod. #16 approved operation of the east			

^{*}Permit Mod. #15 approved on 8-22-03 the renewal of the permit for five more years. Mod. #16 approved operation of the east half of Phase II on 9-24-03. The landfill's South Unit was certified closed on 5-10-04. Mod. #22 approved on 10-4-04, the operation of the west half of Phase II (1.3 acres). Mod. #26 approves operation of the Southern part of Phase 3 (1.3 ac.) on 12-29-05.

Waste Received: 2003, 2004, 2005

	TOTAL WASTE ACCEPTED		OUT-OF-STATE WASTE ACCEPTED			
	gate cu. yds	tons	tons/day	gate cu/yds.	tons	% of total
2003	77,047	23,348	90	0	0	0
2004	98,968	29,990	115	0	0	0
2005	97,275	29,477	113	0	0	0
2003 State	of Origin: Illinois only	2004 State o	f Origin: Illinois only	2005 State of C	Origin: Illinois only	

Remaining Capacities: Jan. 1, 2005 and Jan. 1, 2006

2005 certified gate cu. yds. (tons)	375,000	(114,000)
2006 certified gate cu. yds. (tons)	277,000	(84,000)

Audits and Inspections

Solid Waste Mgt. Fees paid in 2005	\$23,790
Facility inspected by	Illinois EPA, Collinsville Regional Office

Contacts

Owner

City of Salem, Mayor's Office 101 S. Broadway Salem, IL 62881-1699 Contact: James W. Snider ☎ 618-548-2222

Operator

Salem Municipal Landfill #2 900 E. Lake St. Salem, IL 62881-1699 Contact: Jason Bruce ☎ 618-548-7781

South Chain of Rocks RDF-Phase II (Closed)

County	Madison
Municipality	Granite City
Location	3399 W. Chain of Rocks Road
Location 2	618-271-6788
Hours of operation	N/A
Waste accepted	Municipal, nonhazardous special
Tipping fee	N/A
Owner	Waste Management of Illinois Inc.
Operator	Waste Management of Illinois Inc.

Facility Facts

= = =			
Identification number	1198010002		
Design capacity, cu.yds.	2,767,100		
Total permitted landfill area, acres	82		
Permitted disposal area, acres	64		
Highest permitted elevation, feet (msl)	500		
Leachate monitoring stations	2		
Groundwater monitoring wells	14		
Methane collection system	Active		
Years remaining, estimated by landfill	0		
Date/year to open Date/year to close	1978 - 7-23-2004*		
*I	1 (22.05.16): 20 + 1 : 1		

^{*}Last receipt of waste was on 7-23-04. Certification of Closure approved on 6-22-05. Minimum 30-year post-closure care period began on 4-30-05.

Waste Received: 2003, 2004, 2005

	TOTAL	TOTAL WASTE ACCEPTED		OUT-OF-STATE WASTE ACCEPTED		
	gate cu. yds	tons	tons/day	gate cu/yds.	tons	% of total
2003	178,496	54,090	208	163,442	49,528	92
2004	71,980	21,812	84	50,074	15,174	70
2005	0	0	0	0	0	0
2003 State	e of Origin: Illinois, M	issouri 2004 St	ate of Origin: Illin	ois, Missouri 20	005 State of Origin:	N/A

Remaining Capacities: Jan. 1, 2005 and Jan. 1, 2006

2005 certified gate cu. yds. (tons)	0	(0)
2006 certified gate cu. yds. (tons)	0	(0)

Audits and Inspections

Solid Weste	Mat	Fees paid in	2005	\$0
Solid waste	WIST.	r ees daid in	4005	20

Facility inspected by Illinois EPA, Collinsville Regional Office & Madison County Planning & Development Department

Contacts

Owner Operator

Waste Management of Illinois Inc.

2673 Outer Loop

Louisville, KY 40219

Contact: John A Tony Barbush

Contact: John A Tony Barbush

 Contact: John A. Tony Barbush
 Contact: John A. Tony Barbush

 ☎ 502-966-0272 Ext. 257
 ☎ 502-966-0272 Ext. 257

^{**}A subsidiary of Waste Management of IL & Waste Management Inc. Midwest, 1001 Fannin, Suite 4000, Houston, TX 77002, 713-512-6200. Regional Office: Waste Management of Illinois Inc., 1411 Opus Place, Suite 400, Downers Grove, IL 60515, 630-724-8400.

County	Madison
Municipality	Bethalto
Location	Albers Lane & Culp Lane
Location T	608-377-8013
Hours of operation	By appointment
Waste accepted	Bulk municipal
Tipping fee	N/A
Owner	Village of Bethalto, Public Works
Operator	Village of Bethalto, Public Works
•	

Facility Facts

Identification number	1190150006
Opened, year	1991
Facility acreage	16

Waste Received: 2003, 2004, 2005

	Tons per year	Tons per day (average)
2003	0	0
2003 2004 2005	0	0
2005	0	0

Tons per year and average tons per day are unknown.

Inspections

Facility inspected by Illinois EPA, Collinsville Regional Office & Madison County Planning & Development Department

Contacts

Owner	Operato

Village of Bethalto, Public Works Bill Piening 213 N. Prairie Bethalto, IL 62010 ☎ 618-377-8013 Village of Bethalto, Public Works Bill Piening 213 N. Prairie Bethalto, IL 62010

2 618-377-8013

D & L Disposal Transfer Station (Inactive)

County	Bond
Municipality	Greenville
Location	815 Willard St.
Location 2	618-664-3185
Hours of operation	N/A
Waste accepted	Municipal
Tipping fee	N/A
Owner	D & L Disposal LLC**
Operator	D & L Disposal LLC**

Facility Facts

Identification number	0050055049
Opened, year	1994
Facility acreage	<1

Inactive since 11-20-03

Waste Received: 2003, 2004, 2005

	Tons per year	Tons per day (average)
2003	30,471	117
2004	0	0
2005	0	0

Inspections

Facility inspected by Illinois EPA, Collinsville Regional Office

Contacts

Owner Operator

D & L Disposal LLC**
Robert London
900 Willard St.; P.O. Box 405

D & L Disposal LLC**
Robert London
900 Willard St.; P.O. Box 405

900 Willard St.; P.O. Box 405
Greenville, IL 62231

☎ 618-664-3185 Ext. 106

900 Willard St.; P.O. Box 405
Greenville, IL 62231

☎ 618-664-3185 Ext. 106

^{**}A subsidiary of Allied Waste Industries Inc., 6969 E. Mayo Boulevard, Scottsdale, AZ 85260, 480-627-2700. Regional Office: 12976 St. Charles Rock Road, Bridgeton, MO 63044, 314-739-5099.

Granite City Landscape Transfer (Active)	
County	Madison
Municipality	Granite City
Location	800 25th St.
Location 2	618-452-6222
Hours of operation	Mon.: 8:15 a.m3:30 p.m.; TuesFri: 8:15 a.m8:30 p.m.; Sat.: 1:00 p.m8:30 p.m.; Sun: noon-6:00 p.m.
Waste accepted	Landscape waste only
Tipping fee	N/A
Owner	City of Granite City, City Hall
Operator	City of Granite City Street Department

Winter (January 1 to March 31) hours Mon.-Fri.: 8 a.m. - 4 p.m.

Facility Facts

Identification number	1190405136
Opened, year	1997
Facility acreage	5.2

Waste Received: 2003, 2004, 2005

Tons per year	Tons per day (average)
0	0
0	0
0	0
	0 0 0 0

Tons per year and average tons per day are unknown.

Inspections

Facility inspected by Illinois EPA, Collinsville Regional Office & Madison County Planning & Development Department

Contacts

Owner Operator

City of Granite City, City Hall Rick Fancher 2000 Edison Ave.
Granite City, IL 62040

☎ 618-452-6214

City of Granite City, Street Department Rick Fancher 2301 Adams St. Granite City, IL 62040 ☎ 618-452-6222

Keller Excavating Transfer Station (Active)

County	Madison
Municipality	Edwardsville
Location	6507 Center Grove Road
Location 2	N/A
Hours of operation	MonFri.: 8 a.m 5 p.m.
Waste accepted	C & D Debris*
Tipping fee	\$0
Owner	Keller Construction Company Inc.
Operator	Keller Construction Company Inc.

*Waste accepted from their own company only.

Facility Facts

1190255081
2003*
11.54

*Permitted to develop and operate on 4-2-03.

Waste Received: 2003, 2004, 2005

	Tons per year	Tons per day (average)
2003	104	0
2004 2005	91	1
2005	112	1

Inspections

Facility inspected by

Illinois EPA, Collinsville Regional Office & Madison County
Planning & Development Department

Contacts

Owner Operator

Keller Construction Company Inc.Keller Construction Company Inc.Tom Lavelle/Dale V. KellerTom Lavelle/Dale V. Keller13 Cougar Dr.13 Cougar Dr.

Glen Carbon, IL 62034 Glen Carbon, IL 62034 **2** 618-656-0033 **2** 618-656-0033

Nameoki Townshi	n Transfer	Station ((Active)
1 (WILL COLL I O (VILOILI	J I I WII DI CI	Station ((11001)0)

Madison
Granite City
4250 Highway 162
618-931-1290
First Monday of the month, twice per year
Bulk Municipal
N/A
Nameoki Township Highway Department
Nameoki Township Highway Department

Facility Facts

Identification number	1198130023
Opened, year	1992
Facility acreage	N/A
·	

Waste Received: 2003, 2004, 2005

	Tons per year	Tons per day (average)
2003	20	0
2004	35	0
2005	0	0

Tons per year and average tons per day are unknown.

Inspections

Facility inspected by Illinois EPA, Collinsville Regional Office & Madison County Planning & Development Department

Contacts

Owner Operator

Nameoki Township Highway Department Otis O'Brien 4250 Highway 162 Granite City, IL 62040 ☎ 618-931-1290 Nameoki Township Highway Department Otis O'Brien 4250 Highway 162 Granite City, IL 62040 ☎ 618-931-1290

oh County Transfer Station (A	ctive)
County	Randolph
Municipality	Sparta
Location	8384 Valley Steel Road
Location 🖀	800-631-1156
Hours of operation	MonFri.: 7 a.m 4 p.m.; Sat.: 7 a.m noon
Waste accepted	Municipal, recyclables
Tipping fee	\$37/ton with \$20 minimum
Owner	Larry Henderson
Operator	Continental Waste Industries of Illinois Inc.**
Facil	ity Facts
Identification number	1570600020
Opened, year	1994
Facility acreage	26.5

TT 7 4	ъ.		2002	2004	2005
Waste	Receiv	eu.	7003	711114	7005
vv asic	110001	·u.	4000	ZUUT.	4000

	Tons per year	Tons per day (average)
2003	29,614	103
2004	0	0
2005	28,484	112

Inspections

Facility inspected by Illinois EPA, Collinsville Regional Office

Owner Operator

Larry Henderson 102 Patricia Lane Sparta, IL 62286 ☎ 618-443-2030 Continental Waste Industries of Illinois Inc.**
Tom Emling
1540 Landfill Road, P.O. Box 690
DeSoto, IL 62924

618-867-3397

^{**}A subsidiary of Republic Services Inc., 110 SE 6th St., Suite 2800, Ft. Lauderdale, FL 33301, 954-769-2400.

BFI Modern Landfill Compost Facility Site (Active)

County	St. Clair
Municipality	Belleville
Location	3521 Centerville Ave.
Location 2	618-656-6912
Hours of operation	MonFri.: 6 a.m 6 p.m.; Sat.: 6 a.m 2 p.m.
Waste Accepted	Grass, leaves, brush, organics, food, livestock, waxed
	cardboard*
Owner	BFI Waste Systems of N. America Inc.**
Operator	St. Louis Composting Inc.
*Maximum amounts accounted 242 500 av yids non year. Early	livestack and waved cordboard added on 9.24.05

*Maximum amounts accepted 343,500 cu. yds. per year. Food, livestock and waxed cardboard added on 8-24-05.

Facility Facts		
Identification number 1630100022		
Date/Year Open - Date/Year Closed	10-20-03 - Site 1 - 5-2-96	
Permit Expires	12-15-07*	
Facility Inspected By Illinois EPA, Collinsville Regional Office & St. Clair County Health Department		

*Permit renewed on 10-20-03, under new operator, St. Louis Composting Inc. Expansion of composting operations to encompass former compost site.

Landscape Waste Received (cu. yds): 2003, 2004 & 2005			
	Grass cu. vds.	Leaves cu. vds.	Brush cu. vds.
2003	0	39,173	3,407
2004	101,299	47,654	24,826
2005	103,000	77,000	3,163

Total Landscape Waste Received (tons): 2003, 2004 & 2005		
2003 tons per year	8,346	
2004 tons per year	53,775	
2005 tons per year	57,074	

2005 Amounts Used/Sold (cubic yards) Composted Chipped/Shredded **Land Reclamation** Daily Landfill Cover 0 0 Final Landfill Cover 0 0 43,650 422 Landscaping **Land Application at Agronomic Rates** 0 Other

43,650

	Contacts
Owner	Operator
BFI Waste Systems of N. America Inc.**	St. Louis Composting Inc.
Tim Curry	Patrick Geraty
3521 Centerville Ave.	39 Old Elam Ave.
Belleville, IL 62223	Valley Park, MO 63088
☎ 618-656-6912	2 636-861-3344

TOTAL

**A subsidiary of Allied Waste Industries Inc., 6969 E. Mayo Boulevard, Scottsdale, AZ 85260, 480-627-2700. Regional Office: 13832 S. Kostner, Crestwood, IL 60445, 708-824-3060.

422

Centralia Landscape & Waste Recycling (Closed)		
County Marion		
Municipality	Centralia	
Location	300 E & 200 N Township Road	
Location N/A		
Hours of operation N/A		
Waste Accepted Grass, leaves		
Owner City of Centralia, Public Works		
Operator City of Centralia, Public Works		
Facility Facts		

Facility Facts	
Identification number 1218020012	
Date/Year Open - Date/Year Closed 2-28-90 - 11-5-04*	
Permit Expires 7-14-03	
Facility Inspected By	Illinois EPA, Collinsville Regional Office

^{*}Ceased accepting waste on 11-5-04. Certificate of Closure approved on 1-11-05

Landscape Waste Received (cu. yds): 2003, 2004 & 2005			
Grass Leaves Brush			
	cu. yds.	cu. yds.	cu. yds.
2003	1,278	3,835	0
2004	0	3,762	0
2005	0	0	0

Total Landscape Waste Received (tons): 2003, 2004 & 2005			
2003 tons per year 1,278			
2004 tons per year	752		
2005 tons per year	0		

2005 Amounts Used/Sold (cubic yards)		
Composted Chipped/Shredded		
Land Reclamation	0	0
Daily Landfill Cover	0	0
Final Landfill Cover	0	0
Landscaping	0	0
Land Application at Agronomic Rates	0	0
Other	0	0
TOTAL	0	0

Owner Contacts Operator

City of Centralia, Public Works Shirley Jones 222 S. Poplar St. Centralia, IL 62801 ☎ 618-533-7640 City of Centralia, Public Works Shirley Jones 222 S. Poplar St. Centralia, IL 62801 ☎ 618-533-7640

Cottonwood Hills Compost Facility (New) St. Clair County Municipality Marissa Location 10400 Hillstown Road 618-271-6788 Ext. 122 Location **2** Sun.-Mon.: 3 a.m. - 5 p.m. Hours of operation Grass, leaves, brush, tree limbs* Waste Accepted Waste Management of Illinois Inc.** Owner Operator Waste Management of Illinois Inc.** *Maximum amounts accepted 60,000 cu. yds. per year (36,000 cu. yds. at any one time). **Facility Facts Identification number** 1630755017 4-05* -Date/Year Open - Date/Year Closed **Permit Expires** 11-15-06 **Facility Inspected By** Illinois EPA, Collinsville Regional Office & St. Clair County Health Department *Opened 4-05, closed during May and June and re-opened in July. Landscape Waste Received (cu. yds): 2003, 2004 & 2005 Grass Leaves Brush cu. yds. cu. yds. cu. yds. 2003 0 0 0 2004 0 0 0 2005 0 11 40 Total Landscape Waste Received (tons): 2003, 2004 & 2005 2003 tons per year 0 2004 tons per year 0 13 2005 tons per year 2005 Amounts Used/Sold (cubic yards) Composted Chipped/Shredded **Land Reclamation** 51 0 **Daily Landfill Cover** 0 Final Landfill Cover 0 Landscaping 0 0 0 0 **Land Application at Agronomic Rates** 0 0 Other **TOTAL** 51 0 **Contacts**

Owner Operator

Waste Management of Illinois Inc.** Ernest H. Dennison 601 Madison Road

East St. Louis, IL 62201 618-271-6788 Ext. 122

Waste Management of Illinois Inc.**
Ernest H. Dennison

Ernest H. Dennison 601 Madison Road East St. Louis, IL 62201 **2618-271-6788** Ext. 122

^{**}A subsidiary of Waste Management Inc. Midwest, 1001 Fannin, Suite 4000, Houston, TX 77002, 713-512-6200.

Milam RDF Compost Facility Site #3 (Active)

County	St. Clair
Municipality	East St. Louis
Location	601 Madison Road
Location 2	618-271-6788 Ext. 124
Hours of operation	MonSun.: 3 a.m 12 midnight
Waste Accepted	Grass, leaves, brush*
Owner	Waste Management of Illinois Inc.**
Operator	Waste Management of Illinois Inc.**

^{*}Maximum amounts accepted 160,000 cu. yds. (42,000 tons) per year. Volume of end-product of compost shall not exceed 80,000 cu. yds.

Facility Facts		
Identification number 1630450001		
Date/Year Open - Date/Year Closed	4-22-96 -	
Permit Expires 3-15-11*		
Facility Inspected By Illinois EPA, Collinsville Regional Office & St. Clair County		
Health Department		

^{*}Permit renewed on 4-3-06.

Landscape Waste Received (cu. yds): 2003, 2004 & 2005			
	Grass cu. yds.	Leaves cu. yds.	Brush cu. yds.
2003	47,922	47,922	23,960
2004	55,474	55,474	27,736
2005	57,837	57,837	28,919

Estimated to be 40 percent grass, 40 percent leaves and 20 percent brush.

Total Landscape Waste Received (tons):	2003, 2004 & 2005
2003 tons per year	26,690
2004 tons per year	36,405

37,956

2005 Amounts Used/Sold (cubic yards)

2005 tons per year

2003 Amounts Osca/Sola (Cubic yards)		
Composted	Chipped/Shredded	
0	0	
144,593	0	
0	0	
0	0	
0	0	
0	0	
144,593	0	
	Composted 0 144,593 0 0 0 0 0	

Contacts

Owner	Operato

Waste Management of Illinois Inc.** Ernest H. Dennison 601 Madison Road East St. Louis, IL 62201

☎ 618-271-6788 Ext. 122

Waste Management of Illinois Inc.**
Ernest H. Dennison

601 Madison Road
East St. Louis, IL 62201

618-271-6788 Ext. 122

^{**}A subsidiary of Waste Management Inc. Midwest, 1001 Fannin, Suite 4000, Houston, TX 77002, 713-512-6200.

	County	Washington	
	Municipality	Nashville	
	Location	9384 N. Washington Ro	ad
	Location 2	N/A	
	Hours of operation	WedSat.: 8 a.m 4 p.:	m.
	Waste Accepted	Grass, leaves*	
	Owner	City of Nashville	
1.700	Operator	City of Nashville	
Maximum amounts accepted 5,30			
	<u> Facil</u>	ity Facts	
	Identification number	nber 1890300009	
Date/Year (pen - Date/Year Closed	6-11-90 -	
Permit Exp		7-1-07	
Facility Inspected		y Illinois EPA, Collinsville Regional Office	
		· · · · · · · · · · · · · · · · · · ·	
Land	scape Waste Received	l (cu. vds): 2003, 200	4 & 2005
			Brush
cu. yds.		cu. yds.	cu. yds.
2003 422		932	0
2004 279		556	0
2005 264		528	0
Total l	andscape Waste Rec	eived (tons): 2003, 20	004 & 2005
Total	2003 tons per year	cived (tons). 2005, 20	355
	2004 tons per year		223
			264
	2005 tons per year		204
	2005 Amounts Ha	ad/Cald (aubia warda)	
		ed/Sold (cubic yards) Composted	
7 10 1			Chipped/Shredded
Land Reclamation		0	0
Daily Landfi	Daily Landfill Cover 0		0
Final Landfi	Final Landfill Cover 95		0
Land	Landscaping 51		0
Lanc	Land Application at Agronomic Rates		0
	ic ixaics		0
		49	0
Land Application at Agronom	Other		
Land Application at Agronom	Other FOTAL	49 195	0
Land Application at Agronom	Other FOTAL r backfill	195	
Land Application at Agronom Other waste was mixed with dirt for	Other FOTAL r backfill	195 entacts	
Land Application at Agronom	Other FOTAL r backfill	195	
Description Descri	Other FOTAL r backfill	ntacts Operator City of Nashville	
Land Application at Agronom Other waste was mixed with dirt for Owner	Other FOTAL r backfill	ntacts Operator City of Nashville Gary Winka	
Description Descri	Other FOTAL r backfill	ntacts Operator City of Nashville	
Description of Agronom Other waste was mixed with dirt for the company of the co	Other FOTAL r backfill	ntacts Operator City of Nashville Gary Winka	

	Landfill Compost Site (A	ounty Madison	
	 Munici	J	
		cation 4600 Cahokia Creek R	Road
	Locati		
	Hours of open		p.m.
	Waste Acc		
	C	Owner Laidlaw Waste System	
		erator Laidlaw Waste System	ns Inc.**
'Maximum ar	mount accepted 76,000 cu. yds. per year.		
		Facility Facts	
	Identification nu	1190250011	
	Date/Year Open - Date/Year O	Closed 5-1-90 -	
	Permit E	xpires 5-1-08*	
	Facility Inspect	ted By Illinois EPA, Collinsv Planning & Developm	ille Regional Office & Madison County ent Department
*Permit renew	yed for five more years on 10-2-03. Con	npost site expansion approved as o	of 3-8-04.
	Landscape Waste R	eceived (cu. yds): 2003, 20	004 & 2005
	Grass	Leaves	Brush
	cu. yds.	cu. yds.	cu. yds.
2003	18,740	14,574	8,327
2004	19,558	15,212	8,692
2005	19,990	15,548	8,885
	Total Landscape Was	te Received (tons): 2003,	2004 & 2005
	2003 tons per		8,368
	2004 tons per		9,005
	2005 tons per	•	8,712
	2003 tons per	ı yeai	0,712
	2005 A mou	ints Used/Sold (cubic yard	(a
	2003 Amou	` '	Chipped/Shredded
	Land Reclamation	Composted	
		0	0
	Daily Landfill Cover	44,423	0
	Final Landfill Cover	0	0
	Landscaping	0	0
Land Appl	lication at Agronomic Rates	0	0
	Other	0	0
	TOTAL	44,423	0
	IVIAL	11,122	· · · · · · · · · · · · · · · · · · ·
		Contacts	
Owner		Contacts Operator	
Laidlaw Wast	e Systems Inc.**	Laidlaw Waste Systems	s Inc **
Jay Ross	o Systems inc.	Jay Ross	
	G 1 D 1 D 0 D 07		
4600 Cahokia	Creek Road, P.O. Box 97	4600 Cahokia Creek Ro	oad, P.O. Box 97

**A subsidiary of Allied Waste Industries Inc., 6969 E. Mayo Boulevard, Scottsdale, AZ 85260, 480-627-2700. Regional Office: 13832 S. Kostner, Crestwood, IL 60445, 708-824-3060.

Roxana, IL 62084

2 618-656-6912

Roxana, IL 62084

2 618-656-6912

	Co	untv Marion	
	Municip		
	Loca		
	Locatio	n 2 618-548-2222	
	Hours of opera		o.m.
	Waste Acce		
		vner City of Salem, Public	
Maximum an	Oper nounts accepted 2,000 cu. yds. per year.	rator Salem Municipal Land	1111 #2
Maxiiiluiii aii	iounts accepted 2,000 cu. yds. per year.	Facility Facts	
	I.I. (**********************************	Facility Facts	
	Identification num		
	Date/Year Open - Date/Year Cl		
	Permit Exp		
	Facility Inspected	d By Illinois EPA, Collinsvi	lle Regional Office
Permit renew	ed for five more years on 6-15-04.		
	Landscape Waste Re	ceived (cu. yds): 2003, 20	04 & 2005
	Grass	Leaves	Brush
	cu. yds.	cu. yds.	cu. yds.
003	621	2,363	107
2004	663	2,790	42
005	244	1,675	110
	T-4-11 and same Ward	- D 1 (4) - 2002 (2004 0 2005
	•	e Received (tons): 2003, 2	
	2003 tons per		737
	2004 tons per		830
	2005 tons per	year	449
	2005 Amoun	nts Used/Sold (cubic yards	~)
	2005 Amoun	` '	/
	I and Dagle	Composted 0	Chipped/Shredded
	Land Reclamation		0
	Daily Landfill Cover	1,700	•
	Final Landfill Cover	0	0
	Landscaping	0	0
Land Appl	ication at Agronomic Rates	0	0
	Other	0	0
	TOTAL	1,700	0
		Contacts	
Owner		Operator	
City of Salem, John Pruden	Public Works Office	Salem Municipal Landf Jason Bruce	ĭII #2

101 S. Broadway

Salem, IL 62881-1669

☎ 618-548-2222 Ext. 27

900 E. Lake St.

2 618-548-7781

Salem, IL 62881-1669

Region Seven: Southern Illinois

Landfills Transfer Stations Compost Facilities



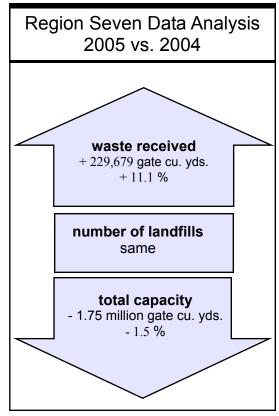
DuQuoin Mayor John Rednour accepted a "Green Communities" award from Illinois EPA recognizing the city's leadership on environmental issues.

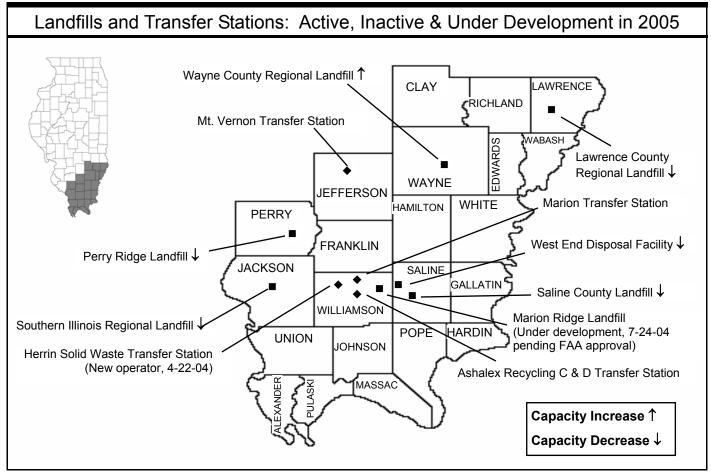
EGION SEVEN'S FIVE ACTIVE LANDFILLS ACCEPTED almost 2.3 million gate cubic yards of waste during 2005. This volume was up 11.1 percent, or almost 230,000 gate cubic yards more than 2004's total.

Southern Illinois Regional Landfill, near DeSoto, moved to 10th place in waste disposal ranking of all state landfills in 2005, and accounted for nearly 67 percent of the waste landfilled in the region during the year.

Lawrence County Regional Landfill, Sumner, accepted 66,924 gate cubic yards or 29 percent of its waste in 2005 from Indiana. Of the 1.5 million gate cubic yards of waste received by Southern Illinois Regional Landfill in 2005, 357,815 gate cubic yards, or 23 percent, came from Arkansas, Indiana, Kentucky and Missouri. Tons totaling 24,276 (19 percent of its waste stream) came to Perry Ridge Landfill from Missouri. West End Disposal Facility, Thompsonville, accepted 10,669 gate cubic yards or nine percent of its waste from Kentucky.

The regional percentage of imported waste is 20 percent, considerably less than Region Six (Metropolitan East St. Louis), where out-of-state waste comprised 55.5 percent of total waste landfilled. The state-wide average of imported waste is 13 percent.





Region Seven Solid Waste Statistics

Counties	22
Area (square miles)	8,421
Population (est.)	434,736

Landfill life expectancy Years remaining 51 *

Landfills
Active in 2005 6
Open into 2006 6
New in 2004 1

Transfer Stations
Active in 2005 4

Compost facilities
Active in 2005 2

Fifty-one (51) years of capacity life remains

As of Jan. 1, 2006, the region's landfills reported a total capacity of more than 117.8 million gate cubic yards, allowing 51 years of landfill life for the region. Three of the region's landfills: Southern Illinois Regional Landfill, Perry Ridge Landfill and West End Disposal Facility contain 81.1 percent of the capacity available in the region for waste disposal. They rank sixth, tenth, and 11th of all the State's 51 landfills reporting remaining capacity.

The largest of these landfills, Southern Illinois Regional Landfill, has almost 49.9 million cubic yards of capacity available. On July 2, 2004, this landfill's South Unit lateral expansion was approved. The landfill contains 143.3 acres and brought 20.6 million more in-place cubic yards of landfill capacity.

Perry Ridge Landfill opened in DuQuoin on Mar. 8, 2004

Landfill capacity needs in Region Seven are appeased for the time being by the opening of Perry Ridge Landfill, DuQuoin, on March 8, 2004. Perry Ridge Landfill expects to operate for 23 years. This landfill has an initial design capacity of 14.9 million airspace cubic yards. The site consists of Phase 1A (2.9 ac.) and Phase 1A-Southwest (3.2 ac.).

At Saline County Landfill, on Aug. 19, 2004, a 28.9 acre lateral expansion was approved for development, increasing future disposal capacity by 3.1 million cubic yards. The site accepted waste during January 2005 through Feb. 18, 2005, when it ceased accepting waste temporarily. On May 19, 2006, the landfill became active again and continued to be active through June 2006.

New cells opened in 2005 and early 2006 at Southern Illinois Regional Landfill, Wayne County Regional Landfill and West End Disposal Facility.

Landfills: Waste Accepted 2005; Remaining Capacities Jan. 1, 2006

			Was	tes	Capa	city	Disp. A	rea Close
	Municipality	County	Cu. Yds.	Rank ¹	Cu. Yds.	Rank ²	Acres	Year
Lawrence County Regional LF *	Sumner	Lawrence	229,724	37	8,811,000	23	42	2044
Perry Ridge Landfill * 3	DuQuoin	Perry	126,620	43	23,040,000	10	141	2029
Saline County Landfill 4	Harrisburg	Saline	23,365	49	5,694,000	30	49.4 l	Jnknown
Southern Illinois Regional Landfill * 5	DeSoto	Jackson	1,534,000	10	49,878,000	6	256.7	2039
Wayne County Regional Landfill	Fairfield	Wayne	257,927	35	7,725,000	26	82.93	2035
West End Disposal Facility *	Thompsonville	Saline	118,965	45	22,699,000	11	125	2042
Totals			2,290,601		117,847,000			

^{*} Four landfills accepted out-of-state waste from Arkansas, Indiana, Kentucky and Missouri during 2005, totaling 459,684 gate cubic yards, or 20% of the region's total.

^{*} Total remaining capacity (from table below) divided by total waste accepted. Tells how long the region may be served by local landfills at current disposal rates, barring capacity adjustments, until capacity is depleted.

¹ Standing among 51 landfills that accepted waste during 2005.

Standing among 51 landfills that reported capacity as of Jan. 1, 2006.

³ Permitted to open 12-12-03, began accepting waste on 3-8-04.

⁴ Unit 2's lateral expansion (28.9 acres) adding 3.1 million in-place cu. yds. was approved on 8-19-04.

⁵ South unit lateral expansion (143.3 ac.) approved on 7-2-04 adding 20.6 million in-place cu. yds. capacity.

County agencies inspect facilities; investigate dumping

The Illinois EPA has delegated inspection authority to local governments in Jackson, Perry and Wayne counties. A multiple county delegated partner is Ambraw Valley Solid Waste Agency that inspects Lawrence County Regional Landfill and several closed sites in Crawford, Lawrence and Richland counties.

Delegation agreements authorize these agencies to conduct many of the duties that would otherwise have to be performed by the Illinois EPA's Marion field office: investigating and enforcing suspected violations of land pollution laws and reports of open dumping, and inspecting landfills, transfer stations and compost facilities permitted through the Agency's Bureau of Land. (Inspections also include nonhazardous industrial waste landfills, or monofills, and landfills that closed prior to 2003; none of which are included in this report.)

Transfer station activity is underrepresented

In 2005, four active transfer stations played an important role in an area encompassing 8,421 square miles. All four facilities voluntarily reported to the Agency that they handled 126,222 tons of municipal waste during 2005.

Transfer Stations: Waste Handled 2005						
	Municipality	County	Tons			
Herrin Solid Waste	Herrin	Williamson	64,000			
Marion Transfer Station	Marion	Williamson	35,754			
Mt. Vernon Transfer Station	Mt. Vernon	Jefferson	26,243			
Ashalex Recycling C & D TS	Marion	Williamson	225			
Total			126,222			

Almost 2,000 tons of landscape waste accepted

The region's two compost facilities reported handling 1,999 tons of landscape waste, 45 percent more than the amount accepted in the previous year. An additional 623 tons were accepted in 2005.

Ashalex Recycling Compost Site, Marion, opened on Sept. 1, 2004.

Compost Facility: Waste Accepted 2005						
	Municipality	County	Tons			
New Earth	Carterville	Williamson	1,089			
Ashalex Recycling Compost ¹	Marion	Williamson	910			
Total			1,999			
¹ Open, 9-1-04						

Questions and Complaints

Illinois EPA Region Seven field office personnel investigate reports of suspected illegal waste disposal, and inspect the region's landfills, transfer stations and compost facilities, except in Crawford, Jackson, Perry, Lawrence, Richland and Wayne counties, where joint responsibility has been delegated to local authorities.

Questions or complaints concerning pollution control facilities, open dumping or other incidents should be directed to the office having jurisdiction over the site:

Illinois EPA, Bureau of Land 2309 W. Main St., Suite 116 Marion, IL 62959 Phone: 618-993-7200 Fax: 618-997-1281

Ambraw Valley Solid Waste Agency (Crawford, Lawrence & Richland Counties)

Counties)

777th and State St., P.O. Box 62 Bridgeport, IL 62417 Phone: 618-945-7707

Fax: 618-945-7118

Jackson County Health Department 415 Health Dept. Road

Box 307

Murphysboro, IL 62966-0307 Phone: 618-684-3143, Ext. 136

Fax: 618-684-6023

Perry County Solid Waste Mgt. Dept. Perry County Government Bldg. 3764 State Rt. 13/127, Room 103 Pinckneyville, IL 62274-1700 Phone: 618-357-3267

Fax: 618-357-3194

Wayne County Health Department 405 N. Basin Road, P.O. Box 645

Fairfield, IL 62837-0645 Phone: 618-842-5166 Fax: 618-842-3305

Municipal Waste Management Plans

The Solid Waste Planning and Recycling Act requires all Illinois counties and the City of Chicago to develop, adopt and implement 20-year municipal waste management plans.

Plans include programs and recommendations to achieve solid waste management goals, which typically include waste reduction, recycling, incineration and landfilling as program options.

The law requires each plan to include a program designed to recycle 15 percent of municipal waste by the end of the third year of the program and 25 percent of municipal waste by the end of the fifth year, depending upon the availability of markets.

Every five years, each plan must identify changes in planning areas, evaluate progress in plan implementation and, if necessary, revise plan recommendations and goals. The county also has the option of updating its solid waste generation data. The plan is then submitted to the Illinois EPA for review and comment.

Five year plan updates have been adopted by Edwards, Franklin, Gallatin, Hardin, Jackson, Jefferson, Lawrence, Massac, Perry, Pope, Richland, Saline, Union, Wabash, Wayne, and White counties.

Ten year plan updates have been completed by Clay, Edwards, Gallatin, Lawrence, Richland, Saline, Wabash, Wayne and White counties.

Questions concerning these plans and their availability should be directed to the appropriate local administrators listed in Appendix K of this report.

Details concerning Region Seven landfills, transfer stations and compost facilities follow on pages R7.5 through R7.17.

Multiple year recycling rate average is 15.1 percent

Each year, the Agency seeks information regarding recycling and waste generation rates.

Southern Illinois is closer to Indiana and Kentucky recyclable material markets, than to Illinois markets. Rates ranged from 3.4 to a high of 35.0 percent, yielding a multi-year average of 15.1 percent.

Six of 22 counties in the region offered current data, yielding a survey response rate of 27 percent. The rest of the counties had data from 1994-2004, and one had no data at all. ◆

Municipal Waste Recycled

	Estimated	Waste Generated		Waste I	Recycled
County	Population	Tons	PCD	Tons	Percent
Alexander	9,590	10,151	5.8	463	4.6
Clay	14,450	12,778	4.8	2,989	23.4
Edwards	6,950	7,823	6.2	2,735	35.0
Franklin ¹	40,679	30,900	4.2	4,650	15.0
Gallatin	6,178	3,890	3.5	506	13.0
Hamilton ²	8,621	N/A	N/A	N/A	N/A
Hardin	4,800	5,081	5.8	226	4.4
Jackson ³	59,612	77,402	7.1	18,025	23.3
Jefferson	38,966	36,800	5.2	9,680	26.3
Johnson	12,878	12,926	5.5	484	3.7
Lawrence	15,287	12,833	4.6	800	6.2
Massac	15,161	15,218	5.5	642	4.2
Perry	23,000	17,630	4.2	1,847	10.5
Pope	4,600	6,826	8.1	230	3.4
Pulaski	7,348	7,644	5.7	328	4.3
Richland	16,042	13,467	4.6	1,800	13.4
Saline	26,245	16,855	3.5	2,191	13.0
Union	18,293	18,362	5.5	766	4.2
Wabash	12,731	14,518	6.2	2,955	20.4
Wayne	16,903	11,414	3.7	1,973	17.3
White	15,239	9,595	3.5	1,247	13.0
Williamson	61,163	47,595	4.3	4,465	9.4
Totals	434,736	389,708	4.9	59,002	15.1% ⁴

¹ Has a solid waste ordinance

² Has not adopted or updated a plan, and therefore no data has ever been reported

³ Has residential and commercial recycling ordinances

⁴ Regional average

Lawrence County Regional Landfill					
County	Lawrence				
Municipality	Sumner				
Location	Illinois Route 250, Road 550 East, Rt. 3				
Location T	618-936-9035				
Hours of operation	MonSat.: 6 a.m 6 p.m.				
Waste accepted	Municipal, nonhazardous special				
Tipping fee	\$31.50 per ton				
Owner	Waste Management of Illinois Inc.**				
Operator	Waste Management of Illinois Inc.**				

Facility Facts				
Identification number	1010100002			
Design capacity, cu.yds.	4,788,000			
Total permitted landfill area, acres	75			
Permitted disposal area, acres	42			
Highest permitted elevation, feet (msl)	620			
Leachate monitoring stations	1			
Groundwater monitoring wells	8			
Methane collection system	None			
Years remaining, estimated by landfill	38			
Date/year to open Date/year to close	4-1-98 - 2044			
Years remaining, estimated by landfill	38			

Waste Received: 2003, 2004, 2005

	TOTAL WASTE ACCEPTED			OUT-OF-STATE WASTE ACCEPTED		
	gate cu. yds	tons	tons/day	gate cu/yds.	tons	% of total
2003	180,172	54,598	210	19,336	5,859	11
2004	231,717	70,217	270	72,311	21,912	31
2005	229,724	69,613	268	66,924	20,280	29
2003 State	of Origin: Illinois, Indiana	2004 Sta	te of Origin: Illino	is, Indiana 2005 St	tate of Origin: Ill	inois, Indiana

Remaining Capacities: J	Jan. 1, 2005 and Jan. 1, 200	6
2005 certified gate cu. yds. (tons)	9,086,000	(2,753,000)
2006 certified gate cu. yds. (tons)	8,811,000	(2,670,000)

Audits and Inspections					
Solid Waste Mgt. Fees paid in 2005	\$139,284				
Facility inspected by	Illinois EPA, Marion Regional Office & Ambraw Valley Solid				
	Waste Agency				

Contacts

OwnerOperatorWaste Management of Illinois Inc.**Waste Max

601 Madison Road
East St. Louis, IL 62201
Contact: Ernest H. Dennison

☎ 618-271-6788 Ext. 122

Waste Management of Illinois Inc.**
601 Madison Road
East St. Louis, IL 62201
Contact: Ernest H. Dennison

☎ 618-271-6788 Ext. 122

^{**}A subsidiary of Waste Management of IL & Waste Management Inc. Midwest, 1001 Fannin, Suite 4000, Houston, TX 77002, 713-512-6200. Regional Office: Waste Management of Illinois Inc., 1411 Opus Place, Suite 400, Downers Grove, IL 60515, 630-724-8400.

Marion Ridge Landfill (Under Development)

County	Williamson
Municipality	Marion
Location	Skyline Drive
Location 2	N/A
Hours of operation	N/A
Waste accepted	Municipal, nonhazardous special
Tipping fee	N/A
Owner	Kibler Development Corp.
Operator	Marion Ridge Landfill

Facility Facts

racinty racts		
Identification number	1990555136	
Design capacity, cu.yds.	37,150,000*	
Total permitted landfill area, acres	358	
Permitted disposal area, acres	189	
Highest permitted elevation, feet (msl)	640	
Leachate monitoring stations	N/A	
Groundwater monitoring wells	38	
Methane collection system	Flare (not installed yet)	
Years remaining, estimated by landfill	20	
Date/year to open Date/year to close	N/A - 2022	
AT 1011 1 1 1 1 1 1 1 1 1 1 1 1 1 1 1 1 1	1111 1/2 D 1/2 1 1 1 1 1 1 7 7 24 04 1 4	

^{*}Landfills under development report design capacity rather than available capacity. Permit issued to develop site on 7-24-04, but it needs Federal Aviation Administration (FAA) review and action before construction can begin.

Waste Received: 2003, 2004, 2005

	ТОТ	AL WASTE ACCEPTE	D	OUT-OF-ST	ATE WASTE AG	CCEPTED
	gate cu. yds	tons	tons/day	gate cu/yds.	tons	% of total
2003	0	0	0	0	0	0
2004	0	0	0	0	0	0
2005	0	0	0	0	0	0
2003 State	of Origin: N/A	2004 State of Origin: N	I/A 2005 Sta	te of Origin: N/A		

Remaining Capacities: Jan. 1, 2005 and Jan. 1, 2006

2005 certified gate cu. yds. (tons)	0	(0)
2006 certified gate cu. yds. (tons)	0	(0)

Audits and Inspections

Solid Waste Mgt. Fees	paid in 2005	N/A

Facility inspected by Illinois EPA, Marion Regional Office

Contacts

Owner

Kibler Development Corp. 290 S. Main Place Carol Stream, IL 60188 Contact: Jane G. Witheridge

2 630-653-3700

Operator

Marion Ridge Landfill 290 S. Main Place Carol Stream, IL 60188 Contact: Jane G. Witheridge

2 630-653-3700

Perry Ridge Landfill

County	Perry
Municipality	DuQuoin
Location	6305 Sacred Heart Road
Location 2	618-357-5577
Hours of operation	MonFri.: 7 a.m 5 p.m.; Sat.: 7 a.m noon
Waste accepted	Municipal, nonhazardous special
Tipping fee	\$27.50 per ton
Owner	GERE Properties Inc.
Operator	Perry Ridge Landfill Inc.

Facility Facts

Facility Facts		
Identification number	1450105039	
Design capacity, cu.yds.	14,872,900	
Total permitted landfill area, acres	373	
Permitted disposal area, acres	141*	
Highest permitted elevation, feet (msl)	516	
Leachate monitoring stations	4	
Groundwater monitoring wells	31	
Methane collection system	Planned	
Years remaining, estimated by landfill	23	
Date/year to open Date/year to close	3-8-04 - 2029	
*P 2000 064 I.F.M. 1 #1 i.m. 1 12 12 02 11 11 11 12	The 1-101 1011 and 11 and 11 and 11 and 12 and 12 and 13 and 14 and 15 a	

^{*}Permit 2000-064-LF Mod. #1 issued on 12-12-03 allowed site to open. The landfill actually started accepting waste on 3-8-04. Years remaining and year to close are based on assumed annual waste disposal rate of 1,000,000 cu. yds. The disposal area consists of Phase 1A (2.9 acres) and Phase 1A-Southwest (3.2 acres).

Waste Received: 2003, 2004, 2005

	ТОТ	TOTAL WASTE ACCEPTED		OUT-OF-STATE WASTE ACCEPTED		CEPTED
	gate cu. yds	tons	tons/day	gate cu/yds.	tons	% of total
2003	0	0	0	0	0	0
2004	68,500	20,758	80	0	0	0
2005	126,620	38,370	148	24,276	7,356	19
2003 State	of Origin: N/A	2004 State of Origin:	Illinois only	2005 State of Origin:	Illinois, Missouri	

Remaining Capacities: Jan. 1, 2005 and Jan. 1, 2006

2005 certified gate cu. yds. (tons)	23,209,000	(7,033,000)
2006 certified gate cu. yds. (tons)	23,040,000	(6,982,000)

Audits and Inspections

Solid Waste Mgt.	Fees paid in 2005	\$52,630

Facility inspected by Illinois EPA, Marion Regional Office & Perry County Solid

Waste Management Department

Contacts

Owner

GERE Properties Inc. 290 S. Main Place Carol Stream, IL 60188 Contact: Jane G. Witheridge

2 630-653-3700

Operator

Perry Ridge Landfill Inc. 290 S. Main Place Carol Stream, IL 60188 Contact: Jane G. Witheridge

2 630-653-3700

Saline County Landfill (Active)*

County	Saline
Municipality	Harrisburg
Location	5000 Whitesville Road
Location 2	618-252-0237
Hours of operation	MonFri.: 6 a.m 6 p.m.; Sat.: 6 a.m 1 p.m.
Waste accepted	Municipal, nonhazardous special
Tipping fee	Unknown
Owner	Saline County Landfill IL Inc.**
Operator	Saline County Landfill IL Inc.**

^{*}The landfill accepted waste for disposal during Jan. until Feb. 18, 2005, when it ceased accepting waste temporarily. On 2-15-06, the landfill accepted some wastes that were exempt from state solid waste management fees. On 5-19-06, the landfill became active again and continued to be active through 6-06.

Facility Facts		
Identification number	1658080001	
Design capacity, cu.yds.	3,113,575	
Total permitted landfill area, acres	29.2	
Permitted disposal area, acres	49.4*	
Highest permitted elevation, feet (msl)	495	
Leachate monitoring stations	6	
Groundwater monitoring wells	35	
Methane collection system	In-place active system, 9 wells	
Years remaining, estimated by landfill	Unknown	
Date/year to open Date/year to close	9-15-83 - Unknown	
MD 1/3 5 1 //17 1 0 10 04 d 1 1 1 4 CTI	. 01 1 . 1	

^{*}Permit Mod. #17 approved on 8-19-04, the development of Unit 2's lateral expansion (28.9 acres) adding 3.1 million cubic yards additional in-place net disposal capacity.

Waste Received: 2003, 2004, 2005						
	TOTAL WASTE ACCEPTED			OUT-OF-STATE WASTE ACCEPTED		
	gate cu. yds	tons	tons/day	gate cu/yds.	tons	% of total
2003	45	14	0	0	0	0
2004	27,063	8,201	32	1,919	582	7
2005	23,365	7,080	27	0	0	0
2003 State	e of Origin: Illinois only	2004 State of	Origin: Illinois K	entucky 2005 Stat	e of Origin: Illin	ois only

Remaining Capacities:	Jan. 1, 2005 and Jan. 1, 2006	
2005 certified gate cu. yds. (tons)	5,699,000	(1,727,000)
2006 certified gate cu. yds. (tons)	5,694,000	(1,725,000)

Audits and Inspections				
Solid Waste Mgt. Fees paid in 2005	\$3,287			
Facility inspected by	Illinois EPA, Marion Regional Office			

Contacts

Saline County Landfill IL Inc.**

716 Skyline Dr. Marion, IL 62959 Contact: Kenneth Wuehler

Owner

2 618-842-4294

Operator

Saline County Landfill IL Inc.**

716 Skyline Dr. Marion, IL 62959 Contact: Kenneth Wuehler

2 618-842-4294

^{**}A subsidiary of Allied Waste Industries Inc., 6969 E. Mayo Boulevard, Scottsdale, AZ 85260, 480-627-2700. Regional Office: 13832 S. Kostner Ave., Crestwood, IL 60445, 708-824-3060.

Southern Illinois Regional Landfill

County	Jackson
Municipality	DeSoto
Location	1540 Landfill Road
Location 2	618-867-2356
Hours of operation	MonFri.: 6 a.m 6 p.m.; Sat.: 6 a.m 5 p.m.
Waste accepted	Municipal, nonhazardous special
Tipping fee	\$7.50 per cubic yard
Owner	Southern Illinois Regional Landfill Inc.**
Operator	Southern Illinois Regional Landfill Inc.**

Facility Facts

racinty racis				
Identification number	0770200002			
Design capacity, cu.yds.	45,150,000			
Total permitted landfill area, acres	290.5			
Permitted disposal area, acres	256.7*			
Highest permitted elevation, feet (msl)	560			
Leachate monitoring stations	6			
Groundwater monitoring wells	51			
Methane collection system	Gas-to-Energy (planned)			
Years remaining, estimated by landfill	33			
Date/year to open Date/year to close	1975 - 2039			
MD 135 1 100 1 7 0 04 1 1 1 1 1 1 1 1 1 1 1 1 1 1 1 1 1				

^{*}Permit Mod. #30 approved on 7-2-04, a lateral expansion of the South Unit that expanded the landfill footprint by 143.3 acres and added about 20.6 million in-place cubic yards of airspace, and 29 more years of landfill life. The local siting approval for this expansion has been upheld, after being appealed. Mod. #32 approved on 1-10-05 that Cell A (8.5 ac.) may operate and waste disposal in that area began in March 2005. Cell B (7.7 acres) opened on 9-8-05. Mod. #36 on 3-6-06 approved re-circulation of leachate in the South Unit.

Waste Received: 2003, 2004, 2005

, , , , , , , , , , , , , , , , , , ,						
	TOTAL	WASTE ACCEPT	ED	OUT-OF-STATE WASTE ACCEPTED		
	gate cu. yds	tons	tons/day	gate cu/yds.	tons	% of total
2003	1,190,007	360,608	1,387	451,695	136,877	38
2004	1,311,738	397,496	1,529	489,682	148,388	37
2005	1,534,000	464,848	1,788	357,815	108,429	23
2003 State	e of Origin: Illinois, K	entucky, Missouri	2004 State of O	rigin: Arkansas, Illir	nois, Kentucky, Miss	souri 2005 State

of Origin: Arkansas, II	linois, Indiana, Kentucky, Missouri			
	Remaining Capacities: J	Jan. 1, 2005 and Jan. 1, 2006		
	2005	51 150 000	(15 500 000)	

Temming enpue	101001 04111 1, 2000 4114 04111 1, 2000	
2005 certified gate cu. yds.	(tons) 51,150,000	(15,500,000)
2006 certified gate cu. yds.	(tons) 49,878,000	(15,115,000)

Audits and Inspections Solid Waste Mgt. Fees paid in 2005 \$678,356

Facility inspected by

Illinois EPA, Marion Regional Office & Jackson County Health
Department

Contacts

Owner Operator

Southern Illinois Regional Landfill Inc.**
1540 Landfill Road
DeSoto, IL 62924
Contact: Gary Pearson

☎ 618-867-2356

Southern Illinois Regional Landfill Inc.**
1540 Landfill Road
DeSoto, IL 62924
Contact: Gary Pearson

☎ 618-867-2356

**A subsidiary of Republic Services Inc., 110 SE 6th St., Suite 2800, Ft. Lauderdale, FL 33301, 954-769-2400.

Wayne County Regional Landfill County Wayne Municipality Fairfield Location State Route 15 West, RR 1, Box 214 Location ★ 618-842-4294 Hours of operation Waste accepted Municipal, nonhazardous special Tipping fee \$26 per ton

Wayne County Regional Landfill**
Wayne County Regional Landfill**

Owner

Operator

Facility Facts		
Identification number	1918040003	
Design capacity, cu.yds.	6,239,276.5	
Total permitted landfill area, acres	182.7	
Permitted disposal area, acres	82.93*	
Highest permitted elevation, feet (msl)	530	
Leachate monitoring stations	4	
Groundwater monitoring wells	32	
Methane collection system	Flares (planned)	
Years remaining, estimated by landfill	30	
Date/year to open Date/year to close	1989 - 2035	
*Area IID is permitted to operate 2-23-06.		

Waste Received: 2003, 2004, 2005

	TOTAL WASTE ACCEPTED		OUT-OF-STATE WASTE ACCEPTED			
	gate cu. yds	tons	tons/day	gate cu/yds.	tons	% of total
2003	496,317	150,399	578	0	0	0
2004	270,104	81,850	315	0	0	0
2005	257,927	78,160	301	0	0	0
2003 State	e of Origin: Illinois only	2004 State o	f Origin: Illinois only	2005 State of C	rigin: Illinois only	

Remaining Capacities: Jan. 1, 2005 and Jan. 1, 2006				
2005 certified gate cu. yds. (tons)	7,640,000	(2,315,000)		
2006 certified gate cu. yds. (tons)	7,725,000	(2,341,000)		

Audits and Inspections				
Solid Waste Mgt. Fees paid in 2005	\$140,281			
Facility inspected by	Illinois EPA, Marion Regional Office & Wayne County Health Department			

Contacts

Owner Operator

Wayne County Regional Landfill** State Route 15 West, RR #1, Box 214 Fairfield, IL 62837

Contact: Kenneth Wuehler

2 618-842-4294

Wayne County Regional Landfill** State Route 15 West, RR #1, Box 214

Fairfield, IL 62837 Contact: Kenneth Wuehler ☎ 618-842-4294

**A subsidiary of Allied Waste Industries Inc., 6969 E. Mayo Boulevard, Scottsdale, AZ 85260, 480-627-2700. Regional Office: 13832 S. Kostner, Crestwood, IL 60445, 708-824-3060.

West End Disposal Facility

County	Saline
Municipality	Thompsonville
Location	1710 McFarland Road
Location 2	618-268-9412
Hours of operation	MonFri.: 6 a.m 4 p.m.; Sat.: 7 a.m 3 p.m.
Waste accepted	Municipal, nonhazardous special
Tipping fee	Varies
Owner	Landfill LLC
Operator	Landfill LLC

Facility Facts

1 acmity 1 acts	
Identification number	1650155005
Design capacity, cu.yds.	14,464,000
Total permitted landfill area, acres	252
Permitted disposal area, acres	125*
Highest permitted elevation, feet (msl)	505
Leachate monitoring stations	5
Groundwater monitoring wells	33
Methane collection system	None
Years remaining, estimated by landfill	36
Date/year to open Date/year to close	10-25-02 - 2042
*Phase 2 opened on 2.18.04 Permit Mod. #6 approved Phase	2 Call Lon 4 21 06

Phase 2 opened on 2-18-04. Permit Mod. #6 approved Phase 2, Cell I on 4-21-06.

Waste Received: 2003, 2004, 2005

	TOTAL '	TOTAL WASTE ACCEPTED		OUT-OF-STATE WASTE ACCEPTED		CEPTED
	gate cu. yds	tons	tons/day	gate cu/yds.	tons	% of total
2003	123,651	37,470	144	4,497	1,363	4
2004	151,800	46,000	177	9,678	2,933	6
2005	118,965	36,050	139	10,669	3,233	9
2003 State	e of Origin: Illinois, Ke	entucky 2004 St	tate of Origin: Illii	nois, Kentucky	2005 State of Origin:	Illinois, Kentucky

Remaining Capacities: Jan. 1, 2005 and Jan. 1, 2006

2005 certified gate cu. yds. (tons)	22,813,000	(6,913,000)
2006 certified gate cu. yds. (tons)	22,699,000	(6,878,000)

Audits and Inspections

Solid Waste Mgt. Fees paid in 2005	\$52,630
Facility inspected by	Illinois EPA, Marion Regional Office

Contacts

Owner

Landfill LLC 622 N. Granger, P.O. Box 544 Harrisburg, IL 62946 Contact: Rick Lane

2 618-268-9412

Operator

Landfill LLC

622 N. Granger, P.O. Box 544 Harrisburg, IL 62946 Contact: Rick Lane

2 618-268-9412

County	Williamson
Municipality	Marion
Location	Abandoned county road near Skyline Road
Location 2	N/A
Hours of operation	MonFri.: 7 a.m 5 p.m.
Waste accepted	Waste wood, C & D debris recycling*
Tipping fee	N/A
Owner	McVicker Farms
Operator	McVicker Excavating Inc.

^{*}Maximum volume of C & D debris stored shall not exceed 80 cu. yds. Waste wood storage volume should not exceed 750 cu. yds.

Facility Facts

Identification number	1990555107
Opened, year	6-8-04*
Facility acreage	2.5
10001	

^{*}Operating permit granted, 6-8-04.

Waste Received: 2003, 2004, 2005

	Tons per year	Tons per day (average)
2003	0	0
2004	120	1
2005	225	1

Inspections

Facility inspected by Illinois EPA, Marion Regional Office

Contacts

Owner Operator

McVicker FarmsMcVicker Excavating Inc.Jim McVickerJim McVicker111 S. McVicker Dr.111 S. McVicker Dr.Energy, IL 62933Energy, IL 62933☎ 618-942-3880☎ 618-942-3880

Herrin Solid Waste Transfer Station* (Active)

County	Williamson
Municipality	Herrin
Location	Cemetery Road & College Street
Location 2	N/A
Hours of operation	MonSat.: 7 a.m 3 p.m.
Waste accepted	Municipal
Tipping fee	N/A
Owner	City of Herrin
Operator	Allied Waste Transportation Inc.**

*New operator as of 4-22-04.

Facility Facts

Identification number	1990400014
Opened, year	2001
Facility acreage	3.4

Waste Received: 2003, 2004, 2005

	Tons per year	Tons per day (average)
2003	0	0
2004	0	0
2005	64,000	250

Inspections

Facility inspected by Illinois EPA, Marion Regional Office

Contacts

Owner	Operator

City of Herrin Allied Waste Transportation Inc.**

Victor M. Ritter, Mayor Ken Miller

300 N. Park Ave. 716 Skyline Drive

Herrin, IL 62948 Marion, IL 62959

☎ 618-942-6166 ☎ 618-997-9561

^{**}A subsidiary of Allied Waste Industries Inc., 6969 E. Mayo Boulevard, Scottsdale, AZ 85260, 480-627-2700. Regional Office: 13832 S. Kostner Ave., Crestwood, IL 60445, 708-824-3060.

Marion Transfer Station (Active)

County	Williamson
Municipality	Marion
Location	1410 W. Longstreet Road
Location T	800-631-1156
Hours of operation	MonSun.: 6:30 a.m 4 p.m.
Waste accepted	Municipal
Tipping fee	\$37/ton with \$20 minimum
Owner	City of Marion
Operator	Continental Waste Industries of Illinois Inc.**
·	-

Facility Facts

Identification number	1998560011
Opened, year	1987
Facility acreage	2.9

Waste Received: 2003, 2004, 2005

	Tons per year	Tons per day (average)
2003	32,928	115
2004	0	0
2005	35,754	140

Inspections

Facility inspected by Illinois EPA, Marion Regional Office

Contacts

City of Marion

Continental Waste Industries of Illinois Inc.**

Robert L. Butler, Mayor

Tom Emling

100 Tower Square Plaza

Marion, IL 62959

DeSoto, IL 62924

618-997-2592

618-867-3397

^{**}A subsidiary of Republic Services Inc., 110 SE 6th St., Suite 2800, Ft. Lauderdale, FL 33301, 954-769-2400.

Mt. Vernon Transfer Station (Active)

County	Jefferson
Municipality	Mt. Vernon
Location	1106 Rackaway Dr.
Location 2	800-631-1156
Hours of operation	MonFri.: 6 a.m 10 p.m.; Sat.: 7 a.m 1 p.m.
Waste accepted	Municipal*
Tipping fee	\$37/ton with \$20 minimum
Owner	Continental Waste Industries of Illinois Inc.**
Operator	Continental Waste Industries of Illinois Inc.**
*Restricted to wastes generated within Mt. Vernon's city limits.	New scale and scale house approved 5-25-05

*Restricted to wastes generated within Mt. Vernon's city limits. New scale and scale house approved 5-25-05.

Facility Facts

Identification number	0818100011
Opened, year	1985
Facility acreage	7.8

Waste Received: 2003, 2004, 2005

	Tons per year	Tons per day (average)
2003	27,328	95
2004	0	0
2005	26,243	102

Inspections

Facility inspected by Illinois EPA, Marion Regional Office

Contacts

Owner	Operator

Continental Waste Industries of Illinois Inc.**
Tom Emling

1540 Landfill Road, P.O. Box 690

DeSoto, IL 62924 **2** 618-867-3397

Continental Waste Industries of Illinois Inc.**

Tom Emling

1540 Landfill Road, P.O. Box 690

DeSoto, IL 62924 **☎** 618-867-3397

^{**}A subsidiary of Republic Services Inc., 110 SE 6th St., Suite 2800, Ft. Lauderdale, FL 33301, 954-769-2400.

nty Williamson	
ion N. Skyline Drive	
■ N/A	
ion MonFri.: 8 a.m 5 p	o.m.
tor McVicker Excavating	Inc.
7 111 77 1	
· ·	
ber 1990555107	
sed 9-1-04* -	
res 4-1-07	
By Illinois EPA, Marion F	Regional Office
eived (cu. vds): 2003, 20	004 & 2005
<u> </u>	Brush
	cu. yds.
0	0
1,008	1,720
700	5,100
Received (tons): 2003.	2004 & 2005
	0
	460
	910
<u>.ai</u>	710
s Usad/Sald (cubic yard	<i>a)</i>
<u> </u>	Chipped/Shredded
	0
	0
	0
0	0
0	0
0	0
0	0
Contacts	
Operator	
McVicker Excavating I	nc.
James McVicker	• •
l i t n t	MonFri.: 8 a.m 5 ped Grass, leaves, brush* McVicker Farms McVicker Excavating Facility Facts Der 1990555107 Sed 9-1-04* - Tes 4-1-07 By Illinois EPA, Marion Facived (cu. yds): 2003, 20 Leaves cu. yds. 0 1,008 700 Received (tons): 2003, 20 Received (tons): 2003, 20 Composted 0 0 0 0 0 0 Contacts

111 S. McVicker Dr.

Energy, IL 62933 **2** 618-942-3880

111 S. McVicker Dr.

Energy, IL 62933 **2** 618-942-3880

	rth (Active)	W:11:	
	County Municipality	Williamson Carterville	
	Location	11189 Samuel Road	
	Location 2	618-985-5007	
	Hours of operation		p.m.; by appointment 8 a.m 6 p.m
	.	seven days a week	1 7 7 11
	Waste Accepted	Grass, leaves, brush*	
	Owner	Joseph Groskind	
	Operator 115 000	Joseph Groskind	
*Maxımum a	mounts accepted 15,000 cu. yds. per year.	T. 1	
		lity Facts	
	Identification number	1998520006	
	Date/Year Open - Date/Year Closed	4-4-90 -	
	Permit Expires	4-1-08*	
	Facility Inspected By	Illinois EPA, Marion Reg	gional Office
*Permit renev	wed on 7-30-03 for five more years.		
	Landscape Waste Received	d (cu. yds): 2003, 2004	1 & 2005
	Grass	Leaves	Brush
	cu. yds.	cu. yds.	cu. yds.
2003	265	5,013	1,276
2004	275	3,257	1,339
2005	250	4,236	950
	Total Landscape Waste Rec		
	2003 tons per year		557
	2004 tons per year		916
	2005 tons per year	1,0	089
	2005 Amounts Us	sed/Sold (cubic yards)	
		Composted	Chipped/Shredded
	Land Reclamation	0	0
	Daily Landfill Cover	0	0
	Final Landfill Cover	0	0
	Landscaping	325	0
	lication at Agronomic Rates	0	0
Land App		0	0
Land App	Other		
Land App	Other	325	0
Land App	Other TOTAL	325	0
Land App	TOTAL		0
	TOTAL	ontacts	0
Owner	TOTAL	ontacts Operator	0
Owner Joseph Grosk	TOTAL	Ontacts Operator Joseph Groskind	0
Cand App Owner Joseph Grosk 11189 Samue Carterville, II	TOTAL Co	ontacts Operator	0

Solid Waste Landfills

Appendices A, B, C & D



The footprint of Southern Illinois Regional Landfill, DeSoto, expanded horizontally by 143.5 acres in 2004. Landfill inspectors monitor the process of cell construction, such as the installation of the leachate collection system. After construction quality testing, the landfill operator will ask Illinois EPA for permission to begin accepting waste in the cell.

Solid Waste Landfill Owners and Operators Alphabetic by Facility

Landfill Name	Municipality	Owner	Operator	Status	Page
ADS/McLean County Landfill #2*	Bloomington	American Disposal Services of Illinois ¹	American Disposal Services of Illinois	4	R4.5
Atkinson Landfill	Atkinson	Atkinson Landfill Co.	Atkinson Landfill Co.	UD	R3.5
Bond County Landfill Inc.	Greenville	Bond County Landfill Inc. 1	Bond County Landfill Inc. ¹	Α	R6.5
Brickyard Disp. and Recyc. Inc.	Danville	Brickyard Disposal and Recycling Inc. ¹	Brickyard Disposal and Recycling Inc.	¹ A	R4.6
CID RDF***	Calumet City	Waste Management of Illinois Inc. ²	Waste Management of Illinois Inc. 2	Α	R2.9
Clinton Landfill #2	Clinton	Clinton Landfill Inc. ³	Clinton Landfill Inc. ³	Α	R4.7
Congress Development Company	Hillside	Congress Development Co.	John Sexton Sand & Gravel Corp.	Α	R2.10
Cottonwood Hills RDF	Marissa	Waste Management of Illinois Inc. 2	Waste Management of Illinois Inc. 2	Α	R6.6
Countryside Landfill Inc.	Grayslake	Countryside Landfill Inc. 2	Countryside Landfill Inc. 2	Α	R2.11
DeKalb County Landfill	DeKalb	Waste Management of Illinois Inc. 2	Waste Management of Illinois Inc. 2	Α	R1.5
Envirofil of Illinois Inc. *	Macomb	Waste Management of Illinois Inc. 2	Waste Management of Illinois Inc. 2	Α	R3.6
Environtech Inc.	Morris	Environtech Inc. 1	Environtech Inc. 1	Α	R2.12
Envotech-Illinois LLC	Litchfield	Envotech-Illinois LLC 1	Envotech-Illinois LLC 1	Α	R5.5
ERC Coles County Landfill	Charleston	Environmental Reclamation Co. 1	Environmental Reclamation Co. 1	Α	R4.8
Five Oaks Recyc. and Disp. Facility	Taylorville	Waste Management of Illinois Inc. 2	Waste Management of Illinois Inc. 2	Α	R5.6
Freeport Municipal Landfill #4 a	Freeport	City of Freeport	City of Freeport	С	R1.6
Illinois Landfill	Hoopeston	Illinois Landfill Inc. ¹	Illinois Landfill Inc. 1	Α	R4.9
Indian Creek Landfill No. 2 b	Hopedale	Tazewell County Landfill Inc. 3	Tazewell County Landfill Inc. 3	Α	R3.7
Kankakee Recyc. and Disp. Facility c	Chebanse	Waste Management of Illinois Inc. 2	Waste Management of Illinois Inc. 2	Α	R2.13
Knox County Landfill #3	Oneida	Knox County Landfill Committee	Knox County Landfill #3	Α	R3.8
LandComp Landfill	Ottawa	LandComp Corp. 1	LandComp Corp. 1	Α	R1.7
Landfill 33 Ltd.	Effingham	Wendt Family Trust, Landfill 33 Ltd.	Landfill 33 Ltd.	Α	R4.10
Laraway Recyc. and Disp. Facility	Elwood	Waste Management of Illinois Inc. 2	Waste Management of Illinois Inc. 2	Α	R2.14
Lawrence County Regional LF	Sumner	Waste Management of Illinois Inc. 2	Waste Management of Illinois Inc. 2	Α	R7.5
Lee County Landfill Inc. **	Dixon	Lee County Landfill Inc. 1	Lee County Landfill Inc. 1	Α	R1.8
Livingston Landfill*	Pontiac	American Disposal Services of Illinois ¹	American Disposal Services of Illinois	¹ A	R4.11
Marion Ridge Landfill	Marion	Kibler Development Corp.	Marion Ridge Landfill	UD	R7.6
Milam Recyc. and Disp. Facility*	East St. Louis	Waste Management of Illinois Inc. 2	Waste Management of Illinois Inc. 2	Α	R6.7
Onyx Orchard Hills Landfill*	Davis Junction	Onyx Orchard Hills Landfill Inc. 4	Onyx Orchard Hills Landfill Inc. 4	Α	R1.9
Onyx Valley View Landfill Inc.	Decatur	Onyx Valley View Landfill Inc. 4	Onyx Valley View Landfill Inc. 4	Α	R4.12
Onyx Zion Landfill	Zion	Onyx Zion Landfill Inc. ⁴	Onyx Zion Landfill Inc. 4	Α	R2.15
Peoria City/County Landfill #2	Brimfield	Joint City and County of Peoria	Waste Management of Illinois Inc. 2	Α	R3.9
Peoria Disposal Co. Inc.	Peoria	Peoria Disposal Co. Inc.	Peoria Disposal Co. Inc.	Α	R3.10
Perry Ridge Landfill ^d	DuQuoin	GERE Properties Inc.	Perry Ridge Landfill Inc.	Α	R7.7
Pike County Landfill	Baylis	Pike County Landfill Inc. 3	Pike County Landfill Inc. 3	Α	R5.7
Prairie Hill Recyc. and Disp. Facility	Morrison	Whiteside County	Waste Management of Illinois Inc. 2	Α	R1.10
Prairie View Recyc. and Disp. Facility	^e Wilmington	Will County Land Use Department	Waste Management of Illinois Inc. 2	Α	R2.16
Quad Cities Landfill, Phase IV	Milan	Millennium Waste Inc.	Millennium Waste Inc.	Α	R3.11
RCS Inc. Landfill [†]	Jerseyville	RCS Inc. Landfill ¹	RCS Inc. Landfill 1	Α	R5.8
River Bend Prairie Landfill	Dolton	Land & Lakes Co.	Land & Lakes Co.	Α	R2.17
Rochelle Municipal Landfill No. 2	Rochelle	City of Rochelle	Rochelle Waste Disposal LLC	Α	R1.11
Roxana Landfill Inc. *	Roxana	Roxana Landfill Authority Inc. 1	Roxana Landfill Authority Inc. 1	Α	R6.8
Salem Municipal Landfill #2	Salem	City of Salem, Mayor's Office	Salem Municipal Landfill #2	Α	R6.9
Saline County Landfill ⁹ *	Harrisburg	Saline County Landfill IL Inc. 1	Saline County Landfill IL Inc. 1	Α	R7.8
Sangamon Valley Landfill h	Springfield	Sangamon Valley Landfill Inc. ¹	Sangamon Valley Landfill Inc. 1	Α	R5.9
Settler's Hill Recyc. and Disp. Fac. ***	[*] Batavia	Kane Co. Dept. of Environmental Mgt.	Waste Management of Illinois Inc. 2	Α	R2.18
South Chain of Rocks RDF-Phase II	Granite City	Waste Management of Illinois Inc. 2	Waste Management of Illinois Inc. 2	С	R6.10
Southern Illinois Regional Landfill *	DeSoto	Southern Illinois Regional Landfill Inc. ⁵	Southern Illinois Regional Landfill Inc.	⁵ A	R7.9
Spoon Ridge Landfill	Fairview	BFI Waste Systems of North America 1	BFI Waste Systems of North America	A A	R3.12

Landfill Name	Municipality	Owner	Operator	Status	Page
Streator Area Landfill #3 ^{j *}	Streator	Streator Area Landfill Inc. 1	Streator Area Landfill Inc. 1	Α	R4.13
Tazewell Recyc. and Disp. Facility***	East Peoria	Waste Management of Illinois Inc. 2	Waste Management of Illinois Inc. 2	Α	R3.13
Upper Rock Island County Landfill	East Moline	Upper Rock Island County Landfill Inc.	Upper Rock Island County Landfill Inc	. 1 . A	R3.14
Wayne County Regional Landfill	Fairfield	Wayne County Regional Landfill ¹	Wayne County Regional Landfill ¹	Α	R7.10
West End Disposal Facility ^k	Thompsonville	Landfill LLC	Landfill LLC	Α	R7.11
Winnebago Landfill *	Rockford	Winnebago Reclamation Service Inc.	Winnebago Reclamation Service Inc.	Α	R1.12

Owner/Operator Footnotes:

- ¹ A subsidiary of Allied Waste Industries Inc.
- ² A subsidiary of Waste Management Inc. Midwest
- ³ A separately incorporated affiliate of Peoria Disposal Co.
- ⁴ An affiliate of Onyx North America and a subsidiary of Veolia Environnement, France
- ⁵ A subsidiary of Republic Services Inc.

Site Information Footnotes:

- ^a Ceased accepting waste, 4-5-03; not yet certified closed as of 4-3-06.
- b Site re-opened, 6-30-04 and continued activity.
- Ceased accepting waste, 11-18-05. Closure activities began in April 2006 and will be complete by 12-1-06.
- d Permit to operate, 12-12-03, began accepting waste, 3-8-04 and continued activity.
- ^e New, 1-19-04 and continued activity.
- f Ceased accepting waste temporarily on 4-28-06.
- ^g Temporarily closed on 2-11-04, sporadically open during 2005.
- h Site re-opened, July 7, 2003.
- Ceased accepting waste, 7-23-04; certified closed, 6-22-05.
- Active during 2004, Inactive, 4-05 and continuing inactivity.
- ^k Phase 2 open, 2-18-04 and continued activity.
- * Expansion permitted some time during the years of 2003 to 2005
- ** Expansion approved recently between Jan. 1 June 30, 2006
- *** Nearing closure

Status: A = Active C = Closed N = New UD = Under Development

Solid Waste Landfill Owners and Operators Alphabetic by County

County Municipality	Facility Identification No.	Owner	Operator
Bond Greenville	Bond County Landfill Inc. 0050055055 (New owner/operator, 2- 11-04)	Bond County Landfill Inc. 825 Willard St., R.R. 3 Greenville, IL 62246 Contact: Tony Rosback 618-664-2587	Bond County Landfill Inc. 825 Willard St., R.R. 3 Greenville, IL 62246 Contact: Bob London 618-664-2587
Christian Taylorville	Five Oaks Recycling and Disposal Facility 0218160006	Waste Management of Illinois Inc. 890 East 1500 North Road Taylorville, IL 62568 Contact: Mark Baccadutre 217-824-3942 Ext. 115	Waste Management of Illinois Inc. 890 East 1500 North Road Taylorville, IL 62568 Contact: Mark Baccadutre 217-824-3942 Ext. 115
Coles Charleston	ERC Coles County Landfill 0298050007	Environmental Reclamation Co. 6351 W. State St., P.O. Box 137 Charleston, IL 61920 Contact: Rich Galloway 217-345-7404	Environmental Reclamation Co. 6351 W. State St., P.O. Box 137 Charleston, IL 61920 Contact: Rich Galloway 217-345-7404
Cook Calumet City	CID Recycling and Disposal Facility 0310390001 (Nearing closure)	Waste Management of Illinois Inc. 138th and Interstate 94, P.O. Box 1309 Calumet City, IL 60409-1309 Contact: Scott Combis 773-646-3099 Ext. 109	Waste Management of Illinois Inc. 138th and Interstate 94, P.O. Box 1309 Calumet City, IL 60409-1309 Contact: Scott Combis 773-646-3099 Ext. 109
Cook Hillside	Congress Development Company 0318170002	Congress Development Co. 4415 W. Harrison St., Suite 535 Hillside, IL 60162-1900 Contact: James Butler 708-547-3703	John Sexton Sand & Gravel Corp. 4415 W. Harrison St., Suite 535 Hillside, IL 60162-1900 Contact: James Butler 708-547-3703
Cook Dolton	River Bend Prairie Landfill 0310690003	Land & Lakes Co. 123 N. Northwest Highway, P.O. Box 778 Park Ridge, IL 60068-0778 Contact: James J. Cowhey, Jr. 847-825-5000	Land & Lakes Co. 123 N. Northwest Highway, P.O. Box 778 Park Ridge, IL 60068-0778 Contact: James J. Cowhey, Jr. 847-825-5000
DeKalb DeKalb	DeKalb County Landfill 0378020001 (County wastes only)	Waste Management of Illinois Inc. 18370 Somonauk Road DeKalb, IL 60115-8738 Contact: Mike Wiersema 815-758-6906	Waste Management of Illinois Inc. 18370 Somonauk Road DeKalb, IL 60115-8738 Contact: Mike Wiersema 815-758-6906
DeWitt Clinton	Clinton Landfill #2 0398080007	Clinton Landfill Inc. 4700 N. Sterling Ave., P.O. Box 9071 Peoria, IL 61612-9071 Contact: Ronald L. Edwards 309-676-4893 Ext. 204	Clinton Landfill Inc. 4700 W. Sterling Ave., P.O. Box 9071 Peoria, IL 61612-9071 Contact: Ronald L. Edwards 309-676-4893 Ext. 204
Effingham Effingham	Landfill 33 Ltd. 0498100007	Wendt Family Trust, Landfill 33 Ltd., R. Deibel 1713 S. Willow St., P.O. Box 703 Effingham, IL 62401 Contact: Brian Hayes 217-342-3747	Landfill 33 Ltd. 1713 S. Willow St., P.O. Box 703 Effingham, IL 62401 Contact: Brian Hayes 217-342-3747
Fulton Fairview	Spoon Ridge Landfill 0578080002 (Limited waste acceptance)	BFI Waste Systems of North America Inc. Route 1, Highway 97 North Fairview, IL 61432 Contact: Brian Holcomb 708-824-3060	BFI Waste Systems of North America Inc. Route 1, Highway 97 North Fairview, IL 61432 Contact: Brian Holcomb 708-824-3060
Grundy Morris	Environtech Inc. 0638140002	Environtech Inc. 13701 S. Kostner Ave. Crestwood, IL 60445 Contact: John McDonnell 708-385-8252	Environtech Inc. 1800 N. Ashley Road Morris, IL 60450 Contact: Mark Dykema 815-942-1800

County Municipality	Facility Identification No.	Owner	Operator
Henry	Atkinson Landfill (Under	Atkinson Landfill Co.	Atkinson Landfill Co.
Atkinson	Development)	221 N. Washtenaw Ave.	221 N. Washtenaw Ave.
	0730200003	Chicago, IL 60612	Chicago, IL 60612
	(Under development, 1-16-	Contact: Branko Vardijan	Contact: Branko Vardijan
	04)	773-761-7706	773-761-7706
Jackson	Southern Illinois	Southern Illinois Regional Landfill Inc.	Southern Illinois Regional Landfill Inc.
DeSoto	Regional Landfill	1540 Landfill Road	1540 Landfill Road
	0770200002	DeSoto, IL 62924	DeSoto, IL 62924
	(Lateral expansion approved, 7-2-04)	Contact: Gary Pearson 618-867-2356	Contact: Gary Pearson 618-867-2356
loroov	BCS Inc. Landfill (Active	RCS Inc. Landfill	RCS Inc. Landfill
Jersey Jerseyville	RCS Inc. Landfill (Active, now inactive)	1337 W. Crystal Lake Road	1336 W. Crystal Lake Road
ociocyviiic	0830250012	Jerseyville, IL 62052	Jerseyville, IL 62052
	(Ceased accepting waste	Contact: Tony Rosback	Contact: Jay Ross
	temporarily, 4-28-06)	618-498-2024	618-498-2024
Kane	Settler's Hill Recycling	Kane County Dept. of Environmental	Waste Management of Illinois Inc.
Batavia	and Disposal Facility	Management	1031 E. Fabyan Parkway
	0890100009	719 S. Batavia Ave.	Batavia, IL 60510
	(Nearing closure)	Geneva, IL 60134	Contact: Ian Johnson
		Contact: Tim Harbaugh 630-208-5173	630-232-7664
Kankakee	Kankakee Recycling and	Waste Management of Illinois Inc.	Waste Management of Illinois Inc.
Chebanse	Disposal Facility (Active,	6259 S. Routes 45 & 52	6259 S. Routes 45 & 52
Chobanco	now closed)	Chebanse, IL 60922	Chebanse, IL 60922
	0910550006	Contact: Mark Batherson	Contact: Mark Batherson
	(Closed 11-18-05, to	815-423-5120	815-423-5120
	complete closure by 12-1- 06)		
Knox	Knox County Landfill #3	Knox County Landfill Committee	Knox County Landfill #3
Oneida	0958160003	Knox County Courthouse	P.O. Box 407
		Galesburg, IL 61401	Wataga, IL 61448
		Contact: Larry Larson 309-341-0901	Contact: Greg Ingle 309-375-6795
Lake	Countryside Landfill Inc.	Countryside Landfill Inc.	Countryside Landfill Inc.
Grayslake	0970250003	31725 N. Route 83	31725 N. Route 83
,		Grayslake, IL 60030	Grayslake, IL 60030
		Contact: Chris Rubak	Contact: Chris Rubak
		847-223-2722	847-223-2722
Lake	Onyx Zion Landfill	Onyx Zion Landfill Inc.	Onyx Zion Landfill Inc.
Zion	0978020002	701 N. Green Bay Road	701 N. Green Bay Road
		Zion, IL 60099 Contact: James A. Lewis	Zion, IL 60099 Contact: James A. Lewis
		847-599-5900	847-599-5900
LaSalle	LandComp Landfill	LandComp Corp.	LandComp Corp.
Ottawa	0990808103	13701 S. Kostner Ave.	P.O. Box 520
		Crestwood, IL 60445	Ottawa, IL 61350
		Contact: M. Khalid Umer	Contact: Mark Dykema
		708-385-8252	815-434-1808
Lawrence	Lawrence County	Waste Management of Illinois Inc.	Waste Management of Illinois Inc.
Sumner	Regional Landfill	601 Madison Road	601 Madison Road
	1010100002	East St. Louis, IL 62201 Contact: Ernest H. Dennison	East St. Louis, IL 62201 Contact: Ernest H. Dennison
		618-271-6788 Ext. 122	618-271-6788 Ext. 122
Lee	Lee County Landfill Inc.	Lee County Landfill Inc.	Lee County Landfill Inc.
Dixon	1030205110	13701 S. Kostner Ave.	1214 S. Bataan Road
	(Vertical & horizontal	Crestwood, IL 60445	Dixon, IL 61021
	expansions, 6-18-06)	Contact: M. Khalid Umer	Contact: David Geier
		708-385-8252	815-288-4607

County Municipality	Facility Identification No.	Owner	Operator
Livingston Pontiac	Livingston Landfill 1058210002 (Expansions approved, 10- 8-04)	American Disposal Services of Illinois Inc. 13701 S. Kostner Ave. Crestwood, IL 60445 Contact: M. Khalid Umer 708-385-8252 Ext. 112	American Disposal Services of Illinois Inc. 14206 East 2100 North Road, P.O. Box 646 Pontiac, IL 61764 Contact: Paul Beezhold 815-844-3054
Livingston Streator	Streator Area Landfill #3 (Active, now inactive) 1054900003 (Vertical expansion approved, 6-4-03; now inactive, 4-05)	Streator Area Landfill Inc. 13701 S. Kostner Ave. Crestwood, IL 60445 Contact: M. Khalid Umer 708-385-8252	Streator Area Landfill Inc. 2111 Coalville Road, P.O. Box 755 Streator, IL 61364 Contact: Mark L. Kohrt 815-672-0097
Macon Decatur	Onyx Valley View Landfill Inc. 1158040008	Onyx Valley View Landfill Inc. 1363 Bear Road Decatur, IL 62522 Contact: Troy Ward 217-963-2976	Onyx Valley View Landfill Inc. 1363 Bear Road Decatur, IL 62522 Contact: Troy Ward 217-963-2976
Madison Roxana	Roxana Landfill Inc. 1190900002 (Expansions approved, 6-6-05)	Roxana Landfill Authority Inc. 4600 Cahokia Creek Road, P. O. Box 97 Roxana, IL 62084-0097 Contact: Tony Rosback 618-656-6912	Roxana Landfill Authority Inc. 4600 Cahokia Creek Road, P.O. Box 97 Roxana, IL 62084-0097 Contact: Jay Ross 618-656-6912
Madison Granite City	South Chain of Rocks RDF-Phase II (Closed) 1198010002 (Closed, 7-23-04; certified closed, 6-22-05)	Waste Management of Illinois Inc. 2673 Outer Loop Louisville, KY 40219 Contact: John A. Tony Barbush 502-966-0272 Ext. 257	Waste Management of Illinois Inc. 2673 Outer Loop Louisville, KY 40219 Contact: John A. Tony Barbush 502-966-0272 Ext. 257
Marion Salem	Salem Municipal Landfill #2 1218130007	City of Salem, Mayor's Office 101 S. Broadway Salem, IL 62881-1699 Contact: James W. Snider 618-548-2222	Salem Municipal Landfill #2 900 E. Lake St. Salem, IL 62881-1699 Contact: Jason Bruce 618-548-7781
McDonough Macomb	Envirofil of Illinois Inc. 1098100003 (Expansion approved, 4- 20-04)	Waste Management of Illinois Inc. 13998 E. 1400th St., P.O. Box 375 Macomb, IL 61455 Contact: Steven R. Harenberg 309-694-0295	Waste Management of Illinois Inc. 13998 E. 1400th St., P.O. Box 375 Macomb, IL 61455 Contact: Steven R. Harenberg 309-694-0295
McLean Bloomington	ADS/McLean County Landfill #2 1130200042 (Vertical expansion, 11-16- 05)	American Disposal Services of Illinois Inc. 2112 W. Washington Bloomington, IL 61704 Contact: Roger Groen 309-827-8631	American Disposal Services of Illinois Inc. 2112 W. Washington Bloomington, IL 61704 Contact: Daniel Winters 309-827-8631
Montgomery Litchfield	Envotech-Illinois LLC 1358150007 (aka Litchfield-Hillsboro Landfill)	Envotech-Illinois LLC 2782 Landfill Trail, P.O. Box 97 Litchfield, IL 62056 Contact: Jay Ross 217-324-2811	Envotech-Illinois LLC 2782 Landfill Trail, P.O. Box 97 Litchfield, IL 62056 Contact: Jay Ross 217-324-2811
Ogle Davis Junction	Onyx Orchard Hills Landfill 1410175005 (Expansions approved, 7- 26-04)	Onyx Orchard Hills Landfill Inc. 8290 Highway 251 South Davis Junction, IL 61020 Contact: Chris Peters 815-874-9000	Onyx Orchard Hills Landfill Inc. 8290 Highway 251 South Davis Junction, IL 61020 Contact: Chris Peters 815-874-9000
Ogle Rochelle	Rochelle Municipal Landfill No. 2 1418030020	City of Rochelle 420 N. 6th St. (6th St. & 5th Ave.) Rochelle, IL 61068 Contact: Dennis Sims 815-561-2000	Rochelle Waste Disposal LLC 1161 Hwy. 251 South, P.O. Box 268 Rochelle, IL 61068 Contact: Clyde Gelderloos 815-562-4134

County	Facility		
Municipality	Identification No.	Owner	Operator
Peoria Brimfield	Peoria City/County Landfill #2 1438165003	Joint City and County of Peoria, Solid Waste Disposal Board 419 Fulton St., Room 307 Peoria, IL 61602 Contact: Stephen Van Winkle 309-494-8801	Waste Management of Illinois Inc. 11501 W. Cottonwood Road Brimfield, IL 61517 Contact: Steven R. Harenberg 309-565-4281
Peoria Peoria	Peoria Disposal Co. Inc. 1438120003 (46% out-of-state waste)	Peoria Disposal Co. Inc. 4700 N. Sterling Ave., P.O. Box 9071 Peoria, IL 61612-9071 Contact: Ronald L. Edwards 309-676-4893 Ext. 204	Peoria Disposal Co. Inc. 4700 W. Sterling Ave., P.O. Box 9071 Peoria, IL 61612-9071 Contact: Ronald L. Edwards 309-676-4893 Ext. 204
Perry DuQuoin	Perry Ridge Landfill 1450105039 (Opened, 3-8-04)	GERE Properties Inc. 290 S. Main Place Carol Stream, IL 60188 Contact: Jane G. Witheridge 630-653-3700	Perry Ridge Landfill Inc. 290 S. Main Place Carol Stream, IL 60188 Contact: Jane G. Witheridge 630-653-3700
Pike Baylis	Pike County Landfill 1498160001	Pike County Landfill Inc. 4700 W. Sterling Ave., P.O. Box 9071 Peoria, IL 61612-9071 Contact: Ronald L. Edwards 309-676-4893 Ext. 204	Pike County Landfill Inc. 4700 W. Sterling Ave., P.O. Box 9071 Peoria, IL 61612-9071 Contact: Ronald L. Edwards 309-676-4893 Ext. 204
Rock Island Milan	Quad Cities Landfill, Phase IV 1610400018 (65% out-of-state waste)	Millennium Waste Inc. 13606 Knoxville Road Milan, IL 61264 Contact: Dominic J. Remmes 309-787-2303	Millennium Waste Inc. 13606 Knoxville Road Milan, IL 61264 Contact: Dominic J. Remmes 309-787-2303
Rock Island East Moline	Upper Rock Island County Landfill 1618100014	Upper Rock Island County Landfill Inc. 17201 20th Avenue North, P.O. Box 159 East Moline, IL 61244 Contact: David Geier 309-496-2396	Upper Rock Island County Landfill Inc. 17201 20th Ave. North, P.O. Box 159 East Moline, IL 61244 Contact: David Geier 309-496-2396
Saline Harrisburg	Saline County Landfill (Active) 1658080001 (Lateral expansion approved, 8-19-04)	Saline County Landfill IL Inc. 716 Skyline Dr. Marion, IL 62959 Contact: Kenneth Wuehler 618-842-4294	Saline County Landfill IL Inc. 716 Skyline Dr. Marion, IL 62959 Contact: Kenneth Wuehler 618-842-4294
Saline Thompsonville	West End Disposal Facility 1650155005 (Phase 2 opened, 2-18-04)	Landfill LLC 622 N. Granger, P.O. Box 544 Harrisburg, IL 62946 Contact: Rick Lane 618-268-9412	Landfill LLC 622 N. Granger, P.O. Box 544 Harrisburg, IL 62946 Contact: Rick Lane 618-268-9412
Sangamon Springfield	Sangamon Valley Landfill 1678220037 (Re-opened, 7-7-03)	Sangamon Valley Landfill Inc. 1730 S. Dirksen Parkway Springfield, IL 62703 Contact: Ray Carter 217-522-7797	Sangamon Valley Landfill Inc. 2565 Sandhill Road Springfield, IL 62707 Contact: Daniel Winters 217-528-9256
St. Clair Marissa	Cottonwood Hills RDF 1630755017 (76% out-of-state waste)	Waste Management of Illinois Inc. 601 Madison Road East St. Louis, IL 62201 Contact: Ernest H. Dennison 618-271-6788 Ext. 122	Waste Management of Illinois Inc. 601 Madison Road East St. Louis, IL 62201 Contact: Ernest H. Dennison 618-271-6788 Ext. 122
St. Clair East St. Louis	Milam Recycling and Disposal Facility 1630450001 (Expansions approved, 2- 25-03, 10-16-03 & 1-26- 04)	Waste Management of Illinois Inc. 601 Madison Road East St. Louis, IL 62201 Contact: Ernest H. Dennison 618-271-6788 Ext. 122	Waste Management of Illinois Inc. 601 Madison Road East St. Louis, IL 62201 Contact: Ernest H. Dennison 618-271-6788 Ext. 122

County Municipality	Facility Identification No.	Owner	Operator
Stephenson Freeport	Freeport Municipal Landfill #4 (Closed) 1770200015 (Ceased accepting waste, 4-5-03)	City of Freeport 230 W. Stephenson St. Freeport, IL 61032 Contact: Shelly R. Griswold 815-235-8221	City of Freeport 230 W. Stephenson St. Freeport, IL 61032 Contact: Shelly R. Griswold 815-235-8221
Tazewell Hopedale	Indian Creek Landfill No. 2 1790305011 (Re-opened, 6-30-04)	Tazewell County Landfill Inc. 4700 W. Sterling Ave., P.O. Box 9071 Peoria, IL 61612-9071 Contact: Ronald L. Edwards 309-676-4893 Ext. 204	Tazewell County Landfill Inc. 4700 W. Sterling Ave., P.O. Box 9071 Peoria, IL 61612-9071 Contact: Ronald L. Edwards 309-676-4893 Ext. 204
Tazewell East Peoria	Tazewell Recycling and Disposal Facility 1798060004 (Nearing closure)	Waste Management of Illinois Inc. 3550 E. Washington St. East Peoria, IL 61611 Contact: Daniel C. Erni 309-208-0632	Waste Management of Illinois Inc. 3550 E. Washington St. East Peoria, IL 61611 Contact: Daniel C. Erni 309-208-0632
Vermilion Danville	Brickyard Disposal and Recycling Inc. 1838040029	Brickyard Disposal and Recycling Inc. 1730 Dirksen Parkway Springfield, IL 62707 Contact: Terry Bent 217-522-7797	Brickyard Disposal and Recycling Inc. 601 E. Brickyard Road, P.O. Box 985 Danville, IL 61834-0985 Contact: Ken Samet 217-443-3128
Vermilion Hoopeston	Illinois Landfill 1830450009	Illinois Landfill Inc. P.O. Box 985 Danville, IL 61834-0985 Contact: Ken Samet 217-283-6242	Illinois Landfill Inc. P.O. Box 985 Danville, IL 61834-0985 Contact: Ken Samet 217-283-6242
Wayne Fairfield	Wayne County Regional Landfill 1918040003	Wayne County Regional Landfill State Route 15 West, RR #1, Box 214 Fairfield, IL 62837 Contact: Kenneth Wuehler 618-842-4294	Wayne County Regional Landfill State Route 15 West, RR #1, Box 214 Fairfield, IL 62837 Contact: Kenneth Wuehler 618-842-4294
Whiteside Morrison	Prairie Hill Recycling and Disposal Facility 1950350014	Whiteside County Whiteside County Courthouse, 200 E. Knox St. Morrison, IL 61270 Contact: Peter Petrowsky 815-772-7651	Waste Management of Illinois Inc. 18762 Lincoln Road Morrison, IL 61270 Contact: Ian Johnson 630-232-7664
Will Elwood	Laraway Recycling and Disposal Facility 1970450002	Waste Management of Illinois Inc. 21101 W. Laraway Road Elwood, IL 60421 Contact: Scott Combis 815-423-5120	Waste Management of Illinois Inc. 21101 W. Laraway Road Elwood, IL 60421 Contact: Scott Combis 815-423-5120
Will Wilmington	Prairie View Recycling and Disposal Facility 1971105050 (Opened, 1-19-04)	Will County Land Use Department, Waste Services Div. 58 E. Clinton St., Suite 500 Joliet, IL 60432 Contact: Dean Olson 815-774-7891	Waste Management of Illinois Inc. 29755 S. Prairie View Dr. Wilmington, IL 60481 Contact: Ian Johnson 630-232-7664
Williamson Marion	Marion Ridge Landfill (Under Development) 1990555136 (Construction pending FAA approval)	Kibler Development Corp. 290 S. Main Place Carol Stream, IL 60188 Contact: Jane G. Witheridge 630-653-3700	Marion Ridge Landfill 290 S. Main Place Carol Stream, IL 60188 Contact: Jane G. Witheridge 630-653-3700
Winnebago Rockford	Winnebago Landfill 2018080001 (Expansion permitted, 4- 27-04 and opened 12-21- 05)	Winnebago Reclamation Service Inc. 4920 Forest Hills Road Loves Park, IL 61111 Contact: Tom Hilbert 815-381-5646	Winnebago Reclamation Service Inc. 4920 Forest Hills Road Loves Park, IL 61111 Contact: Tom Hilbert 815-381-5646

Appendix C

Solid Waste Landfills Ranked by Waste Received

2005

Landfill Name	Municipality	County	Gate Cu. Yds.	Calculated Tons	Rank	Remarks	Page
Livingston Landfill	Pontiac	Livingston	6,667,994	2,020,604	1	Expansions approved, 10-8-04	R4.11
Onyx Orchard Hills Landfill	Davis Junction	Ogle	5,097,255	1,544,623	2	Expansions approved, 7-26-04	R1.9
Lee County Landfill Inc.	Dixon	Lee	4,044,660	1,225,655	3	Expansions, 6-20-06	R1.8
Roxana Landfill Inc.	Roxana	Madison	3,896,148	1,180,651	4	Expansions approved, 6-6-05	R6.8
Milam Recyc. and Disp. Facility	East St. Louis	St. Clair	3,276,126	992,765	5	Expansions, 2003 & 2004	R6.7
Onyx Zion Landfill	Zion	Lake	2,805,300	850,091	6	Site 2 expansion, 12-6-04	R2.15
Settler's Hill Recyc. and Disp. Facility	Batavia	Kane	2,485,345	753,135	7	Nearing closure	R2.18
Prairie View Recyc. and Disp. Facility	Wilmington	Will	1,876,777	568,720	8	Opened, 1-19-04	R2.16
Countryside Landfill Inc.	Grayslake	Lake	1,742,516	528,035	9		R2.11
Southern Illinois Regional Landfill	DeSoto	Jackson	1,534,000	464,848	10	Lateral expansion, 7-2-04	R7.9
Cottonwood Hills RDF	Marissa	St. Clair	1,482,264	449,171	11	76% out-of-state waste	R6.6
Quad Cities Landfill, Phase IV	Milan	Rock Island	1,384,857	419,654	12	65% out-of-state waste	R3.11
Winnebago Landfill	Rockford	Winnebago	1,358,524	411,674	13	Expansion opened, 4-27-04	R1.12
Environtech Inc.	Morris	Grundy	1,260,446	381,953	14		R2.12
Prairie Hill Recyc. and Disp. Facility	Morrison	Whiteside	1,085,842	329,043	15		R1.10
Brickyard Disp. and Recyc. Inc.	Danville	Vermilion	952,843	288,740	16		R4.6
Clinton Landfill #2	Clinton	DeWitt	923,497	279,848	17		R4.7
Upper Rock Island County Landfill	East Moline	Rock Island	790,325	239,492	18		R3.14
Five Oaks Recyc. and Disp. Facility	Taylorville	Christian	769,435	233,162	19		R5.6
River Bend Prairie Landfill	Dolton	Cook	737,276	223,417	20		R2.17
LandComp Landfill	Ottawa	LaSalle	728,813	220,852	21		R1.7
Indian Creek Landfill No. 2	Hopedale	Tazewell	722,835	219,041	22	Re-opened, 6-30-04	R3.7
Onyx Valley View Landfill Inc.	Decatur	Macon	562,777	170,538	23	,	R4.12
Sangamon Valley Landfill	Springfield	Sangamon	533,741	161,740	24	Re-opened, 7-7-03	R5.9
Knox County Landfill #3	Oneida	Knox	446,197	135,211	25		R3.8
Peoria City/County Landfill #2	Brimfield	Peoria	394,805	119,638	26		R3.9
Envotech-Illinois LLC	Litchfield	Montgomery	377,953	•	27	AKA Litchfield-Hillsboro LF	R5.5
Pike County Landfill	Baylis	Pike	364,041	110,315	28	7 to Catorinola Timosoro El	R5.7
Rochelle Municipal Landfill No. 2	Rochelle	Ogle	324,000	98,182	29		R1.11
DeKalb County Landfill	DeKalb	DeKalb	320,943	97,255	30	County waste only	R1.5
Congress Development Company	Hillside	Cook	308,313	•	31	County tractic citing	R2.10
Tazewell Recyc. and Disp. Facility	East Peoria	Tazewell	282,542	85,619	32	Nearing closure	R3.13
Landfill 33 Ltd.	Effingham	Effingham	278,008	84,245	33	realing diodard	R4.10
Bond County Landfill Inc.	Greenville	Bond	274,204	83,092	34	New owner/operator, 2-11-04	R6.5
Wayne County Regional Landfill	Fairfield	Wayne	257,927	78,160	35	New owner/operator, 2 11 04	R7.10
Kankakee Recyc. and Disp. Facility	Chebanse	Kankakee	239,354	72,532	36	Closed, 11-18-05	R2.13
Lawrence County Regional LF	Sumner	Lawrence	229,724	69,613	37	0.0364, 11-10-03	R7.5
ERC Coles County Landfill	Charleston	Coles	199,447	60,438	38		R4.8
Envirofil of Illinois Inc.			189,479	57,418		Expansion approved, 4-20-04	R3.6
Peoria Disposal Co. Inc.	Macomb Peoria	McDonough Peoria	153,788	46,602	39 40	46% out-of-state waste	R3.10
Illinois Landfill		Vermilion	149,726	•		TO 10 UUL-UI-SLALE WASLE	
	Hoopeston		•	45,372	41	Inactive 4.29.06	R4.9
RCS Inc. Landfill	Jerseyville	Jersey	132,436	40,132	42	Inactive, 4-28-06	R5.8
Perry Ridge Landfill	DuQuoin	Perry	126,620	38,370	43	Opened, 3-8-04	R7.7
CID RDF	Calumet City	Cook	124,049	37,591	44	Nearing closure	R2.9
West End Disposal Facility	Thompsonville	Saline	118,965	36,050	45		R7.11
Salem Municipal Landfill #2	Salem	Marion	97,275	29,477	46	Variable supersises 44.40.05	R6.9
ADS/McLean County Landfill #2	Bloomington	McLean	94,653	28,683	47	Vertical expansion, 11-16-05	R4.5
Streator Area Landfill #3	Streator	Livingston	67,663	20,504	48	Vertical expansion, 6-4-03	R4.13
Saline County Landfill	Harrisburg	Saline	23,365	7,080	49	Lateral expansion, 8-19-04	R7.8
Laraway Recyc. and Disp. Facility	Elwood	Will	195	59	50	Limited waste acceptance	R2.14
Spoon Ridge Landfill	Fairview	Fulton	7	2	51	Limited waste acceptance	R3.12
Totals Averages			52,295,275 1,025,398	15,847,051 310,726			

Appendix D

Solid Waste Landfills Ranked by Remaining Capacities

As of Jan. 1, 2006

			Gate	Calculated			
Landfill Name	Municipality	County	Cu. Yds.	Tons	Rank	Remarks	Page
Spoon Ridge Landfill	Fairview	Fulton	134,154,000	40,653,000	1	Limited waste acceptance	R3.12
Livingston Landfill	Pontiac	Livingston	113,762,000	34,473,000	2	Expansions approved, 10-8-04	R4.11
Onyx Orchard Hills Landfill	Davis Junction	Ogle	100,629,000	30,494,000	3	Expansions approved, 7-26-04	
Cottonwood Hills RDF	Marissa	St. Clair	83,860,000	25,412,000	4	76% out-of-state waste	R6.6
Prairie View Recyc. and Disp. Facility	Wilmington	Will	61,258,000	18,563,000	5	Opened, 1-19-04	R2.16
Southern Illinois Regional Landfill	DeSoto	Jackson	49,878,000	15,115,000	6	Expansion approved, 7-2-04	R7.9
Prairie Hill Recyc. and Disp. Facility	Morrison	Whiteside	43,804,000	13,274,000	7		R1.10
Roxana Landfill Inc.	Roxana	Madison	42,505,000	12,880,000	8	Expansions approved, 6-6-05	R6.8
Five Oaks Recyc. and Disp. Facility	Taylorville	Christian	29,245,000	8,862,000	9		R5.6
Perry Ridge Landfill	DuQuoin	Perry	23,040,000	6,982,000	10	Opened, 3-8-04	R7.7
West End Disposal Facility	Thompsonville	Saline	22,699,000	6,878,000	11		R7.11
Illinois Landfill	Hoopeston	Vermilion	21,066,000	6,384,000	12		R4.9
LandComp Landfill	Ottawa	LaSalle	20,231,000	6,131,000	13		R1.7
Countryside Landfill Inc.	Grayslake	Lake	19,855,000	6,017,000	14		R2.11
Brickyard Disp. and Recyc. Inc.	Danville	Vermilion	18,841,000	5,709,000	15		R4.6
Envirofil of Illinois Inc.	Macomb	McDonough	18,605,000	5,638,000	16	Expansion approved, 4-20-04	R3.6
Quad Cities Landfill, Phase IV	Milan	Rock Island	16,880,000	5,115,000	17	65% out-of-state waste	R3.11
Milam Recyc. and Disp. Facility	East St. Louis	St. Clair	16,587,000	5,026,000	18	Expansions, 2003 & 2004	R6.7
Onyx Zion Landfill	Zion	Lake	13,985,000	4,238,000	19	Site 2 expansion, 12-6-04	R2.15
Upper Rock Island County Landfill	East Moline	Rock Island	12,323,000	3,734,000	20		R3.14
Lee County Landfill Inc.	Dixon	Lee	10,688,000	3,239,000	21	Expansions, 6-20-06	R1.8
Peoria City/County Landfill #2	Brimfield	Peoria	9,531,000	2,888,000	22		R3.9
Lawrence County Regional LF	Sumner	Lawrence	8,811,000	2,670,000	23		R7.5
Sangamon Valley Landfill	Springfield	Sangamon	8,400,000	2,545,000	24	Re-opened, 7-7-03	R5.9
Bond County Landfill Inc.	Greenville	Bond	7,736,000	2,344,000	25	New owner/operator, 2-11-04	R6.5
Wayne County Regional Landfill	Fairfield	Wayne	7,725,000	2,341,000	26		R7.10
Winnebago Landfill	Rockford	Winnebago	6,912,000	2,095,000	27	Expansion opened, 12-21-05	R1.12
Pike County Landfill	Baylis	Pike	6,846,000	2,075,000	28		R5.7
River Bend Prairie Landfill	Dolton	Cook	6,635,000	2,011,000	29		R2.17
Saline County Landfill	Harrisburg	Saline	5,694,000	1,725,000	30	Lateral expansion, 8-19-04	R7.8
Indian Creek Landfill No. 2	Hopedale	Tazewell	5,096,000	1,544,000	31	Re-opened, 6-30-04	R3.7
Knox County Landfill #3	Oneida	Knox	4,806,000	1,456,000	32		R3.8
Envotech-Illinois LLC	Litchfield	Montgomery	3,847,000	1,166,000	33	AKA Litchfield-Hillsboro LF	R5.5
Onyx Valley View Landfill Inc.	Decatur	Macon	3,165,000	959,000	34		R4.12
DeKalb County Landfill	DeKalb	DeKalb	3,067,000	929,000	35	County waste only	R1.5
Landfill 33 Ltd.	Effingham	Effingham	3,059,000	927,000	36		R4.10
Clinton Landfill #2	Clinton	DeWitt	2,951,000	894,000	37		R4.7
RCS Inc. Landfill	Jerseyville	Jersey	2,749,000	833,000	38	Inactive, 4-28-06	R5.8
Environtech Inc.	Morris	Grundy	2,745,000	832,000	39		R2.12
Settler's Hill Recyc. and Disp. Facility	Batavia	Kane	2,648,000	802,000	40	Nearing closure	R2.18
Rochelle Municipal Landfill No. 2	Rochelle	Ogle	884,000	268,000	41		R1.11
Congress Development Company	Hillside	Cook	728,000	221,000	42		R2.10
ADS/McLean County Landfill #2	Bloomington	McLean	634,000	192,000	43	Vertical expansion, 11-16-05	R4.5
ERC Coles County Landfill	Charleston	Coles	551,000	167,000	44		R4.8
Peoria Disposal Co. Inc.	Peoria	Peoria	400,000	121,000	45	46% out-of-state waste	R3.10
Salem Municipal Landfill #2	Salem	Marion	277,000	84,000	46		R6.9
Tazewell Recyc. and Disp. Facility	East Peoria	Tazewell	271,000	82,000	47	Nearing closure	R3.13
Streator Area Landfill #3	Streator	Livingston	199,000	60,000	48	Vertical expansion, 6-4-03	R4.13
Kankakee Recyc. and Disp. Facility	Chebanse	Kankakee	93,000	28,000	49	Closed, 11-18-05	R2.13
CID RDF	Calumet City	Cook	43,000	13,000	50	Nearing closure	R2.9
Laraway Recyc. and Disp. Facility	Elwood	Will	4,000	1,000	51	Limited waste acceptance	R2.14
Totals			980,402,000	297,090,000		·	
Averages			19,223,569	5,825,294			

Solid Waste Transfer Stations

Appendices E, F & G



With all the technological advances in waste handling equipment, sometimes it still gets down to a worker with a shovel. Here two employees at the Groot Transfer Station in Chicago prepare to police the yard.

Appendix E

Solid Waste Transfer Station Owners and Operators

Alphabetic by Facility

Transfer Station Name	Municipality	Owner	Operator	Status	Page
34th Street Mat'l. Recov. & Recyc.	Chicago	Chicago Department of Sts. & San.	Allied Waste Transportation Inc. 1	Α	R2.19
American Disp. Serv. TS	Bloomington	American Disposal Services of Illinois ¹	American Disposal Services of Illinois	¹ A	R4.14
American Wood Recycling TS	Hoffman Estates	American Wood Recycling Inc.	American Wood Recycling Inc.	Α	R2.20
Apollo Disposal Service TS	Momence	Allied Waste Transportation Inc. ¹	Allied Waste Transportation Inc. ¹	Α	R2.21
ARC Disposal & Recycling	Mt. Prospect	ARC Disposal & Recycling ²	ARC Disposal & Recycling ²	Α	R2.22
Area Disposal Transfer Station	Lincoln	Area Disposal Co. ³	Area Disposal Co. ³	Α	R5.10
Ashalex Recycling C & D TS ^a	Marion	McVicker Farms	McVicker Excavating Inc.	Α	R7.12
Banner-Western Trans. & Recyc.	Rockdale	Waste Management of Illinois Inc. 4	Waste Management of Illinois Inc. 4	Α	R2.23
Batavia Transfer Station b	Batavia	Onyx Waste Services Midwest Inc. ⁵	Onyx Waste Services Midwest Inc. ⁵	N	R2.24
Best Lawns Trans. Stn.	Streamwood	Best Lawns Inc.	Best Lawns Inc.	Α	R2.25
Bethalto Waste Transfer Facility	Bethalto	Village of Bethalto, Public Works	Village of Bethalto, Public Works	Α	R6.11
Bloomington Bulk Transfer Station	Bloomington	City of Bloomington, Public Service	City of Bloomington, Public Service	Α	R4.15
C & L LSW Trans. Stn.	Chicago Heights		Skyline Disposal Co. Inc.	Α	R2.26
Calumet Transfer Station	Chicago	Liberty Waste Services of Illinois LLC ¹	Liberty Waste Services of Illinois LLC	¹ A	R2.27
Central Waste Services & Recycling	Urbana	Allied Waste Transportation Inc. 1	Allied Waste Transportation Inc. 1	Α	R4.16
CID Transfer Station	Chicago	Waste Management of Illinois Inc. 4	Waste Management of Illinois Inc. 4	Α	R2.28
Citiwaste Transfer Station	Joliet	Citiwaste Transfer Inc. ¹	Citiwaste Transfer Inc. 1	Α	R2.29
City Waste Transfer	Chicago	City Transfer Systems ¹	City Transfer Systems ¹	Α	R2.30
Cloverleaf Farms Transfer	Elgin	Midwest Compost LLC	Midwest Compost LLC	Α	R2.31
D & D Loop Transfer-Laflin	Chicago	Allied Waste of North America Inc. ¹	Allied Waste Transportation Inc. ¹	Α	R2.32
D & L Disposal Trans. Stn.	Greenville	D & L Disposal LLC ¹	D & L Disposal LLC ¹	IA	R6.12
Des Plaines Trans. Stn.	Des Plaines	City of Des Plaines, City Hall	City of Des Plaines, Public Works	Α	R2.33
Disposal Management Systems Inc.	DesPlaines	Disposal Management Systems Inc.	Disposal Management Systems Inc.	Α	R2.34
DK (LSW) Transfer Station	Lake Bluff	Scott Byron & Co.	DK Organics LLC	Α	R2.35
DuKane Transfer Facility	West Chicago	Groot Industries Inc.	Crown Recycling & Waste Services Inc	c. A	R2.36
DuPage Yard Waste Trans. Stn.	West Chicago	Midwest Compost LLC	Midwest Compost LLC	Α	R2.37
E.C. Rizzi & Assoc.	Bolingbrook	Joan Tameling	E.C. Rizzi & Assoc. Inc.	Α	R2.38
Eco Materials Waukegan LSW TS b	Waukegan	Thelen Sand and Gravel Inc.	Eco Materials Inc.	N	R2.39
Effingham County Transfer Station	Mason	Sutter Sanitation Service Inc.	Sutter Sanitation Service Inc.	N	R4.17
Evans Recycling 3 b	Springfield	Evans Recycling Inc.	Evans Recycling Inc.	N	R5.11
Evans Recycling Inc. c	Quincy	Evans Recycling Inc.	Evans Recycling Inc.	Α	R5.12
Glencoe Water Tower Site	Glencoe	Village of Glencoe, Public Works Dept.	Village of Glencoe, Public Works Dept	. А	R2.40
Granite City Landscape Transfer	Granite City	City of Granite City, City Hall	City of Granite City, Street Department	t A	R6.13
Greenwood Development ^c	Maywood	Greenwood Development LLC	Greenwood Development LLC	Α	R2.41
Groen Waste Services/Crestwood TS	Crestwood	Allied Waste Transportation Inc. 1	Groen Waste Services	Α	R2.42
Groot Industries/Chicago TS	Chicago	Groot Industries Inc.	Groot Industries Inc.	Α	R2.43
Groot Industries/McCook TS	McCook	Groot Industries Inc.	Groot Industries Inc.	Α	R2.44
Harvey Transfer Station	Harvey	J & L Enterprises	Contractors Recycling Service	Α	R2.45
Herrin Solid Waste Trans. Stn.	Herrin	City of Herrin	Allied Waste Transportation Inc. ¹	Α	R7.13
Highland Park LSW Trans. Stn.	Highland Park	City of Highland Park, Public Services	City of Highland Park, Public Services	Α	R2.46

Transfer Station Name	Municipality	Owner	Operator S	Status	Page
Homewood Scavenger Service TS	East Hazel Crest	Star Investments LLC	Homewood Scavenger Service Inc.	Α	R2.47
Hooker Street TS	Chicago	Waste Management of Illinois Inc. 4	Waste Management of Illinois Inc. 4	Α	R2.48
JKS Ventures Inc.	Melrose Park	LaSalle National Trust, North America	JKS Ventures Inc.	Α	R2.49
Keller Excavating TS ^c	Edwardsville	Keller Construction Company Inc.	Keller Construction Company Inc.	Α	R6.14
Kewanee Solid Waste Trans. Stn.	Kewanee	City of Kewanee	City of Kewanee	Α	R3.15
Kucera Disposal Company	Cicero	Frank F. Kucera Co.	Frank F. Kucera Co.	Α	R2.50
Lake Forest Transfer Facility	Lake Forest	City of Lake Forest	DK Organics LLC	Α	R2.51
Land & Lakes/Wheeling LSW a	Deerfield	Prairie Recreational Development Inc.	Land & Lakes Yard Waste Reclamation	1 ⁶ A	R2.52
Land & Lakes/Willow Ranch TS c	Romeoville	Chicago Title Land and Trust Co.	Land & Lakes Yard Waste Reclamation	⁶ A	R2.53
Lee Co. LF LSW TF	Dixon	Lee County Landfill Inc. 1	Lee County Landfill Inc. 1	Α	R1.13
Liberty Waste/McCook Trans. Stn.	McCook	Liberty Waste Services of Illinois LLC ¹	Liberty Waste Services of McCook LLC	¹ A	R2.54
Loop Transfer - 64th Street	Chicago	Allied Waste of North America Inc.	Loop Transfer Inc.	Α	R2.55
Macon County Composting ^c	Decatur	Edward Larry Garver, Jr.	Evans Recycling Inc.	Α	R4.18
Marion Transfer Station	Marion	City of Marion	Continental Waste Industries of Illinois	² A	R7.14
MDI Environmental Systems TS #1	Lanark	Moring Disposal Inc.	MDI Environmental Systems	Α	R1.14
Medill Mat'l. Recov. & Recyc.	Chicago	Chicago Department of Sts. & San.	Allied Waste Transportation Inc. 1	Α	R2.56
Meyer Material/MDC LSW TS a	McHenry	Meyer Material Co.	Marengo Disposal Company	Α	R2.57
Midtown Transfer	Chicago	BFI Wst. Stms. of North America Inc. ¹	BFI Wst. Stms. of North America Inc. ¹	Α	R2.58
Monmouth Municipal Trans. Stn.	Monmouth	City of Monmouth, Public Works	City of Monmouth, Public Works	Α	R3.16
Montgomery Landscape Wst. Coll.	Montgomery	Village of Montgomery, Public Works	Village of Montgomery, Public Works	Α	R2.59
Montgomery Trucking	Elizabeth	Montgomery Trucking	Montgomery Trucking	Α	R1.15
Monticello Transfer Station	Monticello	City of Monticello	City of Monticello	Α	R4.19
Mr. K's Garden & Mat'l. Center TS	Park Ridge	Mr. K's Garden & Material Center	Mr. K's Garden & Material Center	Α	R2.60
Mt. Vernon Transfer Station	Mt. Vernon	Continental Waste Industries of Illinois ²	Continental Waste Industries of Illinois	² A	R7.15
Nameoki Township Transfer Station	Granite City	Nameoki Township Highway Dept.	Nameoki Township Highway Dept.	Α	R6.15
Northbrook Transfer Station	Northbrook	Onyx Waste Services Midwest Inc. ⁵	Onyx Waste Services Midwest Inc. ⁵	Α	R2.61
Northwest Mat'l. Recov. & Recyc.	Chicago	Chicago Department of Sts. & San.	Allied Waste Transportation Inc. 1	Α	R2.62
Oak Forest Public Works ^c	Oak Forest	City of Oak Forest, Public Works	City of Oak Forest, Public Works	Α	R2.63
Onyx Wst. Svs./Evanston Trans.	Evanston	Onyx Waste Services Inc. ⁵	Onyx Waste Services Inc. ⁵	Α	R2.64
Onyx Wst. Svs./Melrose Park Trans.	Melrose Park	Onyx Waste Services Inc. ⁵	Onyx Waste Services Inc. ⁵	Α	R2.65
Paris Transfer Station	Paris	City of Paris	Ingrum Waste Disposal 1	Α	R4.20
Peoria City/Co. Comp. LSW TS	Brimfield	Joint City and County of Peoria	Waste Management of Illinois Inc. 4	Α	R3.17
Planet Recovery Transfer Station	Chicago	Allied Waste of North America Inc. 1	Allied Waste Transportation Inc. ¹	Α	R2.66
Princeton Solid Waste Trans. Stn.	Princeton	City of Princeton	Dean's Transfer Services Inc.	Α	R1.16
Randolph County Trans. Stn.	Sparta	Larry Henderson	Continental Waste Industries of Illinois	² A	R6.16
Ravenswood Disposal Service TS	Chicago	Ravenswood Disposal Service Inc.	Ravenswood Disposal Service Inc.	Α	R2.67
READCO LLC ^c	Waukegan	Norstates Bank	READCO LLC	Α	R2.68
River Bend Prairie Recyc. & Trans.	Chicago	Marina Developments Inc. ⁶	Land & Lakes Co.	Α	R2.69
Riverdale Recycling	Riverdale	Tri-State Disposal Inc.	Tri-State Disposal Inc.	Α	R2.70

Transfer Station Name	Municipality	Owner	Operator :	Status	Page
Rolling Meadows Trans. Stn.	Rolling Meadows	City of Rolling Meadows, Public Works	Onyx Waste Services Inc. ⁵	Α	R2.71
Savanna Solid Waste Trans. Stn.	Savanna	City of Savanna	City of Savanna	Α	R1.17
Shelbyville Disposal Service TS	Shelbyville	Shelbyville Disposal Service Inc.	Shelbyville Disposal Service Inc.	Α	R4.21
Shred-All Recycling Systems TS	Chicago	American Disposal Svs. of Illinois Inc. ¹	Shred-All Recycling Systems Inc. ¹	Α	R2.72
SRS North Lot	Chicago	E.L.K. Corporation	Shred-All Recycling Systems Inc. ¹	Α	R2.73
Star Disposal LSW TS a	Park Forest	Star Investments LLC	Homewood Scavenger Service Inc.	Α	R2.74
Star Disposal Service TS	Park Forest	Star Investments LLC	Homewood Scavenger Service Inc.	Α	R2.75
United Disposal of Bradley TS	Bradley	United Disposal of Bradley Inc.	United Disposal of Bradley Inc.	Α	R2.76
Waste Management/Rockford TS	Roscoe	Waste Management of Wisconsin Inc. 4	Waste Management of Rockford 4	Α	R1.18
Waste Management/Springfield TS	Springfield	Waste Management of Illinois Inc. 4	Waste Management of Illinois Inc. 4	Α	R5.13
Waste Management-Elburn	Elburn	Waste Management of Illinois Inc. 4	Waste Management of Illinois Inc. 4	Α	R2.77
Waste Management-Joliet TS	Joliet	Waste Management of Illinois Inc. 4	Waste Management of Illinois Inc. 4	Α	R2.78
Waste MgtMetro/Stickney TS	Stickney	Waste Management of Illinois Inc. 4	Waste Management of Illinois Inc. 4	Α	R2.79
Waste MgtNorth/McHenry TS	McHenry	Waste Management of Illinois Inc. 4	Waste Management - North/McHenry 4	IA	R2.80
Waste MgtNorthwest/Wheeling TS	Wheeling	Waste Management of Illinois Inc. 4	Waste Management of Illinois Inc. 4	Α	R2.81
Waste MgtSo. Suburbs/Rec. Am.	Alsip	Waste Management of Illinois Inc. 4	Waste Management - Alsip Transfer 4	Α	R2.82
Waste Transfer & Mat'l. Recovery	Champaign	U of I; Physical Plant Services Bldg.	U of I; Waste Transfer & MRF	Α	R4.22
West Cook Transfer Station	Forest View	Town and Country Transfer LLC	Heartland Recycling LLC	Α	R2.83
Wheeling Township Transfer Stn.	Glenview	Solid Wst. Agency of No. Cook Co.	Groot Industries Inc.	Α	R2.84
Wigand Recycl. & Trans. Facility	Chillicothe	Wigand Disposal Co. 3	Wigand Disposal Co. ³	Α	R3.18
Willow Ranch Composting LSW ^c	Romeoville	Chicago Title Land and Trust Co.	Land & Lakes Yard Waste Reclamation	n ⁶ A	R2.85
Wilmette Village Yard	Wilmette	Village of Wilmette	Village of Wilmette	Α	R2.86
Winnetka Municipal LSW Trans.	Winnetka	Village of Winnetka, Public Works	Village of Winnetka, Public Works	Α	R2.87
Woodland RDF LSW Trans.	South Elgin	Oak Brook Bank, Trust #8-1735	Waste Management of Illinois Inc. 4	Α	R2.88
Zion Municipal Trans. Stn.	Zion	City of Zion, Public Works Dept.	City of Zion, Public Works Dept.	Α	R2.89

Owner/Operator Footnotes:

Site Information Footnotes:

- a. Open, 2004
- b. Open, 2005
- c. Open, 2003
- d. Ceased accepting waste 11-3-05; certified closed 1-27-06

Status: A = Active IA = Inactive N = New

¹ A subsidiary of Allied Waste Industries Inc.

² A subsidiary of Republic Services Inc.

³ A subsidiary of Coulter Companies

⁴ A subsidiary of Waste Management Inc. Midwest

⁵ An affiliate of Onyx/North America Inc. and a subsidiary of Veolia Environnement, France

⁶ An affiliate of Land & Lakes Co.

Appendix F

Solid Waste Transfer Station Owners and Operators

Alphabetic by County

County Municipality	Facility Identification No.	Owner	Operator
Adams	Evans Recycling Inc.	Evans Recycling Inc.	Evans Recycling Inc.
Quincy	(Active)	Rex D. Evans	Rex D. Evans
•	0010655258	1868 Midway Road	1868 Midway Road
	(Opened, 3-21-03)	Murrayville, IL 62688	Murrayville, IL 62668
	(-,,,	217-882-2081	217-882-2081
Bond	D & L Disposal Transfer	D & L Disposal LLC	D & L Disposal LLC
Greenville	Station (Inactive)	Robert London	Robert London
	0050055049	900 Willard St.; P.O. Box 405	900 Willard St.; P.O. Box 405
	(Inactive, 11-20-03)	Greenville, IL 62231	Greenville, IL 62231
	, ,	618-664-3185 Ext. 106	618-664-3185 Ext. 106
Bureau	Princeton Solid Waste	City of Princeton	Dean's Transfer Services Inc.
Princeton	Transfer Station (Active)	Steve Wright	Steve Schmitt
	0110850012	2 S. Main St.	1922 Park Ave. West
	(New operator, 2004)	Princeton, IL 61356	Princeton, IL 61356
	, , ,	815-875-2631	815-875-2293
Carroll	MDI Environmental	Moring Disposal Inc.	MDI Environmental Systems
Lanark	Systems Transfer Station	Larry Moring	Dennis R. Pate
Lanan	#1 (Active)	306 E. Main, P.O. Box 158	306 E. Main, P.O. Box 158
	0150100001	Forreston, IL 61030	Forreston, IL 61030
	0130100001	815-938-3602	815-493-6331
Carroll	Savanna Solid Waste	City of Savanna	City of Savanna
		•	
Savanna	Transfer Station (Active)	Timothy Schoenig	Timothy Schoenig
	0150250005	101 Main St.	101 Main St.
		Savanna, IL 61074	Savanna, IL 61074
		815-273-2251	815-273-2251
Champaign	Central Waste Services &	Allied Waste Transportation Inc.	Allied Waste Transportation Inc.
Urbana	Recycling Facility	P.O. Box 985	P.O. Box 985
	(Active)	Danville, IL 61834	Danville, IL 61834
	0191055163 (Opened, 12-17-03)	217-367-2278	217-367-2278
Champaign	Waste Transfer &	University of Illinois; Physical Plant	University of Illinois; Waste Transfer &
Champaign	Material Recovery	Services Bldg.	MRF
1 - 3	Facility (Active)	Tim Hoss	Tim Hoss
	0190105219	1501 S. Oak St.	1501 S. Oak St.
		Champaign, IL 61820	Champaign, IL 61820
		217-244-7283	217-244-7283
Cook	34th Street Material	Chicago Department of Streets &	Allied Waste Transportation Inc.
Chicago	Recovery & Recycling	Sanitation	Robert Kalebich
Onloago	Facility (Active)	Michael J. Picardi	3757 W. 34th St.
	0316300004	121 N. LaSalle St., Room 704	Chicago, IL 60623
	(New operator, 2-15-03)	Chicago, IL 60602	773-927-6773
	(New Operator, 2-13-03)	312-744-4611	110-321-0110
Cook	American Wood	American Wood Recycling Inc.	American Wood Recycling Inc.
Hoffman	Recycling Transfer	2560 Beverly Rd.	16077 Depot Place
			•
Estates	Station (Active)	Hoffman Estates, IL 60192	Prairie View, IL 60069
	0314490002	847-426-6354	847-426-6354
	(Open nine months only)		
Cook	ARC Disposal &	ARC Disposal & Recycling	ARC Disposal & Recycling
Mt. Prospect	Recycling (Active)	Bernie Boer, Operations Manager	Mike O'Brien
	0318040001	2101 S. Busse Road	2101 S. Busse Road
		Mt. Prospect, IL 60056 847-981-0091 Ext. 148	Mt. Prospect, IL 60056 847-981-0091 Ext. 143
		071-301-0031 EXL 140	077-301-0031 LAL 143
Cook	Best Lawns Transfer	Best Lawns Inc.	Best Lawns Inc.
Streamwood	Station (Active)	Michael Cavaliere	Michael Cavaliere
	0313065042	1435 Yorkshire Drive	1435 Yorkshire Drive
		Streamwood, IL 60137	Streamwood, IL 60107
		630-213-7900	630-213-7900

County Municipality	Facility Identification No.	Owner	Operator
Cook	C & L Landscape Waste	C & L LLC	Skyline Disposal Co. Inc.
	Transfer Station (Active)	Clem DeLuca	Gary Blue
Chicago		66 E. 24th St.	
Heights	0310455101		66 E. 24th St.
		Chicago Heights, IL 60411	Chicago Heights, IL 60411
		630-879-3006	708-754-5460
Cook	Calumet Transfer Station	Liberty Waste Services of Illinois LLC	Liberty Waste Services of Illinois LLC
Chicago	(Active)	James Lanenga	James Lanenga
J	0316005603	2400 S. Loomis St.	2400 S. Loomis St.
	(AKA Liberty Waste)	Chicago, IL 60608	Chicago, IL 60608
	(312-492-0014	312-492-0014
Cook	CID Transfer Station	Waste Management of Illinois Inc.	Waste Management of Illinois Inc.
Chicago	(Active)	Scott Combis	Scott Combis
Criicago	0310395011	138th & I-94, P.O. Box 1309	138th & I-94, P.O. Box 1309
			The state of the s
	(New name, 5-20-04)	Calumet City, IL 60409	Calumet City, IL 60409
		773-646-3099	773-646-3099
Cook	City Waste Transfer	City Transfer Systems	City Transfer Systems
Chicago	(Active)	James Lanenga	James Lanenga
	0316310003	745 McClintock Dr., Suite 230	2464 S. Laflin Ave.
		Burr Ridge, IL 60608	Chicago, IL 60608
		312-492-0014	312-492-0014
Cook	Cloverleaf Farms	Midwest Compost LLC	Midwest Compost LLC
Elgin	Transfer (Active)	Charles J. Murphy	Charles J. Murphy
5	0314385091	1320 Spaulding Road	1320 Spaulding Road
	0011000001	Elgin, IL 60120	Elgin, IL 60120
		847-931-2900	847-931-2900
Cook	D & D Loop Transfer-	Allied Waste of North America Inc.	Allied Waste Transportation Inc.
Cook			•
Chicago	Laflin (Active)	James Lanenga	James Lanenga
	0316310014	2400 S. Loomis St.	2400 S. Loomis St.
	(AKA Loop Transfer-Laflin)	Chicago, IL 60608 312-492-0014	Chicago, IL 60608 312-492-0014
Cook	Des Plaines Transfer	City of Des Plaines, City Hall	City of Des Plaines, Public Works
Des Plaines	Station (Active)	David Niemeyer	Christine W. Bajor
	0310630073	1420 Miner St.	1111 Joseph Schwab Road
	(Expansion approved, 3-	Des Plaines, IL 60016	Des Plaines, IL 60016
	22-05)	847-391-5300	847-391-5464
Cook	Disposal Management	Disposal Management Systems Inc.	Disposal Management Systems Inc.
DesPlaines	Systems Inc. (Active,	Joe Anderson	Joe Anderson
Desi lames	now closed)	420 Cutters Mill Ln.	420 Cutters Mill Ln.
	0310635488	Schaumburg, IL 60194	Schaumburg, IL 60194
		o .	
	(Closed, 11-3-05 and certified closed, 1-27-06)	847-884-7676	847-884-7676
	,		
Cook	Glencoe Water Tower	Village of Glencoe, Public Works Dept.	Village of Glencoe, Public Works Dept.
Glencoe	Site & Material Storage	David C. Mau	David C. Mau
	Facility (Active)	675 Village Court	675 Village Court
	0310995024	Glencoe, IL 60022	Glencoe, IL 60022-1369
		847-835-4111	847-835-4111
Cook	Greenwood Development	Greenwood Development LLC	Greenwood Development LLC
Maywood	(Active)	Dale Brooks	Dale Brooks
- ,	0311835117	1201 Greenwood Ave.	1201 Greenwood Ave.
	(Opened, 5-6-03)	Maywood, IL 60153	Maywood, IL 60153
	(5,000,000)	708-344-5000	708-344-5000
Cook	Groen Waste	Allied Waste Transportation Inc.	Groon Wasta Sarvicas
Cook		Allied Waste Transportation Inc.	Groen Waste Services
Crestwood	Services/Crestwood	John Larsen	John Larsen
	Transfer Station (Active)	13701 S. Kostner Ave.	13701 S. Kostner Ave.
	0310600001	Crestwood, IL 60445	Crestwood, IL 60445
		708-385-8252	708-385-8252

County Municipality	Facility Identification No.	Owner	Operator
Cook	Groot Industries/Chicago	Groot Industries Inc.	Groot Industries Inc.
Chicago	Transfer Station (Active)	Bob Cordell	Bob Cordell
· ·	0316760001	2500 Landmeier Road	2500 Landmeier Road
		Elk Grove Village, IL 60007	Elk Grove Village, IL 60007
		847-734-6400	847-734-6400
Cook	Groot Industries/McCook	Groot Industries Inc.	Groot Industries Inc.
McCook	Transfer Station (Active)	Neil Andersen	Neil Andersen
WICCOOK	0311740016	2500 Landmeier Road	2500 Landmeier Road
	0011740010	Elk Grove Village, IL 60007	Elk Grove Village, IL 60007
		847-734-6400	847-734-6400
Cook	Harvey Transfer Station	J & L Enterprises	Contractors Recycling Service
Harvey	(Active)	Louis Meneghin	Don Stienstra
riarvoy	0311110039	298 E. 152nd St.; P. O. Box 2308	P.O. Box 1426
	0011110000	Harvey, IL 60426	South Holland, IL 60473
		N/A	708-331-6066
Cook	Homewood Scavenger	Star Investments LLC	Homewood Scavenger Service Inc.
East Hazel	Service Transfer Station	Tom Agema	Tom Agema
Crest	(Active)	17415 S. Ashland Ave.	17415 S. Ashland Ave.
Orcat	0310750002	East Hazel Crest, IL 60429	East Hazel Crest, IL 60429
	0010700002	708-798-1004	708-798-1004
Cook	Hooker Street Transfer	Wasto Management of Illinois Inc	Wasta Managament of Illinois Inc
Chicago	Station (Active)	Waste Management of Illinois Inc. Dean Van der Baan	Waste Management of Illinois Inc. Henry Parker
Chicago	0316000052	1411 Opus Place, Suite 400	1500 N. Hooker St.
	(New name, 4-13-04)	Downers Grove, IL 60515	Chicago, IL 60622
	(New Hame, 4-15-04)	630-724-8400	312-915-4780
Cook	JKS Ventures Inc.	LaSalle National Trust, North America	JKS Ventures Inc.
Melrose Park	(Active)	Nancy A. Stack	Josephine DiFronzo
Wellose Laik	0311860039	135 S. LaSalle St., Suite 1840	8601 W. Bryn Mawr, Suite 116
	(New operator, 5-27-03)	Chicago, IL 60603	Chicago, IL 60631
	(New operator, 5-27-00)	312-904-2000	773-714-9330
Cook	Kucera Disposal	Frank F. Kucera Co.	Frank F. Kucera Co.
Cicero	Company (Active)	Dan Aichinger	Dan Aichinger
010010	0310510004	1800 S. Laramie Ave.	1800 S. Laramie Ave.
	0010010004	Cicero, IL 60850	Cicero, IL 60850
		708-652-0025	708-652-0025
Cook	Liberty Waste/McCook	Liberty Waste Services of Illinois LLC	Liberty Waste Services of McCook LLC
McCook	Transfer Station (Active)	James Lanenga	James Lanenga
WICCOOK	0311745027	2400 S. Loomis St.	2400 S. Loomis St.
	0311743027	Chicago, IL 60608	Chicago, IL 60608
		312-492-0014	312-492-0014
Cook	Loop Transfer 64th	Allied Waste of North America Inc	Loop Transfer Inc
Cook Chicago	Loop Transfer - 64th Street (Active)	Allied Waste of North America Inc. James Lanenga	Loop Transfer Inc. James Lanenga
Chicago	0316680003	•	2400 S. Loomis St.
	03 10000003	2400 S. Loomis St. Chicago, IL 60608	Chicago, IL 60608
		312-492-0014	312-492-0014
0	Madill Material Decem	Objects Department of Other to C	Alliad Wasts Transports to a large
Cook	Medill Material Recovery	Chicago Department of Streets &	Allied Waste Transportation Inc.
Chicago	& Recycling Facility	Sanitation	Robert Kalebich
	(Active)	Michael J. Picardi	3757 W. 34th St.
	0316075074 (Blue Bag only: new	121 N. LaSalle St., Room 704 Chicago, IL 60602	Chicago, IL 60623 773-927-6773
	(Blue Bag only; new operator, 5-22-03)	312-744-4611	113-321-0113
Cools	Midtown Tropofor	DEL Mosto Systems of North America las	DEL Wasta Systems of North America line
Cook	Midtown Transfer	BFI Waste Systems of North America Inc.	BFI Waste Systems of North America Inc
Chicago	(Active)	James Lanenga	James Lanenga
	0316280008	1220 W. Carroll Ave.	1220 W. Carroll Ave.
		Chicago, IL 60607	Chicago, IL 60607
		312-492-0014	312-492-0014

County	Facility		_
Municipality	Identification No.	Owner	Operator
Cook	Mr. K's Garden &	Mr. K's Garden & Material Center	Mr. K's Garden & Material Center
Park Ridge	Material Center Transfer	Mark Kowalski	Mark Kowalski
•	Station (Active)	1440 W. Higgins Road	1440 W. Higgins Road
	0312460019	Park Ridge, IL 60068	Park Ridge, IL 60068
		847-692-2118	847-692-2118
Cook	Northbrook Transfer	Onyx Waste Services Midwest Inc.	Onyx Waste Services Midwest Inc.
Northbrook	Station (Active)	Raymond Strong	Raymond Strong
	0312073004	2750 Shermer Road	2750 Shermer Road
		Northbrook, IL 60062-7709	Northbrook, IL 60062-7709
		847-272-4145	847-272-4145
Cook	Northwest Material	Chicago Department of Streets &	Allied Waste Transportation Inc.
Chicago	Recovery & Recycling	Sanitation	Robert Kalebich
	Facility (Active)	Michael J. Picardi	3757 W. 34th St.
	0316265018	121 N. LaSalle St., Room 704	Chicago, IL 60623
	(Blue Bag only; new	Chicago, IL 60602	773-927-6773
	operator, 2-15-03)	312-744-4611	
Cook	Oak Forest Public Works	City of Oak Forest, Dept. of Public Works	City of Oak Forest, Dept. of Public Works
Oak Forest	(Active)	Troy Ishler	Troy Ishler
	0312195064	15440 S. Central Ave.	15440 S. Central Ave.
	(Opened, 5-2-03)	Oak Forest, IL 60452	Oak Forest, IL 60452
		708-535-4090	708-535-4090
	. w	• W . • • •	
Cook	Onyx Waste	Onyx Waste Services Inc.	Onyx Waste Services Inc.
Evanston	Services/Evanston	Raymond Strong	Raymond Strong
	Transfer (Active)	2800 Shermer Road	2800 Shermer Road
	0310810003	Northbrook, IL 60062-7711	Northbrook, IL 60062-7711
	(Inter-company waste only)	847-412-6100	847-412-6100
Cook	Only Wests	Only Wests Services Inc	Onux Wasta Samisas Inc
Melrose Park	Onyx Waste Services/Melrose Park	Onyx Waste Services Inc.	Onyx Waste Services Inc. Mike Fenwick
Mellose Park		Mike Fenwick	
	Transfer (Active)	4700 W. Lake St.	4700 W. Lake St.
	0311865053	Melrose Park, IL 60160 708-345-7735	Melrose Park, IL 60160 708-345-7735
		700-343-7733	108-343-1133
Cook	Planet Recovery Transfer	Allied Waste of North America Inc.	Allied Waste Transportation Inc.
Chicago	Station (Active)	James Lanenga	James Lanenga
00490	0316280012	2400 S. Loomis St.	2400 S. Loomis St.
	33.32333.2	Chicago, IL 60608	Chicago, IL 60608
		312-492-0014	312-492-0014
		012 102 0011	012 102 0011
Cook	Ravenswood Disposal	Ravenswood Disposal Service Inc.	Ravenswood Disposal Service Inc.
Chicago	Service Transfer Station	Branko Vardijan	Branko Vardijan
	(Active)	221 N. Washtenaw	200 N. Talman Ave.
	0316270011	Chicago, IL 60612	Chicago, IL 60612
		773-638-7676	773-638-7676
Cook	River Bend Prairie	Marina Developments Inc.	Land & Lakes Co.
Chicago	Recycling & Transfer	James J. Cowhey, Jr.	James J. Cowhey, Jr.
	Facility (Active)	123 N. Northwest Highway; P.O. Box 778	123 N. Northwest Highway, P.O. Box 778
	0316550016	Park Ridge, IL 60068-0778	Park Ridge, IL 60068-0778
	(AKA Land & Lakes TS)	847-825-5000	847-825-5000
	B	T : 0 D:	T. 0. 1 D
Cook	Riverdale Recycling	Tri-State Disposal Inc.	Tri-State Disposal Inc.
Riverdale	(Active)	Sheryl Germany	Sheryl Germany
	0312580014 (Now owner/energter, 12	13903 S. Ashland Ave.	13903 S. Ashland Ave.
	(New owner/operator, 12-	Riverdale, IL 60827	Riverdale, IL 60827
	13-05)	708-388-9910	708-388-9910
Cook	Rolling Meadows	City of Rolling Meadows, Public Works	Onyx Waste Services Inc.
Rolling	Transfer Station (Active)	3900 Berdnick St.	Marc Moxon
Meadows	0312730009	Rolling Meadows, IL 60008	3851 Berdnick St.
	33.2.0000	847-963-0500	Rolling Meadows, IL 60008
		5 555 5555	847-776-7529

County Municipality	Facility Identification No.	Owner	Operator
Cook Chicago	Shred-All Recycling Systems Transfer Station (Active) 0316610042 (Assoc. with SRS North Lot)	American Disposal Svs. of Illinois Inc. James Lanenga 2400 S. Loomis St. Chicago, IL 60608 312-492-0014	Shred-All Recycling Systems Inc. James Lanenga 2400 S. Loomis St. Chicago, IL 60608 312-492-0014
Cook Chicago	SRS North Lot (Active) 0316595045 (Associated with Shred-All Rec. Sys. TS)	E.L.K. Corporation Eugene Kohn 4230 S. Racine Ave. Chicago, IL 60609 773-523-1566	Shred-All Recycling Systems Inc. James Lanenga 2400 S. Loomis St. Chicago, IL 60608 312-492-0014
Cook Park Forest	Star Disposal LSW Transfer Station (Active) 0314745050 (Opened, 12-13-04)	Star Investments LLC Tom Agema 17415 S. Ashland Ave. East Hazel Crest, IL 60429 708-798-1004	Homewood Scavenger Service Inc. Tom Agema 17415 S. Ashland Ave. East Hazel Crest, IL 60429 708-798-1004
Cook Park Forest	Star Disposal Service Transfer Station (Active) 0314740001 (New owner, 12-13-04, expansion also)	Star Investments LLC Tom Agema 17415 S. Ashland Ave. East Hazel Crest, IL 60429 708-798-1004	Homewood Scavenger Service Inc. Tom Agema 17415 S. Ashland Ave. East Hazel Crest, IL 60429 708-798-1004
Cook Stickney	Waste Mgt Metro/Stickney Transfer Station (Active) 0313000001	Waste Management of Illinois Inc. Dean Van der Baan 1411 Opus Place, Suite 400 Downers Grove, IL 60515 630-724-8400	Waste Management of Illinois Inc. Tim Kuerschner 3815 S. Laramie Ave. Stickney, IL 60650 708-656-5350 or 708-222-5031
Cook Wheeling	Waste Mgt Northwest/Wheeling Transfer Station (Active) 0313240004	Waste Management of Illinois Inc. Dean Van der Baan 1411 Opus Place, Suite 400 Downers Grove, IL 60515 630-724-8400	Waste Management of Illinois Inc. John Gerger 1021 E. Green St., P.O. Box 278 Franklin Park, IL 60131 847-520-0059 Ext. 16
Cook Alsip	Waste MgtSouth Suburbs/Recycle America (Active) 0310030003	Waste Management of Illinois Inc. Dean Van der Baan 1411 Opus Place, Suite 400 Downers Grove, IL 60515 630-724-8400	Waste Management - Alsip Transfer Jeff Mack 11601 S. Austin Ave. Alsip, IL 60803 708-388-8855
Cook Forest View	West Cook Transfer Station (Active) 0310930005	Town and Country Transfer LLC Loretta F. Volini 6201 W. Canal Bank Road Forest View, IL 60402 708-458-9800	Heartland Recycling LLC Loretta F. Volini/Joseph A. Volini 6201 W. Canal Bank Road Forest View, IL 60402 708-458-9800
Cook Glenview	Wheeling Township Transfer Station (Active) 0310630059	Solid Waste Agency of Northern Cook Co. C. Brooke Beal 2700 Patriot Blvd., Suite 110 Glenview, IL 60026 847-724-9205	Groot Industries Inc. Fred Folkerts 2500 Landmeier Road Elk Grove Village, IL 60007 847-734-6400
Cook Wilmette	Wilmette Village Yard (Active) 0313305030	Village of Wilmette Ken Kennedy 1200 Wilmette Ave. Wilmette, IL 60091-0400 847-853-7581	Village of Wilmette Ken Kennedy 1200 Wilmette Ave. Wilmette, IL 60091-0400 847-853-7581
Cook Winnetka	Winnetka Municipal Landscape Waste Transfer Facility (Active) 0313330001	Village of Winnetka, Public Works Steven M. Saunders, Village Engineer 510 Green Bay Road Winnetka, IL 60093 847-716-3534	Village of Winnetka, Public Works Steven M. Saunders, Village Engineer 510 Green Bay Road Winnetka, IL 60093 847-716-3534

County Municipality	Facility Identification No.	Owner	Operator
DuPage	DuKane Transfer Facility	Groot Industries Inc.	Crown Recycling & Waste Services Inc.
West Chicago	(Active)	Neil Andersen	Neil Andersen
	0430905819	2500 Landmeier Road	2500 Landmeier Road
		Elk Grove Village, IL 60007	Elk Grove Village, IL 60007
		847-734-6400	847-734-6400
DuPage	DuPage Yard Waste	Midwest Compost LLC	Midwest Compost LLC
West Chicago	Transfer Station (Active)	Charles J. Murphy	Charles J. Murphy
•	0430905794	1195 W. Washington St.	1195 W. Washington St.
		West Chicago, IL 60185	West Chicago, IL 60185
		630-876-8900	630-876-8900
Edgar	Paris Transfer Station	City of Paris, City Hall	Ingrum Waste Disposal
Paris	(Active)	Craig Smith	Scott Ingrum
	0458080003	City Building	501 Grandview Ave., P.O. Box 1088
		Paris, IL 61944	Paris, IL 61944
		217-465-7601	217-465-3335
Effingham	Effingham County	Sutter Sanitation Service Inc.	Sutter Sanitation Service Inc.
Mason	Transfer Station (New)	Tracy Sutter	Tracy Sutter
11100011	0490305004	105 E. Main, P.O. Box 569	105 E. Main, P.O. Box 569
	(New, 11-10-05)	Shumway, IL 62461	Shumway, IL 62461
	(11011), 11 10 00)	217-868-2734	217-868-2734
Henry	Kewanee Solid Waste	City of Kewanee	City of Kewanee
Kewanee	Transfer Station (Active)	Kip Spear	Kip Spear
rewariee	0730650023	401 E. Third St.	401 E. Third St.
	0,00000020	Kewanee, IL 61443	Kewanee, IL 61443
		309-852-2611	309-852-2611
Jefferson	Mt. Vernon Transfer	Continental Waste Ind. of Illinois Inc.	Continental Waste Ind. of Illinois Inc.
Mt. Vernon	Station (Active)	Tom Emling	Tom Emling
	0818100011	1540 Landfill Road, P.O. Box 690	1540 Landfill Road, P.O. Box 690
	(Improvements, 5-25-05)	DeSoto, IL 62924	DeSoto, IL 62924
	(618-867-3397	618-867-3397
JoDaviess	Montgomery Trucking	Montgomery Trucking	Montgomery Trucking
Elizabeth	(Active)	Gordy Montgomery	Gordy Montgomery
	0850155009	929 Fulton St., P.O. Box 6081	929 Fulton St., P.O. Box 6081
		Galena, IL 61036	Galena, IL 61036
		815-777-0672	815-777-0672
Kane	Batavia Transfer Station	Onyx Waste Services Midwest Inc.	Onyx Waste Services Midwest Inc.
Batavia	(New)	James C. Maher	Raymond Strong
Datavia	0894138157	1525 Kautz Rd., Suite 1000	2750 Shermer Road
	(New, 12-15-05)	West Chicago, IL 60185	Northbrook, IL 60062-7709
	(11011, 12 10 00)	630-587-1144	847-272-4145
Kane	Montgomery Landscape	Village of Montgomery, Public Works	Village of Montgomery, Public Works
Montgomery	Waste Collection Site	Dept.	Dept.
workgomery	(Active)	Mike Pubentz	Mike Pubentz
	0894690004	1300 S. Broadway Ave.	1300 S. Broadway
	(Fall leaf collection)	Montgomery, IL 60538	Montgomery, IL 60538
	(i dii icai conconori)	630-896-1354	630-896-1354
Kane	Waste Management-	Waste Management of Illinois Inc.	Waste Management of Illinois Inc.
Elburn	Elburn Transfer (Active)	Doug Hopkins	Doug Hopkins
Libuili	0898030004	1 N. 138 Linlar Dr.	1 N. 138 Linlar Dr.
	33300000	Elburn, IL 60119	Elburn, IL 60119
		630-232-4390	630-232-4390
Kane	Woodland RDF	Oak Brook Bank, Trust #8-1735	Waste Management of Illinois Inc.
South Elgin	Landscape Waste	Kathy Blumenthal or Adriana Rodek	Doug Hopkins
	•	•	
· ·	Transfer Area (Active)	1400 W. 16th St	1031 E. Fabyan Parkway
· ·	Transfer Area (Active) 0894830005	1400 W. 16th St. Oak Brook, IL 60521	1031 E. Fabyan Parkway Batavia, IL 60510

County Municipality	Facility Identification No.	Owner	Operator
Kankakee Momence	Apollo Disposal Service Transfer Station (Active) 0910650003	Allied Waste Transportation Inc. John Larsen 120 E. Industrial Dr. Momence, IL 60954 815-472-3332	Allied Waste Transportation Inc. John Larsen 120 E. Industrial Dr. Momence, IL 60954 815-472-3332
Kankakee Bradley	United Disposal of Bradley Transfer Station (Active) 0910200013	United Disposal of Bradley Inc. Mike Watson 1000 E. Liberty, P.O. Box 179 Bradley, IL 60915 815-933-0081	United Disposal of Bradley Inc. Mike Watson 1000 E. Liberty, P.O. Box 179 Bradley, IL 60915 815-933-0017
Lake Lake Bluff	DK (LSW) Transfer Station (Active) 0970750009 (New operator, 8-18-03)	Scott Byron & Co. Scott Byron 30088 N. Skokie Highway Lake Bluff, IL 60044 847-689-0266	DK Organics LLC David Gorter 725 N. Skokie Highway Lake Bluff, IL 60044 847-234-5499
Lake Waukegan	Eco Materials Waukegan LSW Transfer Station (New) 0971905328 (New, 10-24-05)	Thelen Sand and Gravel Inc. Timothy Krum 28955 W. IL Rt. 173 Antioch, IL 60002-9116 847-662-0760	Eco Materials Inc. Mark Holtcamp 28955 W. IL Rt. 173 Antioch, IL 60002-9116 847-662-0760
Lake Highland Park	Highland Park LSW Transfer Station (Active) 0970500007 (Services only Highland Park)	City of Highland Park, Public Services Center Bob McCraren, Facilities Manager 1150 Half Day Road Highland Park, IL 60035 847-432-0807	City of Highland Park, Public Services Center Bob McCraren, Facilities Manager 1150 Half Day Road Highland Park, IL 60035 847-432-0807
Lake Lake Forest	Lake Forest Transfer Facility (Active) 0970805082 (New operator, 8-18-03; seldom used)	City of Lake Forest Elizabeth Marquez 220 E. Deer Path Lake Forest, IL 60045 847-615-4218	DK Organics LLC David Gorter 725 N. Skokie Highway Lake Bluff, IL 60044 847-234-5499
Lake Deerfield	Land & Lakes/Wheeling LSW Transfer (Active) 0978120004 (Opened, 5-20-04)	Prairie Recreational Development Inc. James J. Cowhey, Jr. 123 N. Northwest Highway, P.O. Box 778 Park Ridge, IL 60068-0778 847-825-5000	Land & Lakes Yard Waste Reclamation Inc. James J. Cowhey, Jr. 123 N. Northwest Highway, P.O. Box 778 Park Ridge, IL 60068-0778 847-825-5000
Lake Waukegan	READCO LLC (Active) 0971900053 (Name change, 1-4-06)	Norstates Bank (formerly Bank of Waukegan) Barbara Richter 1601 N. Lewis Ave. Waukegan, IL 60085 847-244-6000	READCO LLC Fred Slayton 3030 10th St. Waukegan, IL 60085 847-249-9120
Lake Zion	Zion Municipal Transfer Station (Active) 0972005048 (Services only Zion)	City of Zion, Public Works Dept. Ron Colangelo or Charlie Fisher 2828 Sheridan Road Zion, IL 60099 847-746-4054	City of Zion, Public Works Dept. Ron Colangelo or Charlie Fisher 2828 Sheridan Road Zion, IL 60099 847-746-4054
Lee Dixon	Lee Co. Landfill LSW Transfer Facility (Active) 1030205110	Lee County Landfill Inc. Allied Waste Industries Inc. 13832 S. Kostner Ave. Crestwood, IL 60445 708-824-3060	Lee County Landfill Inc. David Geier 1214 S. Bataan Road Dixon, IL 61021 815-288-4607
Logan Lincoln	Area Disposal Transfer Station (Active) 1078160001 (Accepts inter-company waste only)	Area Disposal Co. Ronald L. Edwards 4700 N. Sterling Ave., P.O. Box 9071 Peoria, IL 61612-9071 309-676-4893	Area Disposal Co. Ronald L. Edwards 4700 N. Sterling Ave., P.O. Box 9071 Peoria, IL 61612-9071 309-676-4893

County Municipality	Facility Identification No.	Owner	Operator
Macon Decatur	Macon County Composting Facility (LSW Transfer Station) (Active) 1150150066 (Opened, 12-12-03)	Edward Larry Garver, Jr. 3455 N. Bearsdale Road Decatur, IL 62526 217-428-1039	Evans Recycling Inc. Rex D. Evans 1868 Midway Road Murrayville, IL 62668 217-882-2081
Madison Bethalto	Bethalto Waste Transfer Facility (Active) 1190150006	Village of Bethalto, Public Works Bill Piening 213 N. Prairie Bethalto, IL 62010 618-377-8013	Village of Bethalto, Public Works Bill Piening 213 N. Prairie Bethalto, IL 62010 618-377-8013
Madison Granite City	Granite City Landscape Transfer (Active) 1190405136	City of Granite City, City Hall Rick Fancher 2000 Edison Ave. Granite City, IL 62040 618-452-6214	City of Granite City, Street Department Rick Fancher 2301 Adams St. Granite City, IL 62040 618-452-6222
Madison Edwardsville	Keller Excavating Transfer Station (Active) 1190255081 (Opened, 4-2-03)	Keller Construction Company Inc. Tom Lavelle/Dale V. Keller 13 Cougar Dr. Glen Carbon, IL 62034 618-656-0033	Keller Construction Company Inc. Tom Lavelle/Dale V. Keller 13 Cougar Dr. Glen Carbon, IL 62034 618-656-0033
Madison Granite City	Nameoki Township Transfer Station (Active) 1198130023	Nameoki Township Highway Department Otis O'Brien 4250 Highway 162 Granite City, IL 62040 618-931-1290	Nameoki Township Highway Departme Otis O'Brien 4250 Highway 162 Granite City, IL 62040 618-931-1290
McHenry McHenry	Meyer Material Co. (MDC Landscape Waste Transfer Station) (Active) 1110600004 (Opened, 7-29-04)	Meyer Material Co. Alan Miller 1819 Dot St. McHenry, IL 60050 815-331-7200	Marengo Disposal Company Greg York 1050 Greenlee St. Marengo, IL 60152 815-568-7274
McHenry McHenry	Waste Mgt North/McHenry (LSW) Transfer Station (Inactive) 1110605043 (Inactive during 2005)	Waste Management of Illinois Inc. Norm Lewis 2233 W. Highway 173 Antioch, IL 60002 847-395-2020	Waste Management - North/McHenry Norm Lewis 1713 S. Route 31 McHenry, IL 60050 847-395-2020
McLean Bloomington	American Disposal Services of Bloomington Transfer Stn. (Active) 1138040002	American Disposal Svs. of Illinois Inc. Rich DeYoung 745 McClintock Dr., Suite 230 Burr Ridge, IL 60521 708-449-1250	American Disposal Svs. of Illinois Inc. Rich Kogler 2112 W. Washington Bloomington, IL 61704 309-828-3383
McLean Bloomington	Bloomington Bulk Transfer Station (Active) 1130200073	City of Bloomington, Public Service Department Brian Brakebill 401 S. East St. Bloomington, IL 61701 309-434-2220	City of Bloomington, Public Service Department Brian Brakebill 401 S. East St. Bloomington, IL 61701 309-434-2220
Peoria Brimfield	Peoria City/County Compost LSW Transfer Station (Active) 1438165005	Joint City and County of Peoria Solid Waste Disposal Board Stephen Van Winkle 419 Fulton St., Room 307 Peoria, IL 61602 309-494-8800	Waste Management of Illinois Inc. Steven R. Harenberg 11501 W. Cottonwood Road Brimfield, IL 61517 309-565-4281
Peoria Chillicothe	Wigand Recycling & Transfer Facility (Active) 1430205031	Wigand Disposal Co. Ronald L. Edwards 4700 N. Sterling Ave., P.O. Box 9071 Peoria, IL 61612-9071 309-676-4893	Wigand Disposal Co. Ronald L. Edwards 4700 N. Sterling Ave., P.O. Box 9071 Peoria, IL 61612-9071 309-676-4893

County	Facility		
Municipality	Identification No.	Owner	Operator
Piatt	Monticello Transfer	City of Monticello	City of Monticello
Monticello	Station (Active)	Floyd L. Allsop	Floyd L. Allsop
	1478040003	210 N. Hamilton, P.O. Box 437	210 N. Hamilton, P.O. Box 437
		Monticello, IL 61856	Monticello, IL 61856
		217-762-2583	217-762-2583
Randolph	Randolph County	Larry Henderson	Continental Waste Ind. of Illinois Inc.
Sparta	Transfer Station (Active)	618-443-2030	Tom Emling
•	1570600020	102 Patricia Lane	1540 Landfill Road, P.O. Box 690
İ		Sparta, IL 62286	DeSoto, IL 62924
		618-443-2030	618-867-3397
Sangamon	Evans Recycling 3 (New)	Evans Recycling Inc.	Evans Recycling Inc.
Springfield	1671205529 ` ` ´	Rex D. Evans	Rex D. Evans
. •	(New, 12-20-05)	1868 Midway Road	1868 Midway Road
		Murrayville, IL 62688	Murrayville, İL 62668
		217-882-2081	217-882-2081
Sangamon	Waste	Waste Management of Illinois Inc.	Waste Management of Illinois Inc.
Springfield	Management/Springfield	Dan Erni	Bob Meyer
, ,	Transfer Station (Active)	890 East 1500 North Road	3000 E. Ash St.
	1671200127	Taylorville, IL 62568	Springfield, IL 62703
		217-824-3942 Ext. 115	217-523-5498
Shelby	Shelbyville Disposal	Shelbyville Disposal Service Inc.	Shelbyville Disposal Service Inc.
Shelbyville	Service Transfer Station	Marsha L. Grubb	Marsha L. Grubb
,	(Active)	West Route 16, P.O. Box 143	West Route 16, P.O. Box 143
	1738170003	Shelbyville, IL 62565	Shelbyville, IL 62565
		217-774-5625	217-774-5625
Warren	Monmouth Municipal	City of Monmouth, Public Works	City of Monmouth, Public Works
Monmouth	Transfer Station (Active)	Andrew Jackson	Andrew Jackson
	1878080001 ` ´	100 E. Broadway	100 E. Broadway
		Monmouth, IL 61462	Monmouth, IL 61462
		309-734-2141	309-734-2141
Will	Banner - Western	Waste Management of Illinois Inc.	Waste Management of Illinois Inc.
Rockdale	Transfer & Recycling	Dean Van der Baan	Mark Batherson
	Center (Active)	1411 Opus Place, Suite 400	2100 Moen Ave.
	1970850012	Downers Grove, IL 60515	Rockdale, IL 60436
	(Inter-company waste only)	630-724-8400	815-423-5120
Will	Citiwaste Transfer	Citiwaste Transfer Inc.	Citiwaste Transfer Inc.
Joliet	Station (Active)	Randy Salmich	Randy Salmich
	1978093002	808 S. Joliet St.	808 S. Joliet St.
		Joliet, IL 60436	Joliet, IL 60436
		815-723-3200	815-723-3200
Will	E.C. Rizzi & Assoc.	Joan Tameling	E.C. Rizzi & Assoc. Inc.
Bolingbrook	(Active)	7500 S. Madison St.	31 W. 310 Schoger Dr.
•	1974155082	Willowbrook, IL 60521	Naperville, IL 60564
		630-323-7171	630-898-3333
Will	Land & Lakes/Willow	Chicago Title Land and Trust Co.	Land & Lakes Yard Waste Reclamation
Romeoville	Ranch (LSW) Transfer	Jane Zakerzewski	Inc.
	Station (Active)	85 W. Algonquin Rd.	James J. Cowhey, Jr.
	1978030003	Arlington Heights, IL 60005	123 N. Northwest Highway, P.O. Box 778
	(Opened, 5-22-03 see	847-758-4857	Park Ridge, IL 60068-0778
	also 1970100001)		847-825-5000
Will	Waste Management-	Waste Management of Illinois Inc.	Waste Management of Illinois Inc.
Joliet	Joliet Transfer Station	Mark Batherson	Mark Batherson
5550	(Active)	2850 Mound Road	2850 Mound Road
	1970450096	Joliet, IL 60634	Joliet, IL 60436
		815-423-5120	815-423-5120
<u> </u>			

County Municipality	Facility Identification No.	Owner	Operator
Will Romeoville	Willow Ranch Composting Inc. Landscape Waste Transfer Facility (Active) 1970100001 (Opened, 5-23-03 see also 1978030003)	Chicago Title Land and Trust Co. Jane Zakerzewski 85 W. Algonquin Rd. Arlington Heights, IL 60005 847-758-4857	Land & Lakes Yard Waste Reclamation Inc. James J. Cowhey, Jr. 123 N. Northwest Highway, P.O. Box 778 Park Ridge, IL 60068-0778 847-825-5000
Williamson Marion	Ashalex Recycling C & D Transfer Station (Active) 1990555107 (Opened, 6-8-04)	McVicker Farms Jim McVicker 111 S. McVicker Dr. Energy, IL 62933 618-942-3880	McVicker Excavating Inc. Jim McVicker 111 S. McVicker Dr. Energy, IL 62933 618-942-3880
Williamson Herrin	Herrin Solid Waste Transfer Station (Active) 1990400014 (New operator, 4-22-04)	City of Herrin Victor M. Ritter, Mayor 300 N. Park Ave. Herrin, IL 62948 618-942-6166	Allied Waste Transportation Inc. Ken Miller 716 Skyline Drive Marion, IL 62959 618-997-9561
Williamson Marion	Marion Transfer Station (Active) 1998560011	City of Marion Robert L. Butler, Mayor 100 Tower Square Plaza Marion, IL 62959 618-997-2592	Continental Waste Ind. of Illinois Inc. Tom Emling 1540 Landfill Road, P.O. Box 690 DeSoto, IL 62924 618-867-3397
Winnebago Roscoe	Waste Management/Rockford Transfer Station (Active) 2010400008	Waste Management of Wisconsin Inc. Richard L. Ancelet West 124 North, 8925 Boundary Road Menomonee Falls, WI 53051 262-251-4000	Waste Management of Rockford Gregory Kaminski 13125 N. 2nd St., P.O. Box 359 Roscoe, IL 61073 815-389-6180

Appendix G

Solid Waste Transfer Stations Ranked by Waste Received

2005

Transfer Station Name	Municipality	County	Tons	Tons Per Day ¹	Rank	Remarks	Page
Groot Industries/Chicago TS	Chicago	Cook	553,616	2,121	1		R2.43
Waste MgtMetro/Stickney TS	Stickney	Cook	371,824	1,252	2		R2.79
Waste MgtNorthwest/Wheeling TS	Wheeling	Cook	330,758	1,225	3		R2.81
Hooker Street TS	Chicago	Cook	322,426	884	4	New name, 4-13-04	R2.48
Northwest Mat'l. Recov. & Recyc.	Chicago	Cook	318,186	1,268	5	New operator, 2-15-03	R2.62
ARC Disposal & Recycling	Mt. Prospect	Cook	311,969	1,016	6		R2.22
Wheeling Township Transfer Stn.	Glenview	Cook	311,100	1,196	7		R2.84
Groen Waste Services/Crestwood TS	Crestwood	Cook	300,781	1,188	8		R2.42
Waste Management-Joliet TS	Joliet	Will	294,743	942	9		R2.78
West Cook Transfer Station	Forest View	Cook	275,000	1,100	10		R2.83
Waste Management-Elburn	Elburn	Kane	197,725	0	11		R2.77
Medill Mat'l. Recov. & Recyc.	Chicago	Cook	189,749	756	12	New operator, 5-22-03	R2.56
Onyx Wst. Svs./Evanston Trans.	Evanston	Cook	185,000	730	13	Inter-company waste	R2.64
Riverdale Recycling	Riverdale	Cook	162,654	0	14	New Own./Op., 12-13-05	
34th Street Mat'l. Recov. & Recyc.	Chicago	Cook	155,897	621	15	New operator, 2-15-03	R2.19
Waste Management/Springfield TS	-		153,450	465	16	New operator, 2-13-03	R5.13
, ,	Springfield Northbrook	Sangamon	145,000	571	17		R2.61
Northbrook Transfer Station		Cook Cook	118,731	457	18		R2.82
Waste MgtSo. Suburbs/Rec. Am.	Alsip			300		Onened 12 17 02	
Central Waste Services & Recycling Facility	Urbana	Champaign	96,978		19	Opened, 12-17-03	R4.16
Banner-Western Trans. & Recyc.	Rockdale	Will	81,505	312	20	Inter-company waste	R2.23
Waste Management/Rockford TS	Roscoe	Winnebago	75,400	290	21	New engelog 4 22 04	R1.18
Herrin Solid Waste Trans. Stn.	Herrin	Williamson	64,000	250	22	New operator, 4-22-04	R7.13
Apollo Disposal Service TS	Momence	Kankakee	62,715	247	23		R2.21
Citiwaste Transfer Station	Joliet	Will	50,992	178	24		R2.29
MDI Environmental Systems TS #1	Lanark	Carroll	48,087	185	25		R1.14
Marion Transfer Station	Marion	Williamson	35,754	140	26		R7.14
Wigand Recycl. & Trans. Facility	Chillicothe	Peoria	35,083	130	27		R3.18
Randolph County Trans. Stn.	Sparta	Randolph	28,484	112	28		R6.16
Mt. Vernon Transfer Station	Mt. Vernon	Jefferson	26,243	102	29	Improvements, 5-25-05	R7.15
CID Transfer Station	Chicago	Cook	16,307	60	30	New name, 5-20-04	R2.28
Harvey Transfer Station	Harvey	Cook	14,000	60	31		R2.45
JKS Ventures Inc.	Melrose Park	Cook	10,800	260	32	New operator, 5-27-03	R2.49
DK (LSW) Transfer Station	Lake Bluff	Lake	9,385	0	33	New operator, 8-18-03	R2.35
Wilmette Village Yard	Wilmette	Cook	9,107	240	34		R2.86
Kewanee Solid Waste Trans. Stn.	Kewanee	Henry	8,097	33	35		R3.15
Waste Transfer & Mat'l. Recovery	Champaign	Champaign	8,000	31	36		R4.22
Winnetka Municipal LSW Trans.	Winnetka	Cook	2,230	11	37		R2.87
Lee Co. LF LSW TF	Dixon	Lee	1,829	7	38		R1.13
Monticello Transfer Station	Monticello	Piatt	1,400	0	39		R4.19
Meyer Material/MDC LSW TS	McHenry	McHenry	1,250	0	40	Opened, 7-29-04	R2.57
Glencoe Water Tower Site	Glencoe	Cook	1,160	0	41	0	R2.40
Zion Municipal Trans. Stn.	Zion	Lake	976	0	42	Services only Zion	R2.89
Ashalex Recycling C & D TS Keller Excavating TS	Marion Edwardsville	Williamson Madison	225 112	1 1	43 44	Opened, 6-8-04 Opened, 4-2-03	R7.12 R6.14
Highland Park LSW Trans. Stn.	Highland Park	Lake	50	3	4 4 45	Svs. only Highland Park	
American Disp. Serv. TS	Bloomington	McLean	N/A	N/A	N/A	270. Only ingliand i alk	R4.14
American Wood Recycling TS	Hoffman Estates	Cook	N/A	N/A	N/A	Open nine months only	R2.20
Area Disposal Transfer Station	Lincoln	Logan	N/A	N/A	N/A	Inter-company waste	R5.10
Batavia Transfer Station	Batavia	Kane	N/A	N/A	N/A	New, 12-15-05	R2.24
Best Lawns Trans. Stn.	Streamwood	Cook	N/A	N/A	N/A		R2.25
Bethalto Waste Transfer Facility	Bethalto	Madison	N/A	N/A	N/A		R6.11

Transfer Station Name	Municipality	County	Tons	Tons Per Day ¹	Rank	Remarks	Pa
Bloomington Bulk Transfer Station	Bloomington	McLean	N/A	N/A	N/A		R4
C & L LSW Trans. Stn.	Chicago Heights	Cook	N/A	N/A	N/A		R2
Calumet Transfer Station	Chicago	Cook	N/A	N/A	N/A	AKA Liberty Waste	R2
City Waste Transfer	Chicago	Cook	N/A	N/A	N/A		R2
Cloverleaf Farms Transfer	Elgin	Cook	N/A	N/A	N/A		R2
D & D Loop Transfer-Laflin	Chicago	Cook	N/A	N/A	N/A	AKA Loop Transfer-Lafli	
Des Plaines Trans. Stn.	Des Plaines	Cook	N/A	N/A	N/A	Expn. approved, 3-22-05	
Disposal Management Systems Inc.	DesPlaines	Cook	N/A	N/A	N/A	Certified closed, 1-27-06	
DuKane Transfer Facility	West Chicago	DuPage	N/A	N/A	N/A		R2
DuPage Yard Waste Trans. Stn.	West Chicago	Dulage	N/A	N/A	N/A		R2
E.C. Rizzi & Assoc.	Bolingbrook	Will	N/A	N/A	N/A		R2
Eco Materials Waukegan LSW TS	Waukegan	Lake	N/A	N/A	N/A	New, 10-24-05	R2
Effingham County Transfer Station	Mason	Effingham	N/A	N/A	N/A	New, 11-10-05	R4
	Springfield	Sangamon	N/A	N/A	N/A	New, 12-20-05	R5
Evans Recycling 3	· -	Adams	N/A	N/A N/A	N/A N/A	·	R5
Evans Recycling Inc.	Quincy Cranita City				N/A N/A	Opened, 3-21-03	
Granite City Landscape Transfer	Granite City	Madison	N/A	N/A		Onemad 5.0.00	R6
Greenwood Development	Magwood	Cook	N/A	N/A	N/A	Opened, 5-6-03	R2
Groot Industries/McCook TS	McCook	Cook	N/A	N/A	N/A		R2
Homewood Scavenger Service TS	East Hazel Crest	Cook	N/A	N/A	N/A		R2
Kucera Disposal Company	Cicero	Cook	N/A	N/A	N/A		R2
Lake Forest Transfer Facility	Lake Forest	Lake	N/A	N/A	N/A	New operator, 8-18-03	R2
Land & Lakes/Wheeling LSW	Deerfield	Lake	N/A	N/A	N/A	Opened, 5-20-04	R2
Land & Lakes/Willow Ranch (LSW) TS	Romeoville	Will	N/A	N/A	N/A	Opened, 5-22-03	R2
Liberty Waste/McCook Trans. Stn.	McCook	Cook	N/A	N/A	N/A		R2
Loop Transfer - 64th Street	Chicago	Cook	N/A	N/A	N/A		R2
Macon County Composting	Decatur	Macon	N/A	N/A	N/A	Opened, 12-12-03	R4
Midtown Transfer	Chicago	Cook	N/A	N/A	N/A		R2
Monmouth Municipal Trans. Stn.	Monmouth	Warren	N/A	N/A	N/A		R3
Montgomery Landscape Wst. Coll.	Montgomery	Kane	N/A	N/A	N/A	Fall leaf collection	R2
Montgomery Trucking	Elizabeth	JoDaviess	N/A	N/A	N/A		R1
Mr. K's Garden & Mat'l. Center TS	Park Ridge	Cook	N/A	N/A	N/A		R2
Nameoki Township Transfer Station	Granite City	Madison	N/A	N/A	N/A		R6
Oak Forest Public Works	Oak Forest	Cook	N/A	N/A	N/A	Opened, 5-2-03	R2
Onyx Wst. Svs./Melrose Park Trans.	Melrose Park	Cook	N/A	N/A	N/A		R2
Paris Transfer Station	Paris	Edgar	N/A	N/A	N/A		R4
Peoria City/Co. Comp. LSW TS	Brimfield	Peoria	N/A	N/A	N/A		R3
Planet Recovery Transfer Station	Chicago	Cook	N/A	N/A	N/A		R2
Princeton Solid Waste Trans. Stn.	Princeton	Bureau	N/A	N/A	N/A	New operator, 2004	R1
Ravenswood Disposal Service TS	Chicago	Cook	N/A	N/A	N/A	• •	R2
READCO LLC	Waukegan	Lake	N/A	N/A	N/A	Name change, 1-4-06	R2
River Bend Prairie Recyc. & Trans.	Chicago	Cook	N/A	N/A	N/A	AKA Land & Lakes TS	R2
Rolling Meadows Trans. Stn.	Rolling Meadows	Cook	N/A	N/A	N/A	7.1.0.1.20.1.0.0.1.00.1.0	R2
Savanna Solid Waste Trans. Stn.	Savanna	Carroll	N/A	N/A	N/A		R1
Shelbyville Disposal Service TS	Shelbyville	Shelby	N/A	N/A	N/A		R4
Shred-All Recycling Systems TS	Chicago	Cook	N/A	N/A	N/A	Assoc. with SRS N. Lot	
SRS North Lot	Chicago	Cook	N/A	N/A	N/A	Assoc. with Shred-All	R2
Star Disposal LSW Transfer Station	Park Forest	Cook	N/A	N/A N/A	N/A N/A	Opened, 12-13-04	R2
Star Disposal Service TS	Park Forest	Cook	N/A	N/A N/A	N/A N/A		R2
•						New owner, 12-13-04	
United Disposal of Bradley TS	Bradley	Kankakee	N/A	N/A	N/A	Opened F 22 02	R2
Willow Ranch Composting Inc.	Romeoville	Will	N/A	N/A	N/A	Opened, 5-23-03	R2
Woodland RDF LSW Trans. Totals	South Elgin	Kane	N/A 5,388,778	N/A 18,745	N/A		R2
sed upon 261 operating days per year							

Landscape Waste Compost Facilities

Appendices H, I & J



Mother nature gets a helping hand reducing landscape waste to usable compost at Illinois permitted composting sites. These windrows at Thelen's Sand & Gravel Compost Facility in McHenry County are just part of the 59,822 tons of landscape waste turned into a product in 2005.

Landscape Waste Compost Facility Owners and Operators Alphabetic by Facility

Compost Facility Name	Municipality	Owner	Operator	Status	Page
Ashalex Recycling Compost Site ^a	Marion	McVicker Farms	McVicker Excavating Inc.	Α	R7.16
BFI Modern Landfill ^b	Belleville	BFI Waste Systems of N. America ¹	St. Louis Composting Inc.	Α	R6.17
Brickyard Disp. & Recy. Compost	Danville	Brickyard Disposal & Recycling Inc. ¹	City of Danville	Α	R4.23
CDT Landfill Compost Facility	Joliet	CDT Landfill Corp.	CDT Landfill Corp.	Α	R2.90
Centralia Landscape & Wst. Recyl. d	Centralia	City of Centralia, Public Works	City of Centralia, Public Works	С	R6.18
Christiansen Farms ^e	Peotone	Christiansen Farms	Christiansen Farms	N	R2.91
Cottonwood Hills Compost Fac. c	Marissa	Waste Management of Illinois Inc. ²	Waste Management of Illinois Inc. ²	N	R6.19
Crystal Lake Composting	Crystal Lake	City of Crystal Lake, Engineering Dept.	. City of Crystal Lake, Engineering Dept.	Α	R2.92
Decatur Compost Inc. a	Decatur	Decatur Compost Inc.	Decatur Compost Inc.	Α	R4.24
DeKalb County Landfill	DeKalb	Waste Management of Illinois Inc. ²	Waste Management of Illinois Inc. ²	Α	R1.19
Dirksen Parkway Compost Facility	Springfield	Secretary of State, Physical Services	Secretary of State, Physical Services	Α	R5.14
DK-Lake Bluff	Lake Bluff	Village of Lake Bluff	DK Organics LLC	Α	R2.93
Green Organics Inc.	Bristol	Aurora Blacktop Inc.	Green Organics Inc.	Α	R2.94
Harbor View Compost Facility	Chicago	Stony Island Reclamation Company	Land & Lakes Yard Waste Reclamation	³ A	R2.95
Hazel Crest Composting	Hazel Crest	Village of Hazel Crest	Village of Hazel Crest	Α	R2.96
James Park Leaf Compost	Evanston	City of Evanston	City of Evanston	Α	R2.97
Joyce Farms Recycling Inc.	Essex	Home Star Bank, Land Trust #883	Joyce Farms Recycling Inc.	Α	R2.98
Knox County Landfill Compost Site	Oneida	Knox County Landfill Dept.	Knox County Landfill Dept.	Α	R3.19
Lake Bluff Municipal #2 Compost Fac.	Lake Bluff	Village of Lake Bluff	DK Organics LLC	Α	R2.99
Lake Forest Recycling/Comp. Center	Lake Forest	City of Lake Forest	DK Organics LLC	Α	R2.100
Land & Lakes #1 & #2 Compost Fac.	Chicago	MCM Land Co. ³	Land & Lakes Yard Waste Reclamation	³ IA	R2.101
Land & Lakes/Wheeling	Deerfield	Prairie Recreational Development Inc.	Land & Lakes Yard Waste Reclamation	³ A	R2.102
Land & Lakes/Willow Ranch Compost	Romeoville	LaSalle Bank National Association	Land & Lakes Yard Waste Reclamation	³ A	R2.103
Macon County Composting Facility	Decatur	Edward Larry Garver, Jr.	Evans Recycling Inc.	Α	R4.25
Midwest Organics Recycling LLC c	McHenry	LaSalle Bank National Association	Midwest Organics Recycling LLC	N	R2.104
Milam RDF	East St. Louis	Waste Management of Illinois Inc. 2	Waste Management of Illinois Inc. ²	Α	R6.20
Monmouth Municipal	Monmouth	City of Monmouth, Public Works	City of Monmouth, Public Works	Α	R3.20
Nashville Municipal	Nashville	City of Nashville	City of Nashville	Α	R6.21
New Earth	Carterville	Joseph Groskind	Joseph Groskind	Α	R7.17
Pekin Composting Facility	Pekin	D. J. Mahoney Inc.	City of Pekin, Mayor's Office	Α	R3.21
Peoria City/Co. LF #1 Compost Site	Brimfield	City of Peoria/County of Peoria	Waste Management of Illinois Inc. ²	Α	R3.22
Peru Municipal Landfill #2	Peru	City of Peru	City of Peru	Α	R1.20
Rockford Composting/Cherry Valley	Cherry Valley	City of Rockford	Rock River Disposal Services Inc.	Α	R1.21
Rockford Composting/Rockford	Rockford	Woodcycle Inc. IL	Rockford Composting Inc.	Α	R1.22
Roxana Landfill Compost Site	Roxana	Laidlaw Waste Systems Inc. 1	Laidlaw Waste Systems Inc. ¹	Α	R6.22
Salem Municipal Landfill #2	Salem	City of Salem, Public Works Office	Salem Municipal Landfill #2	Α	R6.23
Starlight Drive-in Compost Facility	Kankakee	City of Kankakee, Public Works	City of Kankakee, Public Works	IA	R2.105
States Land Improve. LSW Processing	Ottawa	States Land Improvement Corp. 1	States Land Improvement Corp. ¹	Α	R1.23
Thelen Sand & Gravel	Antioch	Thelen Sand & Gravel	Thelen Sand & Gravel	Α	R2.106

Compost Facility Name	Municipality	Owner	Operator	Status	Page
Upper Rock Island County Landfill	East Moline	Upper Rock Island County Landfill ¹	Upper Rock Island County Landfill 1	Α	R3.23
Urbana Municipal Landscape Recyl.	Urbana	City of Urbana, Public Works Dept.	City of Urbana, Public Works Dept.	Α	R4.26
Van Drunen Farms b	Momence	Edward Van Drunen	Edward Van Drunen	Α	R2.107
Waukegan LSW Compost Facility ^b	Waukegan	City of Waukegan, Public Works	City of Waukegan, Public Works	Α	R2.108
Willow Ranch Composting Facility	Romeoville	LaSalle Bank National Association	Land & Lakes Yard Waste Reclamation	³ A	R2.109
Winnetka Municipal LF Compost	Winnetka	Village of Winnetka, Public Works	Village of Winnetka, Public Works	IA	R2.110

Owner/operator information:

¹ A subsidiary of Allied Waste Industries Inc.

 $^{\rm 2}\,{\rm A}$ subsidiary of Waste Management Inc. Midwest

³ An affiliate of Land and Lakes Co.

Site Information Footnotes:

- a. Open, 2004
- b. Open, 2003
- c. Open, 2005
- d. Site closed, 11-5-04, certificate of closure, 1-11-05
- e. New, 3-6-06; formerly an on-farm permit exempt site.

Status: A = Active C = Closed IA = Inactive N = New

Landscape Waste Compost Facility Owners and Operators Alphabetic by County

County Municipality	Facility Identification No.	Owner	Operator
Champaign Urbana	Urbana Municipal Landscape Recycling Center (Active) 0198270001	City of Urbana, Public Works Dept. Michael J. Brunk 706 S. Glover Ave. Urbana, IL 61802-4427 217-384-2393	City of Urbana, Public Works Dept. Michael J. Brunk 706 S. Glover Ave. Urbana, IL 61802-4427 217-384-2393
Cook Chicago	Harbor View Compost Facility (Active) 0316000034	Stony Island Reclamation Company James J. Cowhey, Jr. 123 N. Northwest Highway, P.O. Box 778 Park Ridge, IL 60068-0778 847-825-5000	Land and Lakes Yard Waste Reclamation Inc. James J. Cowhey, Jr. 123 N. Northwest Highway, P.O. Box 778 Park Ridge, IL 60068-0778 847-825-5000
Cook Hazel Crest	Hazel Crest Composting (Active) 0311170002	Village of Hazel Crest Robert L. Palmer 3000 W. 170th Place Hazel Crest, IL 60429 708-335-9600	Village of Hazel Crest Timothy G. Fassnacht 3000 W. 170th Place Hazel Crest, IL 60429 708-335-9600
Cook Evanston	James Park Leaf Compost (Active) 0310810013	mpost (Active) David C. Jennings Zeltee Edwar	
Cook Chicago	Land & Lakes #1 & #2 Compost Facility (Inactive) 0316000005	MCM Land Co. James J. Cowhey, Jr. 123 N. Northwest Highway, P.O. Box 778 Park Ridge, IL 60068-0778 847-825-5000	Land and Lakes Yard Waste Reclamation Inc. James J. Cowhey, Jr. 123 N. Northwest Highway, P.O. Box 778 Park Ridge, IL 60068-0778 847-825-5000
Cook Winnetka	Winnetka Municipal Landfill Compost Facility (Inactive) 0313330001	Village of Winnetka, Public Works Steven M. Saunders 510 Green Bay Road Winnetka, IL 60093 847-716-3534	Village of Winnetka, Public Works Steven M. Saunders 510 Green Bay Road Winnetka, IL 60093 847-716-3534
DeKalb DeKalb	DeKalb County Landfill Compost Facility (Active) 0378020001	Waste Management of Illinois Inc. Mike Wiersema 18370 Somonauk Road DeKalb, IL 60115-8738 815-758-6906	Waste Management of Illinois Inc. Mike Wiersema 18370 Somonauk Road DeKalb, IL 60115-8738 815-758-6906
Kankakee Essex	Joyce Farms Recycling Inc. (Active) 0910355001 (Permit renewal under review)	Home Star Bank, Land Trust #883 Jacklene Sue Bruhn 222 North Industrial Drive Bradley, IL 60915 815-468-2265	Joyce Farms Recycling Inc. Patrick J. Joyce P.O. Box 129 Essex, IL 60935 815-426-2133
Kankakee Kankakee	Starlight Drive-in Compost Facility (Inactive) 0918045001 (Nearing closure)	City of Kankakee, Dept. of Public Works Bert Dear 401 W. Oak Kankakee, IL 60901 815-933-8472	City of Kankakee, Dept. of Public Works Bert Dear 401 W. Oak Kankakee, IL 60901 815-933-8472

	Facility Identification No.	Owner	Operator
Kankakee Momence	Van Drunen Farms (Active) 0910655024 (Opened, 9-29-03)	Edward Van Drunen 214 Mechanic St. Momence, IL 60954 815-472-3080	Edward Van Drunen 214 Mechanic St. Momence, IL 60954 815-472-3080
Kendall Bristol	Green Organics Inc. (Active) 0938010005	Aurora Blacktop Inc. David Leifheit 1065 Sand Ave. Montgomery, IL 60538 630-892-9389	Green Organics Inc. Joe Mazza 290 S. Main Place Carol Stream, IL 60188-2476 630-588-0993
Knox Oneida	Knox County Landfill Compost Site (Active) 0950600001	Knox County Landfill Dept. Larry Larson 1361 W. Fremont St. Galesburg, IL 61401 309-341-0901	Knox County Landfill Dept. Larry Larson 1361 W. Fremont St. Galesburg, IL 61401 309-341-0901
Lake Lake Bluff	DK-Lake Bluff (Active) 0970750012 (New operator, 5-1-03)	Village of Lake Bluff Kent S. Street 40 E. Center Ave. Lake Bluff, IL 60044 847-234-0774	DK Organics LLC Thomas R. Scheidt 725 N. Skokie Highway Lake Bluff, IL 60044 847-234-5499
Lake Lake Bluff	Lake Bluff Municipal #2 Compost Facility (Active) 0970750002 (New operator, 5-1-03)	Village of Lake Bluff Kent S. Street 40 E. Center Ave. Lake Bluff, IL 60044 847-234-0774	DK Organics LLC Thomas R. Scheidt 725 N. Skokie Highway Lake Bluff, IL 60044 847-234-5499
Lake Lake Forest	Lake Forest Recycling & Compost Center (Active) 0970800005 (New operator, 5-1-03)	City of Lake Forest Tom Naatz 220 E. Deer Path Lake Forest, IL 60045 847-615-4218	DK Organics LLC Thomas R. Scheidt 725 N. Skokie Highway Lake Bluff, IL 60044 847-234-5499
Lake Deerfield	Land & Lakes/Wheeling (Active) 0978120004	Prairie Recreational Development Inc. James J. Cowhey, Jr. 123 N. Northwest Highway, P.O. Box 778 Park Ridge, IL 60068-0778 847-825-5000	Land and Lakes Yard Waste Reclamation Inc. James J. Cowhey, Jr. 123 N. Northwest Highway, P.O. Box 778 Park Ridge, IL 60068-0778 847-825-5000
Lake McHenry	Midwest Organics Recycling LLC (New) 0978145004 (New, 9-6-05)	LaSalle Bank National Association, Trust #7622 Kathryn E. Shields 181 W. Madison, 17th Floor Chicago, IL 60602 312-904-2473	Midwest Organics Recycling LLC Ted Krueger 29353 N. Darrell Road McHenry, IL 60051 312-750-6605
Lake Waukegan	Waukegan Landscape Waste Compost Facility (Active) 0971905407 (Opened, 4-28-03)	City of Waukegan, Dept. of Public Works William Johnston 1700 McAree Road Waukegan, IL 60085 847-360-0944	City of Waukegan, Dept. of Public Works William Johnston 1700 McAree Road Waukegan, IL 60085 847-360-0944

County	Facility		
Municipality	Identification No.	Owner	Operator
LaSalle Peru	Peru Municipal Landfill #2 Compost Facility (Active) 0990850002	City of Peru Stephen L. Kowalczyk 1727 4th Street Peru, IL 61354 815-223-2962	City of Peru Stephen L. Kowalczyk 1727 4th Street Peru, IL 61354 815-223-2962
LaSalle Ottawa	States Land Improvement LSW Processing and Composting Facility (Active) 0990800040	States Land Improvement Corp. Paul DeGroot P.O. Box 520 Ottawa, IL 61350 815-434-1808	States Land Improvement Corp. Mark Dykema P.O. Box 520 Ottawa, IL 61350 815-434-1808
Macon Decatur	Decatur Compost Inc. (Active) 1150155553 (Opened, 4-5-04)	Decatur Compost Inc. Don Roderick 3741 Bearsdale Road Decatur, IL 62526 217-877-7697	Decatur Compost Inc. Don Roderick 3741 Bearsdale Road Decatur, IL 62526 217-877-7697
Macon Decatur	Macon County Composting Facility (Active) 1150150066 (New operator, 12-12- 03)	Edward Larry Garver, Jr. 3455 N. Bearsdale Road Decatur, IL 62526 217-428-1039	Evans Recycling Inc. Rex D. Evans 1868 Midway Road Murrayville, IL 62668 217-882-2081
Madison Roxana	Roxana Landfill Compost Site (Active) 1190250011 (Expansion approved, 3-8-04)	Laidlaw Waste Systems Inc. Jay Ross 4600 Cahokia Creek Road, P.O. Box 97 Roxana, IL 62084 618-656-6912	Laidlaw Waste Systems Inc. Jay Ross 4600 Cahokia Creek Road, P.O. Box 97 Roxana, IL 62084 618-656-6912
Marion Centralia	Centralia Landscape & Waste Recycling (Closed) 1218020012 (Closed 11-5-04, certificate of closure, 1-11-05)	City of Centralia, Public Works Shirley Jones 222 S. Poplar St. Centralia, IL 62801 618-533-7640	City of Centralia, Public Works Shirley Jones 222 S. Poplar St. Centralia, IL 62801 618-533-7640
Marion Salem	Salem Municipal Landfill #2 Compost Facility (Active) 1218130007	City of Salem, Public Works Office John Pruden 101 S. Broadway Salem, IL 62881-1669 618-548-2222 Ext. 27	Salem Municipal Landfill #2 Jason Bruce 900 E. Lake St. Salem, IL 62881-1669 618-548-7781
McHenry Crystal Lake	Crystal Lake Composting (Active) 1110150034 (For City of Crystal Lake only)	City of Crystal Lake, Engineering Dept. Eric Lecuyer P.O. Box 597 Crystal Lake, IL 60039-0597 815-459-2020	City of Crystal Lake, Engineering Dept. Eric Lecuyer P.O. Box 597 Crystal Lake, IL 60039-0597 815-459-2020
McHenry Antioch	Thelen Sand & Gravel (Active) 1114200001 (Sites #1 & #2 combined on 8-19-05)	Thelen Sand & Gravel Steve Thelen 28955 W. Route 173-B Antioch, IL 60002 847-395-3313	Thelen Sand & Gravel Steve Thelen 28955 W. Route 173-B Antioch, IL 60002 847-395-3313

	Facility Identification No.	Owner	Operator
Peoria Brimfield	Peoria City/County Landfill #1 Compost Site (Active) 1438165005	City of Peoria/County of Peoria, Solid Waste Disposal Board Stephen VanWinkle 419 Fulton St., Room 307 Peoria, IL 61602 309-494-8801	Waste Management of Illinois Inc. Steven R. Harenberg 11501 W. Cottonwood Road Brimfield, IL 61517 309-565-4281
Rock Island East Moline	Upper Rock Island County Landfill Compost Site #2 (Active) 1618100014	Upper Rock Island County Landfill Inc. David Geier 17201 20th Ave. North, P.O. Box 159 East Moline, IL 61244 309-496-2396	Upper Rock Island County Landfill Inc. David Geier 17201 20th Ave. North, P.O. Box 159 East Moline, IL 61244 309-496-2396
Sangamon Springfield	Dirksen Parkway Compost Facility (Active) 1671200110	Secretary of State, Physical Services Dave Rusciolelli Room 189, Howlett Building Springfield, IL 62756 217-782-6530	Secretary of State, Physical Services Dave Rusciolelli 107 1/2 E. Monroe Springfield, IL 62756 217-782-6530
St. Clair Belleville	BFI Modern Landfill Compost Facility Site (Active) 1630100022 (Re-opened, 10-20-03 under new operator)	BFI Waste Systems of N. America Inc. Tim Curry 3521 Centerville Ave. Belleville, IL 62223 618-656-6912	St. Louis Composting Inc. Patrick Geraty 39 Old Elam Ave. Valley Park, MO 63088 636-861-3344
St. Clair Marissa	Cottonwood Hills Compost Facility (New) 1630755017 (New, 4-05)	Waste Management of Illinois Inc. Ernest H. Dennison 601 Madison Road East St. Louis, IL 62201 618-271-6788 Ext. 122	Waste Management of Illinois Inc. Ernest H. Dennison 601 Madison Road East St. Louis, IL 62201 618-271-6788 Ext. 122
St. Clair East St. Louis	Milam RDF Compost Facility Site #3 (Active) 1630450001	Waste Management of Illinois Inc. Ernest H. Dennison 601 Madison Road East St. Louis, IL 62201 618-271-6788 Ext. 122	Waste Management of Illinois Inc. Ernest H. Dennison 601 Madison Road East St. Louis, IL 62201 618-271-6788 Ext. 122
Tazewell Pekin	Pekin Composting Facility (Active) 1790600019	D. J. Mahoney Inc. Jerry Mahoney 14379 Illinois Route 29 Pekin, IL 61554 309-347-2874	City of Pekin, Mayor's Office Frank MacKaman 111 S. Capitol St. Pekin, IL 61554 309-477-2300
Vermilion Danville	Brickyard Disposal & Recycling Compost Facility (Active) 1838040029	Brickyard Disposal & Recycling Inc. Ken Samet 601 E. Brickyard Road, P.O. Box 985 Danville, IL 61834-0985 217-442-8139	City of Danville Carl Carpenter 17 W. Main St. Danville, IL 61832 217-431-2287
Warren Monmouth	Monmouth Municipal (Active) 1878080001	City of Monmouth, Public Works Andrew Jackson 100 E. Broadway Monmouth, IL 61462 309-734-2141	City of Monmouth, Public Works Andrew Jackson 100 E. Broadway Monmouth, IL 61462 309-734-2141

	Facility		
Municipality	Identification No.	Owner	Operator
Washington	Nashville Municipal	City of Nashville	City of Nashville
Nashville	Compost Facility	Raymond Kolweier	Gary Winka
	(Active)	190 N. East Court St.	190 N. East Court St.
	1890300009	Nashville, IL 62263	Nashville, IL 62263
		618-327-5058	618-327-8918
Will	CDT Landfill Compost	CDT Landfill Corp.	CDT Landfill Corp.
Joliet	Facility (Active)	Dan Geiss	Dan Geiss
Jonet	1978170005	2851 Mound Road	2851 Mound Road
	(Permit renewal, under	Joliet, IL 60436	Joliet, IL 60436
	review)	815-741-0736	815-741-0736
	review)	013-741-0730	013-741-0730
Will	Christiansen Farms	Christiansen Farms	Christiansen Farms
Peotone	(New)	Larry Christiansen	Larry Christiansen
1 COLOTIC	1970755021	12151 W. Wilmington Road	12151 W. Wilmington Road
	(New, 3-6-06)	Peotone, IL 60468	Peotone, IL 60468
	(New, 5-0-00)	708-258-6123	708-258-6123
		700-230-0123	708-230-0123
Will	Land & Lakes/Willow	LaSalle Bank National Association,	Land and Lakes Yard Waste
Romeoville	Ranch Compost	Trust #2624-EG	Reclamation Inc.
Romeoville	Facility (Active)		
	1978030003	Dorothy Denning	James J. Cowhey, Jr.
	1976030003	2355 S. Arlington Heights Road	123 N. Northwest Highway, P.O. Box 778
		Arlington Heights, IL 60005 847-545-5480	Park Ridge, IL 60068-0778 847-825-5000
		647-343-3460	047-025-5000
Will	Willow Ranch	LaSalle Bank National Association,	Land and Lakes Yard Waste
Romeoville	Composting Facility	Trust #2624-EG	Reclamation Inc.
Komeoviile	(Active)	Dorothy Denning	James J. Cowhey, Jr.
	1970100001	2355 S. Arlington Heights Road	123 N. Northwest Highway, P.O. Box 778
		Arlington Heights Road Arlington Heights, IL 60005	Park Ridge, IL 60068-0778
	(Site footprint re- configured, 1-4-06)	847-545-5480	847-825-5000
	comigured, 1-4-00)	847-343-3400	847-823-3000
Williamson	Achalay Pagyaling	McVicker Farms	Mal/jokar Evacyating Inc
	Ashalex Recycling Compost Site (Active)	James McVicker. Partner	McVicker Excavating Inc. James McVicker
Marion	1990555107		
		111 S. McVicker Dr.	111 S. McVicker Dr.
	(Opened, 9-1-04)	Energy, IL 62933	Energy, IL 62933
		618-942-3880	618-942-3880
Williamaan	Now Forth (Active)	Jacob Creakind	Joseph Creating
	New Earth (Active)	Joseph Groskind	Joseph Groskind
Carterville	1998520006	11189 Samuel Road	11189 Samuel Road
		Carterville, IL 62918	Carterville, IL 62918
		618-985-5007	618-985-5007
Winnebago	Rockford Composting	City of Rockford	Rock River Disposal Services Inc.
Cherry Valley	Facility/Cherry Valley	John Gessner	Tom Hilbert
	(Active)	425 E. State St.	5450 Wansford Way, Ste. 201B
	2010301128	Rockford, IL 61104-1014	Rockford, IL 61109
		815-967-5637	815-381-5646
Minnahaas	Dookford	Woodoyolo Inc. II	Pookford Composition In-
Winnebago	Rockford	Woodcycle Inc. IL	Rockford Composting Inc.
Rockford	Composting/Rockford	dba Rockford Composting Inc.	Hank Neblock
	(Active)	Robert Markam	1800 S. Meridian Road
	2010300109	111 E. 3rd St., Ste. 515	Rockford, IL 61102
	(New owner/operator &	Union Arcade Bldg.	815-703-1165
	name, 2003)	Davenport, IA 52801	
		563-322-1783	
1			

Appendix J

Landscape Waste Compost Facilities Ranked by Waste Received

2005

	Municipality	County	Tons/Year	IVALIK	Remarks	Page
Thelen Sand & Gravel	Antioch	McHenry	59,822	1	Sites #1 & #2 combined	R2.106
BFI Modern Landfill	Belleville	St. Clair	57,074	2	New operator, 10-20-03	R6.17
Milam RDF	East St. Louis	St. Clair	37,956	3		R6.20
Green Organics Inc.	Bristol	Kendall	27,895	4		R2.94
Joyce Farms Recycling Inc.	Essex	Kankakee	23,842	5	Permit under review	R2.98
Rockford Composting/Cherry Valley	Cherry Valley	Winnebago	23,104	6		R1.21
Land & Lakes/Willow Ranch Compost	Romeoville	Will	19,758	7		R2.103
Land & Lakes/Wheeling	Deerfield	Lake	18,969	8		R2.102
Urbana Municipal Landscape Recycling	Urbana	Champaign	12,404	9		R4.26
CDT Landfill Compost Facility	Joliet	Will	10,290	10	Permit under review	R2.90
DeKalb County Landfill	DeKalb	DeKalb	9,961	11		R1.19
Willow Ranch Composting Facility	Romeoville	Will	9,953	12	Site re-configured, 1-4-06	R2.109
Decatur Compost Inc.	Decatur	Macon	9,810	13	Opened, 4-5-04	R4.24
Roxana Landfill Compost Site	Roxana	Madison	8,712	14	Expn. approved, 3-8-04	R6.22
Peoria City/Co. LF #1 Compost Site	Brimfield	Peoria	8,351	15		R3.22
Midwest Organics Recycling LLC	McHenry	Lake	6,966	16	New, 9-6-05	R2.104
Macon County Composting Facility	Decatur	Macon	6,083	17	New operator, 12-12-03	R4.25
Pekin Composting Facility	Pekin	Tazewell	3,949	18		R3.21
Waukegan LSW Compost Facility	Waukegan	Lake	3,800	19	Opened, 4-28-03	R2.108
Lake Forest Recycling/Comp. Center	Lake Forest	Lake	3,381	20	New operator, 5-1-03	R2.100
Monmouth Municipal	Monmouth	Warren	3,365	21		R3.20
Crystal Lake Composting	Crystal Lake	McHenry	2,960	22	For Crystal Lake only	R2.92
Knox County Landfill Compost Site	Oneida	Knox	2,794	23		R3.19
Upper Rock Island County Landfill	East Moline	Rock Island	2,744	24		R3.23
Harbor View Compost Facility	Chicago	Cook	2,517	25		R2.95
James Park Leaf Compost	Evanston	Cook	2,456	26		R2.97
Brickyard Disp. & Recy. Compost Facility	Danville	Vermilion	1,954	27		R4.23
Hazel Crest Composting	Hazel Crest	Cook	1,853	28		R2.96
Van Drunen Farms	Momence	Kankakee	1,700	29	Opened, 9-29-03	R2.107
Rockford Composting/Rockford	Rockford	Winnebago	1,688	30	New owner/operator 2003	R1.22
States Land Improve. LSW Processing	Ottawa	LaSalle	1,530	31		R1.23
DK-Lake Bluff	Lake Bluff	Lake	1,372	32	New operator, 5-1-03	R2.93
New Earth	Carterville	Williamson	1,089	33		R7.17
Ashalex Recycling Compost Site	Marion	Williamson	910	34	Opened, 9-1-04	R7.16
Peru Municipal Landfill #2	Peru	LaSalle	896	35	•	R1.20
Lake Bluff Municipal #2 Compost Fac.	Lake Bluff	Lake	874	36	New operator, 5-1-03	R2.99
Salem Municipal Landfill #2		Marion	449	37		R6.23
Nashville Municipal	Nashville	Washington	264	38		R6.21
Dirksen Parkway Compost Facility	Springfield	Sangamon	60	39		R5.14
Cottonwood Hills Compost Fac.	Marissa	St. Clair	13	40	New, 4-05	R6.19
Total Average			393,568 9,839		,	

Solid Waste Planning & Recycling

Appendices K, L & M



Illinois EPA's "race car" float enters the main gate of the Illinois State Fairgrounds on its opening night's Twilight Parade route on August 10, 2006.

Appendix K

Contact List for Solid Waste Planning And Recycling Alphabetic by County

County	Organization	Contact	Phone
Adams	Adams County Health Department	Mr. Leonard Schnellbecker	217-222-8440 Ext. 132
Alexander		Ms. Crystal Davenport	618-634-2284
Bond	Bond County Health Department	Mr. Tom Melvin	618-664-1442 Ext. 149
Boone	Boone County Government	Mr. Kenneth Terrinoni	815-547-4770
Brown	Brown County Courthouse	Ms. Louise Hiseman	217-225-3327
Bureau	Bureau County Courthouse	Ms. Kristine Donarski	815-875-2077
Calhoun	Calhoun County Board	Mr. Vince Tepen	618-576-2666
Carroll	JoDaviess/Carroll County Solid Waste Agency	Mr. Paul Hartman	815-273-2251
Cass	Cass County Board	Mr. H.O. Brownback	217-476-8217
Champaign	Champaign County Regional Planning Commission	Ms. Susan Monte	217-328-3313
Christian	Christian Co. Solid Waste Management Dept.	Mr. Joe Stepping	217-287-2334
Clark		Ms. Cathy Hayden	217-382-4207
Clay	Clay County Health Department	Mr. Bill Jay Bruce	618-662-4406
Clinton	Clinton County Health Department	Mr. Mike McMillan	618-594-2723
Coles	Coles Co. Reg. Planning and Devel. Commission	Mr. Jeff Lahr	217-348-0521
Cook		Mr. Raymond Akers Jr.	312-603-8217
COOK	Chicago Department of Streets and Sanitation	Mr. Christopher Suave	312-744-4616
	South Suburban Mayors and Managers Assoc.	Ms. Karen Hoffschmidt	708-206-1155
	Solid Waste Agency of Northern Cook County	Mr. C. Brooke Beal	847-724-9205
	West Cook County Solid Waste Agency	Mr. Jim Caporusso	708-450-0100 Ext. 254
Crawford	Ambraw Valley Solid Waste Management Agency	Mr. Richard A. (Dick) Ralston	618-544-7045
Cumberland	Cumberland County Health Department	Mr. Josh McKinney	217-849-3211
DeKalb	DeKalb County Health Department	Ms. Christel Springmire	815-748-2408
DeWitt	· · · · · · · · · · · · · · · · · · ·	Mr. Andrew L. Killian	217-935-8391
Deviit	DeWitt County State's Attorney's Office Douglas County Health Department	Ms. Lana Sanstrom	217-955-6591
•	Department of Economic Development and Planning	Ms. Joy Hinz	630-407-6700
DuPage	· · · · · · · · · · · · · · · · · · ·	Ms. Shannon Robison	217-465-2212 Ext. 238
Edgar Edwards	Edwards County Solid Waste Mgt.	Ms. Becky Alka	618-445-2818
Effingham	Effingham County Health Department	Ms. Donna Overbeck	217-342-9237
Fayette	Fayette County Health Department	Mr. Matthew Stroud	618-283-1044
Ford	Ford County Board	Mr. Gene May	217-304-1381
Franklin	Franklin County Courthouse	Mr. Keith Ward	618-439-4038
Fulton	Fulton County Health Department	Mr. Rex Still	309-647-1134 Ext. 229
Gallatin	Egyptian Health Department	Mr. Danny January	618-272-4691
Greene	Greene County Board	Mr. David McGraw	217-589-4686
Grundy		Mr. Dean Reed	815-941-3214
Hamilton	Hamilton County Courthouse	Ms. Lovella Craddock	618-643-2721
Hancock	Hancock County Courthouse	Mr. Kenneth Nudd	217-453-6502
Hardin	Hardin County Government	Ms. Mary Ellen Denton	618-287-2551
Henderson	Henderson County Courthouse	Mr. John M. Carrier	309-867-2780
Henry	Henry County Zoning Dept.	Mr. William J. Philhower	309-937-3419
Iroquois	Iroquois County Administrative Center	Mr. Brian Martell	815-683-2905
Jackson	Jackson County Health Department	Mr. Bart Hagston	618-684-3143 Ext. 136
Jasper	Jasper County Highway Department	Mr. Richard Patterson	618-783-2915
Jefferson	Jefferson County Health Department	Mr. Gary Ashby	618-244-7134
Jersey	Jersey County Administrative Offices	Mr. David M. Isringhausen	618-498-5571 Ext. 145?
JoDaviess	JoDaviess/Carroll County Solid Waste Agency	Mr. Paul Hartman	815-273-2251
Johnson	Southern Five Regional Planning Commission	Ms. Crystal Davenport	618-634-2284
Kane	Kane County Dept. of Environmental Mgt.	Mr. Gary Mielke	630-208-3841
Kankakee	Kankakee County Planning Dept.	Ms. Donna Shehane	815-937-2940 Ext. 230
Kendall	Kendall County Health Department	Mr. Marlin Hartman	815-467-9201
Knox	Knox County Landfill Department	Mr. Larry Larson	309-341-0901
Lake	Solid Waste Agency of Lake County	Mr. Peter Adrian	847-336-9340 Ext. 3
LaSalle	LaSalle County Environmental Services and Development		815-434-8666
Lawrence	Ambraw Valley Solid Waste Management Agency	Mr. Richard A. (Dick) Ralston	618-544-7045
Lawience	Ambraw valley Solid Waste Management Agency	wii. Michard A. (Dick) Raistoff	010-044-7040

County	Organization	Contact	Phone
Lee	Lee County	Mr. David Anderson	815-857-4141
Livingston	Livingston County Zoning Department	Mr. Charles T. (Chuck) Schopp	815-844-7741
Logan	Logan County Joint Solid Waste Agency	Ms. Mitzi Rohlfs	217-732-9636
Macon	Macon County Solid Waste Management Dept.	Mr. Luis Perez, III	217-425-4512
Macoupin	Macoupin County	Mr. Richard Lounsbury	217-854-3717
Madison	Madison County Planning and Development	Mr. Leah D. Dettmers	618-692-7040
Marion	Marion County Courthouse	Mr. Sam Nall	618-548-3868
Marshall	Two County Recycling Program	Ms. Cassie Jeffery	815-875-3396
Mason	Mason County Courthouse	Mr. James C. Griffin	309-543-6661
Massac	Southern Five Regional Planning Commission	Ms. Crystal Davenport	618-634-2284
McDonough	Tri-County Resource & Waste Mgt. Council	Mr. Chad Braatz	309-837-3941
McHenry	•	Mr. Darrell Moore	815-334-4560
McLean		Ms. Michelle Covi	309-454-3169
Menard	Menard County Coordinator's Office	Mr. Steve Duncan	217-632-5123
Mercer	-	Mr. Chad Braatz	309-837-3941
Monroe	Monroe-Randolph Bi-County Health Department	Mr. John Wagner	618-939-3871 Ext. 13
Montgomery	Montgomery Co. Coordinated Services Office	Ms. Christine Daniels	217-532-9577
Morgan		Mr. Dan Little	217-243-9404
Moultrie		Ms. Angie Hogan	217-728-4114
Ogle		Mr. Steve Rypkema	815-732-4020
Peoria	Peoria County	Ms. Karen Raithel	309-672-6932
Perry		Mr. Bill Taylor	618-357-5002
Piatt		Mr. Thomas E. Dobson	217-762-7009
Pike		Ms. Jennifer Mowen	217-285-5543
Pope	Pope County Courthouse	Mr. Larry Richards	618-683-8101
Pulaski		Ms. Crystal Davenport	618-634-2284
Putnam	Two County Recycling Program	Ms. Cassie Jeffery	815-875-3396
Randolph	Randolph County	Mr. Mike Springston	618-443-4127
Richland	Ambraw Valley Solid Waste Management Agency	Mr. Richard A. (Dick) Ralston	618-544-7045
Rock Island	Rock Island County Solid Waste Mgt. Agency (RICWMA)		309-788-8925
Saline	Egyptian Health Department	Mr. Danny January	618-272-4691
Sangamon		Ms. Angela Harris	217-535-3100 Ext. 255
_	Schuyler County Courthouse	Mr. Brian Peak	217-322-3464
	Scott County Courthouse	Mr. Robert Gary Barnett	217-742-5532
Shelby	Shelby County Board	Mr. George Frazier	217-774-4534
St. Clair	St. Clair County Health Department	Mr. Greg James	618-233-7769
	Stark County Board	Mr. Mike Bigger	309-695-6266
Stephenson	Stephenson County Board	Mr. John Blum	815-235-1129
· ·	Tazewell County Health Department	Mr. Ray Corey	309-925-5511 Ext. 226
Union	Southern Five Regional Planning Commission	Ms. Crystal Davenport	618-634-2284
Vermilion	Vermilion County Health Department	Ms. Lynn Wolgamot	217-431-2662 Ext. 249
Wabash	Wabash County Health Department	Ms. Marina Sample	618-263-3873
Warren	Tri-County Resource & Waste Mgt. Council	Mr. Chad Braatz	309-837-3941
Washington	Washington County Health Department	Ms. Jamie L. Guymon	618-327-3644
Wayne	Wayne County Health Department	Mr. Clark Griffith	618-842-5166
White	Egyptian Health Department	Mr. Danny January	618-272-4691
Whiteside	Whiteside County Public Works Dept.	Mr. Peter A. Petrowsky	815-772-7651
Will		Mr. Dean Olson	815-774-7891
Williamson	Williamson County Courthouse	Ms. Saundra Jent	618-997-1301 Ext. 100
Winnebago	Winnebago County Administration Building	Mr. Steve Chapman	815-319-4225
Woodford	Association for the Developmentally Disabled (ADDWC)	Mr. Roger Crow	309-467-3015 x 109
	,	-	

Appendix L

Adoption Dates
And Updates for
Solid Waste
Management Plans
Alphabetic by County

		Original Plan		Five Year	Plan Update
County	Organization	Adopted	Readopted	Due Date	Completed
Adams	Adams County Health Department	1-13-93	8-10-93	8-10-98	No
Alexander	Southern Five Regional Planning Commission	4-20-94	9-20-94	9-20-99	No
Bond	Bond County Health Department	2-7-95	1-2-96	1-2-01	2-7-01
Boone	Boone County Government	2-23-95		2-23-00	12-10-01
Brown	Brown County Courthouse	2-14-95	9-11-95	9-11-00	9-8-00
Bureau	Bureau County Courthouse	6-13-95		6-13-00	6-13-00
Calhoun	Calhoun County Board	6-6-96		6-6-01	4-5-01
Carroll	JoDaviess/Carroll County Solid Waste Agency	2-16-95		2-16-00	2-16-00
Cass	Cass County Board	2-27-95	9-11-95	9-11-00	9-8-00
Champaign	Champaign County Regional Planning Commission	2-19-91		2-19-96	11-19-96
Christian	Christian Co. Solid Waste Management Dept.	7-12-94	10-11-94	10-11-99	10-12-00
Clark	Clark County Health Department	7-12-96		7-12-01	1-11-02
Clay	Clay County Health Department	7-9-96		7-9-01	No
Clinton	Clinton County Health Department	3-20-95	1-15-96	1-15-01	8-1-01
Coles	Coles Co. Reg. Planning and Devel. Commission	7-9-96		7-9-01	No
Cook	Cook Co. Dept. of Environmental Control	5-7-96		5-7-00	10-6-00
	Chicago Department of Streets and Sanitation	3-25-92		3-25-97	12-1-97
	South Suburban Mayors and Managers Assoc.	5-2-91		N/A	N/A
	Solid Waste Agency of Northern Cook County	4-10-91		N/A	N/A
	West Cook County Solid Waste Agency	6-18-92	9-17-92	6-18-97	5-3-00
Crawford	Ambraw Valley Solid Waste Management Agency	1-13-95	10-13-95	10-13-00	10-6-00
Cumberland	Cumberland County Health Department	7-9-96		7-9-01	No
DeKalb	DeKalb County Health Department	3-15-95		3-15-00	4-19-00
DeWitt	DeWitt County State's Attorney's Office	1-12-95	9-14-95	9-14-00	5-17-01
Douglas	Douglas County Health Department	1-17-95	9-20-95	9-20-00	1-17-01
DuPage	Department of Economic Development and Planning	2-26-91		2-26-96	11-12-96
Edgar	Edgar County Health Dept.	7-17-96		7-17-01	No
Edwards	Edwards County Solid Waste Mgt.	6-3-96		6-3-01	5-29-01
Effingham	Effingham County Health Department	12-19-94		12-19-99	12-22-99
Fayette	Fayette County Health Department	12-13-94		12-13-99	12-3-99
Ford	Ford County Board	1-17-95	9-12-95	9-12-00	No
Franklin	Franklin County Courthouse	8-20-95		8-20-00	11-20-01
Fulton	Fulton County Health Department	7-9-96		7-9-01	7-13-01
Gallatin	Egyptian Health Department	7-13-95		7-13-00	11-9-00
Greene	Greene County Board	6-12-96		6-12-01	12-6-01
Grundy	Grundy County Office of Planning & Zoning	11-10-92	6-15-93	6-15-98	6-9-98
Hamilton	Hamilton County Courthouse	No	No	No	No
Hancock	Hancock County Courthouse	7-17-91		7-17-96	No
Hardin	Hardin County Government	4-20-94	9-6-94	9-6-99	3-17-99
Henderson	Henderson County Courthouse	9-13-94		9-13-99	4-4-00
Henry	Henry County Zoning Dept.	10-13-92		10-13-97	5-12-98
Iroquois	Iroquois County Administrative Center	12-10-91		12-10-96	4-8-97
Jackson	Jackson County Health Department	8-14-96		8-14-01	8-8-01
Jasper	Jasper County Highway Department	12-14-94		12-14-99	10-5-99
Jefferson	Jefferson County Health Department	8-12-96		8-12-01	12-10-01
Jersey	Jersey County Administrative Offices	6-11-96		6-11-01	No 0.40.00
JoDaviess	JoDaviess/Carroll County Solid Waste Agency	2-14-95	0.004	2-14-00	2-16-00
Johnson	Southern Five Regional Planning Commission	4-20-94	9-9-94	9-9-99	No
Kane	Kane County Dept. of Environmental Mgt.	11-10-92	0.0.5=	11-10-97	3-10-98
Kankakee	Kankakee County Planning Dept.	10-12-93	8-8-95	8-8-00	8-1-00
Kendall	Kendall County Health Department	5-16-95		5-16-00	7-1-00
Knox	Knox County Landfill Department	6-19-96	0.4.04	6-19-01	11-21-01
Lake	Solid Waste Agency of Lake County	9-12-89	9-1-91	9-1-96	9-13-94
LaSalle	LaSalle County Environmental Services and Development	11-7-91		11-7-96	11-7-96

		Orig	inal Plan	Five Year Plan Upda		
County	Organization	Adopted	Readopted	Due Date	Complet	
Lawrence	Ambraw Valley Solid Waste Management Agency	1-11-95	10-11-95	10-11-00	10-6-	
Lee	Lee County	8-18-93	9-18-93	9-18-98	10-20-	
Livingston	Livingston County Zoning Department	11-8-94		11-8-99	10-14-	
Logan	Logan County Joint Solid Waste Agency	1-17-95	9-19-95	9-19-00	9-19-	
Macon	Macon County Solid Waste Management Dept.	2-13-91		2-13-96	4-11-	
Macoupin	Macoupin County	6-10-96		6-10-01	5-14-	
Madison	Madison County Planning and Development	6-20-90	4-29-91	4-29-96	4-29-	
Marion	Marion County Courthouse	12-13-94		12-13-99	8-14-	
Marshall	Two County Recycling Program	6-8-95		6-8-00	6-8-	
Mason	Mason County Courthouse	2-14-95	10-10-95	10-10-00	9-8-	
Massac	Southern Five Regional Planning Commission	4-20-94	9-6-94	9-6-99	12-10-	
McDonough	Tri-County Resource & Waste Mgt. Council	2-14-95		2-14-00	4-12-	
McHenry	McHenry County Planning & Development	8-20-91		8-20-96	11-18-	
McLean	Ecology Action Center	10-15-91	10-20-92	10-20-97	12-16-	
Menard	Menard County Coordinator's Office	2-28-95		2-28-00	3-6-	
Mercer	Tri-County Resource & Waste Mgt. Council	2-15-95		2-15-00	5-9-	
Monroe	Monroe-Randolph Bi-County Health Department	6-20-90	4-29-91	4-29-96	7-16	
Montgomery	Montgomery Co. Coordinated Services Office	6-11-96		6-11-01	1-9	
Morgan	Morgan County Board of Commissioners	2-14-95	9-25-95	9-25-00	9-25	
Moultrie	Moultrie County Health Dept.	7-9-96		7-9-01		
Ogle	Ogle Co. Solid Waste Management Dept.	11-17-92	6-15-93	6-15-98	6-16-	
Peoria	Peoria County	5-13-91	6-11-91	6-11-96	5-3-	
Perry	Perry County Solid Waste Management Department	8-27-96		8-27-01	11-27	
Piatt	Piatt County Board	1-17-95	9-19-95	9-19-00		
Pike	Pike County Cooperative Extension Services	2-17-95	9-26-95	9-26-00	9-8-	
Pope	Pope County Courthouse	4-20-94	9-6-94	9-6-99	5-25	
Pulaski	Southern Five Regional Planning Commission	4-20-94	9-6-94	9-6-99		
Putnam	Two County Recycling Program	6-12-95		6-12-00	6-12	
Randolph	Randolph County	2-27-95	1-16-96	1-16-01	10-25	
Richland	Ambraw Valley Solid Waste Management Agency	1-10-95	10-10-95	10-10-00	10-6	
Rock Island	Rock Island County Solid Waste Mgt. Agency (RICWMA)	2-19-91		2-19-96	1-23	
Saline	Egyptian Health Department	7-20-95		7-20-00	10-19	
Sangamon	Sangamon County Dept. of Public Health	2-5-91	7-9-91	7-9-96	8-13-	
Schuyler	Schuyler County Courthouse	2-13-95	9-11-95	9-11-00	9-8-	
Scott	Scott County Courthouse	2-6-95	9-18-95	9-18-00	9-8-	
Shelby	Shelby County Board	7-10-96		7-10-01		
St. Clair	St. Clair County Health Department	6-20-90	4-29-91	4-29-96	4-29	
Stark	Stark County Board	6-13-95		6-13-00	6-13	
Stephenson	Stephenson County Board	11-9-94		11-9-99	10-12	
Tazewell	Tazewell County Health Department	3-27-91	8-28-91	8-28-96	8-28	
Union		4-20-94	9-7-94	9-7-99	9-20-	
Vermilion	Vermilion County Health Department	11-15-94		11-15-99	10-12-	
Wabash	Wabash County Health Department	6-3-96		6-3-01	6-18-	
Warren	Tri-County Resource & Waste Mgt. Council	3-6-95		3-6-00	4-12-	
Washington	Washington County Health Department	3-14-95	3-5-96	3-5-01	5-13-	
Wayne	Wayne County Health Department	6-13-96		6-13-01	6-12-	
White	Egyptian Health Department	7-19-95		7-19-00	11-14-	
Whiteside	Whiteside County Public Works Dept.	9-18-91		9-18-96	11-19	
Will	Will Co. Land Use Dept.	1-17-91		1-17-96	3-21-	
Williamson	Williamson County Courthouse	8-29-96		8-29-01		
Winnebago	Winnebago County Administration Building	2-28-91		2-28-96	2-22	
Woodford	Association for the Developmentally Disabled (ADDWC)	7-12-94	11-14-95	11-14-00	12-12-	

		Ten Year l	Plan Update	Fifteen Yea	r Plan Update
County	Organization		Completed	Due Date	Completed
Adams	Adams County Health Department	8-10-03	No	8-10-08	-
Alexander	Southern Five Regional Planning Commission	9-20-04	No	9-20-09	
Bond	Bond County Health Department	2-7-06	5-16-06	5-16-11	
Boone	Boone County Government	12-10-06			
Brown	Brown County Courthouse	9-8-05	No	9-8-10	
Bureau	Bureau County Courthouse	6-13-05	No	6-13-10	
Calhoun	Calhoun County Board	4-5-06	No	4-5-11	
Carroll	JoDaviess/Carroll County Solid Waste Agency	2-16-05	No	2-16-10	
Cass	Cass County Board	9-8-05	No	9-8-10	
Champaign	Champaign County Regional Planning Commission	11-19-01	1-23-02	1-23-07	
Christian	Christian Co. Solid Waste Management Dept.	10-12-05	6-13-05	6-13-10	
Clark	Clark County Health Department	1-11-07			
Clay	Clay County Health Department	7-9-06	7-2-03	7-2-08	
Clinton	Clinton County Health Department	8-1-06			
Coles	Coles Co. Reg. Planning and Devel. Commission	7-9-06			
Cook	Cook Co. Dept. of Environmental Control	10-6-05	No	10-6-10	
	Chicago Department of Streets and Sanitation	12-1-02	3-7-06	3-7-11	
	South Suburban Mayors and Managers Assoc.	N/A	N/A	N/A	
	Solid Waste Agency of Northern Cook County	N/A	N/A	N/A	
	West Cook County Solid Waste Agency	5-3-05	No	5-3-10	
Crawford	Ambraw Valley Solid Waste Management Agency	10-6-05	9-20-05	9-20-10	
Cumberland	Cumberland County Health Department	7-9-06			
DeKalb	DeKalb County Health Department	4-19-05	4-20-05	4-20-10	
DeWitt	DeWitt County State's Attorney's Office	5-17-06	5-16-06	5-16-11	
Douglas	Douglas County Health Department	1-17-06	No	1-17-11	
DuPage	Department of Economic Development and Planning	11-12-01	4-23-02	4-23-07	
Edgar	Edgar County Health Dept.	7-17-06			
Edwards	Edwards County Solid Waste Mgt.	5-29-06	5-22-06	5-22-11	
Effingham	Effingham County Health Department	12-22-04	12-06-04	12-6-09	
Fayette	Fayette County Health Department	12-13-04	No	12-13-09	
Ford	Ford County Board	9-12-05	5-26-05	5-26-10	
Franklin	Franklin County Courthouse	11-20-06			
Fulton	Fulton County Health Department	7-13-06			
Gallatin	Egyptian Health Department	11-9-05	2-21-06	2-21-11	
Greene	Greene County Board	12-6-06			
Grundy	Grundy County Office of Planning & Zoning	6-9-03	9-9-03	9-9-08	
Hamilton	Hamilton County Courthouse	No	No	No	
Hancock	Hancock County Courthouse	7-17-01	No	7-17-06	1-20-05
Hardin	Hardin County Government	3-17-04	No	3-17-09	
Henderson	Henderson County Courthouse	4-4-05	12-05-05	12-05-10	
Henry	Henry County Zoning Dept.	5-12-03	5-13-03	5-12-08	
Iroquois	Iroquois County Administrative Center	4-8-02	9-10-02	9-10-07	
Jackson	Jackson County Health Department	8-8-06			
Jasper	Jasper County Highway Department	10-5-04	5-18-04	5-18-09	
Jefferson	Jefferson County Health Department	12-10-06			
Jersey	Jersey County Administrative Offices	6-11-06	2-11-05	2-11-10	
JoDaviess	JoDaviess/Carroll County Solid Waste Agency	2-16-05	No	2-16-10	
Johnson	Southern Five Regional Planning Commission	9-9-04	No	9-9-09	
Kane	Kane County Dept. of Environmental Mgt.	3-10-03	5-11-04	5-11-09	
Kankakee	Kankakee County Planning Dept.	8-1-05	No	8-1-10	
Kendall	Kendall County Health Department	7-1-05	2-15-05	2-15-10	
Knox	,	11-21-06	8-21-06	8-21-11	
Lake	Solid Waste Agency of Lake County	9-13-99	9-14-99	9-14-04	11-09-04
LaSalle	LaSalle County Environmental Services and Development	11-7-01	10-29-01	10-29-06	
Lawrence	Ambraw Valley Solid Waste Management Agency	10-6-05	9-20-05	9-20-10	

		Ten Year	<u>Plan Update</u>	Fifteen Year Plan Updat		
County	Organization	Due Date	Completed	Due Date	Complete	
Lee	Lee County	10-20-03	7-15-03	7-15-08	•	
Livingston	Livingston County Zoning Department	10-14-04	No	10-14-09		
Logan	Logan County Joint Solid Waste Agency	9-19-05	7-20-05	7-20-10		
Macon	Macon County Solid Waste Management Dept.	4-11-01	No	4-11-06	4-13-06	
Macoupin	Macoupin County	5-14-07				
Madison	Madison County Planning and Development	4-29-01	5-16-01	5-16-06	No	
Marion	Marion County Courthouse	8-14-06	No	8-14-11		
Marshall	Two County Recycling Program	6-8-05	6-9-05	6-9-10		
Mason	Mason County Courthouse	9-8-05	No	9-8-10		
Massac	Southern Five Regional Planning Commission	12-10-06				
McDonough	Tri-County Resource & Waste Mgt. Council	4-12-05	No	4-12-10		
McHenry	McHenry County Planning & Development	11-18-02	9-03-02	9-3-07		
McLean	Ecology Action Center	12-16-02	11-19-02	11-19-07		
Menard	Menard County Coordinator's Office	3-6-05	9-1-05	9-1-10		
Mercer	Tri-County Resource & Waste Mgt. Council	5-9-05	No	5-9-10		
Monroe	Monroe-Randolph Bi-County Health Department	7-16-01	5-23-01	5-23-06	5-23-06	
Montgomery	Montgomery Co. Coordinated Services Office	1-9-07	0 20 0 .	0 20 00	0 20 00	
Morgan	Morgan County Board of Commissioners	9-25-05	7-27-06	7-27-11		
Moultrie	Moultrie County Health Dept.	7-9-06	No	7-9-11		
Ogle	Ogle Co. Solid Waste Management Dept.	6-16-03	12-08-03	12-08-08		
Peoria	Peoria County	5-3-01	4-12-01	4-12-06	No	
Perry	Perry County Solid Waste Management Department	11-27-06		00		
Piatt	Piatt County Board	9-19-05	5-5-04	5-5-09		
Pike	Pike County Cooperative Extension Services	9-8-05	No	9-8-10		
Pope	Pope County Courthouse	5-25-06	No	5-25-11		
Pulaski	Southern Five Regional Planning Commission	9-6-04	No	9-6-09		
Putnam	Two County Recycling Program	6-12-05	6-13-05	6-13-10		
Randolph	Randolph County	10-25-06				
Richland	Ambraw Valley Solid Waste Management Agency	10-6-05	9-20-05	9-20-10		
Rock Island	Rock Island County Solid Waste Mgt. Agency (RICWMA)	1-23-01	3-20-01	3-20-06	5-16-06	
Saline	Egyptian Health Department	10-19-05	2-23-06	2-23-11	0 .0 00	
Sangamon	Sangamon County Dept. of Public Health	8-13-01	11-13-01	11-13-06		
Schuyler	Schuyler County Courthouse	9-8-05	No	9-8-10		
Scott	Scott County Courthouse	9-8-05	No	9-8-10		
Shelby	Shelby County Board	7-10-06	4-19-04	4-19-09		
St. Clair	St. Clair County Health Department	4-29-01	1-28-02	1-28-07		
Stark	·	6-13-05	6-14-05	6-14-10		
Stephenson	Stephenson County Board	10-12-04	9-15-04	9-15-09		
Tazewell	Tazewell County Health Department	8-28-01	6-27-01	6-27-06	7-26-06	
Union	Southern Five Regional Planning Commission	9-20-04	No No	9-20-09	0 00	
Vermilion	Vermilion County Health Department	10-12-04	11-9-04	11-9-09		
Wabash	Wabash County Health Department	6-18-06	6-13-06	6-13-11		
Warren	Tri-County Resource & Waste Mgt. Council	4-12-05	No	4-12-10		
Washington	Washington County Health Department	5-13-06	5-23-06	5-23-11		
Wayne	Wayne County Health Department	6-12-06	6-7-06	6-7-11		
White		11-14-05	2-23-06	2-23-11		
Whiteside	Whiteside County Public Works Dept.	11-19-01	11-1-01	11-1-06		
Will	Will Co. Land Use Dept.	3-21-01	11-15-01	11-15-06		
Williamson	Williamson County Courthouse	8-29-06		1 00		
	Winnebago County Administration Building	2-22-01	2-22-01	2-22-06	No	
Winnebago						

Municipal Waste Generation and Recycling Alphabetic by County

		Estimated	Waste	Generated		Wa	ste Recycl	ed
County	County Seat	Population	Latest Data	Tons	PCD	Latest Data	Tons	Percent
Adams	Quincy	68,277	2001	74,763	6.0	2001	19,438	26.0
Alexander	Cairo	9,590	2001	10,151	5.8	2001	463	4.6
Bond	Greenville	17,633	2005	21,883	6.8	2005	1,357	6.2
Boone	Belvidere	48,229	2005	36,967	4.2	2000	8,946	24.2
Brown ¹	Mt. Sterling	6,345	1994	2,965	2.6	1994	90	3.0
Bureau	Princeton	35,503	2002	22,030	3.4	2002	2,678	12.2
Calhoun	Hardin	5,084	2004	2,879	3.1	1996	36	1.3
Carroll ¹	Mount Carroll	16,941	1998	10,231	3.3	1998	2,194	21.4
Cass ¹	Virginia	13,223	1993	7,245	3.0	1993	117	1.6
Champaign	Urbana	168,473	1995	194,569	6.3	1995	43,948	22.6
Christian	Taylorville	35,372	2005	22,212	3.4	2005	10,081	45.4
Clark	Marshall	17,008	2005	18,615	6.0	2002	1,544	8.3
Clay	Louisville	14,450	1994	12,778	4.8	1994	2,989	23.4
Clinton	Carlyle	35,600	2004	17,215	2.6	1998	3,000	17.4
Coles Cook*	Charleston	53,196	2003	70,870	7.3	2003	7,500	10.6
1 & 2	Chicago	620,000	2003	4,301,393	4.4	2003	1,230,000	28.6
(City of Chicago) 1 & 2	Chicago	2,896,016	2005	10,361,381	19.6	2005	5,402,907	52.1
(SSMMA)	Chicago	637,628	2004	520,001	4.5	2004	109,113	21.0
(SWANCC)	Chicago	770,281	2003	1,120,392	8.0	2005	414,545	37.0
(WCCSWA) 1	Chicago	566,948	2003	548,123	5.3	2003	170,193	31.1
Crawford	Robinson	20,251	2003	17,000	4.6	2003	2,700	15.9
Cumberland	Toledo	11,253	2005	12,938	6.3	1992	1,035	8.0
DeKalb DeWitt	Sycamore Clinton	93,089	2005 2002	127,379	7.5 3.7	2005 2002	69,599 999	54.6 8.8
Douglas	Tuscola	16,516 19,922	2002	11,303 13,200	3.6	2002	905	6.9
DuPage	Wheaton	904,161	2003	1,138,564	6.9	2004	127,516	11.2
Edgar	Paris	19,905	1994	22,339	6.1	1992	1,091	4.9
Edwards	Albion	6,950	2002	7,823	6.2	2002	2,735	35.0
Effingham	Effingham	33,700	2002	18,451	3.0	2002	4,925	26.7
Fayette	Vandalia	21,838	2004	19,927	5.0	2004	409	2.1
Ford	Paxton	14,049	1997	7,948	3.1	1997	468	5.9
Franklin	Benton	40,679	2005	30,900	4.2	2005	4,650	15.0
Fulton	Lewiston	38,250	2003	29,537	4.2	2003	4,116	13.9
Gallatin	Shawneetown	6,178	2005	3,890	3.5	2005	506	13.0
Greene	Carrollton	14,573	2001	10,904	4.1	2004	168	1.5
Grundy '	Morris	43,000	2005	47,869	6.1	2005	14,545	30.4
Hamilton ³	McLeansboro	8,621	1997		0.0	1997		0.0
Hancock	Carthage	20,112	2000	14,682	4.0	1988	280	1.9
Hardin	Elizabethtown	4,800	2004	5,081	5.8	1994	226	4.4
Henderson 1 & 2	Oquawka	8,213	2002	7,494	5.0	2003	2,101	28.0
Henry ^{1 & 2}	Cambridge	51,020	2002	32,589	3.5	2005	4,876	15.0
Iroquois	Watseka	30,787	2002	28,093	5.0	2002	3,669	13.1
Jackson 1 & 2	Murphysboro	59,612	2005	77,402	7.1	2005	18,025	23.3
Jasper	Newton	10,117	2002	3,323	1.8	2005	233	7.0
Jefferson	Mt. Vernon	38,966	1999	36,800	5.2	1999	9,680	26.3
Jersey	Jerseyville	23,713	2005	21,638	5.0	2005	1,389	6.4
JoDaviess ¹	Galena	21,678	1998	12,697	3.2	1998	1,425	11.2
Johnson	Vienna	12,878	2001	12,926	5.5	2001	484	3.7
Kane ^{1 & 2}	Geneva	450,000	2003	630,193	7.7	2003	268,129	42.5
Kankakee 1 & 2	Kankakee	107,972	2005	159,416	8.1	2005	48,741	30.6
Kendall ¹	Yorkville	100,000	2005	73,000	4.0	2005	11,481	15.7
Knox 1 & 2	Galesburg	56,100	2005	47,100	4.6	2005	13,990	29.7
Lake ^{1 & 2}	•						,	
	Waukegan	702,682	2005	963,078	7.5	2005	426,881	44.3
LaSalle Lawrence	Ottawa Lawrenceville	110,000	2004 2003	175,880	8.8	2004 2003	49,205 800	28.0 6.2
Lawrence	Dixon	15,287 36,063	2003	12,833 32,906	4.6 5.0	2003 2005	800 8,374	25.4
Lee	ווטגוע	30,003	200 I	32,900	٥.0	2000	0,3/4	43.4

		Estimated	Waste	Generated		Was	ste Recycl	ed
County	County Seat	Population	Latest Data	Tons	PCD	Latest Data	Tons	Percent
Livingston	Pontiac	39,678	2002	46,344	6.4	2005	9,000	19.4
Logan 1 & 2	Lincoln	31,183	2002	20,500	3.6	2002	5,000	24.4
Macon	Decatur	114,706	2004	218,729	10.4	2004	50,800	23.2
Macoupin	Carlinville	49,019	2002	18,786	2.1	2002	3,243	17.3
Madison ¹	Edwardsville	259,941	2005	318,482	6.7	2005	111,446	35.0
Marion	Salem	41,691	2003	41,086	5.4	2003	6,840	16.6
Marshall ¹	Lacon	13,180	2005	10,102	4.2	2005	2,252	22.3
							•	
Mason ¹	Havana	16,885	1994	9,193	3.0	1994	242	2.6
Massac	Metropolis	15,161	2001	15,218	5.5	2001	642	4.2
McDonough 1	Macomb	32,913	2005	18,019	3.0	2005	2,012	11.2
McHenry ¹	Woodstock	303,990	2005	320,972	5.8	2005	81,318	25.3
McLean	Bloomington	156,879	2005	222,066	7.8	2005	68,181	30.7
Menard	Petersburg	12,738	2005	6,743	2.9	2005	80	1.2
Mercer ¹	Aledo	16,957	2005	5,310	1.7	2005	532	10.0
Monroe	Waterloo	30,250	2004	19,322	3.5	2004	2,315	12.0
Montgomery	Hillsboro	30,652	2005	17,341	3.1	2005	4,543	26.2
Morgan	Jacksonville	36,616	2003	28,734	4.3	2003	8,103	28.2
Moultrie	Sullivan	14,287	2003	16,426	6.3	1992	1,351	8.2
Ogle	Oregon	54,290	2005	41,613	4.2	2005	14,162	34.0
Peoria ²	Peoria	183,443	2005	371,218	11.1	2005	138,566	37.3
Perry	Pinckneyville	23,000	2004	17,630	4.2	1995	1,847	10.5
Piatt	Monticello	16,623	2005	8,700	2.9	2005	451	5.2
Pike ¹	Pittsfield	17,287	1994	9,709	3.1	1994	293	3.0
Pope	Golconda	4,600	2004	6,826	8.1	2004	230	3.4
Pulaski	Mound City	7,348	2001	7,644	5.7	2001	328	4.3
Putnam ¹	•						639	
	Hennepin Chester	6,086 33,893	2001 2003	4,332 25,979	3.9 4.2	2005 2005	2,860	14.8 11.0
Randolph Richland	Olney	33,693 16,042	2003	25,979 13,467	4.2 4.6	2003	2,860 1,800	13.4
Rock Island	Rock Island	149,388	2005	237,169	4.0 8.7	2005	62,735	26.5
Saline	Harrisburg	26,245	2005	16,855	3.5	2005	2,191	13.0
Sangamon	Springfield	188,951	2003	206,603	6.0	2003	53,357	25.8
Schuyler ¹	Rushville	7,625	1994	4,217	3.0	1994	112	2.7
Scott 1	Winchester	5,591	1994	3,192	3.1	1993	85	2.7
Shelby	Shelbyville	22,893	2000	25,903	6.2	1992	2,159	8.3
St. Clair	Belleville	256,082	2002	140,205	3.0	2004	49,384	35.2
Stark ¹	Toulon	6,332	2001	3,467	3.0	2003	347	10.0
Stephenson ¹	Freeport	48,979	2002	49,163	5.5	2002	2,190	4.5
Tazewell	Pekin	128,521	2002	148,936	6.3	2005	41,653	28.0
Union	Jonesboro	18,293	2001	18,362	5.5	2001	766	4.2
Vermilion	Danville	83,319	2002	98,837	6.5	2005	13,962	14.1
Wabash	Mt. Carroll	12,731	1995	14,518	6.2	1995	2,955	20.4
Warren ¹	Monmouth	18,735	2005	10,257	3.0	2005	7,196	70.2
Washington	Nashville	15,149	2000	6,912	2.5	2005	359	5.2
Wayne	Fairfield	16,903	2005	11,414	3.7	2005	1,973	17.3
White	Carmi	15,239	2005	9,595	3.5	2005	1,247	13.0
Whiteside	Morrison	60,186	2003	42,763	3.9	2003	1,303	3.0
Will ^{1 & 2}	Joliet	642,813	2005	706,471	6.0	2005	222,403	31.5
Williamson	Marion	61,163	1995	47,595	4.3	1995	4,465	9.4
Winnebago	Rockford	291,854	2005	339,820	4.3 6.4	2005	63,600	9.4 18.7
Woodford	Eureka	291,654 36,967	2005	41,153	6.1	2005	771	1.9
	Luicka							
Total	ng ordinance (3	12,902,029	2 Itewide weighted	5,287,664	10.7	,	9,591,784	37.9 ⁴

Statewide weighted average.

^{*} Rest of the county besides these planning groups is included under Cook County

¹ Has residential recycling ordinance (30).

² Has commercial recycling ordinance (11).

³ Did not adopt a plan, no data is available (1).

50272-101

REPORT DOCUMENTATION PAGE	1. REPORT NO. IEPA/BOL/06-003	2.	3. Recipient's Accession No.
	e Management and Landfil	l Capacity in Illinois:	5. Report Date October 2006
2005			6.
7. Author(s)			8. Performing Organization Rept. No.
Ellen Robinson, Waste Redu	action and Compliance Section	1	
9. Performing Organization Name and Addr			10. Project/Task/Work Unit No. IEPA/BOL/06-003
Illinois Environmental Protection Bureau of Land	ction Agency		11. Contract (C) or Grant (G) No.
1021 North Grand Ave. East	, P.O. Box 19276		(C)
Springfield, Illinois 62794-			(G)
12. Sponsoring Organization name and Addr Illinois Environmental Protect			13. Type of Report & Period Covered Annual: 2005
Bureau of Land 1021 North Grand Ave. East Springfield, Illinois 62794-			14.

15. Supplementary Notes

16. Abstract (Limit 200 words)

This 19th annual report on municipal solid waste disposal and remaining landfill capacity is arranged by Illinois EPA administrative regions. Featured are specification pages describing the chief characteristics of 55 municipal solid waste landfills; their status (active, inactive, closed, under development); locations and hours of operation; tipping fees; quantities of wastes received in 2003, 2004 and 2005; remaining capacities on Jan. 1, 2005, and Jan. 1, 2006; solid waste management fees paid in 2005; names, addresses and phone numbers of landfill owners and operators. Quantities reported by landfills are given in gate cubic yards; as a convenience to the reader, those volumes are divided by 3.3 to provide rough equivalents in tons. The report also includes scaled-down specifications for 104 municipal solid waste transfer stations and 44 compost facilities.

During 2005, 51 landfills reported receiving 52.3 million gate cubic yards (more than 15.8 million gate tons) of waste. This volume was almost 1.5 million gate cubic yards less than the total received during 2004, a 2.7 percent decline. As of Jan. 1, 2006, 51 landfills reported remaining capacities totaling 980.4 million gate cubic yards (almost 297.1 million gate tons), or 6.1 million gate cubic yards less than on Jan. 1, 2005, a decline of less than one (0.6) percent. Dividing wastes disposed during 2005 by capacity remaining on Jan. 1, 2006, suggests a landfill life expectancy in Illinois of 19 years, at current (2005) disposal rates, barring capacity adjustments, until capacity is depleted.

17. Document Analysis a. Descriptors
municipal solid waste
solid waste landfills
solid waste transfer stations
landscape waste compost facilities
municipal waste planning and recycling

b. Identifiers/Open-Ended Terms

Illinois

c. COSATI Field/Group

18. Availability Statement Available from Illinois EPA or from NTIS	19. Security Class (This Report) Unclassified	21. No. of Pages 348
On Illinois EPA website: http://www.epa.state.il.us/land/	20. Security Class (This Page) Unclassified	22. Price Free